

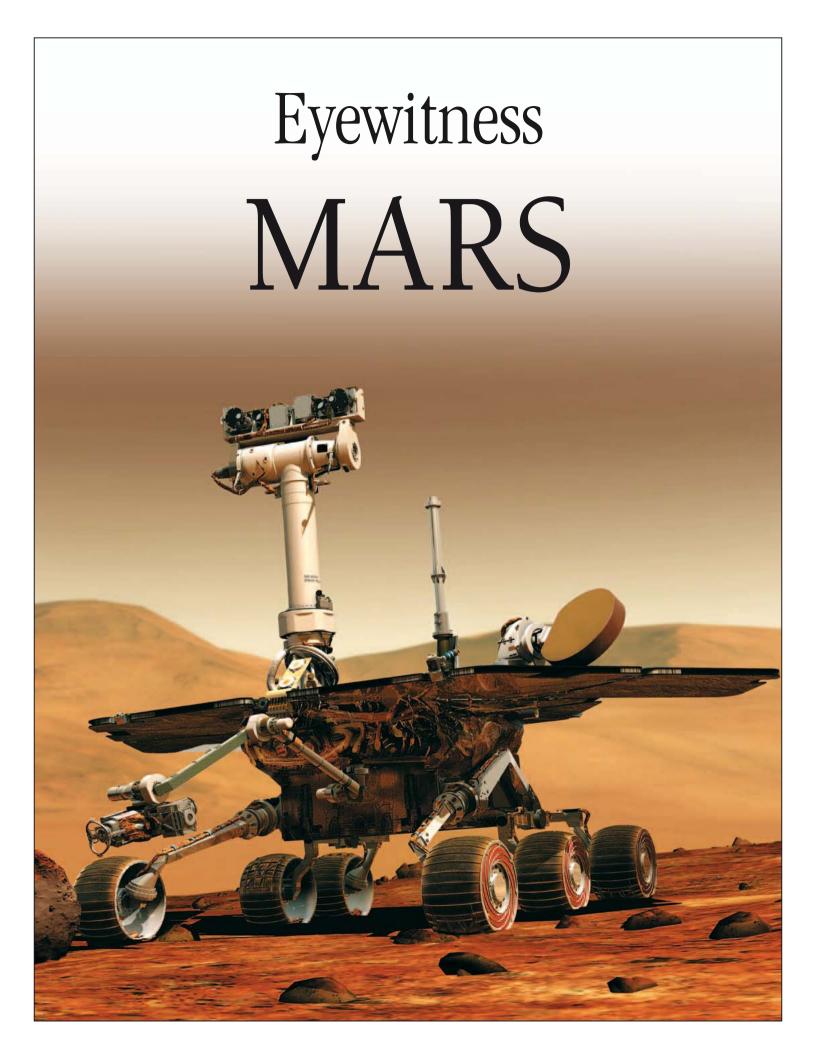
Eyewitness MARS

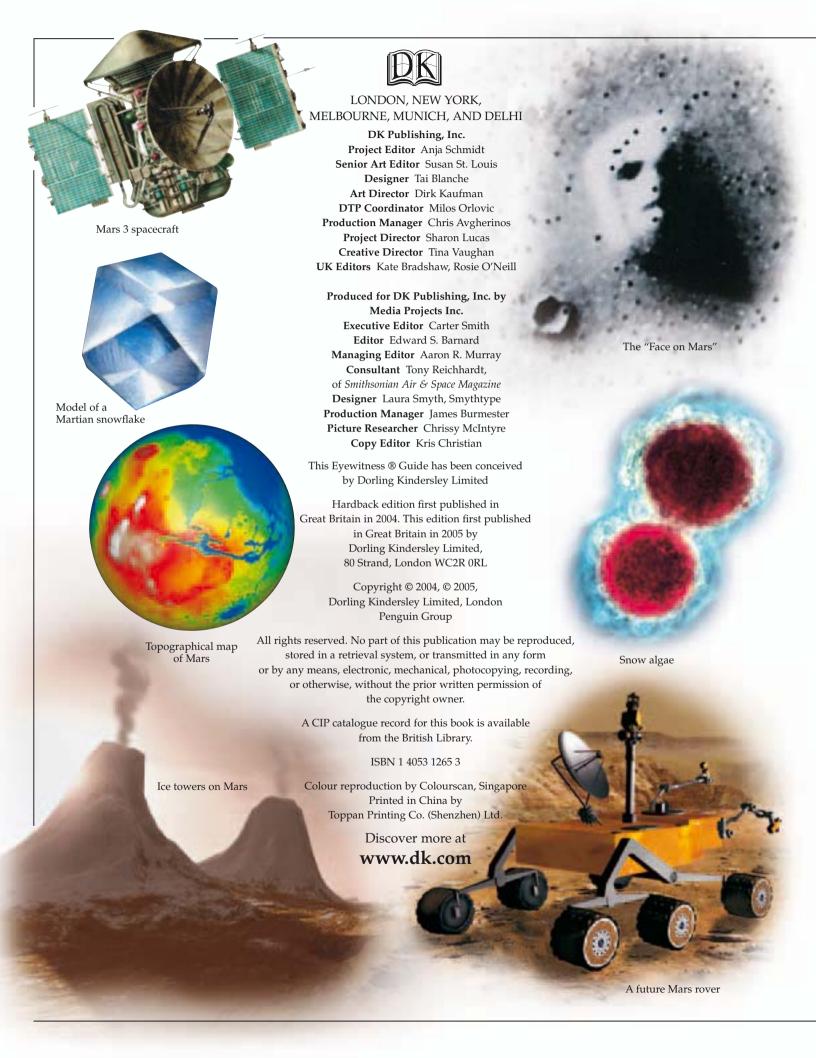
Written by STUART MURRAY Editor EDWARD S. BARNARD











Contents

6 Mars of the ancients

8 Astronomers focus on Mars

Mars and popular culture

12 On the eve of the Space Age

14 The Red Planet revealed

16 Mars in the Solar System

18 Mariner 9: first to orbit Mars

20 The first successful landings

> 22 Three ages of Mars

24 Martian atmosphere

26 The moons of Mars

28 Mars Pathfinder

30 Mapping Mars

32 Martian highs and lows

> 34 Polar ice caps

36 Canyons on Mars

38 Craters on Mars

40 Volcanoes on Mars Spectrometers in nose

Future "Eagle" aircraft

42 Dunes on Mars Video camera in tail

Sensors in wings

44 Rivers on Mars

46 Water on Mars

48 Meteorites from Mars

50 Is there life on Mars?

52 Mars rovers and Martian rocks

> 54 Unsuccessful missions

56 Europe's Mars Express

58 Martian mysteries

60 Future exploration

62 Colonizing Mars

64 Did you know?

66 Timeline

68 Find out more

> 70 Glossary

72 Index/Acknowledgments



IN THE NIGHT SKY
Mars, at right, is the
second-brightest object in
this photograph. Jupiter is
the brightest. Planets reflect
the strong light of the Sun
and do not twinkle like
stars, which are trillions of
miles farther away. Starlight
is distorted – twinkles – in
the Earth's atmosphere.

Mars of the ancients

For thousands of years, astronomers had no telescopes. They had only their eyes to observe stars and planets – the "heavenly bodies". Ancient scientists came to know six planets: Mercury, Venus, Earth, Mars, Jupiter, and Saturn. Since they moved past the "fixed" stars of the night sky, the planets earned the name "wandering stars". Four thousand years ago, the Egyptians called Mars – which glows orange-red – *Har Décher*, the "Red One". Centuries later, Babylonians named it *Nirgal*, the "Star of Death". By the 5th century BCE, Romans had named the planet Mars, after their god of war. The 2nd-century astronomer Claudius Ptolemy believed that Mars, the Sun, Moon, and other planets all revolved around the Earth. Ptolemy's theory was "geocentric" – Earth-centred. This theory ruled the thinking of astronomers for more than 1,400 years.



THE PTOLEMAIC SYSTEM

Ptolemy's Earth-centred concept of the Solar System is shown in this 17th-century "celestial planisphere". Seven heavenly bodies revolve around the Earth. From the "geo-centre", they are: the Moon, Mercury, Venus, the Sun, Mars (Martis), Jupiter, and Saturn. Colourful planispheres were published in Europe as "celestial cartography", or maps of the heavens.

The first astronomers

Ptolemy gathered ideas about the heavenly bodies from earlier scientists. His great book on astronomy, The Almagest, included the teachings of astronomer Hipparchus (190–120BCE), as well as the philosopher Aristotle

(384–322BCE). These thinkers understood that the Earth and the heavenly bodies were part of a "cosmos" - an orderly, organised system.

CLAUDIUS PTOLEMY

Ptolemy (c100CE-170CE) contributed greatly to mathematics, optics, and geography, and his theories dominated astronomy until the 16th century. He is pictured holding an armillary sphere – a model of the heavens also seen at right near Hipparchus. Ptolemy lived in Alexandria, Egypt, a centre of intellectual achievement and learning.



Born in Bithynia (now Turkey), Hipparchus was one of the greatest astronomers of all time. He was extremely accurate in his research, charting as many as 1,000 stars and also planets. He developed mathematical methods for finding geographic locations by measuring the positions of stars. This system made navigation at sea possible.

ARISTOTLE

This Greek philosopher divided the cosmos into Earth and Heavens, with the Earth at the centre. Heavenly bodies revolved around the Earth. This geocentric system inspired Ptolemy, who built his own theories upon Aristotle's "spherical cosmology".

God of war and battle

The ancient Romans worshipped Mars as the divine protector of their empire. He was also the father of Romulus and Remus, the mythological founders of the city of Rome. Mars was second in importance only to Jupiter, the chief Roman god. Mars inspired the name for the month of March, when Roman armies traditionally began

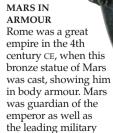
their military campaigns. "Martial" is a term for being war-like.

Romulus

and Remus

MINERAL OF PROTECTION

Iron oxide hematite, shown above, and iron were symbols of Mars in ancient Rome. Soldiers believed that amulets made of these minerals offered magical protection in battle.



god worshipped by

Rome's legions.

ROMULUS AND REMUS


Mars had twin sons, Romulus and Remus, whose mother was a princess. The babies almost died, but were nursed by a wolf - a creature sacred to Mars. The twins built Rome on the place where they were rescued.

MARS COIN

The profile of Mars in a legionnaire's helmet decorates this coin of the Roman Empire. In early Rome, Mars was also the protector of crops and herds, and farmers called him Silvanus.

Astronomers focus on Mars

 ${
m T}$ HE TERM ASTRONOMY combines the Greek astron, "star", and nomos, "law". Generally, astronomy is the study of planets and stars and the laws that govern their movements and dimensions. Early astronomers calculated the orbits of heavenly bodies by using mathematics, especially geometry. Poland's Nicolaus Copernicus (1473–1543) led the way to understanding the "heliocentric" – "sun-centred" - theory of the Solar System. This broke with the geocentric system of Ptolemy, which placed the Earth at the centre. Later astronomers confirmed Copernicus's theory by using the "perspicillum", or "optick tube". This magnifying device, renamed the telescope, came into use in the 1600s. By the 1800s, scientists studied Mars with increasingly powerful telescopes, and believed they saw canals and seas. Some thought Mars



NICOLAUS COPERNICUS This 16th-century Polish astronomer's theory that the planets revolve around the Sun won a growing following among scientists. Leading astronomers such as Johannes Kepler accepted heliocentrism,

but many philosophers and religious leaders did not. They believed in geocentrism well into the 1700s.

might have age-old civilizations that were further advanced than those of Earth.


> KEPLER'S ORBITAL MATHS Johannes Kepler (1571-1630) studied mathematics in his native Germany. He was also interested in astronomy. By closely observing Mars, Kepler discovered that the planets follow elliptical orbits, not perfect circles. Using his knowledge of mathematics, he calculated the planets' orbits. Kepler also



smudge he noted on the planet. This was named the Hourglass Sea because of its shape. Seen more clearly in improved telescopes two centuries later, it would be renamed Syrtis Major.

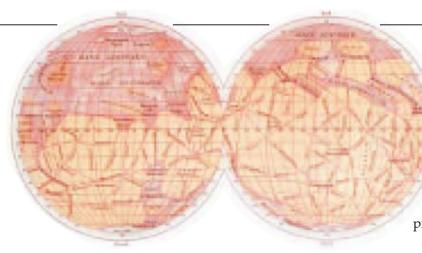
Pondering life on Mars

As a young man William Herschel (1738-1822) moved to England from his native Germany and taught music. Herschel was also a dedicated astronomer who built his own telescopes. He was especially captivated by Mars, which he thought was much like Earth. Huygens and Herschel were among the first to say Mars might have living beings.



HERSCHEL'S TELESCOPE

A student of optics, Herschel built telescopes that used large mirrors to collect starlight. His "reflecting" telescopes were the best of their era, and with them he discovered Uranus in 1781. Herschel also studied Mars and was convinced that the polar regions of Mars contained areas of ice, which decreased when they partially melted in summer and grew larger in winter.



Canal theories

Late in the 19th century, astronomers studying Mars argued bitterly about what they saw in their telescopes. Amateur astronomer Percival Lowell declared there were canals on Mars built by "intelligent beings". Other observers also saw vast, blue Martian seas. Using one of the most powerful telescopes of the day, leading American astronomer Edward E. Barnard found no canals or seas on Mars. He did, however, see high mountains and great plateaus. Scientific research has since proved that Barnard was right.

> Lowell believed this was water ice

> > Dark areas:

THE MARTIAN MAPS OF SCHIAPARELLI

When he began studying Mars in 1877, Giovanni Schiaparelli (1835–1910) was director of the observatory in Milan, Italy. Schiaparelli was convinced he could see waterways - canali, in Italian. He drew maps of what he saw, persuading many astronomers there were canals on Mars.

SCHIAPARELLI'S NAMES

Committed to mapping Mars completely, Schiaparelli worked long nights at his telescope. He labelled the regions and natural features, using Latin and Greek names. Some were from The Odyssey and Herodotus, and some were from the Bible. Schiaparelli's names became accepted by future Mars astronomers.



Lines in Lowell's map show where he believed he saw Martian canals

EDWARD E. BARNARD A pioneer in celestial photography, American Edward E. Barnard (1857–1923) was the leading observational astronomer of his time. Using the great 91-cm (36-in) telescope at California's Lick Observatory in 1894, Barnard studied Mars. He was convinced there were no canals neither natural ones nor

canals constructed by Martian beings.

LOWELL'S OBSERVATORY

American Percival Lowell (1855-1916), pictured in 1900, studies Mars at the superb observatory he built in Flagstaff, Arizona. Lowell believed Mars was much like Earth, with water, vegetation, and an atmosphere that humans could breathe. He drew maps, above right, of Martian canals.



Mars and popular culture

No other planet excites the imagination like Mars. In the late 19th century, writers began picturing what Martian "intelligent life" could be like. Usually, it seemed hostile. British novelist H. G. Wells first introduced spooky invaders from Mars in his 1897 *War of the Worlds*. Wells's story was a best-seller that sparked the public's interest in fantastic Martian tales. Since the early movies of the 1920s, audiences have enjoyed Mars adventures that ranged from the creepy to the silly. One of the most terrifying was a 1938 radio broadcast of *War of the Worlds* that sounded like an actual news report of a Martian invasion. From "Flash Gordon" radio programmes to the latest feature films, vast audiences have been entertained by Mars in popular culture.



THE MARTIAN CHRONICLES
Science fiction author Ray Bradbury turned the tables with his 1951
Martian Chronicles, in which humans invade Mars. There, humans are the alien life-form. They are colonizers who must build new homes in completely strange surroundings.

War of the Worlds

Starting in 1897 with the chilling *War of the Worlds* by H. G. Wells, fiction shaped popular thinking about "Martians". Radio dramatizations also appealed to audiences. In 1938, Orson Welles produced a radio version of *War of the Worlds* that created a sensation that would be remembered for generations to come. Stories like this continued to be popular in 21st-century fiction, radio, film, and television. The latest science fiction stories are rich in scientific and technical descriptions that appeal to modern readers.



BRING 'EM ON!


An elderly citizen watches for the Martian invaders announced by Welles's 1938 radio broadcast. Public fascination with science fiction adventure was fuelled by this radio show. Weekly dramas about space hero Flash Gordon attracted millions of radio fans in the 1930s and 1940s.





H. G. Wells






EDGAR RICE BURROUGHS SENDS A SOLDIER TO MARS


Best known as creator of "Tarzan of the Apes", Edgar Rice Burroughs also wrote science fiction. His series of 11 Mars novels, The Martian Tales, follow the adventures of Civil War veteran John Carter, who is transported to Mars. There he overcomes dangerous situations, marries, has children, and becomes an important political leader. The book shown on the left is the first in the series.





One zany but violent feature film in the Martian-invasion genre was the 1996 *Mars Attacks!* Earthlings must fight and defeat google-eyed and evil Martians who are determined to enslave humanity. As usual with such movies, the Earthlings win.

Ming the Merciless, from the film *Flash Gordon*



On the eve of the Space Age

 ${
m I}$ N THE MID-20TH CENTURY, science fiction about Mars was overtaken by scientific fact. Fast-developing technology gave scientists powerful telescopes, and new electronics offered long-distance communication at the speed of light. The study of light itself, "spectroscopy", made it possible to analyse Martian minerals and the atmosphere. By the 1950s, average temperatures on Mars were found to be far colder than previously thought, and the air much thinner. Past reports of canals on Mars were considered by many astronomers as "optical illusions" caused by inferior telescopes. Some questioned whether vegetation could grow on the planet. Still, imaginative artists pictured Mars with water and greenery, where human colonists could survive and work. The truth about Mars was close

at hand, however, as rocket scientists prepared spacecraft to blast off into

the Space Âge.

Detail from Antoniadi's map

GERARD KUIPER (1905–1973)
A leading 20th-century
astronomer, the Dutch-born
Kuiper worked in America
most of his career. In 1947,
he established that Martian
air contains carbon
dioxide. Later research
would prove carbon
dioxide makes up 95 per
cent of the atmosphere.

EUGÉNE ANTONIADI (1870–1944)
This Turkish-born French
astronomer was at first convinced
Mars had canals. Then, in 1909, he
studied the planet through the
83-cm (33-in) telescope at
Meudon Observatory near Paris –
Europe's largest telescope. His
maps of Mars showed streaks
and chessboard patterns,
but no canals.


Carbon dioxide is made up of 1 carbon atom and 2 oxygen atoms Earth's atmospheric, shimmering blurs image

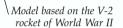



PALOMAR OBSERVATORY

In 1948, the world's largest astronomical telescope was dedicated in a new observatory on Mount Palomar in California. A triumph of optics and engineering, the telescope took 20 years to design and construct. It has a 508-cm- (200-in-) wide mirror mounted in a rotating dome.

Palomar's telescope revealed more about Mars than ever before. Yet, as seen in this photograph taken under ideal observational conditions, images were blurred by the Earth's shimmering atmosphere. Astronomers longed to view the heavens from as high above Earth's atmosphere as they could get.








To reduce atmospheric interference, French astronomer Audouin Dollfus went up in balloons in the 1950s and 1960s. From 10 km (6 miles) high, Dollfus used scientific instruments to study Mars, finding the planet had very little water. After 1958, the new National Air and Space Administration (NASA) began launching satellites that carried cameras and scientific instruments.

Chesley Bonestell's Mars

Before his friendship with Wernher von Braun inspired him to visualize Mars in colourful paintings, Chesley Bonestell was both an architect and a motion-picture designer. Bonestell's passion for science fiction was expressed in sets for spaceadventure movies. His illustrations of Martian vistas with astronaut colonizers were imaginary, but they stimulated many young people to take an interest in space exploration and astronomy.

A VISION OF MARS

To create this scene, "The Exploration of Mars", Bonestell discussed the latest rockets and equipment with Wernher von Braun. Von Braun's writings on flying to Mars inspired younger scientists as well as painter Bonestell.



The Red Planet revealed

The United States Launched its first satellites in 1958, racing with the Soviets to be the first to explore the Solar System. In 1962, the National Air and Space Administration (NASA) aimed the probes *Mariner 1* and 2 at Venus. Only the second probe succeeded, flashing back photographs of that hot and clouded planet. Mars was next, with two *Mariner* probes lifting off in November 1964. *Mariner 3* failed,

but *Mariner 4* reached Mars in July 1965, taking 22 photographs

from 9,800 km (6,120 miles) away. Scientists and the public were surprised to see a scarred landscape pocked by impact craters. Mars seemed desolate, with no sign of life. In 1969, *Mariner* missions 6 and 7 sent back many more images, but all were of a Mars that was dry, cold, and dusty.



PRESIDENT JOHNSON
President Lyndon Johnson
(above right) accepts Mariner
probe photographs in January
1964. Presenting the images is Dr
William H. Pickering, director of
NASA's Jet Propulsion Laboratory,
which designed the Mariners.



ROCKY AND DRY
Mariner 4 was the
first spacecraft to take
close-up pictures of
Mars. The probe's
television camera
revealed a craterscarred, barren
landscape.




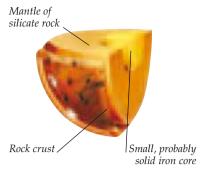


POCKED WITH CRATERS Mariner 4's photographic images scanned 1 per cent of the planet's surface. Here, the rugged uplands southwest of the Tharsis region are peppered with impact craters.



CRATER WASTELAND
The southern hemisphere has more craters. NASA's hope for signs of water turned into a "wasteland of craters".






COMPOSITION OF MARS

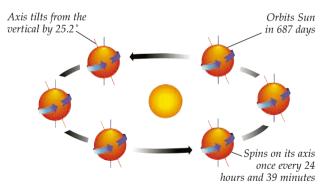
Like Earth, Mars is covered by an outer crust. Mars may have frozen water-ice below the crust's surface. Next is the solid, rock-hard mantle, composed of silicate. The core of the planet is made of an iron-rich material that is denser than the mantle.

Mars in the Solar System

The Heart of our Solar System is the Sun, a star also known as "Sol". The fiery Sun is the greatest body in the Solar System, 110 times larger than Earth, 200 times larger than Mars. The gravity, or attraction-power, of the Sun controls the movements of nine major planets — the term for bodies that orbit around a star. There are also thousands of smaller bodies in the Solar System, all orbiting the Sun. These include asteroids, comets, and meteoroids. In order, the four planets nearest the Sun, the "inner planets", are Mercury, Venus, Earth, and Mars. Next comes the Asteroid Belt, a great ring of small "planetoids" of varying sizes. The fifth planet is Jupiter, the largest, followed by Saturn, second largest, then come Uranus, Neptune, and Pluto, the smallest planet.



Diameter 6,794 km (4,220 miles) Average distance from Sun 227.9 million km (141.6 million miles)
Average distance from Sun 227.9 million km (141.6 million miles)
Orbital speed around Sun 24.1 km/sec (15 miles/sec)
Sunrise to sunrise 24 hours, 39 minutes (a solar day)
Mass (Earth = 1) 0.11
Volume (Earth = 1) 0.15
Average density (water = 1) 3.93
Surface gravity (Earth = 1) 0.38
Average surface temperature -63°C (-81.4°F)
Number of moons 2

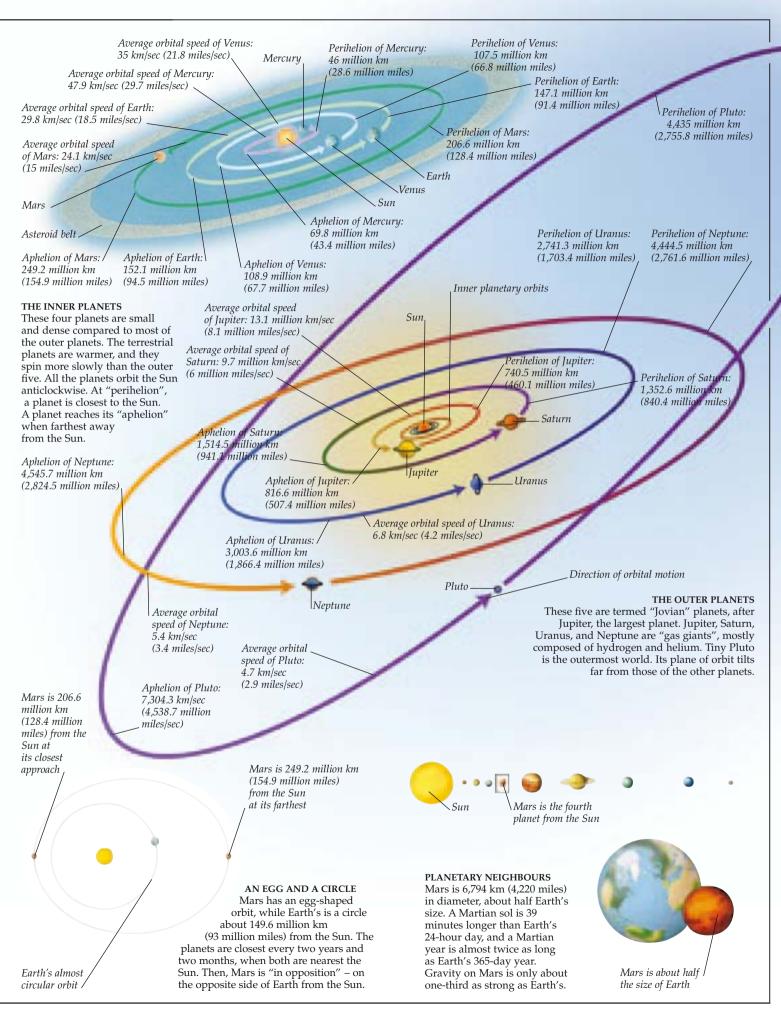


AXIS AND ROTATION

Mars spins on an axis tilted about 25 degrees, rotating anticlockwise. One rotation is a Martian day, called a "sol". One sol is 24 hours and 39 minutes. A Martian year has 669 sols.

"FOURTH ROCK" FROM THE SUN

The four worlds nearest the Sun are termed "terrestrial" planets because they resemble Earth. Mars is one and a half times farther than the Earth from the Sun. Though much colder and drier, and lacking breathable oxygen, Mars is the planet most like Earth.



Mariner 9: first to orbit Mars

In Early 1971, U.S. and Soviet scientists hurried to be the first to put a spacecraft into orbit around Mars. Each nation prepared more than one vehicle for this important mission. There were two Mariners and three Soviet probes. The first to launch was *Mariner 8*, which took off on 8 May, but crashed into the Atlantic. On 30 May, *Mariner 9* blasted off successfully. The first Soviet probe also failed, but the other two soon were racing to Mars. The American vehicle got there first, going into orbit on 13 November, two weeks before the Soviets. *Mariner 9* did spectacular work, sending back detailed spectroscopic data and

7,300 photographic images that covered the entire Martian surface. Now, Mars could be studied as never before.

INTRODUCTION TO PHOBOS

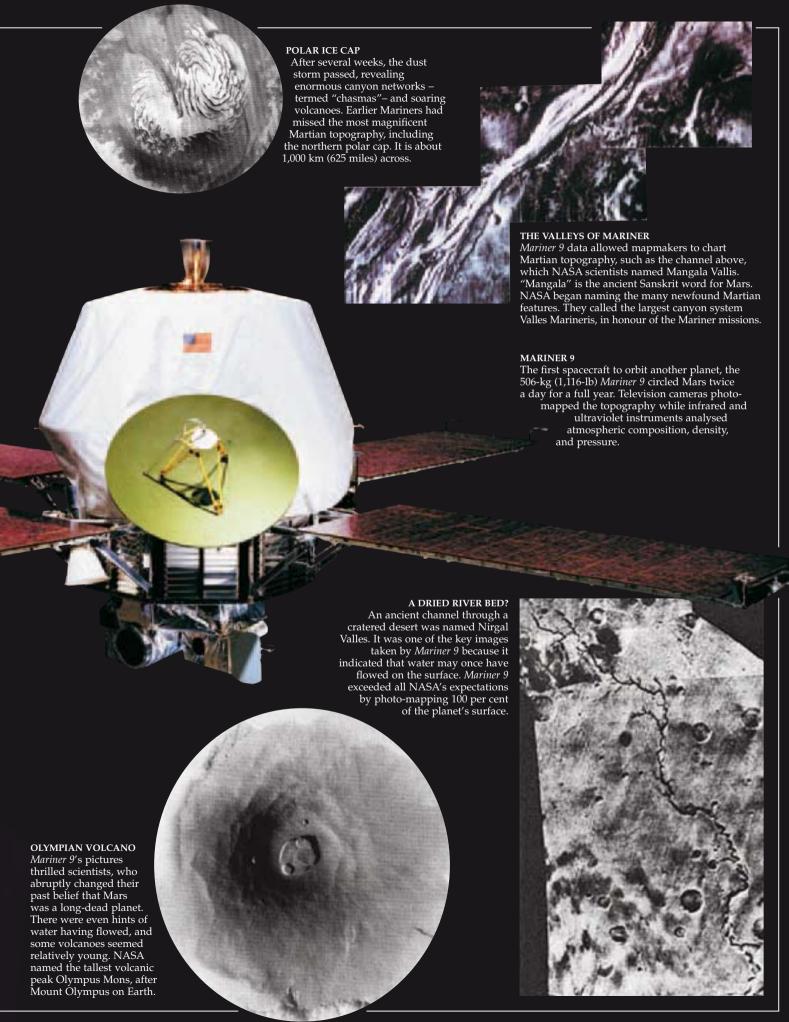
Mariner 9 provided the first close views of Phobos, the larger of Mars's two moons. This image was taken from a distance of 5,760 km (3,600 miles). It shows the cratered surface, with some craters as small as 300 m (330 yards) across.

MARS UNDER DUST

A gigantic dust storm blanketed Mars when *Mariner 9* arrived. In this photo, only two of the peaks of the Tharsis volcanoes are visible. *Mariner's* instruments were shut down to conserve power. The Soviet orbiters sent down landers that failed, and the orbiters ran out of power before the dust cleared.


12-hour orbit High point about₁ Deimos i (11.300 miles). Mars Phobos Low point about 1,296 km (800 miles) MAN-MADE SATELLITE Mariner 9 was the first artificial satellite to orbit Mars, but the planet also has two small moons, Phobos and Deimos. In October 1972, after the fuel supply for its controls was used up, the spacecraft was turned off. Scientists expected it to remain in orbit for 50 years before crashing onto the planet's surface.

Volcanoes are the only features visible above dust storm



The first successful landings

In MID-1975, THE KENNEDY SPACE CENTRE in Florida sent Vikings 1 and 2 on their way to Mars. Each carried a lander to be placed on the surface. Launched in August, Viking 1 went into orbit around Mars in June 1976, and in July its lander module descended by parachute onto a bouldercovered northern plain. There, it began searching the soil for signs of life – the mission's main task. In September 1976, Viking 2 put down its lander on a plain halfway around the globe and farther north. The landers took dramatic photographs of the Martian surface and also tested the gases in the atmosphere. Their journeys, successful landings, and the wealth of data they gathered made Vikings 1 and 2 immense triumphs for NASA. Yet, their most important mission had disappointing results: they found no Martian life.



This dish antenna at a tracking station in Goldstone, California, communicated with the two *Viking* spacecraft. NASA's Deep Space Network managed this station and two others, in Spain and Australia. Each station had three antennas, with the largest 70 m (230 ft) in diameter.



VIKING PARACHUTES TO MARS

On 20 July 1976, computers on board *Viking 1* separated orbiter and lander, and the lander's flight path bent gradually down to Mars. As the descent through the final mile started, a parachute deployed – as is shown in this illustration. The lander was still in its protective aeroshell.

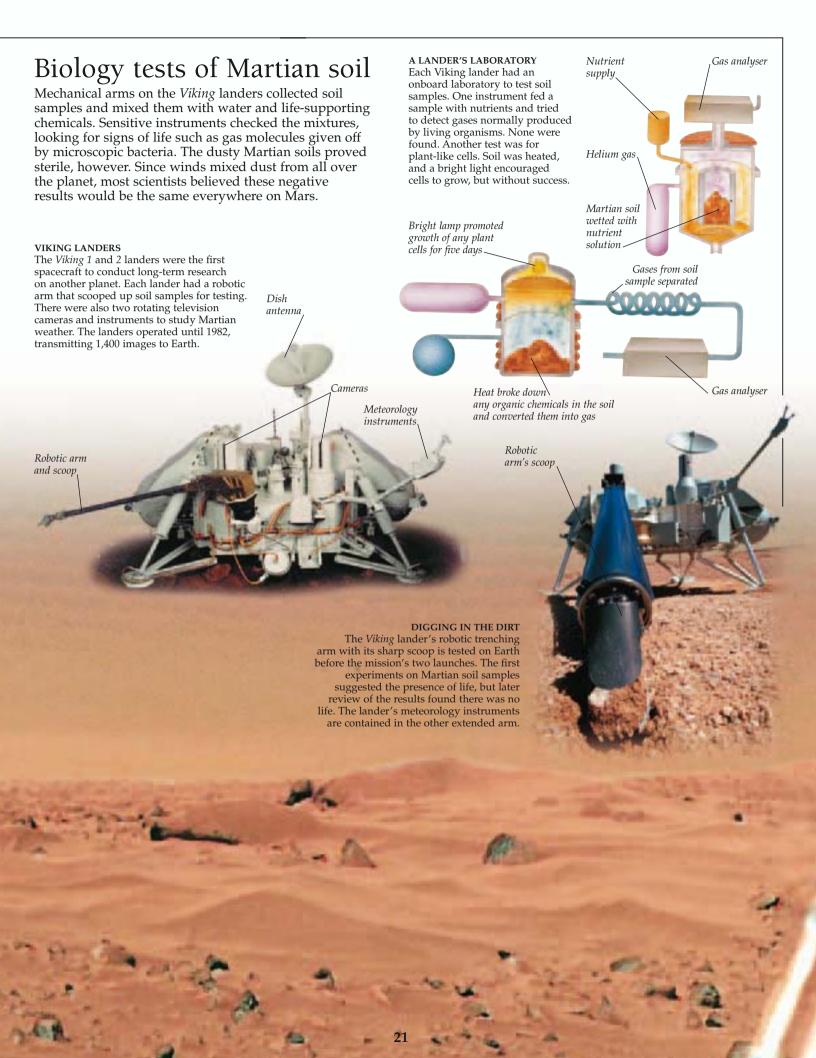


APPROACHING TOUCHDOWN

This painting shows a key moment soon after the lander's parachute opened. The protective aeroshell has just ejected, and the landing legs have opened up. In about 50 seconds retrorockets fired, slowing down the descent, which ended a minute later with a gentle jolt on Chryse Planitia. *Viking 1* was the first spacecraft ever to make a successful landing on another planet.

VIKING 1 IMAGE OF MARS LANDSCAPE
The northeastern horizon of Chryse Planitia

looks familiar to anyone who has seen the rocky deserts of the American Southwest. Yet, Mars is more barren than any Earthly desertscape, and its sky is rusty-pink from suspended dust. The large boulder, nicknamed "Big Joe", is about 3 m (10 ft) wide and 1 m (3 ft) high.

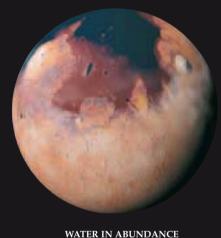


Three ages of Mars

Scientists believe Mars has had three major ages, or time periods, each lasting many millions of years. These ages are named for different geographic areas of Mars. The earliest period, the Noachian Age, may have been warm and wet, with active volcanoes. The Noachian Age corresponds with Noachis Terra, in the south of Mars, where the ancient uplands have been battered by meteorites. Next is the Hesperian Age, which became steadily colder, with water freezing. This age is named for the southern hemisphere's Hesperia Planum, which is considered younger because it shows less cratering. The present era is the Amazonian Age, named for the flat, low Amazonis Planitia of the north. This is a dusty desert region with relatively few craters and is one of the youngest on Mars.

Noachian Mars

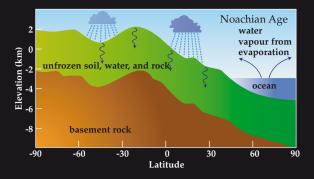
The Noachian Age probably began about 4.5 billion years ago, when Mars was formed, and ended roughly 3.5 billion years ago. During this period meteorite cratering was slowing down. A warmer climate may have permitted rivers, lakes, and even oceans to exist on the surface.

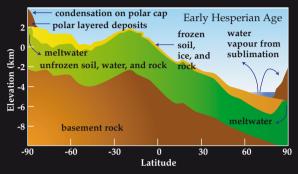


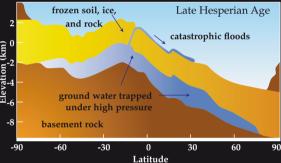
MUCH AS IT WAS 3.5 BILLION YEARS AGO An artist's panoramic view of Arabia Terra shows Schiaparelli Crater in the foreground. The area has changed little from Noachian times when meteorites were still raining down on the planet's surface.

Some scientists believe that the low plains of Mars's north polar regions might have been flooded by water flowing from the southern highlands in Noachian and Hesperian times. A thicker atmosphere could have

held enough water vapour to produce rain.







WATER INTO ICE

In the Noachian Age (top), liquid water may have been present on the planet's surface and also underground. By the early Hesperian Age (middle), most water had seeped underground or was frozen on the surface. By the late Hesperian Age (bottom), much of the planet's water was locked up in underground ice deposits, but pockets of pressurised liquid water occasionally erupted on the surface to produce local breakouts or massive floods.





Hesperian Age

The Hesperian Age lasted from about 3.5 billion years ago to 2.5 billion years ago. Volcanoes rumbled and lava flowed, but volcanic activity slowed down as Mars cooled. Water began freezing, forming ice on the surface and underground. In this time of change, there were probably torrential flash floods, which cut deep, wide channels. As water retreated underground and froze, Mars became drier, making a transition to another age.

AN AGE OF VOLCANOES

This illustration shows a Hesperian-Age volcano in majestic eruption, sending smoke and ash into the sky. Such volcanic activity could have melted underground ice, causing floodwaters to suddenly burst out and scour deep channels in the Martian surface.

The Amazonian Age

The Amazonian Age began about 2.5 billion years ago and extends to the present. During this time cratering and volcanic eruptions have continued but at lower levels than in previous ages. Today, Mars is dry and dusty, with a very thin atmosphere. One reason for this dryness is that atmospheric pressure is now so low that water reaching the surface freezes immediately or boils away. In this, the Amazonian Age, most of the water remaining on Mars is in the form of underground ice.

MARTIAN ROCK ON EARTH

This meteorite was discovered near Los Angeles in the 1970s. Scientific analysis found it originated on Mars. It is composed of lava and weighs 450 g (1 lb). It is only 175 million years old, proving that Martian volcanoes have been active in recent Amazonian times.



YOUTHFUL LOWLANDS

West of the Tharsis volcanic region is the low-lying Amazonis Planitia, which gives its name to the Amazonian Age. This photograph shows the lava-covered surface of the planitia, where fewer impact craters are found than in the older upland regions.



LOSING AIR IN NOACHIAN TIMES


Billions of years ago, meteor impacts blasted away much of the Martian atmosphere. Since then, air has continued to escape because the planet's gravity is just a third of Earth's. Weak gravity allows gases to vanish into space. Mars loses more atmosphere in winter, when carbon dioxide freezes to the polar caps, but in spring the carbon dioxide ice becomes a gas again.

SUNRISE THROUGH A HAZE

Martian air glows red in this artist's view of dawn as seen from orbit. Tiny particles bearing iron oxide float in the atmosphere, absorbing and scattering blue light but allowing red rays to get through. Mars's atmospheric pressure – the weight of its atmosphere – is only 1/143 of Earth's.

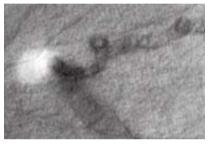
Martian atmosphere

The "AIR", OR ATMOSPHERE, of Mars is much thinner than Earth's, and is 95 per cent carbon dioxide. Earth's atmosphere is 78 per cent nitrogen, 21 per cent oxygen. The average Martian surface temperature is a bitterly cold -63°C (-81°F). In the upper Martian atmosphere, water and carbon dioxide vapours freeze and form high clouds. Other clouds appear over Mars when springtime winds puff dust into the air, causing great storms. Most of the grit settles down again, but fine reddish dust stays suspended in the atmosphere's lowest level – the "troposphere". Dust colours the sky a rose-orange. In the polar regions, suspended dust mingles with icy vapours and turns to snowy frost that covers the ground.



Clouds on Mars


Clouds form on the great volcanic peaks in summertime, when warmer air flows upwards and cools. Water or carbon dioxide vapours form clouds over the polar caps and also at high altitudes. Clouds of water ice are found at a height of 19-29 km (12-18 miles), and carbon dioxide clouds are at 48 km (30 miles). Because Mars is dry and cold, there is never rain, but in winter polar clouds leave frost on the ground and maybe snow.



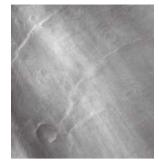
MARTIAN TWISTER Sunlight gleams off a spinning dust devil that is leaving a twisted trail behind it. Dust devils often form in summertime on the flat plains of Mars.

A DUST STORM GATHERS


The power of a smothering dust cloud is recorded in these 1999 images of a giant, swirling storm system over the north polar region. Taken two hours apart (from left to right), these pictures show the storm's rapid progress and turbulent expansion.



MIST IN A LABYRINTH Spacecraft cameras show early morning fog in Noctis Labyrinthus, canyons at the western end of Valles Marineris. The Martian atmosphere holds very little water vapour. but the combination of cold temperatures and low atmospheric pressure creates water ice clouds.




STREAKY CLOUDS These clouds may appear anywhere on Mars, but are most common in the Syrtis Major highlands north of Hellas Planitia, Earth-based telescopes can see Martian clouds, which reflect sunlight and appear as bright spots.



LEE WAVE CLOUDS This photograph shows an example of a lee wave cloud over an impact crater. Lee wave clouds form around large obstacles such as mountains. ridges, craters, and volcanoes. The air in such regions often produces wave-like ripples.

Dust storms and "dust devils"

Martian winds are always at work scouring rocks and lifting dust. Clouds of dust can become powerful storms that cover thousands of miles. Dust clouds rise 1 km (3,000 ft) high and fill the air for weeks. Often, small whirlwinds – "convection currents" – spin into columns that twirl across the land. Termed "dust devils", they can be 100 m (300 ft) tall, and are visible to orbiting spacecraft.





In autumn, dense clouds blanket the northern polar region. This "polar hood" is difficult to see through, so scientists are not sure what is happening underneath. As winter sets in, the hood grows larger. Icy vapours freeze on the dust particles in the air, becoming snow-like crystals. When the polar hood shrinks, it leaves behind a white coating on the ground from frost and, possibly, snow.



A six-sided water-ice snowflake formed in Earth's atmosphere appears delicate and feathery beside this gem-like plastic model of a Martian carbon dioxide snowflake. Scientists know that frost

regularly forms on Mars, but they are uncertain about whether or not snow occurs.

Martian snowflake

SURPRISE SNOWFALL This artwork shows a future astronaut studying surface ice on Mars when a light snow begins to fall. The astronaut reaches out to catch the flakes.

The moons of Mars

For Centuries, astronomers believed Mars had moons, but no one could find them. Anglo-Irish author Jonathan Swift accurately described Martian moons in his 1726 masterpiece, *Gulliver's Travels*, yet no one had ever seen them. In 1877, American astronomer Asaph Hall finally discovered the Martian moons. Hall found them with the powerful telescope of the United States Naval Observatory in Washington, D.C. He named them Phobos and Deimos after the sons of the Greek god Ares – the equal of the Roman Mars. These two tiny satellites are sometimes termed


"moonlets". They may be asteroids, captured by Martian gravity. Hall called Phobos's largest crater "Stickney", his wife's maiden name.

MOONLETS OF MARS

The two Martian satellites are shown here in artist's renderings. Phobos, the larger, is rough and cratered, with deep grooves, while Deimos appears a little smoother because its impact craters are partially buried by the rocks and dust blanketing its surface.

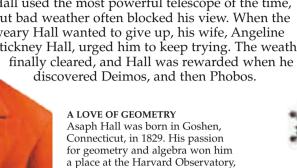


AMAZING PREDICTION
British satirist and social critic
Jonathan Swift (1667–1745) described the moons of Mars in 1726 – more than 150 years before astronomers found them! His imaginary moons orbited at distances and speeds that turned out to be very similar to those of the actual moons.



Discoverer of the moons

In August 1877, astronomer Asaph Hall studied the Red Planet night after night, searching for moons. Hall used the most powerful telescope of the time, but bad weather often blocked his view. When the weary Hall wanted to give up, his wife, Angeline Stickney Hall, urged him to keep trying. The weather finally cleared, and Hall was rewarded when he



Cambridge, Massachusetts, then

at the U.S. Naval Observatory.





Arago Medal of the French Academie des Sciences

HONOURS FOR DISCOVERY

Hall received several medals for his work, including France's Legion of Honour, the Arago Medal of the French Academie des Sciences, and the Gold Medal of the Royal Astronomical Society of Great Britain. In 1998, Hall's family donated his medals to the U.S. Naval Observatory in Washington, D.C.

Dimensions and orbits

Phobos is about 27 km (16 miles) on its long axis, while Deimos is 16 km (10 miles) long. Phobos orbits at more than 6,100 km (3,700 miles) above Mars. Deimos orbits at more than twice that distance away. Phobos orbits about three times a Martian day, while Deimos orbits once every 1.26 days. Scientists believe Phobos is slowly dropping and in 50 million years will crash onto Mars.

MOONSHADOW

The shadow of Phobos was captured by the Mars Orbiter Camera in 1999. The shadow is caused by Phobos passing between Mars and the Sun, which often happens because the moon orbits Mars about every eight hours. This image covers an area 250 km (155 miles) across.

The satellites of Mars

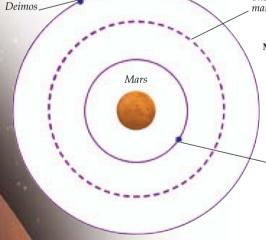
This table shows the radius of each moon's orbit around Mars. It also shows the time each orbit takes, measured in Martian days, and the orbit speed. The moons' dimensions (length, width, and height) and surface area are also listed.

PROPERTY	DEIMOS	PHOBOS
Orbital radius	23,459 km 14,577 miles	9,378 km 5,827 miles
Orbital period	30 hrs 18 min	7 hrs 39 min
Mean orbital velocity	1.4 km/sec .87 miles/sec	2.1 km/sec 1.3 miles/sec
Dimensions (kilometres) (miles)	16 x 12.5 x 10 10 x 7.5 x 6	26.8 x 22.8 x 19 16.1 x 13.7 x 11.5
Area	400 sq km 250 sq miles	1,000 sq km 625 sq miles

Theoretical orbit of man-made satellite



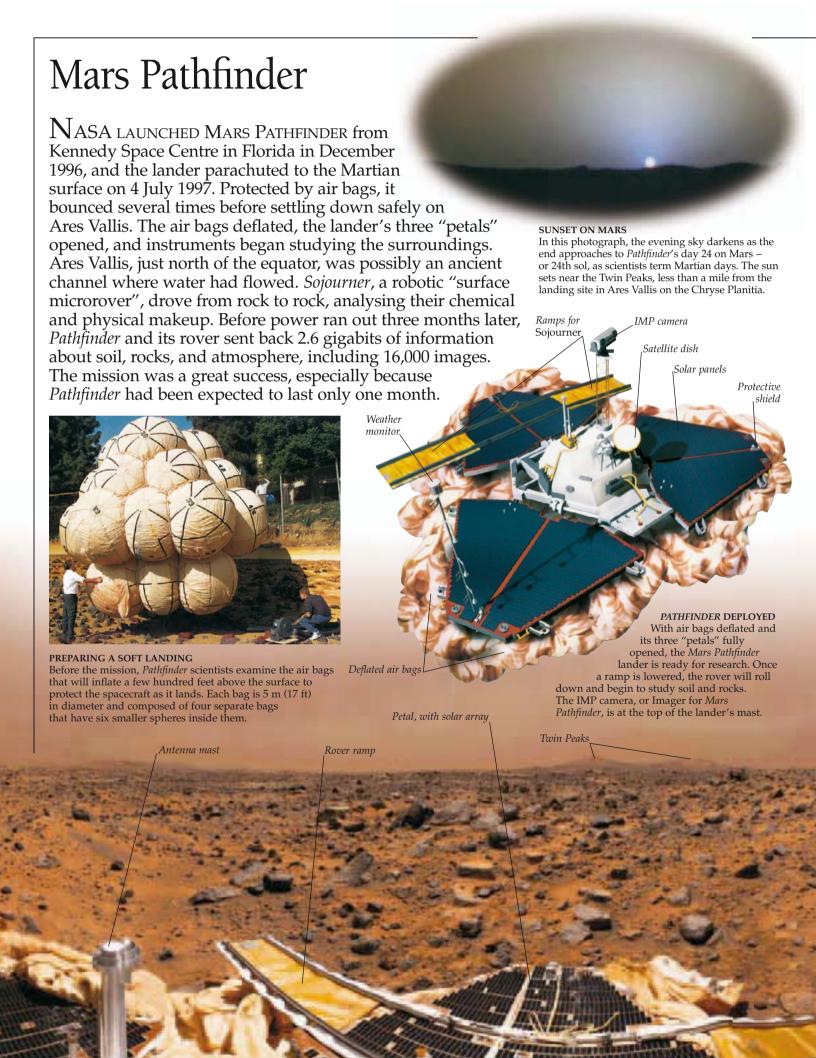
In this chart, the orbits of the outer moon, Deimos, and inner moon, Phobos, bracket a third orbit. This additional orbit marks the course of a man-made satellite that would orbit at the same speed as Mars revolves on its axis. Seen from Mars, this satellite would always seem to stay in the same place.



ESCAPE VELOCITY

Future astronauts could jump off Deimos into space. By just leaping upwards, they would reach an "escape velocity" the speed needed to "escape" a gravitational field - of 5.7 m/sec (18.7 ft/sec). Larger Phobos with its stronger gravity requires a leap of 10.3 m/sec (33.8 ft/sec).





Sojourner Rover

"Six wheels on soil!" cried scientists on Earth when Sojourner rolled down its deployment ramp and onto Mars. This was the first "robotic roving vehicle" ever to explore Mars. The name, "Sojourner", honoured the 19thcentury African-American woman, Sojourner Truth, who fought against slavery and for women's rights. NASA's six-wheeled robotic explorer weighed about 11 kg (24 lb) and was equipped with lasers, temperature sensors, cameras, telecommunications equipment, and tools for analysing rock and dirt. Moving about half a metre (2 ft) a minute, the rover studied minerals on the ground and dust in the air. NASA scientists collecting Sojourner's data gave names like "Shark", "Wedge", "Squid", "Yogi", and "Chimp" to rocks the mission photographed.



ROVER'S-EYE VIEW OF ITS LANDER Sojourner photographs the Pathfinder lander on sol 33. The IMP camera on the lander's mast is looking back at the rover. Deflated air bags stand out from this low angle, as does the rock "Ender", bottom, with "Hassock" behind it. "Yogi" is on the other side of the lander.




SOJOURNER AT WORK
The rover's suspension system gives great stability, with joints that adjust as the ground changes. The suspension and six-wheel design allow Sojourner to cross a boulder 20 cm (8 in) high – three times larger than a four-wheeler could cross. Sojourner can tip as much as 45 degrees to one side as it climbs a rock without falling over.

RED PLANET ALL AROUND

This 360-degree panorama of Ares Vallis was composed from several pictures taken by *Pathfinder*'s IMP camera over three sols – 8, 9, and 10. Stained by rust-coloured dust, the air bags lie deflated under the lander's petals. Soil disturbed by *Sojourner*'s wheels show a track leading away from a deployed ramp. The rover is directing its X-ray spectrometer at a basaltic rock that scientists named "Yogi".

panel for power

Antenna



Mapping Mars

In the 1960s and 1970s, the Mariner and Viking missions led to the first topographic maps of Mars, and in 1997 the success of Mars Pathfinder furthered spacecraft technology. Later that year, Mars Global Surveyor provided detailed information on topography, gravity, and magnetic fields. Global Surveyor is NASA's most successful mapping mission. Yet planetary map-making involves more than charting mountains and canyons. Some scientific instruments used in mapping also identify minerals and frozen liquids. NASA's Mars Odyssey orbiter arrived in 2001 to map the surface, study minerals, and also look for water – which instrument readings suggested was there. Next came the European Space Agency's Mars Express orbiter in 2003. While mapping the South Polar cap, Mars Express confirmed Odyssey's finds of both water

Mars Global Surveyor

ice and carbon dioxide ice under the surface.

At a height of 380 km (240 miles) *Global Surveyor* orbited the poles every two hours, employing three main instruments. The Mars Orbiter Camera took high-resolution images of surface features as small as 1 m (3 ft). The Thermal Emission Spectrometer studied the composition of rock, soil, ice, atmospheric dust, and clouds. Most important, the Mars Orbiter Laser Altimeter measured the heights of surface features, which were used to produce the most accurate Martian topographic map of all.



READYING GLOBAL SURVEYOR
Workers at NASA's Jet Propulsion
Laboratory prepare Global Surveyor
for transfer to a launch pad at the
Cape Canaveral Air Station. The
spacecraft is already joined to its
booster launch vehicle, at bottom.
After the launch, this booster rocket
will fire and propel the spacecraft
on its journey to the Red Planet.
These workers will soon place Global
Surveyor in a protective canister
for movement to the pad.

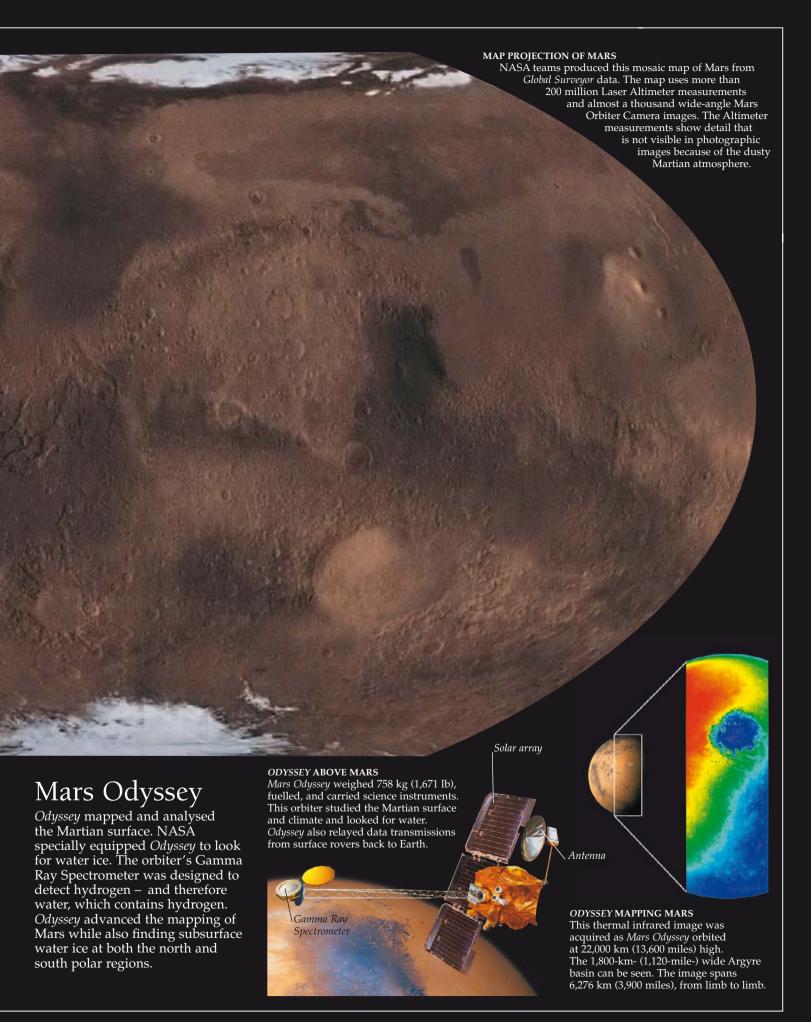
Main engine on propulsion modu<u>le</u>

\Drag flap for flight control

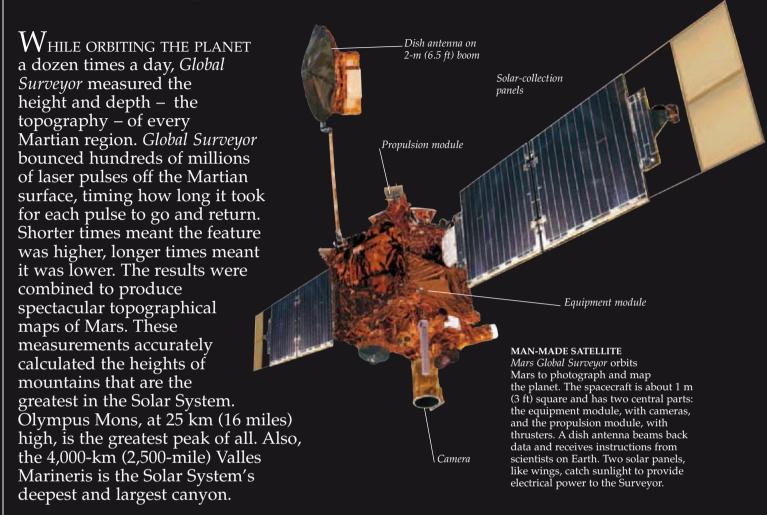
Scientific / instrument payload GLOBAL SURVEYOR'S COMPONENTS Surveyor looks like a flying box with wing-like projections extending from opposite sides. When fully loaded with propellant (fuel), the spacecraft weighed 1,060 kg (2,342 lb). Most of Surveyor's mass lies in the equipment module containing the spacecraft's science payload – electronics and science instruments. The propulsion module houses Surveyor's rocket engines and propellant tanks.

Winglike solar array

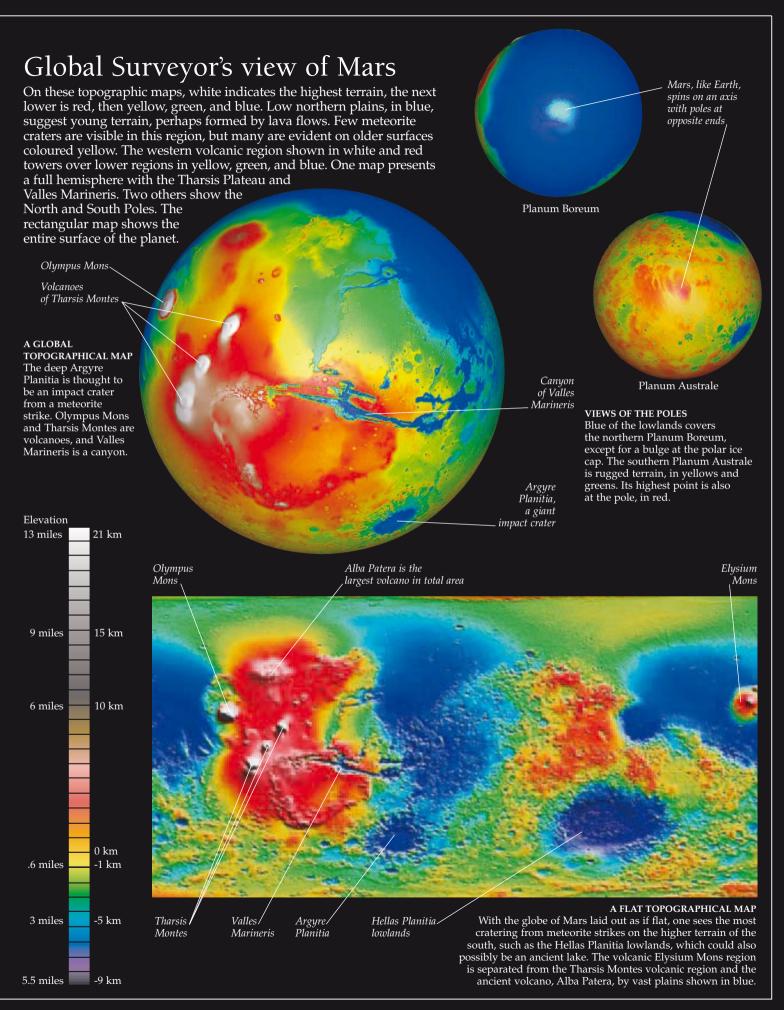
High-gain



Martian highs and lows



OLYMPUS MONS About 400 km (250 miles) below Global Surveyer lies Olympus Mons, which is more than three times higher than Mount Everest. At 624 km (374 miles) in diameter, Olympus Mons has 10 times the volume of Hawaii's Mauna Kea, the largest shield volcano on earth.



Polar ice caps

 ${
m A}$ FTER DISCOVERING the Martian polar ice caps in 1666, astronomers watched them grow larger in winter, and smaller in summer. Observers were sure this was a freezing and melting process. They thought Mars must be like Earth, which has its own icecovered poles. Astronomers in the 19th century mistakenly believed Martian canals were channelling polar water to cities in drier regions. În the late 20th century, space missions showed the polar caps to be encrusted with carbon dioxide ice. The poles can be as cold as -126°C (-195°F). Over millions of years, layer after layer of ice and dust have been deposited on the poles. By drilling through this ice, scientists may someday study the layers and learn about changes in the Martian climate.

SOUTH POLAR CAP

Viking 2 made this image of the South Polar cap in 1977. Permanently frozen, the carbon dioxide ice cap stays about the same size all year. Global Surveyor data suggests a subcap of water ice underlies the cap. This water subcap is not exposed because during Mars's closest approach to the Sun the South Pole tilts away and is in darkness.

SOUTH POLE

North

Polar Cap

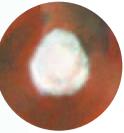
The white area on this geologic map of the South Pole represents carbon dioxide ice deposits on the region called Planum Australe. Blue areas are layered ice deposits – mixtures of soil, dust, frost, and ice. Pink and purple areas are smooth plains, and the dark brown arc is the rim of the Prometheus impact basin.

NORTH POLE OF MARS

This artist's illustration shows the Planum Boreum region, with the North Polar cap in white. There are actually two caps, one permanent and one seasonal. The permanent cap, mainly water ice, is under a layer of carbon dioxide ice. This upper layer grows much larger in winter, then recedes as it melts each summer.



October 1996



January 1997



March 1997

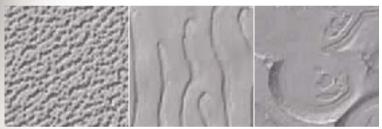
DISAPPEARING ICE CAP

In winter, carbon dioxide in the Martian atmosphere freezes, much of it joining the North Polar cap, which grows larger. The first image – October 1996 on Earth – is early spring on Mars, with the cap at its greatest. Warming temperatures melt the cap, shown smaller in the late-spring middle image, and smallest in summertime. The great ring of dark sand dunes encircling the North Polar cap is now fully exposed.



Layers of ice, patterns of snow

The surface of the North Polar cap resembles a sponge, while the South Polar cap has large troughs and broad mesas. This suggests that the poles have very different climates. The northern cap is warmer because it tilts sunwards when Mars's elliptical orbit takes the planet closest to the Sun. In summer, the colder southern cap melts less than does the northern cap.



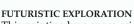
DESIGNS IN SNOW ON MARS

Martian snow patterns take on bizarre forms, and scientists often nickname them. The left image, from the North Polar region, is "Kitchen Sponge" because of its closely spaced pits, which are about 1.7 m (5.5 ft) deep. The wiggly designs, termed "fingerprints", are curved troughs on the South Polar cap. The next pattern, also from the south, is "Swiss Cheese".

CLIFFS OF SOLID ICE
This three-dimensional
representation of the North
Polar cap appears like a great
island of icy cliffs. The image
was constructed by combining
Viking orbiter photographs with
topographic data from Mars
Global Surveyor's Laser Altimeter.



ICE STACKED IN LAYERS
Mars has ice-bound soil and dust
as deep as 3 km (2 miles). Some
layers on this outcrop at the
North Polar cap are 9–30 m
(30–100 ft) thick. A single layer
10 m (33 ft) thick would take
100,000 years to accumulate.



This painting by a space scientist shows future astronauts using equipment to drill into polar ice. These researchers take core samples to study the different layers. In this same way, tree rings, ice cores, and sea-bottom cores are analysed on Earth. Core samples help scientists learn about changes in a planet's climate over great time periods.



Canyons on Mars

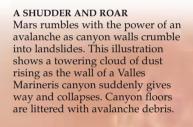
The Solar System's longest canyon network slashes 4,023 km (2,500 miles) from east to west across the surface of Mars. This great system of cracks and rifts is Valles Marineris – 644 km (400 miles) at its widest, and 7 km (4 miles) down at its deepest. These canyons were formed by volcanic stresses on the Tharsis plateau region, where hot lava flowed, cooled, and then cracked. "Marsquakes" also opened the crust of the planet and deepened rifts and valleys. Water might once have flowed through Martian canyons, which now are swept by wind and dust. At the western end of Valles Marineris is Noctis Labyrinthus, a complex pattern of smaller fractures leading in every direction, like a maze – another name for a labyrinth.



(A) Volcanic era



(B) Permafrost exposed



FIRE, ICE, AND LANDSLIDES These paintings show how, many millions of years ago, volcanic action built up the surface of the Tharsis region (A) and formed a bulge. Stress caused fractures - canyons that broke the surface. These Marsquakes exposed layers of underground ice (B) that held the rock and soil together. Over time, the ice melted or evaporated (C), leaving the canyon walls unstable. Great landslides (D) tore down the walls, creating wider chasms - or "chasmas". This cycle of fracturing, evaporation, and landslides - and possible water flow - shaped Valles Marineris and other


Martian canyon systems.



(C) Evaporation and collapse



(D) Canyons and chasms



Craters on Mars

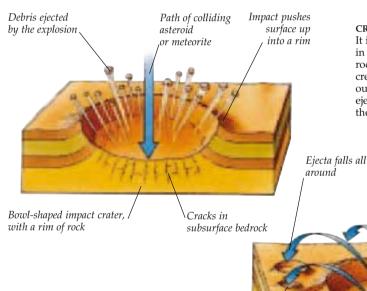
OVER BILLIONS OF YEARS, comets, asteroids, and meteorites have crashed by the thousands onto the Martian surface. From space, the planet looks pocked and scarred. Unlike Earth, Mars does not have the thick, protective atmosphere that burns up most space rocks. They blaze down and blast the Martian surface, creating impact craters

that can be as large as 70 km (44 miles) across. Impact craters have a circular ridge formed partly by debris thrown out in the explosion. As ages pass, craters are worn down by weather. They are scoured by wind, filled with dust, and perhaps eroded by water. Some impact craters, such as Hellas Planitia, the planet's largest, could have become lakes filled with water. Even if a crater is eroded off the surface, the scar of the impact remains below ground.



BIRTH OF A CRATER

This illustration by a space scientist shows the power of an asteroid hitting Mars at 10 km (6 miles) a second. The massive explosion ejects debris into the air, blanketing the surroundings with rock and soil. This "ejecta" sometimes crashes down to make secondary impact craters.



CRATER FORMATION

It is not just the mechanical force of the impact that hurls debris in all directions when an asteroid or meteorite strikes. The space rock hits Mars faster than the speed of sound, so the impact creates enormous explosive energy, a fireball. The energy bursts out as a shock wave of heat, pressure, and mechanical force. This ejects, or throws out, debris that forms a blanketing layer around the crater. The layer is termed an "ejecta blanket".

Secondary craters around from larger ejecta

Debris from slumping of crater wall

Secondary craters are blasted out in various dimensions, depending on the size of the ejecta

> Floor of crater slowly rebounds, forming rings of ridges

Ejecta can fall in rays leading from crater

"Ejecta blanket" covers area around the crater

TIME-WORN CRATER

The rim of this impact crater is worn jagged by wind and weather. Surrounded by smaller, secondary-impact craters, it has rays formed from debris that was ejected by the explosion at first impact. Part of the crater floor has "bounced back" as circular high ground.

Variety of craters

Craters are classified by age, how they formed, or how they were affected by weather. "Rampart craters" have circular rims pushed up by an explosive impact and also lower, more irregularly shaped ramparts, or ridges, in the ejecta blanket surrounding the rim. An "exhumed" crater is a crater that has been partially or completely buried by dust or lava but later uncovered by wind or water action.



SECONDARY CRATERS

This crater cluster in Arabia Terra is over an area about 3 km (2 miles) wide. They could have been formed by the secondary impact of ejecta debris or by the breakup of a meteor as it disintegrated before striking Mars.



rock, soil, and dust, this "exhumed", or uncovered, crater was exposed by erosion. It has a thick mantle of dust, with dark streaks that show where dust has slumped down the crater walls. This crater,






Well-known to astronomers as "Happy Face", this crater was photographed by Mars Global Surveyor. Named Galle Crater, it is on Argyre Planitia, itself one of the largest Martian impact craters. The bluish tones are winter frost.



RAMPART CRATER

When a meteorite slammed into Amazonis Planitia to create this rampart crater, the heat of the impact melted the layer of water ice, rock, and soil beneath the surface. Mud and rocks splashed out beyond the crater's rim and froze into a layered ejecta blanket with ramparts, or low ridges.



A YOUNG CRATER

Termed a "fresh impact crater", this meteorite crater in Arabia Terra shows rays of ejecta that have not yet been worn away by wind or covered with sand. The dark dots are boulders from ejecta debris.

MID-CRATER MOUNTAIN

The centre of Gale Crater has risen over time to become a mountain. It is found in Terra Cimeria, south of Elysium Planitia and near the equator. A space artist pictured Gale Crater in the low light of sunset.

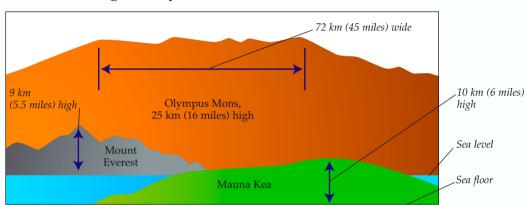


OLYMPUS MONS CALDERA The caldera, or summit crater, of Olympus Mons averages about 80 km (50 miles) across, with walls as deep as 2.8 km (1.75 miles). Calderas are produced when the magma chamber collapses, usually during eruptions. This overhead image is from the *Mars Express*High Resolution Stereo Camera.

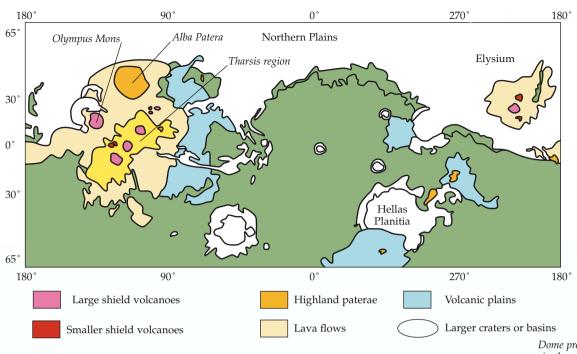
ABOVE EARTH'S GIANTS Earth's highest mountain, Mount Everest in the Himalayas, and largest volcano, Mauna Kea in Hawaii, would be swallowed up in Olympus Mons. This long-extinct volcano, the largest in the Solar System, stands three times higher than airliners fly above Earth.

Volcanoes of Mars

Volcanoes are vents that release melted rock, or magma, from underground. Magma rising through the mantle creates hot areas on the crust. Magma that breaks through the crust becomes lava. After flowing out of a volcano, lava cools and hardens, and is sometimes spread over hundreds of kilometres. Martian volcanoes once spewed out huge quantities of hot gas and water vapour, thickening the atmosphere. Clouds of cooling water vapour may have turned to liquid water, creating seas, lakes, and rivers. Most Martian volcanoes have been inactive for 40–100 million years, but some may have erupted within the past 10 million years – or even within half a million years. Volcanoes are found in three regions: the Tharsis region, Elysium Planitia, and Hellas Planitia.

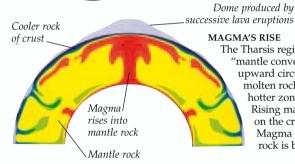






LANDS OF VOLCANISM The main volcanic regions, Tharsis and Elysium, are in yellow. The third, much smaller region of pateras is near Hellas Planitia. Volcanoes termed "patera" – saucer-like, because they are flat - are much older than the volcanoes of Tharsis and Elysium. Alba Patera has the largest base - 1,500 km (930 miles) across - but is less than 7 km (4.3 miles) high. The entire Tharsis region is 4,000 km (2,500 miles) across.





MAGMA'S RISE The Tharsis region was created by 'mantle convection". This is an upward circulation of underground molten rock, or magma, from a hotter zone beneath the mantle. Rising magma creates a hot spot on the crust where lava erupts. Magma here is red; cooler mantle rock is blue, green, and yellow.

FLOW OF FIRE AND WATER

In this painting of early Mars, an artist has imagined a lake at the foot of an erupting volcano. A great plume of ash rises from the cone as molten lava flows towards an inlet. Rock formations were formed by previous lava flows.

Various volcanoes

Some volcanoes erupt in explosions that throw out ash, gases, and rock that build steep slopes, termed "flanks". These slopes may be eroded by weather and cut by new rushes of lava. Other volcanoes steadily release lava that cools into gentle slopes shaped like a flattened dome or a shield. Most Martian volcanoes, like Olympus Mons, are the shield type.

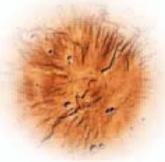


explosive eruptions of porous volcanic ash, which is easily eroded. Later streams of upwelling molten lava cut channels in the cone's sides, impact craters. Ceraunius Tholus is in the northern

CERAUNIUS THOLUS This steep volcanic cone was probably built up by and meteorites pocked it with Tharsis region, between Alba Patera and the three great shield volcanoes of Tharsis Montes.



HELLAS MOUNDS Mounds near Hellas Planitia may have been caused by superheated mud rising explosively to the surface.




TYRRHENA PATERA The shallow, eroded slopes of this patera volcano may be composed of ash deposits instead of repeated lava flows.



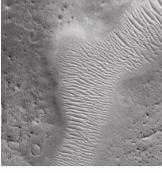
APOLLINARIUS PATERA An initial ash eruption created the steep sides of this volcano. Later, molten lava formed a fan on the south flank.

Dunes on Mars

 ${
m A}$ S FINE, WIND-BLOWN dust rises into the Martian atmosphere, the heavier particles settle to the surface to fill gullies and craters. Some particles pile up into dunes that are shaped and sculpted by the winds. Sand and dust are whipped into amazing, changing forms that are captured in photographs from orbiting spacecraft. Most Martian dunes are dark, composed of ground-up volcanic rock. Their patterns are especially fascinating in spring, when carbon dioxide frost on the dunes begins to melt. Seen from high above, the withdrawing ice creates fantastic designs that cover hundreds of kilometres of surface. Since Martian gravity is only a third of Earth's, dunes can grow twice as high as those on Earth. The largest dunes on Mars surround the northern polar ice field in a great ring 24 m (80 ft) high.



DUNE GULLIES
This Mars Global Surveyor image shows mysterious gullies that stripe the sand dunes of Russell Crater in the southern highlands. How these gullies were formed is unknown. They occur mostly on south-facing slopes.



WIND OR WATER EROSION
In this photo, the floor of southern Auqakuh Vallis – an ancient valley – is covered by ripple-like forms made by the wind. This site, in Arabia Terra, might have been carved out by flowing water that has long since vanished.



SCOURED AND TANGLED Wind-scoured sand dunes in central Herschel Crater were imaged by the Mars Orbiter Camera of *Mars Global Surveyor*. These dunes appear to be cemented solidly into twisted, ribbon-like shapes.



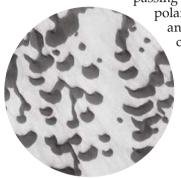
FROST ON THE SAND
This springtime photo shows eroded dunes covered by carbon dioxide frost that is beginning to "sublime" away, or evaporate into the air. Retreating frost often leaves streaks that look like



Polar dunes

The northern polar regions are flat seas of sand swept by the wind, and dunes can take on complex and bizarre geometric patterns. Designs are especially spectacular in regions where prevailing winds change directions with the

passing seasons. Dunes of the south polar regions are much smaller, and are usually found in craters and ravines.



A NORTHERN CHASM

This photo shows crescent-shaped sand dunes in Chasma Boreale, a wide trough in the north polar region. Frost has retreated now, revealing dark-coloured sand. The curved side of each dune is facing the direction in which the wind is blowing. This side is known as the slipface. Sand and dust pile up here until the wind changes direction and forms a different slipface.



FORTUNE-COOKIE DUNES

So named because many resemble Chinese fortune cookies, these north polar dunes have steep slipface slopes that are directed to the upper left. This area was photographed by the *Mars Global Surveyor*.

DIZZYING DUNES

The imaginary astronaut in this artist's picture tramps through sand dunes that the wind has swirled into wavy ripples. The scene was inspired by dune formations in Death Valley, California, which compare to some types of sand dunes on Mars.




Rivers on Mars


Liquid water is needed for life as we know it, but Mars is drier than any desert on Earth. Mars is too cold and its atmosphere is too thin for water to exist except as ice or vapour. Yet scientists believe the planet once had a milder climate, with rivers emptying into lakes and seas. Some Martian landforms could be from a watery era 3,500 million years ago. These landforms include ancient drainage networks that seem cut by flowing water. Also, Mars has deposits of soil and debris normally found at river mouths, and there are flat regions that could have been floors of long-vanished lakes or seas. Martian terrain is often similar to arid regions on Earth, such as Asian deserts that once had their own rushing rivers and streams.



RIVERS FLOW IN NOACHIAN MARS

Muddy floods in ancient Mars would have looked like this artist's rendering of water-filled river channels at Chryse Planitia. Water from melting snow and ice is shown flowing through Kasei Vallis in the background. Layers of sediment would have been deposited and later exposed when the water evaporated or flowed away.






Lost rivers of ancient days

Scientists search for evidence of water on Mars by comparing Earth's dried-up waterways with Martian features. Southwest Asia's long-empty river beds look much like dendritic (branching) channels found on Mars. Other landforms indicating past water on Mars are deposits of sediment seemingly left by enormous floods.



MEANDERING SEDIMENT

Comparisons with sediment formations on Earth suggest that this rockform southeast of Valles Marineris was originally sand deposited in a liquid environment. The sediment's loop shape appears to have been formed by a meandering stream. Sediment hardens over millions of years and turns to "sedimentary" rock. This particular rockform is termed a "meander" and is convincing evidence that water once flowed here.



Water on Mars

Scientists believe water once flowed on Mars, forming rivers and lakes, even causing floods. As the planet cooled billions of years ago, the water evaporated, froze, or sank beneath the surface. Instruments on orbiting spacecraft, such as *Odyssey* and *Mars Express*, have detected hydrogen in the Martian soil. This suggests water ice is near the surface. Hydrogen-rich soil is especially common in volcanic regions, in the canyons of Valles Marineris, and at the poles. Some northern polar soils are estimated to be 50 per cent water. This means 0.5 kg (1 lb) of water would yield 0.25 kg ($\frac{1}{2}$ lb) of water if heated. Further underground, where temperatures are warmer, liquid water might exist. Also, sub-surface mineral salts could dissolve in underground water and keep it from freezing.

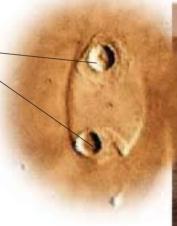


A WATERY PLANET IN NOACHIAN TIMES This painting shows how Mars might have appeared 3.5 billion years ago, partially covered with water. At bottom left is submerged Hellas Planitia. The northerly Utopia Planitia, and Isidis Planitia at left, are part of a great sea. Near its shores stand the Elysium volcanoes; top to bottom: Hecates Tholus, Elysium Mons, and Albur Tholus.

Impact craters

TEARDROP MESA

Landforms on Mars take strange and interesting shapes. This image from the European Space Agency's *Mars Express* orbiter shows a teardrop-shaped mesa – a high, flat-topped formation. Found in Chryse Planitia, it was probably an island, with water flowing past. The double impact craters were caused by later meteorite strikes.



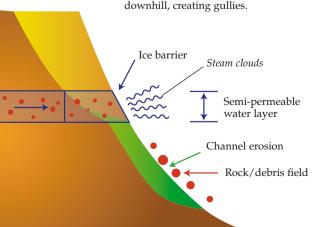
THUNDERING THROUGH A CANYON

In this painting, water gushes down from cliffs, breaking through ravines and filling a valley. This normally dry Martian terrain foams with water that has burst from underground reservoirs and is surging away. Such long-ago floods would have happened in warmer weather, when ice plugs disappeared and briefly unblocked pools of sub-surface water.



FORMING CLIFF GULLIES


Under the Martian surface, near a crater or canyon wall, water might be present along with ice, rock, and soil in a "semi-permeable" layer. If a barrier plug of ice melted and turned to vapour, the water would rush downhill, creating gullies.





HIGHLAND GULLIES

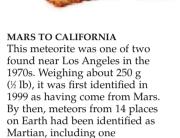
Many gully systems are found high on Martian ridges. Some systems seem recent, with sharply cut features that cross older, wind-scoured surfaces. These recent systems could have been made by meltwater running under a protective covering of snow or by water that burst from underground channels in periods of warmer weather.



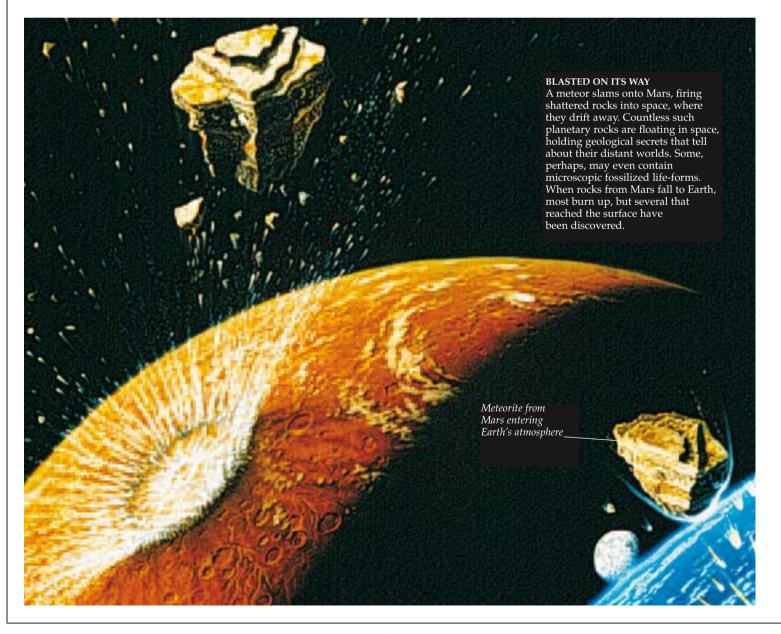
Meteorites from Mars

Scientists have found and closely studied a number of rocks believed to have come to Earth from Mars. Hundreds of millions of years ago, asteroids or comets crashed down on Mars and sent shattered rock flying. The planet's weak gravity allowed some pieces of rock to escape and drift through space.

After many millions of years, a few were captured by Earth's gravity and pulled downwards. They sped through the thick atmosphere as meteors, and many burned up from heat caused by friction. Others survived to hit Earth's surface. These are termed "meteorites" – space rocks that have reached Earth. Meteorites from Mars are found mainly in Antarctica and Africa. At least one Martian meteorite shows signs of having been in liquid water long ago, and some scientists suspect that it may contain tiny fossilized life-forms.



originally found in France in 1815.






A GIANT IN AFRICA

Martian meteorites have been discovered on most continents, especially in Africa. Most meteorites weigh less than 500 g (1 lb). This 25-kg (55-lb) stone (right) from Libya's Sahara Desert is part of the largest known Martian meteorite, which weighs about 95 kg (210 lb). Named Dar al Gani, this meteorite shattered into hundreds of fragments upon impact. The photograph at left shows the Sahara Desert, where the meteorite was found.



Martian rocks in Antarctica

One of the best places on Earth to look for meteorites is the frozen southern continent of Antarctica. To prove Martian origins, geochemists look for microscopic air bubbles in meteorites with exactly the same mixture of gases as the Red Planet's atmosphere.



OLDEST METEORITE

Found in the Allan Hills during the 1984-85 Antarctic summer, this meteorite is cataloged as ALH 84001. In 1994, researchers found it to be 4.5 billion years old, the most ancient Martian meteorite vet known.

EVIDENCE OF LIFE?

of a carbonate formation in ALH 84001 shows worm-like shapes that some scientists believe could be fossilized microbes - microscopic lifeforms. Other scientists disagree, saying they are inorganic mineral formations. Heated debates

This electron microscope image

continue to rage over these unexplained structures.



ice are often found along the edges of glaciers.

A microscopic cross-section of ALH 84001 shows carbonate formations, which contain the controversial worm-like structures. Carbonate structures form in water, suggesting that ALH 84001 was almost certainly exposed to water for a long time.

CARBONATES IN ALH 84001

A FIND ON ANTARCTICA

Every year, in the summer months, international meteorite hunters stage expeditions to Antarctica. This 2001 field team from the Antarctic Search for Meteorites (ANSMET) organization examines a newly discovered space rock. ANSMET is sponsored by the US National Academy of Sciences, NASA, and the Smithsonian Institution.

Is there life on Mars?

Questions about Martian life began when early astronomers thought the planet was much like Earth. Later observers imagined they saw canals and vegetation in their telescopes. A few said Martians might be more advanced than humans. Then orbiters and robotic rovers found Mars to be a frozen desert with no living organisms. Scientists began to look for signs of past life, especially where water once flowed. Their instruments discovered ice, and their studies delved into Martian rocks on the planet and Martian meteorites on Earth. Since microscopic lifeforms exist in Earth's most extreme regions, then micro-organisms might also exist on Mars. The planet has "hot spots" that might be geothermal vents. These, some scientists say, may be among the best places to look for Martian life.

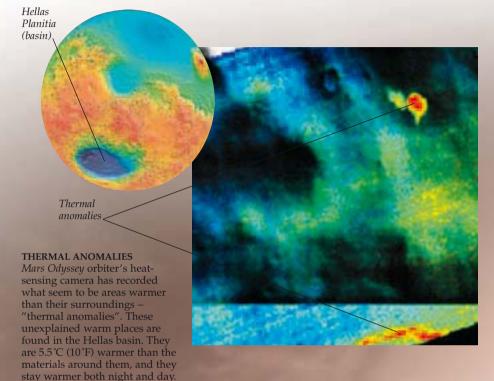
SPOTS ON POLAR ICE These blotches on polar ice in springtime are thought to be caused by frost withdrawing. A few scientists, however, think some of these patterns could be caused by living micro-organisms that change their forms with warmer weather. Bacteria living in Antarctic ice create similar patterns. On Mars some patterns change even in places where frost does not withdraw.


SNOW ALGAE ON EARTH Tiny plant-like organisms called algae thrive in places on Earth where no other living things can exist. Some are in hot springs, where water boils. Others, like this snow algae, Chlamydomonas nivalis, survive in bitterly cold conditions comparable to the Martian environment. Researchers believe such primitive organisms might be found on Mars.

REULL VALLIS GULLIES
The winding channel of Reull
Vallis, imaged by Mars
Express orbiter in 2004,
empties into the Hellas basin.
If water ever flowed through
this canyon, then living
creatures may also have been
here. Fossil micro-organisms
might be present in the soil at
the bottom of the canyon, in
cracked rocks there, or in ice
deposits beneath the surface.




Some researchers insist the key place to look for life on Mars is where "geothermal hot spots" seem to be. These are places with higher ground temperatures than their surroundings. They might be volcanic vents releasing sub-surface warmth. In Earth's Antarctic regions, such vents create chimneys of ice that tower above the snowfields. Inside them, microscopic organisms may find shelter from severe polar weather.





ICY CHIMNEYS

Hollow towers of ice form on the steaming volcanic vents of Mount Erebus, a volcano on Ross Island, Antarctica. Towers built up by the freezing of steam from the vents rise as high as 10 m (33 feet). Volcanic heat keeps inside temperatures at around freezing, so micro-organisms could thrive there, sheltered from fierce winds and cold.



Mars rovers and Martian rocks


NASA LAUNCHED two Mars Exploration Rover spacecraft in mid-2003, each carrying identical rovers. The prime mission of these two "robotic field geologists", as Spirit and Opportunity rovers were described, was to find signs of past water activity. Spirit arrived in Gusev Crater on 4 January 2004. Opportunity landed halfway around the Martian globe on Meridiani Planum on 25 January. Equipment on their Instrument Deployment Devices – robotic arms – drilled rock and took the first-ever microscopic photographs on Mars. Each rover drove thousands of metres around its landing site. The search for evidence of water was a resounding success, particularly with the discovery of minerals that usually form in ground water. Opportunity found sedimentary rock that had been laid down in liquid, probably water. Scientists are gaining confidence that Mars could have once supported life.

ROBOTIC GEOLOGISTS

Spirit and Opportunity are six-wheel-drive rovers with a speed of 300 cm (120 in) a minute. They are 1.6 m (5.2 ft) long, weigh 174 kg (384 lb), and are ideal mobile geological laboratories. The rovers carry panoramic stereo cameras, spectrometers, and a magnetic dust collector. Telecommunications and computer equipment let them operate independently of their landers.


PANORAMA OF EAGLE CRATER

Opportunity rover's stony Martian laboratory is seen in this 360-degree panorama of Eagle Crater, the landing site at Meridiani Planum. Many of the rock outcroppings on the crater's floor and walls were studied and given descriptive names such as "El Capitan" and "Berry Bowl". Opportunity eventually had to find its way out of the crater by carefully climbing over the rim.



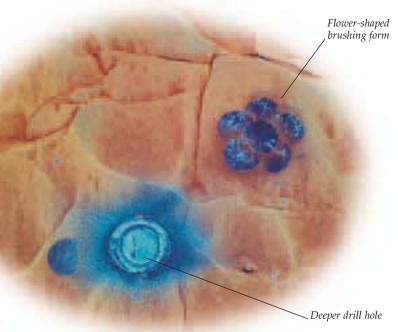
LANDING SITE A DRY SEABED

Opportunity landed on Meridiani Planum,



A ROCK NAMED MAZATZAL

On its 76th day on Mars – sol 76 – *Spirit* approached Mazatzal, the light-toned boulder 2 m (6.6 ft) wide that spans this image. After closely studying data collected by *Spirit*'s instruments, scientists on Earth found indications of past water in this rock. Mazatzal was named after a mountain range in Arizona.



CLOSE-UP VIEW OF MAZATZAL

Spirit's Rock Abrasion Tool (RAT) brushed surface dust from six points on Mazatzal's surface. The brushing created a flower shape that gave room for spectrometer examination. Deeper RAT drilling exposed interior rock for microscopic photographs that showed tiny cracks containing evidence of water's presence long ago.



On its 41st sol, *Opportunity* used the Microscopic Imager to show details of this rock in Eagle Crater. The layers display "cross bedding" features that occur on Earth when sediment is laid down by flowing water. In this crater, the rover found jarosite, a mineral that needs water to take form.

"BERRY BOWL" STONE SHAPES
On sol 42, Opportunity
moved along a rock

Blueberry-like rock formations

outcrop leading from
El Capitan and arrived
at a formation named
"Berry Bowl". About
the size and shape
of blueberries, rock
formations there
appear to have been
deposited in salty
water. The mineral
haematite, which usually
forms in the presence of
water, was found here. NASA

put this image in "false colour" to make the stones look like berries. This is achieved through the use of infrared, green, and violet filters.


Unsuccessful missions

m In 1960, the Soviets launched Marsnick 1, the first probe to Mars. That probe failed, as did the next eight Soviet spacecraft. Their tenth launch achieved orbit, but its lander crashed. The Soviet program ended in 1988 after three successes and 15 flops. The United States of America, on the other hand, launched 16 Mars missions before 2004, with 11 successes. Almost two-thirds of the first 37 Mars missions – including one each by Russia, Japan, and the ESA – failed completely or in part. Some fizzled at launch, while others reached Mars but did not complete their missions. The reasons for many losses are unknown, as is the case with Mars Express, launched by the European Space Agency. Express achieved orbit in 2004, but lost contact with its lander, Beagle 2.



MARS 2 LANDER

The Soviets' Mars 2 descent/lander module was launched in 1971 to study the Martian surface and clouds and measure the magnetic field. When the lander was released on 27 November, the descent system did not work properly, and it crashed. Mars 2 became the first man-made object on the surface of Mars.



MARS 3 SPACECRAFT

The landers of the Soviets' *Mars* 2 and *Mars* 3 failed in late 1971, but both spacecraft went into orbit. For several months, they sent valuable data back to Soviet space centres. The *Mars* 3 orbiter and descent module, shown here, are 4.1 m (13.5 ft) tall and weigh about 4,650 kg (10,250 lb) when filled with fuel. The descent module is at the top, the propulsion system at the bottom. The wings are solar arrays.



PHOBOS 1

The Soviets launched *Phobos 1* and 2 in 1988 to examine the moon Phobos. After a computer error misdirected its solar array away from the Sun, *Phobos 1* lost all power. *Phobos 2* was supposed to come within 50 m (150 ft) of the moon and send down two landers. In the final stage of its mission, communication was lost because of a computer breakdown.

THE PLAN FOR BEAGLE 2


If it had succeeded, *Beagle 2*, the *Mars Express* lander, would have looked like this artist's rendering. The lander is shown safely deployed on Isidis Planitia, at the planned landing site it probably never reached. On 25 December 2003, *Mars Express* entered orbit, and *Beagle 2* began its descent, but contact was lost and never regained.






MARS OBSERVER

The first of a series of NASA missions to study the geoscience and climate of Mars, *Observer* was launched in September 1992. Objectives included analysis of surface material and magnetic fields. Contact was lost in August 1993, three days before orbit was to begin. The spacecraft may still be in Mars orbit or is orbiting the Sun.



MARS CLIMATE ORBITER

Another disappointment, this orbiter was launched by NASA in 1998 to work with the *Mars Polar Lander* (see below), studying weather and atmosphere. Misson controllers accidentally confused inches and feet with metric units in calculating the spacecraft's course. This sent the orbiter on the wrong course, and it burned up in the Martian atmosphere.





MARS POLAR LANDER

Launched by NASA on 3 January 1999, Mars Polar Lander carried two cylinders, seen at bottom. They were designed to penetrate the ground on impact. The mission was to find evidence of water ice and study the atmosphere. On 3 December 2000, the lander was about to descend when it went silent. Scientists desperately tried to re-establish contact, but its fate remains unknown.



Europe's Mars Express

The European Space Agency (ESA) launched its first Mars mission in June 2003. *Mars Express* lifted off from Kazakhstan's Baikonur Cosmodrome on a Russian Soyuz/Fregat launcher. The spacecraft consisted of an orbiter and a lander. The lander, *Beagle 2*, had objectives that included high-resolution photography, mineralogical mapping, and study of the atmosphere. *Beagle 2*

was to study geology and geochemistry, and was equipped to look for evidence of past life. Unfortunately, soon after its release on 19 December 2003, *Beagle 2* stopped sending signals. The lander was presumed lost, but the orbiter's advanced scientific instruments transmitted invaluable data. *Mars Express* orbiter found evidence of water ice

SOYUZ GETS READY

The Soyuz launcher rocket is readied for lift-off at the Baikonur launch pad. Russian space technology was employed by ESA to propel Mars Express towards Mars. During its six-month journey, the spacecraft flew at a velocity of 10,800 km/h (6,710 mph).


and past water activity.



EXPRESS AND BOOSTER
The Soyuz launch rocket has fallen away, and Mars Express is "parked" in orbit around the Earth. Next, the upper-stage Fregat booster rockets – at the bottom of the spacecraft – will fire to send Mars Express on its way to Mars.

IN ORBIT

Mars Express, at right, as it appears with the 40-m (130-ft) antennae booms unfurled. These antennae are for MARSIS (Mars Advanced Radar for Subsurface and Ionosphere Sounding) instruments, which can study the planet's crust as deep as 5 km (3 miles).



DESCENT THROUGH THE ATMOSPHERE

Beagle 2 lander's heat shield glows in this painting of its descent toward Isidis

Planitia. In the actual mission, no signals

were received from Beagle, which was

declared lost.

IN SEARCH OF WATER

MARSIS radar waves penetrate the crust to analyse various types of material. The echoes that bounce back reveal information about the composition of the crust's top level. A prime objective is antenna

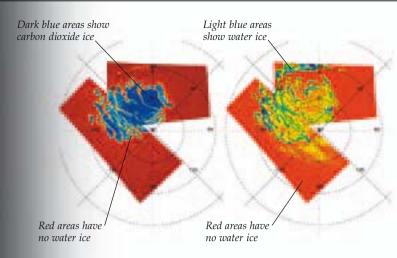
to find liquid water deep inside.

MARSIS antenna boom

Mars crust

Possible water reservoir






Mars in three dimensions

Among the Mars Express mission's most spectacular results are the images transmitted by its High Resolution Stereo Colour Camera (HRSC). This camera produces full-colour, three-dimensional images of objects as small as 2 m (6.5 ft). Perhaps even the missing Beagle lander will one day be spotted by the HRSC.

OMEGA FINDS WATER ICE

In March 2004, the Mars Express OMEGA spectrometer showed carbon dioxide ice, far left, and water ice, near right, at the south polar region. Blue areas on the diagrams indicate a strong ice presence, while red shows lack of ice. All Mars Express instruments are programmed to look for the presence of water – liquid, vapour, or ice.





OMEGA'S VIEW

Three views of the South Polar region show, left, water ice; middle, carbon dioxide ice; and, right, the region as it appears to the eye.



Stereo Colour Camera

Super-

optical system

ALBOR THOLUS

The HRSC reveals wind-blown dust pouring into the caldera of Albor Tholus, a dormant Elysium volcano. Other Mars Express instruments detected the presence of methane gas on the planet. This is possible evidence of ongoing volcanism, which can produce methane.



CRUISING OVER VALLES MARINERIS

Mars Express orbiter's first stereoscopic colour picture of Mars was taken by the HRSC in January 2004. A 1,700-km (1,056-mile) stretch of Valles Marineris is seen from 275 km (170 miles) above the surface.

WATER-SCULPTED FEATURES

Revealing photographs of dry riverbeds, sediments, and eroded features in eastern Valles Marineris are convincing proof that liquid water was abundant in the early history of the planet.

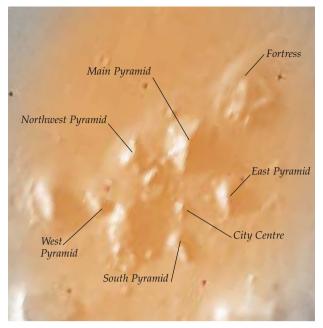
Martian mysteries

Science is constantly probing the many unknowns of Mars – the presence of liquid water, the question of ongoing volcanism, and whether there was or is life on the planet. Some centuries-old mysteries and myths have been answered. There is no intelligent life as we know it, no canals, no seas, no vegetation. Yet some images sent back by satellites have shown puzzling objects on Mars: clusters of pyramids, a sculptured dolphin, an ancient Egyptian queen, and a head with a crown. A few writers insisted these images showed artificial structures made by aliens long ago. Improved high-resolution cameras, however, have revealed that they are natural geological formations. It is the play of light and shadows on these formations that makes them appear like faces, animal forms, and man-made structures.



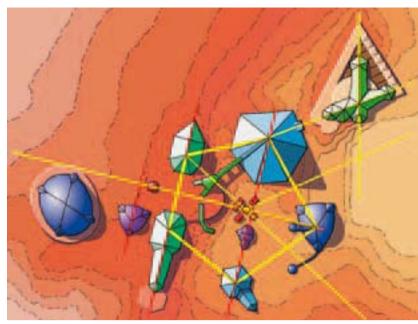
THE "FACE ON MARS"
There is an image among the buttes, knobs, and mesas near western Arabia Terra that is like a human face. Photographed by Viking 1 in 1976, it was considered the possible creation of intelligent beings. The "face" became the subject of talk shows, books, tabloids, and a movie. Then Mars Global Surveyor took a closer look.






A LOST CITY OF PYRAMIDS

A few of the Viking orbiters' 1976 photographs of Martian landforms excited people who pursue mysteries. Some believed that this cluster of mesas and knobs in Cydonia near Acidalia Planitia are the ruined temples, forts, and pyramids of an ancient city. Shown in an image taken by a Viking orbiter, these features are matched in the diagram to the right.



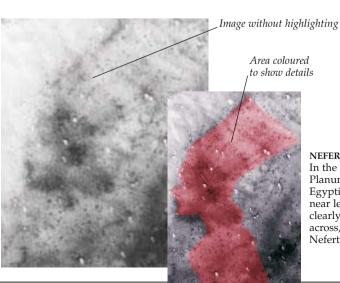
ARTIST'S CONCEPTION OF A CYDONIAN "CITY"

The pyramidal forms in Cydonia are well known to those who pursue Martian "anomalies" – things that are unusual or abnormal. The architect who drew this interpretation linked the tops of five forms, making them corners of a pentagon. Some say this pentagonal layout of the features is the result of an intelligent plan, and that this is a long-abandoned city. The larger pyramidal forms are 1,000 times the size of the greatest ancient pyramids in Egypt.



SIGN OF THE DOLPHIN

Similar to several man-made landforms on Earth, this dolphin-like formation from Cydonia becomes graphically clear when its photographic image is whitened. On Earth, such mysterious ancient forms appear designed to be seen by aircraft or spaceships. On Mars, according to scientists, they are just natural formations.



NEFERTITI ON MARS

In the Phoenicus Lacus region near Syria Planum the shadowy profile of a famous Egyptian queen can be seen. The photo near left is coloured to show it more clearly. The head is 750 m (2,500 ft) across, the hat 1.6 km (1 mile) long. Nefertiti reigned in the 13th century BCE.

Eye

Mouth



Crown

HEAD WITH CROWN

Pictures such as this "Crowned Face", taken by Mars Global Surveyor, are closely studied by enthusiasts who look for unusual images. This feature, which is near Syrtis Major, is 18 km (11 miles) wide. Some viewers who look closely might find more than one "face" looking back.

, Sensors in wings

In coming years, a


NASA Mars orbiter will release a small plane to make a low-level flight over the southern highlands. Plans are in the works for a group of European organizations

and NASA to team up to launch the NetLander mission. In 2008, NASA's *Phoenix* lander will settle down on the North Polar region. The phoenix is a mythical bird that rises from the ashes – in this case from the 1999 loss of *Mars Polar Lander*. International space agencies are also discussing putting up a communications satellite, which their missions could all share. On drawing boards, too, are plans for possible manned flights to Mars and the establishment of permanent bases. NASA may use nuclear power for future Mars bases and rovers, which would give equipment a longer operating life than using solar arrays and batteries.

MARS AEROPLANE


Spectrometers in nose

This unmanned aircraft, named *Eagle*, is part of a program known as ARES – Aerial Regional-scale Environment Survey of Mars. Ares is the Greek name for Mars. After release from an orbiter, the aircraft will fly at a height of nearly 1.5 km (1 mile), powered by a rocket engine. It will follow a 680-km (425-mile) course over the southern highlands as its science instruments send back data. Its wingspan is about 6 m (20 ft).



Manned missions to Mars

Mars swings closest to Earth every two years, when a trip between the two planets requires 180 days. September 2007 offers the next opportunity to launch a manned program to Mars, but is likely to be too soon. NASA is considering the launching of three landers loaded with gear, supplies, and an astronaut-return vehicle. Two years later, two more supply landers would be sent. These would be followed two years after that by a spacecraft with a crew. Manned missions could then be sent every two years.






ASTRONAUT GEOLOGISTS

Even the most sophisticated robotic rovers cannot go where an astronaut can. Future astronauts investigating Martian geology may abseil their way down cliff faces in search of specimens or to study rock formations up close. This artist's rendering shows astronauts scouting an outcrop, which they reached in a rover-type vehicle.

FUTURE SPACECRAFT

Laser-powered stations might one day propel spacecraft throughout the Solar System, as shown in this painting, which was created for NASA. The craft's dish antenna connects with a distant laser beam that provides energy. This spacecraft design is based on NASA studies, but since hardware and technology change rapidly, new space vessels will likely be different from the one pictured here.



ON TO MARS!

This adventure-travel poster was created by enthusiasts who dream of riding a *Mars Express* tourist spacecraft. On Mars, they would explore volcanoes, live in luxurious greenhouses, prospect for asteroids, and even make expeditions to the outer planets.

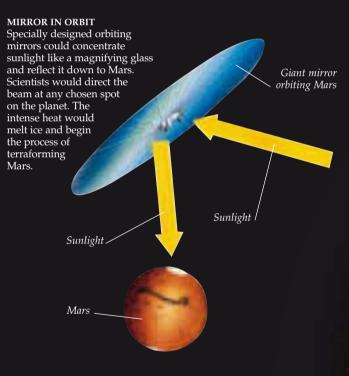
Colonizing Mars

ONCE SPACE AGENCIES ARE ABLE to land spacecraft on Mars and relaunch them safely back to Earth, the next step would be manned missions. Astronaut pioneers would set up small outposts, living on supplies from Earth. They would work to build a safe "Planetary Surface Environment", as space scientists say. Colonization could follow, but permanent communities on Mars would need to be biospheres – places where plants can grow and fresh air is created. Researchers are developing large, airtight enclosures to serve as future biospheres on Mars. Some scientists go further and imagine planetary engineering to make Mars much like our Earth. Known as "terraforming", this would completely change the climate so that future human generations could live and breathe on Mars. Then they would be Martians.



MIRRORS MELT ICE

One concept for terraforming Mars is to put giant mirrors into orbit. They could reflect sunlight onto the planet's surface and melt water ice and carbon dioxide ice. The mirror cluster pictured here is warming up the South Polar region. This process would free gases and vapour in order to thicken and improve the atmosphere.





ENGINEERED CLIMATE CHANGE

Three stages of terraforming are shown in these paintings, starting with a desert. The second stage is a cold, watery environment with a blue sky, indicating denser air. In the third stage, there are green meadows, trees, and ponds. The atmosphere is thick enough to fill the sky with clouds.





Did you know?

FASCINATING FACTS

The great Babylonian astronomers and mathematicians of 2000–1600BCE accurately calculated the positions and movements of the stars and planets. Some of their calculations were preserved on tablets made of clay that hardened and were preserved as long-lasting records.



A Babylonian clay tablet with an algebraic-geometrical calculation

Mars is often the third brightest object in our night sky after the Moon and the planet Venus. At other times, the orbit of Mars takes it so far away that it is much dimmer, like a star.



Viking god Tiu with a bear on a 6th-century plaque

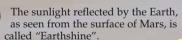
The Vikings of northern Europe worshipped their own fierce god of war. Called Tiu, Vikings honoured him by using his name for a day of the week: Tuesday.

Seen from the Martian surface, the larger moon, Phobos, is only one-twentieth as bright as our own Moon appears to us. The smaller Martian moon, Deimos, is like a star.

Although Mars is little more than half the size of Earth, the Red Planet has the same total land area as Earth. This is because most of Earth's surface is covered with water, while Mars is dry.

Martian winds are much less powerful than winds on Earth because the atmosphere on Mars is so thin. This causes even the strongest winds on Mars, about 133 km (80 mph), to have little force. Winds are usually light, around 10 km (6 miles) an hour.

Many of the large craters on Mars are named after famous scientists, such as Copernicus, Herschel, Huygens, Kepler, Galileo Galilei, and Isaac Newton. Later astronomers honoured with large craters include Schiaparelli and Lowell. Many other people have craters named after them including Orson Welles, producer of the famous "War of the Worlds" radio broadcast.



Phobos and Deimos might be remnants of a larger moon that broke up many millions of years ago. This may have happened when the moon's orbit brought it too close to the planet and the pull of gravity caused it to shatter.

There are places on Mars where radar signals strike the surface and vanish. This is because Martian dust is too thick for signals to get through. Landers avoid these places because they use radar signals to indicate the distance to the ground when they descend.



Chesley Bonestell's painting of snowdrifts in a polar region

So much water ice exists in Martian polar regions that scientists believe it would flood the planet if it melted.

A painting of a Martian moon shattering



QUESTIONS AND ANSWERS

Do the two Martian moons orbit in the same direction?

Yes, but it does not look that way from Mars. Phobos and Deimos seem to go in opposite directions. Phobos orbits the planet three times for every revolution of Mars – a Martian day. Seen from Mars, Phobos rises in the West and sets in the East. Deimos takes three days to complete an orbit, rising in the East and setting in the West.

How often do Mars and Earth come nearest to each other?

On 27 August 2003, Mars made its closest approach to Earth in nearly 60,000 years. The distance between the planets then was approximately 55.7 million km (34.6 million miles). The last time Mars came so close was in 57,617 BCE!

Who named Olympus Mons?

A Italian astronomer Giovanni Schiaparelli gave this shield volcano the name Nix Olympicus – the "Snows of Olympus". It appeared in his telescope as a white area in the orange Martian surface. Schiaparelli named it after Mount Olympus, mythical home of the Greek gods. In 1971, images from *Mariner 9* showed it was a volcano, and NASA scientists renamed it Olympus Mons – Mount Olympus.



Japanese orbiter, Nozomi

Have only the USA and European space programmes sent spacecraft close to Mars in recent years?

No, NASA and the European Space Agency are now joined by the Japanese space programme. The Japanese launched Nozomi in 1998, but the spacecraft ran low on fuel. Unable to complete its objectives, Nozomi passed within 1,000 km (625 miles) of Mars and kept going. The craft was reprogrammed to orbit the Sun.

Did Mars ever have much water?

A There is evidence that Mars had liquid water, water ice, and water vapour until 3.9 billion years ago. One source of vapour could have been hot springs – vents in the Martian surface.

Why search for information about past Martian weather?

A Understanding the past climate of Mars could help scientists discover whether the planet supported life. Part of the mission of NASA's Mars Climate Orbiter, launched in 1998, was to look for clues about past Martian climates and how they changed. The spacecraft unfortunately crashed on its approach.



Climate Orbiter being tested

Mars Mosts

MOST AIMED-AT PLANET

By 2004, 37 missions had been launched at Mars, mostly by the USA and the former Soviet Union. Venus is the second most-targeted planet, with 25 launches.



MOST LIKE EARTH

The Martian day, 24 hours and 39 minutes, is about the same as Earth's 23 hours and 56 minutes; both planets spin on axes with similar tilts – Earth at 23.4 degrees, Mars at 25.2 degrees; and this tilt gives each planet changing seasons as they orbit the Sun.



MARS: HIGHEST AND DEEPEST

The Solar System's highest mountain is Olympus Mons, 25 km (16 miles); its deepest canyon is Valles Marineris, 7 km (4 miles).




CLOSEST MOON

Of the 137 moons in the Solar System, the one with the closest orbit is Phobos, the larger of the two Martian satellites.



THE REDDEST PLANET

Mars is orange-red because a large amount of oxidized iron is in the soil. Oxidized iron can be brown, yellow, orange, or red.



Timeline

Wise men of ancient days observed the heavens and gave meaning and names to what they saw. They passed on their knowledge to philosopher-scientists such as Aristotle and Ptolemy. The works of these men, in turn, were studied by Copernicus and others who developed new ideas. Next, telescopes brought the stars and planets closer, and scientists searched Mars for signs of life. Popular culture turned scientific theory into stories of high adventure, inspiring young people to become astronomers and learn more about their universe, Solar System, and Mars. Science fiction became reality in the 1960s, when an American probe was the first spacecraft to visit the Red Planet.

2000BCE-300BCE ANCIENTS Egyptians call the "wandering star" Har Décher, "The Red One". Later peoples observe the planet the Romans come to call Mars, after their god of war.

4TH-1ST CENTURIES BCE Aristotle studies Mars and considers the cosmos. Hipparchus charts hundreds of stars and several planets.

100-200CE **GEOCENTRISM**

Ptolemy teaches geocentrism - that the planets and Sun revolve around Earth.

1500-1600 HELIOCENTRISM

Copernicus breaks with geocentrism, influencing later astronomers to accept heliocentrism, a Sun-centred system.

1600-1750 MEASURING MARS

Italian astronomer Galileo Galilei (1564-1642) is first to observe Mars through a telescope. Huygens improves telescope design, and believes there could be life on Mars. Astronomers make ever-more precise measurements of Mars.

1726 THE MARTIAN MOONS

In his satirical novel, Gulliver's Travels, Swift describes Mars as having two moons.

1780s HERSCHEL STUDIES MARS

Herschel calculates inclination of Mars's axis of rotation to be approximately 24 degrees; suggests the planet could support life.

1858 SECCHI'S CANALE

Italian astronomer Angelo Secchi (1818–1878) renames Huygens's "Hourglass Sea" as "Atlantic Canale", using the term canal or channel in relation to Mars for the first time.

1877 DISCOVERING THE MOONS Hall observes two tiny moons orbiting Mars. He names them Phobos and Deimos.

1877-1878 NAMES AND CANALS Schiaparelli calls geometric patterns on Mars "canali" meaning "channels". His

description is misinterpreted as meaning artificially made canals. He gives names to much of what he sees.

1880s POPULAR IDEA

The belief that Mars is inhabited becomes the conventional wisdom.

1894-1895 CANALS AND VEGETATION


Lowell builds Arizona observatory and publishes his theory that Mars has canals, liquid water, and vegetation. This is contradicted by Barnard shortly thereafter.

1896 MARTIAN BEINGS

H. G. Wells writes article, Intelligence on Mars believes Martian life has developed parallel to life on Earth.

1897 INTERPLANETARY WARFARE

Martian landings on Earth are popular subjects for authors, and Wells's novel *War of the Worlds*, becomes hugely popular.



Engraving from War of the Worlds

1907 NEW CANAL THEORY

English scientist Alfred Wallace (1823–1913) explains Martian canals as natural features.

1912 BURROUGHS **ON MARS**


Mars adventure, Under the Moons of Mars, starts Burroughs writing Mars stories. With Wells and Lowell, he influences future Mars fiction, radio shows, and film.

1938 TERROR IN A **RADIO-PLAY**

Radio drama of War of the Worlds causes panic in New Jersey.



Angelo Secchi





Percival Lowell



1960 MARSNIK FAILS

Soviet Union launches the probe Marsnik 1 to fly by Mars. It is the first of eight unsuccessful Soviet attempts to reach Mars in the 1960s.

1964 MARINER 4 SUCCEEDS

The USA launches Mariner 3 to fly by Mars, but it fails. Mariner 4 becomes the first spacecraft to fly by Mars, which is shown to be dry and pocked by craters.

1969 MARINERS FLY BY

Mariners 6 and 7 launch and fly successfully past Mars.

1971 FIRST TO ORBIT

Mariner 8 fails, but Mariner 9 becomes the first American spacecraft to orbit another planet.

Illustration of the Mars Exploration Rover

1971-1974 SOVIET DISAPPOINTMENTS

Soviets launch seven more Mars missions, but none is fully successful.

1976 VIKING LANDERS

Viking 1 makes the first successful Mars landing, followed by Viking 2.

1988 MORE DISAPPOINTMENTS

The Soviets' Phobos 1 and 2 fail to operate properly.

1992 USA'S OBSERVER FAILS

USA's Mars Observer is lost.

1996 SURVEYOR AND PATHFINDER

USA launches Global Surveyor. Russia's Mars 96 orbiter and lander fails. USA launches Pathfinder, carrying the first rover.

1997 UNMATCHED SUCCESS

Pathfinder lands on Mars, and Global Surveyor goes into orbit, both triumphs.

1998 JAPAN SENDS FIRST MISSION Japanese launch *Nozomi*, but the mission

fails. USA's Mars Climate Orbiter also fails.

1999 ANOTHER FAILURE

USA's Mars Polar Lander fails.

2001 ODYSSEY MAPS MARS

USA launches 2001 Mars Odyssey, which orbits and maps the planet.



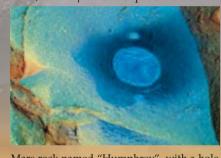
Artist's concept of Mars Express in orbit around Mars

2003 EXPLORATION ROVERS

USA launches two Mars Exploration Rover spacecraft. On 27 August, at 9:46 a.m. GMT, Mars and Earth are the nearest in 59,619 years – 55.8 million km (34.6 million miles) apart. The European Space Agency launches Mars Express, which carries a lander.

2004 TRIUMPH AND LOSS

Rovers are a success. Despite losing the lander, Mars Express orbiter performs well.



Mars rock named "Humphrey", with a hole drilled by Spirit rover.



NATIONAL AIR AND SPACE MUSEUM

The Space Race Gallery at the National Air and Space Museum (NASM) in Washington, D.C., USA, has the largest collection of historic spacecraft in the world. It exhibits rockets used both by the military, and for exploring space. Rockets designed to carry bombs also sent spacecraft and astronauts into space. Visitors can view the spectrum of rocket history, from the first successful liquid propellant rockets to the *Apollo 11* command module.

Places to Visit

LONDON PLANETARIUM Marylebone Road London, NW1 5LR

SCIENCE MUSEUM Exhibition Road South Kensington London, SW7 2DD


ROYAL OBSERVATORY, GREENWICH London, SE10 9NF

ROYAL OBSERVATORY, EDINBURGH Blackford Hill Edinburgh, EH9 3HJ

ARMAGH PLANETARIUM College Hill Armagh, BT61 9DB


Find out more

Our knowledge of Mars is increasing almost as fast as public interest in the planet is growing. Museums, observatories, planetariums, websites, and our schools make learning about Mars an exciting and ever-changing experience. Whether through a telescope or in a museum, the possibilities are all around us for taking a close-up look at Mars and its missions, images, spacecraft, robots, technology, and scientists.



GETTING CLOSER

An observatory is a building built specifically for viewing astrological phenomena. They are usually built on a circular base, and have a revolving dome on top, which contains telescopes of many sizes. The Royal Observatory at Greenwich contains a 71-cm- (28-in-) wide refracting telescope, which is the largest of its kind in the UK, and the seventh largest in the world. Some observatories are open to the public, so that visitors can look up into the skies for themselves.



SIMULATED SKIES

Planetariums aim to recreate the effect of the night sky inside a viewing theatre. Visitors sit in a darkened room and watch a show projected on a screen with an optical projector. Viewers listen to the commentary, while the position and appearance of planets and stars are pointed out. Some planetariums use IMAX technology and virtual reality simulators to give viewers the feeling of lifting off into interplanetary space.

WATCHING MARS

The Best time to view the Red Planet is at opposition, when Mars and the Earth are nearest. This happens every two years – 2005, 2007, etc. – during August or September. A moderately good telescope can see the white polar caps in the north and south. The darker areas of the surface may look greenish. This is caused by the contrast in colour between the dark patches and the brighter areas. The best views of all are every 15 or 17 years, when the closest opposition occurs.



THE FAMILY TELESCOPE

This mirror-lens telescope with a computer-controlled, battery-powered motor drive is a bit complicated for children to operate by themselves, so an adult is present. Mars is a favourite observation target for garden astronomers. It is the only planet where the average astronomer can observe the seasons change. Moderately sized telescopes can see the polar ice caps grow bigger in winter and become smaller in summer.


USEFUL WEBSITES

- Great images from NASA's Mars Global Surveyor: http://mars.jpl.nasa.gov/mgs/
- NASA's archive at the National Space Science Data Center: http://nssdc.gsfc.nasa.gov/planetary/planets/marspage.html
 NASA's guide to making your own 3-D glasses:
- NASA's guide to making your own 3-D glasses: www.nasa.gov/audience/forkids/activities/A_Make_3D_ Glasses.html
- NASAJet Propulsion Laboratory's latest on Mars Exploration Rover Missions:
 Hatta://marsay.org.inl.nasa.com//home/
- http://marsrovers.jpl.nasa.gov/home/
 Information about the National Space Centre, Leicester: http://www.nssc.co.uk/
- European Space Association: www.esa.int
- Regular updates on the exploration of the Red Planet: www.planetary.org.uk
- Exciting newspaper-style site: www.marsdaily.com
- Current news, articles, and images about Mars exploration: www.marsnews.com
- The Mars Society Organisation: www.marssociety.org.uk
- Information about the *Beagle 2* mission: www.beagle2.com
- Planetary Society: www.planetary.org.uk
- Current news on space missions:
- www.rednova.com
- Students for the exploration and development of space: www.seds.org
- History of space exploration: www.solarviews.com
- Current news and articles: www.space.com

MARS THROUGH 3-D GLASSES

Scientists need to wear special 3-D glasses to make better sense of the panoramic images transmitted to Earth from the Mars Exploration Rover mission. Below is a 3-D version of the Rover Opportunity's view of Eagle Crater. Rover tracks are visible in the Martian dust at right. This image, taken by the rover's navigation camera, overlooks the lander's deployed petals.






Glossary

AMAZONIAN AGE The most recent Martian historical period, beginning about 2.5 billion years ago and continuing until today.

ASH Fine-grained material produced by a volcanic eruption and thrown into the atmosphere in a cloud.

ASTEROID Any of the small celestial bodies with orbits between Mars and Jupiter.


ASTRONOMY Generally, the study of the planets and stars, and the laws that govern their movements.



Olympus Mons caldera

BIOSPHERE A natural system that contains all the elements required for life, including rain and warmth and the capacity for producing air that can be breathed.

CALDERA A large depression at the top of a volcano. Volcanic calderas are produced by the collapse of a magma chamber or by an



Ganges Chasma

explosive eruption that removes the upper part of the volcano.

CHASMA A gash in the land's surface, often a deep canyon.

CONE The peak of a volcano, formed by lava pouring down the sides and cooling into steep slopes.

CORE The centre of a planet; the cores of Earth and Mars are mostly iron.

CRATER A depression, usually with a rim, formed by the impact of a meteorite. Also, a depression around the opening or vent of a volcano.

CRUST The outer layer of a planet, above the mantle and core.

DUST DEVIL A twisting updraught of wind that raises dust and soil into a small cyclone and moves across the ground.

EJECTA Material, such as mud or fragmented rock, that is thrown out of an impact crater during its formation.

ELLIPSE The egg-shaped orbit of a planet, moon, or a man-made satellite. The orbits of the planets are ellipses, not circles.

EROSION The wearing away of soil or rock as a result of the action of wind and water.

EXPLOSIVE ERUPTION A violent volcanic eruption that throws debris high into the air. The resulting fast-flowing lava often builds up a steep cone.

FLYBY The flight of a spacecraft, generally termed a probe, which passes a planet without attempting to land or to orbit.

GEOCENTRIC Earth-centred: the theory that the Earth is the centre of the Solar System, and the planets and Sun revolve around the Earth.

HELIOCENTRIC Sun-centred: the theory that the Sun is the centre of the Solar System, and the planets revolve around it.

HESPERIAN AGE The middle period in Martian history, beginning about 3.5 billion years ago and lasting until about 2.5 billion years ago.

HOT SPOT A point on a planet's surface that is warmer than its surroundings and could be heat from a rising plume in the planet's mantle.

ICE TOWERS Frozen formations created by the venting of steam from under the Antarctic surface ice; inside temperatures are warmer than the outside air.

IMPACT CRATER A basin-like depression caused by the crash of an object falling from space; usually surrounded by a rim and by ejecta that lands all around.

JOVIAN PLANET Any one of the four gaseous outer planets: Jupiter, Saturn, Uranus, and Neptune.

LABYRINTHUS An intersecting network of valleys.

LANDER Part of a spacecraft that detaches and lands on a planet.

LAVA Molten rock that flows from underground onto the surface.

LIMB The outer edge, or horizon, of a celestial body, usually as viewed from above the surface.

MAGMA Molten rock within the crust of a planet that can push through to the surface and become lava.

MANTLE The area inside a planet, below the crust and surrounding the core.

METEOR The glow seen when a meteoroid burns in the atmosphere, often termed a shooting star.

METEORITE The part of a meteoroid that survives the fall through a planet's atmosphere and strikes the surface.

METEOROID A small rock in space.

MONS A mountain, often a volcano.

NOACHIAN The first Martian historical period, beginning about 4.5 billion years ago and lasting until about 3.5 billion years ago.

OPPOSITION The relationship when a celestial body passes between another body and the Sun. The Earth and Mars are in opposition when Earth passes between Mars and the Sun, placing Mars on the opposite side of the Earth from the Sun.



Painting of Noctis Labyrinthus

ORBIT The path of a body that is moving around a second body or a point.

ORBITER A spacecraft that orbits a planet.

PATERA A shallow crater, often also a volcano.

PLANITIA Broad lowlands plains.

PLANUM A plateau or high plain.

POLAR HOOD The shroud of clouds that forms over the Martian Northern Polar region in wintertime.

PROBE A spacecraft with a mission to approach a planet but not to land, orbit, or return to Earth.

Above Olympus Mons PROBE A spacecraft with and other spectrom spectrom.

RAMPART CRATER A crater surrounded by sloping ejecta blankets, usually formed by the impact throwing up and melting underground ice; the ice flies out of the crater and creates rampart-like masses around the rim.

REVOLUTION The movement of a planet around the Sun, or of a moon around a planet.

ROTATION The spinning of a planet. One full rotation is a day.

ROVER A robotic machine that travels over the surface of a planet and conducts experiments, or that could transport astronauts from place to place on a planet.

SATELLITE A body that revolves around a larger body; a man-made spacecraft in orbit.

SHIELD VOLCANO A volcano in the shape of a flattened dome and with gradual slopes; formed by underground pressure that lifts the surface and by lava flows.

SECONDARY IMPACT CRATERS


Additional craters formed by the fall of ejecta debris during the creation of an impact crater.

SOLAR SYSTEM

A sun and all the bodies that revolve around it.

SPECTROMETERS Scientific instruments that estimate the absorption and emission of light

and other radiation. By studying the spectrometer's data, scientists can tell what minerals and chemicals are in a planet's rock and soil.



Hellas Planitia



Louros Valles

SPECTROSCOPY The study of how various materials reflect or radiate light as measured by spectrometers.

SURFACE MICROROVER A small robotic machine that can travel over a planet's surface to conduct scientific experiments.

TERRAFORMING The process of changing a planet's climate in order to make it more habitable, and more like Earth.

THOLUS A small-domed mountain or hill, often a volcano.


VALLIS A valley, often winding.

VASTITAS A vast lowland.

VENT The opening in a planet's crust through which volcanic material erupts.

VOLCANO A vent in the planetary surface through which lava, gases, and ash erupt.

WANDERING STARS An ancient name for the planets, which seem to move across the heavens while the "fixed" stars keep the same relative positions in the night sky.



Index

A

Acidalia Planitia 37, 59 Aelita, Queen of Mars 11 Africa 48–49 Alabama 13 Alba Patera 33, 41 Albor Tholus 46, 57 ALH 84001 Meteorite 48-49 Allan Hills 49 Almagest, The 7 Amazonian Age 22–23 Amazonis Planitia 22–23, Antarctic Search for Meteorites 49 Antarctica 48-51 Antoniadi, Eugéne 12 Apollinarius Patera 41 Arabia Terra 22, 39, 42, 58 ARES (Aerial Regionalscale Environment Study of Mars) 60 Ares Vallis 28-29 Argyre Planitia 31, 33, 39 Aristotle 7 Arizona 9, 53, 63 Asteroid Belt 16 Augakuh Vallis 42 Australia 20

В-С

Babylon 6 Baikonur Cosmodrome (Kazakhstan) 56 Barnard, Edward 9 Beagle 2 (ESA) 54, 56-57 "Berry Bowl" 52-53 Biospheres 62–63 Bonestell, Chesley 13 Bradbury, Ray 10 Braun, Wernher von 13 Burroughs, Edgar Rice 11 California 9, 12, 20, 43, 48 Candor Chasma 37 Cape Canaveral 30 Ceraunius Tholus 41 Chasma Boreale 43

Chlamydomonas nivalis (snow algae) 50 Chryse Planitia 20–21, 28, 44, 46 Copernicus, Nicholas 8 "Crowned Face" 59 Cydonia 59

D-G

Death Valley, Calif. 43 Deep Space Network (NASA) 20 Deimos 18, 26-27 Dollfus, Anduin 13 Dolphin feature 59 Eagle (aeroplane) 60 Eagle Crater 52–53 Earth 6, 12, 16-17, 19, 24-25, 33, 38, 40, 42-45, 48-51, 59, 62-63 Egypt 6-7, 58-59 "El Capitan" 52-53 Elysium Mons 33, 46 Elysium Planitia 39-41, 57 England 8 European Space Agency 46, 54, 56 "Face on Mars" 58 Finland 60 Florida 20, 28 France 12–13, 48, 60 Gale Crater 39 Gamma Ray Spectrometer 31 Germany 8, 13, 60 Gordon, Flash 10-11 Gulliver's Travels 26 Gusev Crater 45, 52

H–L

Hall, Angeline Stickney 26–27
Hall, Asaph 26–27
"Happy Face" crater 39
Har Décher 6
Harvard Observatory 27
Hawaii 32, 40
Hecates Tholus 46
Hellas Planitia 25, 33, 38, 40–41, 46, 50–51
Hematite 7
Herschel, William 8

Herschel Crater 42 Hesperia Planum 22 Hesperian Age 22–23 Hipparchus 7 Hourglass Sea 8 Huygens, Christiaan 8 Ice towers 50–51 Instrument Deployment Device 52 Isidis Planitia 46, 54, 56 Italy 9 Ius Chasma 37 Japan 55 Jet Propulsion Laboratory (NASA) 14 Johnson, Lyndon B. 14 Jupiter 6, 16-17 Kasei Valles 44 Kazakhstan 56 Kennedy Space Centre 20, 28 Kepler, Johannes 8 Kuiper, Gerard 12

M

Libya 49

Lick Observatory (Calif.)

Lowell, Percival 9

Lowell Observatory 9

Ma'adim Vallis 45 Mariner missions 14-15, Mariner 4 14–15 Mariners 6 and 7 14-15 Mariner 8 18 Mariner 9 18-19 Mars Atmosphere 20-21, 24-25, 30-31, 34-35, 40–43, 55–57, 60, 62-63 Canal theories 8-9, 11-12,34Canvons 19, 36-37 Colonizing 62–63 Craters 14–15, 22–23, 26, 38–39

Dunes 42-43

Life, Search for 14,

Meteorites 22–23,

38-39, 48-49

15-16, 48-53, 56

Moons 18, 26-27, 54

Rivers 44-45 Rocks 28-29, 48-49, 60-61 Volcanoes 18-19, 22-23, 32-33, 40-41, 46, 57, 62-63 Water, Water Ice 22-23, 24-25, 46-47, 50-57, 62-63 Mars Attacks 11 Mars Climate Orbiter 55 Mars Exploration Programme (NASA) 60 Mars Exploration rovers 52-53, 60-61 Mars Express High-Resolution Stereo Camera 40, 57 Mars Express mission (ESA) 30, 40, 46-47, 54, 56-57 Mars Express orbiter 56-57 Mars Global Surveyor 30-34, 39, 42, 58-59 Marshall Space Flight Centre (NASA) 13 MARSIS (Mars Advanced Radar for Subsurface and Ionic Sounding Instruments) 56 Marsnick missions (Soviet) 54 Mars Observer 55 Mars Odyssey 28-31, 46–47, 51 Mars Orbiter Camera 27. 31, 42-43, 58 Mars Orbiter Laser Altimeter 30-31, 47 Mars Pathfinder 28-30 Mars Polar Lander 55, 60 Mars Science Laboratory (NASA) 60 Mauna Kea 32, 40 Mazatzal 53 Melas Chasma 37 Mercury 6, 16-17 Meridiani Planum 52

Mysteries 58-59

57, 60, 62-63

Polar regions 19, 24-25,

33-35, 42-43, 46-47,

Meteorological Institute (Finland) 60 Meudon Observatory, Paris 12 Microscopic Imager 53 "Ming the Merciless" 11 Mission to Mars 11 Moon 6, 13 Mount Erebus, Antarctica 51 Mount Everest 32, 40 Mount Olympus 19

N-P

National Air and Space Administration (NASA) 13-15, 19, 28-31, 52, 60-63 Nefertiti profile 59 Neptune 16-17 Netherlands, The 8, 12 NetLander 60 Nirgal 6 Nirgal Valles 19 Noachian Age 22-23, 24, Noachis Terra 22 Noctis Labyrinthus 25, 36-37 North Africa 49 Nozomi orbiter (Japan) Olympus Mons 19, 32-33, 40-41 OMEGA Spectrometer 57 Ophir Chasma 37 Opportunity rover 52-53 Palomar Observatory 12 Phobos 18, 26–27, 54, 63 Phobos 1 & 2 (probes) 54 Phoenicus Lacus 59 Phoenix lander 60 Pickering, William H. 14 "Planetary Surface Environment" 62 Planum Australe 33-34 Planum Boreum 33-34 Pluto 16-17 Poland 8 Prometheus impact basin Ptolemy, Claudius 6-8

Reull Vallis 50 Rock Abrasion Tool 53 Rome 6-7 Romulus and Remus 7 Ross Island, Antarctica 51 Russell Crater 42 Sahara Desert 49 Saturn 6, 16-17 Schiaparelli, Giovanni 9 Schiaparelli Crater 22 Silvanus 7 Sojourner rover 28-29 Sojourner Truth 29 Solar System 6, 16-17, 32, Southern Highlands 60 Soviets (Union of Soviet Socialist Republics) 18, Soyuz/Fregat launcher

Spirit rover 52–53 Stickney Crater 27 Sun 6, 16–17, 54 Swift, Jonathan 26 Syria Planum 59 Syrtis Major 59

T-Z

Terra Cimeria 39 Terraforming 62-63 Tharsis Region 23, 33, 36–37, 40–41, 46, 63 Twin Peaks 28 Tyrrhena Patera 41 United States Naval Observatory (Washington, D.C.) 26 - 27Utopia Planitia 46 Valles Marineris 19, 25, 32-33, 36-37, 45-47, 57 Venus 6, 14, 16-17 Viking missions 20-21, 30, 59 Viking 1 and 2 20-21, 34 War of the Worlds 10 Welles, Orson 10 Wells, H. G. 10 Yemen 45

Acknowledgments

Media Projects, Inc. and DK Publishing, Inc., offer grateful thanks to: Tony Reichhardt of Smithsonian Air & Space Magazine; Dr. Robert H. van Ghent of the Institute of Mathematics and Natural Sciences in Utrecht, The Netherlands; Ron Miller; Kees Veenenbos; Dr. William K. Hartmann and Kathleen Komarek of the Planetary Science Institute, Tucson, Arizona; and Jennifer Seitz of NASA.

Photography and Art Credits (t=top; b=bottom; l=left; r=right; c=centre;

a=above)
Bantam Books, a division of Random House,
Inc.: 10tr. British Astronomical Association,
Mars Section: 12tr. James Burmester: 17c, 18tr,
22tr, 27c, 30br, 40c, 41t, 46bl. Ben Bussey: 49bl.
Courtesy of the Archives, California Institute
of Technology: 12bl. California Space
Institute: 49cr, 49br, 55tl. Stanimir
Metchev/Caltech Department of Astronomy:
12br. Michael Carroll Art: 63tr; Michael
Carroll/Space Science Institute: 36cr. ©
CORBIS: 8ca, 66b; © Alinari Archives/CORBIS:
7bl; © Paul Almasy/CORBIS: 8tr, © Richard
Berenholtz/CORBIS: 68b; ©
Bettmann/CORBIS: 2dl, 2br, 7tr, 7br, 8l, 9cl, 10c,
10bl, 10br, 26tr, 66cr, 66cl; © James P.
Blair/CORBIS: 68tl; © Geoffrey
Clements/CORBIS: 7ca, © Werner
Forman/CORBIS: 7ca, © ROBERT
GALBRAITH/Reuters/Corbis: 69cr;

© Hulton-Deutsch Collection/CORBIS: 8cb, 10cl; © David Lees/CORBIS: 64cl; © Gianni Dagli Orti/CORBIS: 7tl; © Gabe Palmer/CORBIS: 69cl; © Enzo & Paolo Ragazzini/CORBIS: 6b; © NASA/Roger Ressmeyer/CORBIS: 23cr; © Bill Ross/CORBIS: 68c; © Joseph Sohm, ChromoSohm Inc./CORBIS: 63tl; © CORBIS SYGMA: 11cl; © Underwood & Underwood/CORBIS: 11tr, 11cr. Brian Duval, courtesy Lynn Rothschild: 4cr, 50cb. A Princess of Mars cover art courtesy of Edgar Rice Burroughs, Inc. Trademarks John Carter of Mars TM and Barsoom TM Owned by Edgar Rice Burroughs, Inc. and Used by Permission: 11tl. **Copyright ESA**: 54br, 56cl, 56cr, 56bl, 56br, 57 All, 70tl, 71tr; ESA 2001, Illustration by Medialab: 24tl, 56tr; ESA-D Ducros: 67tr; ESA/DLR/FU Berlin (G. Neukum): 40tl, 50bl. Eugène Antoniadi, la planète Mars: 12tc. Ken Fair/Electricolive.com: 62tl. Robert Fiertek: 59tr. Martyn Fogg: 62cl. Courtesy Calvin J. Hamilton www.solarviews.com: 14c, 25tcl, 25tc, 25tr, 41cr, 41clb, 41bl, 41bc, 41br, 45cl. © David A. Hardy/www.astroart.org, from FUTURES by David A Hardy & Patrick Moore: 63b Paintings © Dr. William K. Hartmann, Planetary Science Institute, Tucson, A.Z.: 23t, 35br, 36b, 38tl, 43tr. Photograph courtesy Dr. William K. Hartmann, Planetary Science Institute, Tucson, A.Z.: 25cl. Copyright 1998 ISAS. Create by Yasushi YOSHIDA: 55tr, 65t.

Adrian Lark, www.mars3d.com: 4clb, 33tra, 33trb, 33c. David Lauterbach, www.lightworld.net: 62b. Los Alamos National Laboratory: 47tl. Courtesy of the Lowell Observatory: 9bl, 9cr. Lunar and Planetary Institute: 34bl. Photo courtesy of Lunar Planetary Library: 12ca, 45cr. Teemu Mäkinen/Finnish Meteorological Institute: 60cl. Courtesy Marilynn Flynn: 25br, 27br. Walter Meyers,

"Meteorite Hills" 49

www.arcadiastreet.com/cgvistas: 26b. Courtesy Ron Miller, copyright Bonestell Space Art: 13cl, 13b, 64cr. Paintings by Ron Miller: 4bl, 11b, 41cl, 42b, 44b, 46cr, 51b, 52t, 64br, 65bl, 70br. Photograph courtesy Ron Miller: 51tr. Mount Erebus Volcano Observatory, N.M. Tech.: 51cl. Musée de l'air et de l'espace: 13tr. NASA: 9t, 18cl, 18bl, 19tl, 19tl, 19c, 19br, 19bl, 25cr, 28cr, 29tr, 35t, 37c, 45tl, 46cl, 49cl, 60cr, 61tr, 61b, 66 background, 69b, 71tl, 71c; NASA GSFC: 14c, 14cb, 14br, 15bl, 15br, 35ca, 55c, 66tr, 71b; NASA JPL: 2tc, 2tr, 4br, 14tl, 15tr, 20tl, 20cl, 20lb, 20c, 23c, 28t, 28cl, 28b, 29c, 31c, 31b, 31br, 32, 33b, 47, 48tl, 49cr, 51ct, 55br, 60b, 65cr, 67cr, 70cl; NASA JPL: 1, 52c, 67b; NASA/JPL/Malin Space Science Systems: 2cl, 4tr, 27cl, 34cl, 35cb, 35cr, 39tr, 39cla, 39cl, 39ca, 39c, 42tc, 42tr, 42c, 42cr, 43tl, 43c, 45tr, 46br, 50ca, 50tr, 58tr, 58b, 59tl, 59cr; NASA Kennedy Space Centre: 14bl, 30bl; NASA / Langley Research Centre: 14dl, Nasa/Marshall Space Flight Centre: 13tl;

MSSS/JPL/NASA Artwork by JP Levasseur: 59bl; MSSS/JPL/NASA Taken from Metaresearch.org: 59cl; National Space Science Data Centre/NASA: 4tl, 54tr, 54bl, 61c. National Oceanic and Atmospheric Administration/Department of Commerce: 4lca, 25bl. © A. Tayfun Oner: 26lb, 26la Sahara Met: 49tl; Photograph by R. Pelisson, SaharaMet: 49tl; Photograph by R. Pelisson, SaharaMet: 49tl; Science Photo Library: 8br. Don Davis for SETI Institute: 48b. University of California/Lick Observatory: 9br. Courtesy USGS: 37tr; USGS/Photo Researchers, Inc.: 16bl. Geoff Chester, courtesy U.S. Naval Observatory Library: 27tl, 27tc, 27tr. Kees Veenenbos www.space4case.com The Netherlands, data: The MOLA science team: 3, 22b, 24b, 34cr, 37tl, 37br, 39b, 40b, 44tr, 64–65 background, 68–69 background, 70–71 background; Kees Veenenbos/NASA: 2c, 22c, 46tl.

Cover Credits:

Julian Baum: cover tr. Ben Bussey: back cover bc. California Space Institute: cover tl. © CORBIS: back cover tl. Adrian Lark, www.mars3d.com: back cover tr. Courtesy of the Lowell Observatory: back cover bl. Painting by Ron Miller: back cover cr. Nasa JPL: Cover tla, back cover cr. NASA / SCIENCE PHOTO LIBRARY: cover ca. National Oceanic and Atmospheric Administration/Department of Commerce: back cover br.