North America









North America







VISIT US AT www.abdopub.com

Published by Buddy Books, an imprint of ABDO Publishing Company, 4940 Viking Drive, Edina, Minnesota 55435. Copyright © 2003 by Abdo Consulting Group, Inc. International copyrights reserved in all countries. No part of this book may be reproduced in any form without written permission from the publisher.

Printed in the United States.

Edited by: Christy DeVillier Contributing Editors: Matt Ray, Michael P. Goecke Graphic Design: M. Hosley Image Research: Deborah Coldiron Photographs: Corbis, Corel, Eyewire, Getty Images, Minden Pictures, Photodisc

Library of Congress Cataloging-in-Publication Data

Striveildi, Cheryl, 1971Continents. North America / Cheryl Striveildi.
p. cm.
Includes index.
Summary: A brief introduction to the geography and various regions of North America.
ISBN 1-57765-963-5
1. North America—Juvenile literature. [1. North America.] I. Title: North America. II. Title.

E38.5 .S77 2003 917—dc21

2002074660


Table of Contents

Seven Continents	.4
Where Is North America?	
Countries	.8
Cold Tundra	10
Dry Deserts	14
Tropical Places	18
Tall Moun <mark>tains</mark>	22
Great Lakes	26
Visiting North America	28
Fun Facts On North America	30
Important Words	.31
Web Sites	.31
Index	32

Seven Continents

Water covers most of the earth. Land covers the rest. The earth has seven main land areas, or **continents**. The seven continents are:





North America is the third-largest **continent**. Its land covers about 9,450,000 square miles (24,474,000 sq km).

North America has many kinds of land. There are dry deserts, cold **tundra**, and rain forests. This continent also has beautiful mountains and lakes. The natural beauty of North America makes it a special place.

Where Is North America?

The **equator** is an imaginary line. It divides the earth into two halves. The top half is the Northern Hemisphere. North America is in the Northern Hemisphere.

West of North America is the Pacific Ocean. The Atlantic Ocean is east of North America. The Arctic Ocean lies north of North America.

A narrow strip of land joins North America to South America. This piece of land is called an **isthmus**.

Greenland is an **island** in the Atlantic Ocean. It is also part of North America.

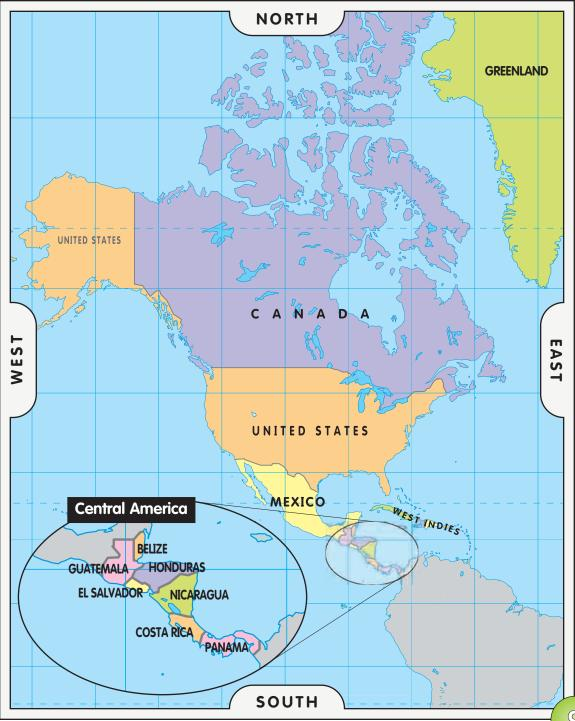


Countries

There are 23 countries in North America. Canada is the biggest North American country. The country with the most people is the United States. Most people in Canada and the United States speak English.

Thirteen countries are on **islands** in the Caribbean Sea. Together, these islands are called the West Indies. Spanish is a common language there.

Spanish is common in Mexico and Central America, too. Seven countries make up Central America. They are on the south end of North America's mainland.



Cold Tundra


Greenland and parts of Canada and Alaska are in the Arctic. The Arctic is the cold area around the North Pole. Arctic winters are long and very cold.

The ground stays mostly frozen in the Arctic. This land is called **tundra**. The tundra has no trees. Some tundra plants




are arctic moss, bearberry, and pasque flowers.

A polar bear among bearberry plants.




Many animals can live in the Arctic. A few of them are polar bears, seals, and walruses.

Few people besides the Inuit live in this cold land. The Inuit lived in Canada and Alaska before anyone else.



Greenland


Greenland's true name is Kalaallit Nunaat. It is the biggest **island** in the world. Ice covers most of this island. Only about 55,000 people live there. Most of these people live on Greenland's coast.



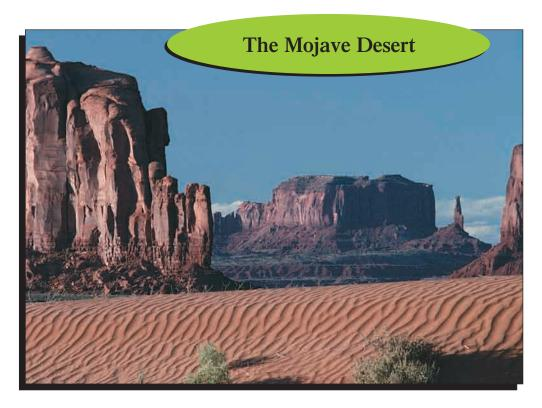



Deserts are very dry places. Deserts get less than 10 inches (25 cm) of rain each year. There are deserts in southwestern United States and in Mexico. There are four main desert areas:

- Great Basin
- Sonoran
- Mojave
- Chihuahuan



The Mojave is the smallest North American desert. The Mojave is the driest, too. It can get very hot in the Mojave Desert. But not all deserts are hot. The Great Basin Desert is a cold desert. It snows there.





Joshua trees, cacti, and wildflowers grow in North America's deserts. Bighorn sheep, coyotes, snakes, scorpions, armadillos, and tortoises live there, too. Tortoises are turtles that live on land.




Rain forests get over 80 inches (2 m) of rain each year. These forests are warm and wet, or **tropical**. Central America has many tropical rain forests.





Many kinds of animals live in Central America's rain forests. There are monkeys, quetzals, and sloths. Quetzals are green and red birds. They eat avocados and other fruits. Sloths are slow-moving animals. They hang upside down in trees and eat leaves and fruit.



Another **tropical** place is the Florida Everglades. It is a big, swampy grassland in southeastern United States. Alligators, bobcats, pelicans, and many other animals live there.


Alligators (above) and pelicans (below) live in the Florida Everglades.




Tall Mountains

Western North America has many mountain ranges. These mountains stretch from Alaska to Central America. Twenty mountain ranges make up the Rocky Mountains. The Rocky Mountains are about 3,000 miles (4,800 km) long.

Mount McKinley is a mountain of the Alaska Range. It is in Alaska. The top of Mount McKinley is the highest point in North America. It is 20,320 feet (6,194 m) high. Denali is another name for Mount McKinley. It means the Great One.



The oldest mountains in North America are the Appalachians. These mountains are about half as tall as the Rocky Mountains. They are in eastern North America. The Appalachians begin in Canada and end in Alabama. Alabama is in the United States's southeast.



America's Breadbasket



Flat lands are called plains. The plains of the United States are good for farming. Some people call this land America's Breadbasket. Farmers grow wheat, corn, soybeans, and other crops. People also raise cattle and sheep on the plains.



Lake Superior is the biggest freshwater lake in the world. It is one of the five Great Lakes in North America. The other four Great Lakes are:

- Lake Erie
- Lake Huron
- Lake Michigan
- Lake Ontario

Ships can sail from the Great Lakes to the Atlantic Ocean. These ships bring goods to other parts of the world.

There are about 35,000 islands in the Great Lakes.

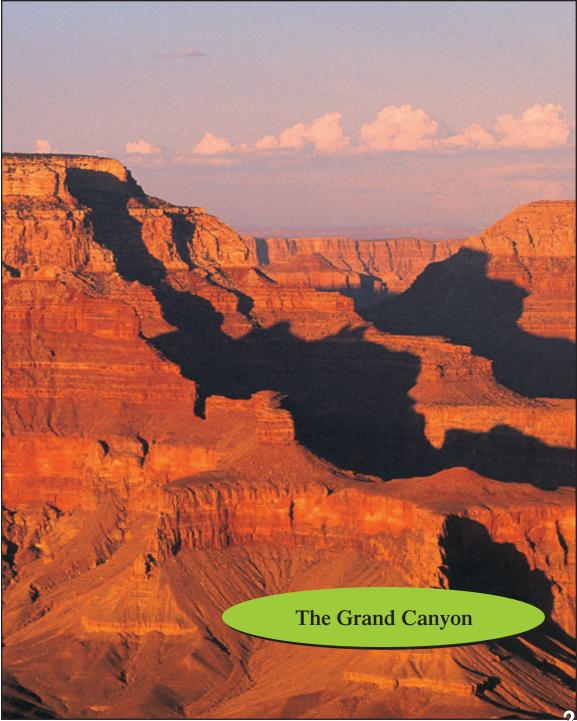
Chicago is a city on Lake Michigan.

visiting North America

The Grand Canyon is in the United States. It is in the southwestern state of Arizona.

A canyon is a deep valley. The Grand Canyon is one mile (1,609 m) deep. It is 18 miles (29 km) wide and 275 miles (443 km) long. At the bottom of the canyon is the Colorado River.

Many people visit the Grand Canyon each year. They enjoy the wilderness in and around the canyon. The Grand Canyon is a beautiful part of North America.



North America

North America is the third-largest continent.

- Mount McKinley is the highest point in North America.
- More than 400 million people live in North America.
- Lake Superior is the largest North American lake.
- 🕷 Canada is the largest country in North America.
- North America's lowest point is in Death Valley, California.
- North America's Grand Canyon is the biggest canyon in the world.

continent one of the earth's seven main land areas.

equator an imaginary line around the earth. It divides the earth into two halves.

island land that has water on all sides.

isthmus a narrow strip of land that joins two larger land areas.

mainland the main part of a continent.

tropical weather that is warm and wet.

tundra flat land with no trees in the far north.

Web Sites

Would you like to learn more about North America? Please visit ABDO Publishing Company on the World Wide Web to find web site links about North America. These links are routinely monitored and updated to provide the most current information available.

www.abdopub.com

Index

Alabama 24
Alaska
alligators 20, 21
America's Breadbasket 25
Appalachian Mountains 24
Arctic 10, 11
Arctic Ocean 6, 7
Arizona
armadillos 17
Atlantic Ocean 6, 7, 26
bearberry 10
bighorn sheep 17
bobcats 20
cactus 17
Canada 8, 9, 10, 11, 24, 30
Caribbean Sea 8
Central America 8, 9, 18, 19, 22
Chicago 27
Chicago 27 Chihuahuan Desert 14
Chicago
Chicago27Chihuahuan Desert14Colorado River28corn25
Chicago27Chihuahuan Desert14Colorado River28corn25coyotes17
Chicago27Chihuahuan Desert14Colorado River28corn25coyotes17Death Valley, California30
Chicago27Chihuahuan Desert14Colorado River28corn25coyotes17Death Valley, California30Denali23
Chicago27Chihuahuan Desert14Colorado River28corn25coyotes17Death Valley, California30Denali23equator6, 7
Chicago27Chihuahuan Desert14Colorado River28corn25coyotes17Death Valley, California30Denali23equator6, 7Florida Everglades20, 21
Chicago 27 Chihuahuan Desert 14 Colorado River 28 corn 25 coyotes 17 Death Valley, California 30 Denali 23 equator 6, 7 Florida Everglades 20, 21 Grand Canyon 28, 29, 30
Chicago 27 Chihuahuan Desert 14 Colorado River 28 corn 25 coyotes 17 Death Valley, California 30 Denali 23 equator 6, 7 Florida Everglades 20, 21 Grand Canyon 28, 29, 30 Great Basin Desert 14, 16
Chicago 27 Chihuahuan Desert 14 Colorado River 28 corn 25 coyotes 17 Death Valley, California 30 Denali 23 equator 6, 7 Florida Everglades 20, 21 Grand Canyon 28, 29, 30 Greenland 6, 7, 10, 13
Chicago 27 Chihuahuan Desert 14 Colorado River 28 corn 25 coyotes 17 Death Valley, California 30 Denali 23 equator 6, 7 Florida Everglades 20, 21 Grand Canyon 28, 29, 30 Great Basin Desert 14, 16