



Marbled Polecat (Vormela peregusna)

**Size:** Body length, 27 - 38 cm (10.6 - 15.0 inches); tail, 12 - 22 cm (4.7 - 8.7 inches) **Weight:** 260 - 520 g (9.17 - 18.34 oz) **Habitat:** Prefers dry, open spaces, but also lives in

bushes and forest edges of semi-arid areas Surviving number: Unknown



Photographed by Ahmet KARATAŞ

### WILDLIFE AS CANON SEES IT

Smells like trouble. When the marbled polecat is threatened, it throws its head back, displays its coloring and emits a noxious defensive odor. And if that doesn't have the desired effect, it plays dead. The elusive hunter employs offensive strategies as well, such as approaching and attacking from the side. With the help of these techniques, it can overcome prey larger than itself

during its forays at dusk, dawn and throughout the night. But as its steppe habitat shrinks in Europe and Asia, the polecat may be facing more trouble than it can handle.

As Canon sees it, images have the power to raise awareness of the threats facing endangered species and the natural environment, helping us make the world a better place.





### NATIONAL GEOGRAPHIC

When there is the potential for violence, crowds can have a calming influence.

page 134



Olivia Rowe keeps pigeons. Her sisters prefer horses and sheep. They are the great-granddaughters of Garrison Keillor's Aunt Josephine.

### February 2014

### 28 Secrets of the Brain

"It'll take me a moment to locate your brain," the scientist says. With new technologies, he's able to shed light on life's great unsolved mystery: how the human mind really works.

By Carl Zimmer Photographs by Robert Clark

### **There's No Place Like Home**

When a man lives in one place for most of his life, he doesn't need GPS. He is guided by memories of boyhood bike rides, the ever present Mississippi, and the undeniable power of rhubarb.

By Garrison Keillor Photographs by Erika Larsen

### 84 Brunelleschi's Dome

How did a hot-tempered goldsmith create the miraculous edifice in Florence? By Tom Mueller Photographs by Dave Yoder

**Special Poster: The Cathedral of Florence and Redefining the Dome** 

### 96 Gold Fever in the Yukon

Prospectors invade Canada's great wilderness.

By Tom Clynes Photographs by Paul Nicklen

### 120 Karma of the Crowd

Millions of pilgrims flock to a Hindu gathering in India—and find inner peace in numbers.

By Laura Spinney Photographs by Alex Webb

### February 2014

4 Editor's Note

6 Letters

**8** Survival Guide

10 VISIONS >

16 Your Shot

**NEXT** 

18

**An Elephant Never Runs Out** 

The mammal's six sets of chompers are enough for a lifetime of chewing.

Rooftop Tsunami Refuge

It will be built atop a new school in Westport, Washington.

The Benefit of Pruney Digits

The ridges could have helped ancient humans catch fish or clamber over slick rocks.

Fly Like an Owl

A barn owl barely flaps. Engineers aim to mimic its wings to make quieter aircraft.

**Quinoa Conquers the World** 

The high-protein Andean seed could help fight hunger—if we can grow enough of it.

The 50-Million-Year-Old Bird

A newly discovered fossil is thought to be a cousin of the hummingbird and the swift.

**Why Women Remember Faces** 

They're better scanners than men.

136

138

NG Connect The Moment Found



**On the Cover** The colorized fibers connect different regions of the brain. Magnetic resonance image by Van Wedeen and L. L. Wald, Martinos Center for Biomedical Imaging, Human Connectome Project

**Subscriptions** For subscriptions, gift memberships, or changes of address, contact Customer Service at *ngmservice.com* or call 1-800-NGS-LINE (647-5463). Outside the U.S. and Canada please call +1-813-979-6845.

Contributions to the National Geographic Society are tax deductible under Section 501(c)(3) of the U.S. tax code. Copyright © 2014 National Geographic Society

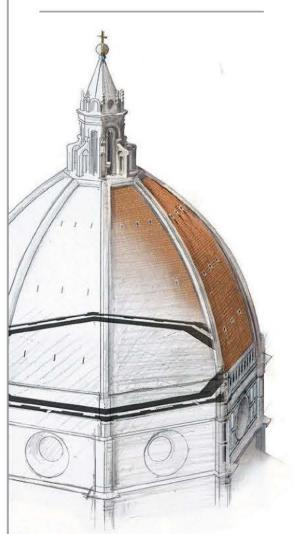
All rights reserved. National Geographic and Yellow Border: Registered Trademarks ® Marcas Registradas. National Geographic assumes no responsibility for unsolicited materials. Printed in U.S.A.



National Geographic is available on the iPad, the Kindle Fire, and the iPhone.



Human Brain Map Audio Slide Show Brain imaging guides a surgeon's work.



Florence's Cathedral
360° View
You won't even need to
crane your neck.

ART: FERNANDO G. BAPTISTA, NGM STAFF


PRINTED ON 100% PEFC-CERTIFIED PAPER



Please recycle.



### SEE FRESH IN A NEW WAY.



### 2X POINTS ON TRAVEL AND **DINING AT RESTAURANTS.**

**Chase** Sapphire *Preferred*® chase.com/sapphire



### INTRO ANNUAL FEE OF \$0 THE FIRST YEAR, THEN \$95

Purchase and balance transfer APR is 15.24% variable. Cash advances and overdraft advances APR is 19.24% variable. Penalty APR of 29.99% variable. Variable APRs change with the market based on the Prime Rate, which was 3.25% on 08/15/13. Annual fee: \$0 introductory fee the first year. After that, \$95. Minimum Interest Charge: None. Balance Transfer Fee: 3% of the amount of each transaction, but not less than \$5. Note: This account may not be eligible for balance transfers. Cash Advance Fee: 5% of the amount of each advance, but not less than \$10. Foreign Transaction Fee: None. Credit cards are issued by Chase Bank USA, N.A. Subject to credit approval. You must have a valid permanent home address within the 50 United States or the District of Columbia. Restrictions and limitations apply. Offer subject to change. See chase.com/sapphire for pricing and rewards details. © 2014 JPMorgan Chase & Co.

### **EDITOR'S NOTE**

### **A Prairie Home**

A few years ago I was in the middle of a meeting when one of our senior editors ushered in a tall man with a large, expressive face, wearing owlish glasses and dressed in a khaki suit. In a voice once described as "a baritone that seems precision-engineered to narrate a documentary about glaciers," he addressed the group and pitched a story idea. He wanted, he told us, to do a story about his own

"personal geography." That man was the author, radio personality, and storyteller Garrison Keillor, and there could be only one answer to the appeal.

Keillor's reminiscence, "There's No
Place Like Home," is the result. You
might say it's a piece he's been writing
his whole life. Ostensibly, it's about
Minneapolis-St. Paul. He conjures word
pictures of neighborhoods with stucco
bungalows, lakes with names like
Minnetonka and Nokomis, and the
sweep of the rocket tail fins on a
white Cadillac convertible. But it's also
something different and very special.

Keillor's piece is an interior geography; it's the map of a man's soul. In summoning up the Twin Cities of his youth and adulthood, he talks about what it means to be not just from a place, but of a place. Early on, he says, he realized that Minneapolis-St. Paul was a much better place than Manhattan in which to be an original. In his

essay Keillor tells us why where you come from matters. "If you want to know the truth," he says, "I feel understood there."

It's a piece he's been writing his whole life.



Keillor likes driving rural Minnesota roads. "One evening," says photographer Erika Larsen, "I went along." She shot this near Buffalo Lake.

4 PHOTO: ERIKA LARSEN



### TOO MANY DISCOUNTS? NO SUCH THING.

AT PROGRESSIVE, WE'VE GOT TONS OF WAYS

TO HELP YOU SAVE. Like our great discounts for being a safe driver, paying in full or just going paperless! And don't forget the average savings of \$519 our customers get by switching to Progressive for their car insurance. Giving you the discounts you deserve. Now that's Progressive.

1-800-PROGRESSIVE / PROGRESSIVE.COM







Progressive Casualty Ins. Co. and affiliates. Auto insurance prices and products are different when purchased directly from Progressive or through independent agents/brokers. National annual average savings by new customers surveyed who saved with Progressive November 2012–March 2013. 11D00067.NG (12/13)





The National Geographic Society is chartered in Washington, D.C., as a nonprofit scientific and educational organization "for the increase and diffusion of geographic knowledge."

NATIONAL GEOGRAPHIC MAGAZINE

### **EDITOR IN CHIEF Chris Johns**

CREATIVE DIRECTOR Bill Marr

EXECUTIVE EDITORS Dennis R. Dimick (Environment), Matt Mansfield (Digital Content), Jamie Shreeve (Science)

DIRECTORS OF PHOTOGRAPHY Keith Jenkins, Sarah Leen

MANAGING EDITOR David Brindley

**DEPUTY DIRECTOR:** Marc Silver. **STORY DEVELOPMENT EDITOR:** Barbara Paulsen **ARTICLES EDITOR:** Oliver Payne

SENIOR EDITORS: Robert Kunzig (Environment), Jane Vessels (Graphics). SENIOR EDITOR AT LARGE: Victoria Pope. EDITOR AT LARGE: Cathy Newman. FEATURES EDITORS: Peter Gwin (Expeditions), Glenn Oeland. EDITOR MISSION PROJECTS: Hannah Bloch. ASSOCIATE EDITORS: Jeremy Berlin, Amanda B. Fiegl. senior writers: Tom O'Neill, Rachel Hartigan Shea, A. R. Williams ADMINISTRATION: Nicholas Mott; Katia Andreassi, Ashleigh N. DeLuca

CONTRIBUTING WRITERS: Caroline Alexander, Don Belt, Joel K. Bourne, Jr., Chip Brown, Bryan Christy, Robert Draper, Cynthia Gorney, Peter Hessler, Jennifer S. Holland, Mark Jenkins, Peter Miller, David Quammen

**DEPARTMENTS DIRECTOR:** Margaret G. Zackowitz

EDITORS: Johnna Rizzo, Daniel Stone. ADMINISTRATION: Catherine Zuckerman

### **PHOTOGRAPHY**

**DEPUTY DIRECTOR:** Ken Geiger

SENIOR EDITORS: Bill Douthitt (Special Editions), Kathy Moran (Natural History), Kurt Mutchler (Science), Susan Welchman. EDITOR AT LARGE: Michael Nichols

SENIOR PHOTO EDITORS: Pamela Chen, Alice Gabriner, Kim Hubbard, Todd James, Elizabeth Krist, Sadie Quarrier. Photo editor: Jeanne M. Modderman. Research editor: Mary McPeak. Staff PHOTOGRAPHER: Mark Thiessen. studio: Rebecca Hale. digital imaging: Edward Samuel, Evan Wilder. PHOTO ENGINEERING: Walter Boggs, David Mathews, Kenji Yamaguchi. RIGHTS MANAGER: Elizabeth Grady. ADMINISTRATION: Jenny Trucano; Sherry L. Brukbacher, Zahira Khan, Jake Rutherford, Elena Sheveiko, Jenna Turner, Tess Vincent

### **DEPUTY CREATIVE DIRECTOR:** Kaitlin M. Yarnall

ART DIRECTOR: Juan Velasco. Design Director: David Whitmore

senior design editors: John Baxter, Elaine H. Bradley. Design editor: Hannah Tak. senior GRAPHICS EDITORS: Fernando G. Baptista, Martin Gamache, Virginia W. Mason, Ryan Morris, John Tomanio, Jason Treat. senior cartography editor: Gus Platis. graphics editors: Jerome N. Cookson, Lawson Parker. graphics research editor: Alexander Stegmaier SENIOR DESIGNER: Betty Clayman-DeAtley. GRAPHIC DESIGN SPECIALISTS: Lauren E. James, Sandi Owatverot-Nuzzo, Daniela Santamarina, Anna Scalamogna, Matthew Twombly ADMINISTRATION: Cinde Reichard; Trish Dorsey, Caity Garvey

### COPY/RESEARCH

**RESEARCH DIRECTOR:** Alice S. Jones

SENIOR COPY EDITOR: Mary Beth Oelkers-Keegan. copy editors: Kitry Krause, Cindy Leitner, Leanne Sullivan. DEPUTY RESEARCH DIRECTOR: Brad Scriber. RESEARCH EDITORS: Christy Ullrich Barcus, Heidi Schultz, Elizabeth Snodgrass. senior researchers: Nora Gallagher, David A. Lande, Taryn L. Salinas. PRODUCTION: Sandra Dane. ADMINISTRATION: Jacqueline Rowe

### E-PUBLISHING

**DIGITAL EDITIONS DIRECTOR:** Lisa Lytton

DIGITAL CREATIVE DIRECTOR: Jody Sugrue. MULTIMEDIA DIRECTOR: Mike Schmidt DIGITAL EDITIONS DESIGNER: Bethany Powell. GRAPHIC DESIGN SPECIALISTS: Kevin DiCesare, Jasmine Wiggins. supervising video producer: Sarah Joseph. senior video producer: Hans Weise VIDEO PRODUCERS: Spencer Millsap, Shannon Sanders. SENIOR WEB PRODUCER: John Kondis ASSOCIATE WEB PRODUCER: William Barr

### ADMINISTRATION

Karen Dufort Sligh (Asst. to the Editor in Chief), Carol L. Dumont (Scheduling), Julie Rushing (Finance), Nikisha Long; Laura Flanagan

**COMMUNICATIONS** VICE PRESIDENTS: Beth Foster, Mary Jeanne Jacobsen; Anna Kukelhaus Dynan NATIONAL GEOGRAPHIC CREATIVE SENIOR VICE PRESIDENT: Maura A. Mulvihill; Betty Behnke, Mimi Dornack, Alice Keating, William D. Perry. LIBRARY DIRECTOR: Barbara Penfold Ferry; Renee Braden, Anne Marie Houppert, Margaret V. Turqman. Publishing systems vice president: Dave E. Smith. DIGITAL OPERATIONS DIRECTOR: RUSS Little. SENIOR PROJECT MANAGER: Gina L. Cicotello. systems administrators: Patrick Twomey; Robert Giroux, Casey Jensen

**PRODUCTION** SENIOR VICE PRESIDENT: Phillip L. Schlosser

IMAGING VICE PRESIDENT: Thomas J. Craig; Neal Edwards, James P. Fay, Arthur N. Hondros, Gregory Luce, Ann Marie Pelish, Stephen L. Robinson. QUALITY TECHNICAL DIRECTOR: Clayton R. Burneston; Michael G. Lappin, William D. Reicherts. **DISTRIBUTION** VICE PRESIDENT: Michael Swarr. Business Magazine Director: Greg Storer. Advertising Production: Kristin Semeniuk

### **EDITIONS**

INTERNATIONAL DEPUTY MANAGING EDITOR: Amy Kolczak

DEPUTY EDITORIAL DIRECTOR: Darren Smith. PHOTOGRAPHIC LIAISON: Laura L. Ford PRODUCTION SPECIALIST: Sharon Jacobs

**EDITORS ARABIC** Alsaad Omar Almenhaly KOREA Sun-ok Nam **BRAZIL** Cristina Veit

> **BULGARIA** Krassimir Drumev **CHINA** Bin Wang croatia Hrvoje Prćić czechia Tomáš Tureček **ESTONIA** Erkki Peetsalu FARSI Babak Nikkhah Bahrami **FRANCE** Jean-Pierre Vrignaud **GEORGIA** Levan Butkhuzi **GERMANY** Erwin Brunner **GREECE** Christos Zerefos **HUNGARY** Tamás Vitray

**INDIA** Niloufer Venkatraman INDONESIA Didi Kaspi Kasim **ISRAEL** Daphne Raz **ITALY** Marco Cattaneo JAPAN Shigeo Otsuka

LATIN AMERICA Fernanda González Vilchis LATVIA Linda Liepina LITHUANIA Frederikas Jansonas **MONGOLIA** Delgeriargal Anbat NETHERLANDS/BELGIUM Aart Aarsbergen NORDIC COUNTRIES Karen Gunn POLAND Martyna Wojciechowska **PORTUGAL** Gonçalo Pereira ROMANIA Cristian Lascu **RUSSIA** Alexander Grek **SERBIA** Igor Rill **SLOVENIA** Marija Javornik **SPAIN** Josep Cabello TAIWAN Yungshih Lee

THAILAND Kowit Phadungruangkij TURKEY Nesibe Bat **UKRAINE** Olga Valchyshen

**ADVERTISING** 161 Sixth Avenue, New York, NY, 10013; Phone: 212-610-5500; Fax: 212-741-0463

EXECUTIVE VICE PRESIDENT AND WORLDWIDE PUBLISHER: Claudia Malley. NATIONAL ADVERTISING DIRECTOR: Robert Amberg, vice president marketing: Jenifer Berman, vice president business and operations: Margaret Schmidt. National Manager: Tammy Abraham

INTERNATIONAL MANAGING DIRECTOR: Charlie Attenborough. DIRECTORS: Nadine Heggie (International), Rebecca Hill (Marketing), David Middis (British Isles)

EXECUTIVE VICE PRESIDENT WORLDWIDE CONSUMER MARKETING AND MANUFACTURING: Terrence Day VICE PRESIDENTS: John MacKethan (Financial Planning and Retail Sales), John A. Seeley (International). DIRECTORS: Christina C. Alberghini (Member Services), Anne Barker (Renewals), Richard Brown (New Business)

NATIONAL GEOGRAPHIC SOCIETY

### PRESIDENT AND CEO Gary E. Knell

### **EXECUTIVE MANAGEMENT**

LEGAL AND INTERNATIONAL EDITIONS: Terrence B. Adamson MISSION PROGRAMS AND LICENSING: Terry D. Garcia COMMUNICATIONS: Betty Hudson GROUP EDITORIAL DIRECTOR: Chris Johns CHIEF MARKETING OFFICER: Amy Maniatis PUBLISHING AND DIGITAL MEDIA: Declan Moore TELEVISION PRODUCTION: Brooke Runnette CHIEF FINANCIAL OFFICER: Tracie A. Winbigler CHIEF TECHNOLOGY OFFICER: Jonathan Young

### **BOARD OF TRUSTEES**

**CHAIRMAN: John Fahey** 

Wanda M. Austin, Michael R. Bonsignore, Jean N. Case, Alexandra Grosvenor Eller, Roger A. Enrico, Gilbert M. Grosvenor, William R. Harvey, Gary E. Knell, Maria E. Lagomasino, Nigel Morris, George Muñoz, Reg Murphy, Patrick F. Noonan, Peter H. Raven, Edward P. Roski, Jr., B. Francis Saul II, Ted Waitt, Tracy R. Wolstencroft

### **EDUCATION FOUNDATION BOARD OF GOVERNORS**

CHAIRMAN: John Fahey

vice chairman: Patrick F. Noonan

Brendan P. Bechtel, Jack Dangermond, Gilbert M. Grosvenor, Marillyn Hewson, Charles O. Holliday, Jr., Gary E. Knell, Lyle Logan, Julie A. McGee, Floretta Dukes McKenzie, William K. Reilly, Alex Trebek, Anthony A. Williams

### INTERNATIONAL COUNCIL OF ADVISORS

Darlene T. Anderson, Michael S. Anderson, Sarah Argyropoulos, Dawn L. Arnall, Lucy and Henry Billingsley, Richard C. Blum, Sheila and Michael Bonsignore, Diane and Hal Brierley, Pete Briger, Pat and Keith Campbell, Douglas Carlston, Jean and Steve Case, Robert A. Compton, Alice and David Court, Roger A. Enrico, Juliet C. Folger, Michael J. Fourticg, Warren H. Haruki, Claudia and Roberto Hernández, Joan and David Hill, Lyda Hill, David Koch, lara Lee, Deborah M. Lehr, Sven Lindblad, Juli and Tom Lindquist, Bruce Ludwig, David P. Margulies, Pamela Mars Wright, Randall Mays, Edith McBean, Susan and Craig McCaw, Roger McNamee, Mark C. Moore, Pearl and Seymour Moskowitz, Timothy S. Nash, Caryl D. Philips, Craig Piligian, Susan and Michael Pillsbury, Gayle and Edward P. Roski, Jr., Jeannie and Tom Rutherfoord, Victoria Sant, Hugo Shong, Jill and Richard Sideman, Lekha Singh, Thomas Toomey, Marlene and Robert Veloz, Donna and Garry Weber, Angie and Leo Wells, Tracy R. Wolstencroft, B. Wu and Eric Larson, Clara Wu Tsai, Jeffrey M. Zell

### RESEARCH AND EXPLORATION COMMITTEE

CHAIRMAN: Peter H. Raven

VICE CHAIRMAN: John M. Francis

Paul A. Baker, Kamaljit S. Bawa, Colin A. Chapman, Keith Clarke, J. Emmett Duffy, Carol P. Harden, Kirk Johnson, Jonathan B. Losos, John O'Loughlin, Naomi E. Pierce, Jeremy A. Sabloff, Monica L. Smith, Thomas B. Smith, Wirt H. Wills

### **MEDIA ADVISORY COUNCIL**

Jean N. Case, Miles Gilburne, Kevin J. Maroni, Roger McNamee, Nigel Morris, Dennis R. Patrick, Vivian Schiller, Tracy R. Wolstencroft

### **EXPLORERS-IN-RESIDENCE**

Robert Ballard, Lee R. Berger, James Cameron, Jared Diamond, Sylvia Earle, J. Michael Fay, Beverly Joubert, Dereck Joubert, Louise Leakey, Meave Leakey, Enric Sala, Spencer Wells

### MISSION PROGRAMS

SR. VICE PRESIDENT, CONTENT DEVELOPMENT: Mark Bauman VICE PRESIDENT, EDUCATION: Daniel Edelson VICE PRESIDENT, RCE GRANTS: John M. Francis CHIEF OPERATING OFFICER: Sarah Laskin VICE PRESIDENT, PUBLIC PROGRAMS: Gregory A. McGruder VICE PRESIDENT, EXPLORER PROGRAMS: Alexander Moen

HUMAN RESOURCES SR. VICE PRESIDENT: Thomas A. Sabló TREASURER: Barbara J. Constantz **CHIEF SUSTAINABILITY OFFICER:** Hans H. Wegner

### **NATIONAL GEOGRAPHIC CHANNEL**

ceo: David Lyle

PRESIDENT: Howard T. Owens

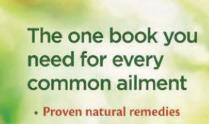
CHIEF MARKETING OFFICER: Courteney Monroe




# Take Charge of Your Health!



Get Well and Stay Well **Without Prescriptions** 





· Prevention and cures for the whole family

TIERAONA LOW DOG, M.D.


ant to take health care into your own hands? Steer clear of hospitals and doctors' offices? Cut back on over-the-counter and prescription drugs and find milder, more natural ways to get well? Then this is the book for you.

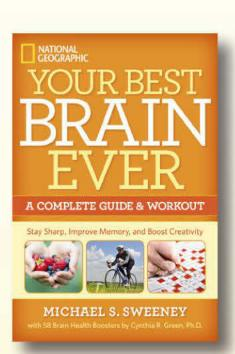
Tieraona Low Dog, M.D., integrative physician and expert in natural medicine, has collected her favorite remedies and recipes—tried and true, for children and adults, the ones she has used in her own home over the years—and shares them, along with wise, practical advice on when to call the doctor and when to stay put and use your own resources to get healthy at home.

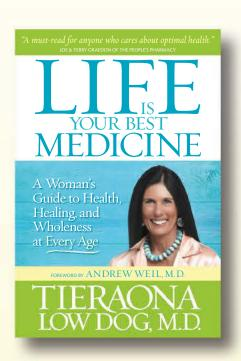
"I can think of no one better qualified to guide [readers] to health, healing, and wholeness."

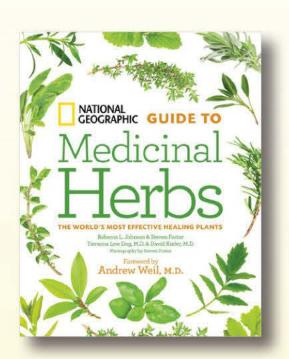
-Andrew Weil, M.D.

### Also available from National Geographic









2014 National Geographic Society



AVAILABLE WHEREVER BOOKS ARE SOLD

nationalgeographic.com/books





### 125 Years of Photos

As a college junior in 1976, I was an avid photographer. (How I miss my Pentax SP1000!) I wrote to National Geographic asking the requirements to be a staff photographer. I received a personal reply stating I would need to have a college degree and five years' experience on a photo-oriented news-

paper, and I probably should know another language. It also stated that "the average Geographic photographer spends far more time being a traveler, diplomat, making arrangements, and coping with a myriad of problems that can arise when he or she is working alone in a strange land."

> **NANCY J. BUSHNELL** North Mankato, Minnesota

To Robert Draper: I'm sorry. You are wrong. You are not "just one of the writers." Your article on the power of photography moved me as much as the photographs themselves.

> **FAITH PARKER** Saratoga Springs, New York

Before the Civil War, when the art form was still in its infancy, photographs were seen as inherently unsuitable for recording events because of the mere split second of captured time. Lithographs were far more popular because they could be crafted to suit current tastes in

mentality is far different.

public memory. The modern

Reading Sharbat Gula's story and learning about her life helped me understand why I could never forget her face. I could see the determination and fear in her eyes, a combination of vulnerability and strength that is so difficult to capture. This photograph by Steve McCurry is a reminder of human endurance regardless of gender, age, or culture.

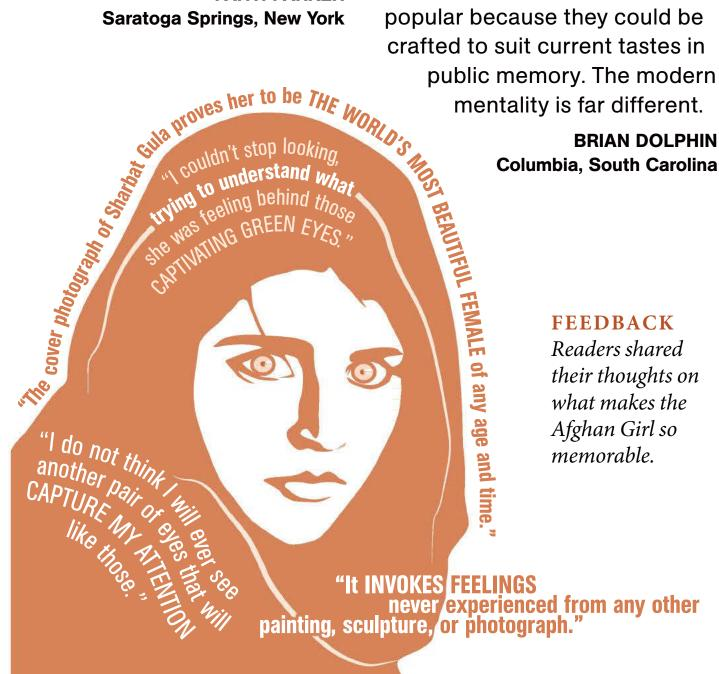
> **CRISTINA GOSSEREZ-SEELYE** Weston, Florida

**Enough of the Afghan Girl** already. We don't want to see her anymore.

> MARC BERNSTEIN **New York, New York**

With banks of yellow-spine magazines on the shelves behind me, dating back to the days of Kodachrome and before, at the age of 84 I doubted that renewing my annual subscription would still inspire my photographic and world interests. Then your October Photo Issue arrived. Thank you for a new lease of life.

> **HARRY BARKER** Lancashire, England



### **Corrections**

OCTOBER 2013, THE PRICE OF PRECIOUS The graphic on page 56 is incorrectly labeled. It should read "Number of personal electronics owned by adults in the U.S." In addition, five million is the metropolitan area population of Atlanta, not the population of the city proper.

**EMAIL** comments to ngsforum@ ngm.com; for subscription help, ngsline@customersvc.com.

TWITTER @NatGeoMag

**WRITE** National Geographic Magazine, PO Box 98199, Washington, DC 20090-8199. Letters may be edited for clarity and length.



# What will your legacy be?

Will you help save big cats, preserve ancient civilizations, and protect our precious oceans? By including National Geographic in your estate plans, you'll share in Alexander Graham Bell's vision of preserving our planet for generations to come.

The gift of your legacy will empower the world's leading scientists and explorers to make great discoveries. Imagine the difference your support could make.

Alexander Graham Bell with his grandson Melville. Beinn Bhreagh, Nova Scotia. Copyright © 2014 National Geographic Society



### Alexander Graham Bell Legacy Society

 Yes, I would like to become a member of
the Alexander Graham Bell Legacy Society.

- I have already included National Geographic in my will or estate plans.
- I am interested in receiving a copy of the Exploring Your Legacy planning brochure.

### CONTACT INFORMATION

Tel: (800) 226-4438 • Email: plannedgiftinfo@ngs.org Website: www.nationalgeographic.org/legacy

NAME		
ADDRESS		
CITY	STATE	ZIP
PHONE	EMAIL	

### PLEASE RETURN THIS COMPLETED FORM TO

National Geographic Society Office of Planned Giving 1145 17th Street, N.W. Washington, D.C. 20036



Iason De León National Geographic **Emerging Explorer** 

**EXPERTISE** Cultural Anthropologist

**LOCATION** Arizona

### **Border Lines**

My team studies what happens to undocumented migrants crossing the border from Mexico to the U.S. Many don't make it. So the archaeology and anthropology we do are often unpleasant-uncovering death and physical and emotional suffering. We hope the research that we do can aid immigration law reform.

On a trip to study a four-yearold migrant site where the traffic had slowed, we found the body of a 41-year-old woman. She was just south of Tucson, Arizona, in the Sonoran Desert, only 30 miles from the Mexican border. The area is mountainous. She had been cresting a steep hill. It was July, and the temperatures there averaged 100°F or more.

Finding a person meant the team had to navigate between gathering scientific data and feeling empathy. And we had to call the police. She'd

been dead about four days, and there were already birds circling overhead. We knew what animals did to bodies in the desert, so we needed to collect what data we could—without disturbing the body-then and there.

There were seven of us on the team, and we were all struggling. It was easier when we had seen other migrants' bodies that were fragmented, a collection of bones. No one wanted to take this woman's photograph because we could see her humanity. We called her Marisol.

Before we found her, we had come across some items buried under a tree nearby, including a backpack with a new, very vibrant Mexican blanket inside. When we finished logging the data—what she carried with her, her clothing, the GPS coordinates—we used the blanket to cover Marisol up and waited for the police. It was a temporary gesture.



### Banned Gemstone Now 100% Legal

Get 100 carats of historically dangerous amethyst for under \$40!

In Ancient Rome this necklace could have been the end of you. Tyrian purple was a color reserved for the Emperor alone. Back then, breaking the law to make a fashion statement meant risking your life. But today, you're free to flaunt this strand without fear of repercussion. And thanks to a very special offer, you don't even have to be afraid of the price. Today, you can bring home this stunning 100-ctw *Tyrian Amethyst Necklace for ONLY \$39*!

History's luxury law repealed. The Emperor's ban no longer applies. It's now safe to be seen in this royal hue. Purple belongs to the people! And what better way to indulge yourself than with our *Tyrian Amethyst Necklace*? This spectacular 18" strand boasts 100 carats of polished, genuine amethyst beads paired with elegant, gold-finished spacers.

Time is running out. The appeal of amethyst has endured for centuries, but these necklaces won't stick around forever. Independently appraised at \$445, this necklace was initially priced at \$299. That's good, but we prefer great. That's why, for a limited time, you can own this stunning necklace for only \$39!

Your satisfaction is guaranteed. Wear the necklace for a few weeks and see for yourself. If you're not completely satisfied by the *Tyrian Amethyst Necklace*, send it back within 30 days and we'll refund 100% of your purchase price. But if history is any indication, once you experience this breathtaking color up close, you'll do everything you can to keep it from getting away!

**Independently Appraised at \$445\*** 

Tyrian Amethyst Necklace \$299

Promotional Code Price Only \$39 + S&P Save \$260

Order now to take advantage of this fantastic low price.

1-888-870-9512

Your Promotional Code: TAN167-01

Please use this code when you order to receive your discount.

### Stauer®

14101 Southcross Drive W., Dept. TAN167-01, Burnsville, Minnesota 55337 www.stauer.com

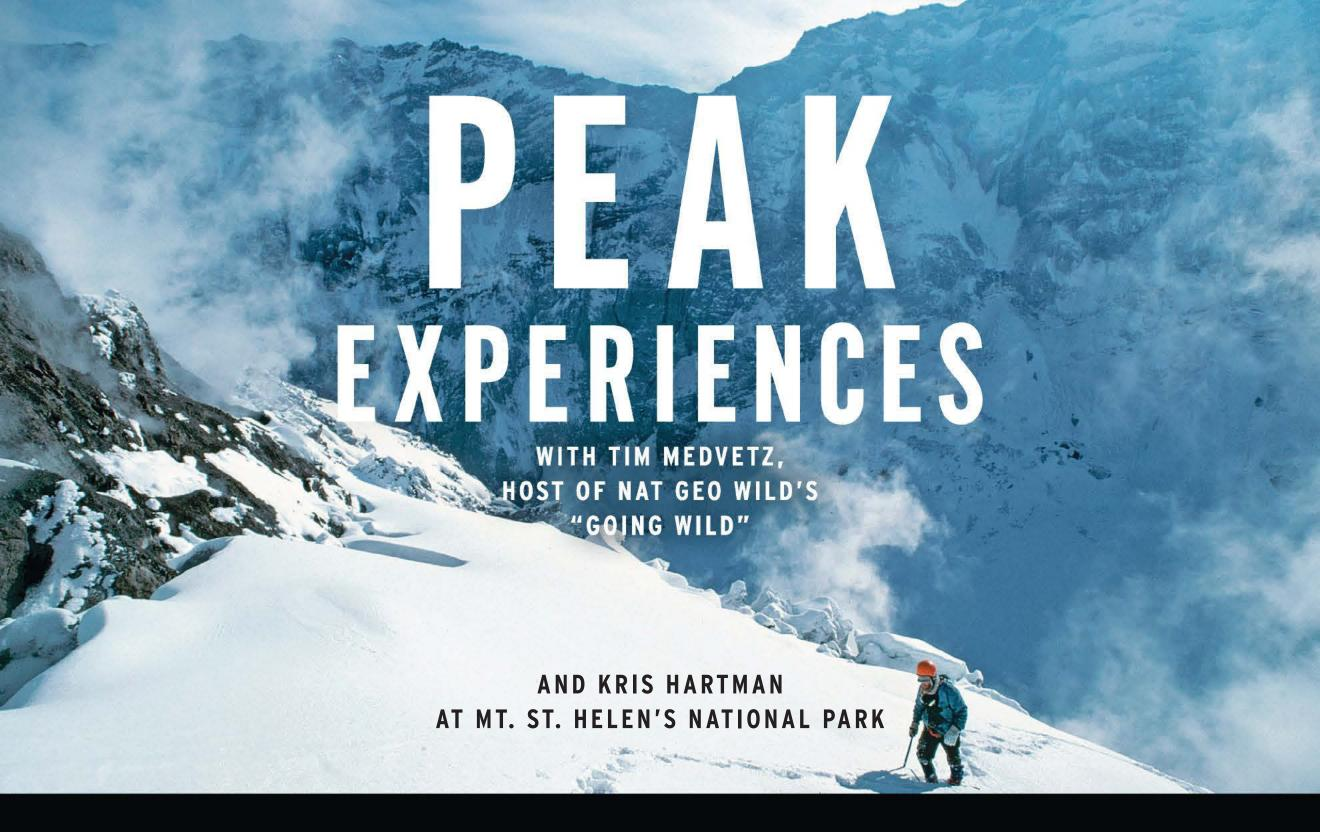


100 carats of genuine amethyst • Gold-finished spacers
18" length necklace

Smart Luxuries—Surprising Prices™



\* For more information concerning the appraisal, visit http://www.stauer.com/appraisedvalues.asp.





WHEN TIM MEDVETZ SHATTERED HIS BODY AND CRACKED HIS SKULL IN A NEAR-FATAL MOTOR-CYCLE ACCIDENT IN 2001, HE WAS NOT EXPECTED TO WALK AGAIN. A YEAR LATER, HE WAS CLIMBING MT. EVEREST.

NOW, ON "GOING WILD," TIM IS TAKING EVERY-DAY AMERICANS ON A RIGOROUS JOURNEY, TRANSPORTING THEM TO PLACES OTHERS CAN


ONLY DREAM OF REACHING WHERE THEY CAN EXPLORE THE WONDERS OF THE WORLD—AND REDISCOVER THEMSELVES. IN THIS EPISODE, WE MEET KRIS HARTMAN, WHO'S BEEN DEALING WITH THE DEATH OF HIS SISTER SEVEN YEARS AGO BY IMMERSING HIMSELF IN HIS JOB AND NIGHTLY TV-WATCHING BINGES. HIS WIFE WORRIES THAT'S HE'S MISSING OUT ON HIS SON'S CHILDHOOD.



Jeep,
BUILT FREE

JEEP IS A SPONSOR OF "GOING WILD," WHICH PREMIERES MARCH 2014 ON NAT GEO WILD.

THE ALL-NEW 2014 JEEP CHEROKEE GIVES YOU THE FREEDOM TO CHASE NEW HORIZONS.



### "HE NEEDS A WAKE-UP CALL

—a little dose of Mother Nature," says Tim. Together, they'll take a treacherous three-day journey up the summit of Mt. St. Helen's, an 8,300-foot active volcano in Washington State. Its snowy peaks and dense forests are teeming with dangerous wildlife, including cougars, elk, and bears. Tim knows this deadly environment is just the place to kick Kris into gear.

"I'm going to put you through hell,"
Tim tells him—and does. Will Kris reach
the peak—and muster the courage to
dig deep within and find the strength
to LIVE LIFE TO THE FULLEST?

FIND OUT MORE ABOUT THE ALL-NEW 2014 JEEP CHEROKEE AT JEEP.COM/CHEROKEE.

Jeep

INTRODUCING THE ALL-NEW 2014 CHEROKEE

# SEE THE WORLD, ONE HORIZON AT A TIME



RIGHT HERE, THE NEW STANDARD OF ITS CLASS EMERGES FEATURING A BOLD EXTERIOR DESIGN WITH THE SMOOTH RIDE AND UP TO 31 MPG HWY DELIVERED BY ITS CLASS-EXCLUSIVE NINE-SPEED TRANSMISSION. WITH AVAILABLE NAPPA LEATHER-TRIMMED INTERIOR INSPIRED BY NATURAL HUES FROM AROUND THE WORLD, BEST-IN-CLASS 4X4 CAPABILITY AND 8.4" TOUCH SCREEN COMMAND CENTER, THE 2014 JEEP CHEROKEE IS READY FOR ANY JOURNEY THAT YOU'RE READY TO BEGIN.

### BUILT FREE

JEEP.COM/CHEROKEE

2.4L I4 FWD Models: EPA est. 22 city/31 hwy MPG. Actual mileage may vary. Jeep "Mid-Size SUV" sub-segmentation based on 13MY cross-shop activity. Excludes vehicles with third-row seating. Jeep is a registered trademark of Chrysler Group LLC.

# **United States** Behind a theater window at Florida's Weeki Wachee Springs State Park, Nikki Chickonski swims through swirling bubbles. Strategically placed air hoses allow the mermaids to take in lungfuls of air, then perform unencumbered by scuba tanks. PHOTO: CRISTINA GARCIA RODERO, MAGNUM PHOTOS 10















### **EDITORS' CHOICE**

### **Hong Ng CK**

Kuala Lumpur, Malaysia

In the Dang district of Nepal, Hong was working with an organization that holds free art classes for young students. During a break, a girl began jumping rope, sending dust from the floor into the air as the sun shone in through a window behind her.

### **READERS' CHOICE**

### **Aleš Umek**

Celje, Slovenia

Umek rode his bike 55 miles to take landscape shots of Slovenia's picturesque Logar Valley. "I wanted to make a dream landscape," he says. At the top of one hill he found a view of a small homestead that looked as if it belonged in a fairy tale.



For people with a higher risk of stroke due to Atrial Fibrillation (AFib) not caused by a heart valve problem



# I was taking warfarin. But I wondered, could I shoot for something better?

### NOW I TAKE ELIQUIS® (apixaban) FOR 3 GOOD REASONS:

- 1 ELIQUIS reduced the risk of stroke better than warfarin.
- 2 ELIQUIS had less major bleeding than warfarin.
- 3 Unlike warfarin, there's no routine blood testing.

ELIQUIS and other blood thinners increase the risk of bleeding which can be serious, and rarely may lead to death.

### Ask your doctor if ELIQUIS is right for you.

ELIQUIS is a prescription medicine used to reduce the risk of stroke and blood clots in people who have atrial fibrillation, a type of irregular heartbeat, not caused by a heart valve problem.

### **IMPORTANT SAFETY INFORMATION:**

- Do not stop taking ELIQUIS without talking to the doctor who prescribed it for you. Stopping ELIQUIS increases your risk of having a stroke. ELIQUIS may need to be stopped, prior to surgery or a medical or dental procedure. Your doctor will tell you when you should stop taking ELIQUIS and when you may start taking it again. If you have to stop taking ELIQUIS, your doctor may prescribe another medicine to help prevent a blood clot from forming.
- ELIQUIS can cause bleeding which can be serious, and rarely may lead to death.
- You may have a higher risk of bleeding if you take ELIQUIS and take other medicines that increase your risk of bleeding, such as aspirin, NSAIDs, warfarin (COUMADIN®), heparin, SSRIs or SNRIs, and other blood thinners. Tell your doctor about all medicines, vitamins and supplements you take. While taking ELIQUIS, you may bruise more easily and it may take longer than usual for any bleeding to stop.
- Get medical help right away if you have any of these signs or symptoms of bleeding:
  - unexpected bleeding, or bleeding that lasts a long time, such as unusual bleeding from the gums; nosebleeds that happen often, or menstrual or vaginal bleeding that is heavier than normal
  - bleeding that is severe or you cannot control
  - red, pink, or brown urine; red or black stools (looks like tar)
  - coughing up or vomiting blood or vomit that looks like coffee grounds
  - unexpected pain, swelling, or joint pain; headaches, feeling dizzy or weak

- ELIQUIS is not for patients with artificial heart valves.
- Before you take ELIQUIS, tell your doctor if you have: kidney or liver problems, any other medical condition, or ever had bleeding problems. Tell your doctor if you are pregnant or breastfeeding, or plan to become pregnant or breastfeed.
- Do not take ELIQUIS if you currently have certain types of abnormal bleeding or have had a serious allergic reaction to ELIQUIS. A reaction to ELIQUIS can cause hives, rash, itching, and possibly trouble breathing. Get medical help right away if you have sudden chest pain or chest tightness, have sudden swelling of your face or tongue, have trouble breathing, wheezing, or feeling dizzy or faint.

You are encouraged to report negative side effects of prescription drugs to the FDA. Visit www.fda.gov/medwatch, or call 1-800-FDA-1088.

Please see additional Important Product Information on the adjacent page.

Individual results may vary.

Visit ELIQUIS.COM or call 1-855-ELIQUIS

©2013 Bristol-Myers Squibb Company 432US13BR01723-09-01 09/13





### **IMPORTANT FACTS**

Eliquis. (apixaban) tablets

The information below does not take the place of talking with your healthcare professional. Only your healthcare professional knows the specifics of your condition and how ELIQUIS® may fit into your overall therapy. Talk to your healthcare professional if you have any questions about ELIQUIS (pronounced ELL eh kwiss).

What is the most important • red or black stools (looks like tar) information I should know about • cough up blood or blood clots **ELIQUIS (apixaban)?** 

Do not stop taking ELIQUIS without talking to the doctor who prescribed it for you. Stopping ELIQUIS increases your risk of having a stroke. ELIQUIS may need to be stopped, prior to surgery or a medical or dental procedure. Your doctor will tell you when you should stop taking ELIQUIS and when you may start taking it again. If you have to stop taking ELIQUIS, your doctor may prescribe another medicine to help prevent a blood clot from forming.

**ELIQUIS can cause bleeding** which can be serious, and rarely may lead to death. This is because ELIQUIS is a blood thinner medicine that reduces blood clotting.

You may have a higher risk of • have had a serious allergic reaction bleeding if you take ELIQUIS and take other medicines that increase your risk of bleeding, such as aspirin, nonsteroidal anti-inflammatory drugs (called NSAIDs), warfarin (COUMADIN®), heparin, selective serotonin reuptake (SSRIs) inhibitors serotonin or norepinephrine reuptake inhibitors (SNRIs), and other medicines to help prevent or treat blood clots.

these medicines. Ask your doctor or pharmacist if you are not sure if your medicine is one listed above.

### While taking ELIQUIS:

- you may bruise more easily
- it may take longer than usual for any bleeding to stop

Call your doctor or get medical help right away if you have any of these signs or symptoms of bleeding when taking ELIQUIS:

- unexpected bleeding, or bleeding that lasts a long time, such as:
  - unusual bleeding from the gums
  - nosebleeds that happen often
  - menstrual bleeding or vaginal bleeding that is heavier than normal
- bleeding that is severe or you cannot control
- red, pink, or brown urine

- vomit blood or your vomit looks like coffee grounds
- unexpected pain, swelling, or joint pain
- headaches, feeling dizzy or weak

ELIQUIS (apixaban) is not for patients with artificial heart valves.

### What is **ELIQUIS?**

ELIQUIS is a prescription medicine used to reduce the risk of stroke and blood clots in people who have atrial fibrillation.

It is not known if ELIQUIS is safe and effective in children.

### Who should not take ELIQUIS? Do not take ELIQUIS if you:

- currently have certain types of abnormal bleeding
- to ELIQUIS. Ask your doctor if you are not sure

### What should I tell my doctor before taking ELIQUIS?

Before you take ELIQUIS, tell your doctor if you:

- have kidney or liver problems
- have any other medical condition
- have ever had bleeding problems
- Tell your doctor if you take any of are pregnant or plan to become pregnant. It is not known if ELIQUIS will harm your unborn baby
  - are breastfeeding or plan to breastfeed. It is not known if ELIQUIS passes into your breast milk. You and your doctor should decide if you will take ELIQUIS or breastfeed. You should not do both

Tell all of your doctors and dentists that you are taking ELIQUIS. They should talk to the doctor who prescribed ELIQUIS for you, before you have **any** surgery, medical or dental procedure.

Tell your doctor about all the medicines you take, including prescription and over-the-counter medicines, vitamins, and herbal supplements. Some of your other medicines may affect the way ELIQUIS works. Certain medicines may increase your risk of bleeding or stroke when taken with ELIQUIS.

How should I take ELIQUIS (apixaban)? Take ELIQUIS exactly as prescribed by your doctor. Take ELIQUIS twice every day with or without food, and do not change your dose or stop taking it unless your doctor tells you to. If you miss a dose of ELIQUIS, take it as soon as you remember, and do not take more than one dose at the same time. Do not run out of ELIOUIS. Refill your prescription before you run out. Stopping ELIQUIS may increase your risk of having a stroke.

### What are the possible side effects of ELIQUIS?

- See "What is the most important information I should know about **ELIQUIS?**"
- ELIQUIS can cause a skin rash or severe allergic reaction. Call your doctor or get medical help right away if you have any of the following symptoms:
  - chest pain or tightness
  - swelling of your face or tongue
  - trouble breathing or wheezing
  - feeling dizzy or faint

Tell your doctor if you have any side effect that bothers you or that does not go away.

These are not all of the possible side effects of ELIQUIS. For more information, ask your doctor or pharmacist.

Call your doctor for medical advice about side effects. You may report side effects to FDA at 1-800-FDA-1088.

This is a brief summary of the most important information about ELIQUIS. For more information, talk with your doctor or pharmacist, call 1-855-ELIQUIS (1-855-354-7847), or go to www.ELIQUIS.com.

Manufactured by:

Bristol-Myers Squibb Company Princeton, New Jersey 08543 USA

Marketed by:

Bristol-Myers Squibb Company Princeton, New Jersey 08543 USA

and Pfizer Inc

New York, New York 10017 USA COUMADIN® is a trademark of Bristol-Myers Squibb Pharma Company







© 2013 Bristol-Myers Squibb Company



# Millions Demand America's Purest Silver Dollar. Shouldn't You?

### **Secure Your New 2014 Eagle Silver Dollars Now!**

Millions of people collect the American Eagle Silver Dollar. In fact it's been the country's most popular Silver Dollar for over two decades. Try as they might, that makes it a very hard "secret" to keep quiet. And right now, many of those same people are lining up to secure the brand new 2014 U.S. Eagle Silver Dollars — placing their orders now to ensure that they get America's newest Silver Dollar —in stunning Brilliant Uncirculated condition — before millions of others beat you to it.

### **America's Brand New Silver Dollar**

This is a strictly limited release of one of the most beautiful silver coins in the world. Today you have the opportunity to secure these massive, hefty one full Troy ounce U.S. Silver Dollars in Brilliant Uncirculated condition. The nearly 100-year-old design features walking Lady Liberty draped in a U.S. flag, while the other side depicts a majestic U.S. eagle, thirteen stars, and an American shield.

But the clock is ticking...

### The Most Affordable Precious Metal—GOVERNMENT GUARANTEED

Silver is by far the most affordable of all precious metals — and each full Troy ounce American Eagle Silver Dollar is government-guaranteed for its 99.9% purity, authenticity, and legal tender status.

### A Coin Flip You Can't Afford to Lose

Why are we releasing the most popular Silver Dollar in America for a remarkably affordable price? We're doing it to introduce you to what hundreds of thousands of smart

collectors and satisfied customers have known since 1984 — GovMint.com is the place to find the world's finest coins.

### **Timing is Everything**

Our advice? Keep this to yourself. The more people who know about this offer, the worse for you. Demand for Silver Eagles in recent years has shattered records. Experts predict that 2014 Silver Eagles may break them once again. Our supplies are limited and there is a strict limit of 40 per household.

### **30-Day Money-Back Guarantee**

You must be 100% satisfied with your 2014 American Eagle Silver Dollars or return them within 30 days of receipt for a prompt refund (*less all s/h*). Don't miss out on this exclusive release. Call immediately to secure these American Eagle Silver Dollars ahead of the crowd.

### 2014 American Eagle Silver Dollar BU

Your cost 1-4 Coins - \$27.95 each + s/h
5-9 Coins - \$27.75 each + s/h
10-19 Coins - \$27.50 each + s/h
20-40 Coins - \$27.25 each + s/h

Offer Limited to 40 per Household

For fastest service, call toll-free 24 hours a day

1-800-910-7267

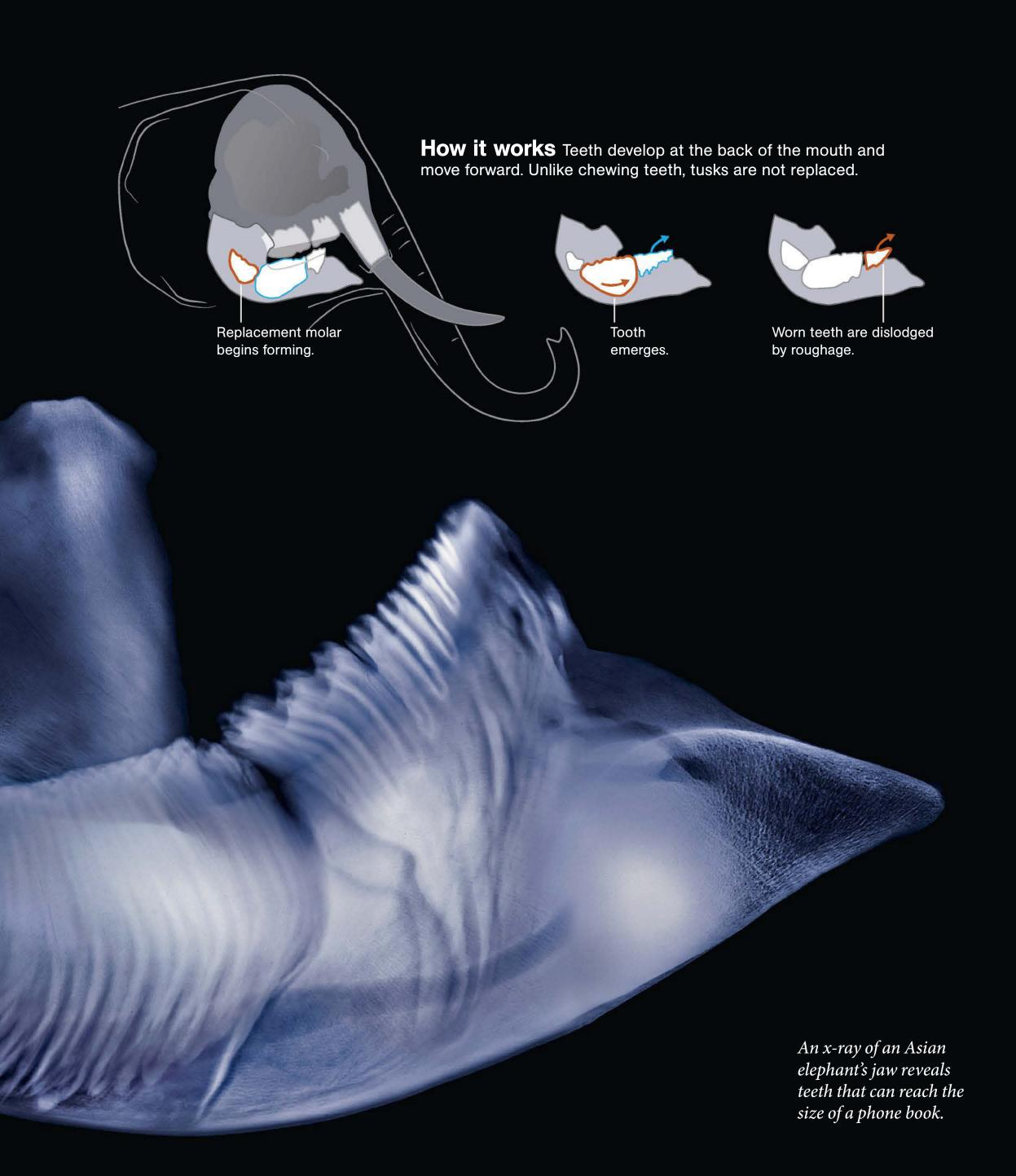
Offer Code PSE192-04 Please mention this code when you call.



14101 Southcross Drive W., Dept. PSE192-04 Burnsville, Minnesota 55337 **www.GovMint.com** 

Prices and availability subject to change without notice. Past performance is not a predictor of future performance. NOTE: GovMint.com® is a private distributor of worldwide government coin and currency issues and privately issued licensed collectibles and is not affiliated with the United States government. Facts and figures deemed accurate as of December 2013 ©2013 GovMint.com.





TEETH MAY BE the most essential organ elephants have, says veterinary dentist David Fagan. The reason is appetite. An African savanna elephant consumes between 400 and 600 pounds of vegetation a day, an Asian elephant about 300. To process that quantity of food, elephants need to chew constantly. They wear down each tooth until it's no longer useful. Then it falls out.

Most other mammals have two sets of teeth in their lifetimes. Elephants go through six. Each

set—one tooth on the top, one on the bottom—lasts about three years when an African savanna elephant is young but can be good for more than ten years later in life. Unlike human teeth, which sprout from the gum line, elephants' start at the back of the mouth and move forward like a conveyor belt.

It's an effective system until there aren't any teeth left. Elephants that live to old age—about 70 years in captivity—often succumb to starvation, unable to chew. —Daniel Stone

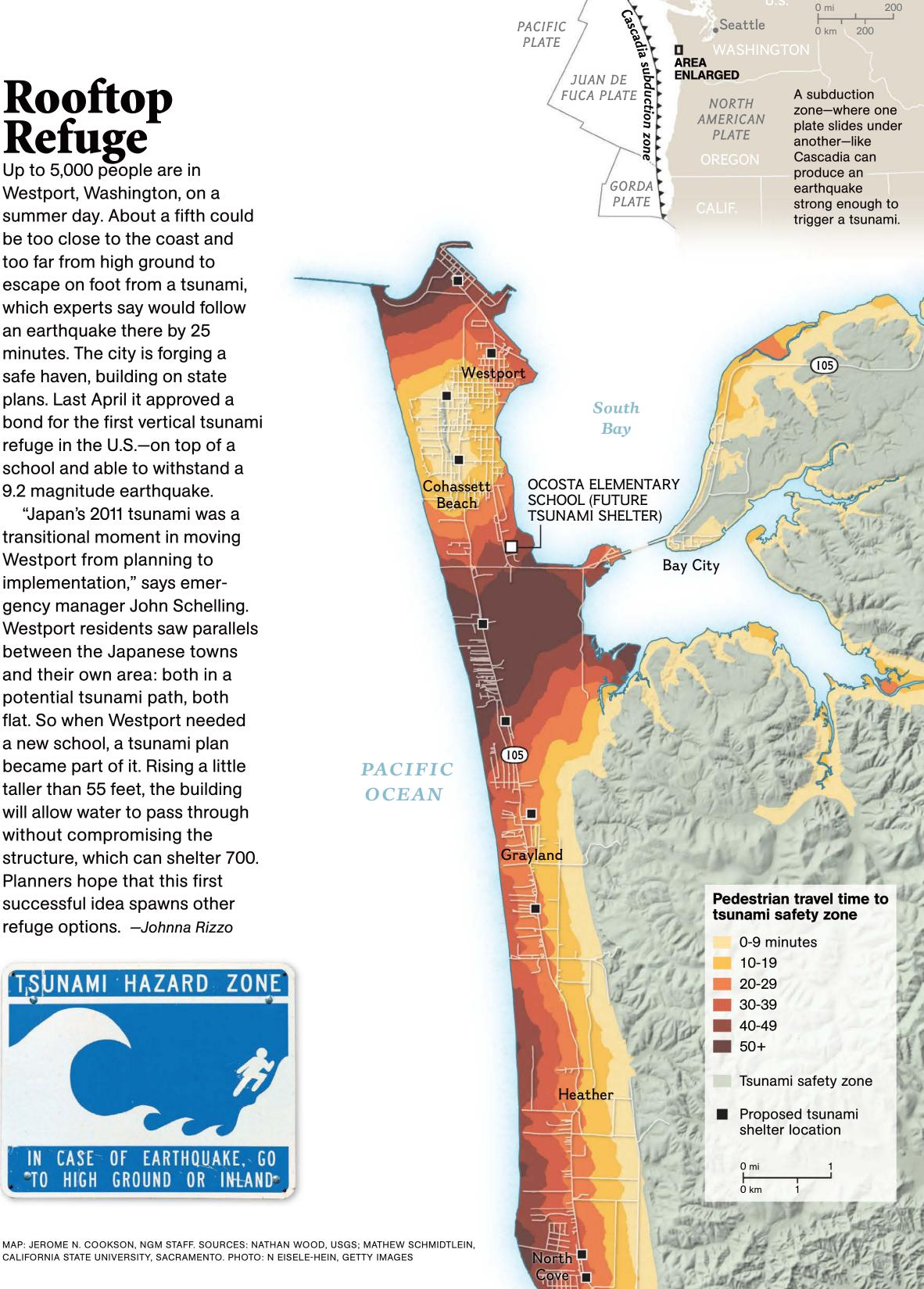


# Rooftop Refuge Up to 5,000 people are in

Westport, Washington, on a summer day. About a fifth could be too close to the coast and too far from high ground to escape on foot from a tsunami, which experts say would follow an earthquake there by 25 minutes. The city is forging a safe haven, building on state plans. Last April it approved a bond for the first vertical tsunami refuge in the U.S.—on top of a school and able to withstand a 9.2 magnitude earthquake.

"Japan's 2011 tsunami was a transitional moment in moving Westport from planning to implementation," says emergency manager John Schelling. Westport residents saw parallels between the Japanese towns and their own area: both in a potential tsunami path, both flat. So when Westport needed a new school, a tsunami plan became part of it. Rising a little taller than 55 feet, the building will allow water to pass through without compromising the structure, which can shelter 700. Planners hope that this first successful idea spawns other refuge options. - Johnna Rizzo









**Energy** is an issue that touches every person on the planet.

### Energy Challenge Be part of the solution. Take part in the challenge.

is a National Geographic initiative in partnership with Shell that convenes and engages influential citizens and key energy stakeholders in solutions-based thinking and dialogue about our shared energy future. It's a call-to-action to become actively involved, to learn more and do more—to change how we think about and consume energy so that we can all help tackle the big energy questions. Let's start now.

How will we drive change for smarter mobility?

### Stay informed with up-to-the-minute news and insights

**ENERGY NEWS** Trusted, balanced, independent global reporting with a scope and scale that stands apart.

### Test Your Energy I.Q.

**ENERGY QUIZZES** Featuring amazing facts and energy-saving tips.

### Join the debate and move the conversation forward

**THE BIG ENERGY QUESTION** • Encouraging solutions through diverse conversations.

### Engage with the world's experts

**ENERGY BLOG** A fascinating forum where experts keep issues front and center.

Do rapidly growing cities offer a blueprint for energy sustainability?

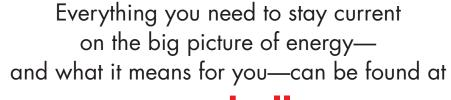




As we move to a population of 9 billion by mid-century, how do we manage the stress on the intersection of food, water, and energy?

What are the breakthroughs and new technologies that will enter the energy mix?





greatenergychallenge.com






A NATIONAL GEOGRAPHIC INITIATIVE IN PARTNERSHIP WITH SHELL









Fingertips grip wet objects, like this marble, better when they're "pruney."

Solid Grasp Linger in the bathtub long enough, and fingers and toes will prune. Those wrinkles may seem insignificant, but they could be rooted in evolution.

Puckered digits were once thought to be just the bloated result of water absorption. Then Newcastle University evolutionary biologist Tom Smulders heard about another theory—that the lines promote water runoff and aid adhesion, like treads on a tire. Smulders confirmed that pruney fingers have the advantage in wet conditions.

He's only just scratched the surface of how the wrinkles work. For now, though, his findings could boost the theory that a million years ago the ancestors of modern humans went through a semiaquatic state, when skin folds might have helped toes cling to slick rocks and fingers catch wriggling fish. -Catherine Zuckerman

### **Silent Flight**

German engineers have a flight plan: mimic barn owls' quiet aerial maneuvering to make less noisy airfoils for human aviation. Nocturnal hunters, barn owls use acoustics to locate prey, so they can't be distracted by noises of their own making.

Key to a barn owl's stealth is flying slowly, with very little flapping. Its steep wing curve is a particular asset: It's especially good at creating the low pressure on the top side that sucks the wings upward, says lead researcher **Thomas Bachmann.** Plumage plays a part too. Owls have extremely dense coats, and their feathers' soft texture muffles sound. Fringes on the edges of feathers may also lead to ways to downplay turbulence.

-Johnna Rizzo





Diabetic Nerve Pain (or pain from Diabetic Peripheral Neuropathy) is characterized by shooting, burning, pins and needles symptoms. Lyrica provides effective pain relief so patients feel better.\*

Some patients also had a significant reduction of pain in as early as one week. And, Lyrica is not a narcotic.\*\*

Ask your doctor about Lyrica today.

\*Individual results may vary. \*\*Those who have had a drug or alcohol problem may be more likely to misuse Lyrica. We asked Phyllis to tell us about her experience with Lyrica. To hear Phyllis's story visit Lyrica.com.

Prescription Lyrica is not for everyone. Tell your doctor right away about any serious allergic reaction that causes swelling of the face, mouth, lips, gums, tongue, throat, or neck or any trouble breathing, rash, hives or blisters. Lyrica may cause suicidal thoughts or actions in a very small number of people. Patients, family members or caregivers should call the doctor right away if they notice suicidal thoughts or actions, thoughts of self harm, or any unusual changes in mood or behavior. These changes may include new or worsening depression, anxiety, restlessness, trouble sleeping, panic attacks, anger, irritability, agitation, aggression, dangerous impulses or violence, or extreme increases in activity or talking. If you have suicidal thoughts or actions, do not stop Lyrica without first talking to your doctor. Lyrica may cause swelling of your hands, legs and feet. Some of the most common side effects of Lyrica are dizziness and sleepiness. Do not drive or work with machines until you know how Lyrica affects you. Other common side effects are blurry vision, weight gain, trouble concentrating, dry mouth, and feeling "high." Also, tell your doctor right away about muscle pain along with feeling sick and feverish, or any changes in your eyesight including blurry vision or any skin sores if you have diabetes. You may have a higher chance of swelling, hives or gaining weight if you are also taking certain diabetes or high blood pressure medicines. Do not drink alcohol while taking Lyrica. You may have more dizziness and sleepiness if you take Lyrica with alcohol, narcotic pain medicines, or medicines for anxiety. If you have had a drug or alcohol problem, you may be more likely to misuse Lyrica. Tell your doctor if you are planning to father a child. Talk with your doctor before you stop taking Lyrica or any other prescription medication.

Please see Important Risk Information for Lyrica on the following page.

To learn more visit www.lyrica.com or call toll-free 1-888-9-LYRICA (1-888-959-7422).

You are encouraged to report negative side effects of prescription drugs to the FDA.

Visit www.FDA.gov/medwatch or call 1-800-FDA-1088.

PBP537409-02 ©2013 Pfizer Inc. All rights reserved. March 2013

### IMPORTANT FACTS



(LEER-i-kah)

### IMPORTANT SAFETY INFORMATION ABOUT LYRICA

LYRICA may cause serious, even life threatening, allergic reactions. Stop taking LYRICA and call your doctor right away if you have any signs of a serious allergic reaction:

- Swelling of your face, mouth, lips, gums, tongue, throat or neck
- Have any trouble breathing
- Rash, hives (raised bumps) or blisters

Like other antiepileptic drugs, LYRICA may cause suicidal thoughts or actions in a very small number of people, about 1 in 500.

Call your doctor right away if you have any symptoms, especially if they are new, worse or worry you, including:

- suicidal thoughts or actions
- new or worse depression
- new or worse anxiety
- feeling agitated or restless
- panic attacks
- trouble sleeping
- new or worse irritability
- acting aggressive, being angry, or violent
- acting on dangerous impulses
- an extreme increase in activity and talking
- other unusual changes in behavior or mood

If you have suicidal thoughts or actions, do not stop LYRICA without first talking to your doctor.

LYRICA may cause swelling of your hands, legs and feet.

This swelling can be a serious problem with people with heart problems.

LYRICA may cause dizziness or sleepiness.

Do not drive a car, work with machines, or do other dangerous things until you know how LYRICA affects you. Ask your doctor when it is okay to do these things.

### **ABOUT LYRICA**

LYRICA is a prescription medicine used in adults 18 years and older to treat:

- Pain from damaged nerves that happens with diabetes or that follows healing of shingles, or spinal cord injury
- Partial seizures when taken together with other seizure medicines
- Fibromyalgia (pain all over your body)

Who should NOT take LYRICA:

Anyone who is allergic to anything in LYRICA

### BEFORE STARTING LYRICA

Tell your doctor about all your medical conditions, including if you:

- Have had depression, mood problems or suicidal thoughts or behavior
- Have or had kidney problems or dialysis
- Have heart problems, including heart failure
- Have a bleeding problem or a low blood platelet count
- Have abused prescription medicines, street drugs or alcohol in the past
- Have ever had swelling of your face, mouth, tongue, lips, gums, neck, or throat (angioedema)
- Plan to father a child. It is not known if problems seen in animal studies can happen in humans.
- Are pregnant, plan to become pregnant or are breastfeeding. It is not known if LYRICA will harm your unborn baby. You and your doctor should decide whether you should take LYRICA or breast-feed, but you should not do both.

Tell your doctor about all your medicines. Include over-thecounter medicines, vitamins, and herbal supplements. LYRICA and other medicines may affect each other causing side effects. Especially tell your doctor if you take:

### **BEFORE STARTING LYRICA, continued**

• Angiotensin converting enzyme (ACE) inhibitors. You may have a higher chance for swelling and hives.

- Avandia® (rosiglitazone)\*, Avandamet® (rosiglitazone and metformin)\* or Actos® (pioglitazone)\*\* for diabetes. You may have a higher chance of weight gain or swelling of your hands or feet.
- Narcotic pain medicines (such as oxycodone), tranquilizers or medicines for anxiety (such as lorazepam). You may have a higher chance for dizziness and sleepiness.
- Any medicines that make you sleepy.

### POSSIBLE SIDE EFFECTS OF LYRICA

LYRICA may cause serious side effects, including:

- See "Important Safety Information About LYRICA."
- Muscle problems, pain, soreness or weakness along with feeling sick and fever
- Eyesight problems including blurry vision
- Weight gain. Weight gain may affect control of diabetes and can be serious for people with heart problems.
- Feeling "high"

If you have any of these symptoms, tell your doctor right away.

The most common side effects of LYRICA are:

- Dizziness
- Trouble concentrating
- Blurry vision
- Swelling of hands and feet
- Weight gain
- Sleepiness

If you have diabetes, you should pay extra attention to your skin while taking LYRICA.

• Dry mouth

### **HOW TO TAKE LYRICA**

Do:

- Take LYRICA exactly as your doctor tells you. Your doctor will tell you how much to take and when to take it. Take LYRICA at the same times each day.
- Take LYRICA with or without food.

### Don't:

- Drive a car or use machines if you feel dizzy or sleepy while taking LYRICA.
- Drink alcohol or use other medicines that make you sleepy while taking LYRICA.
- Change the dose or stop LYRICA suddenly. If you stop taking LYRICA suddenly, you may have headaches, nausea, diarrhea, trouble sleeping, increased sweating, or you may feel anxious. If you have epilepsy, you may have seizures more often.
- Start any new medicines without first talking to your doctor.

### **NEED MORE INFORMATION?**

- Ask your doctor or pharmacist. This is only a brief summary of important information.
- Go to www.lyrica.com or call 1-866-459-7422 (1-866-4LYRICA).

Uninsured? Need help paying for Pfizer medicines? Pfizer has programs that can help. Call **1-866-706-2400** or visit www.PfizerHelpfulAnswers.com.





PARKE–DAVIS, Division of Pfizer Inc., New York, NY 10017 © 2012 Pfizer Inc. All rights reserved. Printed in the USA. Version November 2012

\* Avandia and Avandamet are registered trademarks of GlaxoSmithKline. **Rx only**\*\* Actos is a registered trademark of Takeda Chemicals Industries, Ltd., and is used under license by Takeda Pharmaceuticals of America, Inc., and Eli Lilly and Co.

How to Outsmart a Millionaire

Only the "Robin Hood of Watchmakers" can steal the spotlight from a luxury legend for under \$200!

Italian sports car, dropping attitude like his \$14,000 watch made it okay for him to be rude. That's when I decided to roll up my sleeves and teach him a lesson.

"Nice watch," I said, pointing to his and holding up mine. He nodded like we belonged to the same club. We did, but he literally paid 100 times more for his membership. Bigshot bragged about his five-figure purchase, a luxury heavyweight from the titan of high-priced timepieces. I told him that mine was the *Stauer Corso, a 27-jewel automatic classic now available for only \$179.* And just like that, the man was at a loss for words.

The Stauer *Corso* is proof that the worth of a watch doesn't depend on the size of its price tag. Our factory spent over \$40 million on Swiss-made machinery to insure the highest quality parts. Each timepiece takes six months and over 200 individual precision parts to create the complex assembly. Peer through the exhibition back to see the 27-jeweled automatic movement in action and you'll understand why we can only offer the *Corso* in a limited edition.

Our specialty is vintage automatic movements. The *Corso* is driven by a self-winding design, inspired by a 1923 patent. Your watch will never need batteries. Every second of power is generated by the movement of your body. The dial features a trio of complications including a graphic day/night display. The *Corso* secures with a two-toned stainless steel bracelet and is water-resistant to 3 ATM.

**Your satisfaction is 100% guaranteed.** Test drive the Stauer *Corso*. If you don't love it, send it back within 30 days and we'll refund every dollar of your purchase price. And you're welcome to keep the \$99 sunglasses as our gift! Spending more doesn't make you smarter. But saving thousands on a watch this stunning will leave you feeling (and looking) like a genius!

### A Stauer Exclusive Not Sold in Stores

Ostentatious Overpriced Competitors Price \$14,575.00

Stauer's Corso Timepiece — <u>PLUS</u> Free \$99 Stauer Flyboy Optics™ Sunglasses — only \$179 +S&P

Call now to take advantage of this fantastic offer with our 30-day money back guarantee.

1-800-859-1626

Promotional Code CSW457-06
Please mention this code when you call.





Corso and these

Optics™ Sunglasses

(a \$99 value) are

Stauer Flyboy

yours **FREE**!

Stauer 8

Stauer®

Flyboy Optics<sup>n</sup>

Sunglasses with

UV protection

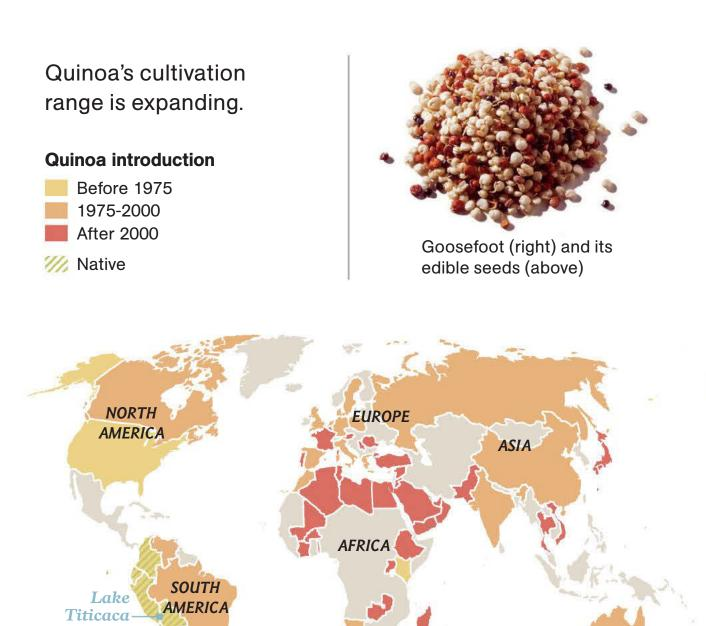
14101 Southcross Drive W.,
Dept. CSW457-06
Burnsville, Minnesota 55337
www.stauer.com

60

**Keen on Quinoa** Quinoa's reputation is blossoming. The seed of a goosefoot species that originated in Peru and Bolivia around Lake Titicaca, it's been a staple of Andean cuisine for millennia. Over the past decade other cultures have developed a taste for it too. Since 2007 U.S. imports have risen from 7 million to more than 70 million pounds a year.

This growing appetite is affecting South America. Farmers are struggling to meet demand, and some urban populations can't afford the resulting price increases. To cash in on the crop's popularity, countries on other continents have begun moving from consumer to cultivator. There are now quinoa farms in 56 countries, including France, Thailand, Australia, and the U.S. Quinoa is also being grown in Africa, where the UN hopes its high protein content will help fight hunger.

The long-term objective is diversity, says Kevin Murphy, a plant breeder at Washington State University. "There are hundreds of varieties of quinoa, and our goal is to develop the ideal one for different climates." For now most retail stores in the U.S. remain stocked with Andean quinoa. With continued crop experimentation, though, Murphy adds, it won't be long before locally grown—and less expensive—becomes an everyday option. —Catherine Zuckerman






PHOTOS: MARK THIESSEN, NGM STAFF. NGM MAPS. SOURCE: DIDIER BAZILE, CIRAD, FRANCE

**AUSTRALI** 



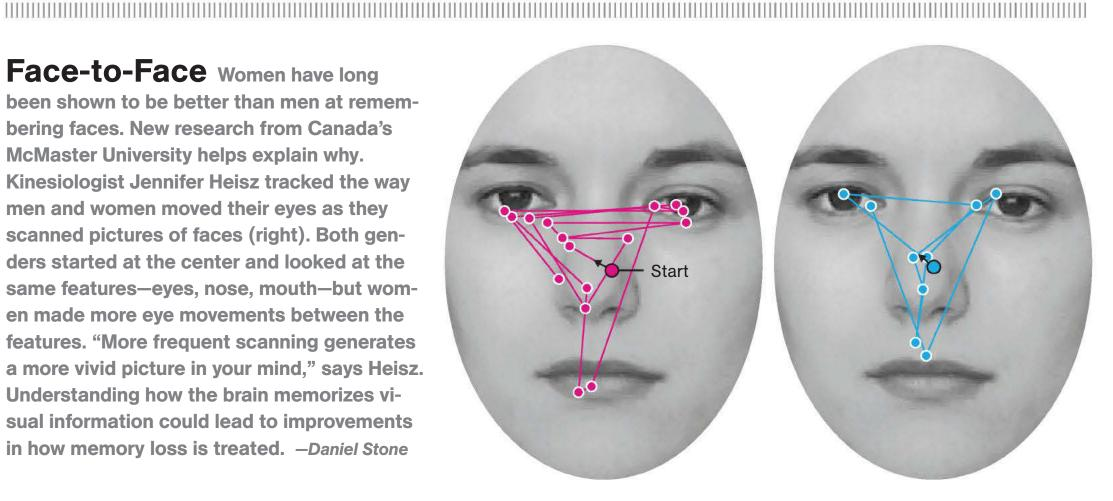




## **Early Bird**


There's a new branch on the avian family tree. A 50-million-year-old fossilized bird found in Wyoming is thought to be an extinct cousin of modern hummingbirds and swifts. Based on the fossil's well-preserved plumage, paleontologist Daniel Ksepka believes Eocypselus rowei—four inches from head to tail-would have been a conventional flier. Its descendants' feathers specialized, growing long so swifts could stay aloft all day and short so hummingbirds could hover. -Catherine Zuckerman


### Face-to-Face Women have long been shown to be better than men at remembering faces. New research from Canada's McMaster University helps explain why. Kinesiologist Jennifer Heisz tracked the way men and women moved their eyes as they scanned pictures of faces (right). Both genders started at the center and looked at the same features-eyes, nose, mouth-but women made more eye movements between the features. "More frequent scanning generates a more vivid picture in your mind," says Heisz. Understanding how the brain memorizes visual information could lead to improvements in how memory loss is treated. -Daniel Stone

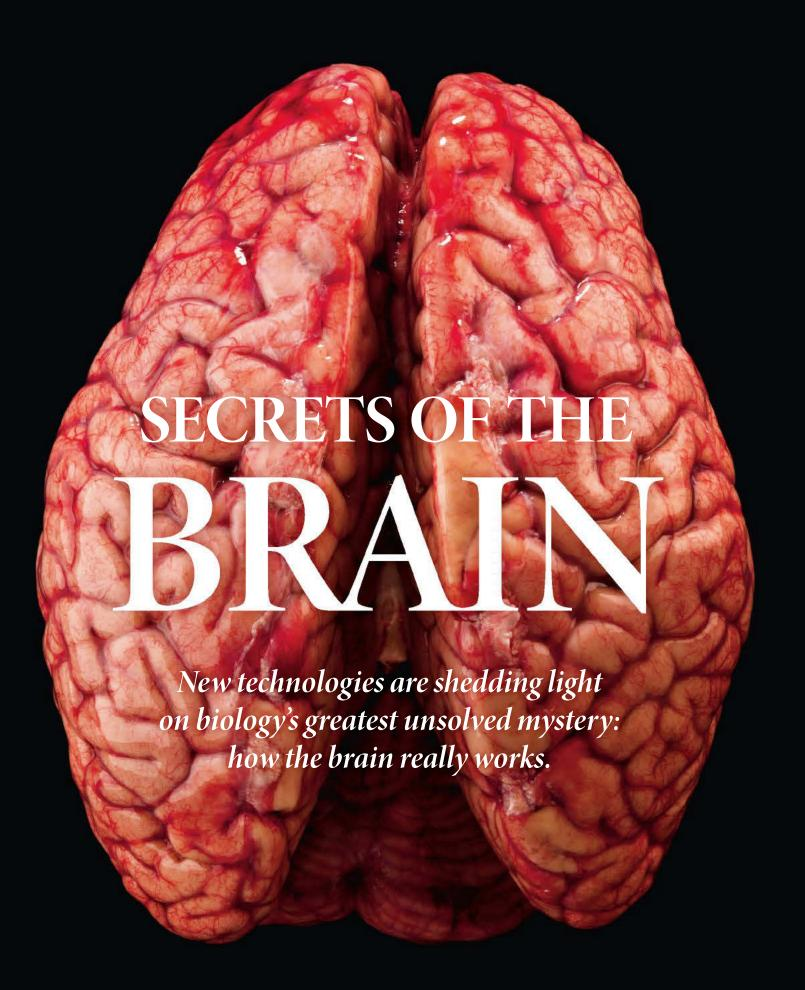


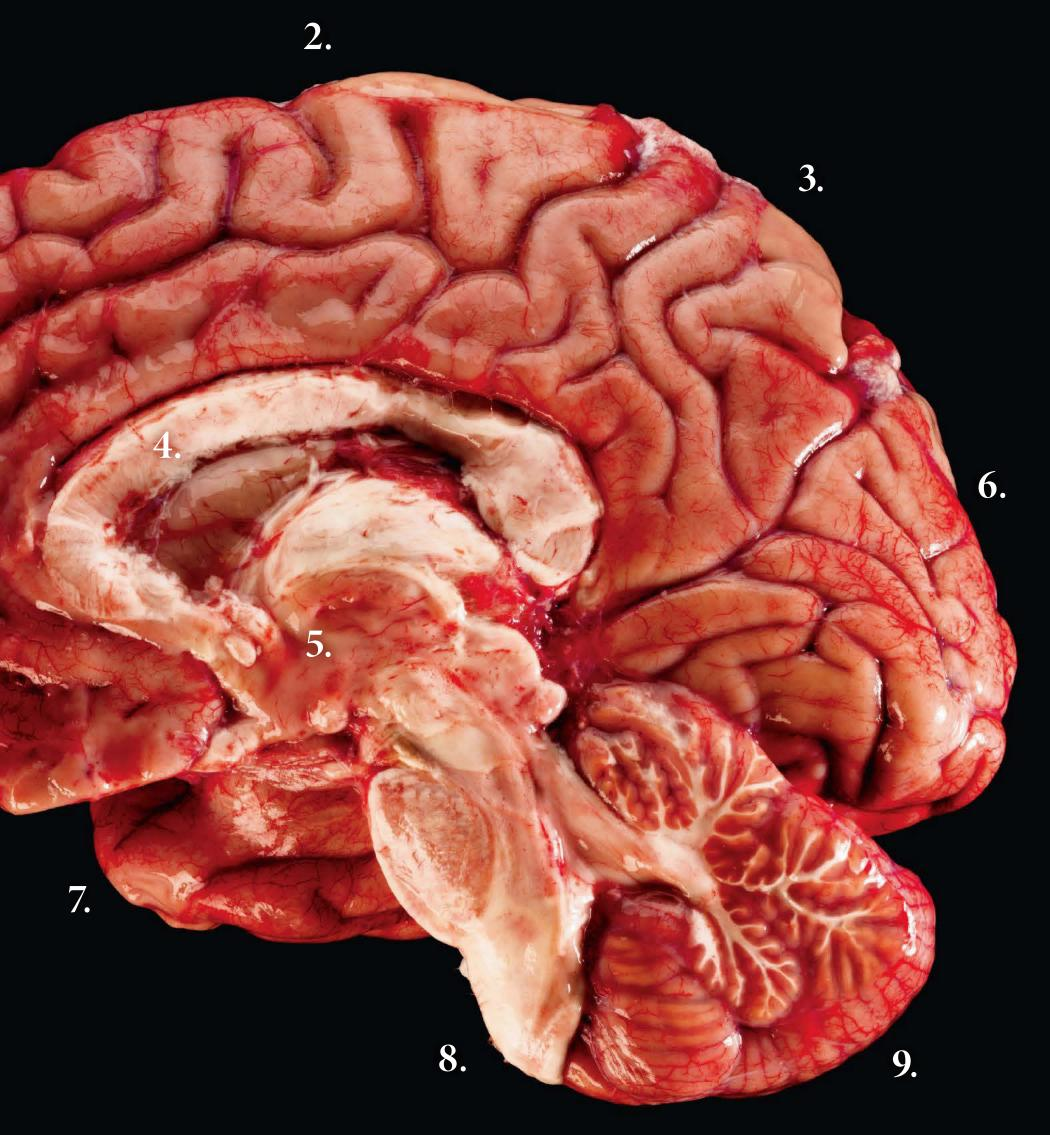
**EYE SPY** Dots represent instances—observed over the course of five seconds—when each gender fixated on a facial feature.











- 1. Frontal cortex
- 2. Motor cortex
- 3. Parietal lobe
- 4. Corpus callosum5. Thalamus

- 6. Occipital lobe 7. Temporal lobe 8. Brain stem
- 9. Cerebellum



# THE COLOR OF THOUGHT

The brain's many regions are connected by some 100,000 miles of fibers called white matter—enough to circle the Earth four times. Images like this, taken at the Martinos Center, reveal for the first time the specific pathways underlying cognitive functions. The pink and orange bundles, for example, transmit signals critical for language.

VAN WEDEEN AND L. L. WALD, MARTINOS CENTER FOR BIOMEDICAL IMAGING, HUMAN CONNECTOME PROJECT



# BY CARL ZIMMER PHOTOGRAPHS BY ROBERT CLARK

an Wedeen strokes his halfgray beard and leans toward his computer screen, scrolling through a cascade of files. We're sitting in a windowless library, surrounded by speckled boxes of old letters, curling issues of sci-

entific journals, and an old slide projector that no one has gotten around to throwing out.

"It'll take me a moment to locate your brain," he says.

On a hard drive Wedeen has stored hundreds of brains—exquisitely detailed 3-D images from monkeys, rats, and humans, including me. Wedeen has offered to take me on a journey through my own head.

"We'll hit all the tourist spots," he promises, smiling.

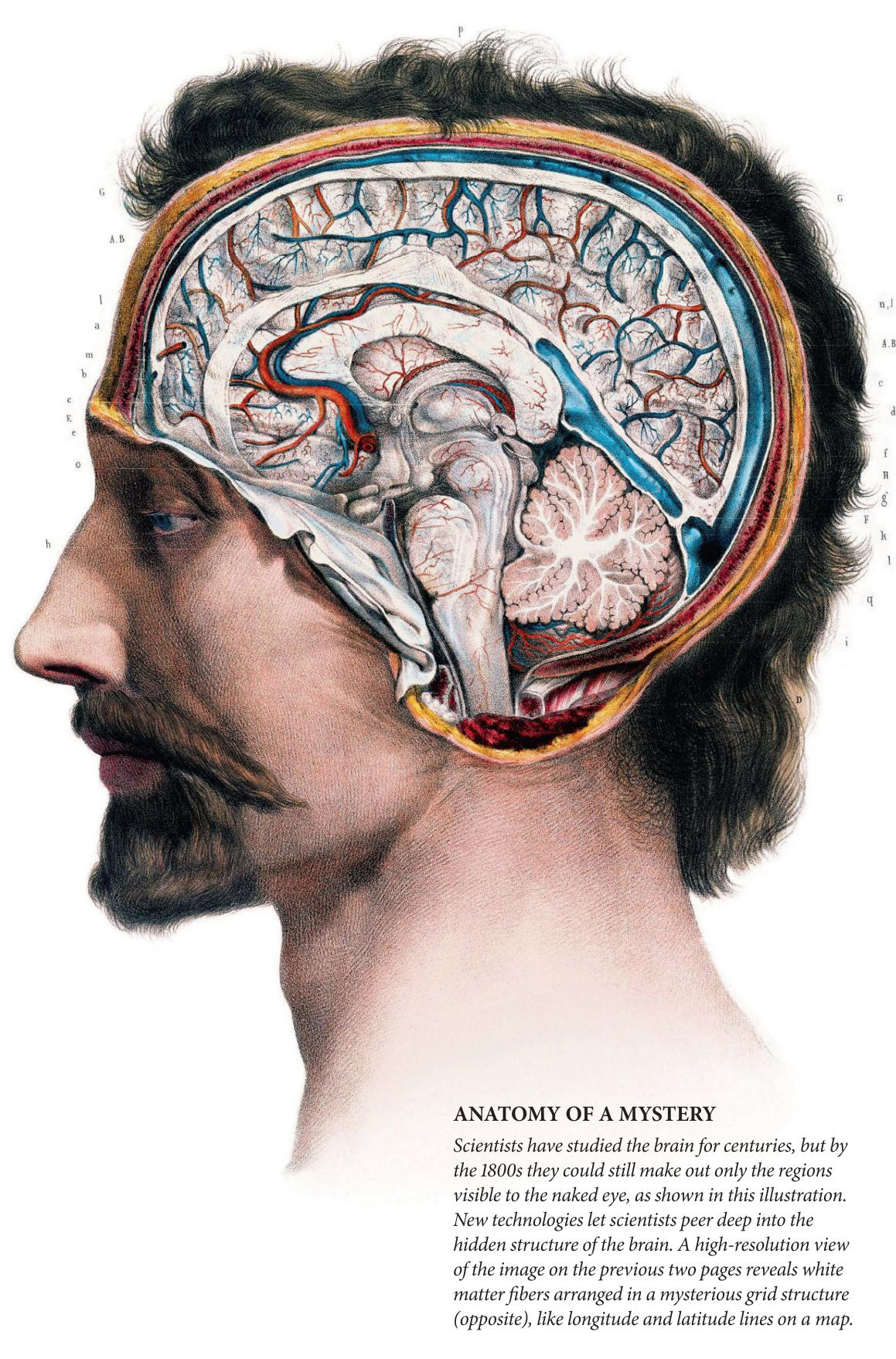
This is my second trip to the Martinos Center for Biomedical Imaging, located in a former ship-rope factory on Boston Harbor. The first time, a few weeks ago, I offered myself as a neuroscientific guinea pig to Wedeen and his colleagues. In a scanning room I lay down on a slab, the back of my head resting in an open plastic box. A radiologist lowered a white plastic helmet over my face. I looked up at him through two eyeholes as he screwed the helmet tight, so that the 96 miniature antennas it contained

would be close enough to my brain to pick up the radio waves it was about to emit. As the slab glided into the cylindrical maw of the scanner, I thought of *The Man in the Iron Mask*.

The magnets that now surrounded me began to rumble and beep. For an hour I lay still, eyes closed, and tried to keep myself calm with my own thoughts. It wasn't easy. To squeeze as much resolution as possible out of the scanner, Wedeen and his colleagues had designed the device with barely enough room for a person of my build to fit inside. To tamp down the panic, I breathed smoothly and transported myself to places in my memory, at one point recalling how I had once walked my nine-year-old daughter to school through piles of blizzard snow.

As I lay there, I reflected on the fact that all of these thoughts and emotions were the creation of the three-pound loaf of flesh that was under scrutiny: my fear, carried by electrical impulses converging in an almond-shaped chunk of tissue in my brain called the amygdala, and the calming response to it, marshaled in regions of my frontal cortex. My memory of my walk with my daughter was coordinated by a seahorse-shaped fold of neurons called the hippocampus, which reactivated a vast web of links throughout my brain that had first fired when I had clambered over the snowbanks and formed those memories.

I was submitting to this procedure as part of my cross-country reporting to chronicle one of the great scientific revolutions of our times: the stunning advances in understanding the workings of the human brain. Some neuroscientists are zooming in on the fine structure of individual nerve cells, or neurons. Others are charting the biochemistry of the brain, surveying how our billions of neurons produce and employ thousands of different kinds of proteins. Still others, Wedeen among them, are creating in unprecedented detail representations of the brain's wiring: the network of some 100,000 miles of nerve fibers, called white matter, that connects the various components of the mind, giving rise to everything we think, feel, and perceive. The U.S. government is throwing its weight behind this research through the Brain Research



# BURROWING DOWN TO SINGLE NERVE CELLS MAY FINALLY PROVIDE ANSWERS TO BASIC QUESTIONS ABOUT THE BRAIN.

through Advancing Innovative Neurotechnologies (BRAIN) Initiative. In an announcement last spring President Barack Obama said that the large-scale project aimed to speed up the mapping of our neural circuitry, "giving scientists the tools they need to get a dynamic picture of the brain in action."

As they see the brain in action, neuroscientists can also see its flaws. They are starting to identify differences in the structure of ordinary brains and brains of people with disorders such as schizophrenia, autism, and Alzheimer's disease. As they map the brain in greater detail, they may learn how to diagnose disorders by their effect on anatomy, and perhaps even understand how those disorders arise.

On my return trip to his lab Wedeen finally locates the image from my session in the scanner. My brain appears on his screen. His technique, called diffusion spectrum imaging, translates radio signals given off by the white matter into a high-resolution atlas of that neurological Internet. His scanner maps bundles of nerve fibers that form hundreds of thousands of pathways carrying information from one part of my brain to another. Wedeen paints each path a rainbow of colors, so that my brain appears as an explosion of colorful fur, like a psychedelic Persian cat.

Wedeen focuses in on particular pathways, showing me some of the circuitry important to language and other kinds of thought. Then he pares away most of the pathways in my brain, so that I can more easily see how they're organized. As he increases the magnification, something astonishing takes shape before me. In spite of the dizzying complexity of the circuits, they all intersect at right angles, like the lines on a sheet of graph paper.

"It's all grids," says Wedeen.

When Wedeen first unveiled the grid structure of the brain, in 2012, some scientists were skeptical, wondering if he'd uncovered only part of a much more tangled anatomy. But Wedeen

Carl Zimmer wrote on bringing back extinct species in the April 2013 issue. Robert Clark's previous story, on sugar, was in the August 2013 issue.

is more convinced than ever that the pattern is meaningful. Wherever he looks—in the brains of humans, monkeys, rats—he finds the grid. He notes that the earliest nervous systems in Cambrian worms were simple grids—just a pair of nerve cords running from head to tail, with runglike links between them. In our own lineage the nerves at the head end exploded into billions but still retained that gridlike structure. It's possible that our thoughts run like streetcars along these white matter tracks as signals travel from one region of the brain to another.

"There's zero chance that there are not principles lurking in this," says Wedeen, peering intently at the image of my brain. "We're just not yet in a position to see the simplicity."

scientists are learning so much about the brain now that it's easy to forget that for much of history we had no idea at all how it worked or even what it was. In the ancient world physicians believed that the brain was made of phlegm. Aristotle looked on it as a refrigerator, cooling off the fiery heart. From his time through the Renaissance, anatomists declared with great authority that our perceptions, emotions, reasoning, and actions were all the result of "animal spirits"—mysterious, unknowable vapors that swirled through cavities in our head and traveled through our bodies.

The scientific revolution in the 17th century began to change that. The British physician Thomas Willis recognized that the custardlike tissue of the brain was where our mental world existed. To understand how it worked, he dissected brains of sheep, dogs, and expired patients, producing the first accurate maps of the organ.

It would take another century for researchers to grasp that the brain is an electric organ. Instead of animal spirits, voltage spikes travel through it and out into the body's nervous system. Still, even in the 19th century scientists knew little about the paths those spikes followed. The Italian physician Camillo Golgi argued that the brain was a seamless connected web. Building on Golgi's research, the Spanish scientist Santiago Ramón y Cajal tested new ways of staining individual

neurons to trace their tangled branches. Cajal recognized what Golgi did not: that each neuron is a distinct cell, separate from every other one. A neuron sends signals down tendrils known as axons. A tiny gap separates the ends of axons from the receiving ends of neurons, called dendrites. Scientists would later discover that axons dump a cocktail of chemicals into the gap to trigger a signal in the neighboring neuron.

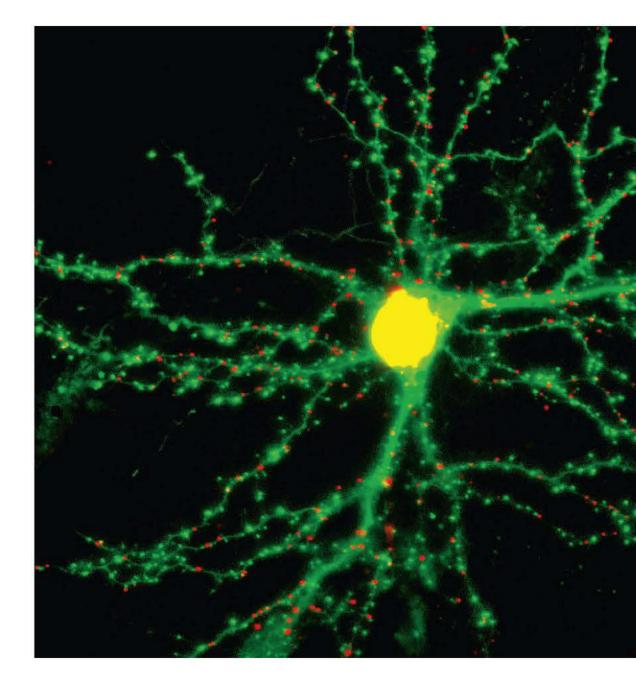
Ramón y Cajal Professor of Arts and Sciences at Harvard, carrying Cajal's project into the 21st century. Instead of making pen-and-ink drawings of neurons stained by hand, he and his colleagues are creating extremely detailed three-dimensional images of neurons, revealing every bump and stalk branching from them. By burrowing down to the fine structure of individual nerve cells, they may finally get answers to some of the most basic questions about the nature of the brain. Each neuron has on average 10,000 synapses. Is there some order to their connections to other neurons, or are they random? Do they prefer linking to one type of neuron over others?

To produce the images, Lichtman and his colleagues load pieces of preserved mouse brain into a neuroanatomical version of a deli meat slicer, which pares off layers of tissue, each less than a thousandth the thickness of a strand of human hair. The scientists use an electron microscope to take a picture of each cross section, then use a computer to order them into a stack. Slowly a three-dimensional image takes shape—one that the scientists can explore as if they were in a submarine traveling through an underwater kelp forest.

"Everything is revealed," says Lichtman.

The only problem is the sheer enormity of "everything." So far the largest volume of a mouse's brain that Lichtman and his colleagues have managed to re-create is about the size of a grain of salt. Its data alone total a hundred terabytes, the amount of data in about 25,000 high-definition movies.

Once the scientists have gathered this information, the really hard work begins: looking



## THE GLOW OF MEMORY

When you form a memory, "there's a physical change in the brain," says Don Arnold, of the University of Southern California. Red and green dots on the branches extending from this rat neuron show where it contacts other neurons. As the rat forms new memories, new dots appear and old ones vanish.

for the rules that organize the brain's seeming chaos. Recently Lichtman's postdoctoral researcher Narayanan Kasthuri set out to analyze every detail in a cylinder of mouse brain tissue measuring just a thousand cubic microns—a volume 1/100,000 the size of a grain of salt. He selected a region surrounding a short segment of a single axon, seeking to identify every neuron that passed through it.

That minuscule patch of brain turned out to be like a barrel of seething snakes. Kasthuri found a thousand axons and about 80 dendrites, each making about 600 connections with other neurons inside the cylinder. "It's a wake-up call to how much more complicated brains are than the way we think about them," says Lichtman.











Caltech and UCLA scientists use pictures of celebrities to study how the brain processes what the eyes see. In 2005 they found an individual nerve cell that fired only when subjects were shown pictures of Jennifer Aniston. Another neuron responded only to pictures of Halle Berry—even when she was masked as Catwoman. Follow-up studies suggest that relatively few neurons are involved in representing any given person, place, or concept, making the brain staggeringly efficient at storing information.





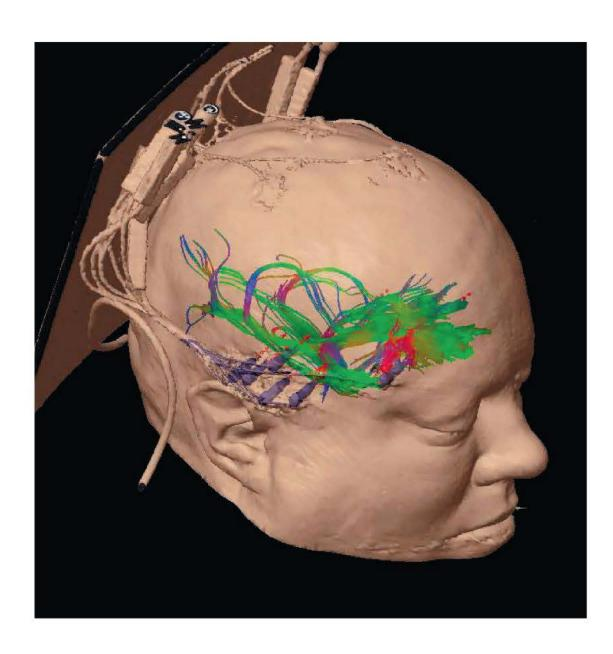












# **LISTENING IN**

How did scientists discover the "Jennifer Aniston neuron"? At UCLA's Medical Center for Neuroscience electrodes are implanted in the brains of epileptic patients such as Crystal Hawkins. The next time she has a seizure, the electrodes will pinpoint its source, allowing neurosurgeons to target what brain tissue to remove. The electrodes also provide a rare opportunity to eavesdrop on neurons functioning normally, which led to the discovery of nerve cells that respond to specific faces.

# THE SECRET TO MANY DISEASES MAY BE HIDING IN THE BRAIN'S GENES, AS THEY SHUT DOWN OR SWITCH ON ABNORMALLY.

Complicated, but not random. Lichtman and Kasthuri discovered that every neuron made nearly all its connections with just one other one, scrupulously avoiding a connection with almost all the other neurons packed tightly around it. "They seem to care who they're connected to," Lichtman says.

Lichtman can't say yet whether this fastidious pattern is a general rule or a feature of just the tiny area of mouse brain he sampled. Even as they scale up the technology, he and his colleagues will need another two years to complete a scan of all 70 million neurons in a mouse. I ask about scanning an entire human brain, which contains a thousand times more neurons than a mouse's.

"I don't dwell on that," he says, with a laugh.

"It's too painful."

WHEN AND IF LICHTMAN completes his threedimensional portrait of the brain, it will reveal much—but it will still be only an exquisitely detailed sculpture. His imaged neurons are hollow models; real neurons are crammed with living DNA, proteins, and other molecules. Each type of neuron uses a distinct set of genes to build the molecular machinery it needs to do its own job. Light-sensitive neurons in the eyes produce photon-catching proteins, for example, and neurons in a region called the substantia nigra produce a protein called dopamine, crucial to our sense of reward. The geography of proteins is essential to understanding how the brain works and how it goes awry. In Parkinson's disease the substantia nigra neurons produce less dopamine than normal, for reasons that aren't yet clear. Alzheimer's disease scatters tangles of protein through the brain, although scientists have yet to firmly settle on how those tangles give rise to the devastating dementia the disease causes.

A map of the brain's molecular machinery called the Allen Brain Atlas has been generated at the Allen Institute for Brain Science in Seattle, founded ten years ago with funds from Microsoft co-founder Paul Allen. Using the brains of recently deceased people, donated by their families, researchers there use a high-resolution magnetic resonance imaging (MRI) scan of each

brain as a three-dimensional road map, then slice it into microscopically thin sections that are mounted on glass slides. They then douse the sections with chemicals that reveal the presence of active genes harbored in the neurons.

So far the researchers have mapped the brains of six people, charting the activity of 20,000 protein-coding genes at 700 sites within each brain. It's a colossal amount of data, and they've only begun to make sense of it. The scientists estimate that 84 percent of all the genes in our DNA become active somewhere in the adult brain. (A simpler organ like the heart or pancreas requires far fewer genes to work.) In each of the 700 sites the scientists studied, the neurons switch on a distinct collection of genes. In a preliminary survey of two regions of the brain, the scientists compared a thousand genes that were already known to be important for neuron function. From one person to the next, the areas of the brain where each of those genes was active were practically identical. It looks as if the brain has a finely grained genetic landscape, with special combinations of genes carrying out tasks in different locations. The secret to many diseases of the brain may be hiding in that landscape, as certain genes shut down or switch on abnormally.


All the information from the Allen Brain Atlas is posted online, where other scientists can navigate through the data with custom-made software. Already they're making new discoveries. A team of Brazilian scientists, for instance, has used it to study a devastating brain disorder called Fahr's disease, which calcifies regions deep inside the brain, leading to dementia. Some cases of Fahr's disease had already been linked to a mutation in the gene *SLC20A2*. In the atlas the scientists found that SLC20A2 is most active in precisely the regions that are targeted by the disease. They also found a network of other genes that is most active in the same areas, and now they're trying to find out whether they're involved in Fahr's disease as well.

OF ALL THE NEW WAYS of visualizing the brain, perhaps the most remarkable is one invented by Stanford neuroscientist and psychiatrist

## INTIMATE VIEW

Two hundred sections of a piece of mouse brain, each less than 1/1,000 the thickness of a human hair, are readied to be imaged by an electron microscope.

Arranged in stacks, 10,000 such photomicrographs form a 3-D model no larger than a grain of salt (in tweezers). A human brain visualized at this level of detail would require an amount of data equal to all the written material in all the libraries of the world.





# AVOYAGE INTO THE BIRAIN

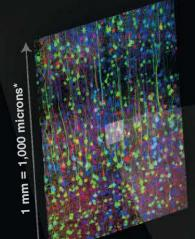


Thought, feeling, sense, action—all derive from unimaginably complex interactions among billions of nerve cells. A section of mouse brain (above) no larger than a grain of salt serves as a window into this hidden world.



An image a millimeter high-less than fourhundredths of an inch-shows nerve cells arranged in orderly layers and columns.

\*The 1-mm image is from a different data set than the other images.



#### **ANATOMY OF A NERVE CELL**

#### Cell body


The neuron's powerhouse, responsible for generating energy and synthesizing proteins



#### **Dendrites**

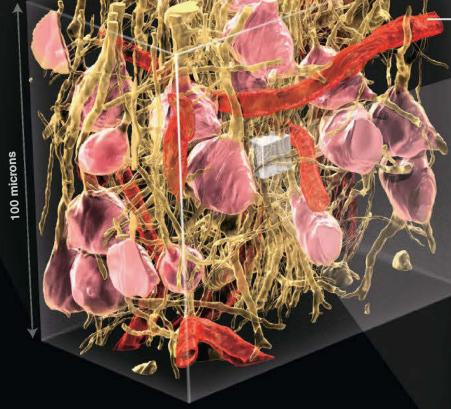
**Blood vessels** 

Branching projections that pick up signals from other neurons

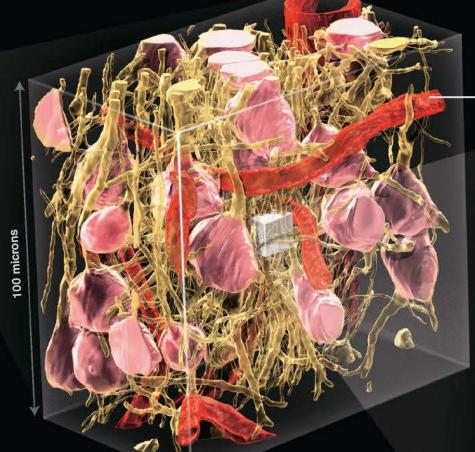


# **DEEP BRAIN DIVE**

For the first time scientists can visualize how neurons actually connect with one another. The three blocks at right have been colorized but are not an artist's conception: They show, at increasing levels of magnification, real neurons in part of a mouse's brain receiving signals from the face. Technology may soon make possible a similar reconstruction of an entire mouse brain-and eventually of the vastly more complicated architecture of the human brain, opening the way for advances in understanding schizophrenia, depression, and other mental diseases.



A section a hundredth the size reveals blood vessels among pink cell bodies and a tangle of their axons and dendrites.



#### HALF THE WORLD'S HARD DRIVES

Visualizing neurons at the level of detail shown in these images requires unprecedented computing power. Producing an image of an entire human brain at the same resolution would consume nearly half the world's current digital storage capacity.

> Storage capacity needed to produce mouse brain image 450,000 terabytes

Storage capacity needed to produce human brain image 1.3 billion terabytes

Global digital storage, 2012: 2.7 billion terabytes



thi

sh

de

de

inf

се

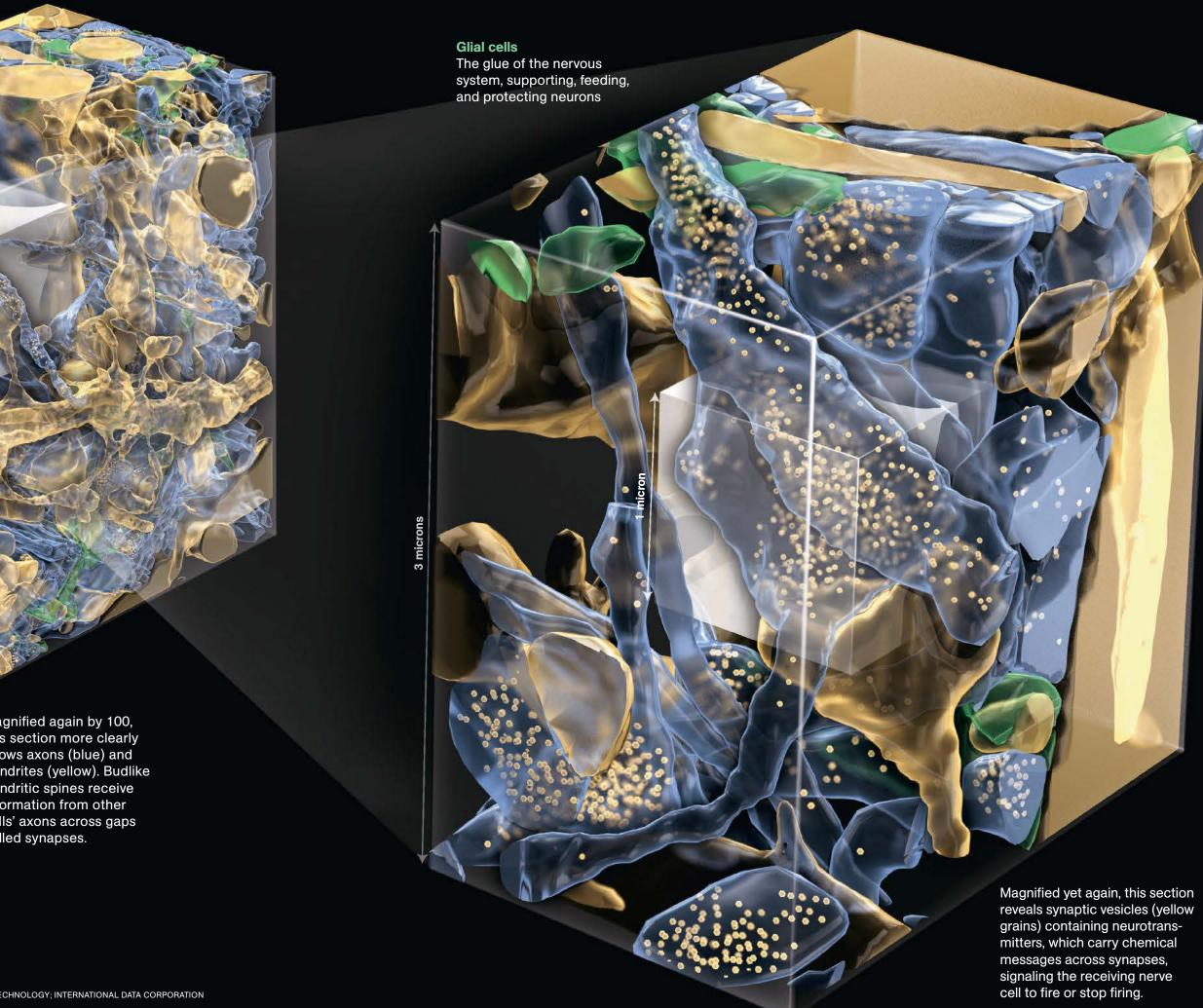
ca

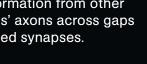
#### Axon

A long nerve fiber that conducts information from the cell body in the form of an electrical impulse

#### **Axonal terminal**

End point of an axon's branches, where electrical impulses are discharged; releases neurotransmitters that carry chemical messages to other cells' dendrites

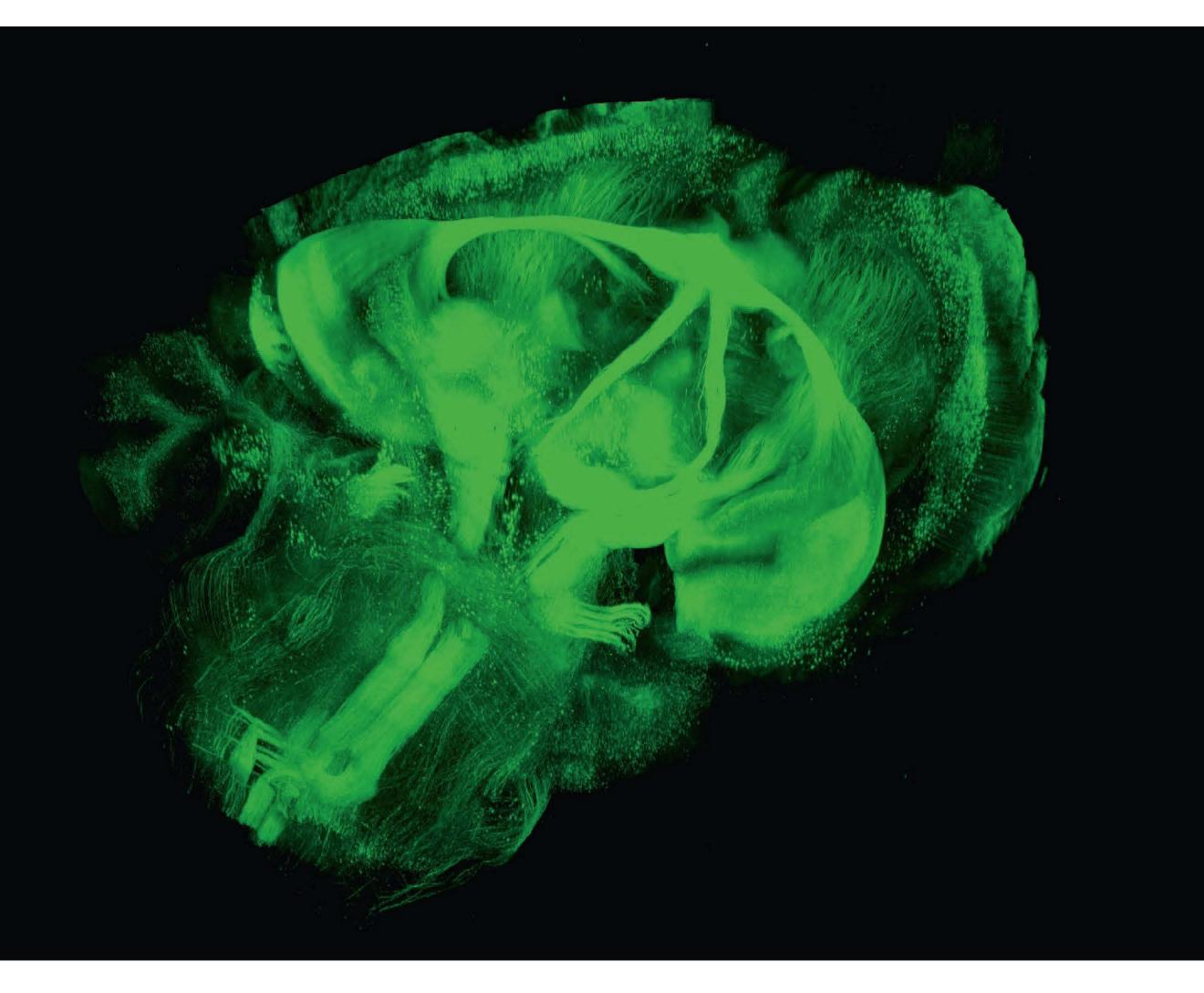




The brain is a The brain is a world consisting world consisting of a number of ofar rer of unexplored continents and ed un contand great suches great stretches of unknown of unknown territory. territory.

## A CLEAR VIEW

Scientists at Stanford University bathe a mouse brain (far left) in chemicals that remove fats and other molecules, rendering it transparent (left). Proteins can then be added that bind only to certain neurons. Below, a green-glowing protein reveals the ubiquity of a type of neuron that accounts for just one percent of a mouse's brain.



# TO SEE THE BRAIN, SCIENTISTS AT STANFORD UNIVERSITY BEGIN BY MAKING IT AS TRANSPARENT AS A GLASS MARBLE.

Karl Deisseroth and his colleagues. To see the brain, they begin by making it disappear.

On my visit to Deisseroth's lab, undergraduate Jenelle Wallace led me to a bench where half a dozen beakers rested in a plastic-foam base. She pulled one out and pointed to a grape-size mouse brain resting at the bottom. I didn't look at the brain so much as through it. It was nearly as transparent as a glass marble.

Needless to say, a normal human or mouse brain is decidedly opaque, its cells swathed in fat and other compounds that block light. That's why Cajal had to dye neurons in order to see them and why Lichtman's group and the Allen Institute scientists slice the brain into thin sections to gain access to its inner depths. The advantage of a transparent brain is that it allows us to peer into its workings while the organ is still intact. Along with postdoctoral researcher Kwanghun Chung, Deisseroth came up with a recipe to replace the light-scattering compounds in the brain with transparent molecules. After making a mouse brain transparent in this way, they can then douse the brain with glowing chemical labels that latch on to only certain proteins or trace a specific pathway connecting neurons in distant regions of the brain. The scientists can then wash out one set of chemicals and add another that reveals the location and structure of a different type of neuron—in effect untangling the Gordian knot of neural circuits one by one. "You don't have to take it apart to show the wiring," says Deisseroth.

It's not easy to dazzle neuroscientists, but Deisseroth's method, dubbed CLARITY, has left his colleagues awestruck. "It's pretty badass," says Christof Koch, the chief scientific officer at the Allen Institute. Wedeen has called the research "spectacular...unlike anything else in the field."

Because of our shared evolutionary heritage, a clarified mouse brain can reveal a great deal about human brain function. But Deisseroth's ultimate goal is to perform the same transformation with a human brain—a far more difficult

For more on the mind, tune in to the third season of *Brain Games*, premiering in January on the National Geographic Channel. Check local listings.

task, not least because a human brain is 3,000 times as large as that of a mouse.

A CLARITY picture showing the location of just one type of protein in just one human brain would create a monstrous heap of data—about two petabytes, or the equivalent of several hundred thousand high-def movies. Deisseroth anticipates that CLARITY may someday help the sort of people he treats in his psychiatric practice, by revealing hidden features of disorders like autism and depression. But for now he's keeping those hopes in check.

"We have so far to go before we can affect treatments that I tell people, Don't even think about that yet," he says. "It's just a voyage of discovery for now."

As REVEALING AS A transparent brain may prove to be, it will still be dead. Scientists need different tools to explore the terrain of living brains. The scanners Wedeen uses to trace white matter patterns can, with different programming, record the brain in action. Functional magnetic resonance imaging (fMRI) pinpoints regions of the brain recruited during a mental task. Over the past couple of decades fMRI has helped reveal networks involved in all manner of thought processes, from recognizing faces to enjoying a cup of coffee to remembering a traumatic event.

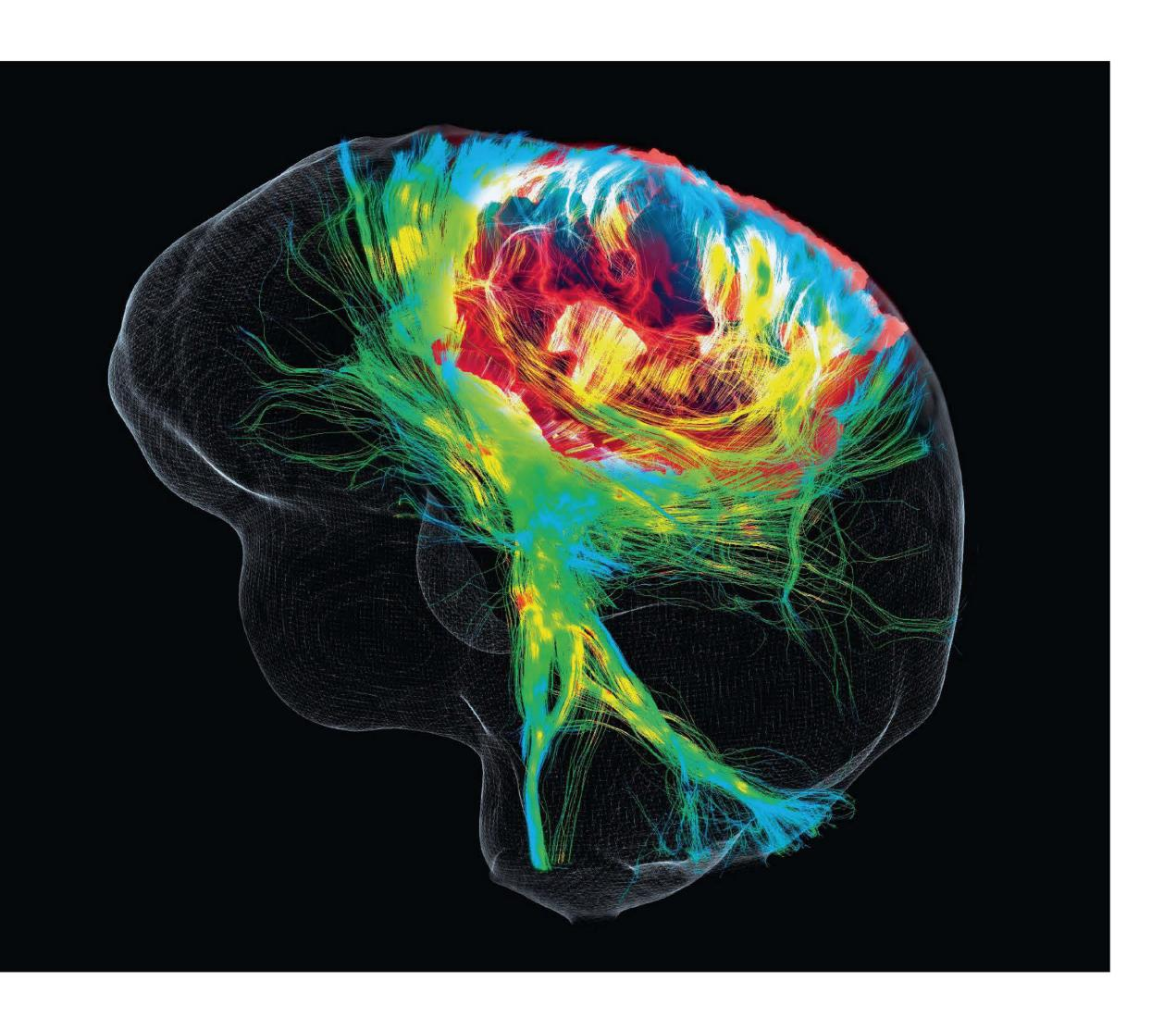
It's easy to be dazzled by fMRI images, which festoon the brain with rainbow blobs. But it's important to bear in mind that those images are actually quite coarse. The most powerful scanners can record activity only down to the scale of a cubic millimeter—a sesame seed's worth of tissue. Within that space, hundreds of thousands of neurons are firing in synchronized patterns, trading signals. How those signals give rise to the larger patterns revealed by fMRI remains mysterious.

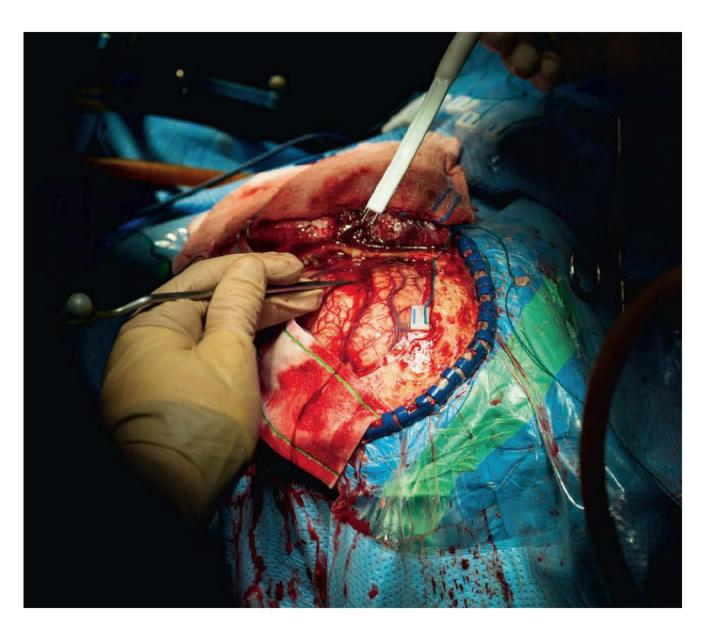
"There are ridiculously simple questions about the cortex that we can't answer at all," says Clay Reid, a former colleague of Jeff Lichtman's at Harvard who moved to the Allen Institute in 2012.

Reid has come to Seattle hoping to answer some of those questions with a grand series of experiments he and his colleagues call Mind-Scope. Their goal is to understand how a large









# A GUIDED HAND

Scans of one of Fortin's patients revealed that a tumor (red, above) had grown into a region controlling the movement of hands and feet. As he removed parts of the tumor (left), Fortin applied current to the region to determine if neighboring neurons were critical for movement. "There was a lot of motor function still active in this patient," says Maxime Descoteaux, one of the Université de Sherbrooke scientists who made the brain scan. "So the surgeon in this case was more conservative than aggressive."

# IF THEIR MODELS ARE ACCURATE, THE RESEARCHERS WILL BE ABLE TO LITERALLY READ THE MIND OF A MOUSE.

number of neurons carry out a complex task.

The function Reid and his colleagues have chosen to decipher is vision. Scientists have been investigating how we see for decades, but they've been able to study it only piecemeal. A neuroscientist might place an electrode in the region of a mouse's brain involved in visual perception and then note whether nearby neurons fire when the animal sees a particular image.

This approach has allowed scientists to map regions of the visual brain that specialize in different tasks, such as detecting the edges of an object or perceiving brightness. But scientists haven't been able to see all those regions work together at once—to learn how the million or so neurons in the visual regions of a mouse's brain instantly put information together into the image of a cat.

Reid and his colleagues are setting out to solve that problem by engineering mice so that their visual neurons will release flashes of light when they fire. The flashes record the neural activity when a mouse sees a specific object, be it a cat, a snake, or an appealing piece of cheese. The scientists can then compile the data to create massive mathematical models of vision. If the models are accurate, the researchers will be able to literally read the mind of a mouse.

"Our goal is to reconstruct what the mouse sees," says Reid. "And I think we can do it."

REID'S RESEARCH on mouse vision is another step toward neuroscience's ultimate goal: a comprehensive view of how this vastly complicated organ really works—what the scientists I talked to call a theory of the brain. Such a grand vision is still a long way off, and for the most part, the search for it has yet to change the way doctors treat patients. But there is one line of research brain-machine interfaces—where the mapping of the mind has started to change people's lives.

When she was 43 years old, Cathy Hutchinson suffered a massive stroke, leaving her unable to move or speak. Lying in her bed in Massachusetts General Hospital, she gradually figured out that her doctors didn't know if she was braindead or still aware. Her sister asked Hutchinson

if she could understand her. She managed to answer by moving her eyes up on command.

"It gave me such a relief," Hutchinson tells me 17 years later, "because everybody talked about me as if I was dying."

It is a chilly winter day at her home in eastern Massachusetts, and she's sitting in a wheelchair in the middle of the living room, dressed in a dark green jogging suit and sneakers. Still almost completely paralyzed and unable to speak, she communicates by looking at letters arrayed on a computer monitor bolted to her wheelchair, a camera tracking the movement of a tiny metal disk attached to the center of her eyeglasses.

Near the top of the brain is a region called the motor cortex, where we generate commands to move our muscles. For more than a century we've known that each part of the cortex corresponds to a particular area of the body. When people like Hutchinson become paralyzed, the motor cortex often remains intact, but it can't communicate with the rest of the body, because its connections have been destroyed. John Donoghue, a neuroscientist at Brown University, wanted to find a way to help people with paralysis by tapping into the signals from their motor cortex. Perhaps they could eventually learn to type on a computer or operate a machine merely with their thoughts. Donoghue spent years developing an implant and testing the device on monkeys. Once he and his colleagues knew it was safe, they were ready to start working with human patients.

One of them was Hutchinson. In 2005 surgeons at Rhode Island Hospital drilled a hole the size of a poker chip in her skull and inserted the sensor for Donoghue's device. About the size of a ladybug, the sensor contained a hundred miniature needles, which, pressing into Hutchinson's motor cortex, recorded the signals from nearby neurons. A set of wires anchored to this device passed through the hole in her skull and led to a metal connector sitting on her scalp.

After her surgery had healed, the Brown University researchers plugged Hutchinson's implant into a cable that relayed signal patterns from her brain to a cart of computers they wheeled into her room. As a first step, the scientists trained



## BY THOUGHT ALONE

A rhesus macaque walks with the aid of a pneumatically powered exoskeleton controlled by a computer reading signals from electrodes implanted in the monkey's motor cortex. Miguel Nicolelis and colleagues at Duke University are developing similar devices that could allow paralyzed humans to walk again.

the computers to recognize signals in her motor cortex and use them to move a computer cursor around a screen. This was achieved the first time she tried because they had learned how to translate patterns of brain activity into movements. Two years later they coupled a robotic arm to the computers, refining a program that could interpret Hutchinson's brain signals to move the arm forward and back, to raise it up and down, and to open its robotic fingers and squeeze them shut.

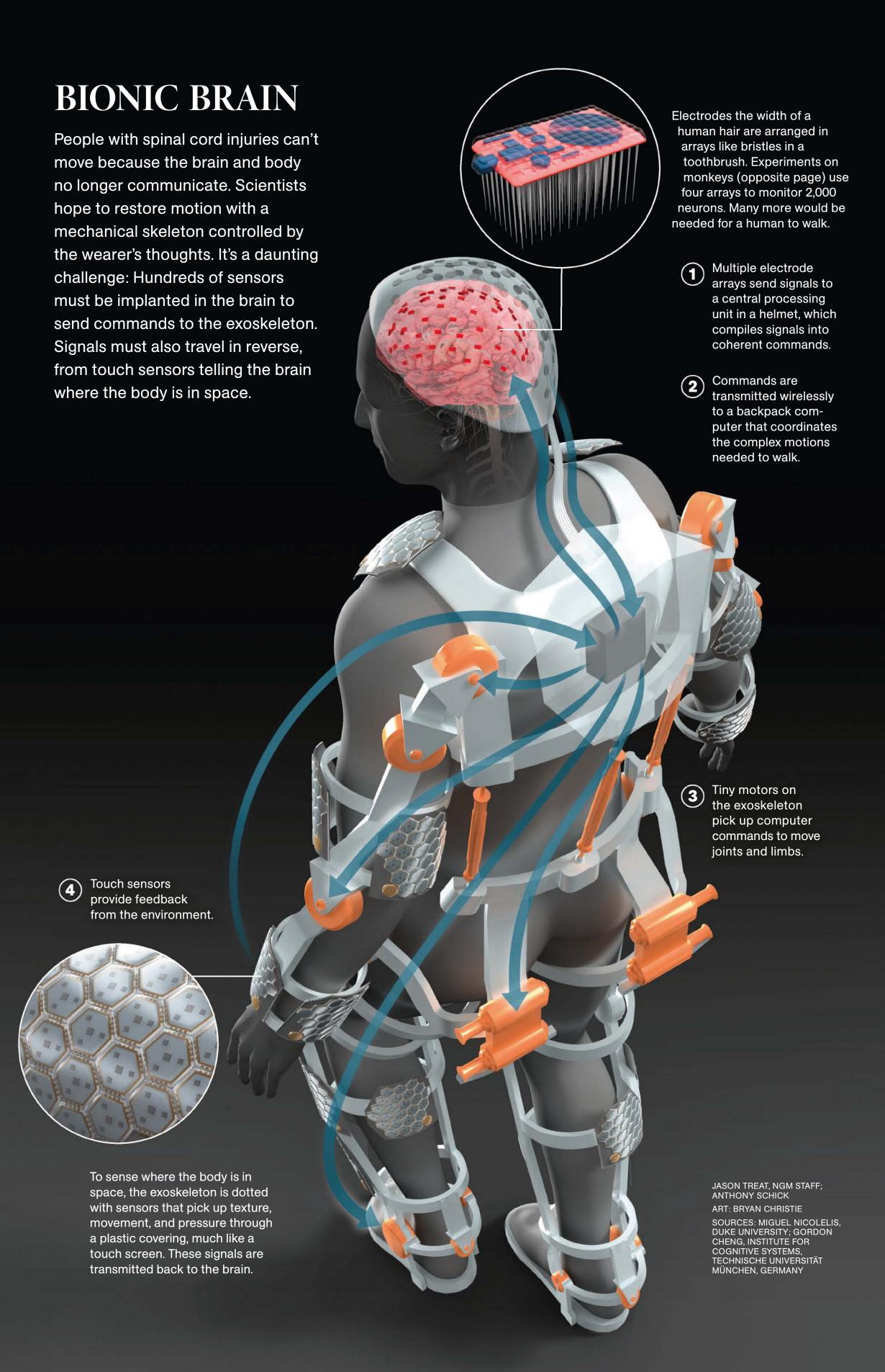
After just a few sessions Hutchinson, the computer, and the robotic arm had become a team. "It felt natural," she tells me. So natural that one day she reached out for a cinnamon latte, grabbed it, and brought it to her lips to drink.

"Cathy's smile when she put down that drink—that's everything," Donoghue says.

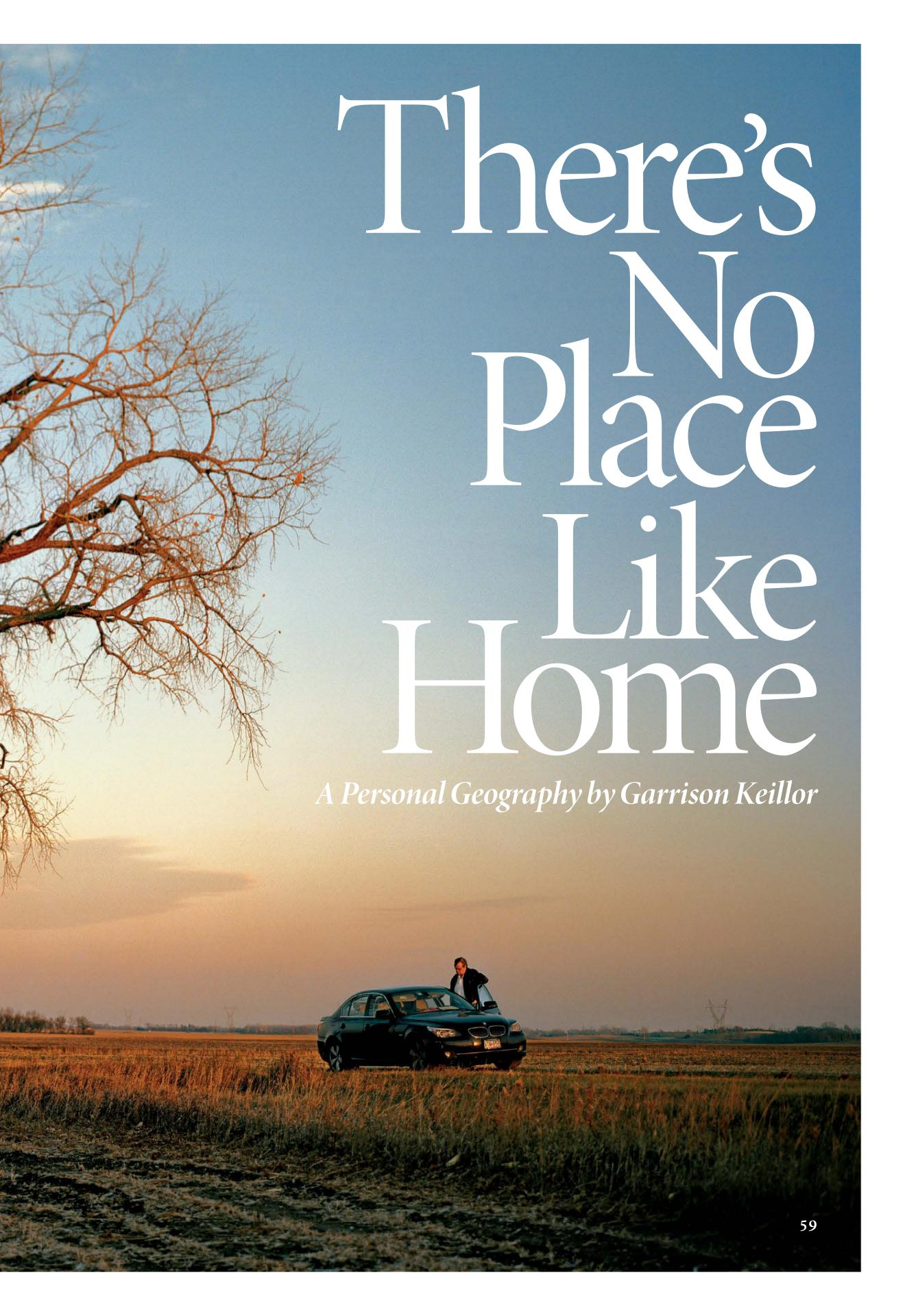
Today Donoghue and other scientists are building on that success, hoping to create human-machine interfaces that will be powerful, safe, and easy. At Duke University Miguel Nicolelis has been experimenting with exoskeletons that strap on to the body. Signals from the brain control each limb. Already he has gotten monkeys to control full-body exoskeletons. If all goes well, a paraplegic wearing a simpler version of the device will deliver the opening kick at the 2014 World Cup in Nicolelis's native Brazil.

"Eventually brain implants will become as common as heart implants," says Nicolelis. "I have no doubt about that."

When it comes to the brain, predicting the future is a tricky game. Advances in the past have inspired giddy expectations that in many cases have not been met. "We can't tell a schizophrenic brain from an autistic brain from a normal brain," says Christof Koch. But the research that's going on now, he believes, is moving neuroscience to a remarkable new stage. "I think we can begin to put the pieces together."  $\square$ 







My grandma Dora Keillor was riding in my dad's car one winter day in 1957 when the car spun out of control on an icy highway. Grandma didn't cry out. John, she said, "Which way is north?" I share that need for clarity.

Olivia Rowe is my aunt Josephine's great-granddaughter. Her level gaze and dark hair remind me of Aunt Jo, who was a gardener and kept a flock of chickens. Olivia keeps pigeons, 14 of them. This one is named Angel.













A graceful tower named for a crooked financier, where schoolchildren on field trips in the early fifties stood on the observation deck on the 31st floor and saw all of Minneapolis, beyond the streetcar lines to the outlying farms.

My parents' house, painted on a slice of wood by their friend Mr. Walton in Orlando, Florida, who did a nice job with the snow. pproaching Minneapolis-St. Paul Airport from the east, the plane descends over the green fields of Wisconsin and the St. Croix River into Minnesota, just above the farm in Denmark Township where my mother spent happy summer days visiting her sister Margaret—snapshots of girls in white summer dresses standing, holding their bicycles, Grace and Elsie and Ina squinting in the bright 1934 sunlight—and passes south of downtown St. Paul and the gleam of steel rails that carried Dad in the mail car of the *Empire Builder* departing Union Depot for Seattle, a .38 snub-nosed revolver on his hip, and past the cathedral near

where I now live on a street of old stone mausoleums and the hospital where I walked in one day and said, "I think I'm having a stroke" (and I was), and we bank over Mendota, where back in my drinking days I hung out in a club devoted to New Orleans jazz and heard the great Billie and DeDe Pierce, and Willie and Percy Humphrey, and we come in low over the Minnesota River and as the plane touches down on the runway, I can see the hill where I used to park in a car with a girl and watch planes land and also make out, back in the days of the front seat when two people could get involved with each other in thrilling ways. A one-minute flight into the past, and if we'd landed from the north, there'd be more.

THERE'S A NEWER north-south runway, and on that approach I don't recognize a thing. It's all road tangle and malls, small and large, and we descend below 5,000 feet, and still I can't get my bearings—it could be the outskirts of Dallas or Tangier—and I start to feel I've lost my place in the world. I was born here. I'm 71 years old. I've lived most of my life here. I refuse to use a GPS here. And it is distressing to come home and not know where I am. But driving east from the airport, there is the Mississippi, and I am reoriented.

My grandma Dora Keillor was riding in my dad's car one winter day in 1957 when the car spun out of control on an icy highway and did a doughnut or two and stopped, still on the road. Grandma didn't cry out; she looked straight ahead out the windshield. "John," she said, "which way is north?" I share that need for clarity. When a man has lived in one place so long, he takes comfort in landmarks. The State Theater, the Basilica of St. Mary, the Grain Belt beer sign on Hennepin. I will go out of my way to cruise by the white tower of the horticulture building at the state fairgrounds and the grandstand and the remains of the racetrack where auto thrillshow drivers raced late-model Fords off ramps and through flaming hoops and a woman in a spangly suit dived from a high tower into a water tank. When Northwestern National Bank was sold to a giant chain, whose brass decided to do away with the beloved Weatherball ("When the Weatherball is white, colder weather is in sight"), it was like a death in the family.

The geography of Minneapolis-St. Paul is simple: Two interlocking cities—the Great River with its rhythmic spelling *M-i-ss-i-ss-i-pp-i* flowing in from the north, through Anoka and over St. Anthony Falls, past the glass towers of downtown Minneapolis crowded around the Foshay

Tower, the brave little skyscraper of my childhood, and the university campus with its long leafy mall and stone columns with the inscription about men being ennobled by understanding, which we certainly hope will come true someday, and the very noble Franklin Avenue bridge, and Fort Snelling, where, starting in 1819, our predecessors brought whiskey and smallpox to the frontier and where, in 1861, the First Minnesota Volunteers mustered and later took horrible casualties at Gettysburg but held their ground. Where the Minnesota River joins it from the west, the Mississippi does a sideways S through St. Paul, its rail yards, University Avenue with its entrepreneurial churn of storefront start-ups, Asian restaurants, muffler shops, then it crosses town near the great dome of the capitol with the team of golden horses on the roof, and bends south toward Red Wing, Winona, Dubuque, down to Prof. Harold Hill and Huck Finn territory. The cities contain stately lakes—Como and Phalen in St. Paul; in Minneapolis, Nokomis, Hiawatha, Harriet, Calhoun, Cedar, and Lake of the Isles, pools of ease and elegance on the asphalt grid—and Lake Minnetonka, the prairie Riviera, off to the southwest.

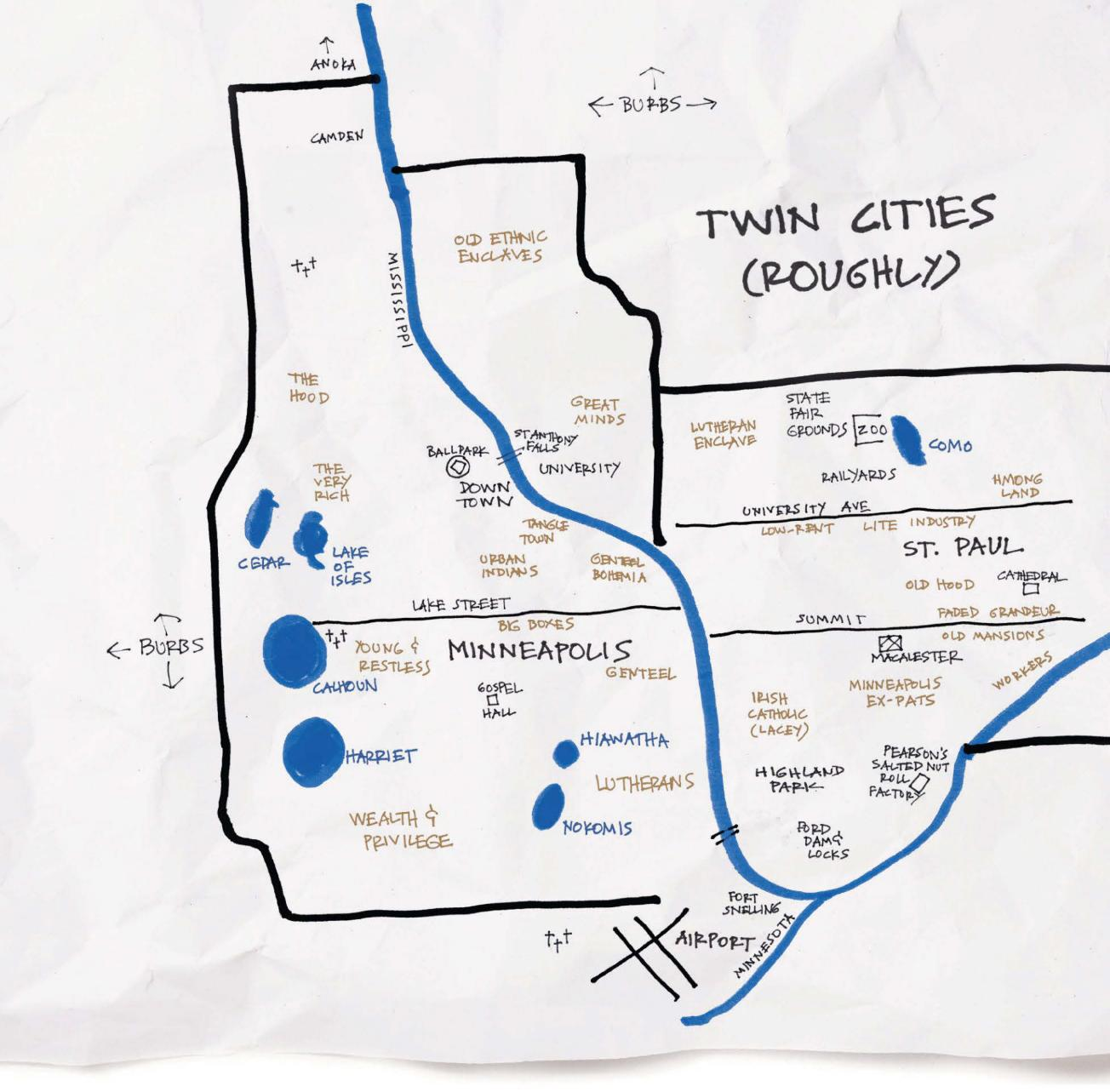
This geography was imprinted in my brain back when I learned my alphabet from the avenues of Minneapolis (Aldrich, Bryant, Colfax, Dupont, Emerson, Fremont, Girard, Humboldt, Irving, James, Knox through Xerxes, York, and Zenith), which I might recite on my deathbed to prove I still have brain function. Superimposed over that geography, like a Jackson Pollock painted on a fishnet, is the geography of a man's life, the griefs and pleasures of various streets, Washington Avenue along which I had to memorize a Bible verse every Sunday, Nicollet and the funeral home and the corpse in the coffin, street corners where I used to wait for a bus on those killer mornings in January and February, the landmarks of experience—Loring Park, where I liked to sit and smoke after a tenhour day in the hotel scullery where I washed pots and pans after high school. At the end of a day in the steam of the dishwasher, a summer evening was blessedly cool, and the smoke was

ecstatic. Girls strolled by in loose white blouses and skirts, and some stopped and asked for a light and leaned down, holding their hair back, and the lit match illuminated their faces like medieval saints. In that park I am still 18 and in a state of adoration, but driving east on Franklin I feel an ache in my gut passing the building where I helped clean the small dim apartment of my former wife after she died, her souvenirs scattered around, the loneliness of the furniture, the unspeakable sadness of the cupboards full of health food. I drove to the river and sat by the bridge and wept 30 years' worth of tears.

My Minneapolis is the south side: Blocks of stucco bungalows under majestic archways of elms, small well-kept yards, the birdbath, gazing globe, coiled green rubber hose, grape arbor, steel barrel incinerator, and skinny frame garage on the alley where my mother grew up around 38th Street with her 12 siblings, most of whom settled in the neighborhood. And if I walk those blocks today, I feel the old claustrophobia of Sunday afternoon after dinner, the smell of wax and polish, the figurines on the walnut highboy, the good china in glass cabinets, Grandpa and Grandma on the sofa, nibbling on butterscotch caramel candy, George Beverly Shea singing "How Great Thou Art." We attended church at the Grace & Truth Gospel Hall on 14th Avenue South, where a preacher clutched his suspenders and spoke glowingly of Eternity, and I grew up one of the Brethren, the Chosen to whom God had vouchsafed the Knowledge of All Things that was denied to the great and mighty. The Second Coming was imminent, we would rise to the sky. We walked around Minneapolis carefully, wary of television, dance music, tobacco, baubles, bangles, flashy cars, liquor, the theater, the modern novel—all of them tempting us away from the singular life that Jesus commanded us to lead.

In 1947 Dad got a GI loan and built us a little white house north of the city on an acre of

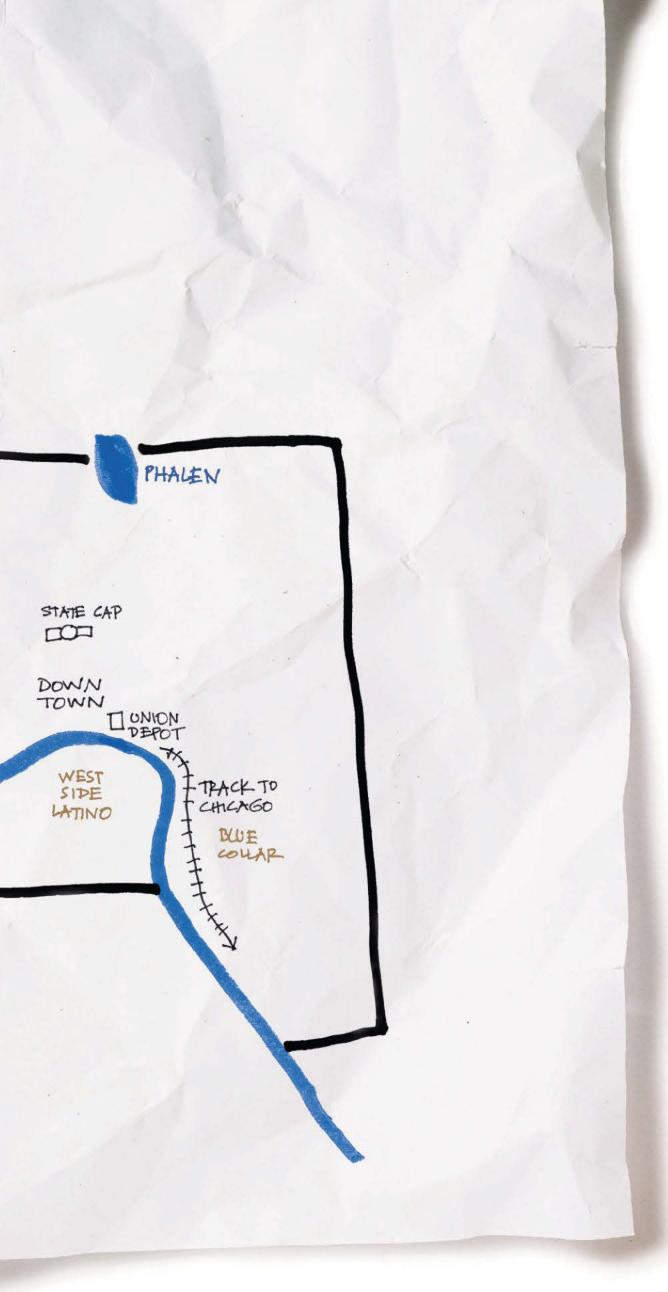
The Keillor Reader, a collection of stories and essays, will be published by Viking in May. Erika Larsen's photographs of Sami reindeer herders in Scandinavia appeared in the November 2011 issue.



cornfield in Brooklyn Township, a stone's throw from the Mississippi, so he could have a garden, farm boy that he was. He loved fresh vegetables, sweet corn and tomatoes and strawberries. A half-acre garden was a lot of work, but he had six kids, and he felt that work was a privilege, and he wanted us to grow up privileged. It was a boy's paradise. We played at Victory Field, an abandoned grass airstrip used for pilot training during WWII, a big hangar with skeletal remains of old Piper Cubs. We made our own ball field in a vacant lot with a chicken-wire backstop and shot baskets in January, sliding around on frozen gravel driveways wearing cotton gloves with the fingertips cut off. Beyond the backyard gardens

lay a twisting ravine, site of Civil War and Three Musketeers reenactments (*Sacre bleu, mon Dieu,* unhand that rapier!), that led to a stretch of sandy riverbank under the cottonwoods. Grown-ups seldom ventured there. We got to swim naked and skate on the river ice, but we were only five miles from the big city, which after the war was still a streetcar city—at the end of the line, the city stopped short; the cornfields began. From the 31st-floor observation deck of the Foshay Tower downtown, you saw farmland and silos to the north and west.

When I was 12, I rode my bike alone into the city, past the lumber mills, foundries, machine shops, barrel factory, and printing plants, along



Washington Avenue and past a meatpacking plant where bare-chested men wrestled whole beef carcasses hung on hooks on little overhead trolleys along a rail and into the waiting trucks. I pedaled up Hennepin Avenue, past dirty-book stores, penny arcades, walk-up hotels, men slumped in doorways, to the magnificent old public library on Tenth across from White Castle, home of the ten-cent hamburger ("Buy 'em by the Sack"), and climbed up to the reading room, skipping the swimming lesson at the Y Mother had paid for so I'd learn to swim after cousin Roger drowned in Lake Minnetonka; but the Y conducted swim class in the nude and I was shy, so I went to the library instead and met the book

My crude map. The key to our geography is the river. Anyone can get lost trying to navigate the freeways through the suburbs, but once you find the Mississippi, you know where you are.

that changed my life—transformed, enriched, diversified, turned it topsy-turvy too—*Roget's International Thesaurus*, supplier of idiom, lingo, jargon, argot, blather, and phraseology that transformed me from nerd and nobody to visionary, sporting man, roughneck, bon vivant, and raconteur.

Growing up among the Brethren, a boy was ever aware of worldly temptation, and from that comes a keener perception of the world. A school field trip to the Milwaukee depot where the Hiawatha stood throbbing, waiting to depart for Chicago, steam hissing from the locomotive, the luxurious club car blue with cigar smoke from slick gents in three-piece suits—for the Brethren boy, an electric vision of worldly success and glamour. When I was 14, I got a tour of the art deco headquarters of the Minneapolis Star and Tribune. Upstairs, pencil-neck geeks tapping out copy and down below, the giant presses roaring, miles of newsprint flying out, chopped and folded into the evening Star, bundles of papers conveyed onto trucks and rushed to the readers, and the thought rang like a bell: I could be one of those guys upstairs. There were the neon lights of Hennepin Avenue and the promise of naked girls at the Alvin Theater, which our family passed on Sunday morning on our way to church, but that was lost on me, a geek with glasses, pressed pants, plaid shirt, a boy for whom dating girls was like exploring the Amazon—interesting idea, but how to get there? Writing for print, on the other hand—why not? And then came the beautiful connection: You write for print, it impresses girls, they might want to go on dates with you.

A boy named Frankie Renko drowned in the river one spring at the sandy bank where we boys hung out. I was eating supper when the fire truck went by, and I wanted to go see, but Mother said, "There's no point in a bunch









When I was young and mostly broke, I ate at White Castle, where less than a buck bought three little hamburgers and a cup of coffee and maybe a sad story from another patron, who needed bus fare to get to Wisconsin to see his ailing aunt. Lots of aunts in Wisconsin. And then he saw I was broke, and he turned away. But it was a good story.



of rubberneckers standing around gawking." She said it was unseemly to look upon the sufferings of others if you were powerless to help. Years later, a photographer at the *St. Paul Pioneer Press*, where I worked on the copydesk, writing obits, showed me his collection of pictures of dead people, drowned or shot or crushed in cars, but I did not look at them long. (I wanted to, but I didn't want him to think I was the sort of person who did.)

For days after Frankie drowned, I visited the death scene, trying to imagine what had happened. He was paddling a boat near the shore, and it capsized, and he drowned. I imagined this over and over, imagined myself saving him, imagined the vast gratitude of his family. I don't recall discussing this with other boys. We were more interested in what lay ahead in seventh grade, where (we had heard) you had to take showers after gym. Naked. With no clothes on. Which turned out to be true. Junior high was up the West River Road in Anoka, the town where I was born, 1942, in a house on Ferry Street, delivered by Dr. Mork. That fall of seventh grade, he listened to my heart and heard a click in the mitral valve, which meant I couldn't play football, so I walked into the Anoka Herald and asked for a job covering football and basketball, and a man named Warren Feist said yes and made me a professional writer. Ask and ye shall receive.

After seventh grade I was suddenly too old for the ravine and the riverbank. The next summer I worked on nearby truck farms, hoeing corn, picking potatoes. Other boys inherited the riverbank. I worked. At 18 I proceeded directly downriver to the University of Minnesota and the smoke-filled classrooms of Folwell Hall and football Saturdays and the blare of the glorious "Rouser" and old alums in their 40s lumbering lead-footed toward Memorial Stadium. I had literary ambitions—so did others—and we found each other and coalesced. We wrote dense jagged unreadable poems and exulted in obscurity, boys with long hair and girls with jiggly breasts under their aboriginal blouses, everyone skinny as snakes. I spent six years sorting through various personas (Boy Scholar, Embittered Poet,

Dangerous Radical, Wry Humorist) and wound up with the one that paid a salary: Friendly Announcer. I did all of this a couple miles from the Brethren, which made for interesting collisions. Standing outside the 400 Bar, smoking a Pall Mall, and a car honks, and it's Aunt Jean and Uncle Les. Drop the smoke, walk to the car, say hi, smile, try not to exhale. And now devout Muslims from Somalia live in the old Brethren neighborhood; robed women and somber elders watch teenage Somali girls go by in short shorts and daring tank tops and product in their hair. Same play, new actors.

From the U, I traipsed down the long winding trail of adulthood, walk-up apartments, dingy offices, cheap cafés, public library, softball diamonds, beer joints, and Grand Avenue, the street I drove down to work at 4 a.m. to do the morning shift on KSJN in a basement studio on Wabasha and then a storefront on Sixth Street, the house where I lived next to Luther Seminary and the backyard parties with musicians that inspired *A Prairie Home Companion* at Macalester College, the dramatic leap to home ownership on Cathedral Hill in St. Paul, where I've lived most of the last 20 years, where you drive up from I-94 past Masqueray's magnificent cathedral, whose great dome and towers and arches give you a momentary illusion of Europe, and up Summit and the mansions of 19th-century grandees and pooh-bahs in a ward that votes about 85 percent Democratic today.

You look out your kitchen window at a street from McKinley's America, and then three slender young women go running by, ponytails bouncing, wires coming out of their ears. In all, I count 26 places I've lived in the Twin Cities, about half on the west side of the river, half on the east, all within a few miles of downtown: A restless fugitive for 50 years, mostly within Hennepin and Ramsey Counties, now in a neighborhood where Mother, at 17, sold peanut butter cookies door-to-door during the Depression on a ridge above the river I loved as a boy. The *Empire Builder* rolls by a few blocks below me, my dad sorting mail, while my teenage mother comes to the door with bags of cookies, and my

brother Phil and I paddle the wooden canoe we longed to own, and I am variously 12 and 43 and 71 years old: It's all conflated in my mind, like layers of a medieval town.

The Old Resident mourns for the Old City, though he understands that his classmates and cousins had babies and the metro area has more than twice as many people as in his 1950s childhood and everyone wanted to raise their kids in rambling houses with big leafy yards like the one he grew up in, not dinky apartments, and so the cornfields were given over to settlements of ramblers on curvy streets with romantic names like Yosemite Avenue, Emerald Trail, Everest Path, and Evening Star Way, and the earthmovers gouged out the interstates, the east-west 94, the north-south 35, and the downtowns dwindled and urban renewal wiped out whole blocks of Victorian stone edifices, old picture palaces,

then what they were thinking, and now I am old enough to know.

WHEN A MAN HAS LIVED in one place for most of his life, he walks around hip-deep in history. He sees that life is not so brief; it is vast and contains multitudes. I drive down Seventh Street to a Twins game and pass the old Dayton's department store (Macy's now but still Dayton's to me), where in my poverty days I shoplifted an unabridged dictionary the size of a suitcase, and 50 years later I still feel the terror of walking out the door with it under my jacket, and I imagine the cops arresting my 20-year-old self and what 30 days in the slammer might've done for me. From my seat above first base, I see the meatpacking plant where those men wrestled beef carcasses into trucks and the old Munsingwear factory with the low rumble and whine of


#### In 1947 Dad built us a little house on an acre of cornfield a stone's throw from the Mississippi.

department stores. And the planners created an infernal system of skyways—glass bridges connecting buildings at the second story—in effect turning buildings inside out, wiping out streets of little shops and show windows and the hopeful proprietors in favor of implacable corporations with brutal blank exteriors (he mourns this but learns not to see it). Instead, look up at the First National Bank building in St. Paul, the enormous "1st" on the roof outlined in flashing red neon—as a child, I thought it designated St. Paul as the number one city in America, a dazzling discovery for a boy who was brought up modest. Pride goeth before a fall, so deprecate yourself before others do the job for you. On the fourth-grade class trip to the capitol, we all stood on the roof of the bank, and I explained the significance of the "1" as a yellow streetcar rolled past a grassy square with a fountain in the middle, old men lounging on park benches, smoking, looking into the distance. I wondered machines, and I remember an intense dread of spending one's days at a power loom making men's underwear. The building is today an enormous emporium of interior design showrooms, the place to go if you feel the urge to spend a hundred grand on a new bathroom, but to me it's still the coal mine I was afraid I'd spend my life in. I think about this along about the eighth inning if the Twins are down by a few runs.

When we graduated from Anoka High, my classmate Corinne Guntzel drove her dad's white Cadillac Eldorado convertible with rocket tail fins at high speed down the West River Road and into the city on a street just beyond right center field, and I stood in the front seat and sang, "That'll be the day, when you say goodbye / oh, that'll be the day, when you make me cry," and now she and her parents, Hilmar and Helen, lie in Crystal Lake Cemetery on the north side beyond left field, my stalwart friends and supporters, in the ground; thoughts of them click into









place whenever I pass the Dowling Avenue exit on 94. She was a suicide 28 years ago, drowned with rocks in her pockets, and I still love her and am not over her death, nor do I expect ever to be. If I drove by the cemetery with a visitor, I wouldn't say a word about this. Too much. Too painful. Her at the wheel, the summer wind in my face, the lights of Minneapolis passing, sweet love in the air. I would give the world to go back to that night and hold her in my arms.

I drive my little girl to school, a lovely ritual, and the route takes me through my Dangerous Radical years and past the place where my virginity went up in flames at age 22—the house replaced by an on-ramp to I-35W, the house that itself was an on-ramp to me—and past a steep slope below Ridgewood Avenue and the house where Mary and I decided not to be married anymore, only to find out that she was pregnant,

am telling the truth. And she laughs and laughs. My father never drove me to school. It was unheard of back then, so he never got to know me that well, just as he never wore his hair in a ponytail. Back in his day men who wore their hair in a ponytail were given electroshock therapy, which made them forget what day of the week it was. Today is Monday, and I am driving my daughter past Lake Calhoun, where, back in the ponytail era, I went skinny-dipping with a woman who now is a distinguished surgeon in town. If I ran into her today, I doubt that I'd mention it, and yet whenever I drive this way, memory gives me a glimpse of her excellent bare back and buttocks.

THE GREAT AMERICAN MYTH is the hero who leaves home to remake himself in another place: James Gatz leaves North Dakota to become Jay Gatsby of West Egg, Long Island; Robert Jordan

## Mother said, "There is so much I'd still like to know, and there's nobody left to ask."

so we decided not to not be married. A bell tolls as I pass. My daughter says, "Tell me a story," so I tell her about riding the school bus in seventh grade, my gravel road the last stop, the bus packed with smelly children bundled in heavy mackinaws, no empty seats, nobody moving over, the whiskey-soaked bus driver yelling at me to sit down, dammit, which is maybe why I have such a poor self-image even today and flinch when people look at me and which naturally drove me into radio broadcasting instead of something more distinguished.

She says, "Tell me a funny story"—my daughter who never had to fight for a seat. I say, "So...there were these two penguins standing on an ice floe," and she says, "Tell the truth," so I say, "I like your ponytail. You know, years ago I wore my hair in a ponytail. Not a big ponytail. A little one. I had a beard too." And she looks at me. "A ponytail? Are you joking?" No, I did. It was only for a year or two, around 1972. And she realizes I

leaves his teaching job in Montana to fight in the Spanish Civil War; Huck Finn took a raft, Dorothy flew off in a tornado, Sister Carrie rode the train, Jack Kerouac hitched rides—and so forth—but in my experience the Cities have been quite roomy enough for a restless, impulsive person to live his life. I never felt stranded here. Sometimes I felt the pull of the roads going west, Highway 7 out of Excelsior and Clara City toward South Dakota, and Highway 212 through Chaska and Granite Falls, and Highway 12 through Litchfield and Willmar and Benson and Ortonville. And now and then, just for a taste of freedom, I'd drive out west late at night through the little towns and stop around 2 or 3 a.m. at a crossroad and get out of the car and walk around in the dark for a while and then head back to do my 6 a.m. radio shift.

After the university I spent part of a summer in New York City, thinking that a young writer ought to be there, but squalor did not appeal to

me. I met an artist who painted by night and drove a cab by day, was hooked on marijuana and LSD, and lived in a tiny fourth floor walk-up with a wife and two little daughters. I decided that Minnesota was a better place to be poor. You can go to your mother's for a huge supper, and even if she doesn't approve of your life, she'll send you home with a big bag of vegetables from her garden. Also it was a better place to be original—behind the scrim of Midwesternness, the myth of the placid, backward hinterland—than in ferocious Manhattan.

WHEN MY MOTHER was nearing the end of her 97 years, what was most vivid to her was her youth. She said, "There is so much I'd still like to know, and there's nobody left to ask." So she ventured into the shadows to commune with her dead, which was a comfort to her. Nobody was alive who knew her in girlhood, so memory became reality. Some call it dementia, I call it imagination. At 71 I sometimes forget last week, but I clearly remember the big house on Dupont Avenue North where Corinne lived one summer when we were 19, and I blew smoke on her African violets to kill aphids. She and I had this idea to form a commune of writers all working away in their rooms, doors open, and when we wrote something good, we could walk into someone's room and tell them about it. A sort of long-term sleepover. It was a perfect idea, and we didn't bother with details such as Who and Where and How much, and because it never became a reality, it never came crashing down. It still exists in my mind. If I reach 97, I may finally go live there.

My mother died in the front bedroom of the house Dad built in the cornfield after the war. He died in that room too, 11 years before her. It had been my bedroom. I used to sit on the bed and smoke, gazing at the red blinking light on a distant water tower, and imagine living in New York. My parents were very clear that they wished to die in their old house and not in a hospital. They wanted family to be with them at the end, holding their hands and singing, "Abide with me; fast falls the eventide," and

"Then we shall be where we would be, Then we shall be what we should be," as they passed to their heavenly home. The bedroom looks out on the driveway where Dad's Ford station wagon used to be parked, ready to leave early the next morning to drive to Idaho to visit relatives. My mother stayed up late, washing, ironing, packing and repacking, in an ecstasy of anxiety. My father changed the oil, checked tire pressures, adjusted the timing. At sunrise, we were washed and combed, ready to go, and stood on the front lawn, watching him pack the car. They made a good team. He was laconic and undaunted, she was prone to excitation. We headed west on Highway 12, the rising sun to our backs, as she deliberated the perpetual question: Had she turned the oven off? And decided she had—and out onto the open prairie we went, with me sitting behind Mother narrating the trip from the old Federal Writers' state guide. Now they're buried in a little country cemetery full of aunts and uncles, grandparents, great-grandparents, and someday, I presume, cousins and siblings.

"So how was it to grow up there then?" they say. "Oh, you know. It could've been worse," I reply. We are not braggarts and blowhards back where I come from. But if you want to know the truth, I feel understood there. I sit down to lunch with Bill and Bob or my sister and brother whom I've known almost forever, and it's a conversation you can't have with people you met yesterday. You can flash back to 1954 and the island in the river where we used to mess around, or the front office you shared with Warren Feist that looked across the street to the Anoka Dairy, or the toboggan slope behind Corinne's house, no footnote necessary, and they are right there with you. I come home and feel so well understood. I almost don't have to say a word. I was not a good person. I have yelled at my children. I neglected my parents and was disloyal to loved ones. I have offended righteous people. People around here know all this about me, and yet they still smile and say hello, and so every day I feel forgiven. Ask me if it's a good place to live, and I don't know—that's real estate talk—but forgiveness and understanding, that's a beautiful combination.  $\square$ 









## By Tom Mueller Photographs by Dave Yoder



n 1418 the town fathers of Florence

finally addressed a monumental problem they'd been ignoring for decades: the enormous hole in the roof of their cathedral. Season after season, the winter rains and summer sun had streamed in over Santa Maria del Fiore's high altar—

or where the high altar should have been. Their predecessors had begun the church in 1296 to showcase the status of Florence as one of Europe's economic and cultural capitals, grown rich on high finance and the wool and silk trades. It was later decided that the structure's crowning glory would be the largest cupola on Earth, ensuring the church would be "more useful and beautiful, more powerful and honorable" than any other ever built, as the grandees of Florence decreed.

Still, many decades later, no one seemed to have a viable idea of how to build a dome nearly 150 feet across, especially as it would have to start 180 feet above the ground, atop the existing walls. Other questions plagued the cathedral overseers. Their building plans eschewed the flying buttresses and pointed arches of the traditional Gothic style then favored by rival northern cities like Milan, Florence's archenemy.

Tom Mueller is author of the recently published Extra Virginity: The Sublime and Scandalous World of Olive Oil. Dave Yoder is a photographer and National Geographic explorer based in Milan. Yet these were the only architectural solutions known to work in such a vast structure. Could a dome weighing tens of thousands of tons stay up without them? Was there enough timber in Tuscany for the scaffolding and templates that would be needed to shape the dome's masonry? And could a dome be built at all on the octagonal floor plan dictated by the existing walls—eight pie-shaped wedges—without collapsing inward as the masonry arced toward the apex? No one knew.

So in 1418 the worried Florentine fathers announced a contest for the ideal dome design, with a handsome prize of 200 gold florins—and a shot at eternal fame—for the winner. Leading architects of the age flocked to Florence and presented their ideas. From start to finish, the project was so charged with doubts, fears, creative secrecy, and civic pride that a lush tapestry of legend was woven around it, turning the story of the cupola into a parable of Florentine ingenuity and a central creation myth of the Italian Renaissance.

When the first histories were written, the losers came off particularly poorly. One contending



Brunelleschi designed his masterpiece as two domes, one inside the other. While not admired for their artistry, the Last Judgment scenes painted on the inner dome by Vasari and Zuccaro are among the largest paintings on Earth.



architect, it was said, proposed to support the dome with an enormous pillar rising in the center of the church. Another suggested building it out of "sponge-stone" (perhaps *spugna*, a porous volcanic rock) to minimize its weight. Yet another, according to early legend, proposed that a mountain of dirt mixed with coins serve as scaffolding, to be cleared away free of charge by the money-grubbing citizenry after the dome was complete.

What we know for sure is that another candidate, a short, homely, and hot-tempered

Brunelleschi was forced to work with his gallingly successful rival.

The arrangement would lead to much plotting and skulduggery.



goldsmith named Filippo Brunelleschi, promised to build not one but two domes, one nested inside the other, without elaborate and expensive scaffolding. Yet he refused to explain how he'd achieve this, fearing that a competitor would steal his ideas. Brunelleschi's stubbornness led to a shouting match with the overseers, who twice had him restrained and forcibly ejected from the assembly, denouncing him as "a buffoon and a babbler."

Nonetheless, Brunelleschi's mysterious design piqued their imagination—perhaps because they already knew this buffoon and babbler to be a genius. As a boy, during his goldsmith's apprenticeship, he had mastered drawing and painting, wood carving, sculpture in silver and bronze, stone setting, niello, and enamel work. Later he studied optics and tinkered endlessly with wheels, gears, weights, and motion, building a number of ingenious clocks, including what may have been one of the first alarm clocks in history. Applying his theoretical and mechanical knowledge to observation of the natural world, he single-handedly worked out the rules of linear perspective. He'd just spent several years in Rome

measuring and sketching the ancient monuments and noting, in cipher, their architectural secrets. Indeed, Brunelleschi's life seemed to have been one long apprenticeship for building the dome of unequaled beauty, usefulness, honor, and power that Florence yearned for.

The next year the overseers met with Brunelleschi several times, eliciting more details of his scheme. They began to realize just how brilliant (and risky) it really was. His dome would consist of two concentric shells, an inner one visible from within the cathedral nested inside a wider,

taller external dome. To counteract "hoop stress," the outward, bulging pressure created by a large structure's weight that could cause it to crack or collapse, he would bind the walls with tension rings of stone, iron, and wood, like hoops on a barrel. He'd build the first 46 feet in stone, he said, after which he would continue with lighter mate-

rials, either spugna or brick. He also assured the overseers that he could do without conventional, ground-based scaffolding. They welcomed the enormous savings in lumber and labor that would result, at least during work on the first 57 feet, after which everything would depend on how things went, "because in building, only practical experience will teach that which is to be followed."

IN 1420 THE OVERSEERS agreed to make Filippo Brunelleschi the *provveditore*, or superintendent, of the cupola project. They added one significant caveat. Being hardheaded merchants and bankers who believed in competition as a way of ensuring quality control, they appointed Lorenzo Ghiberti, Brunelleschi's fellow goldsmith, as a co-superintendent. The two men had been rivals since 1401, when they had vied for another illustrious commission, the new bronze doors for the Florentine Baptistery. Ghiberti had won. (Much later, an admiring Michelangelo would refer to a second set of Ghiberti's doors as "the Gates of Paradise.") By this time, Ghiberti was the most illustrious and politically connected

artist in Florence. Now Brunelleschi, whose design for the cupola had been accepted outright, was forced to work side by side with his gallingly successful rival. The arrangement would lead to much plotting and skulduggery.

On this tempestuous note began the building of Il Cupolone (the Big Dome), a monumental project whose growth over the next 16 years became the city's drama in miniature. The dome's progress was a reference point for life in the city events were predicted to occur and promises were to be kept "before the Dome is covered." Its looming, rounded profile, so unlike the angular lines of the Gothic, symbolized the Florentine Republic's freedom from tyrannous Milan, and even more so, the nascent Renaissance's liberation from the airless constraints of the Middle Ages.

THE FIRST PROBLEM to be solved was purely technical: No known lifting mechanisms were capable of raising and maneuvering the enormously heavy materials he had to work with, including sandstone beams, so far off the ground. Here Brunelleschi the clockmaker and tinkerer outdid himself. He invented a threespeed hoist with an intricate system of gears, pulleys, screws, and driveshafts, powered by a single yoke of oxen turning a wooden tiller. It used a special rope 600 feet long and weighing over a thousand pounds—custom-made by shipwrights in Pisa—and featured a groundbreaking clutch system that could reverse direction without having to turn the oxen around. Later Brunelleschi made other innovative lifting machines, including the *castello*, a 65-foot-tall crane with a series of counterweights and hand screws to move loads laterally once they'd been raised to the right height. Brunelleschi's lifts were so far ahead of their time that they weren't rivaled until the industrial revolution, though they did fascinate generations of artists and inventors, including a certain Leonardo from the nearby Tuscan town of Vinci, whose sketchbooks tell us how they were made.

Having assembled the necessary tool kit, Brunelleschi turned his full attention to the dome itself, which he shaped with a series of

stunning technical innovations. His double-shell design yielded a structure that was far lighter and loftier than a solid dome of such size would have been. He wove regular courses of herringbone brickwork, little known before his time, into the texture of the cupola, giving the entire structure additional solidity.

Throughout the years of construction Brunelleschi spent more and more time on the work site. He oversaw the production of bricks of various dimensions and attended to the supply of choice stone and marble from the quarries. He led an army of masons and stonecutters, carpenters, blacksmiths, lead beaters, barrelmakers, water carriers, and other craftsmen. When they were puzzled by some tricky construction detail, one biographer tells us, he'd shape a model out of wax or clay or carve up a turnip to illustrate what he wanted. Brunelleschi took particular care of his workers, both for their safety and to ensure that the dome progressed as rapidly as possible. He ordered that their wine be cut with water to keep them sharp on the heights (this provision was revoked under pressure by dissatisfied workers) and added parapets to the suspended platforms to prevent them from falling—or looking down from the dizzying height of the dome. According to popular legend, Brunelleschi could also be a hard taskmaster. When masons went on strike demanding better pay, we are told, he called in scabs from Lombardy, and relented only when the masons returned, hats in hand, and agreed to resume their jobs—at reduced wages.

He also had to contend with highly placed adversaries, led by the scheming Lorenzo Ghiberti. Brunelleschi was the project's conceptual and operational leader from the start, yet he and Ghiberti received the same yearly wage of 36 florins. Brunelleschi's biographers tell an amusing tale about how he finally outmaneuvered Ghiberti. In the summer of 1423, just before a wooden tension ring was to be laid around the dome, Brunelleschi suddenly took to his bed, complaining of severe pains in his side. When the baffled carpenters and masons asked how they were to position the enormous chestnut beams that made up the ring, he essentially delegated





The original gilded copper orb on the dome was designed, cast, and set in place between 1466 and 1471. Lightning destroyed it around 1600. Today's orb is protected by a modern system of lightning rods.

the task to his rival. Ghiberti had installed only some of the beams when Brunelleschi, miraculously on the mend, returned to the work site and pronounced Ghiberti's work so incompetent that it would have to be torn out and replaced. Brunelleschi directed these repairs himself, complaining all the while to the overseers that his co-superintendent was earning a salary he didn't deserve. Though this account may be tinged by hero worship, archival records at year's end do name Brunelleschi the sole "inventor and director of the cupola," and later his salary rose to a hundred florins a year, while Ghiberti continued at 36 florins.

Ghiberti didn't give in. Around 1426 his assistant, the architect Giovanni da Prato, sent the overseers a large piece of vellum, still preserved in the National Archives of Florence, on which he'd penned a detailed criticism of Brunelleschi's work, complete with illustrations. He claimed that Brunelleschi, through "ignorance and presumption," had deviated from the original plans for the cupola, which was therefore "spoiled and put in danger of ruin."

Giovanni also composed a violent personal attack on Brunelleschi in sonnet form. The poem calls Brunelleschi a "dark, deep wellspring of ignorance" and a "miserable and imbecile beast" whose plans were doomed to failure. If they ever succeeded, Giovanni rather rashly promised, he would kill himself. Brunelleschi replied with a barbed sonnet of his own, warning Giovanni to destroy his poems, "lest they sound ridiculous when all the dancing starts, in celebration of that which he now thinks impossible."

Brunelleschi and his workmen eventually did their victory dance, though only after several more years of doubt and struggle. In 1429 cracks appeared in the east end of the cathedral nave beside the dome, forcing Brunelleschi to shore up the walls with iron tie bars. In 1434, perhaps at Ghiberti's instigation, Brunelleschi was jailed on a technicality regarding unpaid union dues. But soon after, he was released, and the cupola continued skyward at the average rate of about one foot per month. On March 25, 1436, the Feast of the Annunciation, Pope Eugenius IV and an

assembly of cardinals and bishops consecrated the finished cathedral, to the tolling of bells and cheering of proud Florentines. A decade later another illustrious group laid the cornerstone of the lantern, the decorative marble structure that Brunelleschi designed to crown his masterpiece.

Soon after, on April 15, 1446, Brunelleschi died, apparently from a sudden illness. At his funeral he lay dressed in white linen on a bier ringed by candles, staring sightlessly into the dome he had built brick by brick, as the candle smoke and the notes of the funeral dirge spiraled into the void. He was buried in the crypt of the cathedral; a memorial plaque nearby celebrated his "divine intellect." These were high honors. Before Brunelleschi's time, very few people, among them a saint, were allowed burial in the crypt, and architects were mostly considered humble craftsmen. With genius, leadership, and grit, Filippo Brunelleschi raised true artists to the rank of sublime creators, worthy of eternal praise in the company of the saints, an image that would dominate the Renaissance.

In fact, he paved the way for the cultural and social revolutions of the Renaissance itself, through his complex synthesis of inspiration and analysis, his bold reworking of the classical past to the needs and aspirations of the present. Once complete, Santa Maria del Fiore was decorated by artists like Donatello, Paolo Uccello, and Luca Della Robbia, making it both the birthplace and the proving ground of the Renaissance. Brunelleschi's dome still rises from the terra-cotta sea of Florence's roof tiles, itself terra-cotta clad yet harmoniously proportioned, like a Greek goddess in homespun. It is mountainous yet strangely buoyant, as if the white marble ridges rising to its apex are ropes holding a zeppelin to Earth. Somehow Brunelleschi captured freedom in stone, exalting the Florentine skyline ever after with an upward-yearning embodiment of the human spirit.  $\square$ 

### HO\ A grascho

#### **HOW DID HE DO IT?**

A grand engineering experiment led by scholar Massimo Ricci reveals how Brunel-leschi built his dome, on *Great Cathedral Mystery*, February 12 on NOVA/PBS.

















Gold fever first struck the Yukon in the 1890s.

# Shawn Ryan recalls the hungry years, before his first big strike.

The prospector and his family were living in a metal shack on the outskirts of Dawson, the Klondike boomtown that had declined to a ghostly remnant of its glory days. They had less than \$300 and no running water or electricity. One night, as wind sneaked through gaps in the cladding, Ryan's wife, Cathy Wood, worried aloud that their two children might even freeze to death.

Today the couple could buy—and heat—just about any house on Earth. Ryan's discovery of what would eventually amount to billions of dollars' worth of buried treasure has helped reinfect the Yukon with gold fever, and fortune seekers have stormed the Canadian territory in numbers not seen since the 1890s.

The minerals rush has reanimated Dawson's weather-tilted bars and bunkhouses, whose facades glow in pastel hues during midsummer's late-night sunset. The scene could be from more than a century ago, with bearded men bustling along wooden sidewalks and muddy streets, hooting and trading rumors of the latest strikes and price spikes. Inside Diamond Tooth Gerties casino, miners mingle with tourists and cancan girls, thronging four deep around beer taps and poker tables.

During the first Klondike stampede prospectors plied nearby creeks with picks and pans and

shovels, and a bartender could sweep up a small fortune in spilled gold dust at the end of a big night. Nowadays mining's heavy lifting is done by a mechanized army of bulldozers, drilling rigs, and flown-in workers. The claim-staking boom has cooled since the price of gold has stabilized, but an ongoing high demand for minerals and the Yukon's industry-friendly regulations continue to attract mining companies from as far away as China.

At Shawn Ryan's expanding compound at the edge of town, helicopters thump overhead, fetching GPS-equipped prospectors to and from remote mountain ridges. Ryan is 50 years old, but he radiates the eagerness and intensity of a much younger man. "This is the biggest geochemical exploration project on the planet right now," he says, his grin revealing a couple of missing upper teeth, "and maybe in history."

In the modular office he calls his war room, radios and bear-spray canisters surround a trio of computer screens atop a plywood table. A self-taught geologist, Ryan uses the left-hand screen to display the colored maps he generates from his ever growing database of soil samples, looking for anomalies that might betray a hidden body of precious ore. On the center screen a blue grid overlays a map of the Yukon, showing the claims he currently owns; since 1996 he and



A bird's-eye view takes in only a fraction of the vast Faro Mine Complex, once the world's largest open-pit lead-zinc mine and now the target of a costly taxpayer-funded cleanup.

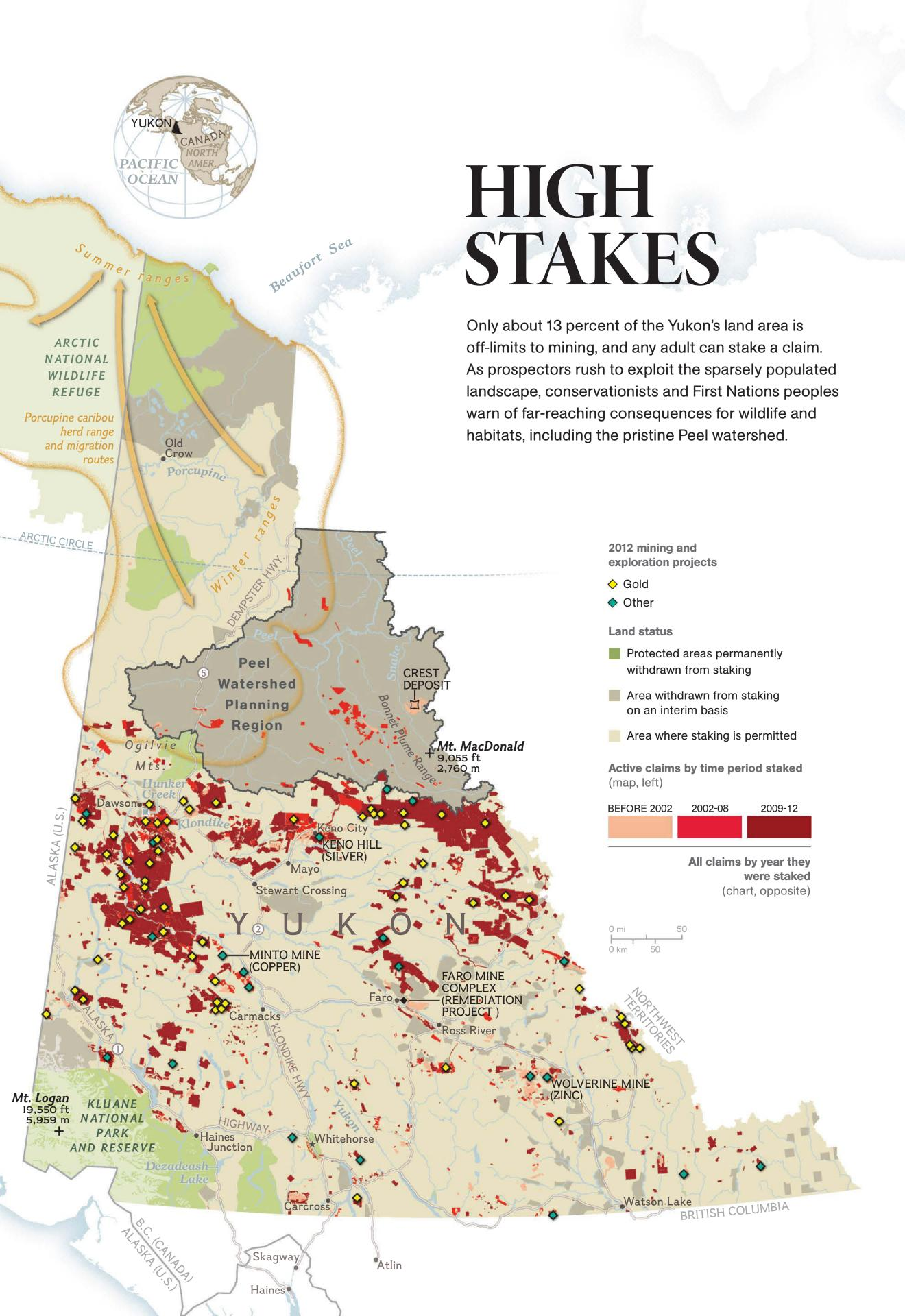
his crews have staked more than 55,000 claims, enough to cover a landmass larger than Jamaica. Ryan uses the right-side screen to track his gold-related holdings, which notch up in value whenever an economic jolt sends investors fleeing to precious metals.

As the material needs of the world's seven billion people continue to grow, the rush to exploit the Yukon's exceptionally rich resources—gold, zinc, copper, and more—has brought prosperity to a once forsaken corner of the continent. But the boom has brought to the fore a growing tension between those who would keep one of North America's last great wildernesses unbroken and those whose success depends on digging it up.

"They're blanket-staking the whole territory," says Trish Hume, a member of the Champagne and Aishihik First Nations. Though Hume does mapping work that's mining related, she worries that the Yukon is reaching a tipping point where the environmental and cultural costs of mining outweigh the benefits. "The people coming

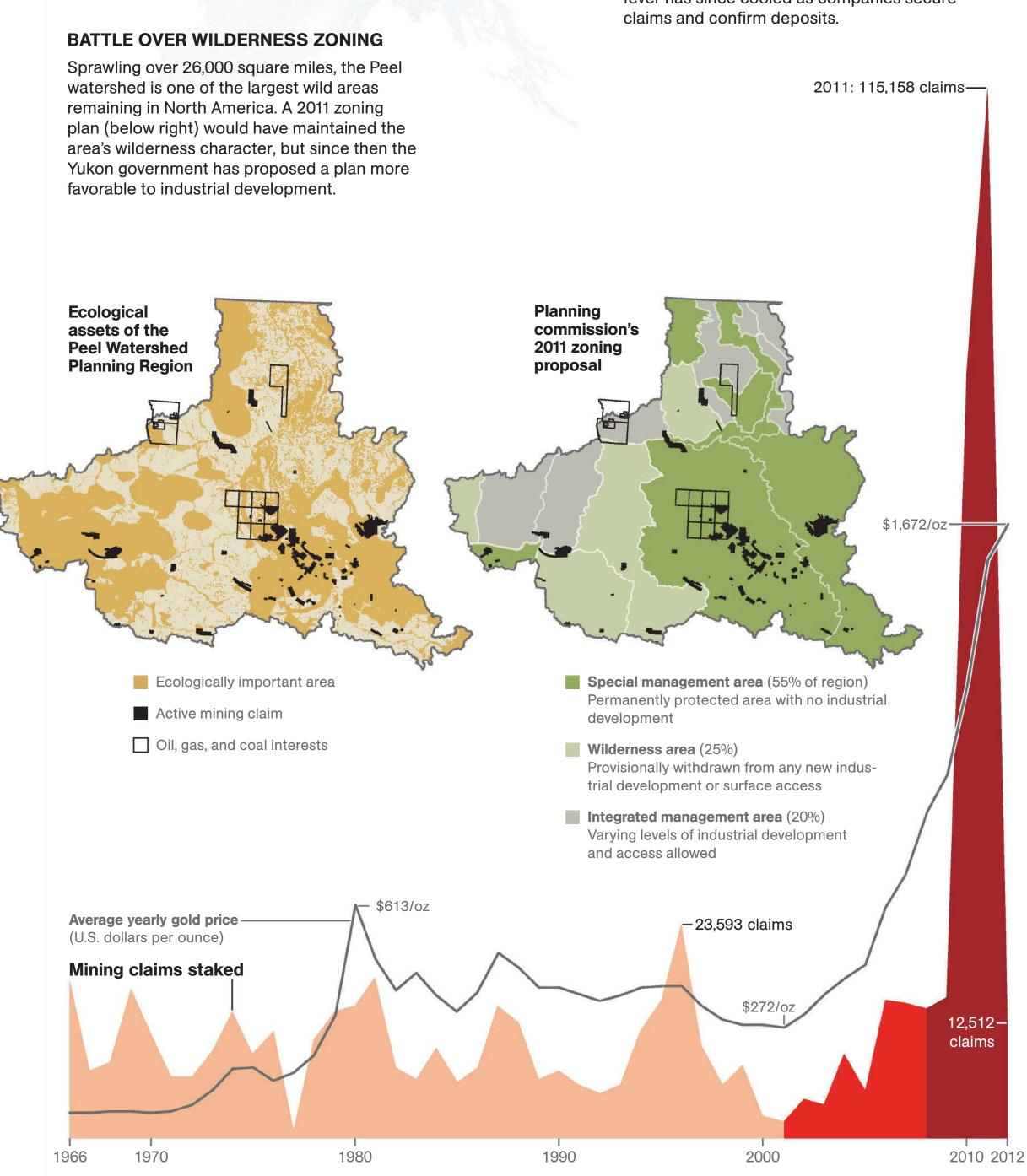
up and taking out minerals aren't asking what happens to the animals we hunt, the fish we eat, the topsoil that holds it all together. And when the boom is over, how does our tiny population afford to clean up the toxic mess?"

ARGER THAN CALIFORNIA but with only 37,000 inhabitants, the Yukon drives an bulk of Canada. From its north coast on the Beaufort Sea, it stretches to the south and southeast, taking in tremendous expanses of lake-dotted tundra, forests, mountains, wetlands, and river systems. Walled off by some of Canada's highest peaks and largest glaciers, the territory is almost completely unsettled, its sparse population scattered over a few small communities and the capital, Whitehorse. It is also rich in wildlife, an Arctic Serengeti whose extreme seasonal shifts beckon vast herds of caribou and other animals into motion. Among its wildest quarters is the Peel watershed, an immense wilderness, which drains an area larger than Scotland.



#### STAKING SOARS WITH GOLD PRICES

The year 2011 saw more than 115,000 mining claims, the peak of an intense rush. The driving factors were high prices for commodities—chiefly gold—aided by industry-friendly regulations and tax policies, and streamlined environmental risk assessments. Staking fever has since cooled as companies secure claims and confirm deposits









Surface mining has transformed Hunker Creek into a wasteland. Massive machines do the work, but many mining laws date from the pick-and-shovel days.

"The Peel watershed is one of the few places left where you still have large, intact predator-prey ecosystems," says Karen Baltgailis of the Yukon Conservation Society. "From wolves and grizzlies and eagles on down, it's a wildlife habitat of global importance."

The Yukon has long served as a migration waypoint for humans too. During the last glacial period, when most of Canada was buried under a mile of ice, Alaska and the Yukon were part of an arid, glacier-free pocket called Beringia, which linked Siberia and North America. Animal bones discovered in the Yukon's Arctic and carbon dated to 25,000 years and older appear, to some archaeologists, to have been broken or cut by humans—though many scholars contest this claim. It's clear, however, that human populations were permanently established by about 13,000 years ago, when retreating glaciers opened up corridors that allowed people to migrate north and south.

These nomadic hunters brought elements of their culture and technology with them. Eventually Dene (sometimes referred to as Athabaskan) languages became widespread. Even now, Navajo and Apache speakers in the American Southwest share words and sentence structures with many of the Yukon's First Nations peoples, despite centuries of separation.

The Yukon's early inhabitants hunted bison, elk, caribou, woolly mammoths, waterfowl, and fish, and they competed for resources with carnivores such as wolves and Beringian lions. Due to climate warming and other factors, some of these animals died off. But others, such as the barrenground caribou, thrived in such numbers that native peoples adapted their own movements and lifestyles to the animals' migrations.

"We've been depending on the caribou for at least 10,000 years," says Norma Kassi, former chief of the Vuntut Gwitchin First Nation. "Our oral tradition tells us that a Gwitchin man sealed a pact of coexistence by trading a piece of his own beating heart for one from a living caribou."

The Porcupine caribou herd is named after the big westward-flowing river that many of the animals cross twice each year. Their journey begins 400 miles to the northwest in Alaska's Arctic National Wildlife Refuge (ANWR). Each spring more than 100,000 caribou converge on the coastal plain to gorge on protein-rich cotton grass. Massing in groups of tens of thousands, the cows give birth almost in unison—possibly a "swamping" strategy that allows the majority of calves to survive the predations of grizzly bears, wolves, and golden eagles.

When the calves are just a few weeks old, the herd begins to move south, a cacophony of clacking hooves, bellowing cows, and bleating calves. Though the adults' towering antlers give them a top-heavy, somewhat comical appearance, caribou are among nature's most graceful travelers, custom-built for their journey across mountain ranges and rivers into the windswept marshland that is the traditional hunting ground of the Vuntut Gwitchin.

HE SNOW IS FLYING as my plane banks over the Porcupine River and touches down in Old Crow, the Yukon's northernmost community. Unconnected by roads to the rest of the world, the village is a jumble of raised wooden houses whose outer walls are decorated with caribou and moose antlers.

The Gwitchin are among the last people in North America who meet most of their nutritional needs by hunting and gathering. Through the slats of smokehouses, I can see strings of drying meat and fish. The caribou are due to begin moving through the area at any moment, and the mood of the village is energized and upbeat. Barrel-chested men pilot all-terrain vehicles through snowy gusts, and children run around in T-shirts chasing sled-dog puppies.

Robert Bruce, a genial, Santa-like man in his 60s, rides up on an ATV, a smile stretching across his broad face. "The caribou!" he yells. "They're here!"

A few minutes later we're inside his house eating caribou stew, talking of the herd's long-awaited arrival, and sharing family history. Bruce grew up on the land, moving with the seasons to harvest wild game, fish, and berries. Though he, like most Gwitchin men, still hunts

or fishes nearly every day, life in Old Crow is not primitive. A village store offers expensive packaged food flown in from Whitehorse, and satellite television and the Internet have enabled the Gwitchin to see themselves in the context of the wider world. Alcohol is banned, but substance abuse and identity issues have had profound effects on the community, especially young people.

Using bicycles, a beat-up boat, and mostly their own feet, the two men began to home in on millions of ounces of gold.

As we talk, Bruce's adolescent grandson, Tyrel, sprawls on the couch, half watching a *Three's Company* rerun. "Tomorrow," Bruce says, winking, "we'll take him hunting."

The government had claimed nearly all of the Yukon territory as crown land. A hard-fought land-claims process recently returned control of some of the land to its native inhabitants, allowing them to again be the guardians of the places where they travel, hunt, and fish. But some threats, such as climate change, are outside the community's sphere of influence. "See those riverbanks collapsing?" Bruce says as he steers his aluminum motorboat upstream. "That's the permafrost thawing. Ten years ago we'd have ice on the river by this time. And now we have animals like cougars coming here, and new plants that cover our blueberries and rose hips. That's where we always got our vitamins."


Like other Gwitchin elders, Bruce has traveled to Washington and elsewhere in the U.S., appealing to the American people to protect the Porcupine herd's calving grounds. Politicians have tried multiple times to open ANWR's coastal plain to oil and gas leasing. Drilling could tap a reservoir of billions of barrels of oil—and, biologists say, displace the caribou from their core calving grounds. "We call it *vadzaih googii vi dehk'it gwanlii*," Bruce tells me, "the sacred place











Wolf pups come out of their den and sniff the spring air. Despite a history of bounties, culling from airplanes, and other measures, an estimated 5,000 wolves roam the territory.

where life begins. To us, it's a human rights issue. Because when the caribou are gone, our culture is gone."

In a few minutes Bruce squints and guns the motor. "Caribou!" he yells, reaching for his rifle. Moments later he pulls up alongside a swimming herd of six, selects a bull in midpack—"We never take the leaders," he says—and dispatches it with a shot to the neck. It's not the sort of hunting that would pass the test of sportsmanship farther south. To a Gwitchin, though, hunting isn't recreation; it's a means of acquiring protein and fat in a place where efficiency has always meant survival.

As Tyrel grabs hold of the caribou's antlers and Bruce steers the boat toward shore, I realize that something's not right. It's autumn, but this herd was headed north. "We're seeing more of that now," Bruce says, as he swipes his knife

Tom Clynes is author of the forthcoming book The Boy Who Played With Fusion. Photographer Paul Nicklen lived in the Yukon for much of his adult life. blade across a sharpening stone. "Caribou are smart, smart as humans. But we've gotten confused, and now the caribou are getting confused too. So many changes."

native Yukoners saw little value in the heavy metal they noticed sparkling at the bottom of sunlit creeks. Prospectors began poking around the Yukon in the 1870s, but it wasn't until 1896 that three miners dipped their pans into a creek near the confluence of the Yukon and Klondike Rivers. News of the strike finally reached civilization 11 months later, when the first newly rich miners descended gangplanks in San Francisco and Seattle, staggering under the weight of their riches. Within days headlines around the world were screaming, "Gold! Gold! Gold!...Stacks of Yellow Metal!"

Thus began one of the most extraordinary outbreaks of mass hysteria in modern history. The term "stampede" was a fitting and quite literal description, as tens of thousands stormed

the ticket offices of the steamboat companies that were heavily promoting the Klondike's getrich-quick possibilities and struck out toward a wilderness for which few were prepared.

"My father said they came like mosquitoes," says Percy Henry, 86, an elder in the Tr'ondëk Hwëch'in First Nation. "Isaac, our chief, said that they would destroy our land—and that there was nothing we could do to stop them."

The newcomers converged on a soggy floodplain that the Tr'ondëk Hwech'in had used as a fishing and hunting camp. Within months the nearby forests had been cut down, and tens of thousands of stampeders were digging in nearby creeks. By the summer of 1898 Dawson City was a rough-hewn metropolis of 30,000, with telephones, running water, and electric lights.

And then, even more quickly than it had begun, it was over. In 1899, a year after Dawson was declared the capital of the newly founded Yukon Territory, word of a new strike in Nome, Alaska, drew many miners downstream on the Yukon River. Others, bent by scurvy and drained by the realization that their dreams had come to nothing, sold what they could and headed home. Over the next decades a few men found work on the gold dredges that began to work the rivers and dammed-up creeks, creating the snaking tailings piles that are Dawson's defining landscape feature.

Much of the territory had emptied out by 1953, when the capital was moved south to Whitehorse. But Yukon's brawling, big-mountain physicality has continued to tug on adventurous imaginations.

"You could definitely say I heard the call of the wild," says Scott Fleming, 42, a soft-spoken carpenter from Ontario who arrived in Dawson in 1992, chasing the promise of a life that could be both hardscrabble and good.

I get to know Fleming during a 13-day canoe expedition on the Snake River, which twists through the Bonnet Plume Range, eventually emptying into the Peel River. The Peel watershed is one of the largest still pristine river systems on Earth. Long insulated from development by its remoteness, the watershed in recent years has

drawn the mining industry's attention. As First Nations and conservation groups push for protection, the Peel has become the subject of nationwide petition drives, election-year debates, and competing proposals to protect or develop the wilderness area.

Fleming ran into Ryan, also from Ontario, shortly after arriving in Dawson. Ryan had come to the Yukon in his 20s to do some fur trap-

The Yukon's brawling, big-mountain physicality has continued to tug on adventurous imaginations.

ping but quickly turned to mushroom hunting, supplying wild fungi to the lucrative international restaurant trade. Then he got hooked on gold prospecting.

In the Yukon, much of which was never glaciated, gold deposits come in two forms. So-called lode ore is held solidly in rocky veins where it was borne up through the Earth's crust. Placer gold is created when lode ore is loosened by erosion and carried away from the main ore body by water and gravity, concentrating as flecks and nuggets in streambeds and buried under gravel and sand.

"Shawn was convinced that the mother lode was still out there," Fleming tells me one night as we cook dinner by the last rays of sun. "He said that for the past hundred years people were seeing the tracks and not the beast."

Ryan hired Fleming as his first employee, and for the next six years the two men used bicycles, a beat-up wooden boat, and mostly their own feet to access promising-looking wilderness. Refining their rigorously scientific system of collecting and analyzing data, the two men began to home in on what would eventually prove to be millions of ounces of gold. But just when Ryan had persuaded his first major investors to come on board, Fleming departed to pursue a career in carpentry.

On day five of our Snake River expedition

I ask Fleming why he left on the eve of the big payoff. Our group of eight has taken a daylong break from the river to hike up to Mount Mac-Donald, a multi-spired wonderland of rock walls, glaciers, and hidden box canyons.

"Shawn's a great guy and greener than most," Fleming tells me when we stop for lunch in a high meadow sprinkled with arctic poppies. "But being out on the land every day and see-

"I tell people not to get too attached to all this beauty," says Shawn Ryan. "We just might want to mine it."

ing places like this, I guess it had an effect on me." He gazes out over the river and across the purple mountains that sprawl to the horizon. "I realized I didn't want to be part of tearing it up."

We follow a milky stream up the valley, springing across thick beds of sphagnum moss. We step over moose and wolf tracks and pause to watch a golden eagle making halfhearted dives toward a young Dall sheep huddled on a ledge under its mother. It's nearly midnight when we return to our riverside camp, which is newly adorned with a pile of grizzly scat.

By morning the weather has turned, dusting the surrounding mountaintops with snow. We don dry suits, tarp the canoes, and launch toward a formidable canvas of dark clouds.

The wind and rain come in hard over the next two days, raising the river and dislodging tree trunks, which we swerve to miss as we race downstream. The waterway braids through broad valleys, its branches converging and quickening to squeeze through white-water canyons. The rapids test us, tossing bucketfuls of glacial water in our faces, freezing our hands, threatening to overturn our heavy canoes as we dodge boulders and bounce through rolling wave trains.

The river serves up gifts too: fresh-caught grayling, which we cook over an alder fire. A

summit cloaked in deep red alpenglow. The camaraderie born of shared challenge in a place that's real and raw. With each day on the river we're all breathing more deeply, feeling more robust and confident.

Thus far we've seen no sign that humans have ever set foot here. And so it's jarring when, on the ninth day, we spot an oil drum lying on its side atop a strand of red rocks.

A few miles up a tributary of the Snake, one of North America's largest iron deposits was discovered in 1961. The site was test mined but never fully developed. Since then, demand for steel in Asia's emerging economies has renewed interest in the Crest Deposit, and mining industry advocates are talking of developing a rail link to the coast.

"Overland access is always the Achilles heel of wilderness," says Dave Loeks, chairman of the Peel Watershed Planning Commission. "Right now the Peel as a wilderness is as good as it gets. We'd better have a darn good reason before we develop it, because it's a one-way gate. The mining industry always makes big promises, but now we have closed mines in the Yukon that are leaking arsenic and cyanide and lead. Instead of paying to clean up the mess, the companies just go bankrupt."

But Bob Holmes, director of Mineral Resources for the Yukon government, says the industry has changed. Holmes, formerly a manager at the Faro lead-zinc mine—now the site of a more than \$700 million government cleanup that will require an estimated hundred years to complete—says new bonding and reclamation policies have reduced the risk of major failures. "Nowadays you can't put a shovel in the ground until you have a closure plan."

Environmentalists say the Yukon's archaic mining laws are long overdue for an overhaul. "Mining is part of our history, and no one wants to see it go," says Lewis Rifkind, of the Yukon Conservation Society. "But the current technology can do terrible damage, and we're still regulating it with laws written when that bearded guy on our license plates was crouching in a creek, shaking a pan."

The Yukon's so-called free-entry system allows any adult to stake a claim on the majority of the territory's land—including some native lands and private property—and to use the land in virtually any way necessary to access the mineral resources below, subject to regulatory and environmental rules. Recently, however, an appeals court decision has cast doubt on the Yukon government's right to allow prospectors to explore and stake claims on some traditional lands without first consulting the affected native peoples and accommodating their rights.

The royalty rate for placer mining—37.5 cents an ounce in Canadian currency—was set in 1906, when gold was valued at \$15 an ounce. From April 2012 to March 2013, Yukon placer miners produced some \$70 million in gold and collectively paid \$20,035 in royalties.

Yukon's premier, Darrell Pasloski, says reform of the royalty and free-entry systems is not a high priority on the government's agenda. "Placer mines are like the family farms of the Yukon," says Pasloski, whose 2011 reelection campaign was heavily supported by mining interests. "And the free-entry system creates opportunities for the little guy. A story like Shawn Ryan's wouldn't exist if you modified that."

kon, I find myself back in Dawson. Gold has just topped \$1,700 an ounce, and there's talk that it could break \$2,000.

"People keep asking if I'm going to cash out, now that I've made my fortune," Ryan says. "I tell 'em, 'Aye, are you kidding? This is the greatest Easter egg hunt on Earth!"

I hitch a ride on a helicopter to a promising site near the Ogilvie Mountains that Ryan's team has been exploring. As we take off, I can see up and down the fabled gold rush creeks—Bonanza, Hunker, Eldorado—where bulldozers have replaced that bearded guy shaking a pan.

Within minutes, though, I'm buzzing over mountains blanketed in thick forest and roamed by wildlife. I land in a light drizzle at a hilltop campsite, where I meet Morgan Fraughton, then one of Ryan's project managers. Guided by his GPS, Fraughton and I head out to a nearby ridge and spend the day walking a traverse line, stopping every 50 yards or so to twist a hollow auger into the ground.

The hillside, covered with moss, fireweed, and lichen, is a miracle riot of color and nutrition. Underneath the vegetation the dirt is just as colorful and diverse. Fraughton's auger brings up samples of yellow sand, bluish loam, green gravel, and red clay. "If we get data back that looks positive, it's supercrucial to get out and stake it quick," Fraughton says, as he photographs and bags the dirt. "It's like the Wild West the way rumors fly in Dawson. A couple weeks ago we went to stake an area where we'd found good soil, and someone had already staked it."

The rain tapers in the late afternoon as we make our way back to the prospectors' camp. As we descend a steep, boulder-strewn hillside, I mention something Ryan told me: "I tell people not to get too attached to all this beauty. We just might want to mine it."

Fraughton sighs. "Yeah, I can see how that kind of thing can make people nervous," he says. "But there's no guarantee that this will be mined. If it is, I hope it's done in a responsible manner. But I'm just a prospector. If I wasn't out here, someone else would be, making 300 bucks a day."

As we approach camp, the clouds begin to part, splintering the sunlight into beams that spotlight a few of the broad-shouldered mountains jostling by the hundreds toward the horizon. A half dozen summits, suddenly bathed in ethereal yellow light, begin to sparkle and steam. It's a natural spectacle on a scale so vast it seems impossible, at this moment, that any of it could ever be in short supply.

Fraughton and I sit down for a minute to pick a few blueberries and take it all in. "You know what the amazing thing is?" he says. "I've been all over this territory, and it's hard to believe, but it's this good everywhere. Wherever you go, there's just mountains and more mountains, too many to name, too many to count. And I think, What if one of them disappeared? Would it really make a difference?"  $\square$ 






# KARMA of the CROWD




At the Kumbh Mela, the largest religious festival in the world, a throng of millions can be one.







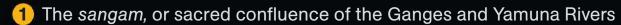


#### AN INSTANT MEGACITY

The Kumbh Mela in Allahabad hosts many millions of pilgrims over a roughly eight-week period. To serve this massive influx, the religious festival must provide all the food, health care, and basic amenities of a major urban center. Construction on the floodplain can't get under way until November, after the waters have receded from the previous year's monsoon. Organizers have just two months to build the temporary megacity before the first inhabitants arrive in January.







- 2 Most popular ghats, or entry points to the water, closest to the sangam
- 3 The main procession path to the sangam
- 4 A total of 18 pontoon bridges are floated into place on the Ganges.
- 5 The "city" is divided into 14 sectors, each with its own hospital, police station, roads, and power supply.
- 6 About four miles from the sangam is the Allahabad railway station, where 36 pilgrims were killed in a stampede on an overcrowded platform.



All 14 sectors of the Kumbh Mela site occupy some ten square miles. The white box marks the area shown in the satellite images above.

# By Laura Spinney Photographs by Alex Webb

n February 10, 2013, overcrowding at a railway station in the northern Indian city of Allahabad led to a stampede that killed 36 people. The city was full at the time. Very full. It was hosting the world's largest religious gathering, the Maha Kumbh Mela, and the authorities estimated the number of pilgrims in the city that day hit its peak, at 30 million. The stampede made headlines around the world and is what most non-Hindus remember about the festival. But there's another story about the Maha Kumbh Mela that hasn't been told.

It begins two weeks earlier, about four miles from the station, on the banks of the River Ganges. It's the second major bathing day of the festival. Dawn has yet to break, fog shrouds the river, and a full moon illuminates the crowd massing at its edge. There are thousands of people here already, but this crowd is serene, unified. There's no pushing or shoving, let alone panic—only a palpable sense of purpose as they wade in, immerse themselves in the icy water, and wade out again. People make way for each other, give each other a helping hand. The ritual complete, purpose turns to joy. "How do you feel?" I ask a man wearing a dripping loincloth. "Rejuvenated," he says, as two, then three, then four newcomers take his place.

Looking on is a policeman whose job is to keep the crowd moving, since no fewer than seven million people are expected to bathe here today. "Each one, on his own, wouldn't be able to do it," he says. "They give each other strength." His words echo my thoughts. There's an energy coming off this crowd, a sense that it amounts to more than the sum of its parts. The French 19th-century sociologist Émile Durkheim coined a phrase for it: collective effervescence. He was convinced it had a positive impact on individuals' health. His ideas were sidelined during the mass violence of the 20th century, but perhaps he was on to something. Have crowds been misunderstood?

The Indian government schedules hundreds of trains to and from Allahabad during the Kumbh. Departure seems the most stressful time: Among homeward-bound pilgrims the palpable spirit of cooperation that characterizes the festival can fray.



IN THE WEST THERE'S a pervasive idea that when people congregate, they surrender their individual identity, along with their ability to reason and behave morally—some of the very qualities that make us human.

"What our research shows is that, actually, crowds are critical to society," says psychologist Stephen Reicher of the University of St. Andrews in the United Kingdom. "They help form our sense of who we are, they help form our relations to others, they even help determine our physical well-being."

To test that idea, Reicher and his colleagues came to this place of potent cosmic significance for Hindus. It's here that the sacred Ganges meets the Yamuna and a third, mythical river called the Saraswati. Here, according to the scriptures, an ancient tussle between gods and demons led to the spilling of the nectar of immortality, or amrit. And here, a Hindu who



bathes in these rivers washes away his sins and comes a step closer to heaven.

Every year several million people make the pilgrimage to Allahabad to perform that ritual at a gathering called a mela. Every 12 years, when the alignment of the stars is considered particularly auspicious, the gathering is an order of magnitude larger, and a giant tent city rises out of the Ganges floodplain to host the Maha Kumbh Mela, or Kumbh. In 2013 the Kumbh drew an estimated 70 million people over 56 days. The mela has always excited outsiders' curiosity, mainly for its exotic processions of naked, snarling, ash-smeared holy men. Reicher and his colleagues had a different focus. They were interested in the people who came to blend with the crowd, rather than stand out from it.

Half an hour's jeep ride from the confluence of the Ganges and the Yamuna, but still within the Kumbh "city," 70-year-old Bishamber Nath

Pandey and his wife, Bimla, 65, invite me into their tent. Carpets cover the dirt floor, but otherwise there's little comfort. The Pandeys are kalpwasis, pilgrims who come to the mela for at least a month and live a spartan lifestyle while they're here. They describe their daily routine to me: a dip before dawn, one frugal meal, chores, prayer, chanting.

"Have you ever been sick during your stay?" I ask. The kalpwasis are predominantly elderly, their tents are unheated, and the temperature at night often falls to near freezing. The Ganges, according to the local authorities' own measurements, is so polluted with sewage and industrial

Laura Spinney's portrait of a European city in 70 voices, Rue Centrale, was published last year. Alex Webb's tenth book of photographs, Memory City, created with the photographer Rebecca Norris Webb, will be published this year.

effluent that it is neither drinkable nor safe to bathe in (the kalpwasis do both). And thanks to a PA system that broadcasts music, religious discourses, and practical announcements on a 24-hour loop, the noise level in their camps varies from 76 to 95 decibels, high enough to cause permanent hearing loss over a prolonged period.

Pandey shakes his head. It's his 12th mela, and he always goes home in a better state of mind than when he arrived. "Living among the gods," as he puts it, helps him to forget the hardship. "My mind is healthy, so my body is too."

Before the start of the 2011 mela a colleague of Stephen Reicher's, Shruti Tewari of Allahabad University, organized a team of field workers to go out into the countryside and question 416 prospective kalpwasis about their mental and physical health. They did the same for 127 of the kalpwasis' neighbors, and they returned to administer the same questionnaires to both groups a month after the mela had finished. They also interviewed the kalpwasis during the festival, to record their experiences of it.

Their findings would have made Durkheim effervesce. Those who stayed in their villages self-reported no real change over the period of the study. The kalpwasis, on the other hand, reported a 10 percent improvement in their health, including less pain and breathlessness, less anxiety, and higher energy levels—an effect comparable to that of some powerful drugs. Antidepressants, for instance, have been estimated to reduce the public health burden of depression in some populations by about 10 percent. But as Reicher points out, antidepressants treat only depression, whereas the crowd "drug" seemed to have a positive influence on all aspects of the kalpwasis' health. What's more, the good effects last long afterward—certainly for weeks, possibly for months.

Why should belonging to a crowd improve your health? The psychologists think the cornerstone of the effect is shared identity. "You think in terms of 'we' rather than 'I," explains Nick Hopkins, a colleague of Reicher's from the University of Dundee in the U.K., and that in turn

alters your relationship to other people: "What happens is a fundamental shift from seeing people as other to seeing them as intimate." Support is given and received, competition turns to cooperation, and people are able to realize their goals in a way they wouldn't be able to alone. That elicits positive emotions that make them not only more resilient to hardship but also healthier.

Belonging to a crowd—at least the right sort of crowd—might thus benefit the individual in the same ways more personal social connections do. We know that stress-resilience mechanisms can be activated by social interaction, with positive effects on the immune and cardiovascular systems. Very socially connected people tend to have lower levels of molecules associated with inflammation circulating in their blood, for example. They are less likely to die of heart disease and some cancers, and there's some evidence that they are less vulnerable to age-related cognitive decline. They respond better to vaccinations. Their wounds may even heal faster.

Reicher makes a critical distinction between a physical and a psychological crowd. A physical crowd—commuters jostling on a subway, for instance—lacks a shared identity. Although being very socially connected isn't the same as being physically surrounded by other people, it has a lot in common with belonging to a psychological crowd—sharing a group identity. And it isn't just bodily systems that are altered by the shift from "I" to "we."

"Belonging to the crowd can change the way you see the world," says Reicher's colleague, psychologist Mark Levine of the University of Exeter in the U.K. "It can alter your perception." In interviews kalpwasis often described the noise at the mela as blissful. "It's God's name ringing in your ears," said one. "The noise?" said another. "Oh, this is the real Saraswati."

THE RESEARCH IS TIMELY. Since the last Kumbh, in 2001, humanity has crossed a line: For the first time in history, more than half the world's population is urban. Despite the elevated levels of crime, pollution, and crowding in cities,

# Why should belonging to a crowd improve your health? The psychologists believe the cornerstone of the effect is shared identity: thinking in terms of "we" rather than "I."

scientists talk about an "urban advantage" when it comes to health. And not just health.

In 2007 a paper in the *Proceedings of the National Academy of Sciences* made the case that as the population of a city increases, the degree of social interaction in that city increases too, only faster—with positive effects on the creation of everything from art to knowledge to wealth. "There is a 10 to 15 percent extra benefit, on average," says sociologist Dirk Helbing of the Swiss Federal Institute of Technology in Zürich, one of the paper's authors. "So there is a strong social force driving us toward living together."

Implicit in the case for an urban advantage is that the city's infrastructure must be capable of delivering it. Collective effervescence won't make people healthier if their drinking water is contaminated. The histories of both the Kumbh and the hajj, another major religious gathering, are punctured by outbreaks of communicable diseases as well as stampedes or other crowd incidents. Though these threats are ever present, improved public health measures and understanding of crowd dynamics are gradually limiting their impact.

In 2013 there were no outbreaks of serious communicable diseases in Allahabad. The Kumbh "city" covered more than ten square miles—roughly half the size of Manhattan. The inhabited area was divided into 14 sectors, each with its own hospital, police station, roads, grocery store, and supplies of electricity and drinking water—an extraordinary feat, when you think that construction couldn't get under way until the previous November, once the floodwaters had receded after the monsoon. "Incredibly well organized, incredibly clean, very efficiently run" was the verdict of Rahul Mehrotra, a professor

of urban design and planning at Harvard University, who observed the festival.

The Kumbh authorities plan the layout with crowd management in mind. Exit routes from bathing places are roughly twice the width of entry routes, for example. This year the task of managing the crowd fell to Alok Sharma, inspector general of police for the Allahabad zone, who had a 14,000-strong police and paramilitary force at his command. When I met him in early February, he explained to me that his basic strategy involved shifting and dividing crowds with the use of detours to avoid buildup at hot spots.

One such hot spot was the main railway station, so the police monitored the arrival of trains. "Any crowd of 500 plus is reported because I have to make room for it," said Sharma. But he was also worried about the 18 pontoon bridges spanning the rivers. They were, in his opinion, too narrow. Where people funneled onto them, there was the potential for a crush. "We can identify the hot spots," he said, "but we can't predict when or at which one something might happen."

Nobody predicted the stampede at the train station on February 10. By the time it happened, Reicher had gone home, but I remembered an interview he and his colleagues had conducted in which a kalpwasi was asked to describe the feeling in the crowd at the station. "People think they are more powerful than you, they can push you around," she said. She was then asked to describe the feeling in the mela proper: "People are concerned about you. They treat you in a polite manner: 'Come, mother, [they say,] and go comfortably."

In an email from St. Andrews, Reicher wrote that one possible cause for the stampede may have been that the pilgrims no longer formed a








psychological crowd. The others around them were no longer part of a larger whole but competitors for seats on a train bound for home.

The psychologists don't deny that bad things happen in crowds. If a crowd's goal is destructive, then that is the goal it will realize. Witness the urban riots in Britain in 2011, which were characterized by looting and arson. But collective effervescence can be a powerful force for good, they argue, and that has been overlooked. In 2009, when I first met Levine, he had just completed an analysis of CCTV footage of alcohol-fueled conflict in public places in a British city. His conclusion was that bystanders played a determining role in whether a confrontation turned violent or not.

In other words, when there is the potential for violence, crowds can have a calming influence—a finding that flew in the face of previous research on the so-called bystander effect, which

suggested that some people surrender individual responsibility in a crowd, standing helpless as horrors unfold before their eyes. Between them, Reicher and his colleagues have studied religious crowds, football crowds, political parades, and music festivals.

"Living out your beliefs takes a different form in a crowd of kalpwasis than in a crowd at a rock concert," Reicher says. "But the underlying process is the same." Reporting on the opening day of the Woodstock festival in 1969, Life magazine quoted an official who had just realized that more people would be coming than he had anticipated. "There are a hell of a lot of us here," he said. "If we are going to make it, you had better remember that the guy next to you is your brother." They did, and the three-day festival is remembered as much for its peace and love as for its mud, food shortages, and traffic jams.



Gilded by the low afternoon sun, pilgrims drink deeply of the sacred water close to the confluence of the Ganges and Yamuna Rivers. Never mind that the water is polluted: Festivalgoers believe it contains amrit, the nectar of immortality.

"The Kumbh works because of a combination of good infrastructure and psychological cooperation," says Reicher. But in more advanced industrialized societies, the power of cooperation has been neglected, and we may be paying the price.

In the United States, for example, life expectancy has grown over the past 50 years but not as fast as it has in other developed countries. As a result American life expectancy has fallen down the world ranking, so that the United States now keeps company with Chile and Poland, which spend much less on health. One possible explanation, according to Lisa Berkman, a social epidemiologist at Harvard, is that Americans have become increasingly isolated socially. She points to evidence that the sense of community has declined. "We've lost sight of the fact that we're social animals," she says.

The message, then, is love thy neighbor, because thy neighbor will spur thee on to greater

things, as Vashisht Narayan Mishra, a 69-year-old retired teacher and kalpwasi, explained to me. I had asked him how he found the courage to take the plunge on a frigid morning. "Seeing people bathe who are more aged than me inspires me," he said. "Who inspires them?" I asked. "God," he replied.

AND THERE'S THE RUB: Joining a psychological crowd is not as easy as simply wanting to belong. Looking at the brownish, fast-flowing river, and especially knowing what I do about its fecal coliform content, I cannot persuade myself that I'm looking at the nectar of immortality. Does that mean you have to be born into an identity to be able to share it? No: Conversions do happen.

Deep inside the instant city I meet Geeta Ahuja, who recounts her conversion to me. A senior finance manager with General Electric who lives in Erie, Pennsylvania, she was a "born skeptic who practiced all the vices" until she heard a Hindu sage speak in Dallas, Texas, in 2007. "He talked about the impermanence of relationships in the material world," she said. "It struck a chord with me." She became his disciple, and her life took on meaning.

"In the Bhagavad Gita," says Geeta, referring to an ancient Indian epic, "it is written that the company of people who don't believe in seeking eternal truth is bad company." Her eyes, dramatically outlined in kohl, glitter as she tries to describe how it feels to be surrounded by people who are all seeking the same thing she is. The word she hits on is "uplifted." But if the Kumbh doesn't mean anything to you, she warns, it will seem like "a kaleidoscope of nothingness, a Las Vegas, a Disneyland, just another fair."

But one can marvel at the power of collective effervescence without converting—as one man did at the mela of 1896. "It is wonderful," he wrote, "the power of a faith like that, that can make multitudes upon multitudes of the old and weak and the young and frail enter without hesitation or complaint upon such incredible journeys and endure the resultant miseries without repining." The man was an American, and his name was Mark Twain.  $\square$ 

#### **NG CONNECT**

#### NATIONAL GEOGRAPHIC ON TV



#### **Brain Games**

It's all in your head. That's what Brain Games—back for its third season—proves once again through a series of experiments, optical illusions, and riddles rooted in science. Discover why trusting others benefits society and why some people prefer to cheer for the underdog. Got a competitive streak? Learn why that's a good thing too, this month on the National Geographic Channel.

**BLOG** 

**PROOF** Storytellers of all stripes discuss photography, art, and journalism on our new photo blog, Proof. Find interviews, videos, and more at proof.nationalgeographic.com.

**LECTURE** 



**POLAR OBSESSION** An emperor penguin shooting toward the surface in a bubbly burst makes for a stunning photo (left), but what's it like on the other side of the lens? Find out from Paul Nicklen, an expert on photographing animals in extreme environments. For speaking dates and locations visit nglive.org.


**TRIPS** 

TRAVEL TOGETHER Take the whole crew along on one of our family trips. Check out new itineraries for Tanzania, China, and Iceland, as well as classic expeditions to Alaska and the Galápagos, at ngexpeditions.com/family.

**EXHIBIT** 

THE POWER OF PHOTOGRAPHY More than 500 images from our archive, including one of a tour guide at work in Egypt in 2011 (right), are showcased at the Annenberg Space for Photography in Los Angeles. Visit annenbergspaceforphotography.org for details.

**Book of the Month** 



#### Where the Locals Go

Eat, shop, relax, and celebrate like a local even when you're new in town. This international guide, compiled by National Geographic's expert travel editors, provides insider tips on undiscovered restaurants, up-and-coming neighborhoods, street festivals, and other diversions far from the usual tourist traps. On sale February 4 (\$24.95).

# If you purchased Duracell Ultra Advanced or Ultra Power AA or AAA batteries, you may be eligible to receive a payment from a class action settlement.

Para recibir información en español, diríjase a www.UltraBatteriesSettlement.com.

A settlement has been reached in class action lawsuits against The Gillette Co. and The Procter & Gamble Co. ("Defendants") regarding Duracell Ultra Advanced and Ultra Power AA and AAA batteries ("Duracell Ultra Batteries"). The lawsuit claims that the Defendants falsely advertised and marketed Duracell Ultra Batteries. The Defendants deny all of the claims in the lawsuits and any wrongdoing. They continue to stand by their Duracell products and advertising.

Who's Included? The settlement includes all Persons in the United States (including U.S. territories and Puerto Rico) who purchased AA or AAA Duracell brand Ultra Advanced and/or Ultra Power batteries at Retail any time after June 2009. You are not included in the settlement if you purchased Duracell Ultra Batteries for resale or distribution or if you purchased Duracell CopperTop batteries or any other type of Duracell batteries or products.

What Does the Settlement Provide? People included who submit a valid Claim Form will receive \$3 per package of batteries purchased, up to a total of \$12 based on the number of packs of batteries purchased and whether proof of purchase is provided. In addition, the Defendants will modify the packaging and displays of Duracell Ultra Batteries and make a \$6,000,000 payment in the form of Duracell products (at retail value) that will be distributed over a five-year period to charitable organizations that regularly use consumer batteries.

**How Do You Get Benefits?** You must submit a valid Claim Form by **April 10, 2014**. Claim Forms may be submitted online, printed from the website or obtained by calling 1-855-564-7380.

Your Other Options. If you do nothing, your rights will be affected and you will not get a settlement payment. If you do not want to be legally bound by the settlement, you must exclude yourself from it. The deadline to exclude yourself is February 28, 2014. Unless you exclude yourself, you will not be able to sue or continue to sue the Defendants for any claim resolved by this settlement or released in the Class Action Settlement Agreement. If you exclude yourself, you cannot get a payment from the settlement. If you stay in the settlement (i.e., don't exclude yourself), you may object to it by February 28, 2014. More information is in the detailed notice and Class Action Settlement Agreement available at www. UltraBatteriesSettlement.com.

The Court's Fairness Hearing. The U.S. District Court for the Middle District of Florida, located at 401 West Central Blvd., Orlando, Florida 32801 will hold a hearing in this case (*Poertner v. The Gillette Company and The Procter & Gamble Company*, Case No. 6:12-CV-00803-GAP-BAP), on March 21, 2014 to consider whether to approve: (1) the settlement; (2) Class Counsel's request for an award of attorneys' fees, costs and expenses of up to \$5,860,000; and (3) Class Representative Joshua Poertner's request for an award of \$1,500. If approved, these fees, costs, expenses and award will be paid separately by the Defendants. You may appear at the hearing, but you do not have to. You may also hire your own attorney, at your own expense, to appear or speak for you at the hearing.

Want More Information? Call, go to the website or write to Poertner Claims Administrator, PO Box 43224, Providence, RI 02940-3224.

1-855-564-7380

www.UltraBatteriesSettlement.com



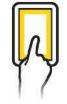
## THE MOMENT Paul Nicklen

At Last, a Bear Photographer Paul Nicklen waded into the frigid water of a river in the Canadian Yukon and set up a camera with a remote trigger. Then he waited for a bear to come by. He'd seen plenty of bears chasing salmon in the river, but it took 15 days before a grizzly came to inspect the shiny camera housing.

Nicklen had been drawn to the Yukon because of its beauty. He wanted to take pictures of the massive mountains and glaciers. But a gold rush started in 2011, after mineral deposits were unearthed north of Dawson, and so his coverage shifted: "It quickly turned from a pretty-picture story into an urgent one about mining a wild place."

Nicklen mingled with miners in hotels and bars, hearing their stories about why they'd come to the Yukon and the dollar signs that had attracted many of them. Away from the mines, Nicklen wanted to capture the wild spirit—and animals—of the area. After the grizzly bear wandered away, he retrieved his dry suit, which he'd propped up against a tree. It was frozen stiff from the subzero temperatures, so he stomped on it to thaw it, put it on, and went into the river to retrieve the camera. The final frame had captured a clearly inquisitive bear. —Daniel Stone





Listen to an interview with Paul Nicklen on our digital editions.





# **U.S. Government Gold Coin Release**

Experts Predict \$5,000/oz. Gold! Buy Now While Only \$1,250/oz.

TODAY - U.S. Money Reserve has scheduled what could be the final release of U.S. Gov't-Issued \$5 Gold Coins previously held at the U.S. Mint at West Point. These Gov't-Issued Gold Coins are being released on a first-come, first-served basis for the incredible markup-free price of only \$135.00 per coin. Please be advised: Our at-cost U.S. Gov't Gold inventory will be available at this special price while supplies last or for up to 30 days. Do not delay. Call a Gold Portfolio Manager today.

If you've been waiting to move your hard-earned money into precious metals, now is the time to consider transferring your U.S. dollars into United States Government Gold. **The Gold market is on the move, up as much as 295% over the past 10 years - outpacing the DOW, NASDAQ and S&P 500.** Call immediately to order your United States Gold Coins direct from our Main Vault Facility, at cost, for the amazing price of only \$135.00 per coin. Special arrangements can be made for gold purchases over \$50,000. Order your gold today!

TOLL-FREE, 24 HOURS A DAY: 1-800-592-4423

Due to strict limited availability, telephone orders will be accepted on a first-come, first-served basis according to the time and date of the order.

# SPECIAL ARRANGEMENTS CAN BE MADE FOR PURCHASES OVER \$50,000.

1 - Gov't-Issued Gold American Eagle......\$135.00

5 - Gov't-Issued Gold American Eagles.....\$675.00

10 - Gov't-Issued Gold American Eagles...\$1,350.00

PRICES MAY BE MORE OR LESS BASED ON CURRENT MARKET CONDITIONS. THE MARKETS FOR COINS ARE UNREGULATED. PRICES CAN RISE OR FALL AND CARRY SOME RISKS. THE COMPANY IS NOT AFFILIATED WITH THE U.S. GOVERNMENT AND THE U.S. MINT. PAST PERFORMANCE OF THE COIN OR THE MARKET CANNOT PREDICT FUTURE PERFORMANCE. SPECIAL AT-COST OFFER IS STRICTLY LIMITED TO ONLY ONE LIFETIME PURCHASE OF 10 AT-COST COINS (REGARDLESS OF PRICE PAID) PER HOUSEHOLD, PLUS SHIPPING AND INSURANCE (\$15-\$35). COINS ENLARGED TO SHOW DETAIL. COIN DATES OUR CHOICE.

#### **FULL REFUND IF NOT 100% SATISFIED.**\*

\*RETURNS ON ADVERTISED COINS MUST BE MADE WITHIN 30 DAYS  $\,$ 
















Vault Code: NG20-135



© 2013 U.S. Money Reserve

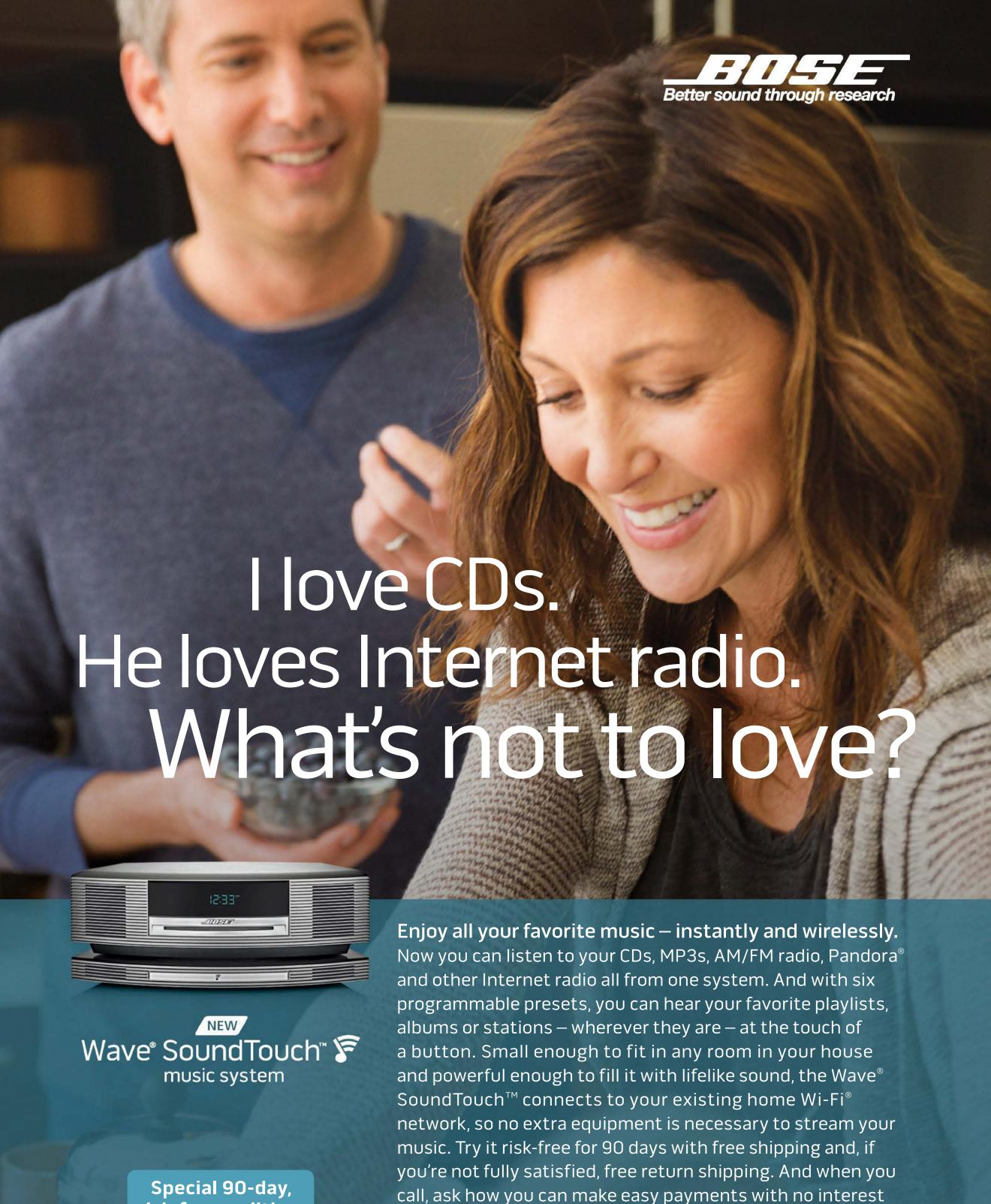


## **Tall Order**

In 1902, on the odd triangular lot created by the intersections of Fifth Avenue, Broadway, and 23rd Street, rose the Flatiron Building—one of New York City's early skyscrapers. Originally the building had 20 stories. A 21st floor was added in 1905.

This Fifth Avenue view of the wedge-shaped structure ran in the July 1918 issue of National Geographic to illustrate a story called "New York—The Metropolis of Mankind." In that article author William Joseph Showalter notes, "From whatever angle it is viewed, whatever facet throws back the light of its activities to the beholder, New York challenges one's interest and stirs one's imagination." - Margaret G. Zackowitz

**♦ Get Lost in Found.** Go to NatGeoFound.tumblr.com.



Order now directly from Bose. 1.800.411.8072, ext. TZ1042 | Bose.com/WaveWifi

charges from Bose. Listening to your music has never been

simpler – or better. To order, call or visit us online today.

risk-free audition.

©2013 Bose Corporation. The distinctive designs of the Wave® music system and wireless note are trademarks of Bose Corporation. Pandora is a registered trademark of Pandora Media, Inc. Wi-Fi is a registered mark of the Wi-Fi Alliance. A home Wi-Fi network and Internet access are required. Financing and audition offers not to be combined with other offers or applied to previous purchases, and subject to change without notice. Offer valid 12/3/13-1/31/14. Risk-free refers to 90-day trial only and requires product purchase. Delivery is subject to product availability. CC013617



TUNDRA TOW. HAUL. BUILD ANYTHING.

toyota.com/tundra

Prototype shown with options. Production model may vary. ©2013 Toyota Motor Sales, U.S.A., Inc.

