Encyclopedia of AFRICAN HISTORY AND CULTURE

Encyclopedia of AFRICAN HISTORY AND CULTURE

VOLUME II
AFRICAN KINGDOMS
(500 TO 1500)

Willie F. Page, Editor

Revised edition by R. Hunt Davis, Jr., Editor

A Learning Source Book

☑[®] Facts On File, Inc.

Encyclopedia of African History and Culture,

Copyright © 2005, 2001 by The Learning Source, Ltd.

A Learning Source Book

Editorial: Brian Ableman, Edward C. Haggerty, Bertram Knight, Christopher Roberts, Bodine Schwerin (revised edition), Ismail Soyugenc (revised edition), Anthony Yearwood Consultant: Emilyn Brown

All rights reserved. No part of this book may be reproduced or utilized in any form or by any means, electronic or mechanical, including photocopying, recording, or by any information storage or retrieval systems, without permission in writing from the publisher.

For information contact:

Facts On File, Inc. 132 West 31st Street New York NY 10001

Library of Congress Cataloging-in-Publication Data

Page, Willie F., 1929-

Encyclopedia of African history and culture / edited by Willie F. Page; revised edition edited by R. Hunt Davis, Jr.—Rev. ed.

p. cm.

"A Learning Source Book." Includes bibliographical references and index.

ISBN 0-8160-5199-2 ((set ISBN) hardcover)

ISBN 0-8160-5269-7 (vol. I)-ISBN 0-8160-5270-0 (vol. II)-

ISBN 0-8160-5271-9 (vol. III)-ISBN 0-8160-5200-X (vol. IV)-

ISBN 0-8160-5201-8 (vol. V) –ISBN 978-1-4381-2917-4 (e-book)

1. Africa—Encyclopedias. I. Davis, R. Hunt. II. Title. DT3.P27 2005 960'.03-—dc22

2004022929

Facts On File books are available at special discounts when purchased in bulk quantities for businesses, associations, institutions or sales promotions. Please call our Special Sales Department in New York at (212) 967-8800 or (800) 322-8755.

You can find Facts On File on the World Wide Web at http://www.factsonfile.com

Design: Joan Toro, Joseph Mauro III

Illustrations: Pam Faessler

Maps: Sholto Ainslie, Dale Williams

Printed in the United States of America

VB PKG 10 9 8 7 6 5 4 3 2 1

This book is printed on acid-free paper.

For my wife, Grace, and my sons, Ed and Chris

CONTRIBUTORS

Editor of First Edition

Willie F. Page is professor emeritus (retired) of Africana studies at Brooklyn College, in Brooklyn, New York. He is the author of numerous reviews and journal articles. His published works include *The Dutch Triangle: The Netherlands and the Atlantic Slave Trade* 1621–1664.

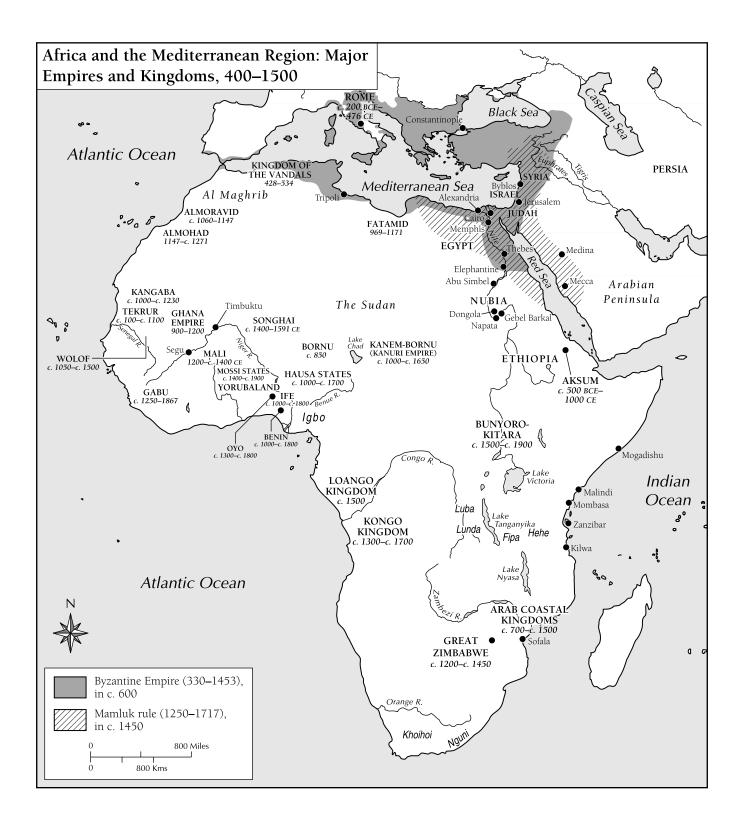
General Editor of Revised Edition

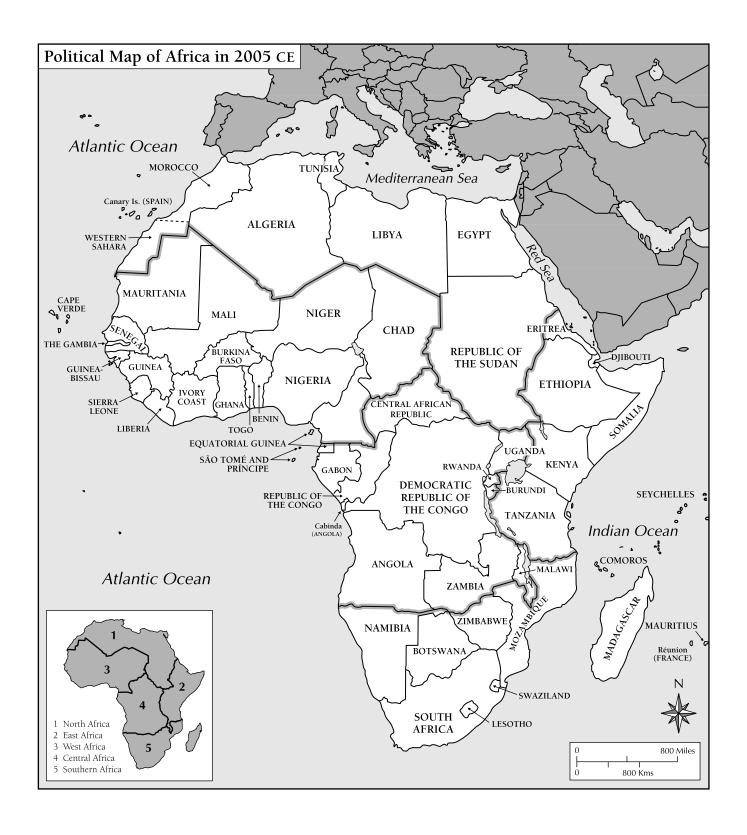
R. Hunt Davis, Jr., Ph.D., is professor emeritus of history and African studies at the University of Florida. He received a Ph.D. in African studies from the University of Wisconsin, Madison. Dr. Davis is an expert on the history of South Africa, African agricultural history, and the history of education in Africa. His published works include *Mandela*, *Tambo*, *and the African National Congress* (1991) and *Apartheid Unravels* (1991), along with numerous articles and book chapters. He served as director at the University of Florida Center for African Studies and is also a past editor of the *African Studies Review*.

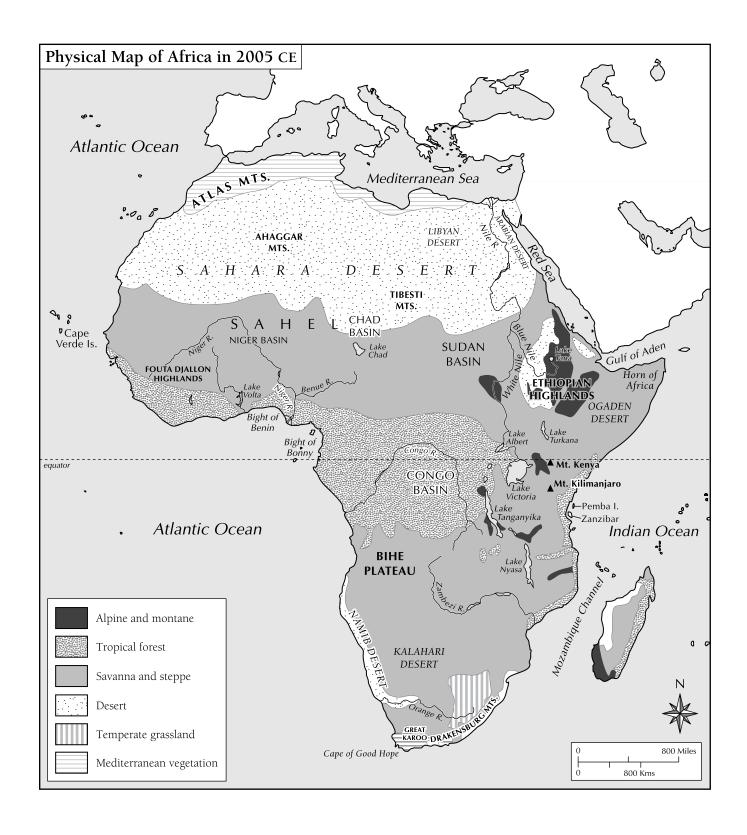
Contributing Editors of Revised Edition

Agnes Ngoma Leslie, Ph.D., outreach director, Center for African Studies, University of Florida

Dianne White Oyler, Ph.D., associate professor of history, Fayetteville State University







CONTENTS

List of Entries xii

How to Use This Encyclopedia xxviii

List of Images and Maps in This Volume

Introduction to This Volume

Time Line (400–1513) xxxiv

Entries A–Z

Glossary 253

Suggested Readings 257

Index 261

LIST OF ENTRIES

Α		Acholi	II, III	age sets	I
		Action Front for Renewa	,	Aggrey, James E.	
Aba	II	and Development	V	Kwegyir	IV
Aba Women's Revolt	IV	Adal	II, III	agricultural revolution	I
Abacha, Sani	V	Adamawa	III	agriculture	I, II, III,
Abba Libanos	II	Adansi	III	0	IV, V
Abbas, Ferhat	IV	Addis Ababa	IV, V	Ahidjo, Ahmadou	V
Abdallahi ibn		Ade, King Sunny	V	Ahmad Grañ	III
Muhammad	IV	Aden, Gulf of	II	Ahmadu Séku	IV
Abd Alla ibn Yasin	II	Adowa, Battle of	IV	Ahmose I	I
Abd al-Mansur	III	Adulis	I, II	Ahmosid /Thutmosid	
Abd al-Mumin	II	Afar	I, II, III	lines	I
Abd el-Krim,		Afar Depression	I	Aideed, Mohamed F.	V
Mohamed ben	IV	al-Afghani,		Aidoo, Ama Ata	V
Abdikassim Salad Hassar	ı V	Jamal al-Din	IV	Aïr Massif	II, III
Abdullahi Burja	II	Afonso I	III	Aja	II, III
Abdullahi Yussuf Ahmed	V	Africa	I	Akan	I, II, III, IV
Abeokuta	III, IV	African Democratic		Akan gold weights	I
Abidjan	III, IV, V	Assembly	IV	Akhenaten	I
Abiola, Mashood	V	African diaspora	IV	Akhetaten	I
Abo	III	African National		Akil, Chief	II
Abomey	III	Congress	IV, V	akofena	II
Aborigines' Rights		African Party for the		Akosombo Dam	V
Protection Society	IV	Independence of		Aksum	I, II
Abu al-Hasan Ali	II	Guinea and		Akure	II
Abu Bakr	II	Cape Verde	V	Akwamu	III
Abu Hamed	I	African studies	V	Akyem	II, III
Abuja	V	African Union	V	alafin	II
Abuja Accords	V	Afrikaans	III, IV, V	Alexander the Great	I
Abu Salih (I)	II	Afrikaner Republics	IV	Alexandria	I, IV
Abu Salih (II)	II	Afrikaners	IV, V	Algeria	I, II, III,
Abusir, pyramids of	I	Afro-Asiatic languages	I		IV, V
Abu Yaqub Yusuf	II	afterlife	I	Algiers	III, IV, V
Abydos	I	Afro-Shirazi Party	V	Algiers, Battle of	IV
Abyssinia	I	Agades	III	Ali, Duse Muhammad	IV
acacia gum	I	Agaja	III	Ali, Sunni	II
Accra	II, III, IV, V	Agaw	I, II	Allada	II, III
Achebe, Chinua	IV, V	Agbor	I, II	Alliance for Patriotic	
Acheulean Age	I	age grades	I	Reorientation and	
Acheulean toolkit	I	Age of Discovery	II	Construction	V
Achimota College	IV	Age of Metals	I	Alliance High School	IV

Almoravids II Arab-Israeli Wars IV, V alphabets and scripts I Arabs II ba I Alur II Arabs, influence of II Ba, Amadou Hampate IV, V Alvares, Francisco III Arab world Ba, Mariama V	
alphabets and scriptsIArabsIIbaIAlurIIArabs, influence ofIIBa, Amadou HampateIV, VAlvares, FranciscoIIIArab worldBa, MariamaV	
Alur II Arabs, influence of II Ba, Amadou Hampate IV, V Alvares, Francisco III Arab world Ba, Mariama V	
Alvares, Francisco III Arab world Ba, Mariama V	
Alwa II and Africa V baaskap IV	
Amanitare I archaeology I, II, III, babalawo II	
Amarna period I IV, V Babangida, Ibrahim V	
Amda Siyon II architecture I, II, III, Baba, Shaikh Sidiyya IV	
Amenhotep I I IV, V baboons I	
Amenhotep II I Arguin trading fort II Back-to-Africa	
Amenhotep III I Ark of the movements IV	
Amenirdis I I Covenant I Badarian culture I	
Amhara I, III, IV Armah, Ayi Kwei V Bagamoyo IV	
Amhara National armies, colonial IV Bagauda II	
Democratic Movement V Arochukwu oracle II, III Baggara II	
Amharic I, II Arsinoe I I Bagirmi III	
Amin, Idi V Arsinoe II I Bahriya Oasis I	
Amina, Queen III Arsinoe III I Bakele III	
Amnesty International art I, II, III, Baker, Samuel IV	
and Africa V IV, V al-Bakri II	
Amratian culture I Arusha Declaration V Balewa, Abubakar	
amulets I Asaba III Tafawa IV, V	
Amun I Asantewa, Yaa IV Bali II	
Amyrtaeus I Asclepius I Bamako II, III, I	V, V
Anansi I Ashanti II Bamana I	,
ancestor worship I Ashanti Empire III, IV Bambara II, III	
ancestry I Asian communities IV, V Bambatha's rebellion IV	
al- Andalus II asiento III banana II	
Andrianampoinimerina III Askia dynasty III Banda II, III	
Anglo-American Asmara II, III, V Banda, Hastings	
Corporation IV Aspelta I Kamuzu IV, V	
Anglo-Ashanti Wars IV Assoumani, Azali V bands and segmentary	
Anglo-Boer War IV Assyrian I society I	
Anglo-Egyptian astronomy I Bandung Afro-Asian	
Condominium IV Aswan I Conference IV	
Anglo-Zulu War IV Aswan Dam IV, V Bangui IV, V	
Angola I, II, III, Atbara River I Banjul II, III, V	7
IV, V Aten I Bankole-Bright, H. C. IV	
Anjouan V Atlantic Charter IV Bantu Education V	
Ankaratra range I Atlas Mountains I Bantu expansion I, II	
Anlamani I atmospheric change, Bantu languages I	
Anlo III impact of V Bantustans V	
Annan, Kofi V Audaghost II Banu Marin II	
Ansa Sasraku III Augila II baobab tree I	
Antalaotra III Australopithecus I Bara III	
Antananarivo V aware I Barbary Coast I, III	
Antankarana III Awolowo, Obafemi IV, V Barbot, Jean III	
Antemoro III Awoonor, Kofi V Barghash, ibn Said IV	
anthropology and Africa IV, V Ay I Bariba II	
ants I Ayawaso III Bariba metallurgy II	
apartheid IV, V Azande III bark fiber II	
Apedemak I Azemmour III Barmandana II	
Aqaba, Gulf of I al-Azhar II Barnard, Christiaan V	
Arab coastal trade I, II Azikiwe, Nnamdi IV, V Barotseland IV	

xiv List of Entries

Barrch, Mohammed Siad V						
Al-Bashir, Omar	Barre, Mohammed Siad	V	Bissau	II, III, V	Bunche, Ralph	IV
Bassa Ahmad	Barth, Heinrich	IV	Bito	II, III	Bunyoro	III, IV
Dasket making	al-Bashir, Omar		Biya, Paul	V	Bunyoro-Kitara	II
Bastammaliba building	Hasan Ahmad	V	Black Consciousness		Burkina Faso	I, II, III,
Batamaliba building	basket making	I	Movement	V		IV, V
Internations		IV		V	Burton, Richard	IV
Batne Haijjar I	Batammaliba building			I		
Baule	traditions	III		IV	Burundi	I, II, III,
Paya	Batn el-Hajjar			-		IV, V
Bayst, Filbert V	Baule		Blyden, Edward Wilmot	IV		
Deads	,	IV		II	Busaidi	III, IV
Deads and jewelry		V	body adornment			I, II
Beatrix, Dona III Bokassa, Jean-Bedel V Busoga III Beebey, Francis V Bondelswarts IV Buthelezi, Mangosuthu Gatsha V Beechuanaland IV Bondu III Gatsha V bees 1 Bongo, Omar V Buto I Bedgho III Bonny II, III Butua III Beria III Book of the Dead I Butua III Beiga I, II Book of the Dead I Byzantine Africa I, II Belgian Congo IV Boran Oromo I Byzantine Africa I, II Bello, Ahmadu IV Boran Oromo I C C Bemadir Coast III Borkou II Cabral, Amicar IIV, V Benn Bella, Ahmed IV, V Bosman, Willem III Cacheu River I Benin, Rigdom of III, III, IV Bottswana I, II, III, III, IV Cacsar, Gaius Julius I <td></td> <td></td> <td></td> <td></td> <td>0</td> <td></td>					0	
Bebey, Francis V Bondelswarts IV Bethelezi, Mangosuthu Febrea I Bongo, Omar V Buto I	,	II	•		Busia, Kofi	IV, V
Bechuanaland IV Bondu III Gatsha V bees I Bongo, Omar V Buto I Begho III Bonny II, III Butua III Behdet I Bono III, III Butua III Behdet II Bono III, III Buyoya, Pierre V Beira III Book of the Dead I Beja I, II Book publishing V Belgian Congo IV Boran Oromo I Belgium and Africa IV Border Cave I Bello, Ahmadu IV, V Borgu III Benaba III Borkou II Cabinda III, V Benadir Coast III Bornu II Cabral, Amilcar IV, V Ben Bella, Ahmed IV, V Bosman, Willem III Cachal, Amilcar IV, V Ben Bella, Ahmed III, Bornu III Cachal, Amilcar IV, V Ben Ben Bella, Ahmed III, Botha, Louis IV Cacheu River I Benin Kingdom of II, III, IV Botswana I, II, III, III, V Benin Kingdom of II, III, IV Bourguiba, Habib IV, V Benue-Congo I Bouteflika, Abdelaziz V Calobash I Cameron III Berbera III Brass II Calendar II Berbera III Brava III Brava III Berbera III Brava III Camera IV, V Berbers I, II, III, IV, V Berbers I, II, III, Brink, Andre V Cambyses II I Beta Israel II, III, III, British South Africa IV, V Beti, Mongo V British Somaliland IV Betisingo III Brong II Cape Coast III, IV, V Bilad al-Sudan II Bronze II Cape Colony III, IV, V Bilad al-Sudan II Bugangaizi II Cape Colony III, IV, V Birmin Kebbi III Bugangaizi II Cape Coder III, IV, V Birmin Kebbi III Bugangaizi IV, V Cape of Good Hope II Birmin Kebbi III Bujumbura V Cape of Good Hope II Birmin Kebbi III Bujumbura V Cape of Good Hope III Birmin Kebbi III				V	_	III
bees I Bongo, Omar V Buto I Begho III Bonny II, III Buyoya, Pierre V Behdet I Bono II, III Buyoya, Pierre V Beira III Book of the Dead I Byzantine Africa I, II Belga I, II book publishing V Berad I, II Belgiam Congo IV Boran Oromo I C Belgiam Andarica IV Border Cave I C Bello, Ahmadu IV, V Borgu III Cabinda III, V Bemabaric Coast III Bornu II Cacheu III Cacheu III Benguela III Botha, P.W. V Cacheu River I Cacheu River I Cacheu River I Cacheu River I III Benin Kingdom of II, II, III, III, III, III, III, III,		V		IV	Buthelezi, Mangosuthu	
Begho III Bonny II, III Butua III Behdet I Bono II, III Buyoya, Pierre V Beria III Book of the Dead I Byzantine Africa I, II Beja I, II Book of the Dead I Byzantine Africa I, II Beja II, II Book of the Dead I Byzantine Africa I, II Beja II, II Book publishing V Belgiam and Africa IV Border Cave I Belgium and Africa IV Border Cave III Benadir Coast III Bornu III Cabral, Amilcar IV, V Borgu III Cacheu III Gacheu III Gamara Laye IV, V Gachora Bassa Dam V Gacheu River II II Garne II Gacheu II II Gacheu	Bechuanaland	IV			Gatsha	V
Behdet I Bono II, III Buyoya, Pierre V Beira III Book of the Dead I Byzantine Africa I, II Beja I, II book publishing V Belgan Oromo I Belgian Congo IV Border Cave I C Bello, Ahmadu IV, V Borgu III Bemba III Borkou II Cabinda III, V Benadir Coast III Bornu III Cacheu III Benguela III Bosman, Willem III Cacheu III Benin, Bight of III Botha, P.W. V Caesar, Gaius Julius I Benin Kingdom of II, III, IV, V Bostwana I, II, III, Caesar, Octavian I Benine Kingdom of I, II, III, III, Bounedienne, Houari V Cairo I, II, III, III, V Benue-Congo I Bouteflika, Abdelaziz V Cailoash I Bernue-Congo I Brava III		-	_		Buto	I
Beira III Book of the Dead I Byzantine Africa I, II Beja I, II book publishing V Boran Oromo I Belgian Congo IV Boran Oromo I Belgiam and Africa IV Border Cave I Border Cave II Borhad III Bornu III Cabinda III, V Benadir Coast III Bornu II Cabral, Amilcar IV, V Benadir Coast III Bornu II Cabral, Amilcar IV, V Benadir Coast III Bornu II Cacheu III Benin, Bight of III Botha, Louis IV Cacheu River I Caesar, Gaius Julius I Caesar, Gaius Julius I Caesar, Gaius Julius I Caesar, Gaius Julius I Caesar, Cetavian I IV, V Benin Kingdom of II, III, IV, V Bourguiba, Habib IV, V Cairo II, II, III, III, Caesar, Octavian I Cairo II, II, III, III, III, III, III, III,	_	III	Bonny	II, III		
Beja I, II Book publishing V Boran Oromo I Belgium and Africa IV Boran Oromo I I Belgium and Africa IV Border Cave I I Border Cave II Bello, Ahmadu IV, V Borgu III Borkou II Cabinda III, V Borgu III Bemba III Borkou II Cabral, Amilcar IV, V Borgu III Bennadir Coast III Bornu II Cacheu III Cacheu III Cacheu III Cacheu III Cacheu III Benin, Bight of III Botha, Louis IV Cacheu River I Cacheu River I Cacheu River III Benin, Bight of III Botha, P.W. V Cacesar, Gatius Julius I Caesar, Octavian I III, II, II, II, II, II, II, II, II,				II, III		
Belgian Congo IV Boran Oromo I Belgium and Africa IV Border Cave I Bello, Ahmadu IV, V Borgu III Bemba III Borkou II Cabinda III, V Benadir Coast III Bornu II Cabral, Amilcar IV, V Ben Bella, Ahmed IV, V Bosman, Willem III Cacheu III Benin, Bight of III Botha, Louis IV Cacear, Gaius Julius I Benin Kingdom of II, II, III, Botswana I, II, III, Caesar, Gaius Julius I Benin Kingdom of II, III, III, Boutedienne, Houari IV, V Cahora Bassa Dam V Benin, Republic of I, II, III, Bouredienne, Houari IV, V Cairo I, II, III, III, IV, V Benue River I, II Brasa II Calabash I I, II, III, III, IV, V Berbers I, II, III, III, III, III, III, III, I	Beira				Byzantine Africa	I, II
Belgium and Africa IV Border Cave I Bello, Ahmadu IV, V Borgu III Borhadu III Borkou II Cabinda III, V Benadir Coast III Bornu II Cabral, Amilcar IV, V Ben Bella, Ahmed IV, V Bosman, Willem III Cacheu III Benguela III Botha, Louis IV Cacheu River I Benin, Bight of III Botha, P W V Cacheu River I Benin Kingdom of II, III, III, III, III, III, III, II	3	I, II	book publishing	V		
Bello, Ahmadu IV, V Borgu III Bemba III Borkou II Cabinda III, V Benadir Coast III Bornu II Cabral, Amílcar IV, V Ben Bella, Ahmed IV, V Bosman, Willem III Cacheu III Benin, Bight of III Botha, Louis IV Cacheu River I Benin, Bight of III Botha, P.W. V Cacssar, Gaius Julius I Benin Kingdom of II, III, IV Botswana I, II, III, III Cacsar, Octavian I Benin Republic of II, III, III, IV Boutedienne, Houari V Cairo I, II, III, III, IV Benue-Congo I Boutedika, Abdelaziz V Cailabash I Benue-Congo I Brass II Calendar I Benue-Congo I Brass II Calabash I Benue-Congo I Brass II Camera IV Beriver <t< td=""><td></td><td></td><td>Boran Oromo</td><td>I</td><td></td><td></td></t<>			Boran Oromo	I		
BembaIIIBorkouIICabindaIII, VBenadir CoastIIIBornuIICabral, AmilcarIV, VBen Bella, AhmedIV, VBosman, WillemIIICacheuIIIBenguelaIIIBotha, LouisIVCacheu RiverIBenin, Bight ofIIIBotha, P. W.VCacsar, Gaius JuliusIBenin CityIII, IV, VBotswanaI, II, III, III, Caesar, OctavianIBenin Kingdom of II, III, IIIBoumedienne, HouariVCairoI, II, III, III, III, III, III, III, I		IV	Border Cave	I	C	
Benadir CoastIIIBornuIICabral, AmilcarIV, VBen Bella, AhmedIV, VBosman, WillemIIICacheuIIIBenguelaIIIBotha, LouisIVCacheu RiverIBenin, Bight ofIIIBotha, P. W.VCaesar, Gaius JuliusIBenin CityIII, IV, VBotswanaI, II, III,Caesar, OctavianIBenin Kingdom ofII, II, III, Bounedienne, HouariVCairoI, II, III, III, IV, VBenin, Republic ofI, II, III, III, Bounedienne, HouariVCairoI, II, III, III, IV, VBenue-CongoIBourguiba, HabibIV, VCalabashIBenue RiverI, IIBrassIIcalendarIBerberaIIIBravaIIICamara LayeIV, VBerbersI, II, III, IV, VBrazzavilleIV, VCambyses IIIBeta IsraelI, II, III, Brink, AndreVCameroonI, II, III, III, IV, VBeti, MongoVBritish SomalilandIVCameroon grassfieldsIBetsileoI, IIIBritish Somth AfricaIVDemocratic MovementVBiafraVBroederbondIV, VCanary IslandsIBigoIIBronzeIICape ColonyIII, IVBikila, AbebeVBronze AgeICape ColonyIII, IVBiko, SteveVBudumaIIICape Good HopeIVBiladIIBugangaizi	Bello, Ahmadu	IV, V	Borgu	III		
Ben Bella, AhmedIV, VBosman, WillemIIICacheuIIIIBenguelaIIIBotha, LouisIVCacheu RiverIBenin, Bight ofIIIBotha, P. W.VCaesar, Gaius JuliusIBenin CityIII, IV, VBotswanaI, II, III,Caesar, OctavianIBenin Kingdom ofII, II, III,IV, VCahora Bassa DamVBenin Republic ofI, II, III,Boumedienne, HouariVCairoI, II, III, III, IV, VBenue-CongoIBouteflika, AbdelazizVcalabashIBenue RiverI, IIBrassIIcalendarIBerberaIIIBravaIIICamara LayeIV, VBerbersI, II, III, IV, VBrazzavilleIV, VCambyses IIIBeta IsraelI, II, III, Brink, AndreVCameroonI, II, III, III, III, IV, VBeti, MongoVBritish East AfricaIVCameroon grassfieldsIBetsileoI, IIIBritish South AfricaCameroon People'sDemocratic MovementVBetsimisarakaII, IIICompanyIVDemocratic MovementVBiafraVBrongIICape CoastIII, IVBiggoIIBronze AgeICape CoastIII, IVBikila, AbebeVBronze AgeICape Coloured PeopleIVBikala, Al-SudanIIBugandaII, III, Cape Toontier WarsIIIBiramIIBugan			Borkou	II		III, V
BenguelaIIIBotha, LouisIVCacheu RiverIBenin, Bight ofIIIBotha, P. W.VCaesar, Gaius JuliusIBenin CityIII, IV, VBotswanaI, II, III, Caesar, OctavianIBenin Kingdom ofII, III, III, WBoumedienne, HouariVCahora Bassa DamVBenin, Republic ofI, II, III, Boumedienne, HouariVCairoI, II, III, III, III, III, III, III, I			Bornu	II	Cabral, Amílcar	IV, V
Benin, Bight of Benin CityIII III, IV, V Benin CityBotha, P. W. BotswanaV I, II, III, III, IV, V Cahora Bassa Dam Cairo Cairo II, III, III, IV, V Cahora Bassa Dam IV, V Cairo Cairo Cairo I, II, III, III, IV, V Bourguiba, Habib IV, V Bourguiba, Habib IV, V Bouteflika, Abdelaziz V Calabash II Camara Laye Cambyses II Cameroon I Cameroon I Cameroon I, II, III, III, IV, V Brazzaville Brava British East Africa IV, V Beti, Mongo Betsimisaraka II, III British South Africa Betsimisaraka II, III Bronze II Bronze Age III Bronze Age III Bronze Age III Bugangaizi III III, III, IV, V Braznada III British South Africa III Cape Colony III, III, IV, V Cape Verde Islands III, IV, V Cape Verde Islands III, IV, V Cape Verde Islands		IV, V		III		III
Benin CityIII, IV, V Benin Kingdom of Benin Kingdom of II, III, III, Benin Kingdom of Benin, Republic of II, III, III, IV, V Benin, Republic of II, II, III, IV, V Benue-Congo Benue-Congo II Benue River III Berbera III Berbera III Berbers III, III, III, IV, V Berlin Conference IV, II, III, III, IV, V Beta Israel II, II, III IV, V Betish Gongo Betsileo Betsimisaraka II, III Betsimfara III Bestiffara III Bronze Betsigo Bigo Bigo III Bild al-Sudan III Bronze Age V British Coste III Bronze Age Biram III Bugangaizi III Bugangaizi III Bugangaizi III Buganda III, III, IV, V III, III, IV, V III, III, III, III, III, III, III, III						
Benin Kingdom of Benin, Republic of Ennin, Republic of I, II, III, IV, V Benin, Republic of I, II, III, IV, V Benin, Republic of I, II, III, IV, V Benue-Congo Benue River III Berbera III Berbers III, III, III, IV, V Berbers II, II, III, III, IV, V Beta Israel II, III IV, V Beti, Mongo Betsimisaraka II, III Biffar III Biffar Bijago III Bild al-Sudan III Bild al-Sudan III Bild al-Sudan III Bild al-Sudan III BugangaiziIV, V IV, V IV, V IV, V III, III, IV, V Broazeaville Bouteflika, Abdelaziz IV Brazzaville Brazzaville IV, V IV, V III IV, V IV, V IV IV, V III IV IV IV IV IV IV IV IV III IV IV IV IV IV IV IV IV III IV IV IV IV III IV IV IV IV IV IV IV IV IV IV IV IV III IV IV IV IV IV IV IV IV III IV IV IV IV IV IV IV IV III IV IV IV IV IV IV IV IV III IV IV IV IV IV IV IV IV II			Botha, P. W.	V		I
Benin, Republic of INT, IV, V Benue-Congo Benue-Congo Benue River INT, V Benue River INT, III Berbera III Berbers INT, III, III, III, III, III, III, III,		III, IV, V	Botswana			
IV, V Bourguiba, Habib IV, V Calabash I		II, III, IV				
Benue-CongoIBouteflika, AbdelazizVcalabashIBenue RiverI, IIBrassIIcalendarIBerberaIIIBravaIIICamara LayeIV, VBerbersI, II, III, III, IV, VBrazzavilleIV, VCambyses IIIBerlin ConferenceIVbride-wealthIcamelsIBeta IsraelI, II, III, Brink, AndreVCameroonI, II, III, III, III, III, III, IV, VBeti, MongoVBritish East AfricaIVCameroon grassfieldsIBetsileoI, IIIBritish South AfricaCameroon People'sBetsimisarakaII, IIICompanyIVDemocratic MovementVBiafraVBroederbondIV, VCanary IslandsIBigoIIBrongIIcape buffaloIBijagoIIIbronzeIICape ColouryIII, IVBikla, AbebeVBronze AgeICape ColouryIII, IVBiko, SteveVBudumaIIICape Coloured PeopleIVBild al-SudanIIBugandaII, III, III, Cape Frontier WarsIIIbiodiversityVIV, VCape of Good HopeIIBiramIIBugangaiziIICape TownIII, IV, VBirnin KebbiIIIBujumburaVCape Verde IslandsIV	Benin, Republic of				Cairo	
Benue RiverI, IIBrassIIcalendarIBerberaIIIBravaIIICamara LayeIV, VBerbersI, II, III, IIV, VBrazzavilleIV, VCambyses IIIBerlin ConferenceIVbride-wealthIcamelsIBeta IsraelI, II, III,Brink, AndreVCameroonI, II, III, III, III, III, III, III, I		IV, V				IV, V
BerberaIIIBravaIIICamara LayeIV, VBerbersI, II, III, III, IV, VBrazzavilleIV, VCambyses IIIBerlin ConferenceIVbride-wealthIcamelsIBeta IsraelI, II, III,Brink, AndreVCameroonI, II, III, III, III, III, III, IV, VBeti, MongoVBritish SomalilandIVCameroon grassfieldsIBetsileoI, IIIBritish South AfricaCameroon People'sCameroon People'sBetsimisarakaII, IIICompanyIVDemocratic MovementVBiafraVBroederbondIV, VCanary IslandsIBigoIIBrongIIcape buffaloIBijagoIIIbronzeIICape CoastIII, IVBikila, AbebeVBronze AgeICape ColonyIII, IVBiko, SteveVBudumaIIICape Coloured PeopleIVBilad al-SudanIIBugandaII, III, III, Cape Frontier WarsIIIbiodiversityVIV, VCape of Good HopeIIBiramIIBugangaiziIICape TownIII, IV, VBirnin KebbiIIIBujumburaVCape Verde IslandsIV	_		Bouteflika, Abdelaziz			
Berbers I, II, III, IV, V Brazzaville IV, V Cambyses II I Berlin Conference IV bride-wealth I camels I Beta Israel I, II, III, Brink, Andre V Cameroon I, II, III, III, IV, V Beti, Mongo V British East Africa IV Cameroon grassfields I Betsileo I, III British South Africa Cameroon People's Betsimisaraka II, III Company IV Democratic Movement V Biafra V Broederbond IV, V Canary Islands I Bigo II Brong II cape buffalo I Bijago III bronze II Cape Coast III, IV Bikila, Abebe V Bronze Age I Cape Colony III, IV Biko, Steve V Buduma III Cape Coloured People IV Bilad al-Sudan II Buganda II, III, Cape Frontier Wars III Biram II Bugangaizi II Cape Town III, IV, V Birnin Kebbi III Bujumbura V Cape Verde Islands IV		I, II			calendar	
Berlin Conference IV bride-wealth I camels I let III, III, III, III, Brink, Andre V Cameroon I, II, III, III, IV, V British East Africa IV Cameroon grassfields I let III British Somaliland IV Cameroon grassfields I Cameroon People's Cameroon People's Cameroon People's Democratic Movement V Democratic Movement V Democratic Movement V Democratic Movement V Canary Islands I let III British South Africa III Cape Duffalo I let III Cape Coast III, IV Democratic Movement IV Democratic					•	IV, V
Beta IsraelI, II, III, IV, VBrink, Andre British East AfricaVCameroonI, II, III, IV, VBeti, MongoVBritish SomalilandIVCameroon grassfieldsIBetsileoI, IIIBritish South AfricaCameroon People'sBetsimisarakaII, IIICompanyIVDemocratic MovementVBiafraVBroederbondIV, VCanary IslandsIBigoIIBrongIIcape buffaloIBijagoIIIbronzeIICape CoastIII, IVBikila, AbebeVBronze AgeICape ColonyIII, IVBiko, SteveVBudumaIIICape Coloured PeopleIVBilad al-SudanIIBugandaII, III,Cape Frontier WarsIIIbiodiversityVIV, VCape of Good HopeIIBiramIIBugangaiziIICape TownIII, IV, VBirnin KebbiIIIBujumburaVCape Verde IslandsIV				IV, V		I
IV, VBritish East AfricaIVIV, VBeti, MongoVBritish SomalilandIVCameroon grassfieldsIBetsileoI, IIIBritish South AfricaCameroon People'sBetsimisarakaII, IIICompanyIVDemocratic MovementVBiafraVBroederbondIV, VCanary IslandsIBigoIIBrongIIcape buffaloIBijagoIIIbronzeIICape CoastIII, IVBikila, AbebeVBronze AgeICape ColonyIII, IVBiko, SteveVBudumaIIICape Coloured PeopleIVBilad al-SudanIIBugandaII, III,Cape Frontier WarsIIIbiodiversityVIV, VCape of Good HopeIIBiramIIBugangaiziIICape TownIII, IV, VBirnin KebbiIIIBujumburaVCape Verde IslandsIV					camels	
Beti, MongoVBritish SomalilandIVCameroon grassfieldsIBetsileoI, IIIBritish South AfricaCameroon People'sBetsimisarakaII, IIICompanyIVDemocratic MovementVBiafraVBroederbondIV, VCanary IslandsIBigoIIBrongIIcape buffaloIBijagoIIIbronzeIICape CoastIII, IVBikila, AbebeVBronze AgeICape ColonyIII, IVBiko, SteveVBudumaIIICape Coloured PeopleIVBilad al-SudanIIBugandaII, III,Cape Frontier WarsIIIbiodiversityVIV, VCape of Good HopeIIBiramIIBugangaiziIICape TownIII, IV, VBirnin KebbiIIIBujumburaVCape Verde IslandsIV	Beta Israel				Cameroon	
Betsileo I, III British South Africa Cameroon People's Betsimisaraka II, III Company IV Democratic Movement V Biafra V Broederbond IV, V Canary Islands I Bigo II Brong II cape buffalo I Bijago III bronze II Cape Coast III, IV Bikila, Abebe V Bronze Age I Cape Colony III, IV Biko, Steve V Buduma III Cape Coloured People IV Bilad al-Sudan II Buganda II, III, Cape Frontier Wars III biodiversity V Cape of Good Hope II Biram II Bugangaizi II Cape Town III, IV, V Birnin Kebbi III Bujumbura V Cape Verde Islands IV						IV, V
Betsimisaraka II, III Company IV Democratic Movement V Biafra V Broederbond IV, V Canary Islands I Bigo II Brong II cape buffalo I Bijago III bronze II Cape Coast III, IV Bikila, Abebe V Bronze Age I Cape Colony III, IV Biko, Steve V Buduma III Cape Coloured People IV Bilad al-Sudan II Buganda II, III, Cape Frontier Wars III biodiversity V Cape of Good Hope II Biram II Bugangaizi II Cape Town III, IV, V Birnin Kebbi III Bujumbura V Cape Verde Islands IV	_			IV	_	I
Biafra V Broederbond IV, V Canary Islands I Bigo III Brong II cape buffalo I Bijago III bronze II Cape Coast III, IV Bikila, Abebe V Bronze Age I Cape Colony III, IV Biko, Steve V Buduma III Cape Coloured People IV Bilad al-Sudan II Buganda II, III, Cape Frontier Wars III biodiversity V IV, V Cape of Good Hope II Biram II Bugangaizi II Cape Town III, IV, V Birnin Kebbi III Bujumbura V Cape Verde Islands IV					-	
Bigo II Brong II cape buffalo I Bijago III bronze II Cape Coast III, IV Bikila, Abebe V Bronze Age I Cape Colony III, IV Biko, Steve V Buduma III Cape Coloured People IV Bilad al-Sudan II Buganda II, III, Cape Frontier Wars III biodiversity V IV, Cape of Good Hope II Biram II Bugangaizi II Cape Town III, IV, V Birnin Kebbi III Bujumbura V Cape Verde Islands IV						V
Bijago III bronze II Cape Coast III, IV Bikila, Abebe V Bronze Age I Cape Colony III, IV Biko, Steve V Buduma III Cape Coloured People IV Bilad al-Sudan II Buganda II, III, Cape Frontier Wars III biodiversity V II, V Cape of Good Hope II Biram II Bugangaizi II Cape Town III, IV, V Birnin Kebbi III Bujumbura V Cape Verde Islands IV						
Bikila, Abebe V Bronze Age I Cape Colony III, IV Biko, Steve V Buduma III Cape Coloured People IV Bilad al-Sudan II Buganda II, III, Cape Frontier Wars III biodiversity V IV, V Cape of Good Hope II Biram II Bugangaizi II Cape Town III, IV, V Birnin Kebbi III Bujumbura V Cape Verde Islands IV	_		O .			
Biko, Steve V Buduma III Cape Coloured People IV Bilad al-Sudan II Buganda II, III, Cape Frontier Wars III biodiversity V IV, V Cape of Good Hope II Biram II Bugangaizi II Cape Town III, IV, V Birnin Kebbi III Bujumbura V Cape Verde Islands IV	0 0				*	
Bilad al-Sudan II Buganda II, III, Cape Frontier Wars III biodiversity V IV, V Cape of Good Hope II Biram II Bugangaizi II Cape Town III, IV, V Birnin Kebbi III Bujumbura V Cape Verde Islands IV					,	
biodiversity V IV, V Cape of Good Hope II Biram II Bugangaizi II Cape Town III, IV, V Birnin Kebbi III Bujumbura V Cape Verde Islands IV					-	
Biram II Bugangaizi II Cape Town III, IV, V Birnin Kebbi III Bujumbura V Cape Verde Islands IV			Buganda			
Birnin Kebbi III Bujumbura V Cape Verde Islands IV	*					
J			0 0		*	
			3			
	Bisa trading network	III	Bulala	II, III	Cape Verde, Republic of	I, II, III,
Bismarck, Otto von IV Bullom III IV, V	Bismarck, Otto von	IV	Bullom	III		IV, V

				LIST	of Entries XV
Capsian culture	I	Chwezi dynasty	II	Copts	I
caravan routes	Ī	cinema	IV, V	corruption	V
caravans	II	circumcision	I	corsairs	III
Carthage	I	city-state	II	Cotonou	V
Casablanca group	V	civets	I	cotton	I, II, III, IV
Casamance River	iI	civil society	V	coup d'état	V
Casely-Hayford, J. E.	IV	civil wars	v	cowrie shells	Ĭ
cash crops	IV, V	clan	Ĭ	craftspeople	II
cassava	III	Cleopatra	Ī	Crete	I
caste system	I	climate	I	crocodiles	Ī
caterpillars	I	cloth and textiles	I, II, III,	Cross River	III
cattle	I	ciotii and textiles	IV, V	crow	I
Cattle Killing, The	IV	clothing and dress	I, II, III,	Crowther, Samuel Ajayi	IV
cavalry	II	ciotining and dress	IV, V	Crummel, Alexander	IV
Central African Customs	"	coastal and marine	1 V, V	Crusades, the	II
and Economic Union	V	ecosystems	V	Cuba and Africa	V
Central African	v	cobras	ĭ	Cugoano, Ottobah	v III
Federation	IV		IV	Cummings-John,	111
Central African	1 V	cocoa		Constance	137 37
	1 11 111	cocoyam coelacanth	I		IV, V I
Republic	I, II, III,		I V	Cyrene	1
Cárrina Airea	IV, V	Coetzee, J. M.			
Césaire, Aimé	IV	coffee	II, IV	D	
Cetshwayo	IV	Cold War and Africa	IV, V	D	
Ceuta	III	colon	IV	D 1	11
Chad	I, II, III,	colonial conquest	IV	Daboya	II
	IV, V	colonialism, influence of		Dacko, David	V
Chad, Lake	I, III	colonial rule	IV	Dadié, Bernard	IV
Chadic languages	I	communism and socialism		Dagomba	II, III
Chagga	III	Comoros	I, II, III,	Dahia al-Kahina	II
Champion, A. W. G.	IV	C	IV, V	Dahlak Archipelago	II
Changamire	II	Compaore, Blaise	V	Dahomey	II, III, IV, V
Changamire dynasty	III	Conakry	V	Dakar	III, IV, V
Chari River	I	concessionaire		Dala Hill	II
Charles V, Emperor	III	companies	IV	Damot	II, III
cheetah	I	Congo	III	Danakil Depression	I
Chemama	II	Congo basin	I, II	Danakil Desert	I
Chewa	III, IV	Congo Crisis	V	dance	I, IV
Chico Rei	III	Congo, Democratic		Dangarembga, Tsitsi	V
Chikamoneka, Julia	V	Republic of the	I, II, III,	Danquah, J. B.	IV
child rearing	I		IV, V	Dar es Salaam	III, IV, V
Chilembwe, John	IV	Congo Free State	IV	Darfur	II, III, IV, V
Chiluba, Frederick	V	Congo,		Darius I	Ι
Chimurenga	IV, V	Republic of the	I, II, III, IV, V	date palm	III
China and Africa	IV, V	Congo River	I	Dauda, Sarki	II
Chinese trade	II	Conical Tower	II	Daud Askia	III
Chissano, Joaquim		conservation	V	Daura	II
Alberto	V	constructive engagement	V	Daza	II
Chiwara	I	Conté, Lansana	V	debt, foreign	V
Chokwe	II, III, IV	Convention People's		Deby, Idriss	V
Chona, Mathias Mainza	V	Party	IV	death and dying	I
Christianity	I, II	copper	I, II, IV	De Beers Consolidated	
Christianity,		Copperbelt	IV	Mines, Ltd.	IV
influence of	II, III, IV, V	copper mines	II	Debo, Lake	II
Church Missionary		Coptic	I	de Brazza, Pierre	
Society	IV	Coptic Christianity	II	Savorgnan	IV

xvi List of Entries

xvi List of Entries					
Debre Birhan	II	Dja River	I	Edfu	I
Debre Damo	II	djallaba	II	Edo	I, II
decolonization	IV	Djeme	I	education	IV, V
de Gaulle, Charles	IV	Djerid	I	Efik	III
degredados	III	Djibouti, city of	I, V	Egba	III
Deir el-Bahri,		Djibouti, Republic of	I, II, III,	Egungun	I
Temple of	I		IV, V	Egypt	I, II, III, IV, V
deities	I	Dodoma	V	Egyptology	IV, V
de Klerk, F. W.	V	Doe, Samuel	V	Ejagham	III
Delagoa Bay	III, IV	dogs	I	Ekiti	II
de Menezes, Fradique	V	Dogon	II	Eleni	II
democratization	V	domesticated animals	I, II	Ekoi	III
demotic	I	Donatism	II	Ekpe society	III
Denard, Robert	V	Dongola	III	Ekwensi, Cyprian	IV, V
Dendara	I	Dongola Bend	I	elephants	I
Dendi	II	donkey	I	Elephantine	I
Denianke dynasty	III	dos Santos,		Elgon, Mount	Ι
Denkyira	III	José Eduardo	V	Elizabethville	IV
Denmark and Africa	III	Douala	IV, V	Elmina	III
deshret	I	Dow, Unity	V	Emang Basadi	V
Destour Party	IV	drought and	3 7	Engaruka	II
development	V	desertification	V	England and Africa	III, IV, V
Dhlo-Dhlo	III	Drum	IV	Ennedi	I, II
Diagne, Blaise	IV	drums Dual Mandata	I IV	Entebbe	V V
diamond mining diamonds	IV IV	Dual Mandate Dube, John L.	IV	environmental issues Equatorial Guinea	
Diara	II	DuBois, W. E. B.	IV	Equatorial Guillea	I, II, III, IV, V
Diarra, Monson	III	Dubois, w. E. B. Durban	IV, V	Equiano, Olaudah	IV, V III
Diarra, Ngolo	III	Dutch East India	ıv, v	Eritrea	I, II, III,
Dias, Bartolomeu	II	Company	III	Littica	IV, V
Dibbalemi	II	Dutch West India	111	Eritrean People's	1,,
Dida Galgalla	I	Company	III	Liberation Front	V
Dike, Kenneth O.	V	Dyakanke	III	Eshu	Ī
Dingiswayo	III	Dyula	I, II,	Esna	I
Dinizulu	IV	,	III, IV	Ethiopia	I, II, III,
Dinka	II, III		,		IV, V
Diocletian	I			Ethiopian Highlands	I
Diop, Alioune	IV	E		Ethiopianism	IV
Diop, Cheikh Anta	IV, V			Ethiopian Orthodox	
Diop, David	IV	eagles	I	Church	IV, V
Diori, Hamani	V	East African Community	V	Ethiopian People's	
Diouf, Abdou	V	Ebola	V	Revolutionary	
disease in ancient		ebony	I, III	Democratic Front	V
Africa	I	Éboué, Adolphe-		ethnic conflict in Africa	V
disease in medieval		Félix-Sylvestre	IV	ethnic group	I
Africa	II	École William Ponty	IV	ethnicity and identity	I
disease in modern		ecological zones	I	Etosha Pan	II
Africa	V	ecology and	3.7	Europe and Africa	V
disease in precolonial		ecological change	V	Evora, Cesaria	V
Africa	III	economic assistance	V	Ewaso Nyiro River	I
disease in colonial	13.7	Economic Community		Ewe	II, III
Africa	IV	of West	V	Ewuare	II
divination divine rule	I I, II	African States		exploration	III IV, V
diwan	II	economy	I, II, III, IV, V	exports Eyadema, Gnassingbe	V, V
ai maii	11		1 V, V	Lyaucina, Onassingue	٧

_			1		
F		French Territory of		al-Ghaba	II
		Afars and Issas	V	Ghana	I, II, III,
Fada-n-Gurma	II, III	French Union	IV		IV, V
Faidherbe, Louis	IV	French West Africa	IV	Ghana, ancient	I
family	I, II, III,	Front for Democracy		ghana, the	II
	IV, V	in Burundi	V	Ghana Empire	II
famine and hunger	V	Frontline States	V	Gibraltar	I
Fang	II	Fugard, Athol	V	Gimira	III
Fanon, Frantz	IV	Fula	I	Ginga	III
Fante	II, III	Fulani	II, III, IV	giraffes	I, II
Fante Confederation	IV	Fulani jihads	III	Giriama	II, III
Faras	II	Fulfulde	I	Gisu	II
farim	II	funeral customs	I	Giyorgis, St.	II
farming techniques	I	Funj	III	global economy,	
Faruk, King	IV	Fur	III	Africa and the	V
Fashoda	IV			goats	I
Fasilidas	III			Goba	II
Fatimids	II	G		Gobir	II, III
Faye, Safi	V			Gojjam	III
Fela	V	Ga-Dangme	II, III,	gold	I, II, III,
Fernando Po	III	Gabon	I, II, III,		IV, V
festivals	I, II		IV, V	Gold Coast	III
Fetha Nagast	II	Gaborone	V	Gold Coast Cocoa	
Fez	II, III	Gabrel-Rufa'el	II	Holdup	IV
Fezzan	I, II, III	Gabu	II, III	Gold Coast Colony	IV
Filippos	II	galley	I	Golden Stool	III
Fipa	III	Gallieni, Joseph	IV	Goldie, George	IV
fire	I	Gama, Vasco da	II	Gondar	III
fishing	I	Gambia, The	I, II, III,	Gonja	III
fishing, commercial	V		IV, V	Gordimer, Nadine	IV, V
flamingos	I	Gambia River	II	Gordon, Charles George	IV
flies	I	Gambia stone circles	II	Gorée Island	III
Foccart, Jacques	V	Ganda	II, III	Gouled Aptidon, Hassan	V
Foley, Maurice	V	Gandhi, Mohandas	IV	government,	
folklore	I	Ganwa	II	systems of	I, II, III,
Fon	IV	Gao	II	,	IV, V
food	I, II, III,	Garamantes	I	Gowon, Yakubu	V
	IV, V	Garvey, Marcus	IV	Gqunukwebe	III
food crops	IV, V	Gatsi Rusere	III	Grain Coast	III
foreign investment	v	gazelle	I	Great Boer Trek	III
forests	V	Gbagbo, Laurent	V	Great Kei River	II
Fort Hare College	IV, V	Geba River	II	Great Lakes region	III
Fort Jesus	III	Gebel Barkal	I	Great Pyramid	I
Fourah Bay College	IV	Gebel Silsila	I	Great Sphinx	I
Fouta Djallon	II, III	Gedi	II	Great Zimbabwe	II
Fouta Toro	III	Ge'ez	I, II	Greco-Roman Period	I
fox	ī	gender in colonial Africa		Greece	I
France and Africa	III, IV, V	gender in modern Africa		griot	II
Freedom Charter	IV	geography	I	Griqua	III
Freetown	III, IV, V	geology	I	Gronniosaw, Prince Jame	
French Cong	IV IV	German East Africa	IV	Albert Ukawsaw	III
French Equatorial Africa		Germany and Africa	IV	groundnuts	III, IV
French Morocco	IV	Gerzean culture	I	Gudit	III, IV II
French Somaliland	IV	Gezira Scheme	IV	Guéï, Robert	V
French Soudan	IV	Gezu	III	Guelleh Ismail Omar	V
1 Terreir ooddurr	- 1	- C-2u		Cachen Ioman Omai	•

xviii List of Entries

Gueye, Lamine Gugsa, Ras IV III hieroglyphies I llesha III Gugsa, Ras III highlife IV Ilorin III, IV Guinea I, II, III, IV, V hillside terracing I Imbotep II Gungunyana IV Himba II ImvozdaNtstundu IV Honganyana IV Himba II, III Indian Ocean trade II H III historical scholarship on Africa IV, V Indian Ocean trade II Habre, Hissene V HIW/AIDS and Africa V Ingombe llede III Hadar I Hombori II Inhambane III Inhambane III Hadya III Homo sapiens I Inhambane III Inhambane III Haule Selassie, Imperor IV, V Horembeb I Inhambar V Hambarketolo II Horse I International Monetary V Hamosani
Guinea I, II, III, III, III, III, III, III, I
Company
Guinea-Bissau
Gungunyana
Hinda II, III movements V Hinda hippopotamuses I Indian Ocean trade II III
H
H
H historical scholarship on Africa IV, V industrialization
Habré, Hissène V Hittites I I infrastructure V Habré, Hissène V HIV/AIDS and Africa V Ingombe Ilede IIII Inhambane IIII Inhamb
Habré, Hissène V HIV/AIDS and Africa V Ingombe Ilede III Habyarimana, Juvenal V Homo orectus I Inhambane III Inhambane III Hadar I Homo habilis I initation rites I ink I Inhambane III Hadra III Homo habilis I ink I Inkatha Freedom Party V Inland Niger Delta I, II Inkaji III Horn of Africa I Inscription of Mes I International Monetary Hambarketolo III Horton, James I International Monetary Hambarketolo III Horton, James I III Horton, James I International Monetary Hamibal III Horton, James I Jone III Horton James I Jone III Hanno I Hottentot III iron III Hanno I Houphouêt-Boigny, Félix IV, V Iron Age I International Monetary International Monetary III International Monetary International Monetary III International Monetary International Monet
Habyarimana, Juvenal V Hombori II Inhambane III Hadar I Homo erectus I initiation rites I Hadya III Homo habilis I ink I III Inhambane III Hadya III Homo habilis I ink I III Inhambane III III Hadya III Homo sapiens I Inkatha Freedom Party V Emperor IV, V Horemheb I Inland Niger Delta I, II Inhajj II Horn of Africa I Inscription of Mes I International Monetary III Hamasien III Horton, James I International Monetary Hambarketolo II Horton, James I International Monetary Fund V intertropical convergence Hami, Chris V Horus I zone I International Monetary III Hanno I Houthouët-Boigny, Félix IV, V Iron Age I Inhambane III Hanno I I Houthouët-Boigny, Félix IV, V Iron Age I Iron Age I Iru III Harare V human rights V Iru II Isaias Afewerki V Harare II, III Husseinid dynasty III Isandlwana, Battle of IV Hutu II, III, III, III, III, III, III, II
Habyarimana, Juvenal V Hombori II Inhambane III Hadar I Homo erctus I initiation rites I initiation rites I Hadya III Homo habilis I ink I III Inhambane III Hadya III Homo habilis I ink I III Inhaiper Delta I, III Inhaiper III Inhaiper Delta I, III Inhaiper IIIIII Inhaiper IIII Inhaiper III Inhaiper IIII Inhaiper IIII Inhaiper IIII Inhaiper III Inhaiper IIII Inhaiper III Inhaiper IIII Inhaiper IIII Inhaiper IIII Inhaiper IIIIII Inhaiper IIII Inhaiper IIIIII Inhaiper IIIIII Inhaiper IIIIII Inhaiper IIIIIIII Inhaiper IIIIIIII Inhaiper IIIIIIIIIIIIIIIIIIIIIIIIIIIIIIIIIIII
Hadar I Homo erectus I initiation rites I Hadya III Homo habilis I ink I Haile Selassie, Homo sapiens I Inkatha Freedom Party V Emperor IV, V Horemheb I Inland Niger Delta I, II hajj II Horn of Africa I Inscription of Mes I Hamasien III Horton, James I International Monetary Hambarketolo II Horton, James Fund V Hamdallahi III Africanus Beale IV intertropical convergence Hamdlalahi III Africanus Beale IV intertropical convergence Hannibal I Hottentot III intertropical convergence Hannibal I Hottentot III intertropical convergence Hannibal I Hottentot III intorno Age I Hannibal I Houthentot III Iru II Haouthi I Human rights V Iru
Haile Selassie, Emperor IV, V Horemheb I Inland Niger Delta I, II hajj II Horn of Africa I Inscription of Mes I International Monetary Hambarketolo II Horton, James I International Monetary Hambarketolo III Horton, James Fund V Hamdallahi III Africanus Beale IV intertropical convergence Hani, Chris V Horus I zone I International Monetary Hannibal I Hottentot IIII iron II Hannibal I Houphouêt-Boigny, Félix IV, V Iron Age I International Monetary Haoulti I Houphouêt-Boigny, Félix IV, V Iron Age I International Monetary Haoulti I Houphouêt-Boigny, Félix IV, V Iron Age I Iron Age
Haile Selassie, Emperor IV, V Horemheb I Inland Niger Delta I, II hajj II Horn of Africa I Inscription of Mes I International Monetary Hambarketolo II Horton, James I International Monetary Hambarketolo III Horton, James Fund V Hamdallahi III Africanus Beale IV intertropical convergence Hani, Chris V Horus I zone I International Monetary Hannibal I Hottentot IIII iron II Hannibal I Houphouêt-Boigny, Félix IV, V Iron Age I International Monetary Haoulti I Houphouêt-Boigny, Félix IV, V Iron Age I International Monetary Haoulti I Houphouêt-Boigny, Félix IV, V Iron Age I Iron Age
EmperorIV, VHoremhebIInland Niger DeltaI, IIhajjIIHorn of AfricaIInscription of MesIHamasienIIIhorseIInternational MonetaryHambarketoloIIHorton, JamesFundVHamdallahiIIIAfricanus BealeIVintertropical convergenceHani, ChrisVHorusIzoneIHannibalIHottentotIIIironIIHannoIHouphouêt-Boigny, FélixIV, VIron AgeIHaoultiIhuman originsIironworkingIIHarambeeVhuman rightsVIruIIHarareVhunter-gatherersIIsaias AfewerkiVHarerII, IIIHusseinid dynastyIIIIsandlwana, Battle ofIVHarkhufIHusuni Kubwa PalaceIIIshango BoneIHarris, William WadeIVHytuII, III, IV, VIsisII-Hassan II, KingVHyksosIIslamIIHassa II, KingVHyrax HillIIslam, influence ofII, III, IV, VHausaI, IV, VItalian East AfricaIVHawara, Pyramid ofIIbadanIV, VItalian East AfricaIVHawara, Pyramid ofIIbadanIV, VItalian East AfricaIVHawkins, JohnIIIIbadan, University ofVItalo-Ethiopian WarIV
hajjIIHorn of AfricaIInscription of MesIHamasienIIIhorseIInternational MonetaryHambarketoloIIHorton, JamesFundVHamdallahiIIIAfricanus BealeIVintertropical convergenceHani, ChrisVHorusIzoneIHannibalIHottentotIIIiron AgeIHannoIHouphouët-Boigny, FélixIV, VIron AgeIHaoultiIhuman originsIironworkingIIHarareVhumen rightsVIruIIHarrareVhunter-gatherersIIsaias AfewerkiVHarrerII, IIIHusseinid dynastyIIIIsandlwana, Battle ofIVHarris, William WadeIVHutuII, III, IV, VIsisII-Hassan II, KingVHyrax HillIIslamIIHausaI, IV, VHyrax HillIIslamic centersof learningIIHausa StatesII, IIIIIslamic centersof learningIIHawkIIbadanIV, VItalian East AfricaIVHawkins, JohnIIIIbadan, University ofVItalio-Ethiopian WarIVHayaIIIIbibioII, IIIItaly and AfricaIVHead, BessieVIbn BattutaIIItesoIII
Hamasien III horse I International Monetary Hambarketolo II Horton, James Fund V Hamdallahi III Africanus Beale IV intertropical convergence Hani, Chris V Horus I zone I Hannibal I Hottentot III iron III Hanno I Houphouêt-Boigny, Félix IV, V Iron Age I Haoulti I human origins I ironworking II Harare V hunter-gatherers I Isaias Afewerki V Harer II, III Husseinid dynasty III Isandlwana, Battle of IV Harkhuf I Husuni Kubwa Palace II Ishango Bone I Harris, William Wade IV Hutu II, III, IV, V Isis I Hassan, Mawlai IV Hyksos I Islam II Hassan II, King V Hyrax Hill I Islam, influence of II, III, IV, V Hathor I Hausa States II, III Ibadan IV, V Italian Somaliland IV Hawkins, John III Ibadan, University of V Italo-Ethiopian War IV Haya III Ibibio II, III Italy and Africa IV Head, Bessie V Ibn Battuta II Iteso III
HambarketoloIIHorton, JamesFundVHamdallahiIIIAfricanus BealeIVintertropical convergenceHani, ChrisVHorusIzoneIHannibalIHottentotIIIironIIHannoIHouphouët-Boigny, FélixIV, VIron AgeIHaoultiIhuman originsIironworkingIIHarambeeVhuman rightsVIruIIHarareVhumter-gatherersIIsaias AfewerkiVHarerII, IIIHusseinid dynastyIIIIsandlwana, Battle ofIVHarkhufIHusuni Kubwa PalaceIIIshango BoneIHarris, William WadeIVHutuII, III, II, IV, VIsisIal-Hasan, MawlaiIVHyksosIIslamIIHassan II, KingVHyrax HillIIslam; influence ofII, III, IV, VHathorIHyrax HillIIslamic centersHausaI, IV, VIslamic centersof learningIIHawara, Pyramid ofIIbadanIV, VItalian East AfricaIVHawkins, JohnIIIIbadanIV, VItalian SomalilandIVHawkins, JohnIIIIbidoan, University ofVItalian SomalilandIVHead, BessieVIbn BattutaIIItesoIII
Hamdallahi III Africanus Beale IV zone I Hann, Chris V Horus I zone I Hannibal I Hottentot III iron III Hanno I Houphouët-Boigny, Félix IV, V Iron Age I Haoulti I Houman origins I ironworking II Harambee V human rights V Iru II Harare V hunter-gatherers I Isaias Afewerki V Harer II, III Husseinid dynasty III Isandlwana, Battle of IV Harris, William Wade IV Hutu II, III, IV, V Isis I Al-Hasan, Mawlai IV Hyksos I Islam II Hassan II, King V Hyrax Hill I Islam, influence of II, III, IV, V Hathor I Husse II Islam II Hausa States II, III Islam II Hawara, Pyramid of I Hawara, Pyramid of I I Ibadan IV, V Italian Somaliland IV Hawkins, John III Ibadan, University of V Italo-Ethiopian War IV Haya III Ibibio II, III Italy and Africa IV Head, Bessie V Ibn Battuta II Iteso III
Hani, Chris V Horus I zone I Hannibal I Hottentot IIII iron III iron Age I I Hanno II Houphouët-Boigny, Félix IV, V Iron Age I I ironworking II harambee V human rights V Iru III Harare V human rights V Iru III III III III III III III III III
HannibalIHottentotIIIironIIHannoIHouphouët-Boigny, FélixIV, VIron AgeIHaoultiIhuman originsIironworkingIIharambeeVhuman rightsVIruIIHarareVhunter-gatherersIIsaias AfewerkiVHarerII, IIIHusseinid dynastyIIIIsandlwana, Battle ofIVHarkhufIHusuni Kubwa PalaceIIIshango BoneIHarris, William WadeIVHutuII, III, IV, VIsisIal-Hasan, MawlaiIVHyksosIIslamIIHassan II, KingVHyrax HillIIslam, influence ofII, III, IV, VHathorIIIslamic centersHausaI, IV, VIslamic centersHawara, Pyramid ofIIIsmail, KhediveIVHawara, Pyramid ofIIbadanIV, VItalian East AfricaIVHawkIIbadanIV, VItalian SomalilandIVHayaIIIIbbdan, University ofVItalio-Ethiopian WarIVHead, BessieVIbn BattutaIIItaly and AfricaIV
HannoIHouphouët-Boigny, FélixIV, VIron AgeIHaoultiIhuman originsIironworkingIIharambeeVhuman rightsVIruIIHarareVhunter-gatherersIIsaias AfewerkiVHarerII, IIIHusseinid dynastyIIIIsandlwana, Battle ofIVHarkhufIHusuni Kubwa PalaceIIIshango BoneIHarris, William WadeIVHutuII, III, IV, VIsisIal-Hasan, MawlaiIVHyksosIIslamIIHassan II, KingVHyrax HillIIslam, influence ofII, III, IV, VHathorIIslamic centersof learningIIHausaI, IV, VItalian East AfricaIVHawara, Pyramid ofIItalian East AfricaIVHawkins, JohnIIIIbadanIV, VItalian SomalilandIVHayaIIIIbidioII, IIIItaly and AfricaIVHead, BessieVIbn BattutaIIItesoIII
Haoulti I human origins I ironworking II harambee V human rights V Iru III Harare V hunter-gatherers I Isaias Afewerki V Harer II, III Husseinid dynasty III Isandlwana, Battle of IV Harkhuf I Husuni Kubwa Palace II Ishango Bone I Harris, William Wade IV Hutu II, III, IV, V Isis Islam II Hassan II, King V Hyksos I Islam, influence of II, III, IV, V Hathor I ISlam II, IV, V Islamic centers Islamic centers Hausa I, IV, V Hawara, Pyramid of I Hawara, Pyramid of I Ibadan IV, V Italian East Africa IV Hawkins, John III Ibadan, University of V Italo-Ethiopian War IV Haya III Ibibio II, III Italy and Africa IV Head, Bessie V Ibn Battuta II Iteso III Iteso III
harambeeVhuman rightsVIruIIHarareVhunter-gatherersIIsaias AfewerkiVHarerII, IIIHusseinid dynastyIIIIsandlwana, Battle ofIVHarkhufIHusuni Kubwa PalaceIIIshango BoneIHarris, William WadeIVHutuII, III, IV, VIsisIal-Hasan, MawlaiIVHyksosIIslamIIHassan II, KingVHyrax HillIIslam, influence ofII, III, IV, VHathorIIslamic centersHausaI, IV, VIslamic centersHausa StatesII, IIIIIsmail, KhediveIVHawara, Pyramid ofIItalian East AfricaIVHawkIIbadanIV, VItalian SomalilandIVHawkins, JohnIIIIbadan, University ofVItalo-Ethiopian WarIVHayaIIIIbibioII, IIIItaly and AfricaIVHead, BessieVIbn BattutaIIItesoIII
Harare V hunter-gatherers I Isaias Afewerki V Harer II, III Husseinid dynasty III Isandlwana, Battle of IV Harkhuf I Husuni Kubwa Palace II Ishango Bone I Harris, William Wade IV Hutu II, III, IV, V Isis I Islam II Hasan, Mawlai IV Hyksos I Islam II Islam, influence of II, III, IV, V Hathor I Islamic centers II, IV, V Hausa States II, III III Ismail, Khedive IV Hawara, Pyramid of I Islamak II Ibadan IV, V Italian Somaliland IV Hawkins, John III Ibadan, University of V Italo-Ethiopian War IV Haya III Ibibio II, III Italy and Africa IV Head, Bessie V Ibn Battuta II Iteso III
Harer II, III Husseinid dynasty III Isandlwana, Battle of IV Harkhuf I Husuni Kubwa Palace II Ishango Bone I Harris, William Wade IV Hutu II, III, IV, V Isis Islam II Hassan II, King V Hyrax Hill I Islam, influence of II, III, III, IV, V Hathor I ISlamic centers Hausa II, IV, V Islamic centers Hausa States II, III III Islamic centers Hawara, Pyramid of I Islamic Khedive IV Hawara, Pyramid of I Ibadan IV, V Italian Somaliland IV Hawkins, John III Ibadan, University of V Italo-Ethiopian War IV Haya III Ibibio II, III Italy and Africa IV Head, Bessie V III III Iteso III
Harkhuf I Husuni Kubwa Palace II Ishango Bone I Harris, William Wade IV Hutu II, III, IV, V Isis I Islam II Islam, influence of II, III, IV, V Hathor I Islamic centers II, IV, V Hawara, Pyramid of I Hawara, Pyramid of I Hawkins, John III Ibadan, University of V Italian Somaliland IV Haya III Ibibio II, III Italy and Africa IV Head, Bessie V Ibhabara II Islamic Centers III, III III Italy and Africa IV Italian Bast Africa IV Italian Gomenia II Italy and Africa IV Italian Bast Africa IV Italian Gomenia III Italy and Africa IV Italian Bast Africa IV Italian Gomenia III Italy and Africa IV Italian Bast Africa IV Italian Gomenia III Italy and Africa IV Italian Bast Africa III Italian Bast Africa IV Italian Bast Africa IV Italian Bast Africa IV Italian Ba
Harris, William Wade IV Al-Hasan, Mawlai IV Hyksos I Hassan II, King V Hyrax Hill I Islam, influence of II, III, IV, V Islamic centers II, IV, V Hausa II, III III III III III III IIII III II
al-Hasan, Mawlai IV Hyksos I Islam II Hassan II, King V Hyrax Hill I Islam, influence of II, III, IV, V Hathor I Islamic centers Hausa I, IV, V Islamic centers of learning II Ismail, Khedive IV Italian East Africa IV Hawara, Pyramid of I Ibadan IV, V Italian Somaliland IV Hawkins, John III Ibadan, University of V Italo-Ethiopian War IV Haya III Ibibio II, III Italy and Africa IV Head, Bessie V Ibn Battuta II Iteso III
Hassan II, King V Hyrax Hill I Islam, influence of II, III, IV, V Islamic centers Hausa I, IV, V Hawara, Pyramid of I Ihawk I I Ibadan IV, V Italian Somaliland IV Italy and Africa IV Italy It
Hathor I Hausa I, IV, V Hausa States II, III Hawara, Pyramid of I hawk I I Ibadan IV, V Hawkins, John III Ibadan, University of V Haya III Ibibio II, III Italy and Africa IV Head, Bessie V Islamic centers of learning II Ismail, Khedive IV Italian East Africa IV Italian Somaliland IV Italo-Ethiopian War IV Italy and Africa IV Italy and Africa IV Italy and Africa IV Italy Italy and III
Hausa I, IV, V Hausa States II, III Hawara, Pyramid of I hawk I I Ibadan IV, V Hawkins, John III Ibadan, University of V Haya III Ibibio II, III Italy and Africa IV Head, Bessie V Ibn Battuta II Iteso III
Hausa States II, III Hawara, Pyramid of I hawk I I Ibadan IV, V Italian Somaliland IV Hawkins, John III Ibadan, University of V Italo-Ethiopian War IV Haya III Ibibio II, III Italy and Africa IV Head, Bessie V Ibn Battuta II Iteso III
Hawara, Pyramid of I Ibadan IV, V Italian East Africa IV Hawkins, John III Ibadan, University of V Italo-Ethiopian War IV Haya III Ibibio II, III Italy and Africa IV Head, Bessie V Ibn Battuta II Iteso III
hawkIIbadanIV, VItalian SomalilandIVHawkins, JohnIIIIbadan, University of VItalo-Ethiopian WarIVHayaIIIIbibioII, IIIItaly and AfricaIVHead, BessieVIbn BattutaIIItesoIII
Hawkins, JohnIIIIbadan, University of VItalo-Ethiopian WarIVHayaIIIIbibioII, IIIItaly and AfricaIVHead, BessieVIbn BattutaIIItesoIII
HayaIIIIbibioII, IIIItaly and AfricaIVHead, BessieVIbn BattutaIIItesoIII
Head, Bessie V Ibn Battuta II Iteso III
,
healers and diviners I Ibrahim, Abdullah V Itjawy I
health and healing Idah III Itsekiri II, III
in colonial Africa IV idolatry I Ituri forest I
health and healing Idris Alawma III Ivorian People's Front V
in modern Africa V Idris Katagarmabe III ivory II
Henry the Navigator, al-Idrisi II Ivory Coast I, II, III, IV, V
Prince II Ifa I, III ivory trade III, IV
Heracleopolis I Ifriqiya II Iyasu I III
Herero II, III, IV, V Igala II
Herihor I Igbo I, II, III,
Herodotus I IV, V J
heron I Ijebu II, III
Hertzog, J. B. M. IV Ijo II, III Jabavu, D. D. T. IV
Hierakonpolis I Ilebo II Jabavu, John Tengo IV
hieratic I Ile-Ife I, II jackal I

Jaja	IV	Kanté, Souleymane	IV, V	Khoikhoi	II, III
Jama Ali Jama	V	Kanuri	II, III	Khoisan languages	Ι
Jameson Raid	IV	Kaokoland	III	Khormusan	I
Jammeh, Yahya A. J. J.	V	Karagwe	II	Khufu	I
Jawara, Dawda Kairaba	V	Karamanli dynasty	III	Kibaki, Mwai	V
Jenne	II, III	Karamojong	II	Kigali	II, V
Jenne-Jeno	I, II	Karamokho Alfa	III	Kikuyu	I, II, III, IV, V
Jeriba	II	Karanga	II	Kilimanjaro, Mount	I
jewelry	I	Kariba Dam	IV	Kilwa	II, III
jihad	II, IV	Karifa, Mansa	II	Kimbangu, Simon	IV
Joachim, Paulin	V	Karnak, Temple of	I	Kimberley	IV
Johannesburg	IV, V	Karume, Abeid Amani	V	Kimbu	III
Johnson, Samuel	IV	Kasanje	III	Kimpa Vita	III
Jonathan, Leabua	IV, V	Kasavubu, Joseph	V	kingdoms and empires	II, IV
Jos Plateau	I	Kash	I	kingdoms and empires	,
Juba I	I	Kashta	I	of eastern Africa	
Judaism	I	Kasonko	II	and the interior	II, III
Judar Pasha	III	Kassala	III	kingdoms and empires	,
Jugnauth, Anerood	V	Katagum	III	of the Horn of Africa	III
Jugurtha	Ī	Katanga	III, V	kingdoms and empires	
Juhayna	II	Katsina	II, III	of the Lower Guinea	
Jumbe, Sheikh Aboud	V	Kaunda, Kenneth	IV, V	and Atlantic coast	II, III
jambe, oneikii moodu	*	Kawawa, Rashidi	± *, *	kingdoms and empires	11, 111
		Mfaume	V	of the Maghrib	II
K		Kayibanda, Gregoire	V	kingdoms and empires	11
·		,	v III	of Senegambia	II
ka	ī	Kayor			11
	I	Kayra dynasty	III	kingdoms and empires of West Africa	111
Kaarta	III	Kazembe	III		III
kabaka	II	Kebbi	III	kingdoms and empires	
Kabarega, Mukama	IV	Keino, Kipchoge	V	of the West African	
Kabbah, Ahmad Tejan	V	Kei River	I	savanna	II
Kabila, Joseph	V	Keita clan	II	Kinjikitile	IV
Kabila, Laurent	V	Keita, Modibo	V	Kinshasa	II, III, V
Kabre	III	Keita, Salif	V	kinship	IV
Kadalie, Clements	IV	Kemet	I	Kirina	II
Kadesh	I	Kenya	I, II, III,	Kirk, Sir John	IV
Kaffa	II, III		IV, V	Kisama	III
Kagame, Alexis	V	Kenya, Mount	I	Kisangani	V
Kagame, Paul	V	Kenyan African		Kissi	III
Kagwa, Apolo	IV	National Union	V	Kiswahili	II, III, IV
Kalahari Desert	I, II	Kenyatta, Jomo	IV, V	Kitara Complex	II
Kalenjin	III	Kerekou, Mathieu	V	Kitchener, Horatio	
kalonga	III	Kerma	I	Herbert	IV
Kamba	II, III	Keta	II, III	Kiwanuka, Joseph	IV
Kampala	IV, V	Ketu	III	Koko, King	IV
Kanajeji	II	Khafre's Pyramid	I	kola nuts	I
kandake	I	Khama III	IV	Komenda	III
Kanem	II	Khama, Seretse	IV, V	Konaré, Alpha Oumar	V
Kanem-Bornu	II, III, IV	Khami	III	Kong	III
Kangaba	II, III, IV	Kharga Oasis	I	Kongo	II, III, IV
Kaniaga	II	Kharijite	II	Kongo Kingdom	II, III, IV
Kankan	III, IV, V	Khartoum	I, III, IV, V	Kono	II, III
Kano	III, IV, V II, III, IV, V	Khasekhem	I, III, IV, V I	Konso	II
	11, 111, 17, 7	MIIASCKIICIII	1	KUHSU	11
Kano, Aminu	V	Khayr al-Din	IV	Koran	II

xx List of Entries

Kossoi	II	law in colonial Africa	IV	Lubumbashi	V
Kotoko	II	law in modern Africa	V	Lucy	I
Kourouma, Ahmadou	V	League of Nations	V	Lugard, Frederick	IV
Kourouma, Ammadou Koyam	V III	and Africa	IV	Lulua	III
	III	Leakey, Louis	IV IV	Lumpa Church	IV
Kpengla Krio	IV			Lumumba, Patrice	
		Leakey, Mary	IV, V		IV, V
Krobo	III	Leakey, Richard	V	Lunda empire	III
Kru	III	Leakeys, the	I	Lunda kingdom	II
Kruger, Paul	IV	Lebna Dengel	III	luntiu-setiu	I
Kuba	III	Legba shrine	I	Luo	II, III, IV, V
Kufuor, John Agyekum	V	Lenshina, Alice	IV, V	Lusaka	IV, V
Kukiya	II	Leo Africanus	III	Lutuli, Albert	IV
Kulango	III	leopard	I	Luvale	III
Kulibali, Mamari	III	Leopold II, King	IV	Luxor	I
Kumasi	III, IV, V	Leopoldville	IV	Lyautey, Louis H. G.	IV
Kumbi Saleh	II	Lesotho	I, II, III,		
!Kung	I		IV, V		
Kunta	III	lesser wives	I	M	
Kuomboka Ceremony	V	Lessing, Doris	IV, V		
Kuranko	II	Lewanika, Lubosi	IV	Maasai	I, II, III,
Kurmina	II	Lewis, Samuel	IV		IV, V
Kurru	I	Liberia	I, II, III,	maat	I
Kush	I		IV, V	Maba Diakhou Ba	IV
Kwahu	II	Libreville	V	Macaulay, Herbert	IV
Kwararafa	III	Libolo	III	Macedonia	I
Kyoga, Lake	I, II	Libya	I, II, III,	Machel, Graça	V
rtyoga, Lare	1, 11	Libya	IV, V	Machel, Samora	V
		Lilongwe	V	Macina	, III
1		Limpopo River	I, II	Madagascar	I, II, III,
		lineage	I	Wiadagascai	IV, V
Laayoune	V	lions	I	Mafia Island	I, II
labor	I, II, III,	Lisht, pyramid of	I	Maga, Hubert	I, II IV
labol	I, II, III, IV, V	literacy	IV, V	Maghan, Mansa	II
labor unions		literature in	1 V, V		II
	IV, V	colonial Africa	13.7	al-Maghili	
Ladysmith Black	3.7		IV	Maghrib	I, III,
Mambazo	V	literature in	3.7		IV, V
Lagos	III, IV, V	modern Africa	V	Maguzawa	II, III
La Guma, Alex	V	Livingstone, David	IV	Mahajanga	III
Lahun, pyramid of	I	Loango	III	Mahdi	II
Laikipia Escarpment	I	Lobengula	IV	al-Mahdi, Muhammad	
lakes and rivers	I	Lobi	III	Ahmad	IV
Lalibela	II	locusts	I	Mahdiyya	IV
Lalibela, churches of	II	Logone River	I	Maherero, Samuel	IV
Lalibela, town of	II	Lome	V	Mahfouz, Naguib	V
Lamu	II, III	Lome Convention	V	Maimonides	II
Lamu Archipelago	I	London Missionary		maize	III
land use	V	Society	IV	Maji-Maji Rebellion	IV
Lango	II	lost-wax process	II	Makeba, Miriam	V
language	IV	Lourenço Marques	IV	Makeda, Queen	
language families	I	Lower Egypt	I	(queen of Sheba)	I
language usage in		Lozi	III, IV	Makerere University	V
modern Africa	V	Lualaba River	I, II	makhzan	III
Lasta Mountains	II	Luanda	III, IV, V	Makonde	III
law and justice	I, II, III,	Luba	II	Makua	III
j	IV, V	Luba empire	III	Malabo	V
	- ', '				•

				LIST	of Entries XX
Malagasy	II	Matamba	III	Milner, Alfred	IV
Malaguetta pepper	III	Matanzima, Kaiser	V	Mindouli	III
Malan, D. F.	IV	Matara	I	Mineral Revolution	IV
malaria	V	Matope	II	minerals and metals	V
Malawi	I, II, III,	Matsieng	I	mining	III, IV, V
iviala W I	IV, V	Mau Mau	IV	Mirambo	IV.
Mali, Republic of	I, II, III,	Mauritania	I, II, III,	missionaries	III, IV, V
Man, Republic of	IV, V	Mauritania	IV, V	Mkapa, Benjamin	V V
Mali Empire	II.	Mauritius	I, II, III,	Mobutu Sese Seko	V
Malik ibn Anas	II	Mauritius		Moffat, Robert	IV
Maliki Sunni doctrine	II	Marylan Iomail	IV, V	*	
Malindi		Mawlay Ismail	III	Mogadishu	II, III, IV, V
	II, III	Mazagan	III	Mogae, Festus	V
Mallamai	III	Mbabane	V	Mohammed VI	V
mamba	I	Mbanza Kongo	II	Moi, Daniel arap	V
Mami Wata	IV	Mbaye d'Erneville,		Mokele-mbembe	I
Mamluks	II, III	Annette	IV	Mombasa	II, III, IV, V
Mamprusi	II, III	Mbeki, Govan	IV, V	Mondlane, Eduardo	IV, V
Manan	II	Mbeki, Thabo	V	money and currency	I, II, III,
Mancham, James	V	Mbikusita-Lewanika			IV, V
Mandara	III	Inonge	V	monkeys	I
mandate	IV	Mbona	III	mono-crop economies	IV
Mande	I, II, IV	Mboya, Tom	IV, V	Monophysite	I
Mandela, Nelson	IV, V	Mbundu	II, III	monotheism	I, II
Mandela, Winnie	V	Mbuti	I	Monrovia	IV, V
Mandinka	II, IV	Mecca	II	Monrovia group	V
Mane	III	Medhane Alem	II	Moore, Bai T.	V
Manetho	I	medicine	I, II, III,	Morocco	I, II, III,
Manyika	III		IV, V		IV, V
Mao Zedong	V	Medina	II	Moroni	V
Mapungubwe	II	Mediterranean Sea	I, II	Mosisili, Pakalitha	V
Maputo	III, V	Medjay	Í	Mossi States	II, III, IV
Maqurra	III	Meles Zenawi	V	Movement for	, ,
Marabout War	III	Memphis	I	Democratic Change	V
Maranke, John	IV	Menabe	III	Movement for	
Maravi	III	Mende	III	Multiparty Democracy	V
Margai, Milton	IV	Menelik I	I	Mozambican Liberation	•
Marinids	II	Menelik II	IV	Front	V
Marka	II	Menes	I	Mozambican National	•
marketplaces	II	Mengistu Haile Mariam	V	Resistance	V
Maroserana	III	Menkaure	ĭ	Mozambique	I, II, III,
Marrakech	II, III, IV, V	Mensah, E. T.	IV	Mozambique	IV, V
Marra Mountains	II, III, IV, V I	Mentuhotep II	I	Mozambique Island	III
Mascarene Islands	III	merchants	II		
				Mphahlele, Ezekiel	IV, V
Masekela, Hugh	V	Merina	III, IV	Mpondo	III
Maseru	V	Meroë	I	Mpongwe	III
Mashinini, Emma	V	Meroë, Island of	I	Mqhayi, S. E. K.	IV
Masinissa	I	Messaoudi, Khalida	V	Mshweshwe	III
Masire, Ketumile	V	metallurgy	I	Msiri	IV
masks	I	metals	I	Mswati I	III
Masmuda	II	Mfecane	III	Mswati III, King	V
Masrui	III	Mfengu	III	Mubarak, Hosni	V
Massa	III	Middle Kingdom	I	Mugabe, Robert	V
Massasi dynasty	III	middle passage	III	Muhammad V, King	IV
Massawa	II	Mijikenda	III	Muhammad Abdullah	
Masudi, el	II	millet	I	Hassan	IV

xxii List of Entries

AXII LIST OF LITTLES					
Muhammad Ali	III	national parks	V	Nilotes	I, II, III
Muhammad Bano, Askia		National Union for the		Nilotic languages	I ,
Muhammad Bello	III	Total Independence		Nimeiri, Gaafar	V
Muhammad ibn	IV	of Angola	V	Nine Saints	II
Tumart	II	natural resources	III, IV, V	Ninetjer	I
Muhammad		Ndahura	II	Njimi	II
Touré, Askia	II, III	Ndebele	IV	Nkisi	I
multinational	,	N'djamena	V	Nkole	II, III
corporations	V	Ndlambe	III	Nkomo, Joshua	IV, V
Muluzi, Bakili	V	Ndongo	III	Nkrumah, Kwame	IV, V
Muminid	II	NDour, Youssou	V	Nkumbula, Harry	V
mummy	I	Nefertiti	I	Nobatia	II
Muradid dynasty	III	Negasso Gidada	V	nobles	II
Musa I, Mansa	II	Négritude	IV	Nok culture	I
Museveni, Yoweri	V	Nekhbet	I	nomads	I
music	I, II, III,	Nema	II	nomarch	I
	IV, V	Nembe	II	Nonaligned Movement	
musumba	III	neocolonialism and		and Africa	V
Mutesa I, Kabaka	IV	underdevelopment	V	non-government	
Mutombo, Dikembe	V	Neolithic Age	I	organizations	V
Muzorewa, Abel	V	Netherlands		Nongqawuse	IV
mwami	III	and Africa	III	Northern People's	
Mwanawasa, Levy	V	Neto, Agostinho	V	Congress	V
Mwari	III	New Age	IV	Northern Rhodesia	IV
Mwene Mutapa	II, III	New Kingdom	I	Nouakchott	II, V
Mwinyi, Ali Hassan	V	New Partnership for		Nsibidi writing	III
Mzilikazi	III	Africa's Development	V	Ntaryamira, Cyprien	V
		newspapers	IV, V	Ntinde	III
		Newton, John	III	Ntusi	II
N		Nganga, Nakatindi Yeta	V	Nuba	I, III
		Ngazargamu	II, III	Nubia, Christian	II
Nabahani dynasty	III	Ngbandi	III	Nubia	I
Nafata	III	Ngonde	III	Nubian A-Group	I
Naga, temples at	I	Ngoni	III	Nubian C-Group	I
Naimbana	III	Ngoyo	III	Nubian X-Group	I
Nairobi	IV, V	Ngqika	III	Nuer	I, III
Nama	III, IV	Ngugi wa Thiong'o	V	Nujoma, Sam	V
Namaland	III	Nguni	III	numeration systems	I
Namibia	I, II, III, IV, V	Ngwaketse	III	Numidia	I
Nana Olomu	IV	Niamey	II, V	numuw	II
Naod	II	Niani	II	Nupe	III
Naqadah I and II	I	Niger	I, II, III,	Nuri	I
Nara	II		IV, V	Nwapa, Flora	V
Narmer Palette	I	Niger-Congo		Nyakyusa	III
Nasser, Gamal Abdel	IV, V	languages	I	nyama	II
Natal	IV	Niger Delta	I, IV, V	nyamakalaw	II
National Congress of		Niger expeditions	III	Nyamwezi	III, IV
British West Africa	IV	Nigeria	I, II, III,	Nyanza	III
National Front for the			IV, V	Nyasaland	IV
Liberation of Angola	V	Niger River	I, III	Nyerere, Julius	IV, V
nationalism and		Nile Delta	I	Nyika	III
independence	T 7	Nile River	I	Nyoro	II
movements	IV	Nile Valley	I	Nzima	III
National Liberation	13.7.3.7	Nilo-Saharan	т	Nzinga, Queen	III
Front	IV, V	languages	I	Nzinga Nkuwu	III

0		Osu	III	Pillar and Structure	
		Ottoman Empire		for the Salvation	
oasis	I	and Africa	III, IV	of Madagascar	V
Obatala	I	Ouagadou-Bida	II	pirates	III
oba	II	Ouagadougou	II, III, V	Pires, Pedro	V
Obasanjo, Olusegun		Oubangui-Chari	IV	Plaatje, Sol T.	IV
Obiang, Teodoro	V	Ousmane Sembène	V	Pokomo	II, III
Obiri Yeboa	III	Ovambo	II, IV	Polisario	V
Obote, Milton	IV, V	Ovimbundu	II, III, IV	political parties and	
Odinga, Oginga	IV, V	Ovonramwen	IV	organizations	IV, V
Oduduwa	II	Owo	II	political systems	V
Ogađen	IV	Oyo Empire	III	polygamy	I
Ogađen Plain	III	Oyo Kingdom	II	polytheism	Ī
Ogboni	II	Oyoko	III	pombeiro	III
Ogoni	II, V	Oyo mesi	II	Popo	II, III
Ogun	I	Ozolua	III	Popular Movement for	,
oil	IV, V	C20144	111	the Liberation	
okapi	I			of Angola	V
Okavango River	I	P		population growth	V
Olajuwon, Hakeem	V	-		porterage	IV
Old Calabar	III	pacification	IV	Port Louis	V
Old Kingdom	I	Palermo Stone	I	Porto Novo	III
Oldowan tools	I	palm oil	III, IV	Portugal and Africa	III, IV, V
Old Oyo	II	Pan-Africanism	IV, V	Portuguese Guinea	IV.
Olduvai Gorge	I		IV, V	post-colonial state	V
Olorun	I		II.	*	
	IV	Pangani		pottery	I, II V
Olympio, Sylvanus Omani Sultanate		pantheism	I	poverty	V V
	III	papyrus	I	Praia	
Omdurman	III	Pare	III	praying mantis	I
Omdurman, Battle of	IV	Park, Mungo	III	prazos	III
oni of Ife	II	partition	IV	prehistory	I
Onitsha	III	,	V	Prempeh, Agyeman	IV
Opokuware II	III	Party of the Revolution	V	Présence Africaine	IV
oracle	I	pashalik of Timbuktu	III	Pretoria	IV, V
oral traditions	I, IV	pastoralism	I, IV	prophets and prophetic	
Oran	III	Patassé, Ange-Felix	V	movements	IV, V
Orange Free State	IV	Pate	II	protectorate	IV
Orange River	I, III	Pate Island	III	Provisional National,	
Organization of		Paton, Alan	IV	Defense Council	V
African Unity	V	p'Bitek, Okot	V	Ptah	I
Organization of		Pedi	II, IV	Ptolemies	I
Petroleum Exporting		Pelewura, Madam		Punic Wars	I
Countries	V	Alimotu	IV	Punt	I
orisha	I	Pemba Island	II, III	Pygmies	I
Orisha Oko	I	Pende	III	pyramids	I
Orlams	III	People's Rally		python	I
Oromo	I, II, III,	for Progress	V		
	IV, V	Pereira, Aristides Maria	V	_	
Orungu	III	Persian conquest	I	Q	
Osanyin	I	Persian traders	II	-	
Osei Kwadwo	III	Peters, Karl	IV	Qada culture	I
Osei Tutu	III	Phalaborwa mines	III	Qaddafi, Muammar	V
Oshogbo	III	Phoenicians	I	Qadiriyya	III
Osiris	I	photography	IV, V	Qattara Depression	I
ostriches	I	Piankhy	I	quartzite	I
		•		-	

xxiv List of Entries

xxiv List of Entries					
Quatre Communes	IV	Roberto, Holden	V	Sao	II
queens and	- 1	Roberts, Joseph J.	IV	São Salvador	III
queen mothers	II	rock art	I	São Tomé and	
Quelimane	III	Rodney, Walter	V	Príncipe	I, II, III, IV, V
Quran	II	Rome	I	São Tomé City	V
Qustul	I	Rosetta Stone	I	Saqqara	I
		Royal African		Sarbah, John Mensah	IV
		Company	III	sarki	II
R		Royal Niger Company	IV	Saro-Wiwa, Ken	V
		Rozwi	III	Sassou-Nguesso, Denis	V
Ra	I	Ruanda-Urundi	IV	Satire on the Trades	I
Rabat	V	rubber	IV	satyagraha	IV
Rabearivelo,		Rumfa, Sarki	II	Savimbi, Jonas	V
Jean-Joseph	IV	Ruvuvu River	I	Sayyid Said	III
Rabih bin Fadlallah	IV	Ruzizi River	I	scarab beetle	I
race and racism	IV	Rwabugiri, Kilgeri	IV	scarification	I
radio	IV	Rwanda	I, II, III,	Schreiner, Olive	IV
radio and television	V		IV, V	Schweitzer, Albert	IV
rain forest	I	Rwanda Patriotic Front	V	science	I, II, III,
rainmaker	I	Ruwenzori Mountains	I		IV, V
Ramadan	II			scribes	I
Ramaphosa, Cyril	V			sculpture	I
Ramesses I	I	S		Sea People	I
Ramesses II	I			secret societies	I
Ramesses III	I	Sabbatarians	II	secretary bird	I
Rano	II	Sabi River	III	Sed festival	I
Ras Dashen	I	Sadat, Anwar as-	IV, V	Sefuwa	II, III
Rastafarianism	V	Sadi, Abd al-Rahman	III	Sefwi	III
Ratsiraka, Didier	V	Sadian dynasty	III	Segu	III
Ravalomanana, Marc	V	safari	V	Sekabaka Kintu	II
Rawlings, Jerry	V	Sahara Desert	I, II	Semitic languages	I
recaptives	IV	Saharawi	V	Semna forts	I
red crown	I	Sahel	I	Sena	III
Red Sea	I	al-Sahili	II	Senegal	I, II, III,
Red Sea trade	II	Saho	II		IV, V
refugees	V	Sakalava	III	Senegalese Progressive	
Reindorf, Carl	IV	Sakura, Mansa	II	Union	V
religion	I, II, III,	Saladin	II	Senegal River	I, II
	IV, V	Salisbury	IV	Senegambia	III
religion, traditional	I	Salisbury, Robert Lord	IV	Senegambia	
René, France-Albert	V	salt	I	Confederation	V
resistance and rebellion	IV	salt mining	II	Senegambia region	IV
Réunion Island	III, IV, V	salt trade	II	Senghor, Léopold	IV, V
Revolutionary United		Samba, Chéri	V	Sennar	III
Front	V	Samkange, Stanlake	IV, V	Senufo	III
rhinoceroses	I	Samori Touré	IV	Serer	II
Rhodes, Cecil	IV	San	I, III	Seth	I
Rhodesia	V	Sancho, Ignatius	III	Seti I	I
rhythm pounder	I	Sanga	II	settlers, European	IV
Rif	IV	Sanhaja Berbers	II	Seychelles	I, II, III, IV, V
Rift Valley	I	Sankoh, Foday	V	Shafii Sunni doctrine	II
Río de Oro	II	Sankore University	III	Shaka	III
rites of passage	I	Santolo	II	Shambaa	III
Robben Island	V	al-Sanusi, Muhammad		Shamba Bolongongo	III
Robert, Shaaban	IV	Ali ibn	IV	Shango	I
				•	

Shankella	III	Soga	II	Sulayman, Mansa	II
sharia	II, V	Soga, John Henderson	IV	Suliman Solong	III
Sharpeville	V	Soga, Tiyo	IV	Sumanguru	II
shea butter	I	Sokoto Caliphate	III, IV	Sumbwa	III
Shembe, Isaiah	IV	Solomonic dynasty	II	Sundiata	II
Sheppard, William		Somali	II	sustainable	
Henry	IV	Somalia	I, II, III,	development	V
Shiism	II		IV, V	Susu	II, III
Shilluk	III	Songhai	II, III	Suswa	I
shipbuilding	I, II	Songo	III	Swahili Coast	II, III, IV
Shirazi Arabs	II	Soninke	II, III	Swazi	III
Shirazi dynasty	III	sorghum	I	Swaziland	I, II, III,
Shoa	III, IV	Sorko	II		IV, V
Shona	II, IV	Sotho	III, IV	Swellendam	III
Shona kingdoms	III	South Africa	I, II, III,	Syad, William J. F.	IV
Shungwaya	III		IV, V	•	
Sidamo	II, III	South African Students			
Sierra Leone	I, II, III,	Organization	V	T	
	IV, V	Southern Africa			
Sierra Leone		Development		Tadmakka	II
People's Party	V	Community	V	al-Tahtawi, Rifa Rafi	IV
Sijilmasa	II, III	Southern Rhodesia	IV	Tallensi	I
Silla	II	South West Africa	IV, V	Tabora	III
Simien	III	South West African		Taghaza	II
sisal	I	People's Organization	V	Takedda	II
Sisulu, Albertina	V	Soviet Union and Africa	IV, V	Tallensi	I
Sisulu, Walter	IV, V	Soweto	V	Tambo, Oliver	IV, V
Sirius	I	Soyinka, Wole	IV, V	Ta-Meri	I
Sithole, Ndabaningi	IV, V	Soyo	III	Tananarive	III
Siti binti Saad	IV	Spain and Africa	III, IV	Tandja, Mamadou	V
Skeleton Coast	III	Spain and Africa	IV	Tanga	II
Slave Coast	III	Spanish Guinea	IV	Tanganyika	IV
slave rebellions	III	Spanish Morocco	IV	Tanganyika, Lake	I, II
slavery	I, III, IV	Spanish Sahara	IV	Tangier	III
slavery, cultural and		Speke, John Hanning	IV	Tani, Maame Harris	
historical attitudes		spider	I	"Grace"	IV
toward	III	spirit possession	I	Tanite	I
slavery in South Africa	III	sports and athletics	V	Tansi, Sony Labou	V
slave trade	IV	Stanley, Henry Morton	IV	Tanzania	I, II, III,
slave trade, expansion		Stanleyville	IV		IV, V
of European		state, role of	V	Tanzanian African	
involvement in the	III	step pyramid		National Union	V
slave trade,		of Djoser	I	Ta'rikh al-Fattash	III
the transatlantic	III	Stone Age	I	Ta'rikh al-Sudan	III
slave trade		stool, royal	II	Tati-Loutard,	
on the Swahili Coast	III	Strasser, Valentine	V	Jean-Baptiste	V
Smendes	I	structural adjustment	V	Taung Child	I
Smenkhare	I	Suakin	III	taxation, colonial	IV
Smith, Ian	V	sub-Saharan Africa	II	Taya, Maaouya Ould	
Smuts, Jan Christian	IV	Sudan, Republic of the	I, II, III,	Sid Ahmed	V
Sobhuza II	V	-	IV, V	Taylor, Charles	V
Sobukwe, Robert	IV, V	Sudan, the	II	Teda	II
social capital	V	Sudd	I	Tefnakhte	I
social structure	II	Suez Canal	IV, V	Tegbesu	III
Sofala	II, III	Sufism	II, III, IV	Teke	III

xxvi List of Entries

Tolala Haymonot	III	trade and commerce	I, II, III,	uhuru	IV
Tekla Haymonot Tekrur	III	trade and commerce	I, II, III, IV, V	Uitlanders	IV
Tekyiman	III	trading stations	IV, V		V
telecommunications	V	trading stations,	III	ujamaa	v II
Tenda	v III	European		Uli, Mansa	
		Trajan's Kiosk	I	Umayyad	II
Tengella	III	transportation	I, II, III,	Umar Tal	IV
terrorism	V		IV, V	Umkhonto we Sizwe	V
Tete	III	trans-Saharan	***	Umme, Mai	II
Tetisheri	I	trade routes	II	Unas	I
Téwodros II	IV	Transvaal	IV	unilateral declaration	3 .7
Thaba Bosiu	III	tribes and tribalism	V	of independence	V
theater	V	Tripoli	III, IV, V	Union Miniere	IV
Things Fall Apart	IV	Tripolitania	IV	Union of South Africa	IV
Thinis	I	trust territory	IV	United Africa Company	* 7
Thoth	I	Truth and Reconciliation		United Democratic Front	V
Thuku, Harry	IV	Commission	V	United Gold Coast	
Thulamela	II	tsetse flies	II	Convention	IV
thumb piano	II	Tshombe, Moïse	V	United National	
Thutmose I	I	Tsirinana, Philibert	V	Independence Party	IV, V
Thutmose II	I	Tsonga	III	United Nations and	
Thutmose III	I	tsotsis	V	Africa	IV, V
Thutmose IV	I	Tsvangirai, Morgan	V	United States	
Tibesti	III	Tswana	I, III, IV	and Africa	IV, V
tigil	I	Tswapong Hills	I	Universal Negro	
Tigray	I, IV, V	Tuaregs	I, II, III,	Improvement	
Tigre	I		IV, V	Association	IV
Tigrinya	I	Tubman, William	IV, V	Upper Egypt	Ι
Timbuktu	II, III, IV	Tukulor	II, III	Upper Volta	IV, V
Tinubu, Madame	IV	Tukulor empire	IV	Urabi, Ahmad	IV
Tippu Tip	IV	Tumbuka	III	urbanization	IV, V
Tirailleurs Sénégalais	IV	Tunis	II, IV, V	urban life and culture	IV, V
Tiv	IV	Tunisia	I, II, III,	Userkaf	Ι
Tlemcen	II, III		IV, V	Usman dan Fodio	III
tobacco	III	Tunjur	III	U Tamsi, Tchicaya	IV
Todd, Garfield	V	Tunka Manin	II	uzamas	II
Togo	I, II, III,	al-Turabi, Hassan			
	IV, V	Abd Allah	V		
Togoland	IV	Turkana, Lake	I	V	
Togwa	III	Turkana Boy	I		
Tolbert, William	V	Turner, Henry M.	IV	Vaal River	I
Tombalbaye,		Tutankhamun	I	Vai	II, III
François-Ngarta	V	Tutsi	II, III, IV, V	Valley of the Kings	I
Tondibi, Battle of	III	Tutu, Desmond	V	Vandals	I
Tonga	I	Tutuola, Amos	IV, V	vegetation	I
topography	I	Twa	II	Venda	II, III
Toro	II	Twe, Didwo	IV	Vereeniging, Treaty of	IV
Torodbe	III	Twifo	II	Verwoerd, Hendrik	IV, V
totemism	I			Victoria	V
Toubou	II			Victoria Falls	I
Touré, Ahmed Sékou	IV, V	U		Victoria, Lake	I, V
Touré, Amadou				vizier	I
Toumani	V	Ubangi River	I	Volta basin	III
tourism	V	Uganda	I, II, III,	Volta Lake	V
towns and cities	I, II, III,		IV, V	Volta River	I, II
	IV, V	Ughoton	III	vultures	I
			'		

W		Wolof Empire	II, III	Z	
		women in	,		
Wadai	III	ancient Africa	I	Za	II
Wade, Abdoulaye	V	women in		Zaghawa	III
Wadjkheperre	I	colonial Africa	IV	Zaghe	II
Wafd Party	IV	women in		Zagwe dynasty	II
Walata	II, III	independent Africa	V	Zaïre	V
Wali, Mansa	II	women in		zakat	II
Wallace-Johnson, I.T.A.	IV	medieval Africa	II	Zambezi River	I, III
Walls of the Ruler	I	women in		Zambia	I, II, III,
Walvis Bay	III, IV, V	precolonial Africa	III		IV, V
Wamara	II	World Bank	V	Zamfara	III
Wangara gold fields	II	World War I and Africa	IV	Zanj	II
waqlimi	II	World War II and Africa	IV	Zanzibar	I, II, III,
Waqwaq	II	writing	I, II		IV, V
waret	I	O	,	Zanzibar City	IV, V
warfare and weapons	I, II, III,			Zara Yakob	II
1	IV, V	X		Zaramo	III
Wargla	III			Zaria	III
Warri	II	Xhosa	II, III, IV, V	zaribas	IV
Waset	I	xylophone	I	Zawaya	III
Washington, Booker T.	IV	7 1		Zazzau	II
Wassaw	III			zebras	I
Watch Tower Movement	IV	Y		Zeila	II, III
water resources	V			Zemene Mesafint	III
water buffalo	I	Yaji, Sarki	II	Zimba	III
Wawat	I	Yala, Koumba	V	Zimbabwe	I, II, III,
Wegbaja	III	Yalunka	II		IV, V
Welensky, Roy	IV	yams	I	Zimbabwe African	
West African Pilot	IV	Yamoussoukro	V	National Union	V
Western Sahara	I, II, III, IV, V	Yao	III, IV		
Wheatly, Phillis	III	Yaoundé	V	Zimbabwe African	
white crown	I	Yaqub al-Mansur	II, IV	People's Union	V
white man's burden	IV	Yatenga	II	Zine El Abidine	
White Nile	I	Yejju	III	Ben Ali	V
Whydah	III	Yekuno Amlak	II	Zinjanthropus	I
wildlife	V	Yendi Dabari	III	al-Zubayr, Rahma	
Windhoek	V	Yishaq	III	Mansur	IV
Witbooi, Hendrik	IV	Yitbarek	II	Zulu	III, IV, V
witchcraft	I, IV	Yohannes IV	IV		
Witwatersrand	IV	Yoruba	I, II, IV, V		
Wolamo	III	Yorubaland	II, III		
Wolof	II, IV	Yusuf ibn Tashbin	II		

HOW TO USE THIS ENCYCLOPEDIA

This encyclopedia is organized chronologically, dividing the African past into five major eras. This division serves to make it easier to study the vastness and complexity of African history and culture. It also allows students and general readers to go directly to the volume or volumes they wish to consult.

Volume I, Ancient Africa, deals with Africa up to approximately 500 CE (roughly, in terms of classical European history, to the Fall of the Roman Empire and the dissolution of the Ancient World on the eve of the emergence of Islam). The volume also includes articles on the continent's key geographical features and major language families. In addition you will find articles that deal with certain basic aspects of African life that, in essential ways, remain relatively constant throughout time. For example, rites of passage, funeral customs, the payment of bride-wealth, and rituals related to spirit possession are features common to many African societies. Although these features can evolve in different cultures in radically different ways, their basic purpose remains constant. Accordingly, rather than try to cover the evolution of these cultural features in each volume. we offer a more general explanation in Volume I, with the understanding that the details of these cultural touchstones can vary widely from people to people and change over time.

On the other hand there are entries related to key cultural and social dimensions whose changes are easier to observe over time. Such entries appear in each of the volumes and include architecture, art, clothing and dress, economics, family, music, religion, warfare, and the role of women.

Volume II, African Kingdoms, focuses on what may be loosely termed "medieval Africa," from the sixth century to the beginning of the 16th century. This is the period that witnessed the rise and spread of Islam and, to a lesser degree, Arab expansion throughout much of the northern and eastern regions of the continent. It also saw the flowering of some of Africa's greatest indigenous kingdoms and empires. Other Africans, such as the Maasai and Kikuyu living in and around present-day Kenya, did

not live in powerful states during this time yet developed their own dynamic cultures.

Volume III, From Conquest to Colonization, continues Africa's story from roughly 1500 to 1850. During this era Africa became increasingly involved with the Atlantic world due to European maritime exploration and subsequent interaction through trade and cultural exchanges. This period also included the rise of the transatlantic slave trade, which in turn created the African Diaspora, and the beginnings of European colonization. As a result, it marks a period when the dynamics shaping African culture and society began to shift.

Volume IV, *The Colonial Era*, covers Africa during the years 1850–1960. This historical period begins with Europe's conquest of the continent, leading to the era of colonial rule. Political control enabled Europe to extend its economic control as well, turning Africa into a vast supply depot of raw materials. Volume IV also covers the rise of nationalist movements and the great struggle Africans undertook to regain their independence.

Volume V, *Independent Africa*, deals with the continent since 1960, when Africans began regaining their independence and started to once again live in sovereign states. (This process, of course, took longer in the southern portion of the continent than in other parts.) In common with the rest of the world's people, however, Africans have faced a host of new and challenging problems, some of which are specific to Africa, while others are of a more global nature.

In addition to the aforementioned cultural entries that appear in all five volumes, there are entries for each of the present-day countries of the continent as identified on the Political Map found at the front of each volume. Readers can thus learn about the key developments in a given country within a given time period or across the entire span of African history. There are also articles on individual ethnic groups of Africa in each of the volumes. Since there are more than a thousand identifiable groups, it has been necessary to limit coverage to the major or key groups within a given period. Thus, a group that might be historically important in one period may not be

sufficiently important, or may not even have existed, in a period covered by one or more other volumes. Likewise, there are entries on the major cities of the continent for given time periods, including, in Volume V, all the present national capitals. Another key set of entries common to all volumes concerns historically important persons. In general, historians are more readily able to identify these individuals for recent periods than for earlier times. As a result the latter volumes contain more individual biographical entries. An exception here is the case of Ancient Egypt, where historical records have enabled us to learn about the roles of prominent individuals.

In preparing these volumes, every attempt has been made to make this encyclopedia as accessible and easy to use as possible. At the front of each volume, readers will find an introduction and a timeline specific to the historical era covered in the volume. There are also three full-page maps, two of which appear in all five volumes (the current political map and a physical map), and one that is specific to the volume's time period. In addition the front of each volume contains a volume-specific list of the photographs, illustrations, and maps found therein. The List of Entries at the front of each volume is the same in all volumes and enables the reader to quickly get an overview of the entries within the individual volumes, as well as for the five-volume set. Entries are arranged alphabetically, letter-by-letter within each volume.

Entry headwords use the most commonly found spelling or representation of that spelling, with other frequently used spellings in parentheses. The question of spelling, of course, is always a major issue when dealing with languages utilizing an alphabet or a script different than that used for English. Changes in orthography and the challenges of transliteration can produce several variants of a word. Where there are important variants in spelling, this encyclopedia presents as many as possible, but only within the entries themselves. For easy access to variant and alternate spelling, readers should consult the index at the end of each volume, which lists and cross-references the alternate spellings that appear in the text.

Each volume contains an index that has references to subjects in the specific volume, and the cumulative index at the end of Volume V provides easy access across the volumes. A cumulative glossary appears in each volume and provides additional assistance.

The entries serve to provide the reader with basic rather than exhaustive information regarding the subject at hand. To help those who wish to read further, each entry is linked with other entries in that volume via crossreferences indicated by SMALL CAPITALS. In addition the majority of entries are followed by a See also section, which provides cross-references to relevant entries in the other four volumes. The reader may find it useful to begin with one of the general articles—such as the ones dealing with archaeology, dance, oral traditions, or women—or to start with an entry on a specific country or an historically important state and follow the cross-references to discover more detailed information. Readers should be aware that cross-references, both those embedded in the text and those in the See also section, use only entry headword spellings and not variant spellings. For those readers who wish to research a topic beyond the material provided in individual and cross-referenced entries, there is also a Further reading section at the end of many entries. Bibliographical references listed here guide readers to more in-depth resources in a particular area.

Finally, readers can consult the Suggested Readings in the back of each volume. These volume-specific bibliographies contain general studies—such as atlases, histories of the continent, and broad works on culture, society, and people—as well as specialized studies that typically cover specific topics or regions. For the most part, these two bibliographic aids contain those recently published works that are most likely to be available in libraries, especially well-stocked city and college libraries. Readers should also be aware that a growing number of sources are available online in the form of e-books and other formats. The World Wide Web is also a good place to look for current events and developments that have occurred since the publication of this encyclopedia.

LIST OF IMAGES AND MAPS IN THIS VOLUME

Photographs and Illustrations

A 13-century illustration of a dhow, sailed by Arab coastal traders	16
A 13th-century illuminated Arabic manuscript, Plant with Birds	17
Traditional Nuba, Yoruma, and Somolo houses	21
Traditional Ashanti fertility statuettes	23
Traditional Bambara wood-and-metal door lock from Mali	27
A pre-1500 bronze head of a Benin princess	32
A 19th-century lithograph of the Hagia Sophia in Constantinople	39
A 10th-century Coptic fresco of Adam and Eve	46
A weaver in the Royal Weavers Village of Bonwire in modern Ghana	50
Traditional Dogon houses in the Bandiagara region of Mali	63
A 19th-century Ashanti gold plate	89
The wall of the Great Enclosure in Great Zimbabwe	93
Woodcut (1779) showing pilgrims on the Grand Caravan from Cairo to Mecca	98
A pre-1400 terra cotta portrait head of an Ile-Ife king	106
Arab clock-making system from 1206	113
A 19th-century European view of Kongo people	134
The Church of St. Abba Libanos in Lalibela, Ethopia	139
Traditional carved wooden door in a village in Mali	148
A 19th-century illustration of a Mamluk cavalryman	151
Traditional Mandinka N'Tomo Society mask	152
The Great Mosque in Mecca, with the Kabah at the center, shown in an 1854 print	157
Arab and medieval European traders conducting business	160
A 12th-century wall painting from the Christian basilica at Faras, in Nubia	172
Traditional Bambara pottery from Nigeria	180
A page from a 14th-century Ouran	184

Undated woodcut of Saladin (c. 1137-1193), the sultan of Egypt and Syria	192
Pre-1500 Portuguese and Chinese ships	201
Photograph of a dhow	214
A mbira, or thumb piano	219
A mosque in Timbuktu	220
A tsetse fly	225
A 1835 lithograph showing Tuaregs in the Sahara	226
A pre-14th-century bronze head of an unnamed Yoruba king	244
<u>Maps</u>	
Africa and the Mediterranean Region: Major Empires and Kingdoms, 400-1500	viii
Political Map of Africa in 2005 CE	ix
Physical Map of Africa in 2005 CE	X
Portuguese Exploration, 1434–1498	7
Almoravid Empire, c. 1060–1147	13
The Arab Conquest of North Africa, 640–711	18
Empire of Ghana, c. 1000	86
Arab Coastal Trade in 1000 CE	107
The Kingdom of Kanem, c. 1230	119
The Mali Empire, c. 1335	149
The Songhai Empire, c. 1475	208
Africa to Asia Trade Routes, c. 1500	223
Trans-Saharan Trade Routes to 1200	224

INTRODUCTION TO THIS VOLUME

There is no era in Africa's history that exemplifies its greatness and grandeur more than the medieval, or middle, period, from roughly 500 to 1500 CE. This period is, on the one hand, replete with activity, from the ongoing great Bantu expansion—possibly the largest and most prolonged dispersal of peoples in human history—to the development of centralized states. It is also an era that saw the rise of many of Africa's most noteworthy kingdoms and empires. Some, like Great Zimbabwe, Ghana, and Mali, are well known. Others, however, are less familiar but equally fascinating. There is, for example, Mapungubwe, the kingdom that preceded Great Zimbabwe, which, well before the 12th century, grew into an urban center with a population of more than 10,000. There also is the Kongo kingdom of the 14th century, with its complex system of royal rule that lasted for almost 200 years, and the Wolof empire, which maintain a rigid, autocratic caste system and a military so powerful that, by the 16th century, it could assemble an army of 10,000 cavalry and more than 100,000 foot soldiers. Even more remarkable was the Songhai Empire, which by the 15th and 16th centuries became the most extensive empire in West Africa, controlling even the states that made up the oncedominant empires of Ghana and Mali. This was also the era that saw the emergence and flowering of the citystates of the Swahili coast. There were also less dramatic but equally important developments such as the expansion and consolidation of the Akan in the West African forest zone and the emergence of the Luba chiefdoms in south-central Africa. Such developments led to the emergence of significant new states after 1500.

This period is also of great interest because of the further links that were established with the world outside of Africa. It was during these years, for example, that Islam spread through much of Africa, creating a bond between the continent and realms as far away as Spain, Turkey, and Persia. It was also during this medieval period that the great trans-African trade routes developed, carrying African products to the world at large but also bringing to Africa goods from lands as far away as China.

The rise of these trade routes also caused the growth of the fabled cities of Gao, Timbuktu, and Kano, which contributed to the mystique that came to surround much of Africa. North-south trade and Indian Ocean trade brought gold, and ivory and other trade goods from Africa to markets along the Mediterranean Sea and across vast oceans.

While iron, salt, copper, and other, more prosaic items were the major trade goods within the continent prior to the end of the 15th century, the major item sought from outside the continent was gold. Gold from the West African interior was the foundation of the trans-Saharan trade routes, and gold from the region of today's Zimbabwe helped fuel Indian Ocean trade. Ultimately, the presence of gold in Africa was a magnet that drew European explorers and merchants to the continent, an event that would change Africa forever. The 14th century pilgrimage to Mecca by Mali's Mansa Musa I attracted the attention of people throughout the whole world. It has been estimated that Mansa Musa assembled between 24,000 and 30,000 pounds of gold dust for his hajj, during which he dispersed so much gold that he almost ruined the gold market in Cairo. Tales about the wealth of Mansa Musa I circulated around Europe for more than a century before Prince Henry the Navigator of Portugal commissioned explorers to find a route to West Africa's coast. The quest for African gold clearly was one of the primary motives behind this Portuguese exploration. The sheer volume of the gold acquired in this effort is staggering, with estimates running to as much as one hundred and 43 tons between the years 1472 and 1696—and that is for Portugal alone!

Gold, of course, was not the only magnet that drew Europeans to Africa. Another one—and the one that scarred the continent, its people, and his history more than any other—was the traffic in human beings. The domestic slave trade in Africa was almost totally overshadowed by the gold trade during the middle period. And while a thorough discussion of slavery in Africa during the middle period is not feasible in this introduc-

tion, a few words are necessary to clear up some misconceptions. The vastness of Africa and the diversity of its peoples make it impossible to list all the various forms of bondage and servitude that existed. However, scholars of African culture have isolated a few universal factors, most of which differed significantly from the brutal form of slavery practiced in the Americas from the 16th to the 19th centuries.

In Africa, slaves traditionally were not chattel, or property, and they enjoyed certain rights. (Among the most important of these rights was the right not to be separated from their families.) In general, slaves had been captured in war, convicted of a serious crime, or had been found guilty of defying or violating traditional mores such as disrespecting the ancestors. As Basil Davidson, the eminent scholar of African history, has noted, the bondage that was traditionally found in African societies involved a kind of enforced service, often by men captured in war or even by certain lawbreakers—something far different from the "plantation slavery" that was put into practice in the Americas. There even were individuals held in a kind of debt bondage, bound for a specified period of time in order to settle an outstanding debt of some kind. As a result, as Suzanne Miers and Igor Kopytoff have found, in many African societies, the distinction between enslaved and free individuals was so fluid that, in some cases, people considered to be "slaves" owned slaves themselves, while some individuals considered to be "free" were able to be bought or sold.

Unfortunately, European observers—and even scholars—often did not see or even ignored these complex levels of social stratification. As a result, they lumped all traditional African forms of bondage under the convenient term "slavery," a misstatement as severe as a commentator on European medieval or Renaissance history overlooking Europe's complex social strata of serfs, peons, vassals, helots, and villeins and simply calling all of these individuals "slaves." Also ignored (or at least not widely acknowledged) is the fact that, because slavery was, in various forms, practiced throughout the world during this period, there actually was a slave trade bringing European and Asian slaves into both North and West Africa at this time.

While the topic of slavery is crucial to this era—and is virtually inexhaustible—it is not the focus of this volume. Instead, we have tried to present the full scope of African history and culture during this period. And it is our hope that in doing so we can help readers understand and appreciate the grandeur of the continent, its people, and its history.

TIME LINE (400-1513)

400-1400	Ga-Dangme people inhabit south- eastern area of present-day Ghana	c. 700	Soninke people found al-Ghaba, the twin city to Kumbi
	Hutu begin to migrate into area occupied by the Twa, around Lake Kivu	c. 700	After much resistance, the Berber people of North Africa begin to accept Islam
450	Jenne-Jeno becomes a major settle- ment		Kaniaga flourishes in the area of present-day Mali
c. 500	Taghaza, in central Sahara, becomes major point on gold and salt trade routes	c. 800	City of Zeila serves as a trading nexus between Aksum and Arabia
500	Byzantine emperor Justinian takes control of northern Africa		Songhai people found the city of Gao
500-1000	Bantu speakers displace indigenous Twa people in Rwanda. Migrations		Beja people begin to take control of Eritrea from Aksumites
	of Bantu-speaking peoples contin- ues through much of central Africa	c. 800-c. 1846	Sefuwa dynasty rules in Kanem and, later, Kanem-Bornu
541	Christian era begins in Nubia	850	Bornu is founded in the area of present-day Nigeria
c. 600	Aksumites relocate to Amhara and Shoa, in present-day northern Ethiopia		Ile-Ife is established in the south- western region of modern-day Nigeria
	Takedda, in present-day Mali, becomes the major trading center in western Sudan	900-1100	Audaghost flourishes as the terminus of trans-Saharan trade route
622	The prophet Muhammad flees from Mecca to Medina; the Hejira (Hijra)	900-1240	Ghana Empire flourishes
	marks the start of the Muslim calendar	900-1300	City of Sijilmasa flourishes as a trading center in Morocco
c. 650	Muslim Arabs invade northern Africa	c. 900–c. 1700	Tekrur kingdom flourishes in western Africa

915	The Indian Ocean city of Sofala, the oldest port in southern Africa, is founded	c. 1100	Tuaregs found a seasonal camp at Timbuktu
c. 916–1270	Zagwe dynasty rules in Ethiopia	c. 1100	Bamako, in Mali, becomes an important center of Islamic learning
950	Karanga people establish their kingdom in eastern Zimbabwe		The city-state of Kilwa is founded along the Indian Ocean
969	Fatimids take power in Egypt	1100-1200	Golden age of Gedi, a trading city in present-day Kenya, begins
	Cairo is founded	c. 1119–1159	Zagwe emperor Lalibela oversees
970	Mosque of al-Azhar is built in Cairo	C. 1117 1137	construction of rock churches in al- Roha (Adefa)
c. 1000	Akan peoples migrate toward the Guinea coast.	c. 1133	Tueroge under Chief Abil mile
	Guinea coast.	c. 1133	Tuaregs under Chief Akil rule Timbuktu
	Bagauda founds the Hausa state of	1147	TI D 1 41 1 1 .
	Kano.	1147	The Berber Almohad empire, inspired by Ibn Tumart and led by
	Legendary founding of Old Oyo by Prince Oranmiyan		al-Mumin, supplants the Almoravid Empire in the Maghrib and Spain
	Four trans-Saharan trade routes carry goods across Africa	c. 1150–1270	Jenne is founded near Jenne-Jeno
	Kangaba established in western		Kilwa becomes a major trading port on the East African coast
	Sudan; it becomes the foundation of		on the Last African Coast
	the Mali Empire		Sumanguru establishes the Kaniaga kingdom
1000-1200	Hausa states are established.	1200-1500	Tutsi people migrate, possibly from
	Mombasa founded by Arab merchants		the upper Nile Valley, into Hutu lands in present-day Burundi and Rwanda
	Mining of salt begins at Idjil in		Kwanda
	modern-day Mauritania.	c. 1221–1259	Dibbalemi rules as <i>mai</i> , or king, of Kanem-Bornu in West Africa
c. 1050	Barmandana brings Islam to Mali	1230	Sundiata comes to power in Mali
	Sanhaja Berbers found the	1230	-
	Almoravid empire; by 1150 it controlls the Maghrib and Muslim Spain	c. 1235–1250	Sundiata conquers Ghana Empire and founds Mali Empire
c. 1063	Tunka Manin rules in the Ghana Empire	1235–1400	Mandinka empire of Mali flourishes
	•	c. 1250	Great Zimbabwe is established in
c. 1075	Mapungubwe is founded in southern Africa		southern Africa; the Hill Complex and the Great Enclosure are built
c. 1085–1097	Mai Umme converts Kanem-Bornu to Islam	1250-1800	Gabu kingdom flourishes in West Africa

1270	Yekuno Amlak overthrows the Zagwe dynasty in Ethiopia	c. 1400	Kanem-Bornu enters a period of decline
1270-1700	Solomonic dynasty rules Ethiopia	c. 1400	Akan begin to develop organized states along the Guinea coast
1275–1400	Sabbatarians are in conflict with the state in Ethiopia		Bonny becomes an important Atlantic coast trading center
1285–1300	Mansa Sakura restores lost glory to Mali	c. 1400–1590	Songhai Empire flourishes in present-day eastern Mali and western
c. 1300	Husuni Kubwa Palace is built in present-day Tanzania; it is the largest building in sub-Saharan Africa at the time		Niger Jenne-Jeno is no longer a functioning city
	Tanga is established by Persian merchants as a trading port linking the interior of East Africa with lands as far away as China		The mines at Taghaza in the Sahara near Morocco become the main source of salt in West Africa
	Wolof people migrate into the area	1404, 1433	Chinese admiral Cheng-Ho voyages to Africa
	of present-day Senegal and Gambia and establish the Wolof Empire	1434	The first Portuguese explorers sail past Cape Bojador in West Africa
	Timbuktu in Mali flourishes as a center of the trans-Saharan gold and salt trade and as a Muslim cen-		and began to exploit the region, especially for African captives
	ter of learning	1441	Portuguese begin to enslave black Africans
1307–1337	Mansa Musa I reigns in Mali Kongo kingdom is formed	1443–1468	Tuaregs regain control of Timbuktu.
1314–1344	Emperor Amda Siyon expands Christian Ethiopia	1448	Portuguese build the Arguin trading fort off the West African coast
1324	Emperor Mansa Musa I of Mali begins his hajj to Mecca	1448–1450	Bornu becomes a major gold-producing state
1341–1360	Mansa Sulayman rules during	c. 1450–1470	Mwene Mutapa state founded in southern Africa
	height of Mali Empire's political and economic power	1450–1600	Lunda kingdom established in Central Africa
1349–1385	Sarki Yaji becomes the first Muslim Hausa king	1465	Sarki Muhammad Rumfa makes Islam the official religion of Kano
c. 1350–1400	Chwezi dynasty rules Kitara Complex in East Africa	1468	Sunni Ali captures Timbuktu for the Songhai Empire
	Buganda founded; it eventually becomes the most powerful kingdom in East Africa	c. 1475–1490	Sunni Ali expands the Sonhghai Empire

1473–1480	Ewuare the Great rules in the kingdom of Benin	1500	Queen Eleni dominates Ethiopian political and religious affairs
c. 1480	Portugese explorers land on the coast of the Kongo kingdom		Luo-speaking Bito clan founds Bunyoro-Kitara kingdom in East Africa
c. 1490	The Changamire empire, later the most powerful Central African kingdom until its fall c. 1830, is established	1502	Vasco da Gama establishes Portuguese presence in Mozambique and Sofala
	Ouagadougou becomes the capital of the Mossi states	c. 1505	Portugese take over Kilwa, the pre- eminent East African trading city for more than 300 years
	Nzinga Mbemba, ruler of the Kongo kingdom, converts to Christianity and takes the name of Afonso I	1513	Askia Muhammad Touré of Songhai captures all the Hausa States except Kano. Songhai Empire reaches its
1497–1498	Vasco da Gama of Portugal sails around the Cape of Good Hope, at the southern tip of Africa, on his way to India		fullest territorial extent



Aba A branch of the IBIBIO people and the city in present-day NIGERIA named after them. The Ibibio are the ninth-largest ethnic minority in Nigeria, and the members of the Aba branch share similar customs with the IGBO, one of Nigeria's ethnic majorities. The Aba are an agrarian people, but they are also known for their mastery of woodcarving. Their villages are organized around paternal lineages and individual spirits. Councils, made up of the heads of each household, dominate village life.

The city of Aba is located on the Aba River and was once a market town for the IGBO people. Excavations have suggested that the Igbo had settled in the area as early as the ninth century and remained active traders until the arrival of European explorers toward the end of the 15th century.

Abba Libanos One of 11 monolithic churches built in the 13th century at the city of al-Roha (later called LALIBELA) in the highlands of northern ETHIOPIA. The churches are clustered into two groups and are connected by elaborate underground tunnels and mazes. Along with Amanu'el (House of Emmanuel), Marqorewos (House of Mercurios), and GABREL-RUFA'EL (House of Gabriel), Abba Libanos is encircled by a 36-foot (11-m) trench and is partially detached from the volcanic tuff that surrounds it. Its four walls are freestanding and its roof is connected to a rock cliff.

King LALIBELA (c. 1119–1159) of the ZAGWE DYNASTY, for whom the city of al-Roha was renamed, is credited with commissioning these churches, which remain an archaeological wonder to this day. Tradition claims that it took Lalibela 24 years to build the 11 churches, although

most archaeologists agree that, on the basis of the immensity of the buildings and the meticulous nature of the workmanship, it had to have taken much longer.

According to legend, Maskal Kabra, Lalibela's queen, built the church as a monument to Lalibela, following his death. The legend states that she, with the help of angels, completed the church in only one night.

Abd Alla ibn Yasin (Abdallah ibn Yasin) (d. c. 1059) Founder of Almoravid reform movement of Islam

Abd Alla ibn Yasin, a Muslim scholar from the SAN-HAJA BERBERS of MOROCCO, was sent by a religious leader to bring ISLAM to the BERBERS of northern Africa. There he met resistance to his insistence on the strict observance of Islamic law, and around 1042 Yasin waged an unsuccessful attack on the Berbers. By about 1050, Abd Alla ibn Yasin retreated to a *ribat*, or "fortified place of seclusion," that lay to the south. Followers who learned of the *ribat* and followed him to it came to be known as *almurabitin*, meaning "the people of the fortress," or more commonly, ALMORAVIDS. Gaining strength as time passed, the Almoravids invaded Morocco around 1056.

Considered extreme by the Juddala Berbers, Abd Alla ibn Yasin later united these and other groups under Islam by declaring a Jihad, or holy war, against both the non-Muslim soninke of the Ghana empire and a group of Berber Muslims whom the Almoravids considered to be heretics. By the time he died, Abd Alla ibn Yasin had laid the groundwork for the Almoravid empire that eventually unified the Maghrib area under Islamic Berber rule

See also: ISLAM, INFLUENCE OF (Vols. II, III, IV, V).

Abd al-Mumin (Abd al-Mu'min Ibn 'Ali) (c. 1094–1163) Berber caliph and warrior as well as one of the great Almohad leaders of North Africa

In 1117 the young Abd al-Mumin heard the founder of the ALMOHAD movement, MUHAMMAD IBN TUMART (1080-1130), preach at Mellala. In keeping with Almohad doctrine, Tumart urged his followers to adhere to strict Islamic law and to profess their allegiance to the doctrine of the oneness of Allah. Al-Mumin was so taken with the Almohad faith that he joined Tumart on his journey to MARRAKECH. Al-Mumin continued to follow Tumart when, sometime later, Tumart declared himself the MAHDI (the divinely guided one) and asserted his opposition to the ALMORAVIDS. So loyal a follower was al-Mumin that he became Tumart's second in command after the death of Al-Bashir, Tumart's designated successor. Upon Tumart's death in 1130, al-Mumin became the Almohad leader and assumed the title of caliph.

As the new Mahdi, al-Mumin gathered an army and attacked the Almoravids and the Christian knights who served them. Al-Mumin's forces gradually extended the areas under Almohad control, winning a major victory, in 1145, near TLEMCEN, a town on the eastern edge of the Moroccan kingdom.

By 1147 al-Mumin had conquered Marrakech and killed the Almoravid citizens. Rather than abandon the city, which had become a symbol of Almoravid power and theology, al-Mumin destroyed its palaces and mosques so that he could transform the city into the capital and center of his new Berber empire.

For the next few years, al-Mumin continued conquests across North Africa, capturing the city of Constantine and its surrounding areas in 1151. Seven years later, al-Mumin conquered TUNISIA and Tripolitania. This made him one of the most powerful rulers in North Africa and brought Berber power in the Muslim world to its peak.

Al-Mumin restructured the governments of his conquests, replacing the traditional Berber clan system with a *makhzan* (central administration) modeled after similar Muslim governments in al-ANDALUS (southern Spain). To supplement government revenue, al-Mumin established a land registry. Until his death in 1163, al-Mumin used this income to rebuild mosques in his newly conquered cities. Abd al-Mumin was succeeded by his son, ABU YAQUB YUSUF.

See also: ISLAM, INFLUENCE OF (Vol. II).

Abdullahi Burja (r. 1438–1452) Ruler of the Hausa kingdom of Kano

Abdullahi Burja ruled the Muslim kingdom of Kano, in what is now Nigeria, and was known for establishing trade relations with Bornu, a Kanuri kingdom south and west of Lake Chad. Kano had become a tributary state of

Bornu during the reign of Abdullahi Burja's predecessor, Sarki DAUDA (1421–1438).

See also: Hausa States (Vols. II, III); KANEM-BORNU (Vols. II, III, IV).

Abu al-Hasan Ali (Ali al-Hasan) (1297–1351) *Sultan of Morocco*

Abu al-Hasan Ali became king of MOROCCO after the death of this father, Abu Said. As king, he led armies into battle in al-ANDALUS (present-day southern Spain) and ALGERIA, winning important victories at Algeciras and Gibraltar, in 1333, and at TLEMCEN, in 1337. Ultimately, however, he was forced to retreat from al-Andalus, at which time he turned his attention to TUNISIA, where he extended his control by marrying the daughter of an important Tunisian ruler, ABU BAKR (r. 1274-1285). Abu al-Hasan managed to take more lands in Tunisia, including the city of TUNIS in 1347. But he soon suffered a major defeat at Kairouan at the hands of Tunisian forces. After this, Abu al-Hasan returned to Algeria, trying to maintain his rule. In 1351, however, he was forced to abdicate the throne in favor of his son, Abu Inan, and died soon thereafter.

See also: MARINIDS (Vol. II).

Further reading: Maya Shatzmiller, *The Berbers and the Islamic State: The Marinid Experience in pre-Protectorate Morocco* (Princeton, N.J.: Markus Wiener Publishers, 2000).

Abu Bakr (r. 1274–1285) Grandson of Sundiata and ruler of the Mali Empire

The great ruler of the MALI EMPIRE, SUNDIATA (r. c. 1235–1255) was succeeded by his son, Mansa Uli, who died in 1270. A dynastic struggle ensued, with the primary candidates for the throne being Sundiata's sons Mansas Wati and Karifa, and his grandson, Abu Bakr. Eventually, both Wali and Karifa came to the throne, but neither proved to be either an effective or a long-term ruler. Ultimately, Abu Bakr assumed power, ruling until the throne was seized by SAKURA (r. c. 1285–1300). One of Sundiata's generals, Sakura went on to restore the empire to its former strength and prosperity.

Abu Salih (I) (eighth century) *Turkish-born governor of Egypt*

Appointed governor of EGYPT during the Abbasid period of Muslim rulers (c. 750–945), Abu Salih reported back to the caliphate in Baghdad. While the Abbassid caliphs turned their attention to the east and incorporated many non-Arab elements into the Islamic empire, Abu Salih and other Abbassid governors of Egypt set about emphasizing both law and order and

commercial and intellectual progress. Individual freedoms were restricted by new laws dictating ways of living, behaving, and dressing. (Doors were left open, for example, since people caught stealing were summarily executed.) At the same time, the Egyptian rulers of the Abbassid period, like those elsewhere, encouraged the study of MEDICINE, mathematics, and astronomy. Eventually, however, the introduction of non-Arab and even non-Muslim elements into the empire's armies led to a general weakening of the authority of the caliphate. In Egypt, this led to the rise of the MAMLUKS, who eventually seized power.

Abu Salih (II) (Abu el Marakim) (13th century) *Armenian author and historian*

Although he was not a firsthand witness to the events he recorded, Abu Salih used existing documents to compile one of the few comprehensive texts of early North Africa history. His writings on Nubia, ETHIOPIA, and the ZAGWE DYNASTY provided the foundation for much of our present-day understanding of these regions.

Abu Yaqub Yusuf (Yusuf I) (r. 1163–1184) Berber caliph of the Almohad dynasty and son of Almohad founder Abd al-Mumin

In 1147 the ALMOHADS, who held a belief in the unity of God, succeeded the ALMORAVID dynasty, which controlled most of the MAGHRIB (northwestern Africa) and al-ANDALUS (southern Spain). Yusuf was appointed governor of al-Andalus in 1156 and succeeded his father, ABD ALMUMIN (c. 1094–1163) as the Almohad caliph in 1163. By 1172 he had crushed the few Almoravid strongholds in al-Andalus that had managed to survive al-Mumin's reign. The Almohad conquest of the rest of Muslim Spain soon followed.

Intellectual activities thrived under Yusuf's leadership, and he supported the study of ART and SCIENCE. The renowned Muslim philosopher Ibn Tufail (d. 1185) introduced Yusuf to his student Averroës (Ibn Rushd) (1126–1198). So impressed was Yusuf with Averroës, that he elected him chief judge and physician. With Yusuf's help Averroës completed his celebrated commentaries on Aristotle (384–322 BCE).

Despite Yusuf's military achievements, he often had to deal with the opposition of MASMUDA chiefs, who resented the fact that al-Mumin had selected his son instead of their choice, Abu Hafs Umar (d. c. 1175), to be

the next caliph. Yusuf's son, Abu Yusuf YAQUB AL-MANSUR (c. 1160–1199) led the caliphate upon his father's death in 1184.

See also: BERBERS (Vols. I, II, III, IV, V).

Accra West African coastal city located on the Gulf of Guinea. As early as the 13th century, GA-DANGME people settled in the region after traveling down the VOLTA RIVER. Sitting on a high plateau rising approximately 40 feet (12 m) above sea level, Accra became a major settlement during the 15th century. In the 1480s, Portuguese merchants arrived in the area and began trading with its Ga-Dangme inhabitants. Accra has since become the largest city and capital of the present-day country of GHANA.

See also: ACCRA (Vols. III, IV, V); PORTUGAL AND AFRICA (Vol. III).

Acholi (Shuli, Gang, Acoli) People of UGANDA and the region named after them; the Acholi also occupied parts of the modern-day Republic of the SUDAN. Located on a plateau, Acholi comprises nearly 11,000 square miles (28,490 sq km) of lightly wooded grasslands. The numerous rivers that divide the grasslands provide essential water in an otherwise dry climate. The Acholi peoples speak a language from the Nilo-Saharan family.

Information about the Acholi people prior to the 17th century is sparse. Their ancestors may have arrived as early as the 11th century, when the area's historically wet climate became dry enough to support AGRICULTURE. Riverbanks were natural settlement sites because they offered fish, rich farmland, a variety of native trees, and protection from invaders. The early Acholi may have faced devastating periods of famine because of the inconsistent rainfall in the area. Their region receives most of its rain from April to October, followed by a harsh dry season.

The ancestors of the modern Acholi were a mix of central Sudanic, eastern Nilotic, and western Nilotic LUO peoples. Each group retained its own language and established separate communities throughout the Acholi region. Evidence of early farming throughout eastern and central Sudan indicates that the central Sudanic speakers, some of the earliest of eastern farmers, probably settled in Acholi around the second or first century BCE. Eastern Nilotic speakers migrated to Acholi between 1000 and 1600, pushing the central Sudanic people further west. A limited number of Luo-speaking people probably arrived in Acholi in the early 15th century, settling on the outskirts of the region. These three groups of people settled into small communities throughout Acholi. While these peoples were politically and geographically independent of one another, the communities shared many economic and social practices. Collectively they became known as

the Acholi. Early Acholi settlers were farmers, growing millet, sesame, sorghum, bulrush millet, and vegetables.

The crops cultivated by the early Acholi, particularly eleusine millet (used for FOOD and for making beer), are still staples for the many Acholi who live in the region today.

.....

The Acholi relied on two types of IRON hoes to work the land—a straight stake and an angled stick. The central Sudanic speakers, who were known as early iron-workers, probably introduced iron tools to the region. Without these implements farming the savanna would have been nearly impossible for the early Acholi. Cultivation required intensive LABOR, and Acholi men did most of the farming in small groups that worked large plots of land. The men would also do the fishing and hunting, relying on local wild game. Women gathered firewood, picked wild fruits and vegetables, prepared food, made beer, and cared for the children.

Early Acholi villages were small, lineage-based communities dominated by the senior paternal male. However, marriages were always conducted outside the lineage. Dowries given to the bride's family reinforced the paternal structure of the village. Evidence suggests that the Acholi had no formal political structure until the 17th century, when chiefdoms were introduced.

See also: Lineage (Vol. I); NILO-SAHARAN LANGUAGES (Vol. I).

Further reading: Ronald R. Atkinson, *The Roots of Ethnicity: The Origins of the Acholi of Uganda before* 1800 (Philadelphia: University of Pennsylvania Press, 1994).

Adal Eastern lowlands of ETHIOPIA bordered by Shoa, ZEILA, the Awash Basin, and Ifat, on the Harer Plateau. Recognized as an important trade center, the region was originally populated by agriculturists and nomadic cattle herders. Later, during the second millennium, it grew into a defined state inhabited by Muslim traders who controlled the trade routes leading from the port of Zeila to Ethiopia's central regions. By the early 14th century it had become an independent kingdom led by members of the Walashma dynasty who had rebelled against the leaders of HARER.

Ethiopian rulers had never been able to resurrect the level of trade experienced during the rule of AKSUM. It appears, however, that resumption of trade was a critical task for successive generations of Solomonic rulers aligned with the Ethiopian Orthodox Church. Their lack of success has been attributed to their decision to exercise indirect con-

trol rather than permanent occupation of rebellious Muslim-held territories. Therefore, the Walashma, the founding members of an Islamic dynasty created in the 12th to 13th centuries, continued to grow, moving from DAMOT to Shoa, then to Ifat, and ultimately to Adal. This resulted in a succession of raids, and border skirmishes that lasted from the 14th to 16th centuries.

By the 15th century Adal leadership had won many religious converts, which led to the establishment of a standing army made up of both SOMALI soldiers and AFAR cavalrymen. Under the leadership of Ahmad GRAÑ (c. 1506–1543), whose militant strategies were sanctioned by his belief in ISLAM, these troops engaged in battles with the forces of the Christian Ethiopian Empire. These conflicts lasted until 1445, when the Muslim army was routed by Ethiopia's noted emperor and military leader ZARA YAKOB (r. 1434–1468). Despite Zara Yakob's pursuing Adal forces as far as the Awash River, Adal continued to cause problems for Ethiopia for several more decades. During the reign of the Baeda Maryam (r. 1468-1478), for example, two of that Ethiopian leader's trusted generals were reportedly killed in Adal when they attempted to discourage a planned attack against Christian regions.

The matter was left unresolved by Maryam's death, and rulers of Adal attempted to create a new capital city near Dakar in the Ethiopian Lowlands. An ill-advised raid by Ethiopian emperor Eskender (r. 1478–1494), the son and royal heir of Baeda Maryam, led to the destruction of this capital city in 1478. A counter raid led by Sultan Shams al-Din ibn Muhammad (r. 1472–1487) immediately followed, resulting in the death or imprisonment of most of Eskender's army. Chronicles written about the young emperor's miraculous escape credited holy intervention and led to his building a church known as Debra Meshwa'e to commemorate the sacrifice of his men.

See also: ADAL (Vol. III); ADEN, GULF OF (Vol. II); CHRISTIANITY, INFLUENCE OF (Vols. II, III, IV, V).

Further reading: Richard Pankhurst, *The Ethiopian Borderlands* (Lawrenceville N.J.: The Red Sea Press, 1997); Harold G. Marcus, *A History of Ethiopia* (Berkeley, Calif: University of California Press, 2002).

Adefa See Lalibela, Town of.

Aden, Gulf of Body of water located between the Arabian coast and the Horn of Africa. The coastal region of the Gulf of Aden is known to be one of the earliest areas of Arab settlement in northeastern Africa. Even though the coastal peoples continued to follow their traditional religions into the 10th century, ISLAM probably was established in the gulf region as early as the eighth century. Little is known about the African peoples who migrated to the coast of the Gulf of Aden before Arab settlement oc-

curred, but it is thought that they spoke various dialects of the Eastern Cushitic languages. They may have been ancestors of the SOMALI peoples.

The most important port city on the Gulf of Aden was ZEILA (modern Saylac), located in the far northwestern area of present-day somalia. By the ninth century Zeila had become an important Arab community for trade between ETHIOPIA and Arabia. CARAVAN ROUTES linked Zeila with the Ethiopian kingdoms of the region, including Shoa and Amhara. Traders exchanged IVORY, hides, incense, and captives from Ethiopia and its trading partners in the interior for metal products and CLOTH AND TEXTILES from the Arabian Peninsula.

See also: Amhara (Vols. I, III, IV); Arab coastal trade (Vols. I, II); red sea trade (Vol. II).

Adulis (modern Zula) Important port city of the kingdom of AKSUM. The Aksumite kingdom reached the height of its influence from the fourth to the sixth centuries, but Adulis remained an important trade center well into the eighth century. Strategically located in the northeastern region of the Ethiopian Highlands, Adulis became the center of a network of trade routes emerging from the interior regions of the continent.

The fertile land in Adulis and the surrounding Aksumite kingdom was well suited for an agrarian ECONOMY. Its location, agricultural success, and diverse population that included Semitic immigrants from southern Arabia enabled the kingdom to grow rapidly after it was founded in the first century CE. A complex social system soon emerged that centered on a monarchy supported by three classes of citizens: the elite, the middle class, and the peasant class.

As a result of the thriving commercial activity in trading centers like Adulis, Aksum became the first African kingdom to mint coins of GOLD, silver, and COPPER.

Adulis's trade contacts extended from Rome to southern Arabia, and into SOMALI territory, Meroë, and India. IVORY, gold, emeralds, hippopotamus teeth, rhinoceros horn, animal hides, tortoiseshell, obsidian, and live animals were the chief exports. Imported goods consisted of metal, glass, and ceramic wares, cloth, wine, sugar cane, vegetable oils, and spices. The trade in human captives also played a significant part in Adulis's prosperity, with captives arriving from the Nile Valley, Mediterranean countries, the Horn of Africa, and the East African coast. Put up for sale in a carefully supervised market, the captives were shipped across the Red Sea to the

Arabian Peninsula. Late in the sixth century the military activities of Sassinian Persians disrupted Adulis's RED SEA TRADE, leading to a decline of Aksumite influence and, therefore, Adulis's trading influence.

See also: Arab coastal trade (Vols. I, II); eritrea (Vol. II).

Afar (Denkel, Danakil, Adalis) Ethnic group primarily inhabiting the arid coast and hinterland of the eastern Danakil province in ETHIOPIA, as well as most of ERITREA; also the language these people speak. The Afar have been described as sedentary pastoralists, and their history dates back to the prehistoric era. Their early settlements were established in close proximity to the region's limited sources of water. Over time, as their numbers increased from small, segmented groups to chiefdoms, diminishing water supplies led the Afar to repeatedly clash with neighboring SOMALI clans.

For much of the history of Ethiopia, the Afar remained beyond the sphere of Christian culture and influence. This was due to the independence they attained as suppliers of rock salt shaped into bars. Known as *amoles*, these rock salt bars were so valuable a commodity that they were often used as currency and in exchange for GOLD. Another important factor in the Afar's independence was their geographical distance from Ethiopia's seat of government.

The Afar eventually became embroiled in Christian-Muslim conflicts during the 14th century. At that time large segments of the population were organized under the central rule of Islamic sultans based in ADAL. Some Afar men, however, became a crucial part of the cavalry recruited by the Christian Ethiopian emperor AMDA SIYON (r. 1314–1344). In 1329 a Muslim-led combined army of Afar and Somali troops launched three successive assaults on Amda Siyon's forces, all of which failed. The Afar-Somali troops subsequently retreated to their region, where they were pursued and eventually conquered by Amda Siyon and his army.

See also: AFAR (Vols. I, III); SALT TRADE (Vol. II).

Further reading: Harold G. Marcus, A History of Ethiopia (Berkeley: University of California Press, 1994).

Agaw (Agau, Agew) An early Cushitic-speaking people who lived in parts of present-day ETHIOPIA and ERITREA. As the original inhabitants of the region, the Agaw are considered the ancestors of modern Ethiopians, along with the Amhara and Tigray. Their language, also called Agaw, contributed to the development of the AMHARIC language. Historically the Agaw were a distinct group of people living in the Amhara, Gojjam, and Shoa regions. After centuries of intermarrying with local people, the true Agaw largely disappeared (although a small group

still lives in Ethiopia today). Groups that trace their heritage to the Agaw people include the Aweya, Kemant, Kayla, Quarra, Kamta, Kharmir, and Bogos.

Historically the Agaw were small-scale agriculturalists who had little political influence over ancient Ethiopia until the early 12th century. Previously, the ancient Ethiopian kingdom of AKSUM had dominated RED SEA TRADE, but by the early ninth century the Aksumites, pressured by BEJA conquests from the north, were forced to migrate south into Agaw territory. These Orthodox Christians subdued the Agaw people, established military settlements, and implemented a feudal social order.

The Agaw were slow to integrate with the Aksumites, rebelling against Aksum during the 10th and 11th centuries. Aksum eventually quelled the Agaw insurgence, but its monarchy emerged from the conflict weakened. The waning of Aksumite power and the integration of the Agaw into the greater Ethiopian state continued. Between the 11th and 12th centuries the Agaw gained control of the Ethiopian royal line. Around 1137 Agaw monarchs known as the ZAGWE DYNASTY established a new Ethiopian capital at al-Roha (or Adefa), later known as the town of LALIBELA.

With a decline in Red Sea trade, Ethiopia became isolated from coastal ARABS as well as from inland trading groups. Ties with Egyptians, to the north, also were mostly severed. The Agaw did maintain ties with the Egyptian Church, though. Following the death of LALI-BELA (r. c. 1119-1159), considered the greatest of the Agaw rulers, the Zagwe dynasty faced a period of gradual decline. Lalibela's nephew, Na'akuto Le'ab (r. c. 1159-1207), had to abdicate the throne when Lalibela's descendant, YITBAREK (r. c. 1207-1247), defeated him. This shift in power weakened the Zagwe dynasty, as did regional opposition from Tigray, Amhara, and Shoa; opposition within the Christian church caused further turmoil. In 1270 the Agaw were overthrown by YEKUNO AMLAK (r. c. 1270-1285), a claimant to the SOLOMONIC DYNASTY of Ethiopian rulers.

According to one legend, Yekuno Amlak murdered Yitbarek in a church in which Yitbarek sought refuge. Yekuno Amlak then proclaimed himself the emperor of Ethiopia, and, as a descendant of Solomon, the restorer of the "rightful" Solomonic rule. The Solomonic dynasty maintained the throne from 1270 until the country became a republic in 1974.

See also: AGAW (Vol. I); AMHARA (Vols. I, III, IV); GOJJAM (Vol. III); SHOA (Vols. III, IV).

Further reading: Harold G. Marcus, A History of Ethiopia (Berkeley, Calif.: University of California Press, 1994).

Agbor IGBO settlement located in southeastern NIGERIA. Little is known about the history of Agbor, although it is thought that its earliest inhabitants may have come from EDO territory to the west and settled in the region between 4,000 and 5,000 years ago. By the end of the 13th century Agbor was a collection of about 20 clans that were led by a chief and subsisted mostly through AGRICULTURE. By the beginning of the 16th century Agbor was part of a complex, MARKETPLACE economy that traded handicrafts, cloth, and beads with other Igbo villages.

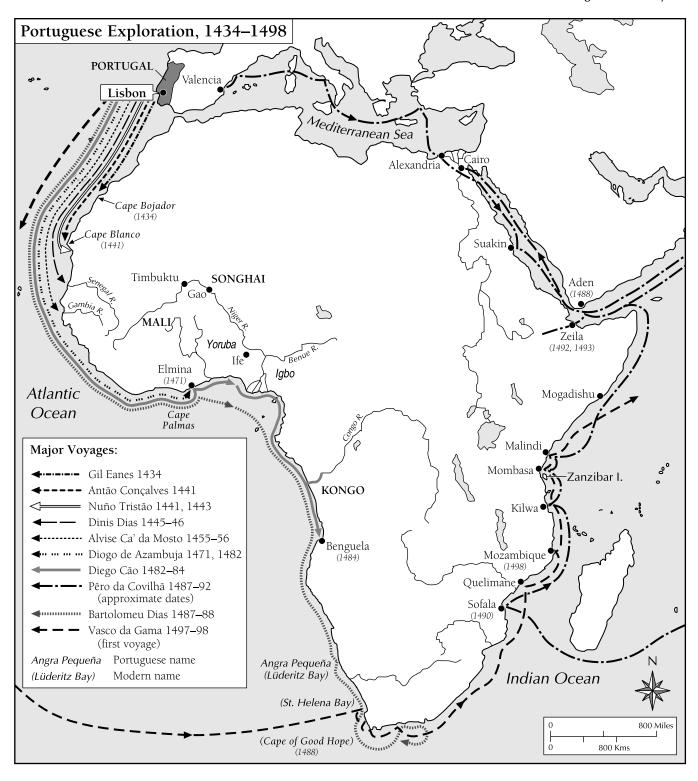
See also: AGBOR (Vol. I).

Age of Discovery Period during which European nations launched expeditions in search of riches and territories beyond their immediate boundaries in continental Europe. During the 15th and 16th centuries, many European nations, beginning with Portugal, took part in these voyages, some of which were aimed at securing trade routes to the riches of either the Far East or Africa and some of which sought to explore the newly found lands of the Americas.

The initial phases of the Age of Discovery were fueled by the lucrative trade, in spices and other goods, that had developed between Europe and the Far East during the Renaissance. For many years this trade was dominated by such powerful, seagoing Italian city-states as Venice and Genoa. By the early years of the 15th century, however, other nations, most notably Portugal, began to look for ways to share in the riches offered by this trade. Also providing motivation to the Portuguese was their military victory at Ceuta, in MOROCCO, which by 1414 had made Portugal's leaders aware of the profits to be made in African trade. As a result the Portuguese, under the leadership of Prince HENRY THE NAVIGATOR (1394-1460), initiated a number of important voyages that greatly extended European knowledge of the world at large.

Early Portuguese Voyages of Discovery

- 1433 Gil Eannes sails around Cape Bojador, the "point of no return" for many early sailors.
- 1435 Gil Eannes finds evidence of human habitation in an area located 50 leagues (150 miles/241 km) south of Cape Bojador.
- 1436 Portuguese reach Río de Oro.
- 1441 Portuguese reach Cape Blanco, bringing two indigenous Africans back to Europe.
- 1445 Dinis Dias sails around Cape Verde.



These Portuguese explorations began as relatively short voyages that grew in size and scope until they ultimately disproved most of the misconceptions Europeans had about everything from the distance to the Far East to the supposedly boiling temperature of the sea to the south. By 1418 the Portuguese had established forts, including the well-known Elmina, along the African coast, and by the 1440s they had initiated what became the trade in African captives.

These voyages continued after the death of Prince Henry and culminated in 1484 with the expedition of Bartolomeu Dias (d. c. 1500) expedition around the CAPE

8 agriculture

OF GOOD HOPE and the successful round-trip journey of Vasco da GAMA (c. 1460–1524) to Calcutta, India. These 15th century voyages set the stage for the more extensive Portuguese explorations and settlements that followed in the next century.

For many years, European sailors were faced with a major obstacle to any long-range journeys. Their ships, which were equipped with square sails, performed well in fair weather. They sailed poorly, however, in bad weather and northward winds—precisely the kind of weather they would encounter when traveling back to Europe from a long voyage to the Far East.

The Portuguese eventually solved the problem with a new type of ship, called the caravel, created especially for these long-distance voyages. Small in size and light in weight, the caravel was fast. It also had three masts, each carrying a triangular, or lateen, sail. These sails, although not as effective in fair weather, were ideal for the winds and conditions that prevailed on the voyages home to Europe. So, by sacrificing some speed on the outbound journey, the caravels made it possible for Portuguese sailors to return home safely.

Although Spanish leaders were committed to their efforts to drive the last remnants of Moorish power from their country, they too saw the value in seeking direct trade routes to the East. Unable to afford the more extensive explorations of the Portuguese, however, in 1492, Spain ultimately dispatched Christopher Columbus in quest of a shorter, western route to the Far East. Columbus did not find that route, but he did open the way to the Americas. With Columbus's voyages Spain joined in the hunt for new routes and new lands to exploit, and by the early 16th century the English, French, and Dutch followed suit.

See also: PORTUGAL AND AFRICA (Vols. III, IV, V); SHIPBUILDING (Vol. II); SPAIN AND AFRICA (Vols. III, IV, V).

Further reading: Carl Hanson, *Atlantic Emporium: Portugal and the Wider World*, 1147–1497 (New Orleans: University Press of the South, 2001).

agriculture Farming was the primary economic activity of most African peoples during the sixth through 15th centuries. Crops were principally grown for FOOD, and they were primarily the crops that had developed in Africa, such as sorghum, millet, cowpeas, teff, *enset*,

rice, and yams. In North Africa, on the other hand, farmers grew crops that included wheat, barley, and olives, all of which originated outside the continent but that had all become well established long before the fifth century. These crops remain widely cultivated today. In addition Africans grew crops such as COTTON and flax, which were cultivated for their fibers for use in the production of CLOTH AND TEXTILES. Raising livestock also was an important part of agriculture. DOMESTICATED ANIMALS included cattle, sheep, goats, camels, and fowl, again depending on the region of the continent. Agricultural patterns varied. Some people engaged almost exclusively in growing crops, and some were strictly herders. Other engaged in both growing crops and raising livestock.

The Banana, an important new crop to Africa that originated in Southeast Asia, made its appearance on the continent during the second half of the first millennium and quickly spread across the tropical regions. In some areas it even replaced yams as the staple food, while in other areas it enabled farming to become established for the first time. Another important development was the further spread of agriculture in sub-equatorial Africa in connection with the Bantu expansion. To a considerable extent this was a filling-in process and an expansion of nodules of agriculture that had been established by the fifth century. Overall, the history of agriculture in the 1000 years from the sixth through 15th centuries was largely one of already-established agricultural patterns and practices.

See also: AGRICULTURE (Vols. I, III, IV, V); FARMING TECHNIQUES (Vol. I); MILLET (Vol. I); PASTORALISM (Vols. I, IV); SORGHUM (Vol. I).

Aïr Massif Mountain range located in present-day NIGER, long associated with the Tuareg ethnic group. With its tallest peak reaching 6,628 feet (2,020 m), the mountains of the Air Massif rise up in central Niger and stretch northwest toward present-day ALGERIA.

The French word *massif* translates as "massive" or "solid."

The mountains, oases, valleys (known as *koris*), and surrounding areas that make up the Air Massif region have been inhabited mostly by the pastoral Tuareg peoples from about the 14th century onwards. With their original kingdom of TAKEDDA located to the west of Aïr, the TUAREGS dominated the region by controlling the local TRANS-SAHARAN TRADE ROUTES and COPPER MINES. The

copper trade was an especially lucrative business during this time, as copper was a common medium of exchange used throughout western Africa.

During the 15th century the Tuaregs conquered the trading city of Agades, located on the southern end of the Aïr Massif, and made the city the seat of their new kingdom. From Agades the Tuaregs held sway over CARAVAN ROUTES, along which commodities such as salt and GOLD were traded.

In 1496 the SONGHAI leader Askia MUHAMMAD TOURÉ (r. 1493–1528) displaced Tuaregs living around a large Aïr oasis and established a Songhai settlement. Even though the Songhai Empire later conquered regions around the Aïr Massif, including the city of Agades, Tuaregs continued to lay claim to the mountainous region and still remain in the area to the present day.

See also: AGADES (Vol. III); AÏR MASSIF (Vol. III).

Aja (**Adja**) Subgroup of the EWE group that established several powerful kingdoms, including DAHOMEY. Known for their expert ironwork, the Aja also engaged extensively in trade with the HAUSA STATES and the SONGHAI of the Niger River valley.

See also: AJA (Vol. III).

Akan People, region, and language of West Africa. The Akan speak numerous Akan languages, all of which belong to the Niger-Congo language family. The early Akan were agriculturalists. They lived in villages dominated by matrilineal clans headed by a senior male. The members of each clan traced their lineage to a common female ancestor. The head of each clan was responsible for maintaining peace in his clan and for connecting the earthly realm to the spiritual world. The early ancestors of the Akan migrated to the Guinea Coast over a period of several hundred years, beginning about the 11th century.

Oral tradition says that the progenitors of the Akan were called the Nta (or Ntafo). These ancestors probably came from the north, but the various subgroups of the Akan do not agree on the exact location. Some groups, like the Akan residents of the present-day city of Hani, have origin myths that say that their descendants fell from heaven or emerged from a crack in the earth near Asantemansano.

Why the Akan came to the Guinea Coast is largely unknown. Most groups believe that they were forced to leave their homeland after an invasion, possibly by FU-

LANI pastoralists. Others speculate that the Akan may have originally lived on the outskirts of the Ghana empire but left in the 11th century, when ISLAM spread through the region. A refusal to accept the new religion would have reduced the social position of the Akan in the region.

The majority of the early Akan peoples probably migrated in three phases. The first wave consisted of the Guan, followed by ancestors of the FANTE, and then by Twi-speaking people. The early Akan states founded by these peoples were established by the end of the 15th century. Akan traders established routes between neighboring villages and eventually formed a conglomerate of powerful states. Their kings pushed the Akan to the forefront of the GOLD trade. Indeed, when Europeans landed on the Guinea coast in the 15th century, the Akan were already established as successful traders.

Traditional Akan religion was centered on the worship of one god, Onyame, who created the earth and heavens, but each lineage also recognized lesser gods and ancestral spirits.

See also: AKAN (Vols. I, III, IV); AKAN GOLD WEIGHTS (Vol. I); AKOFENA (Vol. II); ASHANTI (Vol. II); ASHANTI EMPIRE (Vols. III, IV); BANDA (Vols. II, III); BONO (Vols. II, III)

Further reading: Ivor Wilks, Forests of Gold: Essays on the Akan and the Kingdom of Asante (Athens, Ohio: Ohio University Press, 1993).

Akil, Chief (r. 1433–1468) Tuareg ruler of Timbuktu

The TUAREGS, descendants of the BERBERS, lived in the region between the trading city of WALATA and the Niger Bend, in the western SUDAN. They founded TIMBUKTU as a seasonal camp in the early 12th century.

According to tradition, Timbuktu was named after an old woman who looked after the camp while the Tuaregs were traveling in the Sahara. Her name was Tomboutou, Timbuktu, or Buctoo, meaning "mother with a large navel."

During the 14th century, Timbuktu fell under the control of the MALI EMPIRE, and it soon became an important nexus for the trans-Saharan GOLD and SALT TRADES. As part of the Mali Empire, it also became an important center for Muslim learning and culture. In 1433, however, the city was recaptured by the Tuaregs under Chief Akil. Although Akil ruled Timbuktu from the desert, rather than from within the city itself, his conquest cost the Mali Empire control over important

TRANS-SAHARAN TRADE ROUTES and helped contribute to the empire's eventual decline.

According to tradition, toward the end of the 15th century, Muslims of Timbuktu asked their SONGHAI neighbors for assistance in overthrowing Akil. With the assistance of Timbuktu's Muslims, the Songhai army, led by Sunni ALI (r. c. 1464–1492) conquered the city without a struggle, taking control of it in 1468. To the dismay of Timbuktu's residents, however, Sunni Ali proved to be an even more ruthless and oppressive ruler than Chief Akil, and one they were unable to so easily overthrow.

akofena A short sword used by AKAN people during ritual and political ceremonies. The Akan began to develop organized states along the GUINEA coast as early as 1400, and the *akofena* became the symbol associated with state authority.

The *akofena* was used in the oath-taking ceremonies of Akan kings and their subjects as well as on diplomatic missions. The purpose of the mission was designated by a symbol emblazoned on the knife's sheath. The *akofena* appears often as a symbol in Akan culture. Represented by a pair of crossed swords, it signifies state authority and the legitimacy of a ruler.

Aksum Kingdom and capital city in ancient ETHIOPIA that dominated RED SEA TRADE from the third to seventh centuries. The Aksumite kingdom reached the height of its power in the middle of the fourth century, under King Ezana (r. c. 320–350 CE). Ezana is remembered as the first Aksumite king to be converted to CHRISTIANITY. He later declared Christianity the official RELIGION of Aksum, in part to solidify relations with Constantine, the Christian emperor of Rome, who controlled trade throughout the Hellenic Empire. Several centuries after Ezana, Aksum aligned itself with the Egyptian Christian Church, but this alliance did not spare the kingdom from a decline in power that began when the Roman Empire began to crumble in the fifth century.

In the seventh century Muslim conquests of EGYPT and North Africa cut off Aksum from its trading partners. When the important trade center of ADULIS fell, the Aksumites were forced to abandon their trading lifestyle. Pressured by BEJA attacks from the north, they migrated south and settled in the Amhara and Shoa regions. There they met resistance from the AGAW, Cushitic-speaking people present in Africa from ancient times. The Aksumites gradually lost their power, and the Agaw became the new rulers of Ethiopia, probably as early as the 10th century, initiating the ZAGWE DYNASTY.

See also: AKSUM (Vol. I).

Further reading: Harold G. Marcus, A History of Ethiopia (Berkeley: University of California Press, 2002).

Akure Major YORUBA city in what is now NIGERIA. Although several versions exist, the most common account of Akure's early history traces its origins to ILE-IFE, a city probably founded during the 11th century (although perhaps as early as the ninth century). According to traditional sources the first Ife king, Asodeboyede, was given the title of *ajapada*, and it was under Asodeboyede's descendants that Akure was established. During a journey to the kingdom of BENIN, the seventh *ajapada*, Owa Atakunmasa, stopped in Akure and fathered a child. This boy, Ogunja, became the first ruler of Akure. Upon taking the throne, Ogunja was renamed Deji, which became the honorary title taken by all subsequent Akure kings.

Akure soon developed into the primary center for Benin trade. IRON casting, particularly of weaponry and tools, was an important aspect of Akure life. An annual festival in honor of Ogun, the iron god, is still held in the city today. Aside from trade, AGRICULTURE was an important means of subsistence for the people, and products included yams, cassava, corn, bananas, palm oil, okra, and pumpkins.

See also: OGUN (Vol. I).

Akyem AKAN people who are concentrated along the Guinea Coast, particularly in present-day GHANA and TOGO. The Akyem speak Twi, a language of the Niger-Congo family. The Abuakwa, Bosume, and Kotoku peoples are all members of the Akyem group. With their Akan relatives, the Akyem migrated to their present location beginning in the 11th century. By the 15th century they had established several cohesive, powerful states that thrived on AGRICULTURE and trade.

Akyem elders were elected to village councils and served as custodians of the sacred lineage stools. These stools were an important part of Akyem society, representing a symbolic link between the human and spiritual realms.

Akyem social order was established by hierarchical clans that were organized into compact villages ruled by a chief. The importance of clan ties was underscored by the traditional religious beliefs of the Akyem, which centered on ancestor worship.

See also: AKYEM (Vol. III); ANCESTOR WORSHIP (Vol. I); CLAN (Vol. I); LINEAGE (Vol. I); STOOL, ROYAL (Vol. II).

alafin Traditional YORUBA title of the ruler of the OYO KINGDOM. According to Yoruba mythology, the first alafin

was Oranmiyan, who supposedly was the grandson of Oyo's founder, ODUDUWA. Traditionally, the alafin was selected with the assistance of obas (chiefs) and the OYO MESI, or ruling council.

The alafin's power, though great, was not absolute, and he could be deposed by the people. The exact mechanism for this is unclear, with some traditions stating that an alafin was informed of his fate by the delivery of an empty calabash or parrot's eggs, and others claiming that the prime minister, or basorum, of the Oyo mesi informed the deposed alafin with the words, "The gods reject you, the people reject you, the earth rejects you." At this point, the rejected leader was obliged to commit suicide.

The mechanism for succession to the throne is equally unclear. According to some traditions, when an alafin died, his eldest son, known as the aremo, was obliged to commit suicide. The Oyo mesi then chose a new alafin from a group of royal candidates. Other traditions assert that it was a member of the Oyo mesi, not the king's son, who committed suicide as a way to encourage the Oyo mesi to hesitate before making a decision.

See also: OYO EMPIRE (Vol. III).

Algeria Country in North Africa about 919,600 square miles (2,381,800 sq km) in size, bordering the MEDITER-RANEAN SEA to the north, the present-day countries of NIGER and the Republic of MALI to the south, MAURITANIA and WESTERN SAHARA to the west. TUNISIA and LIBYA to the east, and MOROCCO to the northwest. Over the course of its long and storied history, Algeria has fallen under the rule of various peoples, from the Phoenicians to the Romans to the ARABS.

From around the first century BCE to the fifth century CE, Algeria was controlled by the Roman Empire. With the decline of Rome, though, Algeria fell into the hands of the Vandals, a Germanic people. They, in turn, were overthrown in the sixth century by the Byzantine emperor Justinian (r. 527-565), who sought to restore the Roman Empire to its past glory. Justinian's dreams of a restored and revitalized Roman Empire, however, foundered not long after the establishment of ISLAM, as Muslim ARABS conquered Algeria in the seventh century. The Arabs had a profound influence on Algeria and its native BERBERS, many of whom married Arabs. Many Berbers also adopted Islam as their RELIGION and ARABIC as their language.

Some Berbers, like Queen DAHIA AL-KAHINA (d. c. 705), a high priestess of the Jawara Berber confederation, tried to resist the Arab invasion. But such efforts proved largely unsuccessful, and Algeria soon became an Arabruled province of the UMAYYAD caliphate. By the eighth century the Berbers of North Africa had formed Islamic governments in a number of kingdoms. These included both the Rustamids, who flourished at Tahert in central Algeria in the eighth and ninth centuries, and the FA-TIMIDS, who rose to power during the early 10th century in northeastern Algeria.

Between the 11th and the 13th centuries the AL-MORAVIDS and the ALMOHADS came to power. These Berber dynasties, which were centered around Morocco, controlled most of northwestern Africa, and their dominion spread across the Strait of Gibraltar to al-ANDALUS (Muslim Spain).

The Almohad capital of TLEMCEN became the religious and academic center of the dynasty, while the Algerian seaports of Annaba and Algiers conducted trade with European cities. The main Algerian exports at this time included fine leather, fabrics, and the famous Barbary horses.

See also: ALGERIA (Vols. I, III, IV, V).

Ali, Sunni (Sunni Ali Ber, Ali the Great, Sonni Ali, Sunni Ali Kolon) (r. c. 1464–1492) Ruler who built the kingdom of Gao into the powerful Songhai Empire during the second half of the 15th century

Sunni Ali's place in life began as a matter of chance. Two of the wives of his father, Za Yasiboi, gave birth on the same night. As was custom, the infants were not bathed until the light of the next day. Sunni Ali was the first infant to be washed, thereby gaining the rights of the eldest child. At some point in his youth he was taken to the MALI EMPIRE, apparently as a hostage. In 1464 he returned to the SONGHAI Empire as its ruler, initiating a period of great expansion for the kingdom.

A member of the Muslim Sunni ruling dynasty of the kingdom of GAO, in the western SUDAN, Sunni Ali was a good administrator. Backed by a strong CAVALRY and an organized fleet of ships to take control of the Niger River, he began to expand his native kingdom, filling the power vacuum left by the declining Mali empire.

According to the Ta'rikh al-Sudan, an Arab chronicle of the history of Sudan, Ali once demanded 30 virgin concubines from the port city of Kabara to be brought to him. The women were making the journey on foot, and, because they stopped to rest, Sunni Ali ordered that they all be executed.

A great conqueror with a brilliant military mind, Sunni Ali also was a ruthless despot. His reign was marked by a series of military campaigns as he expanded the Songhai Empire and united the western Sudan. In the meantime he also fended off incursions by the neighboring TUAREGS and Mossi and FULANI peoples. He repulsed the Mossi in large part because of his strategic cavalry maneuvers. The Fulani DENDI region also fell to him.

In 1468 people of the prosperous Sudanese trading center of TIMBUKTU asked for Sunni Ali's help in overthrowing the opportsive Tuareg Chief AKIL. Ali took advantage of the opportunity to add Timbuktu to his growing empire. The city's residents found out too late that Ali's rule would prove to be even more oppressive than Akil's. In the process of liberating the city, Sunni Ali displayed a tyrannical nature, killing many of the Muslim residents who failed to fully support his efforts against the Tuaregs.

In 1473 Sunni Ali took the important merchant city of JENNE, located at the junction of the Bani and Niger rivers, after a protracted battle that, according to Arab histories of the region, lasted more than seven years. Sunni Ali continued to expand and strengthen his empire, failing only in his attempts to subjugate the Mossi people to the south of Gao. In 1492 Sunni Ali died, apparently by drowning, under uncertain circumstances. At the time of his death the Songhai Empire was the largest in West Africa.

The Muslim scholars and historians of the Sudan never forgave Sunni Ali for the devastation he wrought on Timbuktu or his treatment of the city's Muslim clergy. As a result many of the surviving accounts of Sunni Ali cast him as an unjust and capricious despot, and an impious and unworthy Muslim. In contrast, the Songhai viewed him as a nearly mythical warrior-king. They praised him for being both an inspiring leader on the battlefield and a strong political administrator.

Sunni Ali's importance in history was minimized by the scholars and historians of the time. One of the reasons may have been that the Muslim scholars probably did not look favorably upon a king who, although he professed to follow the ways of ISLAM, still clung to some traditional African ways, even incorporating elements of traditional Songhai RELIGION with Muslim rituals.

See also: KINGDOMS AND EMPIRES (Vols. II, IV); KINGDOMS AND EMPIRES OF THE WEST AFRICAN SAVANNA (Vol. II).

Allada (Alladah, Arda, Ardah) Kingdom in present-day Republic of Benin. Prior to being incorporated into the kingdom of Dahomey in the 18th century, Allada was ruled by the Agassuvi ("children of the Agassu") ethnic group. They probably migrated from present-day togo to the Allada region in the 15th century.

Oral tradition traces Allada's origin to the kingdom of Tado. Supposedly, the founder of the universe divided Tado into separate kingdoms, giving one to each of two brothers. The first brother established the kingdom of Ife, the home of the YORUBA people, while the other founded Tado. According to legend, the King of Tado had several daughters, one of whom was seduced by a wild panther and had an exceptionally strong son. His children tried to take control of the Tado throne but failed, so they migrated eastward and established Allada.

Allada became an important center for European traders, especially the Portuguese.

See also: ALLADA (Vol. III).

Almohads Muslim Berber dynasty that controlled North Africa and al-Andalus (Spain) during the 12th and 13th centuries. The Almohad dynasty began as a movement of religious and social reform led by Muhammad IBN Tumart (c. 1080–1130). Under the leadership of Tumart's successor, ABD AL-MUMIN (c. 1094–1163), the Almohads dismantled the preceding Almoravid dynasty. Tumart's followers were known as Almohads (*al-muwahhidun*), meaning "unitarians," or "those who believe in the unity of God."

Tumart was a member of the MASMUDA, a Berber confederation of the Atlas Mountain region, in southern MOROCCO. After studying Islamic thought, Muhammad ibn Tumart came to the conclusion that the reigning Almoravid dynasty had strayed too far from traditional Islamic law. When he failed to win support in the important city of MARRAKECH, he returned to the Atlas Mountains in 1120 and began to gain a following among ARABS and Berbers. He proclaimed himself the MAHDI ("the one who is divinely guided") and created an advisory council made up of his 10 oldest followers. Later, ibn Tumart formed an assembly of 50 leaders from various North African groups. In 1125, under his leadership, the Almohads began to attack the Almoravids in such major Moroccan cities as Marrakech and Sus.

After Muhammad ibn Tumart's death in 1130, his successor, Abd al-Mumin, named himself caliph of the Almohads. Tumart had appointed many of his relatives to powerful positions and established the Almohad dynasty as a traditional monarchy. By 1147 Abd al-Mumin had successfully defeated the Almoravids, capturing most of the MAGHRIB, including Marrakech, the future Almohad capital. By the end of al-Mumin's reign, the Almohads had gained control of the entire Maghrib in

addition to conquering much of al-ANDALUS (Muslim Spain and parts of Portugal).

Following al-Mumin's death in 1163, his son ABU YAQUB YUSUF (r. 1163-1184) and grandson, Abu Yusuf YAQUB AL-MANSUR (r. 1184–1199), controlled the Almohad dynasty during the height of its power. Under al-Mansur, the Almohads captured Seville and the rest of Muslim Spain. Then, during Yaqub's reign, the Almohads fought off Christian crusaders in Spain and put down rebellions in their eastern Arab provinces. In contradiction of the puritanical Tumart, Yagub built a number of richly ornamented monuments. Eventually the Almohads put aside Tumart's teachings altogether.

By the early 13th century the strain of fighting both Christian crusaders abroad and Arab rebels at home proved too much for the Almohads. In 1212 the united forces of the Spanish kings of Castile, Aragón, and Navarre defeated the Almohad army in the Battle of Las Navas de Tolosa. By 1232 the Almohads had lost control of Spain. Another group of Berbers, the MARINIDS, succeeded the Almohads in North Africa. The Marinids took the last Almohad stronghold, Marrakech, about 1271.

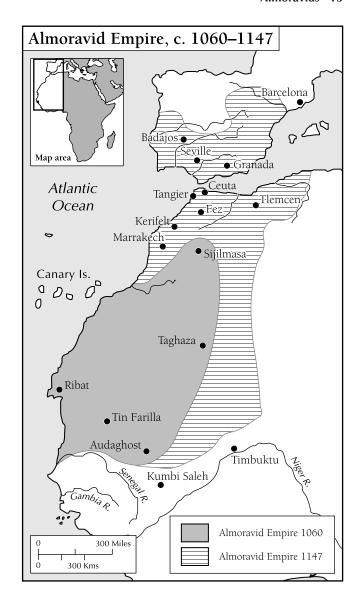
See also: ATLAS MOUNTAINS (Vol. I); CRUSADES, THE (Vol. II); ISLAM (Vol. II); ISLAM, INFLUENCE OF (Vols. II, III, IV, V).

Further reading: Michael Brett and Elizabeth Fentress, The Berbers (Malden, Mass.: Blackwell Publishing, 1997); Julia Clancy-Smith, ed., North Africa, Islam, and the Mediterranean World: From the Almoravids to the Algerian War (Portland, Ore.: Frank Class, 2001).

Almoravids Muslim Berber dynasty that ruled MO-ROCCO and al-ANDALUS (Muslim Spain) in the 11th and 12th centuries; the term Almoravid is Spanish for the ARA-BIC al-murabitun, meaning "monks" or "the people of the fortress."

The Almoravid movement developed early in the 11th century among the SANHAJA BERBERS of the WESTERN SAHARA, a confederation of the Lamtuna, Djodala, and Messufa peoples. The Lamtuna made up the ruling class within the clan and held all important administrative and military positions. During the 11th century, Sanhajan control over TRANS-SAHARAN TRADE ROUTES was threatened from the south by the GHANA EMPIRE and from the north by the infiltration of Zanatah BERBERS into southern MOROCCO. About 1048 Yahya ibn Ibrahim al Jaddali, a leader of the Lamtuna people, returned from his HAJJ. Accompanying him back from this pilgrimage to the holy city of MECCA was a Moroccan scholar, ABD ALLAH IBN YASIN (d. c. 1059), who, he hoped, would institute religious reforms that would increase the unity and power of the Sanhaja people.

At first ibn Yasin focused on increasing the level of Islamic knowledge and practice among his followers. By



1054, however, the focus of the Almoravid movement shifted from religious reform to military conquest. After consolidating their control over SIJILMASA, in 1056, the Almoravids invaded Morocco. In 1059 ibn Yasin was killed during an attack on the Barghawata confederation on the Moroccan coast. Abu Bakr ibn Umar (d. c. 1087) became the new leader of the Almoravids. Military expansion continued, with Abu-Bakr and his forces pushing into the interior and those of Abu-Bakr's cousin, YUSUF IBN TASHBIN (d. c. 1106) moving north through Morocco and Spain.

Soon the Spanish Muslims appealed to the Almoravids for help in fighting off military advances by Christian forces. The efforts of the Almoravids were successful, and the Almoravids became masters of the whole of Muslim Spain up to the Ebro River. They also conquered Morocco and the MAGHRIB as far east as Algiers. They had religious influence over their territories and controlled the region's lucrative GOLD trade. The capital of their expanded empire was MARRAKECH.

Although it was not an entirely peaceful time, North Africa thrived both economically and culturally during the Almoravid period, which lasted until 1147. The Lamtuna ruled forcefully, and as the empire grew, so did abuses of power, and many Berber groups resented the often oppressive dynasty. One of these, the Zenata Berbers of North Africa, unified and, calling themselves the Almohads, declared a Jihad against the Almoravids. In 1147 the Almohads took Marrakech, bringing an end to the Almoravid Empire, and by 1172 they controlled all of Muslim Spain.

See also: ISLAM, INFLUENCE OF (Vols. II, III, IV, V).

Further reading: Michael Brett and Elizabeth Fentress, *The Berbers* (Malden, Mass.: Blackwell Publish-ing, 1997); Julia Clancy-Smith, ed., *North Africa, Islam, and the Mediterranean World: From the Almoravids to the Algerian War* (Portland, Ore.: Frank Class, 2001).

Alur Nilotic-speaking people related to the Luo. The Alur primarily inhabited parts of present-day UGANDA and Democratic Republic of the CONGO. Historians suggest that the Alur originally inhabited what is now the Republic of the SUDAN. Probably during the late 14th century, they migrated south, supplanting the rulers of the CHWEZI DYNASTY, who ruled over the KITARA COMPLEX of kingdoms and smaller chiefdoms. The Alur considered each individual household to be a self-sustaining economic unit. Although they were agriculturalists, the Alur relied more on raising cattle, bananas, and root crops than on seed AGRICULTURE.

Alwa (Alwah) Southernmost of the three kingdoms of Christian NUBIA, with its central area in the old heartland of Meroë, south of the sixth cataract on the Nile River. Its capital was Soba, which is near the modern city of Khartoum. Alwa came under the influence of CHRISTIAN-ITY when the Byzantine missionary Longinus baptized its king in 580 CE. Alwa continued as a strong state until the 16th century. Soba was also a bishopric, with six individual bishops having been identified by name. As late as the 10th century an Arab writer described Soba as a city with fine houses and buildings, including churches. The bishop reported to the patriarch of Alexandria. Alwa was a diverse city despite its Christian majority, and a number of Muslims lived in a separate quarter of the town. Alwa survived as a Christian island for centuries. Eventually, however, repeated Arab attacks weakened it until it collapsed. By 1523 a Jewish traveler described Soba as a city largely in ruins with its people living in huts.

See also: BYZANTINE AFRICA (Vols. I, II); CHRISTIAN-ITY, INFLUENCE OF (Vols. II, III, IV, V).

Amda Siyon (Amda Tsyon) (r. 1314–1344) Christian emperor of Ethiopia

Emperor Amda Siyon was a celebrated Christian ruler whose reign in ETHIOPIA resulted in the expansion of the kingdom into the southern highlands and former AGAW strongholds near Lake Tana. He was also noted for using military force to subdue a number of rebellions that took place in the Muslim states of ADAL, Ifat, and Dawaro during the 14th century. These rebellions stemmed from Amda Siyon's demands for tribute from those Muslim states, in return for which he offered them a degree of autonomy.

Amda Siyon's policy toward these Muslim states often had disastrous results, however. One example involved an alliance that developed between Sultan Ad-Din II (fl. c. 1328) of Ifat and a government official named Haydara, who had been appointed by Amda Siyon and stationed in Dawaro during the latter part of the 14th century. The two plotted to topple Amda Siyon, going so far as to murder the emperor's servants and seize the expensive goods they were carrying. In retaliation, Amda Siyon torched Dawaro, killing the men and taking women and children as prisoners.

See also: SOLOMONIC DYNASTY (Vol. II).

Amharic Afro-Asiatic language of the Southern Semitic branch. Amharic is distantly related to the Cushitic languages and is the national language of ETHIOPIA. The predecessor to Amharic was GE'EZ, the original language of the Ethiopian Christian Church. Early Amharic, known as Agaw, emerged around the ninth century as the language of the AGAW people. Both the Agaw and their language combined Semitic and Kushite ancestral roots. Songs and poems, the first written records of the Amharic language, did not surface until the 14th century.

See also: AMHARIC (Vol. I); KUSH (Vol. I).

al-Andalus (bilad al-Andalus) Region of the Iberian Peninsula also known as Muslim Spain. Although the origin of the word Andalus is unknown, the name first appeared around 716. In the early eighth century Spain was a Visigoth kingdom, having been unified during the late sixth century when the Visigoths took control of the native Ibero-Celtic and invading Germanic peoples. This Visigoth kingdom was torn apart by constant feuds between the NOBLES and serfs and was ripe for conquest when Musa ibn Nusayr (c. 640-715), an Arab leader who had just captured parts of northern Africa, sent an army to invade the coastal kingdom. Beginning in 711 Musa was able to take most of the peninsula, securing Arab access to Spain. Within a few years he crossed the Pyrenees and also captured Avignon, Arles, Lyons, and Narbonne (areas in present-day France).

The eighth-century boundaries of al-Andalus ran all the way to Galicia in the northwestern part of the peninsula. Within the Arab army, made up of both ARABS and their African Berber allies, tensions began to arise. As more non-Arab BERBERS migrated to al-Andalus, the Arab position weakened. Internal conflict among rival Arab clans exacerbated the problem. Nonetheless, the Arabs managed to convert many of the native Andalusians to ISLAM, although the Arabs considered these new converts (muwalladun) inferior in social rank.

For 30 years the Arabs controlled al-Andalus under the authority of 30 short-lived emirs. In 755 the Umayyads, under the leadership of Abd al-Rahman ibn Muawiya (known as "The Immigrant"), overthrew the Arabs and established the UMAYYAD dynasty at Córdoba. The Umayyads would rule for the next 300 years. The only great leaders during this period were the founder of the dynasty, Abd al-Rahman (r. c. 756-788), Abd al Rahman III (r. c. 961–978), and al-Mansur (d. c. 1002). Arab, Berber, and peasant rebellions plagued the remainder of Umayyad rule. At the same time, the Christians (Mozarabs) who inhabited al-Andalus and neighboring areas offered minimal resistance to Umayyad rule.

In the 10th century the Umayyads had to confront the FATIMIDS, religious reformers who were advancing along the coast of MOROCCO. Despite internal conflict, the Berbers and Christians rallied to keep the radical reformers out of their country.

In 1031 the Umayyad reign ended with the death of Hisham III. Ruling regents divided al-Andalus into numerous city-states that remained intact for 60 years, albeit in a condition of constant disarray. By 1085 the Spanish king, Alfonso VI (1040–1109), had taken advantage of al-Andalus's weakened political position and began to reconquer parts of the country. At the same time, the ALMORAVIDS penetrated the area and recruited Berbers to join their cause. Under the leadership of YUSUF IBN TASHBIN (r. c. 1061–1106) they defeated King Alfonso, but the remaining Andalusians were slow to accept their new leaders. Ultimately, after 10 years of battle, the Almoravids conquered Muslim Spain.

Fifty years later the ALMOHADS, another Muslim group, conquered al-Andalus. The Almohads controlled al-Andalus until 1212, when the army of Pope Innocent III defeated them at the Battle of Las Navas de Tolosa. By end of the 13th century Muslim Spain was confined to the southern kingdom of Granada, and the powerful Christian kingdoms of Aragón and Castile forced the Islamic inhabitants of al-Andalus to convert or be persecuted.

See also: ISLAM, INFLUENCE OF (Vols. II, III, IV, V).

Angola Southwestern African country some 476,200 square miles (1,233,358 sq km) in size that is bordered on the west by the Atlantic Ocean, to the north and east by the Democratic Republic of the CONGO, to the south by NAMIBIA, and to the southeast by ZAMBIA.

Archaeological discoveries in the Angolan region have been limited, but evidence suggests that people may have inhabited the area since the Late Stone Age (40,000 to 3200 BCE). Between 1000 BCE and 500 CE, Bantu-speaking peoples moved into the region. Historically the Bantu were fishermen and farmers, using IRON tools to clear forests and plant their traditional crops of yams and cocoyams. Limited livestock herding and POT-TERY manufacturing soon spread throughout the region.

The inhabitants of Angola were isolated from the rest of world until the 15th century. The MBUNDU played a central role in the commercial development of the Angola region, building the kingdom of Angola on the southern edge of the KONGO KINGDOM. Prior to the 15th century the Mbundu were salt traders, but during the late 15th century they developed extensive commercial ties with the Portuguese, who had landed on the Angolan coast. Partly due to their early contact with the Portuguese, Angola became an important trading center in the 16th century.

See also: Angola (Vols. I, III, IV, V); SALT TRADE (Vol. II); SLAVERY (Vols. I, II, III, IV).

Arab coastal trade Trade between Arabs and coastal Africa, especially along the Red Sea coast, can be traced back to the first century bce. At first extensive, Arab coastal trade declined from the third to seventh centuries with the fall of Rome, warfare in ETHIOPIA, and internal conflict among African groups.

In the seventh century, Arab trade along coastal Africa increased dramatically with the rise of ISLAM. The decline of AKSUM as a trading center provided an open market for the renewed flood of Arab immigrants who settled in Ethiopia under the direction of the Muslim prophet Muhammad (570-632). He encouraged his followers to migrate to Ethiopia to avoid discrimination in MECCA. Many settled along the coastal regions and revived RED SEA TRADE and INDIAN OCEAN TRADE. Between 639 and 705, Muslim Arabs captured EGYPT, LIBYA, TUNISIA, and much of the African coastline along the MEDITERRANEAN SEA. During this period of increasing Arab dominance, trade between eastern Africa, Arabia, and the Persian Gulf increased. Some of the Arabs settled among the Swahili population of coastal trading towns and ZANZIBAR island. In this way, the SWAHILI COAST became an important center for Middle Eastern trade.

By the 11th century Islam had spread inland across the Sahara along the trade routes, which increasingly involved Arab as well as Berber merchants. These caravan routes transported GOLD, salt, honey, CLOTH AND TEXTILES, BEADS AND JEWELRY, and other goods from the African interior to the Arab-dominated coastal ports. Along the way, Islam spread to the HAUSA STATES, KANEM-BORNU, and



This illustration from a 13th-century manuscript owned by the sultan of Oman shows the kind of dhow, or ship, that Arab coastal traders used to sail up and down the Indian Ocean coast of Africa. © Arne Hodalic/Corbis

neighboring kingdoms of the interior. Over the next few hundred years, they incorporated the ARABIC language, particularly in terms of its connections with Islam, and Arab customs into their own cultures.

In the 12th century SHIRAZI ARABS, merchants from Iran, began mixing with indigenous Bantu-speaking peoples along Africa's eastern coast, thereby starting the Swahili culture. KISWAHILI, the language they spoke, incorporated many words from Arabic.

As Arab trade increased, knowledge of Africa's treasures expanded overseas, sparking interest from other countries. By the 16th century increasing competition from Portuguese traders ultimately led to the decline of Arab coastal trade in the Indian Ocean.

See also: Aden, Gulf of (Vol. II); Arab Coastal trade (Vol. I); Persian traders (Vol. II); Portugal and Africa (Vol. III).

Arabic Semitic language spoken in much of North Africa and the Middle East. As the sacred language of ISLAM, it is a major unifying characteristic of the Arab people. Semitic languages have existed for thousands of years, but the widespread use of Arabic did not occur until the seventh century with the rise of Islam.

As the holy language of all Muslims, Arabic is spoken extensively in Islam-dominated regions like North Africa and the Middle East. According to Islamic doctrine, the QURAN was revealed to the prophet Muhammad (560–632) in Arabic. Prior to the Quran, Arabic had not yet developed into a standardized written form. Those who spoke the Semitic precursor to the Arabic language had not established a universal language, so several varieties of early Arabic developed simultaneously. As the Arabian empire expanded, the need to standardize the Arabic language became imperative, and, after the Arab conquest of North Africa in the seventh and eighth centuries, much of the region adopted classical Arabic as the dominant language.

During the first few centuries after the introduction of Islam, many non-Arabic languages in Muslim territories virtually disappeared. Arabic became the language of religious, political, and scholarly discourse. In EGYPT, Arabic had begun to replace the native Coptic language as early as the 10th century, and by the 14th century the only surviving Coptic speakers were limited to rural areas. As Arabic spread along the Nile from northern Egypt through the western SUDAN to present-day CHAD, four distinct Egyptian dialects emerged: Upper Egyptian, Middle Eastern, CAIRO, and Delta Arabic.

Spoken Arabic is more guttural than Western languages, with the words formed at the back of the mouth and throat. Like Hebrew, another Semitic language, Arabic is written from right to left. The basic sentence structure of Arabic presents a verb followed by its subject and object. The standard Arabic alphabet has 28 consonants and three vowels. Each consonant and vowel is written by placing dots above or below one of eight shapes that form the Arabic script. Simple nouns and verbs are typically represented by three-consonant roots attached to various vowels. The meaning of words is derived from a combination of vowels attached to any standard root. Prefixes or suffixes are attached to these basic root and vowel combinations to make more complicated nouns or verbs. Nouns and adjectives have multiple plural patterns with many irregular formations. Verbs are more standard, with simple alterations in stems used to conjugate and change their meaning.



Arabic became the language of business and religion in Africa wherever Islam gained a foothold. This illuminated manuscript, *Plant with Birds*, by Abdullah ibn al-Fadl, was created in 1222. @ *Burstein Collection/Corbis*

Arabic spread through Africa along trade routes and in conjunction with the spread of Islam. In many places Arabic coexisted with local languages; in other regions languages mixed to form new dialects. For example, the KISWAHILI language, spoken by traders along Africa's east coast beginning in the 12th or 13th century, has a Bantu structure but borrows many words from Arabic.

See also: ARABIC (Vol. I); ISLAM, INFLUENCE OF (Vols. II, III, IV, V).

Arabs The ancient and modern peoples who inhabit the Arabian Peninsula; the name *Arab*, in ARABIC, means "speaker of Arabic," underlining the common bond and symbol of cultural unity Arab peoples share.

Before the rise of ISLAM the early Arabs were nomadic, Semitic pastoralists who herded sheep, goats, and camels in the harsh environment of the Arabian Peninsula. Islam brought together the desert-dwelling, nomadic Bedouins with the town dwellers and farmers who lived at the oases to form a missionary force of great fervor and purpose. These oases served as centers of commerce and trade. The caravan routes that brought GOLD and spices from Arabia to northern and southern Africa became conduits for the spread of Islam. Today, the word *Arab* may name any number of people from North Africa, EGYPT, the Republic of the SUDAN, the Arabian Peninsula, Syria, and Iraq who speak a common language and often share a common RELIGION, culture, and customs. Not all Arabs are Muslims; about 5 percent

are Christian, Jewish, animist, or Druze, which is an 11th-century offshoot of Islam.

Further reading: Gerald Butt, The Arabs: Myth and Reality (New York: I. B. Tauris, 1997); Jan Retsö, The Arabs in Antiquity: Their History from the Assyrians to the Umayyads (New York: Routledge, 2003).

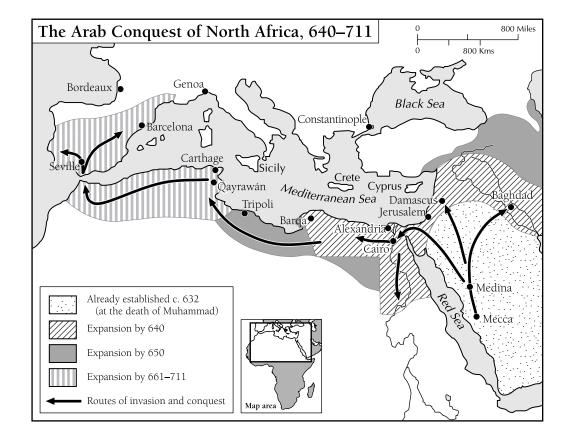
Arabs, influence of Arabs came to the continent of Africa as early as the first century BCE. They crossed the Red Sea and established trading kingdoms along the eastern coast and Horn of Africa. These early trading kingdoms exported GOLD, IVORY, honey, and captives. In ETHIOPIA, Arab traders intermarried with the local inhabitants and a new race, the Aksumites, emerged to establish a powerful trading empire at AKSUM. Around the same time, other Arabs crossed the Red Sea at the Strait of Mandeb, where they settled farther south along the coast. The sub-Saharan coastal region was an ideal location to establish trade routes to the African interior. Despite substantial early Arab settlement along the east coast, few Arabs immigrated to the western coast, perhaps because BERBERS already dominated that region of Africa.

Like the Greeks and Romans before them, early Arab immigrants were actively involved in the slave trade. Nubian and Abyssinian captives were the most common, but various other captives were also sold abroad.

The impact of these early Arab traders on Africa was more than economic. Their native Semitic language and Sabaean RELIGION were gradually integrated into the local languages and religions. In many places they introduced basic WRITING and building techniques. Most early Arabs were nomadic pastoralists. This lifestyle, combined with a trade ECONOMY, hastened the penetration of the Arab culture to new areas of Africa.

Ties between Africa and Arabia increased in the sixth century when Aksum conquered the Christian Arab state of Yemen. By the end of the century a new wave of Arabs began to migrate to Africa at the recommendation of the prophet Muhammad (570–632). Around 615, Muhammad encouraged his followers, facing persecution in MECCA, to migrate to ETHIOPIA. Despite the domination of CHRISTIANITY in Ethiopia at this time, the Ethiopian king Ella Saham (r. c. early 600s) was receptive to the new immigrants, and the two religions were able to coexist for many centuries. For the most part the Christians remained in the central highlands, and the nomadic Muslims resided in the northern and western lowlands.

The seventh century brought a renewed influx of Muslim Arabs to Africa. They conquered EGYPT at the end of the century and incorporated high-ranking officials from the Egyptian court into their political system. Arabs entered the continent through Egypt and dispersed throughout the northern parts of Africa. By 705 they had



overtaken LIBYA, Nubia, Northwest Africa, Byzantine North Africa, TUNISIA, the Mediterranean coast from the Gulf of Sirte to the Atlantic, and parts of the interior. The renewed interest in Africa also meant an increase in the number of African captives shipped abroad. Prior to the spread of ISLAM, the Arab slave trade was small. As Muslim power grew, the need for slaves increased, both on the African continent and abroad. Slaves were used for manual LABOR, domestic work, military conquests, and as concubines.

With control of Nubia (modern-day Republic of the SUDAN), Arabs were able to penetrate the African interior for the first time. The Baqt, a treaty signed in 651, established trade relations between Arabs and Nubians and ensured peace between the Muslims and Christians in the region. ARAB COASTAL TRADE continued to flourish, and by the 13th century many nomadic Arabs had penetrated inland to the Middle Nile Valley. By the 15th century powerful Muslim kingdoms emerged in the region, including Funj, Tagali, and DARFUR. As in other regions, a diverse culture developed as Arabs and Nubians intermarried.

Like the Nubians, the North Africans largely accepted their Arab conquerors. Ironically, Arabia had enlisted thousands of Africans to conquer North Africa. The Banu Hilal and Banu Salim, two of the larger Arab groups, ruled over the native Berber people by the eighth century and established the Muslim kingdoms of Idrisis, Murabitin, and Muahadin.

In West Africa, Arab MERCHANTS, scholars, and travelers from the seventh century onward led the formation of several powerful Muslim communities. Islam was first accepted by the upper class in this area, thus facilitating the spread of the religion to the rest of the population. By the 11th century Arab traders moving along TRANS-SAHA-RAN TRADE ROUTES leading to the western Sudan had brought Islam to the Upper Niger, the HAUSA STATES, and KANEM-BORNU regions in the African interior. Between the 13th and 16th centuries the West African kingdoms of MALI and SONGHAI also emerged as Muslim states. Arab influence was increasingly evident in native literature and poetry. The first written forms of such languages as Hausa appeared in ARABIC script, and Islamic doctrine was integrated into traditional religious customs.

Despite this widespread integration of Islam into African culture, indigenous populations did not simply become Arab. Rather, they adopted the Arab religion and language for religious purposes and often for trade practices while retaining the core of their traditional system. In many areas Islam did not spread as quickly among people in the countryside, who held on to traditional beliefs long after town dwellers embraced Islam. The dominance of Arabs in the overseas trade markets soon sparked international interest in Africa. European traders arrived in the late 15th and early 16th centuries and took over much of the Arab territories in Africa.

See also: ALPHABETS AND SCRIPTS (Vol. I).

Further reading: Susan L. Douglass, ed., Rise and Spread of Islam, 622-1500 (Detroit: Gale Group, 2002); Patricia Risso, Merchants and Faith: Muslim Commerce and Culture in the Indian Ocean (Boulder, Colo.: Westview Press, 1995); Elizabeth Savage, A Gateway to Hell, a Gateway to Paradise: The North African Response to the Arab Conquest (Princeton, N.J.: Darwin Press, 1997).

archaeology Many of the most important African archaeological sites related to the medieval period are associated with the rise of powerful African states, which resulted from conquest, trade, and migration. Some of the richest archaeological deposits of the continent have been found in the YORUBA states of West Africa, where populations were densest. For example, ILE-IFE in southwest NIGERIA was one of the most formidable city-states in the region. It is thought that approximately 20 early citystates were organized and ruled by dynasties that traced their descent from Ife's founding hero, ODUDUWA.

Artifacts recovered from the Ife site suggest the extent of its role as both a governmental force and a center of industry and trade. As a center of government, for example, Ife controlled surrounding farming settlements, which provided the city with FOOD and other goods in return for governmental and military protection. Similarly, the city was an important location for the production of IRON and glass, examples of which have been found in abundance. Archaeological discoveries have also borne out traditional views that Ife was involved in the creation of brass and BRONZE, the most notable examples of which were produced at the important brass works during the 11th and 12th centuries.

Another important medieval site was Igbo Ukwu, also in present-day Nigeria. Items found there date back as far as the ninth century and have done much to add to the archaeological record. The excavation at Igbo Ukwu, which took place about 1960, was conducted at several compounds and led to the recovery of a royal burial site, the origins of which have largely remained shrouded in mystery. The individual recovered in a wood-lined chamber was seated and wearing a crown and beaded necklaces. Archaeologists have indicated that other items surrounding the figure-including a ceremonial staffcould be considered royal regalia.

Beginning in 1977 major fieldwork was carried out at the one-time trading center of JENNE, situated within the INLAND NIGER DELTA in the present-day Republic of MALI. This site has yielded innumerable artifacts—especially remnants of POTTERY and beads-and has the unusual distinction of having been built on a preexisting town, which is also known as Jenne or JENNE-JENO (Old Jenne). Although Jenne was abandoned in the 15th century, it is known to have been an important trading center at which

kola nuts and GOLD were frequently exchanged. Although work continues at the site, progress has been made difficult by annual flooding, which erodes the soil and washes away artifacts.

The recovery in Ife of crucibles (vessels used for melting materials at high temperatures) indicates that IRONWORKING was important to Ife even in the city's early days. Likewise, the discovery of molded glass beads, at the deepest levels of the archaeological digs as well as in burial sites, suggests the extent to which glass-making was a major activity of the city. Archaeologists have found evidence that these beads were traded both locally and in long-distance transactions.

Archaeological sites have also been explored in East Africa, where artifacts dating back to the ninth and 10th centuries confirm the rise of the city-states along the SWAHILI COAST, including the town of Manda in the Lamu Archipelago. Consisting of nearly 50 acres, Manda flourished between the ninth and 11th centuries. Its population of approximately 5,000 reportedly lived in houses made of blocks of coral solidified by lime mortar. Evidence of a surrounding wall and the recovery of glazed pottery give some indication of its wealth, derived from the INDIAN OCEAN TRADE.

One of the most prosperous of the Swahili city-states was KILWA, where archaeological excavations have unearthed evidence that COPPER coins were being minted there by the 13th century. Here, as in the Lamu archipelago, prosperity apparently was linked to merchant traders. Small CARAVANS carried trade goods-including COTTON cloth, glass beads, and luxury items-to the interior regions of East Africa. The trade caravans returned with, among other goods, gold dust and copper ingots. By the end of the 13th century Kilwa's ruling Hasan dynasty was replaced by the Mahdali dynasty, founded by al-Hasan ibn Tulut. This dynasty remained in power until the arrival of Portuguese traders late in the 15th century. Archaeologists have identified the Mahdali rulers' cliff-top residence, the HUSUNI KUBWA PALACE, that included a bathing pool, reception court, apartments, and a warehouse.

See also: Archaeology (Vols. I, III, IV, V); Architecture (Vols. I, II, III, IV, V); Lamu Archipelago (Vol. I).

Further reading: Graham Connah, African Civilizations: An Archaeological Perspective (New York: Cambridge University Press, 2001); David W. Phillipson, African Archaeology (2nd ed.; New York: Cambridge University Press, 1993); Thurstan Shaw [et al.], eds., The Ar-

chaeology of Africa: Foods, Metals, and Towns (New York: Routledge, 1993).

architecture Precolonial Africa's traditional housing structures have been called the most complex in the world. Contributing to this complexity are the wide range of styles that were in common use and the various building materials that were employed by the hundreds of ethnic groups that populate the continent. Traditional building methods took into account a people's cultural and religious beliefs and needs. Other building styles developed as a result of migratory patterns or were influenced by interaction with other peoples through trade.

The earliest homesteads were often constructed in response to the environment. The materials used reflected harmony with nature rather than a depletion of natural resources. In CAMEROON, for example, the Mousgoum people living on the floodplains near the Shari River traditionally constructed houses with incised decoration, that resembled overturned mud pots. It is believed that this style and its design helped prevent erosion of the house. Similarly, in the grass valleys of Cameroon, the traditional homesteads of the Mileke people were made of square rooms with a peaked roof made of thatch or local grasses. Such houses were frequently built and rebuilt as needed and reflected the permanence of community among new generations.

Since the FAMILY unit was responsible for building the homestead, houses could be custom-built to place emphasis on cultural, social, and economic identity. A homestead, therefore, typically consisted of many buildings, with each building functioning as a kitchen, bedroom, storage hut, or granary. A fence or wall often surrounded the compound. Stylistically, however, homesteads varied greatly across regions, and at least 20 or more regional styles or categories have been identified. Noted differences included size and use of building materials. For example, the Nuba, who inhabit the hills of the Kordofan region of what is now the Republic of the SUDAN, once built traditional homesteads made of red clay and gravel with thatched roofs. Several buildings served as sleeping rooms, a storeroom with grinding stones, and enclosures for animals.

Similarly, the traditional cliff dwellings of the DOGON, who live in isolation on the Bandiagara Escarpment in present-day MALI, reflected their religious beliefs. Ancient and medieval Dogon villages were laid out in the form of a *nommo*, the ancestral "first humans" made by their creator god. The smithy and men's houses formed the head; the houses of clan leaders were the chest; the women's houses were its hands; its genitals were an altar and a heavy grinding bowl; and the feet were shrines to the gods. The elaborately carved doors on their buildings ritually protected community FOOD supplies and sacred objects.

Cultural identity was also important to the Batammaliba of TOGO, whose name literally means "people who are the architects." They decorated their houses with the same scarification patterns worn by Batammaliba women. The Pende people of the lower Congo River region placed carved figures called *tungunlungu*, representing the female ancestry of the clan, in front of the house of the chief, who succeeds to the throne by matrilineal descent.


Also prominent among the housing styles of Africa were circular designs, such as the ones used by the Somolo of the upper VOLTA RIVER. Their circular homesteads varied, but some were multilevel structures of mud, with a palm frond roof supported by posts. Each household had its own courtyard and a house or room for members of the extended family, as well as kitchens, storerooms, and grinding rooms. Other circular styles included the *domical*, or beehive, a cylinder-shaped house topped by a thatched cone roof, which, if wide, might be supported by surrounding poles. There were also long, gable-roofed houses with adjoining portions, which found most often in central Africa.

The rectangular building was present in Africa from an early period and often reflected the wealth or the high social status associated with urbanized areas. In the forests of GHANA and western NIGERIA various groups, including the AKAN, YORUBA, and EDO, constructed their houses as a type of rectangular compound. Houses with open doors faced a large courtyard with a number of other smaller intersecting yards to let in air and light.

A distinctive feature of these homesteads was the sunken courtyard known as an *impluvium*. This feature was also found in the excavation of ancient houses in EGYPT and Kush.


Quadrangular-style buildings made of mud housed the large extended family of the king or local chief and included rooms for wives and children and workrooms for making craft items. These buildings were surrounded by a continuous wall, important in the protection of the city. Islamic influences also accounted for the rectangular homes of 14th-century Mali. When Mansa MUSA I (r. c. 1313-1337) returned from MECCA with Abu Ishaq AL-SAHILI, a poet-architect from Grenada in al-ANDALUS (Muslim Spain), he reportedly introduced the use of sundried or baked mud brick. These bricks made it easier to create and maintain rectangular buildings of several stories. Other rectangular housing styles influenced by Islamic techniques included the clay box with a dome structure found throughout the SUDAN. In the 15th century, in KANO, a city in northern Nigeria, the Hausa created many high-domed structures. Built without blueprints and with simple tools, such buildings used imported timber arches to buttress the high interior ceilings. Four distinctive spires marked the exterior.

See also: ARCHITECTURE (Vols. I, III, IV, V); BATAM-MALIBA BUILDING TRADITIONS (Vol. III); GREAT ZIMBABWE




1. Nuba-style house

The Nuba of what is now the Republic of the Sudan traditionally built dwellings made of a number of buildings set in a ring pattern, with walls connecting the individual structures. The buildings provided living and storage space and sometimes pens for domesticated animals.



2. Yoruba-style house

The Yoruba people of what is now Nigeria traditionally built dwellings along one large courtyard and sometimes secondary courtyards. These courtyards let in light and helped to collect rainwater. Elaborately carved pillars served as roof posts. Rooms were used for living, storage, and cooking space.



3. Somolo-style house

The Somolo of present-day Burkina Faso traditionally built multistory houses with mud brick walls and roofs thatched with palm leaves. These dwellings had as many as 20 rooms, including living quarters, storage rooms, kitchens, and grinding rooms. (Vol. II); HUSUNI KUBWA PALACE (Vol. II); LALIBELA, CHURCHES OF (Vol. II).

Further reading: Nnamdi Elleh, African Architecture: Evolution and Transformation (New York: McGraw-Hill, 1996).

Arguin trading fort Fifteenth-century trading post built by the Portuguese off the Saharan west coast (present-day MAURITANIA). Portuguese traders had been active in the area as early as the 1440s, and they built the Arguin Island fort in 1448, hoping to capitalize on the West African coastal trade. The island was located in rich fishing waters that supported a large seal population. The Portuguese sent fish, sealskins, and oils back to Europe and simultaneously began to establish trade contacts with various Arab and nomadic peoples from the African continent.

Another reason for the choice of Arguin as the location for the trading fort was so that the Portuguese might intercept some of the goods carried by the GOLD caravans on their way to MOROCCO. Gold, however, was not the only reason for Arguin's prosperity. From the time they first arrived, the Portuguese raided coastal communities in order to secure African captives for the slave trade. By the end of the 15th century Arguin was a flourishing trading center at which the Portuguese exchanged cloth, luxury goods, and horses for gold and other items.

See also: AGE OF DISCOVERY (Vol. II); CARAVANS (Vol. II); PORTUGAL AND AFRICA (Vols. III, IV, V).

Further reading: D. Birmingham, *Trade and Empire in the Atlantic*, 1400–1600 (New York: Routledge, 2000).

Arochukwu Oracle (Arochuku) The authority through whom Chukwu, the supreme god of the Aro people, spoke. Well before the arrival of Europeans in the 16th century, Arochukwu was an Aro trading settlement, located about 60 miles (96.5 km) from the coast in what is now southern NIGERIA. The Arochukwu Oracle was established as the final judge in all disputes among the Aro, an IGBO subgroup. The oracle, therefore, provided the Aro with tremendous power, which they used to organize a lucrative trade network. Through their successful trading efforts, the Aro became the primary merchant class of Igboland, helping them to accrue wealth and power that continued to increase even after the arrival of Europeans. The process continued well into the 16th century.

art During much of Africa's history, art, especially in the regions south of the Sahara, was designed to reflect all aspects of life. Many of these works were highly functional, including such items as BEADS AND JEWELRY, POTTERY, household furnishings, cups and spoons, CLOTH AND TEXTILES, and even certain types of weaponry.

Other works gained importance or value because they were created with certain methods of production or in accordance with particular religious beliefs, cultural practices, or inspirations. Products like these frequently are based upon societal myths as well as on both FAMILY and regional history. One of the best-known forms of such art is the various masks used for initiation rites and FESTIVALS, as well as for the ceremonies and activities of secret societies. Other such art forms include sculptured figures linked to ancestor veneration, ritual objects, shrines, and burial displays.

The LUBA people of the Congo traditionally made wooden memory boards, known as *lukasa*, whose shape, beadwork, and engravings were codes that expressed ancient myths, clan lineage, and medicinal formulas.

One of the most fascinating examples of this traditional art is produced by the BOBO people, in present-day BURKINA FASO, who still make traditional leaf masks based on ancestral practices and beliefs that regard leaves as a revelation of the creator god, Wuro. Similarly, KONGO groups like the Pende traditionally make small IVORY faces, which are worn as pendants and which represent venerated figures.

Archaeological excavations at Igbo Ukwu have unearthed a wealth of artwork associated with a former palace and adjoining temples. Of the nearly 800 bronze sculptures recovered at that site, many were naturalistic and stylized images of deities, ancestor figures, and totem animals. Others involved forms, symbols, and styles linked to the rituals of reigning kings and their lineage clans. Radiocarbon dating methods have dated some of this recovered art to the ninth century.

Wood, stylized with seashells, beads, or feathers, was by far the most widely used material for these works made in accordance with long-standing traditions. Styles varied greatly from region to region and were influenced by their intended use. Those objects associated with the DOGON of the MALI EMPIRE, for instance, have always been invested with symbols that convey the people's spiritual beliefs. These beliefs are extended to the Grand Mask worn at celebrations of renewal every 60 years. The making of the Grand Mask required appropriate prayers and

offerings to the tree that was used for the mask's wood, as well as protective measures taken by the individual who chopped it down. Another traditional art form of the Dogon involved the ancestor figure with raised arms. Preserved in the caves of the Bandiagara Escarpment, these figures have been dated by radiocarbon methods to the 15th century. The upraised arms on these figures have been interpreted by some to be either a symbolic appeal for rain or a gesture associated with rites of harvest.

Other artworks, and ones that are perhaps even more widely associated with the middle centuries, make up the body of art created to acknowledge the formality and rank associated with divine kingship. With the advent of the Iron Age, artists appear to have been supported and commissioned by the rulers of the state. These artists increasingly turned to IRON, BRONZE, and COPPER for their durability. These metals also were desirable because they potentially offered a number of different results, depending upon which methods were used. Bronze, copper, and brass were often melted and



These Ashanti fertility statuettes, now in the Musée Nationale des Arts Africains et Océaniens, in Paris, were created in a traditional Ashanti style. To enhance her fertility, a woman would carry one of these statuettes on her back, nurturing it and bathing it as if it were a real child. @ Archivo Iconografico, S.A./Corbis

shaped in casts, in open molds, or through the LOST-WAX PROCESS, also known as ciré perdue.

In addition, steel and iron were forged and hammered. As a result, in some regions, metalwork was placed within a ritual context, largely under the domain of local BLACKSMITHS. BAMBARA blacksmiths, or NYAMAKALAW, for example, were organized into special clans responsible for making iron sculpture. Their power, known as NYAMA, was associated with the gods. In order to harness nyama, the nyamakalaw fashioned small protective iron amulets, the creation of which became one of their specialities.

The YORUBA, considered by many to have been the most prolific producers of sculptured art in Africa, created works that honored their kings as well as the deities that were known as orishas. At ILE-IFE, the city-state associated with the beginnings of Yoruba culture, naturalistic sculptures in terra-cotta and bronze have been recovered. These sculptures appear to have been made between the 12th and 15th centuries. This Yoruba art influenced the neighboring kingdom of BENIN at some point during or shortly after the 15th century, leading to the production of a brilliant range of commemorative artwork in that state as well. Although numerous detailed plaques and naturalistic busts of human figures have been recovered from excavation of sites related to this former kingdom, little is known of these sculptures original context except that the busts likely represented former reigning kings, or obas.

See also: AKAN (Vols. I, II, III, IV); ART (Vols. I, III, IV, V); INITIATION RITES (Vol. I); MASKS (Vol. I); SECRET SO-CIETIES (Vol. I).

Further reading: Rosalind J. Hackett, Art and Religion in Africa (London: Cassell, 1996); Laure Meyer, Art and Craft in Africa (Paris: Terrail, 1995); Jocelyn Murray, ed., Cultural Atlas of Africa (New York: Checkmark Books, 1998).

Ashanti (**Asante**) Subgroup of the AKAN people who have long lived in regions of present-day GHANA, TOGO, and IVORY COAST. The Kumasi, Mampong, Bekwai, Kokofu, Nsuta, Dwaben, Effiduase, Asokore, Ejisu, Bonwire, Assumigya, and Senfi are all Ashanti peoples. They speak a Twi subset of the Niger-Congo language family.

Ashanti life prior to the 16th century is known only through oral history. Several versions of their beginnings exist, but they all concur that the Ashanti were originally part of a unified Akan clan that included the FANTE, Wassaw, and other Twi-speaking peoples. It is probable that an invading group forced the Akan people to flee south toward the forest. They eventually migrated to the coast and settled in small villages.

Sometime along their journey to the coast, the Akan split into two groups, the Ashanti and the Fante. According to one legend, FULANI invaders destroyed their crop fields, forcing the Akan to forage for FOOD. They collected *fan* and *shan*, two types of edible wild plants. The two groups then separated and were henceforth called the *Fan-dti* and *Shan-dti* (*dti* means "to eat").

Another oral history attributes the splitting and naming of the Akan people to a dispute with a ruling king. According to this version, a group of loyal subjects offered the king some *fan* out of tribute, while a group of rebellious subjects attempted to poison the king with the deadly herb *asun*. The groups derived their names from their offerings to the king, *Fan-ti* and *Asun-ti*.

Still another version attributes the split to a dispute between two factions of the Akan. In this version, one group left the kingdom and became known as the *Fa-tsiw-fu* (people who cut themselves from the main body). The Akan who remained rejected a request by the king to restore peace among the two groups. As a result the latter became known as the *Asua-tsiw-fu* (people who refused to listen).

The Ashanti traditionally organized themselves into matrilineal clans. Their primary means of subsistence was farming, but they were also known as master weavers, potters, and metalworkers. They practiced ancestor worship, but the traditional religion centered on the worship of a single deity known as Onyame.

See also: ANCESTOR WORSHIP (Vol. I); ASHANTI EMPIRE (Vols. III, IV); GOLDEN STOOL (Vol. III); WASSAW (Vol. III).

Further reading: Ivor Wilks, Forests of Gold: Essays on the Akan and the Kingdom of Asante (Athens, Ohio: Ohio University Press, 1993).

Asmara (Asmera) City established as the capital of ERITREA during the 14th century. According to traditional folklore, the name Asmara symbolizes unity, a testimony to the efforts of local women who worked together to bring an end to the bloodshed among their warring villages. Historically, Asmara functioned as an important trading port during the time when it was part of the former kingdom of AKSUM. After that, Asmara may have declined for a brief period. It was later restored through the efforts of Emperor ZARA YAKOB (1434–1468), becoming a vibrant, cosmopolitan city that attracted traders from Arabia, Europe, and India.

See also: ASMARA (Vols. III, IV); RED SEA TRADE (Vol. II).

Audaghost (Awdaghost, Awdaghust) Important West African commercial center during the ninth through 11th centuries. Audaghost was a town bordering the southwestern SAHARA DESERT and was the terminus of one of the main TRANS-SAHARAN TRADE ROUTES. As a primary trade town within the GHANA EMPIRE, it attracted North African merchants, who took advantage of the lucrative GOLD trade controlled by Ghana's kings.

Despite its location, Audaghost had an abundant supply of water. This allowed for widespread AGRICULTURE and animal husbandry, enhancing its role as an important trade center. As a result Audaghost was a wealthy town whose residents lived in relative luxury. By the end of the 11th century, it had been incorporated into the Ghana Empire. During the 11th and 12th centuries, however, as Ghana's power was declining, new trade routes to the east diminished Audaghost's importance.

Augila (Aujila, Aoudjila) North African commercial trading center that flourished during the height of ARAB COASTAL TRADE. Located near ancient Cyrenaica in LIBYA, Augila was a Berber settlement, largely shaped by the extensive Arab trade routes that passed through it over the centuries. Before the arrival of the ARABS in the seventh century, Augila supported traditional patrilineal clans (*qabila*). Clan leaders (sheikhs) served as the political heads of the villages. Although exposed to CHRISTIANITY in the sixth century, Augila was more extensively influenced by ISLAM. The first contact with Muslims probably occurred in 641 when Arab invaders conquered the North African coast. Islam quickly took root in places like Augila, thus facilitating Arab trade in these

Augila was an important stop along the trade route connecting trade cities near Lake Chad, in the interior, to CAIRO, a central Fatimid commercial center. This same trade route also served as a Muslim pilgrimage road, which helped to spread Islam throughout North Africa. Through slavery, humans were the primary trade commodity, although cloth and leather were also sought from the Sahara interior.

See also: Cyrene (Vol. I); mediterranean sea (Vol. II); trans-saharan trade routes (Vol. II).

al-Azhar Mosque and university in EGYPT and an ancient center of Islamic and Arabic studies. The mosque of al-Azhar was built in central CAIRO in 970, shortly after the FATIMIDS came to power in 969. Although the origin of the mosque's name is uncertain, it is believed to be linked to Fatima al-Zahra, the daughter of the Prophet MUHAMMAD (c. 570–632).

Al-Azhar was originally used as a place for religious worship and Islamic celebrations of the Ismaili-Shiite sect. Soon after its construction, however, the Fatimid caliph established a *halaqa*, or tutoring circle, which quickly became the basis for Azharite education at al-Azhar. Under Fatimid rule the university became a focal point for the teaching of Islamic law and theology, as well as of the ARABIC language. Al-Azhar was financially supported by the Fatimid caliphs, who were interested in spreading Ismaili-Shiite doctrine throughout Egypt. When the Ayyubids

took hold of Egypt, during the 12th century, al-Azhar's teachings were changed over to Sunni teachings, and it lost its importance as a place of learning in the Islamic world. After 1250, under the leadership of Mamluk vicesultan Izz al-Din Aydmer, al-Azhar's importance was re-

vived, and it attracted a large number of scholars, making the university a center of teaching for the Islamic world once again.

See also: Islamic centers of learning (Vol. II); maliki sunni doctrine (Vol. II.)

B

babalawo The highest ranking of the YORUBA priests. *babalawo*, who are known as "the fathers of the mysteries," are priests of the oracle divinity Orunmila in the Yoruba faith, which developed its recognizable forms by 500 CE.

The Yoruba practice Ifa is a divination system that utilizes priests like the *babalawo* to connect with different gods. As one of those gods, Orunmila is an important part of Yoruba daily life. He is consulted before an individual starts any major project. The Yoruba believe that only the *babalawo* can connect spiritually with Orunmila. Through the *babalawo* the Yoruba can ascertain Orunmila's wishes and act accordingly.

To become a *babalawo*, a Yoruba man must spend several years studying Ifa divination. During his apprenticeship, he learns the sacred chants and recitations that will be used to summon Orunmila and the other gods. A *babalawo* apprentice abstains from certain foods and lives an ascetic life to prepare for his role as priest. The Yoruba believe that purity allows the *babalawo* to connect with the divine through prayer. If the *babalawo* succumbs to evil, Orunmila may become angry and call for his death.

Once initiated, the *babalawo* traditionally dresses in white to symbolize his purity. He wears a palm-fiber charm and carries a fly whisk. For ritualistic ceremonies, he will also shave his head. At the beginning of a ceremony for a client, the *babalawo* sits on a mat in front of a traditional divining board. He then scatters a thin layer of special dust, *iyerosun*, on the board and invokes Orunmila by tapping on the tray and chanting. When the spirit has been summoned, the *babalawo* takes 16 sacred palm nuts (Ikin) in his left hand and passes as many as he can into his right.

Depending on the number of nuts remaining in his left hand, he will make a mark on the dusted board. The process is repeated eight times, until a pattern emerges in the dust. By reading the pattern, the *babalawo* interprets Orunmila's wishes and passes the message to his client. After he has interpreted Orunmila's message, the *babalawo* recommends the appropriate ritualistic sacrifice that will please the gods and solve his client's problem.

Bachwezi See CHWEZI DYNASTY.

Baganda See GANDA.

Bagauda (c. 1000) Founder of the Kano kingdom

Bagauda was the first in a long line of *sarkis*, or kings, who ruled the KANO kingdom and served as both political and spiritual leaders. According to lore, Bagauda's grandfather, Bayajida (or Bayajidda), was the common ancestor of the founders of the Hausa states. The traditional "Song of Bagauda" gives some insight into the history of the Kano kingdom, but most of what is known about Bagauda has been attained from the KANO CHRONICLE, which was written down in the Hausa language around 1890.

Baggara (Bakara, Baqqara) Pastoral group of people who have long inhabited the region from Lake Chad to the Nile River, an area that comprises the modern-day countries of CHAD, CENTRAL AFRICAN REPUBLIC, and Republic of the SUDAN. Baggara—from the Arabic baqqara,

meaning "cow"—is a collective term which describes the cattle-raising peoples who began migrating from the area near the Red Sea during the 12th and 13th centuries. As they migrated, the Baggara maintained their traditional nomadic way of life. Baggara peoples traditionally identified themselves as members of their subgroups before the collective group. Those subgroups include the Shuwa Arabs, the Hawazma, the Ta'isha, and the Habbania, among others.

See also: CHAD, LAKE (Vol. I); NILE RIVER (Vol. I); PASTORALISM (Vols. I, IV).

Further reading: Ian Cunnison, Baggara Arabs: Power and the Lineage in a Sudanese Nomad Tribe (Oxford, U.K.: Clarendon Press, 1966).

Bagisu See GISU.

Bahinda See HINDA.

Bakongo See KONGO.

al-Bakri (c. 1094-unknown) Arab scholar

Al-Bakri was noted for his work in the fields of geography, RELIGION, philosophy, and botany. Best known for the work *Book of the Roads and Kingdoms*, which discussed the political, social, economic, and cultural environment of al-ANDALUS (Muslim Spain) and North Africa through the middle of the 11th century. Although he never traveled abroad, al-Bakri meticulously gathered information from the personal accounts of those familiar with the region. The result was an amazingly accurate and detailed historical study.

Bali Southern Ethiopian state bordered by the Shebelle and Ganale Doria rivers. Originally inhabited by the SIDAMO people, who followed a traditional, animistic RE-LIGION, the area had been extensively penetrated by ISLAM by the 15th century. At that time the Muslim Walashma dynasty, which became a dominant force in the region, rebelled against the tributary rule imposed by Ethiopian emperor ZARA YAKOB (r. 1434-1468). Many smaller traditional societies followed suit, as did the Muslim chieftain Mahiko of neighboring Hadya. The combined forces of these groups attacked the indigenous Christians of the region. Conflict continued during the reign of Yakob's son, Baeda Maryam, who ruled from 1468 to 1478. Bali is also noted for its holy mountain, Abul Qasim, to which people made pilgrimages to pay homage to Muslim sheikh Hussein for the miracles he reportedly performed there.

Further reading: Richard Pankhurst, *The Ethiopian Borderlands* (Lawrenceville, N.J.: The Red Sea Press, 1997).

Bamako Located on the Niger River, the capital and largest city of present-day Republic of MALI. From the 11th to the 15th centuries, Bamako was one of the important ISLAMIC CENTERS OF LEARNING of the MALI EMPIRE. When the Mali Empire fell in the 16th century, the town became a BAMBARA trading center.

Bambara (Bamana) MANDE people who settled in regions of present-day Republic of MALI. The Bambara were a part of the powerful MANDINKA empire (fl. 1235–1400). They speak Bamana, a language of the Niger-Congo family of languages. Prior to the arrival of Islam in the region, the Bambara were known as the Bamana. They rose to political prominence after 1600, when they established independent Bambara kingdoms at Segu and Kaarta.



Fashioned in the form of a woman, this 20th-century Bambara wood-and-metal door lock from Mali is 19 3/4 inches high and 15 1/8 inches wide (47.7 cm high and 38.5 cm wide). It utilizes methods, materials, and designs that are hundreds of years old. © *North Carolina Museum of Art/Corbis*

The people who make up the Bambara did not refer to themselves as such. The name *Bambara* means "infidel" or "unbeliever," reflecting the fact that they staunchly resisted ISLAM after the Muslim leader SUNDIATA (d. 1255) came to power in the 13th century. Though many were nominally converted to Islam, most Bambara continued to practice their traditional RELIGION based on ancestor worship. They also worshiped a creator god, Ngala (sometimes called Bemba), and several lesser gods related to air, fire, water, and earth.

Early Bambara society centered on AGRICULTURE, animal husbandry, and trade. The Bambara are recognized as one of the first groups to develop advanced plowing techniques. Their staple crops included rice, millet, and sorghum.

See also: Ancestor Worship (Vol. I); Bamako (Vol. II); Bamana (Vol. I); Bambara (Vol. III); Chiwara (Vol. I); Kaarta (Vol. III); Mali Empire (Vol. II); Numuw (Vol. II); Nyama (Vol. II); Nyamakalaw (Vol. II); Segu (Vol. III).

banana Vitamin-rich fruit that is a staple crop grown in present-day ETHIOPIA, CENTRAL AFRICAN REPUBLIC, CAMEROON, GUINEA, NIGERIA, and UGANDA, among other tropical countries. It is from the genus *Musa* and the family Musaceae. Native to India and China, the banana was introduced to Africa by East Coast traders—either by Indonesian MERCHANTS, or Arab merchants who had obtained it from the Indonesians—during the second half of the first millennium. By the 10th century it had spread to the African interior and replaced the yam in many areas as the staple FOOD. Knowledge of the banana presumably spread from the Pare Mountains to the eastern interior. In the West, it spread from MALAWI and the Zambezi River basin through the CONGO BASIN and West Africa.

Simultaneous with the spread of the banana, revolutionary agricultural techniques emerged to accommodate its production. Highland planting, used in places like eastern TANZANIA, was a system of regulated irrigation and manure fertilization that produced a superior banana crop. In other regions of Africa, agricultural techniques similar to highland planting were developed independently of the Tanzanian methods.

Several types of bananas have been cultivated in Africa since their introduction more than 1,000 years ago. The Cavendish, or dwarf, banana is found in southern Africa; the plantain is grown in warm coastal regions; and the common banana (*M. sapientum*) is found throughout

the continent. The banana plant flourishes in loose, well-drained soil and humid climates like those of tropical Africa.

Growing up to 30 feet (9 m) high, the banana plant is a giant shrub with an underground stem called a rhizome. Above ground, the stem forms a false trunk of leaf-stalk bases and resembles a tree trunk. Towering 10 to 20 feet (3 to 6 m) tall, the trunk is topped by many large leaves measuring 10 to 11 feet long (3 to 3.5 m). A flower emerges from the top of the plant that bends to the ground, heavy with clusters of fruit. Each cluster, known as a hand, has 50 to 150 individual bananas.

The banana plant does not require pollination to bear fruit. Therefore, fruit production is essentially continuous after the first harvest. When the first crop matures, in 10 to 15 months, the plant is cut to the ground to regrow. The stem sprouts several new growths, some of which are pruned, while others are allowed to grow into mature plants. Within six months a new banana crop will be ready to harvest, and the cultivation process is repeated throughout the life of the plant.

When ripe, bananas are an excellent source of potassium, carbohydrates, and vitamins C and A. For this reason they were an important addition to the early African diet. Most varieties are eaten raw, except the plantain, which must be cooked. A plantain has the highest starch content of banana fruits because it does not become sweet when it ripens like other varieties. Today, most bananas are picked when green and sent to distribution centers for final ripening to ensure freshness for shipping throughout Africa and abroad. Although it has been grown in Africa for hundreds of years, the banana remains an important staple of African FOOD production.

Banda AKAN trading state located in the forest zone of present day GHANA. Banda reached its height of influence in the 14th and 15th centuries. Banda was probably founded around the same time as the founding of the neighboring Akan state of BONO. Though little is known about the Banda kingdom before the 17th century, it is referred to in ARABIC texts from the 14th century, and it is likely that the kingdom emerged in the 13th century, along with development of the West African GOLD trade.

Banda was ruled from the city of Begho, a forest trade center located in the southern region of the kingdom. By the 15th century DYULA traders had established settlements in Begho to take advantage of the important trade routes between the Akan states and the MALI EMPIRE. During the 16th century the gold trade in the area was curtailed considerably and, though Begho would remain an active commercial center, the Banda kingdom no longer wielded influence in the area.

See also: BANDA (Vol. III); BEGHO (Vol. III); WANGARA GOLD FIELDS (Vol. II).

Banjul Present-day capital city of The GAMBIA, located at the mouth of the GAMBIA RIVER. Archaeological evidence suggests that the coastal area around Banjul was inhabited as early as 750. Portuguese explorers visited the area in the 15th century, and British traders followed soon after.

See also: BANJUL (Vols. III, V); PORTUGAL AND AFRICA (Vols. III, IV, V).

Bantu expansion Massive movement of Bantu-speaking peoples across subequatorial Africa. This process took place over a couple of millennia. The origins of Bantu-speaking people can be traced to the border region of present-day NIGERIA and CAMEROON beginning about 1000 BCE. At that time they began to migrate to the surrounding savanna regions and tropical rain forests. They settled along the GABON coast, where they initially split into two distinct groups, the Western and Eastern Bantu.

The reasons for the split and subsequent expansion are unclear. Early historians speculated that they coincided with advances in IRON technology, but new theories place more emphasis on the introduction of new crops. Other theorists believe that the Bantu expansion was driven by pressure from encroaching neighbors, or that they were forced to migrate in response to changing climatic conditions in the Sahara. The Western Bantu moved toward ANGOLA, while the Eastern Bantu headed southeast toward the Great Lakes region. The bulk of Bantu expansion occurred during the first millennium CE.

The Bantu-speaking peoples prospered in their new territories, adapting to the region and local customs. Although most of the Bantu dispersion had occurred by the 11th century, the Bantu speakers continued to merge with native groups. Organized Bantu towns and kingdoms began to emerge, replacing the early loose associations. In the Indian Ocean coastal areas, Bantu speakers developed more complex societies as they came in contact with Arab traders. Shungwaya, an extinct Bantu kingdom along the East African coast, reached its height from the 12th to 15th centuries. The success of the kingdom of Shungwaya indicates that the Eastern Bantu were prospering by the 12th century.

Three distinct Bantu groups emerged along the eastern coast: the Sabaki, Waseuta, and Ruvu. These groups, particularly the Sabaki, intermixed with and influenced the local hunters and gatherers. Farther to the south, the Waseuta were known for integrating Indonesian crops into their traditional planting techniques. The Ruvu split into two groups, the East Ruvu and the West Ruvu. The East Ruvu inhabited the lush lowlands, enabling them to grow the same Indonesian crops as their Waseuta neighbors. In contrast, the West Ruvu subsisted on grains and livestock due to the drier climate. At the same time several Bantu groups settled along the southern edge of the eastern coast near Lake Nyasa. Between 1100 and 1600,

the Kilapwa and Songea Bantu migrated throughout the region, absorbing local populations along the way. In the area around Lake Victoria, Bantu-speaking peoples settled between Mara and the Kavirondo Gulf. A second group settled further to the south, near Mount Elgon.

Further inland, in KENYA and TANZANIA, scattered Bantu groups had settled among the Nilotic and Southern Cushitic people by the 12th century. Their willingness to shift from traditional root crops to the millet and sorghum of the native inhabitants allowed the Bantu population to increase rapidly. By the 16th century major expansions and diversification in these areas occurred among the Takama Bantu. The Bantu in the mountain regions of Kilimanjaro and Kenya were responsible for the development of highland AGRICULTURE that could support an essential new crop, the BANANA. Closer to the Great Lakes, the Bantu intermixed with pastoralists.

The expansion of the East Bantu-speaking peoples continued pushing to the south. The Shona (or their immediate ancestors) were responsible for developing the major state centered at GREAT ZIMBABWE. Located on the central plateau inland from the coastal lowlands, it thrived from about 1100 until 1450. The southern-most Bantu speakers were the Nguni sub-group, with the Xhosa, who settled in what today is the Eastern Cape Province of South Africa.

The Bantu expansion came to a halt when it reached land that was unsuitable for rain-fed agriculture and insufficient to support grazing. It did not, for example, extend into the more arid regions of southern Africa such as Karoo and the Namib Desert.

There were too many Bantu-speaking subgroups to chart them all in detail. Each developed its own customs and traditions as it intermixed with local peoples. As a result, Bantu speakers are connected by the language they speak, and not by social, economic, or religious customs.

See also: BANTU EXPANSION (Vol. I); BANTU LANGUAGES (Vol. I).

Further reading: Christopher Ehret, *An African Classical Age: Eastern and Southern Africa in World History, 1000 BC to AD 400* (Charlottesville, Va.: University of Virginia Press, 1998).

Banu Marin See MARINIDS.

Banyoro See NYORO.

Bariba (Borgawa) Ethnic group of the Borgu region in present-day northern Republic of Benin and Nigeria. In precolonial times Bariba was best known for its Iron-working. The Bariba are one of the three subgroups of the Bargu (the Borgo and Borgenci being the other two)

that speak a Voltaic dialect belonging to the Niger-Congo language family. Early Bariba people may have been the Wasangari. The Wasangari were precolonial raiders of Batonum, Mokole, Boko, and FULANI descent. Other theories attribute Bariba ancestry solely to the Batonum.

Traditional Bariba dwellings were mud-brick structures organized around a courtyard that served as the kitchen. The Bariba were accomplished CRAFTSPEOPLE, sometimes recognizable by their unique woven hats (which some older Bariba still wear today), but they were mostly known for their work with metal.

The Bariba ethnic group still has a presence in regions of Nigeria and the Republic of Benin and also in parts of Burkina faso and Togo.

See also: Bariba Metallurgy (Vol. II); Niger-congo languages (Vol. I).

Bariba metallurgy Metalworking techniques of the BARIBA, an ethnic group that inhabited the Borgu region in NIGERIA and and present-day Republic of BENIN. Due to the abundance of IRON ores found just beneath the earth's surface in Borgu, IRONWORKING was common in traditional Bariba societies. For the Bariba, ironworking involved mining, ore preparation, fuel collection, furnace building, smelting, refining, and smithing.

Mining was a FAMILY affair that occurred over a period of several months in order to build a reserve large enough for smelting. The most common fuels used by the Bariba were slow-burning hardwoods, which were placed in termite clay furnaces where smelting techniques were used to separate the iron from slag. The iron was then worked by a smith, who was held in high esteem in Bariba culture.

Like other groups, the Bariba considered metalworking a sacred rite, so elaborate ceremonies accompanied the smithing process. They believed that knowledge of ironworking was passed to smiths from God through an earthly intermediary. This intermediary existed in the form of a sea crab, which the Bariba believed lived in the anvil of the smith's forge. The Bariba often sacrificed goats out of respect for the crab, and they believed that anyone who touched the smithing tools would be cursed with illness.

See also: METALLURGY (Vol. I); METALWORKING (Vol. I).

bark fiber The soft inside layer of the protective outer covering of trees. For centuries, it has been woven into a light, versatile cloth throughout Africa. The history of bark fiber production is not clear. Archaeological evidence suggests that it originated in Central Africa and moved east into KENYA, TANZANIA, MOZAMBIQUE, and MALAWI. While it is unknown when bark fiber production began, the most prolific periods of bark cloth production on

record occurred in the 18th and 19th centuries, before Europeans brought substantial amounts of their own cloth to Africa. By the mid-20th century bark fiber production had virtually disappeared in favor of more durable and easily obtainable European cloth.

Bark cloth was typically produced by harvesting the inner bark of *Ficus* and *Brachystegia* trees. Both of these trees could survive only in the wet regions of Africa, so bark cloth was not made in the desert regions. The trees were easy to cultivate and matured quickly. They were ready to harvest only three years after planting. The first harvest always yielded poor quality fiber, but by its fourth harvest, the tree reached its prime. Trees could be harvested for 20 to 30 years if the bark was stripped annually to prevent the healing skin from becoming too stiff.

Many African peoples practiced a bark harvesting ritual. Those who participated in the harvest had to abide by strict rules. For instance, the cutter was not allowed to drink anything or have any oil on his body before cutting. It was considered bad luck if he perspired on the bark, and he had to wash the bark in cold water if the tree had an unusually large amount of sap. To prevent the trunk from drying, the cutter worked in the early morning or late afternoon. He would cut a horizontal slash around the base and top of the trunk and then make a vertical cut down the length of the tree. He could then peel off the bark in large rectangular sections. In UGANDA, a harvester covered the tree trunk with animal dung and wrapped it in BANANA leaves to accelerate the healing process.

The harvested bark was soaked in water for several days until it was soft enough to remove the inner bark fibers. A wood mallet was then used to beat the bark pulp, which caused the fibers to intertwine. After folding and pounding the cloth numerous times, the cloth maker would wring out the excess water and set the cloth out to dry. The cloth would then be stretched and kneaded by hand for several hours, making it soft and pliable. The best cloths were thin, yet strong, and relatively free from holes or patches.

By the time the cloth was finished, the bark fibers had become tightly intertwined into the fabric. Although it was not particularly strong, good bark cloth could be used for a variety of purposes. Many peoples used it as clothing, particularly for cloaks. It was also used to make burial shrouds. For instance, the bodies of dignitaries in southern Uganda would be wrapped in 50 or 60 of the cloths in preparation for burial. It could also be sewn into sacks to store grain, salt, or personal belongings. Many groups made lightweight bedding or floor mats from the cloth. The European settlers used it to make cushion covers and roofs for temporary shelters. Today, with modern technology, the arduous process of turning bark fiber into cloth is a dying African ART.

See also: CLOTH AND TEXTILES (Vols. I, II, III, IV, V).

Barmandana (Baramendena) (fl. c. 1050) Muslim ruler who brought Islam to the Mali Empire during the 11th century

Barmandana, a MANDINKA king, governed the MANDE-speaking peoples of the MALI EMPIRE as a *mansa*, or appointed caste leader. His position eventually evolved into that of a king.

During Barmandana's rule, Mali suffered a debilitating drought. According to legend, a visitor to the Mandinka court advised Barmandana that his conversion to ISLAM would bring rain. So the *mansa* adopted the faith and, so the story goes, the rains fell, thus encouraging several of Barmandana's subjects to convert also. The *mansa* didn't force any of his subjects to accept Islam, however. Instead, many Mandinka maintained their old beliefs, enjoying a religious freedom that was maintained for hundreds of years.

Mali, which during Barmandana's rule was a subordinate kingdom to the powerful Ghana empire, was served well by his conversion to Islam (even though most of the people of his kingdom continued to practice their traditional, non-Muslim Religion). Mali's status as a Muslim kingdom helped it to become incorporated into the developing Sudanic and Trans-Saharan trade routes, which were controlled by Islamic interests. Within a few centuries after Barmandana's rule, Mali would be the most powerful empire in West Africa.

See also: ISLAM, INFLUENCE OF (Vol. II, III, IV, V).

Basoga See soga.

Batoro See TORO.

beads and jewelry Items often used in Africa for trade and body ornamentation. Although many African groups used them differently, beads and jewelry were an important part of both special rituals and daily life. Beads often decorated clothing, jewelry, sheaths for staffs, masks, and various religious objects. Depending on custom, jewelry was made in a variety of styles and materials. Items made of GOLD, silver, COPPER, cowrie shells, IVORY, beads, and clay have been found in different parts of Africa. To gain a broader understanding of practices throughout Africa, the individual groups must be explored.

A rich display of bone, BRONZE, ivory, and gold jewelry as well as glass beads was found at archaeological sites of the IGBO culture in present-day NIGERIA, in West Africa. It is thought that these materials were imported in the eighth century from lands in the ancient GHANA EMPIRE Early Berber traders probably brought them to the area. The Ghana Empire, located in the western SUDAN, was a powerful and wealthy kingdom, with vast supplies of gold, ivory, and silver. Intricate bracelets, necklaces, and pendants have been found at early sites in the region. Stylistic similarities between early Ghanaian jewelry and that of neighboring kingdoms indicate extensive contact between early Sudanese civilizations.

The SAO people of the Chari Delta near Lake Chad got their inspiration from Mediterranean and Nilotic traders. Their copper, silver, and clay jewelry has an international flair that emerged sometime in the 10th century. In the region of present-day Democratic Republic of the CONGO, Bantu speakers made copper wire bracelets, copper beads, and ivory necklaces as early as the eighth and ninth centuries. For many of the semi-nomadic people of the African interior, jewelry was made from materials more easily obtainable like shells and beads. Although contact with coastal traders influenced the jewelry stylistically, it was not until ARABS penetrated the African interior in the ninth century that jewelry began to reflect external influences.

Around the same time, the ASHANTI of present day GHANA, along the Gold Coast, prospered as gold traders. Masks, pendants, and jewelry were produced in large quantities. They were primarily used in religious ceremonies and worn by royalty. Gold rings on chains were popular among aristocrats. Beads, prevalent in Ashanti society, decorated ceremonial items like masks and were even used as currency in the early SALT TRADE and other transactions.

Some African peoples like the FULANI of West Africa used decorative body painting as a form of jewelry. They also braided cowrie shells, silver, or beads in their hair and decorated their garments with chains. Copper anklets were worn to indicate the age and status of the wearer.

See also: COWRIE SHELLS (Vol. I); CRAFTSPEOPLE (Vol. II); MASKS (Vol. I); MONEY AND CURRENCY (Vol. I, II, III, IV, V).

Beja Ethnic group, also known as Hedareb nomads, located in the eastern Republic of the SUDAN, and parts of ERITREA, ETHIOPIA, and EGYPT. For much of their history, the Beja were considered "pagans," and they were one of the few groups to resist both CHRISTIANITY and ISLAM. However, as early as the sixth century, some Beja did become Christians when the regions of Ethiopia and Eritrea they inhabited made up the Christian kingdom of AKSUM.

When it was discovered that Beja territories held many GOLD mines, Muslim rulers in what is now Iraq dispatched troops to the region. After a few skirmishes, these troops subdued the Beja and forced them to pay annual tribute in gold. By the 14th century most Beja had been converted to Islam, primarily as a result of frequent intermarriage with the ARABS who settled in the region. Despite their embrace of Islam, however, many Beja groups continued to practice their traditional beliefs.

See also: BEJA (Vol. I).

Further reading: Harold G. Marcus, *The History of Ethiopia* (Berkeley, Calif.: University of California, 1995); The Diagram Group, *Peoples of North Africa* (New York: Facts On File, 1997); Antonio L. Palmisano, *Ethnicity: The Beja as Representation* (Berlin: Arabische Buch, 1991).

Benin, Republic of Country in coastal West Africa measuring approximately 43,500 square miles (112,700 sq km) that shares borders with NIGER and BURKINA FASO to the north, TOGO to the east, the Atlantic Ocean to the south, and NIGERIA on the west. During the medieval period, the history of the northern regions of Benin was tied to the wider trends in the history of the western Sudanic belt. Northern Benin became a center of large-scale iron making because of its rich and readily exploitable deposits of IRON ore plus the large quantities of trees that made excellent charcoal for smelting. These resources led the BARIBA people to develop their renowned BARIBA MET-ALLURGY.

Perhaps as early as the 12th century the AJA, who were an EWE-speaking people, moved from what is now Togo into the southern part of the country. Their principle village, ALLADA, emerged by the 16th century to become the capital of the area's most powerful state. That kingdom, also known as Great Arda, was ruled by a king aided by a body of elders, who wielded considerable political power. In the early 17th century a political dispute within the royal family led to the founding of the state that became DAHOMEY.

See also: BENIN, REPUBLIC OF (Vols. I, III, IV, V).

Benin, kingdom of Ancient EDO state located in present-day southern NIGERIA. (The Benin kingdom should not be confused with the present-day country of the same name.) For nearly 3,000 years Edo peoples have inhabited a large area west of the Niger River in what is now the Benin province of southern Nigeria. Originally, single-family settlements dominated the area; however, about the fifth century, village communities formed to provide families with greater defense and allow them more efficient use of natural resources.

While these communities developed a network of trade routes, successful villages grew into towns. One

such town, Benin, evolved into a hereditary monarchy ruled by a king, or *OBA*, and a court of hereditary chiefs, called *UZAMAS*. Benin remained a small Edo state until the 15th century, when, sometime after 1480, it was conquered by EWUARE (c. 1440–1480), a great warrior chief. Ewuare rebuilt the destroyed city around a centrally located grand royal palace. In the palace he housed the skilled artisans who created the ART for which Benin is known today.

During his reign Ewuare instituted the law of primogeniture, by which the son's reign would follow that of his father. Ewuare also expanded the borders of Benin, creating a sprawling kingdom by conquering neighboring peoples. There is some debate as to whether Ewuare was still *oba* when Portuguese MERCHANTS arrived late in the 15th century, but, in any case, Benin was powerful enough to maintain peaceful and cooperative trade with the Europeans.



This bronze head of an unnamed princess was made in the kingdom of Benin (c. 1360 to 1500). It is displayed at the Fogg Art Museum in Cambridge, Massachusetts. © *Burstein Collection/Corbis*

Benin art from the 14th, 15th, and 16th centuries is widely regarded as some of the best African art from that period. Artisans and CRAFTSPEOPLE were commissioned by the obas to create detailed BRONZE castings in the likenesses of celebrated royal family members. These bronze sculptures also had distinctive markings that helped the royal FAMILY to record its history. Other interesting items made by Benin's artists included IVORY carvings, bronze bells, and special hip or belt masks, which were worn by the obas during special ceremonies.

See also: BENIN, KINGDOM OF (Vol. III, IV); BENIN, BIGHT OF (Vol. III); BENIN CITY (Vol. III, IV, V); NIGER DELTA (Vol. I); NIGER RIVER (Vol. I).

Benue River Longest tributary of the Niger River, in West Africa. During the medieval period, the Benue was an important water highway for the TRANSPORTATION of trade goods and people. The Benue originates in the highlands of northern CAMEROON and flows into central NIGERIA. The fertile triangular region around the confluence of the two rivers has been home to a number of peoples, including the Nupe and Kwararafa (who established two of the minor HAUSA STATES), IGALA, Igbira, and Jukun. During the 14th and 15th centuries, these peoples were able to take advantage of the ideal farming conditions to carry on trade with the YORUBA states downstream and with the land CARAVANS that brought goods to and from the SUDAN to the north.

See also: KWARARAFA (Vol. III); NUPE (Vol. III).

Berbers Ethnic group of northwest Africa and the Sahara who established ruling dynasties that controlled much of North Africa and southern Spain from the 11th century to the 13th century. In the fifth century the Berbers constituted two distinct groups: agriculturalists who settled along the southern coast of the MEDITER-RANEAN SEA, and nomadic pastoralists who lived in the mountain passes and on the steppes of northern Africa. As early as the fifth century some of the Berbers who lived along the coast had become MERCHANTS and traded their agricultural goods and foodstuffs for manufactured Mediterranean goods.

The Berbers of the interior were largely assimilated by invading Arab Muslims beginning in the seventh century. By the 10th century Fatimid Berbers controlled much of EGYPT and the Red Sea coast, and the SANHAJA BERBERS controlled vast areas of the Sahara. By the 11th

century practically all of the Berbers of North Africa had converted to ISLAM. From the 11th to the 13th centuries these Islamic Berber clans dominated North Africa. Their most powerful ruling dynasties were the FATIMIDS, ALMORAVIDS, ALMOHADS, MARINIDS, Zayyanids, and Hafsids.

At the height of its power, the Berber empire included the African regions of MOROCCO, ALGERIA, LIBYA, EGYPT, and northern NIGER. They also controlled most of southern Spain, an area they called al-ANDALUS. Berbercontrolled cities in Africa included TUNIS, MARRAKECH, TLEMCEN, and al-Oahira (CAIRO) in the north, and TIM-BUKTU and AUDAGHOST, trans-Saharan trade centers of the western SUDAN. By the end of the 13th century Berber dynasties no longer held sway in the western Sahara, but the Berber people did assimilate into the Islamic Arab culture that assumed power in the region.

During the 14th and 15th centuries many of the trading routes in the Sudan were run by a semi-nomadic people called TUAREGS, who claim descent from the original Berber clans of North Africa.

See also: BERBERS (Vols. I, III, IV, V); NOMADS (Vol. I); SAHARA DESERT (Vols. I. II).

Further reading: Michael Brett and Elizabeth Fentress, The Berbers (Cambridge, Mass: Blackwell, 1996).

Beta Israel (Falasha) Ethiopian agriculturalists who long practiced the Jewish faith. The origins of the Beta Israel are unclear, and the many legends about their beginnings often conflict. However, it is clear that they were practicing their faith within various parts of ETHIOPIA well before the beginning of the Common Era.

The Beta Israel subscribe to religious and cultural practices similar to Judaism; their name, Beta Israel, means "House of Israel." They practice an ancient biblical form of Judaism, guided by the Orit (the Pentateuch, or first five books of the bible, translated into GE'EZ), but possess none of the post-biblical laws and interpretations collected in the Talmud. However, unlike conventional Jewish practice, they pray in Ge'ez, the ancient Ethiopian vernacular and liturgical language, and practice both male and female circumcision.

In the second half of the 12th century the legend of Prester John-a Christian priest who ruled over a vast empire in the East-began to circulate throughout Europe. In some versions of this legend, Prester John's kingdom is identified with Ethiopia (called Abyssinia at the time). Rumors based on these legends claimed that the Beta Israel were at constant war with Prester John and that their armies were advancing on Rome.

Various traditions explain the origins of the Beta Israel. One holds that they are an AGAW people who were converted to Judaism before the ancient Ethiopian kingdom of AKSUM was Christianized in the fourth century. The contrary tradition holds that they are Jewish migrants from EGYPT, possibly connected to the house of Dan (the fifth of the Twelve Tribes of Israel descended from the 12 sons of Jacob) who entered Ethiopia early in the common era. The word falasha means "stranger," "exile," or "immigrant" in Ge'ez and characterizes the distinctiveness of the Beta Israel within Ethiopian culture.

Although there is evidence that the Beta Israel were persecuted for assisting the Agaw, who resisted the rule of AKSUM (c. 900–1000), few facts are known about the Beta Israel until the Christian emperors of the SOLOMONIC DYNASTY began persecuting them in the 14th and 15th centuries. They had begun to be regarded as an identifiable group during Ethiopia's Heroic Age that began c. 1270, when many legends about Ethiopia's past began to take form. In the following century they had grown into a populous and prosperous community numbering in the many thousands.

By the 15th century ruling Ethiopian monarchs such as ZARA YAKOB (r. 1434–1468) and his son Baeda Maryam (r. 1468–1478) were actively engaged in warfare against the Beta Israel. These organized massacres led to heavy losses among the Beta Israel.

See also: BETA ISRAEL (Vols. I, III, IV, V).

Further reading: Steven Kaplan, The Beta Israel (Falasha) in Ethiopia: From Earliest Times to the Twentieth Century (New York: New York University Press, 1992).

Betsimisaraka Ethnic group of the island of MADAGAS-CAR, located off East Africa. Primarily fishers, traders and farmers, the Betsimisaraka lived along a narrow section of the eastern Madagascar coast. Their ancestors were a mix of African, Malayo-Indonesian, and Arab peoples who spoke the West Austronesian language of MALAGASY. This diverse group of people became known as the Betsimisaraka, which translates literally as "the inseparable multitude." Before establishing their own kingdom in the early 18th century, the Betsimisaraka were pirates, sailors, whalers, and fishermen.

See also: betsimisaraka (Vol. III); indonesian colonists (Vol. II).

Bigo (Bigo bya Mugenyi) Archaeological site in present-day UGANDA, dating to the 14th and 15th centuries, known for its massive earthworks. Located on the Katonga River, Bigo was probably one of the capitals of the rulers of the CHWEZI DYNASTY, who ruled the KITARA COMPLEX of chiefdoms. Archaeological evidence points to its origins around the mid-14th century. Excavations revealed that the site's inhabitants raised a substantial number of cattle and abandoned the area in the mid-16th century when the Nilotic-speaking LUO people encroached on their territory.

Bigo is best known as the site of large earthworks built and occupied between about 1350 and 1550. The longest of these vast ditches stretch for approximately 6.5 miles (10.5 km). In many places carved from solid rock, the earthworks are up to 20 feet (6.1 m) deep and 30 feet (9.1 m) wide. The purpose for these earthworks is not fully understood, but they clearly required a large LABOR force to construct.

Further reading: J. E. G. Sutton, Ntusi and Bigo: Farmers, Cattle-herders and Rulers in Western Uganda, AD 1000–1500 (Nairobi, Kenya: British Institute in Eastern Africa, 2000).

Bilad al-Sudan Expression in Arabic meaning "Land of the Blacks." Bilad-al Sudan was the term generally used by Arabs to describe the area south of the Sahara in western Africa and located above the forest belt. ISLAM came to Africa in the seventh and eighth centuries. The Dyago dynasty of the kingdom of Tekrur converted to Islam in 850 and were the first black people to become Muslims. Their territory was given the name Bilad-al Sudan by Islamic geographers and historians.

In geography, the term the SUDAN refers to the strip of semiarid land between the lower edge of the Sahara and the equatorial rain forests, as well as the region south of the Sahara in the present-day Republic of the SUDAN.

The introduction of Islam led to increased trade, wealth, and literacy in western Africa. Within this dynamic setting, the three great empires of GHANA, MALI, and SONGHAI developed. The work of Muslim scholars of the time has allowed a great deal to be known about the history of Bilad-al Sudan prior to the era of European contact and exploitation that became prevalent after 1500.

See also: ISLAM, INFLUENCE OF (Vol. II, III, IV, V); SAHARA DESERT (Vols. I, II).

Biram One of the seven independent HAUSA STATES located between the Niger River and Lake Chad. According to Hausa oral traditions, Biram was founded and ruled by a man named Biram, the son of Bayajida and the princess Magira, of Bornu. As with the other Hausa states, Biram was an important trading center. It was also the original seat of the Hausa government.

Bissau Important port city of the MALI EMPIRE from the 13th to the 15th centuries. Located at the mouth of the GEBA RIVER on the Atlantic Ocean, Bissau was populated primarily by the Balanta, Fula, and Manjaca peoples. Bissau's Economy was based on AGRICULTURE because of its warm, rainy climate. Local crops included yams, beans, kola nuts, millet, rice, and other grains.

See also: BISSAU (Vols. III, IV); GUINEA-BISSAU (Vols. I, II, III, IV, V); PORTUGAL AND AFRICA (Vols. III, IV, V).

Further reading: Walter Hawthorne, Planting Rice and Harvesting Slaves: Transformations Along the Guinea-Bissau Coast, 1400–1900 (Portsmouth, N.H.: Heinemann, 2003).

Bito (Babito) Nilotic people who established several East African kingdoms, including the influential BUNYORO state. The Luo-speaking ancestors of the Bito originally inhabited the southern areas of the present-day Republic of the SUDAN, living peacefully along the Bahr al-Ghazal tributary of the White Nile, where they grew millet and raised cattle.

During a period that extended from the seventh to the 11th centuries, some of these Luo-speaking pastoralists migrated toward the Agoro Mountains, where they intermarried with the local people and lived as hunters and farmers. After an outbreak of disease devastated their livestock, many Luo migrated across the Nile. According to oral traditions, it was these Luo who, in the latter 14th century, headed south to the Great Lakes region of interior East Africa. At that time the chiefdoms of the region, known collectively as the KITARA COMPLEX, were ruled by WAMARA, a king of the CHWEZI DYNASTY, who had only recently come to power. Despite attempts by Wamara to integrate them into the local governing structures, the Luo immigrants never fully assimilated. Political unrest between the people living in Kitara was exacerbated by a severe famine, leading to the end of Chwezi rule and the rise of the Luo.

According to some traditions, a military commander who was appointed to office by Wamara ultimately killed the Chwezi king. This commander, Kagoro, founded the new state of BUNYORO, also called Bunyoro-Kitara. Kagoro was followed by Owiny I and then by Prince Rukidi. Rukidi's ruling clan was probably the first Luo group to be officially recognized as Bito people, or Babito. The Bito

rulers encountered much hostility from the Bantu speakers within their new kingdom and were eventually forced to move their capital to BUGANGAIZI. As their power increased, they expanded their territory south into TORO and even claimed parts of the HINDA states of NKOLE and RWANDA. In addition, Rukidi's brother moved east to found BUSOGA, thereby creating another Bito kingdom.

In Bunyoro, the people under Bito rule continued to practice agriculture and raise livestock. They were open to various forms of RELIGION and emphasized loyalty to the king above all else. At first, kings were given almost divine status and were freed from such traditional practices as appointing tribal chiefs according to heredity. Instead the kings were able to make autonomous decisions regarding the kingdom. However, before long, the Bito returned to their traditional government structures, relying more on hereditary rights and clan lineage than on a centralized political power.

See also: BITO (Vol. III); CLAN (Vol. I); LINEAGE (Vol. I); PASTORALISM (Vols. I, IV).

blacksmiths See Blacksmiths (Vol. I); Craftspeople (Vol. II); Iron (Vol. II); Ironworking (Vol. II); Numuw (Vol. II); Nyamakalaw (Vol. II).

Bobo (Bwa) Ethnic group of the Volta River basin in West Africa. The Bobo are a subgroup of the Mossi peoples who settled in areas of present-day BURKINA FASO and IVORY COAST. Prior to the 15th century the DYULA established a trade settlement in Bobo territory, south of JENNE. Called Bobo-Dioulasso, it was part of a network of trade routes that connected it with OUAGADOUGOU, the capital of the GHANA EMPIRE and the center of the West African GOLD trade.

The Bobo have long been known as excellent CRAFTSPEOPLE and artists. Their traditional masks, some of which measure 6 feet high, are popular items on the modern African ART market.

Like other Mossi people, the Bobo lived in autonomous, village communities dominated by paternal lineages and maintained using a caste system.

See also: MOSSI STATES (Vols. II, III, IV).

Bonny Atlantic port city located in NIGERIA. Bonny served as the capital of the kingdom of Bonny beginning in the 1400s, and it was the primary trading center of the

IJO people. In 1505 the Portuguese captain Pacheco Pereira reported a "large village of some 2,000 dwellings," which has been identified as Bonny. The name of the city is derived from *Ibani*, the local name of the area.

See also: BONNY (Vol. III).

Bono People and state located west of the VOLTA RIVER in what is now the country of GHANA. Bono was founded in the first half of the 15th century by the FANTE, a subgroup of the AKAN people, who occupied the forests of coastal Ghana. Bono contained numerous GOLD fields, and quickly developed into a major supplier in the trans-Saharan gold trade. Bono's capital, Bono-Mansu, was an active stop on the trade route from the northern city of JENNE.

The kings of Bono, and especially Obunumankoma, who reigned from 1450 to 1475, are thought to have increased Bono's gold production by introducing advanced mining technology to the Akan fields.

The original Fante founders of Bono were not converts to ISLAM. However, Muslim DYULA traders in Bono and the neighboring kingdoms of BANDA and Begho were instrumental to the prosperity of the region. During the late 15th and 16th century some rulers of Bono were Muslims.

See also: BEGHO (Vol. III); BONO (Vol. III).

Borkou (Borku) Southeastern SAHARA DESERT region located in CHAD, between the Tibesti Massif and the Ennedi Plateau. The most important settlement in the region is the oasis town of Faya. Although the harsh climate made life difficult, a small number of nomadic ARABS, BERBERS, and TEDA people populated the area, perhaps as early as the seventh century. By the 13th century Borkou was crossed by TRANS-SAHARAN TRADE ROUTES that linked West Africa with Cyrenaica, in LIBYA. Muslim pilgrims en route to MECCA from West Africa also passed through the region.

See also: CYRENE (Vol. I); TIBESTI (Vol. III).

Bornu Early kingdom in present-day NIGERIA. Founded about 850 on the southwestern shores of Lake CHAD, Bornu was originally inhabited by the SAO, a group known for their trans-Saharan trading activities. As early as the 11th century, Bornu came under the control of the

the *mais*, or kings, of the SEFUWA dynasty from the neighboring kingdom of KANEM, with its capital at NJIMI, east of Lake Chad. Under the Sefuwa rulers, Bornu's borders expanded. Trade routes north brought great wealth to the kingdom, and the CITY-STATE of KANO, to the west, even payed tribute. By about 1240 both Bornu and Kanem had largely been converted to Islam, and the combined kingdoms became known as the trading empire of KANEMBORNU. About 1488 the Sefuwa moved their capital from Njimi to NGAZARGAMU, in Bornu.

Botswana Present-day landlocked country of approximately 231,800 square miles (600,400 sq km) in southern Africa that is located on the African Plateau. Botswsana is bordered by present-day ZAMBIA, ZIMBABWE, NAMIBIA, and SOUTH AFRICA. Botswana is mostly semiarid desert and sparse savanna. The terrain is dominated by the Okavango Swamp to the northwest, rocky hill ranges to the east, and the KALAHARI DESERT to the south. Other than the Chobe, Okavango, and LIMPOPO rivers, no other dependable water source exists in Botswana. Thus the country is sparsely inhabited, albeit by diverse groups of people. Approximately half of the population is ethnic Tswana, while the remainder is composed of Kgalagadi, Ngwato, Tswapong, Birwa, and Kalanga peoples.

The early inhabitants of Botswana were the nomadic San and KHOIKHOI peoples, both of whom were pastoralists whose ancestors lived in the region for thousands of years. Bantu-speaking people migrated to the area around the first century CE. Settling throughout Botswana, by the eighth century the Bantu speakers migrated as far east as the Kgalagadi region. By the 13th century new kingdoms had been established at Gabane to the south and in the Tsodilo Hills to the north.

The most numerous people in Botswana, the Tswana, migrated to present-day south Africa in the 11th and 12th centuries. They established dynasties near the Vaal River, where they farmed and raised cattle. These seminomadic people did not establish extensive permanent settlements in Botswana until the 18th century.

See also: BANTU EXPANSION (Vols. I, II); BANTU LANGUAGES (Vol. I); BOTSWANA (Vols. I, III, IV, V); PASTORALISM (Vols. I, IV); SAN (Vols. I, III); TRANSVAAL (Vol. IV); TSWANA (Vols. I, III, IV).

Brass (Nembe) Kingdom or chiefdom located in present-day NIGERIA at the convergence of the Niger and Brass rivers, in the Niger Delta. Originally a fishing village called Nembe, Brass was founded in the 12th century by NEMBE people (an IJO subgroup). By the middle of the 15th century, the Nembe people had a monarchy, and in the 17th century the port became a slave-trading center known to Europeans as Brass.

Brong West African ethnic group and the region that they occupy in present-day GHANA. A subgroup of the AKAN people, the Brong traditionally have lived in regions of present-day IVORY COAST and the Brong region of Ghana. Their language, Twi, belongs to the Kwa branch of the NIGER-CONGO family. Archaeological evidence suggests that the early inhabitants of the Brong region were pastoralists who also engaged in a limited amount of agriculture. The chief components of Brong civilization, which emerged from the sixth to 11th centuries, included MET-ALWORK, urban development, long-distance trade, and the formation of a state-based political system.

See also: Ahafo (Vol. III); Brong (Vol. III); Pastoralism (Vol. I).

bronze Alloy of COPPER and tin used in metalworking throughout Africa. The use of copper alloys developed in the northern regions of the continent, but by the fifth century coppersmithing technology had spread into SUB-SAHARAN AFRICA via TRANS-SAHARAN TRADE ROUTES.

Due to its softness and scarcity, copper was primarily used for decorative objects. Bronze, on the other hand, was a much harder metal, so it was often used to make weapons and tools. Bronze was not used exclusively for practical purposes, though. Archaeological evidence indicates that as early as the ninth century, peoples of GUINEA and CAMEROON were casting bronze ornaments using the LOST-WAX PROCESS.

See also: BENIN, KINGDOM OF (Vol. II); BRONZE AGE (Vol. I).

Buganda Early East African kingdom established by the GANDA people near Lake VICTORIA, in present-day UGANDA. Founded near the end of the 14th century, Buganda became the most powerful kingdom in East Africa in the 19th century.

Modern historians refer to the clans that settled in the Buganda area from the 13th to the 16th century as making up the Kintu complex, a collection of loosely aligned, multiethnic states that also included Busoga and Bugisu, on the western slopes of Mount Elgon. These peoples established settlements as they migrated southward from their homelands in what is now northwestern Uganda. According to Ganda oral tradition, the people of Buganda were first united under a *kabaka* (king) called SEKABAKA KINTU. However, some historians believe that the first Buganda king was a prince named Kimera (fl. early 15th century), a member of the LUO-speaking BITO aristocracy who was sent from the neighboring kingdom of BUNYORO, to the west.

Buganda social structure was based on paternal lineages. Regional chiefs served beneath the king, who acquired his wealth and power largely by raiding weaker

neighboring kingdoms. The inhabitants of Buganda, sometimes called the Baganda, relied primarily on AGRI-CULTURE for their livelihood. They grew bananas, in particular, which were a major source of nourishment and were used to make beer. Buganda reached the height of its power in the 19th century.

Ganda oral tradition says that Sekabaka Kintu (a name meaning "First Man") and his wife, Nambi, not only founded Buganda along the shores of Lake Victoria, but also made the first cattle and BANANA plants in the region.

See also: BUGANDA (Vols. III, IV, V); BUSOGA (Vol. III). Further reading: M. S. M. Semakula Kiwanuka, A History of Buganda from the Foundation of the Kingdom to 1900 (New York: Africana Pub. Corp., 1972).

Bugangaizi Early kingdom of the Great Lakes region of East Africa. During the 10th and 11th centuries Bantu-speaking agriculturalists migrated to the region in large numbers, forming several small kingdoms, including Bugangaizi. By about 1250 several other small, Bantu-speaking kingdoms had emerged as offshoots of Bugangaizi. During the 14th century these small pastoral kingdoms were ruled by NDAHURA, the semimythical first king of the CHWEZI DYNASTY. Over the next half-century, he and his Chwezi successors united the region's many kingdoms into what is now called the KITARA COMPLEX. By the early 15th century, however, most of Kitara, including Bugangaizi, had fallen under the control of LUO-speaking pastoralists, who had invaded from the north.

See also: BANTU EXPANSION (Vol. I).

Bulala (Boulala) Nomadic people from the area around Lake Fitri, east of Lake CHAD, who invaded Kanem in the 14th century. The Bulala took advantage of Kanem's weakened SEFUWA dynasty, whose kings, or mais, had ruled the KANEM-BORNU trading empire since about the 10th century. Without a strong and unified military force defending it, the kingdom was especially vulnerable. Bulala attacks forced the Kanem mai, or king, Umar ibn Idris (r. 1382–1387), to abandon his capital at NJIMI, east of Lake Chad. He subsequently led his Kanuri-speaking Kanembu people to settle in Bornu, on the western shore of Lake Chad. After ousting the Sefuwa mai, the Bulala ruled Kanem into the early 16th century, when the Sefuwa rulers retook their original kingdom.

Bunyoro (Bunyoro-Kitara) Kingdom of the NYORO people in present-day UGANDA. The early Nilotic-speaking ancestors of the Nyoro probably arrived in the region during the eighth century. Once there they mixed with Bantu-speaking people who arrived from the west about the same time. The new groups that emerged from this cultural mix spoke Bantu and grew BANANAS as well as sorghum and other grains in their small villages. They also raised cattle.

Eventually the villages grew into a collection of small states. According to local oral histories, in the mid-14th century these states came under the control of rulers of the CHWEZI DYNASTY, who founded a loosely organized empire that became known as the KITARA COMPLEX. During the reign of the second Chwezi king, WAMARA, the Kitara complex was invaded from the north by Nilotic LUO-speaking pastoralists. Although the Chwezi and Nyoro traditions do not agree on exactly what happened next, it is clear that the Luo ultimately overthrew the Chwezi king and established their own monarchy in Bunyoro; some of the former Chwezi subjects were incorporated into Bunyoro. The Luo rulers of Bunyoro imposed many of their own traditions, but they did adopt the Bantu language spoken in the region.

By 1500 the BITO clan of the Luo was well established as the Bunyoro aristocracy. Bito members also left Bunyoro to conquer other settlements in the region and eventually founded the states of BUGANDA and TORO, as well as Buruli and Busoga.

See also: BUNYORO (Vols. III, IV); BUSOGA (Vol. III).

Further reading: David Lee Schoenbrun, A Green Place, a Good Place: Agrarian Change, Gender, and Social Identity in the Great Lakes Region to the 15th Century (Portsmouth, N.H.: Heinemann, 1998).

Burkina Faso Landlocked West African country of some 105,900 square miles (274,300 sq km) bordered by present-day Republic of BENIN, IVORY COAST, GHANA, Republic of MALI, and TOGO. Lying on a sloping plateau, Burkina Faso's terrain includes extensive plains, low hills, and high savannas, as well as a northern desert. Apart from Stone Age axes that have been found in the north, the region's first inhabitants left few clues as to who they were and how they lived. The most widely accepted theory is that they were agriculturalists who settled the savanna west of the Mouhoun (Black Volta) River, perhaps around 1100.

By the 13th century the ancestors of the Mossi people began migrating into the area from the east. By 1500 they were joined by horsemen from the north who subjugated the peoples they found in the region. From these groups eventually arose the MOSSI STATES.

See also: BURKINA FASO (Vols. I, III, IV, V); KING-DOMS AND EMPIRES (Vol. II); UPPER VOLTA (Vols. IV, V). **Burundi** Landlocked country in east-central Africa, some 10,700 square miles (27,700 sq km) in size, bordered by RWANDA to the north, TANZANIA to the east and south, and Lake TANGANYIKA and the Democratic Republic of the CONGO to the west.

With its rich volcanic soils, Burundi saw a steady growth of AGRICULTURE as practiced by Bantu-speaking farmers in the years between 500 and 1500. The use of IRON for weapons and tools steadily increased among these people, who were the ancestors of the modern HUTU. With forests providing plenty of wood for making the charcoal used to smelt the iron, Burundi quickly was on the way to becoming one of the most densely populated parts of the continent. Paradoxically, the clearing of land for farming and the felling of the forests for making charcoal opened up the region for pastoralism. This ultimately paved the way for TUTSI pastoralists to move into Burundi with their herds. By the 17th century the Tutsi had established the Burundi kingdom with themselves as the ruling elite.

See also: BURUNDI (Vols. I, III, IV, V).

Byzantine Africa Region of North Africa, including EGYPT and part of present-day LIBYA, that belonged to the Byzantine Empire from the third century CE until the rise of ISLAM, in the seventh century. Africa held an important place in the scheme designed by Byzantine emperor Justinian (r. 527–565) for reuniting the Roman Empire and driving out the Germanic Vandals, who had invaded Africa near the end of the fourth century. While Justinian's own invasion attempt was unsuccessful, his general, Belisarius, later succeeded. In 533 Belisarius landed in North Africa and within a year had destroyed the Vandal kingdom.

Justinian and his wife, Theodora (c. 502–548), were instrumental in the construction, and particularly the decoration, of churches in Byzantine Africa as well as in the reestablishment of Christian orthodoxy. Little is known of Byzantine Africa after the death of Justinian. The power of the military in the provinces grew, and between 585 and 591 a new official, the *exarch*, was placed in charge. The court of Constantinople tended to neglect Africa because of the more immediate dangers on the eastern and Balkan borders, and the *exarch* functioned as the court's deputy in Africa. In 610 Heraclius (575–641), son of the ruling *exarch*, sailed from Carthage to Greece in revolt against the unpopular emperor Phocas (r. 602–610). Heraclius succeeded Phocas the same year.

Africa still held some importance to the empire in the early seventh century. The Persians had overrun much of the eastern part of the empire, including Egypt, and at one point reached the walls of Constantinople. Only Africa appeared able to provide the resources and recruits needed to keep the empire secure. Heraclius briefly entertained



The Byzantine basilica called Hagia Sophia in Constantinople was once one of the premier churches in Christendom and the administrative headquarters of the Church in Africa. The building, which dates to around 535, became a mosque after the fall of Byzantium to the Ottomans. It is shown here in a lithograph by Louis Haghe (1826-1885), as based on a drawing by Chevalier Caspar Fussati. @ Historical Picture Archive/Corbis

leaving Constantinople to return to Carthage but, heeding popular sentiment within the capital, decided to stay.

The rise of Islam, however, ended the Persian threat and also removed Egypt from Byzantine rule. Muslim Arab armies invaded Persia and defeated the Persian army in 637. In 639 Arab Muslims invaded Egypt, and by 642 they had captured Alexandria, the capital. Soon after losing Alexandria, the Eastern Roman Empire was no longer a force in Africa.

See also: BYZANTINE AFRICA (Vol. I); CAESAR, OCTA-VIAN (Vol. I); CHRISTIANITY (Vol. II).

Further reading: Averil Cameron, Changing Cultures in Early Byzantium (Brookfield, Vt.: Variorum, 1996).



Cairo Capital of EGYPT and largest city in Africa. Cairo was officially founded in 969. Prior to this, the city had a variety of names—Memphis, Heliopolis, Babylon, al-Fustat, al-Qataei, and al-Askar being just a few of them. During its history it has been governed by an equally long list of rulers, from the ancient Egyptians, Greeks, and Romans to the ARABS, Turks, French, and British.

About 5,000 years ago, Menes, the legendary pharaoh who united the kingdoms of Upper and Lower Egypt, supposedly founded the city of Memphis, approximately 15 miles (24 km) south of modern-day Cairo. In 525 BCE, invading Persians established a fort, called Babylon, north of Memphis, from which they controlled Egypt. Babylonian domination continued until the arrival of Alexander the Great in 332 BCE. The region later fell under the rule of the Romans. The arrival of Islamic Arabs, around 640 CE, led to the founding of the town of al-Fustat, the seed from which contemporary Cairo sprang.

In 969 the fatimids invaded Egypt from what is now Tunisia. A new walled city called al-Mansuriyah was established northeast of the existing settlements. In 973 the Fatimid caliph al-Muizz (c. 931–975) renamed the city al-Qahirah, or Cairo, making it the capital of a dynasty that lasted for 200 years. Al-Qahirah and al-Fustat coexisted until 1168, when al-Fustat was set on fire during the CRU-SADES. Eventually the Crusaders were defeated by an Islamic army from Syria. Their commander, the famous SALADIN (1137–1193), founded the Ayyubid dynasty, which claimed Cairo for the seat of its rule.

Under Saladin, Cairo became a thriving metropolis. He constructed mosques, palaces, colleges, hospitals, and a fortress, named the Citadel, which has remained one of Cairo's most important landmarks. After his death, Saladin

was succeeded by male family members until the rule of Shagaret-el-Dorr (c. 1250), a Mamluk who was the wife of the last Ayyubid sultan, al-Saleh. One of three women ever to rule Egypt, Shagaret-el-Dorr had a great influence on Cairo. After her murder in 1260, Cairo became the capital of the Mamluk empire with Baybars I as sultan.

By 1340 Cairo was at its height, with nearly 500,000 people living in an area five times larger than the original Fatimid walled city. Under the MAMLUKS, Cairo became the greatest city of Africa, Europe, and Asia Minor. The city's al-AZHAR University was the undisputed center of Islamic scholarship. Cairo also was an important link in the lucrative East-West spice trade. This was also the period during which many of Cairo's architectural masterpieces were built.

In 1348 Cairo's population was decimated by plagues, including the infamous Black Death that later swept across Europe. Decline set in soon after. Another blow came in 1497, when Vasco da GAMA'S (c. 1460–1524) voyage from Portugal to India broke Cairo's spice-trade monopoly. Then, in 1517, the Turks conquered Cairo.

See also: CAIRO (Vols. I, III, IV, V); MEMPHIS (Vol. I); OTTOMAN EMPIRE (Vol. III).

Further reading: André Raymond, *Arab Cities in the Ottoman Period: Cairo, Syria, and the Maghreb* (Burlington, Vt.: Ashgate/Variorum, 2002); André Raymond, *Cairo* (Cambridge, Mass.: Harvard University Press, 2000).

Cameroon Modern-day country in western Central Africa approximately 183,600 square miles (475,500 sq km) bordering Chad, Central African Republic, Republic of the CONGO, GABON, EQUATORIAL GUINEA, NIGERIA, and the

Gulf of Guinea. The region that became Cameroon was occupied by various peoples, including the Sudanic-speaking SAO and FULANI, and the Bantu-speaking DYULA, FANG, and Mileke, during the fifth through the 15th centuries.

Between the ninth and 15th centuries, the Sao established a kingdom that covered large parts of northern Cameroon and Nigeria. The Fulani, a Muslim people who first came to Cameroon in the 11th century, lived on the Adamawa Massif. They dominated the peoples inhabiting the valleys of the Logone, Kebbi, and Faro river valleys, converting many of them to ISLAM.

The Mileke lived in the area that is now western and southern Cameroon. They were mainly farmers whose staple crops include corn and taro. Like other Bantu-related groups, they migrated to Cameroon from equatorial Africa.

See also: Bamenda Grassfields (Vol. III); Bantu Migrations (Vols. I, II); Cameroon (Vols. I, III, IV, V).

Further reading: Mario Azevedo, ed., Cameroon and Chad in Historical and Contemporary Perspectives (Lewiston, Me.: E. Mellen Press, 1988); Tambi Eyongetah and Robert Brain, A History of the Cameroon (London: Longman, 1974).

Cape of Good Hope Though not the southernmost point on the African continent (that honor lies with Cape Agulhas some 170 miles [280 km] to the east), the Cape of Good Hope was the point at which the cold waters of the Atlantic Ocean met the warmer waters of the Indian Ocean. The Cape received its name (Cabo da Boa Esperança, in Portuguese) in 1488, when the Portuguese explorer Bartolemue Dias (c. 1450–1500) rounded it on his search for a new sea route to India. Today, the Cape is part of a nature preserve and national park.

Cape Verde Islands Archipelago 1,560 square miles (4,040 sq km) in size, located in the Atlantic Ocean, 385 miles (620 km) from the coast of present-day SENEGAL. Consisting of 10 islands and five islets, Cape Verde is historically associated with the Portuguese olive trade to the Americas. Cape Verde was discovered, in 1460, by the Portuguese navigators Diogo Gomes and António de Noli. There is little evidence to support the assertion that the islands were inhabited before the European arrival, although it is believed that the Moors may have sought salt here in previous centuries. In 1462 the first settlers arrived and founded the oldest European city in the tropics, Ribeira Grande. A governor and bishop were installed on the island of Santiago to administer to political and spiritual affairs.

Under the Charter of 1466, Portuguese settlers were allowed to trade freely with the Upper Guinea coastal cities, from Senegal to SIERRA LEONE. After securing trad-

ing posts on the islands, settlers began to establish trading settlements on the African mainland. As a result, the settlers merged with the African societies with whom they traded, taking African wives and establishing trading alliances with the leaders and local traders. These alliances gave rise to a new society called *lancados*, European or half-caste traders, who became acculturated in the African communities.

Although fishing and cane farming were established as principle industries early on, Cape Verde's limited rainfall, frequent droughts, and significant soil erosion were, and are still, incompatible with large-scale crop cultivation. Instead, grazing, subsistence farming, and fishing supplemented a limited BANANA and SALT TRADE. Much more significant to the islands' economy was their location, which made Cape Verde a logical point of departure for trade between Africa and the Americas.

See also: Cape verde, republic of (Vols. I, III IV, V); Portugal and Africa (Vols. III, IV, V).

caravans Traders and others traveling together for mutual safety with their baggage and other goods through difficult or dangerous terrain. In Africa, the caravan is most often associated with trans-Saharan trade, although caravans were used on trade routes throughout Africa. Muslim pilgrims also traveled to MECCA in caravans.

The earliest animals used to cross the desert may have been pack oxen, as depicted in Saharan rock art, dating from before 4000 BCE, found at Tassili in ALGERIA. The record here is unclear, however, because many scholars question the validity of using those paintings to establish historical fact. Reliable sources indicate that the Arabian camel, introduced into North Africa in the first century CE, became, by the fifth century, the pack animal of choice among the Berber nomads. Although it could not carry much more than a pack ox, the camel could maintain a steady pace over longer distances and travel without water for up to 10 days. The camel's broad, splayed feet gave it secure footing when walking on shifting sand, and it was able to endure both the extreme heat of the desert day and the chilling cold of the desert night.

Loads of 350 pounds (160 kg) or more were equally divided and loaded onto a camel's back. Strings of 40 or more camels were tethered together by a rope from each camel's nose ring to the saddle of the camel in front. Commonly, three or four strings of camels traveled abreast, moving at a speed of 2 to 3 miles (3 to 5 km) per hour for 10 to 14 hours daily, often at night for protection from the heat. It was a two-month journey, under the direction of a caravan chief with the assistance of local guides, to travel the TRANS-SAHARAN TRADE ROUTE from SIJILMASA in North Africa to WALATA in the MALI EMPIRE. Caravans taking this route often made a stopover at the Taghaza salt mines in the desert. Many caravans were lost

to raiders or the elements. Gaining or keeping control of the staging areas were important goals of all the trading empires of West Africa.

The size of the trans-Saharan caravans was significant. Caravans averaged 1,000 camels. The Tunis-born Arab historian Ibn Khaldun (1332–1406), who wrote a definitive history of Muslim North Africa, records caravans of 12,000 camels between West Africa and Egypt. The largest caravans were involved in the all-important salt trade or in taking Muslim pilgrims on pilgrimage to Mecca in Saudi Arabia, one of the most important spiritual duties of the observant Muslim. These pilgrim caravans had to arrive in Mecca on the prescribed eighth day of Dhu al Hijjah, the last month of the Muslim year.

See also: TRANSPORTATION (Vol. II).

Further reading: Edward William Bovill, The Golden Trade of the Moors: West African Kingdoms in the 14th Century (London: Oxford Univ. Press, 1968); Paul E. Lovejoy, Salt of the Desert Sun: A History of Salt Production and Trade in the Central Sudan (New York: Cambridge Univ. Press, 1986).

Casamance River River located in the coastal floodplain region of West Africa between present-day countries of The GAMBIA and GUINEA-BISSAU. The river is 160 miles (257 km) long and flows to the west, emptying into the Atlantic Ocean. During the period prior to European colonization, the land on either side of the river was populated by the Balanta, the DYULA, and the Felupe peoples. During the 1500s Portuguese explorers sailed through the estuaries and inlets of the river to penetrate inland, thereby transforming the Casamance River into a thoroughfare for the exchange of goods and ideas between the two civilizations.

See also: GUINEA-BISSAU (Vol. III); PORTUGAL AND AFRICA (Vols. III, IV, V); SLAVERY (Vol. III).

cassava Edible starchy tuber also called manioc, mandioc, and yucca. Along with maize (corn), tobacco, and peanuts, it originally came from the Americas and was introduced to Africa about 1500. Cassava is cultivated throughout SUB-SAHARAN AFRICA and is used to make flour, breads, and *fufu*, a gelatinous food common in West Africa. Cassava, which also is cultivated in East Africa, has long been a staple in the diet of African peoples.

Cassava, unlike millet and other grain CROPS, is easy to cultivate, which usually leads to a successful harvest. The plant itself is perennial and has palm-shaped leaves. It can thrive in dry areas and can grow in alkaline soil or in acidic mud banks along rivers. It is an extremely adaptable species and comprises many different varieties. Certain species produce a sugar derivative that contains cyanide (hydrocyanic acid). The poison, which is manu-

factured by a system of grating, pressing, and heating the roots, is used as the toxin on poison darts and arrows.

cavalry Military branch whose members ride horses in battle. In Africa, horses were traded via the TRANS-SAHARAN TRADE ROUTES from North Africa and the Middle East to the western SUDAN, where the region's empires and kingdoms used horses in their military conquests.

African cavalry units often came from the highest levels of society. The cavalry of the MALI EMPIRE, for example, was an elite corps of the military, and membership was reserved for the aristocracy. The members of the cavalry were called the *ton-tigi*, or "quiver and bow bearers."

The powerful SONGHAI Empire of the 15th century also possessed an impressive cavalry, with as many as 10,000 horse-mounted soldiers. Because of the high cost of the horses (each horse was equivalent in cost to 10 captives), the Songhai cavalry, too, was composed only of members of the aristocracy.

At the start of the 12th century, horses were brought from areas north of the SAHARA and traded for GOLD and IVORY. By the end of the century, however, they were being bred in the Niger River valley.

Near Lake Chad, in NJIMI, the capital of the kingdom OF KANEM-BORNU, North African merchants traveled to the city to trade for horses during the 15th century. These horses were referred to as "war horses" since they were larger and stronger than the ones owned and bred in other parts of the the empire. It is reported that the *mai*, or king, of Kanem had a cavalry of more than 40,000 horses, which illustrates the enormous impact of trade upon Kanem-Bornu's prosperity.

See also: HORSES (Vol. I); WARFARE AND WEAPONS (Vol. II).

Central African Republic Landlocked, equatorial, Central African country, some 240,300 square miles (622,400 sq km) in size, that is bordered on the north by Chad, on the east by the Republic of the Sudan, on the south by the Democratic Republic of the Congo and the Republic of the Congo, and on the east by Cameroon. During the fifth through 15th centuries the population of the Central African Republic was made up of farmers who followed a shifting pattern of slash-and-burn Agriculture. They belonged to extended family clans and

lived for the most part in isolated and small villages. Gradually trade linked these villages, leading to the larger states that began to emerge until the 16th century.

See also: CENTRAL AFRICAN REPUBLIC (Vols. I, III, IV, V). Further reading: Tamara Giles-Vernick, Cutting the Vines of the Past: Environmental Histories of the Central African Rain Forest (Charlottesville, Va.: University Press of Virginia, 2002).

Chad Country in western Central Africa approximately 496,000 square miles (1,284,6000 sq km) in size. This region of Africa is marked by the Tibesti Massif to the north, Lake Chad to the west, the savannas of the Sahel to the south, and is separated into two distinct northern and southern regions by the Chari River. It is bordered by the modern country of LIBYA to the north, NIGER to the west, EQUATORIAL GUINEA to the southwest, the CENTRAL AFRICAN REPUBLIC to the south, and Republic of the SUDAN to the east.

Because of the importance of Lake Chad, the region saw many kingdoms and conquests during its history. In the eighth century, BERBERS migrated into the area in order to escape the droughts of the Saharan borderlands. By the 11th century, Muslim ARABS from the north had begun regularly raiding the area for captives, establishing ISLAM as they came and went. As a result Arab culture gradually superseded the native African ones and undermined the autonomy of the local kingdoms.

Kanem, located to the northeast of Lake Chad, was a kingdom originally made up of nomadic peoples who spoke Nilo-Saharan languages and were dominated by the ZAGHAWA people. Local oral traditions say that the Arab Sayf ibn Dhu Yazan united these people and began the SEFUWA dynasty, which ruled Kanem, and, at times, the larger KANEM-BORNU empire, from the ninth century to the 19th century.

See also: CHAD (Vols. I, III, IV, V); CHAD, LAKE (Vols. I, III).

Further reading: Mario Azevedo, ed., Cameroon and Chad in Historical and Contemporary Perspectives (Lewiston, Me.: E. Mellen Press, 1988).

Changamire (15th century) Ruler of Mwene Mutapa state, located in what is now Zimbabwe

During the middle of the 15th century the Bantuspeaking KARANGA people created a powerful kingdom that eventually came to include the majority of the southern part of present-day ZIMBABWE. The kingdom's ruling dynasty, the founding of which is variously ascribed to the warrior kings Mutapa or Nyatsimba, successfully dominated the region for a number of years. In the late 15th century King Matope expanded the kingdom significantly. By the time Matope's son Mokombo came to the throne in 1480, however, the MWENE MUTAPA, as the ruler was known, faced increasing unrest among the kingdom's various provincial governors and other vassals. The kingdom, too, became known as Mwene Mutapa.

Mwene mutapa, the title used by Changamire's rulers, means "master pillager." Instead of being considered an insult, the term was thought of as a title of respect.

Ultimately, in about 1490, one of Mokombo's governors, Changamire, led a full-scale insurrection. According to various legends, Changamire believed that Mokombo wanted to kill him, and, in response, led a group of soldiers to Mokombo's capital, GREAT ZIMBABWE. There the majority of Mokombo's soldiers deserted him, leaving only a handful of guards and courtiers to defend him. Entering the royal quarters, Changamire quickly beheaded Mokombo with a single blow of his sword and proclaimed himself king.

Changamire then attempted to make his position more secure by trying to have all 22 of Mokombo's children killed. One of the princes escaped, however, and, four years later, led an army against Changamire. The battle that resulted apparently lasted for several days until Changamire was killed by the young prince.

Mokombo's son then became the *mwene mutapa*. While much of the country recognized Mokombo's authority, a number of Changamire's supporters resisted. Strife between the two factions continued for a number of years, with Changamire's allies eventually establishing a small, independent kingdom centered around the remnants of the city of Great Zimbabwe. During this period, both mining and the GOLD trade suffered significantly, which apparently led the Portuguese to take more direct control of the region. By the beginning of the 16th century, power had begun to pass to the Portuguese, and even the kingdom of the *mwene mutapa* fell under Portuguese domination.

See also: Changamire Dynasty (Vol. III); Indian ocean trade (Vol. II); mwene mutapa (Vol. III); rozwi (Vol. III).

Further reading: David N. Beach, *The Shona and Zimbabwe*, 900–1850 (Gwelo, Zimbabwe: Mambo Press,

1980); Innocent Pikirayi, *The Zimbabwe Culture: Origins and Decline in Southern Zambezian States* (Walnut Creek, Calif.: AltaMira Press, 2001).

Chemama Region and river valley on the northern bank of the SENEGAL RIVER in present-day MAURITANIA. It was part of the MALI EMPIRE during the 14th century, and later, in the 16th century, became part of the HAUSA STATES. A biologically diverse region, Chemama has a complex ecosystem created by the annual flooding of the Senegal River. Its land has rich alluvial soils that have long supported farming and herding.

Chinese trade Despite reports of the presence of Chinese traders in Africa as early as the seventh century BCE, Chinese trade did not begin in earnest until the expeditions of Cheng-Ho (1371–1433) between 1405 and 1433. Cheng-Ho, a grand admiral of the Chinese navy, commanded a large squadron of ships that landed on the SWAHILI COAST at the port of KILWA in East Africa. The relatively late arrival of the Chinese to Africa is explained by the fact that it was not until after the 11th century that Chinese vessels sailed south or west of the Indonesian island of Java. Then, in 1402, a Korean map was published that included an outline of southern Africa.

The ships in Cheng-Ho's fleet were up to 500 feet long (152.4 m), making them five times larger than any of the Portuguese-made vessels that arrived at the same East African port in the early 16th century. The squadron was equally large in number. On previous voyages, which had gone to ports in Southeast Asia and the Red Sea, Cheng-Ho had commanded fleets of up to 62 ships, carrying as many as 27,800 men.

The African products that Cheng-Ho brought back—including GOLD, amber, IVORY, and captives—were highly valued in China. It is reported that in 1417 he returned with a delegation from Malindi who presented the royal court at Beijing with a giraffe.

Chinese trade was dominated by the import of porcelain in East Africa. Pieces created during the rule of China's Song dynasty have been documented through excavation in several homes of wealthy Swahili traders during the period. Bluish white, Ming porcelain arrived in the 15th century at the port of GEDI. Chinese trade along with Persian, Arab, and Indian trade—contributed both to the cultural and economic development of Swahili civilization in the 15th century. By the end of the 15th century, however, China returned to a policy of isolation. From that time on, trade with Africa was curtailed.

Chokwe (Cokwe, Ciokwe, Bajokwe) Bantuspeaking Central African people. A mixture of many indigenous and immigrant peoples, they trace their origins to the Mbuti, hunter-gatherers who came under the demonstration of agricultural by Bantu-speakers about the sixth or seventh century. Around 1500 the Chokwe came under the rule of the LUNDA KINGDOM when a disinherited Lunda prince moved west into the area straddling present-day angola, Democratic Republic of the Congo, and Zambia. Conquering the people in his path, the prince created a kingdom for the Chokwe people.

See also: CHOKWE (Vol. III); LUNDA EMPIRE (Vol. III); MBUTI (Vol. I).

Christianity The religion based on the teachings of Jesus Christ; Judaism, Christianity, and ISLAM, are the world's three great monotheistic religions. Chapter 2 of the Gospel of St. Matthew, the first book of the New Testament of the Christian Bible, records the flight of the holy family from Judea in Palestine into EGYPT to keep the infant Christ from falling into King Herod's hands. Although this visit, otherwise undocumented, antedated Christian missionary activity by several hundred years, it points to the long-term connection between Africa and Christianity.

Doctrinal disputes were frequent in the early days of the Christian Church. Some, like Arianism, originated in Africa. Others arose elsewhere but soon engulfed the universal church. The patriarch of Rome, the pope, was beginning to emerge as the central authority of the church in the West, but patriarchates also existed in Constantinople, Jerusalem, Antioch, and Alexandria, and each patriarch, or bishop of the highest rank, jealously guarded his prerogatives. Dogma and doctrine were shaped and refined as church leaders convened in ecumenical councils, including the Council of Nicea in 325 (at which the Nicene Creed, or statement of beliefs, was developed), the Council of Constantinople in 381, and the Council of Chalcedon in 451. These ecumenical councils, attended by the bishop from every local church, determined the official position of the universal church on the major theological disputes of the period.

Donatism and Pelagianism The church in North Africa in the fifth century continued to be embroiled in its own internal disputes, some stemming from theology and others from juridical concerns that had originated in earlier centuries. Donatism and Pelagianism remained issues in the North African Church and in the church at large. The Donatist schism between Rome and large seg-

ments of the church in North Africa persisted until the rise of Islam in the seventh century effectively ended a meaningful Christian presence in the region. Many historians believe that these internal theological and political disputes turned the church's energies inward, not just in Africa but across the whole Byzantine Empire, and left the empire in a diminished position to temper the inroads made by Islam in the seventh century.

Donatism, which had persisted since the third century, was based on disagreements on the question of whether an unworthy minister may worthily administer the sacraments. The African Church took the position, condemned by the church at large, that the minister himself had to be holy. Rome's position was that the validity of the sacraments came from God, not man.

The Pelagian heresy, prompted by the teachings of the early fifth-century British monk Pelagius, centered on the more speculative matters of free will, predestination, original sin, and divine grace.

Arianism The Arian heresy, which arose in Egypt in the third century, dominated the Greek-speaking Eastern Church in the fourth century and then spread through the Western Church, remaining a force in Europe until the eighth century. The Vandals who invaded North Africa from Europe in the fourth century and captured Carthage were Arian Christians. The Visigoths who established a large empire in what is now Spain and France, were also Arian Christians as were the Germanic groups that sacked Rome in the late fifth century. Their cause was both political and theological.

Monophysitism The Council of Chalcedon of 451, which affirmed traditional beliefs in the dual nature of Christ as god and man, alienated Monophysite believers in Egypt and Syria, who held that Christ had a single, divine nature. During the next 250 years the Byzantine emperors and patriarchs sought to reconcile the Monophysites but in vain. The Armenian Apostolic Church, Coptic Orthodox Church, Ethiopian Orthodox Church, and Syrian Orthodox Church were formed in schism with Constantinople, the city that was the center of the church in the Eastern Roman Empire, and were outside the mainstream of Christian thought.

From the seventh century on, many, but not all, members of the Coptic Church converted rather than suffer the periodic bouts of persecution waged by Islamic rulers. Nevertheless the Coptic Church has remained intact to modern times. Similarly, in Nubia, Christians were pressured to adopt Islam, but after a brief standoff they retained their right to Christian worship.

The Ethiopian Orthodox Church The church in Ethiopia, though sometimes beset by its Muslim neighbors, kept its independence but became a church turned in on itself, with few influences from the outside world. Although its bishops were named by the Coptic Church of Egypt (a practice that ended in the 20th century), neither church was in communion with the main centers of Christianity in Rome or Constantinople because of their adherence to Monophysite beliefs. The Ethiopian Church's main contact with the outside Christian world was through the Ethiopian monastery in the holy city of Jerusalem. Since the late 1100s, this group has maintained control of a chapel in Jerusalem's Church of the Holy Sepulchre, thought by believers to be the burial place of Jesus Christ.

The kingdom of AKSUM established Christianity as its state religion in the fourth century. Surrounded by regions in which traditional African religion flourished, the Ethiopian Orthodox Church remained highly conservative. Christian beliefs won converts through interaction with local populations, and its rites and religious practices were infused with traditional African elements. For instance, many of Ethiopia's monasteries attracted priests who were highly politicized and outspoken advocates on behalf of the poor. The church celebrated the Virgin Mary in keeping with its belief in the divine nature of Christ but also recognized many martyred saints. Church officials were known for performing exorcisms to rid the population of evil spirits. A widespread belief held that these spirits were kept at bay by amulets containing prayers and formulas carried in little books or leather cases. These were worn around the neck or arms by local populations as well as by visiting Islamic merchants, who held similar beliefs. The observance of fasts, feasts, and Jewish practices related to diet were also among the Christian practices of Ethiopia. Ethiopia's imperial leadership resisted the advance of Islam through its powerful alliance and support by the church. After Aksum declined in the seventh and eighth centuries, subsequent leadership maintained Christian traditions in the face of repeated clashes involving the establishment of powerful Muslim states within its interior.

Christianity began to spread southward from Ethiopia in the 12th and 13th centuries, but only slowly, because of Arab naval supremacy in the Indian Ocean. It remained for missionaries from Europe to return Christianity to a greater level of importance, but that did not occur until the colonial era.

See also: CHRISTIANITY (Vol. I); COPTIC CHRISTIANITY (Vol. II); DEBRE DAMO (Vol. II); GUDIT (Vol. II); KONGO KINGDOM (Vol. III); LALIBELA (Vol. II); MONOPHYSITE (Vol. I); NINE SAINTS (Vol. II); NUBIA, CHRISTIAN (Vol. II); SAB-BATARIANS (Vol. II); ZAGWE DYNASTY (Vol. II).

46 Christianity



This 10th-century fresco of Adam and Eve from the Old Testament is in the Coptic Museum in Cairo, Egypt. @ Gianni Dagli Orti/Corbis

Further reading: John Baur, 2000 Years of Christianity in Africa: An African History, 62–1992 (Nairobi, Kenya: Paulines, 1994); Elizabeth Isichei, A History of Christianity in Africa: From Antiquity to the Present (Grand Rapids, Mich.: W. B. Eerdmans Pub. Co., 1995); Adrian Hastings, The Church in Africa: 1450–1950 (New York: Oxford University Press, 1994); John S. Mbiti, African Religions and Philosophy, 2nd ed. (Oxford, U.K.: Heinemann Educational Publishers, 1989).

Christianity, influence of Between the fifth and 15th centuries, the influence of Christianity was strong in North Africa, EGYPT, Nubia, and ETHIOPIA until the rise of ISLAM and all but nonexistent in SUB-SAHARAN AFRICA. Despite the decline of Christian influence during this period, many events that happened in the early centuries of the church in Africa had long-term repercussions for the Christian Church outside Africa.

Christian culture in the fifth century kept Africa in contact with the broader world of Mediterranean culture in the same way that Islam in the eighth century placed Africa in the cultural orbit of Muslim Baghdad and Damascus in the Middle East. In the fifth century, however, Rome and Constantinople were the dominant cultural and religious influences in the region. The major figures of the church in Africa in previous centuries, notably St. Augustine (354–430), the bishop of Hippo Regius (modern Annaba, Algeria), near Carthage, influenced religious thought throughout the Christian world. As the fifth century began, the church in Africa faced the same questions about its core beliefs that challenged the Church at large.

The Church in Sub-Saharan Africa Until Portugal's attempt to introduce Christianity into sub-Saharan Africa during the reign of Prince HENRY THE NAVIGATOR (1394–1460), indigenous Christianity existed primarily in North Africa and along the eastern regions of the continent—in Egypt, Nubia, and Ethiopia. Besides being motivated by religious zeal to Christianize the lands south of the Sahara, Prince Henry, some authorities conclude, may have been attempting to outflank ISLAM, Europe's main rival, from the rear as well as gain a political and commercial foothold in the region. These attempts at conversion, though successful in such places as the KONGO KINGDOM, had no long-term results, and Christianity vanished almost without a trace in these regions until missionaries returned in the 1800s.

The Church in North Africa From the end of the second century, Carthage had its own bishop, and North African Christianity was in the mainstream of the Western Church centered in Rome.

Throughout the fourth and fifth centuries, the North African Church was beset by Pelagianism and the schism caused in 311 by the Donatists, which was to last until Roman Africa fell to Islam in the mid-seventh century.

Pelagianism, the doctrine preached by the fifth-century British monk Pelagius, denied the orthodox doctrine of original sin and the need for God's grace. St. Augustine was its fiercest opponent. Pelagianism was condemned by the Council of Carthage in 418 and finally disappeared by 529.

At its height, Donatism, a separatist movement led by a North African bishop named Donatus (d. 355), held the allegiance of 500 bishops in North Africa; the Donatists successfully exploited the differences between the wealthy Latin-speaking peoples in the coastal cities and the poor Punic-speaking people in the hinterlands by, among other ways, celebrating the liturgy in Punic rather than in Latin. The Donatist schism survived into the seventh century.

The Arab invasions of North Africa (640–711) effectively ended the presence of Christianity in North Africa. Christianity had never taken root among the Berber peoples in the west, and Islam had no greater success at this time. Early Arab rulers in North Africa made few efforts to convert the hinterlands; it took more than a century for Islam to spread beyond the coastal towns. As long as they paid tribute to local Arab rulers, the BERBERS were left alone.

The Church in Egypt COPTIC CHRISTIANITY was strongly influenced by the Monophysite belief in the single divine nature of Jesus Christ. In 451 the Council of Chalcedon, a meeting of important church leaders, declared Monophysitism a heresy, leading the Coptic Church to break with Rome and establish the Coptic Orthodox Church, with the patriarch of Alexandria as its head. Popular feelings ran high. In Alexandria, a group of Monophysite monks was boiled in oil in front of the cathedral. There were bloody uprisings among the people, and the dispute about the single or dual nature of Jesus Christ raged on for years. These internal conflicts very likely weakened Egypt and the empire and left both less able to resist the single-minded threat of Islam. By the sixth century, three distinct Monophysite churches had developed, the Jacobite Church of Syria, the Orthodox Church in Armenia, and the Coptic Church in Egypt and Ethiopia.

After the Muslims invaded Egypt in 639, the Coptic Church used the opportunity to assert its independence from Constantinople, its rival, and set up an autonomous Monophysite Church under the patriarch of Alexandria. The Coptic Church, however, moved to the periphery of Egyptian life because the majority of Egyptians converted to Islam.

The Church in Ethiopia Ethiopia was converted in the fourth through sixth centuries by Monophysite missionaries from the Coptic Church of Egypt. When the power of AKSUM waned, other Ethiopian states arose in the highlands; of their history, little is known. Through their influence, some of the characteristic features of Ethiopian

Christianity began to emerge, including its emphasis on its alleged Old Testament roots and its strong identification with Zion. Like the Egyptian Coptic Church, from which it received most of its metropolitans, or heads of church, the Ethiopian Church had a strong monastic tradition, and its monasteries were centers of learning. Ethiopia's isolation at this point in its history, and not the traditionally held descent from a lost tribe of Israel, may be the factor that led the church to link itself so closely in life and worship to the Old Testament.

During the 11th and 12th centuries kings of the ZAGWE DYNASTY built many churches in honor of the Christian religion, the most famous of which are the underground stone churches at the capital city of al-Roha, later renamed the town of LALIBELA after the builder-king of the same name. The Zagwe kings traced their ancestry to the daughter of the last Aksumite king, from whom the Zagwe rulers usurped the throne. The church legitimized their seizure of power, it is thought, in return for sizable donations. Yemrehana Christos (r. c. 1039–1079), Lalibela (r. c. 1119–1159), and Na'akuto Le'ab (r. c. 1159–1207), three renowned church builders who were members of this dynasty, were canonized by the Ethiopian Church.

The Ethiopian Church traces its stewardship of one of the chapels in the Church of the Holy Sepulchre, the reputed burial site of Jesus Christ, in Jerusalem, to a gift from the Egyptian sultan SALADIN (c. 1137–1193) to King Yemrehana Christos and the Christians of Ethiopia.

The successor of Yemrehana Christos, his cousin Harbe I (r. c. 1079–1119), attempted to break the dependence of the Ethiopian Church on the Coptic Church by demanding that the Ethiopian bishop Abba Mika'el ordain more bishops, a privilege Abba Mika'el said was restricted to the patriarch of Alexandria. With more bishops, Harbe thought, the Ethiopian Church could consecrate an archbishop and free itself from Egypt. Although Muslim authorities in Egypt supported Harbe's move, the patriarch did not, warning that it could cause hostility between Muslims and Christians. The issue was dropped, and Egypt continued to name the head of the Ethiopian Church until 1959, when Ethiopian emperor Haile Selassie (1892–1975) finally made the break.

The Church and the Byzantine Empire The Byzantine emperor Justinian I (r. 527–565), a strong defender of religious orthodoxy, attempted to unite the Church across the empire. Under his absolute power, the Church was to achieve its greatest influence in the East. Among his accomplishments in religious matters, he made sure that the bishops of all the major centers of Christianity—Rome in Italy, the empire's capital at Constantinople, Antioch in southern Turkey, Alexandria in Egypt, and Jerusalem in Palestine—were officially given the title of patriarch, with extensive privileges and an official income.

The rise of Islam in the following century, however, drastically lessened the authority of Alexandria, Antioch, and Jerusalem as centers of Christianity. With the loss to the ARABS of these patriarchates and the marginalization of their influence in the Christian world, religious power became more concentrated in the hands of their ancient rivals, Rome and Constantinople. Eastern Christianity centered ever more strongly on Constantinople as the church in the East and West drifted culturally and politically apart. As Europe drifted more deeply into its Dark Ages (c. 400–1000), learning and culture, at an ebb in Europe, centered on and flourished in Constantinople, which finally broke with Rome in 1054. The eastern portion became known as the Orthodox Church; the western branch, the Catholic Church.

The Church in Nubia Christian missionaries converted Nubia in the sixth century. Theodora (497–548), the wife of the Byzantine emperor Justinian I, was an outspoken defender of Monophysite doctrines, although the emperor himself was orthodox in his beliefs. In 543, at Theodora's request and at the request of the Egyptian Coptic Church, the monk Julian traveled to NOBATIA, one of the three kingdoms that made up the Nubia of the day. By 580 the last of the three kingdoms of Nubia were converted. Christian NUBIA left the world a substantial legacy of religious art and architecture from this period. The Nubian church, however, had little effect on the church at large.

By 652 a Muslim army captured the CITY-STATE of Dongola, the last Christian stronghold in Nubia, and forced it to pay tribute to Egypt. In a highly unusual move for the time, the Muslim conquerors and the Nubian Christians lived under a treaty, called a *bakt*, that guaranteed a strong measure of autonomy and religious freedom to Nubia. Dongola remained Christian until the 14th century, and another Nubian city, ALWA, remained Christian until the 16th century, when each fell to the Ottoman Empire.

See also: Christianity, influence of (Vols. III, IV, V); byzantine africa (Vol. II); lalibela, churches of (Vol. II); maqurrah (Vol. II).

Further reading: John Baur, 2000 Years of Christianity in Africa: An African History, 62–1992 (Nairobi, Kenya: Paulines, 1994); Elizabeth Isichei, A History of Christianity in Africa: From Antiquity to the Present (Grand Rapids, Mich.: W. B. Eerdmans Pub. Co., 1995); Adrian Hastings, The Church in Africa: 1450–1950 (New York: Oxford University Press, 1994).

Chwezi dynasty (c. 14th–15th century) Line of semimythical rulers that came to prominence in the KITARA COMPLEX of chiefdoms, in present-day western UGANDA. According to oral tradition, the founder of the Chwezi clan was NDAHURA, the leader of the BUGANGAIZI chiefdom. About the middle of the 14th century Ndahura came to rule much of the Kitara Complex by appointing local chiefs to represent him in the outlying areas.

The Chwezi dynasty was in power for a relatively short period. Its kingdoms were characterized by small populations with a sophisticated system of government. The elite class, mostly cattle-owning pastoralists, and the common people, mostly agriculturalists, were subject to different laws. The burden of tribute and taxation fell heavier on the farmers.

Although the oral traditions do not agree, Ndahura was probably captured while invading a neighboring territory and, upon his release, he migrated far from the kingdom to avoid disgrace. A second Chwezi ruler, Mulindwa, may have had a brief reign before Ndahura's son, WAMARA, was chosen to assume leadership of the Chwezi clan. Wamara attempted to integrate several migrating ethnic groups into his kingdom. However, these groups, especially the Luo-speakers from the north, never fully accepted Chwezi authority. This political unrest may have been exacerbated by severe famine and disease among the local livestock.

Chwezi tradition says that one of Wamara's military commanders, Kagoro, massacred Wamara and the rest of the Chwezi clan, bringing and end to the dynasty. (However, the HINDA royal clan of the future states of NKOLE, BURUNDI, and KARAGWE claimed that they descended directly from Wamara.) Soon the BUNYORO state, ruled by the pastoralist BITO clan, supplanted most of the former Chwezi kingdoms.

For their heroic qualities and their ability to unite the disparate kingdoms of the Kitara complex, Ndahura, Wamara, and other Chwezi chiefs are still much revered among certain ethnic groups living in present-day Uganda and TANZANIA.

city-state Political, social, and territorial system in Africa in which a city governs its surrounding regions; city-states generally are the smallest system of organization as compared to kingdoms and empires. In Africa, the populations of such cities and their neighboring regions usually were of a common culture and were united under the leadership of a sovereign king.

The HAUSA STATES of NIGERIA and the city-states of the YORUBA are among the most notable examples of this system. In each case the city-state was run by a sophisticated system of cultural and political codes. A mother city, DAURA for the Hausa city-states and ILE-IFE for the Yoruba, served as the locus for all activities.

Historically, city-states often evolved into larger kingdoms or empires by means of the acquisition of new territories. (This usually was accomplished through military conquest.) KANEM-BORNU in the land of present-day CHAD, for example, emerged from two independent city-

states, kanem and Bornu. The 13th-century city-state of Great zimbabwe in southern Africa is another example of a powerful city-state, although it was abandoned by 1450 and did not evolve into a larger political and social structure. The city-states of the swahili coast, united in culture and language but politically autonomous, are yet another example of the importance of city-states in African history and culture.


See also: KINGDOMS AND EMPIRES (Vol. II).

cloth and textiles Usually made by loom, cloth and textiles were used to make CLOTHING AND DRESS as well as for ceremonial purposes. In parts of Central and West Africa the finest cloth was even used as currency. Unfortunately, because of the climate and the fragility of cloth, few African textiles of any substantial age have survived to the present time.

All loom-woven cloth, no matter its origins, is created in similar ways. The long parallel threads that run lengthwise in a piece of cloth are called the warp. The warp threads are attached to both the base and the top of the loom. The warp is usually made up of two separate sets of alternating threads that are moved apart to allow a cross thread to be passed between them by means of a device called a shuttle. The cross threads are called the weft or the woof. Using different colors of thread in the weft creates a design. The development of the heddle is considered the most important single advance in loom technology. Its origin is not known. A heddle is a device that separates the warp threads so that the shuttle can be inserted and passed between them. The width of the cloth is determined by the width of the loom but, narrow strips of cloth can be sewn together to produce wider sheets.

Of the two main types of looms used in Africa, the oldest is the pit loom, which may have been used originally in Arabia. A pit loom utilizes a frame built over a pit, into which extend the treadles used to separate the warp threads. The weaver's hands are thus left free to operate the shuttles. The other common loom is called a heddle loom, which, in its earliest forms, used movable rods to separate the warp threads to either side of the main sheet of cloth. Both the narrow-strip loom and the vertically mounted, single-heddle loom were probably developed in Africa.

Some of the earliest fragments of pit-loom cloth date back to about the ninth-century and were produced by the



A weaver in the Royal Weavers Village of Bonwire, near Kumasi in modern Ghana, demonstrates how cloth was woven on the traditional heddle loom. The long threads are the warp. © Owen Franken/Corbis

IGBO people in what is now NIGERIA. Elsewhere, in parts of CAMEROON and throughout East Africa, simple ground looms were widely used. Vertical heddle looms were used in what is now the Democratic Republic of the CONGO. These were used to produce raffia cloth from palm frond fibers. In West Africa, in the area of present-day Republic of MALI inhabited by the DOGON people, fragments of loom-woven cloth dating from the 11th century were found in burial caves along the Bandiagara cliffs. Some historians think that the need to supply West African converts to ISLAM with appropriate religious attire helped spread weaving technologies throughout the region.

Some types of cloth were exchanged in internal trade with other African peoples, but most were kept to satisfy domestic needs. Fine cloth, including Chinese silk, was brought to North and East Africa by Arab traders and sold to inland peoples. In some cases the silk was unraveled and the threads were combined with local cloth to make the garments of a high-ranking individual.

Kinds of Cloth Embroidered raffia cloth, made from the leafstalks of a number of varieties of palm trees, was once produced across Central Africa. For example, the Kuba people, who lived between the Kasai and Sankuru rivers in what is now the Democratic Republic of the Congo, produced long raffia dance skirts and embroidered cloth panels for court ceremonies and rituals. Generally it was only the Kuba men who were allowed to operate the looms to make raffia cloth. In other regions throughout Africa, grass cloth was handwoven into bold geometric patterns and used to make baskets, head-dresses, and other objects.

In addition to raffia, cloth was made from other fibers. Prior to the advent of weaving, textiles were made from tree bark. Among the notable examples of bark-cloth producers were the GANDA people of what is now UGANDA, who wore tree bark cloth during ceremonies to honor ancestors. COTTON, too, was grown locally and spun into thread for weaving. In North Africa and the Sahel, camel hair and sheep hair were spun and woven to make cloth. Jute and flax were used in West Africa.

Gender roles often defined weaving and other occupations. In SUB-SAHARAN AFRICA, sculptors and blacksmiths were most often men, but potters were women. The weavers who used the double-heddle narrow strip looms and Central African raffia looms were men, whereas it is thought that female weavers, especially among the YORUBA and the Igbo peoples, most often used single-heddle looms, which were propped vertically against a house wall. The single-heddle loom was used to produce wider cloths. Among the Yoruba and the SONINKE, indigo dying was women's work, yet among the Hausa, males did the dyeing. There are also religious overtones to the work. Among the Yoruba, cloth was taken to a dver called an aloro, who was believed to work under the protection of the OR-ISHA (minor divinity) Iya Mapo.

Designs African weavers often wove intricately patterned fabrics, but they also made plain cloth for daily wear. The plain cloth was decorated in a variety of ways. The most common were dyeing, embroidering, or sewing on contrasting fabrics. Vegetable dyes were used as coloring agents. Indigo plants produced a deep blue color; kola nuts and the bark of camwood and redwood trees produced reddish brown colors. A variety of other plants and tree barks were used to produce greens, yellows, and blacks. Cloth was sometimes dyed by using a dye-resistant substance such as cassava paste or wax with which

to draw a pattern on the cloth. Then, when the fabric was dipped into the dye the treated portions did not accept the color, and the pattern emerged. Soninke women applied the paste with a comb to produce wavelike designs. The BAMBARA applied the paste to produce a speckled pattern. Other fabrics were colored by tie-dyeing, a process in which raffia thread was used to tie off patterned bundles of the fabric, keeping the dye from penetrating them.

In North Africa, Arab and Berber patterns appeared in textile designs. Sub-Saharan Africa had its own indigenous designs, the most famous of which was the richly textured kente cloth. It dates back to the 12th century and was first worn by the king of the GHANA EMPIRE. The name of this cloth comes from an ASHANTI word that means "basket," after its resemblance to the texture of a woven basket. Kente cloth was traditionally made of silk obtained in trans-Saharan trade and, later, in the Indian Ocean coastal trade. The traditional bogolonfini fabric, or mud cloth, made by Bambara women of ancient Mali used colors and designs seen also in TIMBUKTU and other cities of the MALI EMPIRE. Garments made of this cloth were worn in ceremonies marking birth, coming of age, marriage, and death. The first indigenous printed fabric, the adinkra cloth made by the Ashanti, was not produced until the early 1800s.

The Cloth Trade Between the fifth and 15th centuries, commercial cloth production was important in some parts of Africa. In fact, weavers and dyers formed guilds in Tunisia as early as the 10th century. By the 15th century the Kofar Mata dye pits in the Hausa state of Kano, the oldest in Africa, were known to European traders along the Mediterranean coast. Their cloth was frequently transported along the Trans-Saharan trade Routes. The distinctive blue veil that male Tuaregs traditionally wore was made from cloth purchased from Hausa traders.

Kuba raffia cloth appeared in 16th-century European markets, brought there by Portuguese traders. In southern Africa the presence of imported cloth, probably the result of contact with Arab traders along the Indian Ocean, was noted at MAPUNGUBWE and GREAT ZIMBABWE prior to 1450. A local cloth-making tradition was likely, but few details exist. It is known that by the 1530s the Portuguese controlled all the trade exits to the coast at the mouth of the Zambezi River, on Africa's southeast coast. There, at trade fairs run by the Portuguese, large amounts of IVORY and GOLD from the interior were bartered for beads and cloth.

See also: CLOTH AND TEXTILES (Vols. I, III, IV, V).

Further reading: Duncan Clarke, *The Art of African Textiles* (San Diego, Calif.: Thunder Bay Press, 1997); John Picton and John Mack, *African Textiles* (London: British Museum, 1989); Irmtraud Reswick, *Traditional Textiles of Tunisia and Related North African Weavings* (Seattle, Wash.: University of Washington Press, 1985).

coffee Beverage brewed from the roasted and ground seeds of a tropical evergreen plant. Coffee is valued for, among other things, its stimulating properties, which are derived from caffeine, an alkaloid that is present in green coffee.

According to a popular legend, the stimulating effects of coffee were first discovered in ETHIOPIA when a goatherd observed the effects the plant's berries had on his goats. Although exactly when the plant and its effects were discovered is unknown, its origins are believed to lie in Africa, possibly in the city of KAFFA (hence, the word *coffee*). From there the plants apparently were brought to southern Arabia, where they were cultivated as early as 1200. In the years that followed, coffee was used as everything from a food to a medicine before it finally became a popular beverage.

See also: COFFEE (Vol. IV).

Comoros Volcanic archipelago in the western Indian Ocean, some 840 square miles (2,180 sq km) of land surface, that is located between MOZAMBIQUE and the island of MADAGASCAR off the southern East African Coast. The earliest human inhabitants were of Malay-Polynesian descent who settled on the islands by 500 CE or perhaps even earlier. Africans from the East African mainland subsequently settled on the islands, as did Arabs and people from Madagascar.

The Comoros, a group of islands that derive their name from the Arabic word kamar or kumr, meaning "moon," became a major center of trade and Islamic culture with the rise of the Shirazi dynasty in the 15th and 16th centuries. Legend has it that seven brothers set sail from the Persian town of Shiraz, perhaps as early as the 12th century, and landed at KILWA and PEMBA, on the East African coast, and on the islands of Njazidja and Nzwani. They encountered mangrove and palm-laden islands with diverse wildlife, including lemurs, tortoises, and whales, which were hunted for food and other uses. The Shirazi sultans established colonies, which they soon extended to include the other islands of the Comoros, Mwali and Mayotte. They also introduced to the islands Arabic techniques of cotton weaving, rice cultivation, and building with coral, as well as the Persian solar calendar. The Arab and African populations mixed to form the city-states on East Africa's SWAHILI COAST.

See also: COMOROS (Vols. I, III, IV, V).

Congo basin Area in tropical wester Central Africa that is drained by the Congo River. The basin covers 1,600,000 square miles (4,100,000 square kilometers) and occupies most of present-day Democratic Republic of the CONGO and the Republic of the CONGO, as well as parts of northern ANGOLA, western ZAMBIA, TANZANIA, and

southern CENTRAL AFRICAN REPUBLIC. The basin consists of an intricate system of tributaries and channels, which are surrounded by dense tropical rain forest. In ancient times, the area was inhabited by Mbuti people. Between 500 and 150 BCE, Bantu-speaking peoples brought IRON technology to the region and established fishing and farming communities along the river.

In the period prior to European colonization, the region was dominated by various empires, which often traded in goods such as COPPER and IVORY. The KONGO KINGDOM (after which the river is named) was founded in the 14th century, with boundaries extending over modern ANGOLA, between the Congo and Loge rivers and from the Cuango River to the Atlantic. This kingdom was led by a king elected from the descendants of Wene, the founding ruler.

See also: CONGO (Vol. III); CONGO BASIN (Vol. I); CONGO RIVER (Vol. I); MBUTI (Vol. I).

Congo, Democratic Republic of the (Congo-Kinshasa; formerly Zaïre) Large country in western Central Africa measuring approximately 905,400 square miles (2,345,000 sq km). It is bordered by the CENTRAL AFRICAN REPUBLIC, the Republic of the SUDAN, UGANDA, RWANDA, BURUNDI, TANZANIA, ZAMBIA, ANGOLA, and the Republic of the CONGO. The country has a narrow outlet to the Atlantic at the mouth of the CONGO RIVER, which, along with the UBANGI RIVER, makes up the country's eastern border with the Republic of the Congo. The Mitumba Mountain Range runs along the country's eastern edge, bordering the RIFT VALLEY.

By the late first millennium CE there were agricultural settlements dotting the land throughout most the Congo. Although some new crops were later introduced, those associated with the BANTU EXPANSION constituted the basis of AGRICULTURE. The technique of shifting cultivation allowed fields to lie fallow for long stretches to allow the regeneration of the soil. As the size of the population grew, so did trade. By about 900, mining of the rich COPPER deposits of the Copperbelt that extends on both sides of the Congo-Zambia border began to get underway. Mining and its related commercial activity led to the appearance in the southern savanna of cowrie shells and other goods from the Indian Ocean. In the early centuries, the pattern was that of relay trade, that is from community to community. By the 14th century, however, a huge trading network linked the SWAHILI COAST with the Copperbelt region, which in turn was tied with a trading network stretching to the Atlantic coast.

With the growth of trade, the nature of the societies in the Congo began to diverge. People living in the tropical rain forest lived largely in small-scale segmentary societies structured around lineages or clans. Often the political organization did not extend above the village level, but a powerful leader occasionally could group several villages together to create a small state. By contrast, states became the characteristic political system of the southern savanna.

About 1000 CE the technologically sophisticated Katoko and Sanga cultures emerged in the Lualaba River basin in the Katanga region of southwestern Congo. Modern Luba oral traditions see this as the ancestral area for the emergence of the Luba kingdom in the 15th century. By 1450 or so, along the upper Kasai River the Lunda kingdom was taking shape. Along the Atlantic and astride the lower Congo River, the kongo kingdom began gaining power after 1400. When the Portuguese encountered this well-organized state in 1483, it had a population of about 500,000 people and covered an area approximately 250 miles (420 km) wide and another 250 miles north to south.

See also: Congo, democratic republic of the (Vols. I, III, IV, V).

Congo, Republic of the (Congo-Brazzaville) Equatorial African country, approximately 131,900 square miles (341,600 sq km) in size and occupying the northern portion of the CONGO BASIN. To its north are CAMEROON and the CENTRAL AFRICA REPUBLIC, while the UBANGI RIVER and the CONGO RIVER, which are major river highways, constitute its western and southern border with the Democratic Republic of the CONGO (except for the small Cabinda enclave inland from the Atlantic). The coastal Atlantic plain gives way to the southern or Niari River basin, which in turn rises to the sandy Central, or Téké, Plateau. The Central Plateau gives way to the Congo Basin, which constitutes nearly half of the country. Astride the equator, most of the country consists of tropical forests.

As with the dense tropical-forest regions of the neighboring Democratic Republic of the Congo, the people of the tropical rain forest lived in small-scale segmentary societies structured around lineages or clans. Often the political organization did not extend above the village level, but at times a powerful leader would be able to group together several villages and create larger chiefdoms. In this way kingdoms eventually emerged in the areas closest to the Atlantic Ocean. The largest of these, the Tio kingdom, was located inland on the Central Plateau. Its origins lay in smaller chiefdoms that began to develop by about 1200. By the 15th century acceptance of a common kingship united the otherwise autonomous rulers over the various Tio territories. About the same time, the Loango kingdom was emerging among the Vili people stretching along the Atlantic coastal plain from the mouth of the Congo River northward into the area of present-day GABON. The KONGO KINGDOM was the third of the powerful kingdoms to emerge in the area, though its

core area was on the south side of the Congo River. It became the most centralized of the three kingdoms and evolved into a full-fledged state.

See also: CONGO, THE REPUBLIC OF (Vols. I, III, IV, V). Further reading: Jan Vansina, Paths in the Rainforests (Madison, Wisc.: Univ. of Wisconsin Press, 1990).

Conical Tower Stone structure located in the Great Enclosure of the GREAT ZIMBABWE ruins. Great Zimbabwe is a stone ruin located in the southeastern region of present-day ZIMBABWE on the Zimbabwe plateau. Lying to the south of the Hill Complex, the Great Enclosure is the largest single structure in ancient SUB-SAHARAN AFRICA. Construction of the Great Enclosure and the Conical Tower began in the 12th century and took more than a century to finish. Both were built with mortarless stone construction. The Conical Tower is 33 feet (10 m) high and 16 feet (5 m) in diameter. One scholar has described it as one of precolonial Africa's most remarkable structures. Its purpose is unknown, but many experts have theorized that it was a symbolic grain bin or a phallus symbol. The Great Enclosure is made of an outer wall that is 820 feet (250 m) in circumference with a height reaching as much as 80 feet (25 m). An inner wall runs beside the outer wall, forming the narrow, long passage that leads to the Conical Tower.

See also: ARCHITECTURE (Vol. II).

copper A reddish mineral that, when processed, is an extremely ductile metal. Copper is readily found in its free metallic state in nature and has a long history as a precious metal in Africa. Copper was mined throughout SUB-SAHARAN AFRICA in the medieval period in the kingdoms of the western Sudan, in the Hausa kingdoms of presentday NIGERIA, in the kingdom of GREAT ZIMBABWE in southern Africa, and in the region known as the Copperbelt of present-day ANGOLA and ZAMBIA.

Copper was used throughout Africa for making BEADS AND JEWELRY for the elites and for use as money in the form of small bars, or ingots. About 1000 CE the Copperbelt was the first place in Africa that circulated copper ingots as a form of money. Smaller pieces of copper served as everyday currency. In the 14th century, Mansa MUSA (c. 1307-1337) of the MALI EMPIRE mined red copper at TAKEDDA and then exported it to the south, where it was exchanged weight-for-weight for GOLD. Throughout Africa, copper was traded and exchanged for other goods, including salt and COTTON.

See also: AGE OF METALS (Vol. I); COPPER (Vols. I, IV); COPPER MINES (Vol. II); COPPERBELT (Vol. IV).

Further reading: Eugenia W. Herbert, Red Gold of Africa: Copper in Pre-colonial History and Culture (Madison, Wis.: University of Wisconsin Press, 1984).

copper mines During the period prior to European colonization, copper was mined throughout Africa, from the MAGHRIB in the north to the northeastern Transvaal in southern Africa. In southern Africa there is evidence of copper mining from the eighth century at the site of Phalaborwa in the northeastern Transvaal. TAKEDDA was the main center of copper mining in the eastern Maghrib; its copper was exported to the MALI EMPIRE, HAUSA STATES, KANEM-BORNU, and central SUDAN. By the 14th century, Takedda was a thriving mining center for copper.

In southern Central Africa, the main mining center in the 15th century was Chedzurgwe, a site at the heart of the Copperbelt in present-day ZAMBIA. Another major copper mine of the region was Urungwe, which was worked by the people of Ingombe Ilede. Their copper was sold to people throughout the region from north of the Zambezi River to the peoples of the lower valley.

See also: COPPER (Vol. I,); COPPERBELT (Vol. IV); IN-GOMBE ILEDE (Vol. III); MINING (Vol. III).

Coptic Christianity The Christian Church in Egypt before and after the Arab conquest of the seventh century. Tradition has it that Mark, one of the four Evangelists, brought CHRISTIANITY to EGYPT in the first century during the reign of the Roman Emperor Nero (37-68 CE) and established the Patriarchate of Alexandria in 61. The Coptic Church (from the ARABIC word qubt, which means "Egyptian") expanded over the next three centuries, despite Roman persecution of Christian converts throughout the empire. The year 202 started almost a century of Roman persecution of Coptic Christians, culminating in a bloody massacre in 284 at the start of the reign of the emperor Diocletian (245–305). In 313, the emperor Constantine the Great (c. 288-337) granted freedom of worship to all religions in the Roman Empire. By the late fourth century, Christianity had become the official religion of the empire. Among the Coptic Church's contribution to the Church at large was the work of the theologians St. Athanasius (293-373) and St. Cyril the Great, who was patriarch of Alexandria from 412 to 444.

Monasticism Christian monks such as the Benedictines are credited with preserving Western civilization during the Dark Ages in Europe. The monastic movement got its start in Egypt in about 291 when St. Anthony of Thebes (251-356) went into the desert to live a life of prayer and fasting as a hermit. In 320 a Coptic monk named St. Pachomius organized the first monastery, eventually establishing nine monasteries for men and two for women. Among the most important are the monasteries of St. Catherine, St. Paul, and St. Anthony and those at Wadi Natrun and Sohaag. Pachomius's monastic regulations became the model on which all other monastic rules, especially St. Benedict's and St. Basil's, were modeled.

The Coptic Break with Rome Before the fifth century, a single Christian Church existed, with Rome as its epicenter but with many local differences in language, liturgy, and sometimes theology. Beginning in the fifth century, the churches in the Eastern Roman Empire began to drift away from the authority of Rome and the church in the West. The MONOPHYSITE beliefs of the Coptic Church led to the first schism between East and West.

Coptic Christianity emphasized belief in the single divine nature of Christ, as opposed to the more widely accepted belief that Christ had both human and divine natures. Adherence to this belief led to the persecution of the Copts by Roman authorities and eventually to the condemnation of Monophysite beliefs in 451 by the Council of Chalcedon, the fourth ecumenical council of the Christian Church. The Coptic Church broke with the authority of the Roman Church and established the Coptic Orthodox Church, its head the patriarch of Alexandria. The church in Ethiopia also adhered to Monophysite beliefs and split with Rome to form the Ethiopian Orthodox Church. Apart from these differences, however, the Byzantine Empire's rule over Egypt remained relatively stable until the coming of ISLAM. In 639, Arab Muslims invaded; by 642 they had captured Alexandria, the capital. Islam transformed Egypt, which gradually adopted the Arabic language and converted from Coptic Christianity to Islam.

See also: BYZANTINE AFRICA (Vol. II); CHRISTIANITY, INFLUENCE OF (Vols. IV, V).

Further reading: Jill Kamil, *Christianity in the Land of the Pharaohs: The Coptic Orthodox Church* (New York: Routledge, 2002).

cotton An important crop and trading commodity. In Africa, cotton has long been cultivated, primarily for making CLOTH. Cotton also was an important commodity that was traded among different populations, similar to the trading of COPPER or GOLD. In the MOSSI kingdoms (c. 1450-1500) south of the Niger bend in West Africa, weaving was an important economic activity that led directly to the development of trade with its neighboring kingdoms. In this case, cotton strips were used as freight merchandise between traders. Cubits of cotton also served as a standard of currency in trade between northern Africa, which supplied salt from the Sahara, and lands to the south, which supplied kola nuts and gold. The SONGHAI Empire (c. 1400-1591) also cultivated cotton. Because of the abundance of indigo in the savanna region, the Songhai were known for their dyeing techniques. The HAUSA STATES, in what is now NIGERIA, also used indigo dyeing techniques on the cotton fabrics they

See also: COTTON (Vols. I, III, V).

craftspeople It is difficult to define a segment of African society as "craftspeople," because more often than not, the individuals who created handicrafts functioned also as artists, priests, historians, and storytellers. They created goods ranging from useful but unremarkable baskets and wooden cups to the sacred and mysterious masks and musical instruments that were used in elaborate ceremonies.

For many African peoples, like the ASHANTI, BAMBARA, and DOGON of West Africa, arts and crafts were considered a sacred means by which to express mystical power or religious belief, and craftspeople and their objects were seen as mediums for the messages of the gods and spirits. In these cultures, skilled artisans were highly regarded members of society.

In the kingdom of BENIN, the *igbesanmwan*, a guild of IVORY carvers, were given special quarters in the royal palace compound of King EWUARE (C. 1440–1480). Some groups, like the GANDA of BUGANDA, rewarded their craftspeople with government positions and large expanses of land.

Some African societies, however, did not hold their artisans in such high esteem. In parts of ETHIOPIA and among certain ethnic groups in West Africa, the highly stratified WOLOF society, for instance, craftspeople were relegated to the lower strata of society and were not allowed to marry outside of their castes. The Amhara of Ethiopia associate leather workers, weavers, and iron workers with the evil eye.

See also: ART (Vols. I, II, III); BARIBA METALLURGY (Vol. II); BARK FIBER (Vol. II); BLACKSMITHS (Vol. I); CASTE SYSTEM (Vol. I); IRON WORKING (Vol. II); LOST-WAX PROCESS (Vol. II); MASKS (Vol. I); NYAMAKALAW (Vol. II); SCULPTURE (Vol. I).

Crusades, the Christian religious and military movement initiated against Muslim rulers of the Holy Land between 1095 and 1291. This series of military expeditions sought to restore Christian control to lands important in the life of Jesus Christ. Although the Crusades, which occurred in eight successive phases, were a major preoccupation of the European monarchs and affected many parts of the Muslim world, they spent very little time on African soil. It was not until 1146, during the Second Crusade, that the Muslim city of TRIPOLI, in present-day LIBYA, was seized by a force of Sicilian Normans. (A crusader state called the County of Tripoli was established during this time period, but it was located in the Middle

East and not in North Africa, between the crusader kingdom of Jerusalem to the south and the crusader Principality of Antioch and the County of Edessa to the north.) The occupation of Tripoli in North Africa lasted only until 1158.

Africa's major contribution to the Crusades was in the person of SALADIN (c. 1137-1193), the Muslim sultan of

EGYPT before and during the Third Crusade (1191). His armies, fighting in the Middle East, captured Jerusalem in 1187, bringing to an end the Christian Franks' 88-year occupation of the holy city.

See also: Christianity (Vol. II); Christianity, Influence of (Vol. II).

D

Daboya Important source of salt on the White Volta River in the region that is in northern Ghana. Near the end of the 15th century Daboya fell into the hands of the growing kingdom of Dagomba, whose rulers were eager to take control of the Salt Trade from the DYULA, whose hold on trade from the area was weakening. In 1464, invasions by the Songhai Empire forced Dagomba to move its capital from near Daboya to a site further east.

da Gama, Vasco See GAMA, VASCO DA.

Dagomba Gur-speaking people of Dagbon, a kingdom that flourished in the northern part of present-day GHANA. The Dagomba people emerged after the local Gur people were conquered by horse-mounted invaders in the middle of the 14th century. According to tradition, a warrior by the name of Nyagse conquered the indigenous people and executed their priests (tindamba), religious leaders who had extensive authority. The new rulers adopted the native language, Dagbane, and called the kingdom Dagbon. Nyagse established an aristocratic caste system in which social status was acquired through competition, although children could not gain status higher than their father's. For the royal class, descent from a certain grandfather was most important. Thus, the royal lineage of the Ya-Na, or chief, was preserved in Dagomba society. The Dagomba royal line still hails only from the Ya-Na. The Dagomba retained much of the Gur culture. Like the Gur, their primary means of subsistence was farming, with millet, sorghum, peanuts, and yams their main crops.

See also: CASTE SYSTEM (Vol. I); DAGOMBA (Vol. III).

Dahia al-Kahina (Queen Dahia, al-Kahinah) (unknown-c. 705) Seventh-century Algerian queen of the Jawara Berbers remembered for her strong resistance to invading Islamic Arabs

Known by her Arabic name *al-Kahina* (the priestess), Queen Dahia ruled a Jawara kingdom located in the eastern regions of the Aurés Mountains of ALGERIA. Legend says that Dahia and her people had been converted to the Jewish faith, and it was due in part to this adherence to JUDAISM that she so intensely resisted the Muslim ARABS who invaded North Africa in the mid-seventh century.

Al-Kahina inherited the battle against Islamic rule from Kuseila (d. 688), or Kuysayla, the chief of the Awraba peoples, who was himself a leader of the SANHAJA BERBERS in the central MAGHRIB. The battle for the region began as early as 670 when advancing Arab armies invaded the northern region of the continent, then known as IFRIQIYA. Initially, Kuseila, like thousands of other BERBERS, embraced the Islamic faith, even assisting Muslim armies in their conquest of many local towns formerly governed by Berber chieftains. After an Arabic governor invaded and plundered Kuseila's homeland of TLEMCEN, however, Kuseila sought revenge. Taking the title of governor, he organized armed resistance against any further absorption into the growing Islamic empire.

By about 687, the Berber kingdom established by Kuseila bordered Queen Dahia al-Kahina's territory. Upon Kuseila's death, about 688, she joined the battle, and by 698 she had become a formidable force, successful at driving Arab armies from the region. After suffering a stunning defeat in 701, Arab forces regrouped, adding converted Berbers to their ranks. The Arab army, led by Hassan ibn an-Nu'man, advanced on northern Africa again. In 705, a

major battle took place near Carthage, in modern-day Tunisia, during which al-Kahina was killed.

Queen Dahia al-Kahina supposedly used a "scorched-earth" policy in her efforts to resist the Muslim invaders. She ordered her capital, Baghaya, to be burned to the ground rather than let it be taken by Hassan and his forces.

See also: ISLAM (Vol. II); CARTHAGE (Vol. I); QUEENS AND QUEEN MOTHERS (Vol. II).

Further reading: Ivan Van Sertima, ed., *Black Women in Antiquity* (New Brunswick, N.J.: Transaction Publishers, 1997).

Dahlak Archipelago The largest of several islands situated off the Red Sea coast of MASSAWA in today's eastern ERITREA. Approximately 32 miles (51.2 km) long and 18 miles (28.8 km) wide, Dahlak's history as a commercial trading center extends back to the time of Roman occupation in Northeast Africa. The Dahlak Islands have also been cited as one of several trade routes that introduced Islam into the Horn of Africa. During the eighth century Arabian merchants dominated the markets of Dahlak, using religious ties to exclude Greeks and other traders. During this same period, Aksum's primary port of ADULIS was destroyed by ARABS in retaliation for raids that Aksumite rulers orchestrated in southern Arabia.

Noted for their pearls and exotic tortoiseshell, the Dahlak Islands were well known by the ninth century, when the Arabian geographer al-Yaqubi described the Dahlak Islands as the primary trading port of ETHIOPIA. However, by the 16th century intermittent skirmishes over the control of trade at Dahlak and other Ethiopian ports escalated between Muslims and the Amhara nobles of the SOLOMONIC DYNASTY.

See also: AKSUM (Vols. I, II); ARAB COASTAL TRADE (Vol. II); RED SEA TRADE (Vol. II).

Dahomey (Danxome, Danhome) Kingdom of West Africa located between the Niger River and the Atlantic Ocean, in the southern part of the present-day Republic of BENIN. Little is known of Dahomey prior to the 17th century, but evidence suggests that the region was inhabited by the AJA people, agrarian EWE speakers who migrated there during the 12th and 13th centuries.

See also: Abomey (Vol. III); Agaja (Vol. III); Allada (Vols. II, III); Dahomey (Vol. III, IV, V); Porto Novo (Vol. III); Whydah (Vol. III).

Dala Hill Early capital of the Kano kingdom of NIGERIA. Dala Hill was the home of the Dala people, members of the Medi subgroup of the Kuri people. Although the date of the founding of Kano is unknown, Dala Hill served as its capital until about the year 1000. Kano was captured by the Habe people at the end of the 10th century and became one of the true Hausa states. For a brief period the name Dala Hill was changed to Sheme, but by 1100 it had changed again to Kano City.

Damot Kingdom originally located south of the Blue Nile River; until the late 13th century, the territory included Wolamo and the entire Shoa Plateau. Damot's most famous king was Motolomi, who ruled during the 13th century. The Damot monarchy was very similar to the kingdom of KAFFA. Its hierarchical structure included subordinate kings and other members of the royalty, as well as various palace officials and governors, all of whom answered to a king whose rule was supreme.

About 1316–1317, Damot was conquered by AMDA SIYON (c. 1314–1344) of the Christian kingdom, to the north. As a result, for the next two centuries Damot was part of this Christian Ethiopian kingdom, although it managed to retain much of its traditional RELIGION. The Damot kingdom fell into further decline towards the end of the 16th century when the OROMO forced the people of Damot across the Blue Nile. By the 17th century the kingdom was completely absorbed and became a sub-district of the region of Gojjam.

See also: DAMOT (Vol. III); GOJJAM (Vol. III).

Dangme (Adangme, Adangbe) See GA-DANGME.

Darfur Mountainous region in the modern Republic of the SUDAN situated between Wadai, to the west, and Kordofan, to the east. Darfur is populated by sedentary peoples and nomads of Arabian origin, including the BAGGARA. Prior to 1200, Darfur was fairly isolated from its neighbors, and there was an absence of trade. The region was governed by the Daju, who lived in the central Jebel Marra massif and established the first known dynasty in the area after dominating the local peoples. Though the Daju rulers had ARABIC names and came from the east, their tradition holds that they were not of Arab origin.

Migrations from the east began around 1350, along the Darb al-Arbin, or Forty Days Road. There is evidence that some trading took place at this time between Darfur and EGYPT. During the migrations, incoming Arab nomads brought new breeds of cattle and new pastoral practices. One group of people, the Tunjur, arrived in Darfur and pushed the Daju southward. The Tunjur assumed power in Darfur in a peaceful fashion. They may

have come from Nubia and been aided and influenced by Arab nomads, whose language the Tunjur adopted. Some historians believe that the Tunjur had come from TUNISIA.

Around 1450, the Tunjur ruler, Shau, was deposed by his half-brother, Dali, who made many political changes in Darfur. He instituted a new legal system, which was later recorded in the *Kitab Dali*, or "Book of Dali," and he divided Darfur into five provinces.

A visitor to the eastern SUDAN around 1500 wrote an account of the founding of a kingdom by a runaway slave that may be the story of Dali, the founder of the Kayra dynasty, or of his father. The account reports that in Gaoga, which some historians believe to be Darfur, a servant murdered his master, stole the master's goods and weapons, and ran away to be protected by his nearby relatives. The servant later acquired wealth through raiding and became a powerful ruler.

See also: DARFUR (Vols. III, V); NUBIA (Vol. I).

Further reading: P. M. Holt and M. W. Daly, A History of the Sudan: From the Coming of Islam to the Present Day (New York: Longman, 2000); R. S. O'Fahey, State and Society in Dar Fur (New York: St. Martin's Press, 1980).

Dauda, **Sarki** (r. 1421–1438) Islamic ruler in Kano

During Dauda's reign, KANO became a tributary state of the BORNU kingdom. Unlike previous periods of Kano's history, Dauda's reign was characterized by an increase in commercial activities and trade. A newly established TRANSSAHARAN TRADE ROUTE brought prosperity to the area, along with its CARAVANS of salt and agricultural products. This peaceful prosperity and the flourishing of Muslim culture contributed to the increasingly cosmopolitan population of HAUSALAND.

See also: Kanem-Bornu (Vols. II, III, IV); Yaji, Sarki (Vol. II).

Daura Ancient settlement in northern NIGERIA, ruled by queens during the ninth and 10th centuries. As a CITY-STATE, Daura became the first of the seven original HAUSA STATES. According to legend, Abuyazid, a prince of Baghdad, Iraq, became famous for aiding the sultan of BORNU and was given the name *Bayajida* by the people of Bornu. When the sultan became jealous and plotted against Bayajida, the prince fled and eventually came to

the town of Daura. There he gained renown by slaying a snake that had prevented the townspeople from drawing water from a well. As a reward, he married Daurama, the queen of Daura, and ruled with her. Their son, Bawo, had six sons, who went on to found the Hausa people. These sons also founded the remaining six of the seven original Hausa states, which became emirates named BIRAM, GOBIR, KANO, KATSINA, RANO, and ZAZZAU.

Daura, whose name means "blacksmith," was peopled primarily with farmers and artisans. In addition, it was located on the savanna at the intersection of roads leading to Katsina, Kano, Zango, and territories in present-day NIGER. As a result it became an important center for trade, with salt and potash arriving from the SAHARA DESERT, and human captives, leather, and cloth coming from the south.

Further reading: M. G. Smith, *The Affairs of Daura* (Berkeley, Calif.: University of California Press, 1978).

Daza Saharan ARAB nomads who settled in the north-western areas of present-day CHAD. These central African people are part of the Dazaga clan of the TEDA ethnic group. Due to the arid climate and sandy terrain of their homelands, the Daza are primarily nomadic cattle herders. Historically they relied on limited amounts of trade as well as village raids to supplement their nomadic lifestyle. In the 16th century they were forced by Ottoman rulers to give up much of their nomadic lifestyle, long before the arrival of the French and Italian colonists in the 19th century.

See also: Ottoman Empire (Vol. III); Tibesti (Vol. III); Toubou (Vol. II); Trans-Saharan Trade Routes (Vol. II).

Debo, Lake Body of water located in the central region of present-day Republic of MALI, on the Niger River between Mopti, to the south, and TIMBUKTU, to the northeast. Lake Debo is part of the network of lakes, creeks, and backwaters that join the Niger River. Lake Debo was one of the boundaries of the SONGHAI Empire, which prospered from the 14th to the 16th centuries.

Debre Birhan (Mountain of Light) Former kingdom in northeast ETHIOPIA associated with the medieval rule of ZARA YAKOB (r. 1434–1468). The kingdom reportedly gained its name from bright stars visible from its high perch on the Ethiopian plateau. During the 14 years Emperor Yakob lived at Debre Birhan, he transformed the isolated region into a renowned center of cultural and literary achievement. Much of this cultural renaissance has been attributed to Yakob, who wrote many religious texts during his reign. Historians also cite the infusion of culture generated by the building of the king's palace and

surrounding structures. Many artisans, both from within and outside Ethiopia, were attracted to the region. After Zara Yakob's death, in 1468, the site fell into disuse but was eventually reclaimed and restored by later successors of the SOLOMONIC DYNASTY.

Further reading: Harold G. Marcus, A History of Ethiopia (Berkeley, Calif.: University of California Press, 1994).

Debre Damo Monastic region of ETHIOPIA situated east of Adowa, in the TIGRAY highlands. Founded during the fifth century by Abba Aregawi, one of the Syrian monks known as the NINE SAINTS, Debre Damo still remains an active place of worship. Access to the site is the same as in ancient times: monks and visitors use a rope to scale the steep cliff on which the original monastery was founded. Despite these limitations, over several centuries the positive efforts of the monks attracted to Debre Damo many devout Christians, who worked to establish a self-sustaining refuge by creating adjoining buildings and cultivating the grounds.

Debre Damo's remarkable architecture also provides an important glimpse of the distinctive style of the ancient kingdom of AKSUM. One of the earliest churches built in the region by King Gebra-Masqal during the sixth century was constructed of stone and wood with an interior ceiling pattern of cross-beams. The interior of this church and other churches in the region characteristically have small recessed areas, archways, and carvings of animals, plants, and abstract forms. Large crucifixes, complemented by intricate borders, dominate the church.

A feature of the old Aksumite churches is their patterned windows and doors, many of which recall the towering stelae of the region. This corroborates a general belief that Aksum's stelae were tombs or "spiritual houses" built for deceased kings.

See also: Christianity, influences of (Vol. II); ethiopia (Vol. I); giyorgis, st. (Vol. II); zagwe dynasty (Vol. II).

Further reading: Harold G. Marcus, A History of Ethiopia (Berkeley, Calif.: University of California Press, 1994). Taddesse Tamrat, Church and State in Ethiopia, 1270–1527 (Oxford, U.K.: Clarendon Press, 1972).

Dendi Region in the northwestern part of present-day NIGERIA that is the original home of the SONGHAI people. Dendi also refers to the name of these people, a sub-

group of the Bariba people, and the language they speak. The Songhai people, who emerged from the Dendi region of Nigeria near the Niger River, are thought to have descended from the ZA kingdom of the eighth century. By about 800, and possibly earlier, the Songhai had moved north, establishing the prosperous trading city of GAO. Eventually, the MALI EMPIRE took control of both Gao and the Dendi region. When Sunni ALI (r. c. 1464–1492) began the great expansion of the Songhai Empire about 1465, he regained control of the Dendi region, and the Songhai people once again inhabited their homeland.

The SORKO people, who also speak a Songhai language, were known to have lived, fished, and traded in the Dendi region. The FULANI lived in the Dendi region during the time when Sunni Ali reconquered it for the Songhai Empire.

Diara (Zara) SONINKE kingdom of the ancient GHANA EMPIRE of West Africa. Diara was influenced by Muslim traders, known as the DYULA, as early as the eighth century, when it appears that many of the MANDE-speaking Soninke natives converted to ISLAM. In the 11th century the ALMORAVIDS gained control of Diara. They also took AUDAGHOST, a Saharan trade center to the north of Diara, and most of the Ghana Empire. Toward the end of the 15th century Diara fell to SONGHAI invaders.

See also: SUDAN, THE (Vol. II); SONGHAI (Vol. III).

Dias (Diaz), Bartolomeu (c. 1450–1500) *Portuguese navigator and explorer*

Dias is considered by many historians to be the most important of the Portuguese explorers who explored the Atlantic Ocean during the 15th century. His voyages took him along the coast of Africa and across the Atlantic to the coast of Brazil. Rounding the Cape of Good Hope at the southern tip of Africa in 1488, he helped to open India to Portugal's commercial ventures by showing his king, John II (1455–1495), that a sea route to India was possible. Portugal then had the opportunity to control the shipment of trade goods from the East. These goods had previously been transported by caravan to Europe through Muslim-held lands.

See also: PORTUGAL AND AFRICA (Vols. III, IV, V).

Further reading: Eric Axelson, Congo to Cape: Early Portuguese Explorers (New York: Barnes & Noble, 1973).

Dibbalemi, Mai (Dunama Dibbalemi, Dabbalemi) (r. c. 1210–1248) Ruler of Kanem-Bornu

The SEFUWA Mai (or King) Dibbalemi led the KANURI people, a nomadic group that had migrated into

KANEM, northeast of Lake Chad, around 1100. Born into Kanem's ruling dynasty, Dibbalemi, like other Kanuri kings, was considered divine.

Kanem means "south" in the Kanuri language.

Dibbalemi mobilized Kanem's considerable military forces, including more than 40,000 horses, in his efforts to establish a trading empire. Declaring a JIHAD, or holy war, against Kanem's neighboring states, he successfully conquered the surrounding areas and gained control of the lucrative TRANS-SAHARAN TRADE ROUTES north of Lake Chad. As a result, CARAVANS traveling between the central SUDAN and North Africa had to pass through Kanuri territory. The commercial activity that developed from this transformed the lifestyle of the previously nomadic Kanuri. Becoming more sedentary, the Kanuri began to focus on trade.

These conquests also encouraged Dibbalemi to further increase his empire's territory through military action. Dibbalemi expanded his territory from east of Lake Chad to the north, adding Kawar and the FEZZAN region. He also expanded the empire eastward to Wadai, westward to Bornu and KANO, and south to the Adamawa grasslands, in present-day CAMEROON. At its height, Dibbalemi's territory, called the KANEM-BORNU or Kanuri empire, extended from LIBYA to Lake Chad to the HAUSA STATES.

Dibbalemi's reign was both long and effective. In addition to his military successes, he established diplomatic relationships with sultans in North Africa. A devout Muslim, he was concerned with promoting religious observances among his people and established a special hostel in CAIRO for those making the pilgrimage to MECCA.

To encourage and reward his military leaders, Dibbalemi gave commanders authority over the people they conquered. This system of power sharing, which helped motivate his armed forces, ultimately proved problematic because commanders attempted to pass their positions on to their sons. As a result these posts evolved into a new hereditary ruling class. Dibbalemi was able to control this during his lifetime, but after his death, dynastic feuds developed. These soon degenerated into civil war. People in the outlying districts stopped paying tribute, and the great empire Dibbalemi built began to break apart.

Further reading: Augustin F. C. Holl, *The Diwan Revisited: Literacy, State Formation and the Rise of Kanuri Domination (AD 1200–1600)* (New York: Distributed by Columbia University Press, 2000).

Dinka Pastoralist people, closely related to the Nuer, who since the 10th century have inhabited an area on both sides of the White Nile in what is now the Republic of the SUDAN. The Dinka speak a language of the NILOTIC subgroup of the NILO-SAHARAN family; they are subdivided into independent peoples, including the Agar, Aliab, Bor, Rek, and Malual, each of which is segmented into smaller political patrilineal clans with great autonomy. They are an intensely religious people whose rituals and practices permeate everyday life.

Dinka Religion The Dinka religious system is based on the pervasive relationship between the deity and humans, one that influences every facet of Dinka life. Among the Dinka, the deity is recognized as Nhialic or Nhial, which has been translated as "the sky." Access to Nhialic is accomplished through spirit possession.

Three primary ancestor figures also represent an important aspect of the Dinka belief system. One, known as Deng, is the founder of the Dinka nation. As in other religions that assign qualities of the natural world to specific deities, Deng is associated with thunder and lightning. He is also worshiped at a large shrine known as Luak Deng. Other important deities are Garang, who represents men, and Abuk, a female deity. These latter deities have often been compared to the myth of Adam and Eve associated with the Judeo-Christian tradition. In the origin stories of the Dinka, which were created centuries before the birth of Jesus, Nhialic warns the people about forbidden fruit and its consequences.

Many lesser deities are recognized by the Dinka and are divided into warrior or priestly clans. Described as totemic spirits, they included *ring*, or "flesh," the spirits that give voice to members of the priestly clans. These priests, known as Masters of the Fishing Spear, derive their powers from Aiwel, or Ayuel, or Longar, who was the heroic figure of Dinka myths. The priests are recognized by their symbolic fishing spears, which are considered the sacred tool of Longar, who, their myths explain, was conceived in the river. He was also credited with leading the Dinka to the site of their present nation.

According to Dinka origin myths, Longar, following a long period of drought, attempted to persuade the Dinka elders to relocate to new lands. Unfortunately, he failed. In retaliation, he refused to find more water sources and simply traveled away from the region. At some point the Dinka attempted to follow him, and, when they encountered obstacles such as mountains and rivers, they began to seek out his assistance. Longar apparently refused at first, even going so far as to kill several Dinka as they attempted to cross the river. Finally, however, a member of the priest clan wrestled his spear away. It was at this point that Longar began to stop fighting and started to help them across, giving his fishing spears to the first mem to cross the river. These men formed the first members of the priest clan.

One of the most important elements of worship among the Dinka is the large number of animal sacrifices they dedicate to their gods. The Dinka view bulls or oxen as significant gifts from Nhialic, which are returned to him through the act of sacrifice. It has been said that each of their cattle receives a name and its memory is preserved in the naming process of newborn calves. Spear master priests are responsible for maintaining traditional acts of worship and prayer. They voluntarily relinquish their hold of the title when they grow too old to reign. Dinka traditions called for them to give a final consultation before being buried alive.

See also: NUER (Vols. I, III); PASTORALISM (Vol. I); RELIGION (Vol. I).

Further reading: Francis Mading Deng, Africans of Two Worlds;: The Dinka in Afro-Arab Sudan (New Haven, Conn.: Yale University Press, 1978); Francis Mading Deng, Dinka Cosmology (London: Ithaca Press, 1980).

disease in medieval Africa In ancient Africa, where the majority of peoples lived at a distance from each other and were connected by trade only sporadically, disease tended to be local and seasonal. Parasitical infections caused by *Echinococcus* larvae in the feces of domestic animals, schistosomes from infected lakes, and *Leishmania* from sand flies were common; the sickness they caused very likely lessened during the dry season and during times of drought. However, as Africa became less local through trade contacts with other regions and the world outside, the migration of peoples inside Africa, and the development of larger communities, the diseases that people faced also changed.

North Africa In the sixth century bubonic plague, which existed in northern Africa as early as the fourth century BCE, swept from EGYPT through Syria and Asia Minor all the way to Italy. Records do not show if the plague penetrated SUB-SAHARAN AFRICA at this time. However, the sixth-century epidemic was the same highly contagious disease of the lymph glands, known as the Black Death, that originated in Mesopotamia and proved fatal to roughly 25 million people in 14th-century Europe.

Sub-Saharan Africa Beginning in the third century BCE and continuing through colonial times, migrations across the African interior broadened the scope of previously isolated diseases. The BANTU EXPANSION that began in the first millennium facilitated the spread of diseases to the susceptible inhabitants of central Africa. Some of these early African people acquired disease through contact with animals that were often their domestic stock. Called zoonoses, diseases spread by animals have been prevalent throughout the history of Africa. Rabies, trypanosomiasis, leishmaniasis, yellow fever, trichinosis, and anthrax are all spread via infected animals.

One of the most common parasite-caused diseases in Africa is trypanosomiasis, or sleeping sickness, an infection transported by the blood-sucking TSETSE FLY. This large fly thrives only in sub-Saharan Africa, where it feeds on wild animals, cattle, and humans. Living in the blood, lymph nodes, or cerebrospinal fluid, trypanosomiasis infects the host and usually causes death within a few days. For centuries, sleeping sickness has limited the amount of animal husbandry in sub-Saharan Africa, thus inhibiting the growth of both precolonial and colonial settlements in the area.

Changes in Lifestyle As peoples abandoned their nomadic lifestyle to live in settled, agrarian societies, disease became more prevalent. Prior to the emergence of AGRICULTURE, small nomadic groups of people helped keep disease at bay because a pathogen had fewer hosts to infect; an outbreak of a deadly virus was essentially restricted to the handful of nomads or animals it infected, and once the last surviving host died, so did the disease. As people became more settled, infectious parasites and microbes were able to reproduce at rapid speeds before killing their hosts and moving on to new, healthy victims. Thus, the natural balance between life and death was disrupted, and pathogens often emerged as the victors.

Malaria is a parasitic disease, transmitted by female mosquitoes, that has been common to Africa since precolonial times. It often results in kidney failure, coma, and death.

The malaria parasite (Plasmodium) has existed for millions of years. With the advent of agricultural societies, malaria was able to pass quickly throughout densely populated communities. In tropical Africa, the long history of the disease enabled the indigenous populations to develop a genetic mutation to combat the parasite. The sickle-cell gene, which emerged by the seventh century, provided protection against malaria, but was itself deadly. If inherited from both parents, the gene usually caused death from severe anemia. Those who have only one parent with the gene can survive with increased immunity to malaria. Thus, the sickle-cell trait emerged only in those parts of Africa where malaria was common, particularly the western parts of the continent.

Disease thrived in these close-knit communities, where viruses such as smallpox were spread by daily contact among their members. The increased population density had disrupted the natural cycle of life and death

between humans and diseases. Disease-carrying hosts, especially mosquitoes, multiplied as forests were cleared for crops. Outbreaks shortened the immediate labor supply, making simple but crucial tasks like clearing fields or harvesting the crops difficult. Adding to the devastation, a poor crop yield could cause food shortages, which in turn led to malnutrition and an increased susceptibility to new diseases.

Finally, the development of Arab and European trade provided new conduits for transmitting old and new diseases. Coastal people, who had the most contact with foreigners, quickly developed a tolerance for many of the new diseases, but those who lived further inland were devastated by unfamiliar pathogens. Foreign traders brought home with them diseases previously limited to the African continent, such as malaria.

A similar case of immunity among Africans can be found in a separate malaria strain that kills only children. Evolution has made adults resistant to the disease, but young children are very susceptible. However, after a prolonged period away from the infected regions, adults lose their immunity. These types of genetic evolution have been very important in shaping African civilization. Without immunity, Africans would not have survived in the areas where diseases were most common.

See also: DISEASE IN ANCIENT AFRICA (Vol. I) DISEASE IN THE COLONIAL PERIOD (Vol. III).

divine rule Practice of worshiping monarchs as gods. The concept of divine kingship, which existed as far back as the pharaohs of ancient EGYPT, was a popular form of government throughout Africa from the fifth through the 15th centuries

The ZANJ of southeast Africa called their king WAQLIMI, which means "son of the great god." Among the pastoral Shilluk of Malakal, located near the White Nile, the practice of electing kings who claimed divine rule was based on the moral order established by their mythic founder, Nyikang. It was believed that the spirit of Nyikang passed down from king to king. The YORUBA chose kings through Ifa divination because it represented the voice of their ancestors. Their kings were considered an essential link between the people, their ancestors, and their spiritual deities.

By the ninth century the practice of divine kingship was common among other African societies as well. The SEFUWA dynasty of KANEM-BORNU established the royal *mai* line of divine kings. To maintain their divine image, the *mais* always spoke from behind a screen to keep themselves from having direct contact with their people.

In the West African forest, the WOLOF and SERER people elected their kings to positions of divinity. Once they gained power, the kings were protected by tribal taboos. Similarly, the Shona people of ZIMBABWE worshiped their kings like gods, bestowing elaborate gifts upon them. Among many Bantu-speaking peoples, divine kingship was closely intertwined with social and religious customs like fertility and ancestor worship.

See also: Ancestor Worship (Vol. I); DIVINE RULE (Vol. I); GOVERNMENT, SYSTEMS OF (Vol. II).

Further reading: Basil Davidson, *The Lost Cities of Africa* (New York: Little, Brown, 1987); E. Bolaji Idowu, *African Traditional Religions: A Definition* (New York: Orbis Books, 1973); Robert Farris Thompson, *Flash of the Spirit* (New York: First Vintage Books; Random House, 1984).

diwan (divan, dewen) Islamic financial and administrative system first used in the seventh century during the Arab conquest by Umar I (r. 634–644), the second caliph to succeed the prophet Muhammad after ABU BAKR (r. 1274–1285).

Members of the *diwan*, mostly Arab rulers (including Muhammad's descendants) and warriors, were paid a share of the state's plunder and taxes (called *jizya*), in the form of a pension. The income was separated into two categories: movable and immovable. Movable funds were those distributed after setting aside 20 percent for the state's immovable reserve.

The *diwan* took on a bureaucratic significance in later years. By the end of the seventh century its meaning encompassed all levels of government infrastructure. The term was used similarly by Iranians and, in the 16th century, by Mughal Indians and the Ottoman Empire.

djallaba Word from ARABIC meaning "traders;" often used to describe merchants from eastern savanna regions of the SUDAN. The *djallaba* were instrumental in the development of trade with the Sultanate of Fur, one of the Islamic kingdoms of the Sudan.

See also: darfur (Vols. II, III, IV, V); trans-saharan trade routes (Vol. II); fur sultanate (Vol. III).

Djibouti Modern East African coastal country some 9,000 square miles (23,300 sq km) in size that is on the Strait of Mandeb. Djibouti was an important Arab trade state until the 16th century. Bounded by ERITREA, ETHIOPIA, Somaliland, and the Gulf of Aden, Djibouti is a small country populated by a diverse group of people. The majority of the native people were AFAR, or SOMALI of the Issa clan. The Afars, concentrated in the north and western parts of Djibouti, traditionally were nomadic people, as were the Somalis to the south.

The livelihood of Djibouti's inhabitants has been dictated by the area's dry climate and barren terrain. Saltwater

basins are found amid the arid, volcanic plateaus in southern and central Djibouti, lightly wooded mountains dominate the northern landscape, and coastal plains line the eastern shore. Temperatures rise to 106° F (41° C) in the summer, with lows of only 84° F (29° C) in the winter. With a scant 5 inches (12.7 cm) of rainfall each year, the climate is largely unsuitable for agriculture or animal husbandry. Less than 1 percent of Djibouti is arable, and only 9 percent can sustain livestock. Flora is limited to thorn scrub and grasses in the desert, although the mountains do support some date palms, castor-oil palms, tamarind, and euphoria. Fauna includes jackals, antelopes, hyenas, gazelles, and ostriches.

Strategically located at the junction of the Red Sea and the Indian Ocean, Djibouti has been an important link between Africa and the Middle East for thousands of years. The earliest SEMITIC speakers migrated from the Middle East to Ethiopia via Djibouti in prehistoric times. Even the primary occupation of the Afar and Somali people, nomadic pastoralism, was introduced to Djibouti via the Strait of Mandeb.

As an important access point to the Middle East, the Djibouti region was enticing to many early settlers. The Afar people first settled in the countryside around the third century BCE, although Somali Issa settlements would push them to the north in the ninth century CE. Prior to the arrival of Muslim missionaries in 825, an Arab and Persian trade town bordering present-day Djibouti was established. Called ZEILA, the town became a successful silver and slave export center. Its success gave rise to the extended Abyssinian kingdom of ADAL, which encompassed much of present-day Djibouti. Zeila was named the capital of Adal.

By the ninth century ISLAM had penetrated the African coast via Zeila. Muslim Adal eventually gained its independence from Christian Abyssinia, but it would face ongoing battles with the Christians for many years to come. From the 13th to the 16th centuries, this religious struggle weakened Adal and allowed western invaders to conquer the kingdom late in the 16th century.

See also: Arab coastal trade (Vol. II); djibouti (Vol. III); red sea trade (Vol. II).

Dogon West African people concentrated in southern MALI and northern BURKINA FASO; they speak Dogon, a Gur dialect of the Niger-Congo family of languages. Oral history suggests that the Dogon probably fled their original homeland between the 10th and 13th centuries because they refused to convert to ISLAM. However, archaeological evidence, coupled with the fact that they speak the Gur language, indicates that the Dogon had a much earlier presence in their current home.

Even today, the Dogon are primarily farmers and hunters. They settle in secluded areas and grow millet as



The cliffside village of Irel in the Bandiagara region of Republic of Mali shows the traditional dwellings of the Dogon people. The Dogon fled to the Bandiagara escarpment in 1490 to escape an invading army from the Mossi state of Yatenga. © Charles & Josette Lenars/Corbis

a subsistence crop. These areas have historically been shared with FULANI pastoralists who exchange dairy products for Dogon grains and produce.

Dogon society centers around extended patrilineal families, with an occupational class structure that places farmers at the top of the hierarchy. In the absence of centralized authority, a *hogon*, or headman, provides religious and judicial leadership for the village. His authority is weak, however, as all decision-making power rests with a council of elders.

Traditional Dogon religion focuses on the belief in one creator—Amma. Ancestor worship also plays an important role in the Dogon faith. A comprehensive mythology dictates the order of the universe and the Dogon's place in that order.

While today nearly 35 percent of the Dogon people consider themselves Muslim, their isolated location has

left them relatively untouched by outside influences. Therefore, their cultural and religious traditions have remained intact.

See also: Ancestor Worship (Vol. I); Niger-Congo Languages (Vol. I); Oral History (Vol. I).

Further reading: Geneviève Calame-Griaule, Words and the Dogon World (Philadelphia: Institute for the Study of Human Issues, 1986); Stephenie Hollyman and Walter E. A. van Beek, Dogon: Africa's People of the Cliffs (New York: Harry N. Abrams, 2001).

domestic animals Animals that are integrated into human society. The existence of domesticated animals in Africa can be traced to early Neolithic civilizations when the natural supply of wild animals became insufficient to feed local populations. Wild animals were subsequently bred in captivity to increase the food supply. The only animals actually domesticated on the African continent were the guinea fowl, cat, donkey, and shorthorn cattle. Other species, like the domestic dog, pig, and chicken, arrived in Africa from other countries.

In many areas diseases limited the spread of domestic animals. Trypanosomiasis, a deadly disease spread by the TSETSE FLY, limited the sustainability of domestic animals in much of southern Africa.

In order for an animal to be domesticated, it must submit to human ownership, and some animals adapt to captivity more easily than others. Thus, animals like antelope are difficult to domesticate, whereas fowl, cats and dogs, pigs, goats, donkeys, horses, and cattle have a high tolerance for humans.

Fowl Archaeological evidence indicates that domestic chickens from India and Asia were in Africa by 800 CE. They were probably bred from the red jungle fowl. Early Malaysian traders may have introduced the chicken to coastal Africa, where it was able to spread quickly throughout the continent. Although 16th-century Portuguese explorers named the guinea fowl, native peoples had domesticated them long before. In the western parts of the continent, the helmeted guinea fowl was bred in captivity, and peoples of eastern Africa raised a breed of guinea fowl as well.

Cats and Dogs Domestic cats were bred from the common wildcat that thrived throughout much of Africa. Even after domestication, the housecat would breed with the wildcat, making the separation of the species difficult. Dogs arrived on the African continent several thousand years ago from western Asia and Europe, where they were

bred from wolves. Dogs had many uses in traditional African societies. Although some dogs were human companions, others were eaten or used in ritual ceremonies. They were also raised for their hides or bred as hunters.

Goats Goats were also brought to North Africa from Asia and had dispersed throughout the southern parts of the continent by the fourth century CE. Dwarf goats, raised for their meat and hides, evolved in western Africa and the SUDAN, while short-eared varieties multiplied in semiarid zones. Other prominent domestic goat varieties include the red Sokoto, whose valuable hide is used to make Moroccan leather, and the small East African goat.

Pigs Descendants of the wild boar, pigs were popular in ancient EGYPT but never became major factors in the African ECONOMY. Although European settlers brought new varieties in the 15th century, African pig populations remained small because they were vulnerable to disease.

Donkeys, Horses, and Camels The domestic donkey was probably first bred by the Egyptians from its wild counterpart native to North Africa and Arabia, possibly as early as 4000 BCE. Domestic horses have long been present in Africa, but their numbers have been limited because—in contrast to camels—they do not adapt especially well to the arid Saharan climate, and they are susceptible to many diseases in SUB-SAHARAN AFRICA.

The lineage of camels is unknown because wild species have long been extinct. Domestic camels played an important role in making the previously uninhabitable desert regions suitable for limited agriculture and trade. The one-humped camel was probably brought to northern Africa from Arabia more than 5,000 years ago. With its tolerance for desert conditions, the camel thrived in the Sahel and northern KENYA. But due to the camel's susceptibility to trypanosomiasis, it was not able to survive in rainy climates where the tsetse fly thrived. Nonetheless, more camels are found in Africa than anywhere else in the world, and they have long been raised for milk, meat, and TRANSPORTATION.

Cattle Among domesticated animals, cattle, prized for their hides, meat, milk, and manure, have had the greatest social and economic impact on Africa. Domestic cattle in the arid North African regions include long- and shorthorn varieties as well as the Asian zebu, mostly found in ETHIOPIA. The Asian zebu interbred with local varieties to create the common sanga variety. Despite the presence of several deadly diseases in this region, more cattle are raised here than anywhere else on the continent. Several regional tribes, including the DINKA, Nuer, and Shilluk, virtually worship their cattle.

In western Africa, the large number of trypanosomiasis-carrying flies makes the area uninhabitable to many cattle breeds. The N'Dama and West African shorthair breeds were able to cope with the disease and made up most of the cattle population. Pastoralists and agriculturalists raised these and a limited number of dwarf cattle.

Cattle populations in the Sahel and central Africa are smaller in number. In the Sahel, a region including parts of the present-day countries of BURKINA FASO, CHAD, Republic of MALI, MAURITANIA, NIGER, and SENEGAL, the arid climate and frequent drought make the region unsuitable to many types of cattle. Zebu cattle are found in limited numbers, but camels are much more common. In central Africa, some zebu and sanga varieties were native to the area, but most cattle arrived much later with European settlers. A similar phenomenon occurred in the southern regions of Africa, where precolonial breeds were limited to sanga cattle. With the arrival of European coastal explorers in the late 15th century, new breeds were introduced and intermixed with indigenous herds.

Sheep Domestic sheep from Asia were abundant in ancient Egypt and early North African kingdoms. Next to cattle, they are the most important domesticated animals in Africa, although their lifespan is often abbreviated due to their susceptibility to disease. The three principal African sheep varieties are the thin-tail, fat-tail, and fatrump. Thin-tailed sheep have been present on the continent for several thousand years. In the savanna regions dominated by cattle-herders, species of sheep called the Sudanese Desert, the FULANI, and the Tuareg prevail.

To the west, where agriculture is the primary economic activity, West African dwarf and Nilotic sheep are common. In the Sahel region, thin-tailed sheep thrive in the semiarid desert. This thin-tailed variety is prized not just for its coarse wool coat; it also provides an abundant supply of milk and meat to native pastoralists. The related fat-tailed variety has also inhabited the African continent for several millennia. They are used primarily for their milk, although their heavy tail has long been coveted as a source of thick, oil-like fat used in traditional cooking. The most common fat-tailed varieties are found in present-day Ethiopia and parts of East, central, and southern Africa. Fat-rumped sheep, prized for their fatty meat, as well as their hides and milk, are more prevalent in arid parts of the continent. They are also excellent sources of wool.

See also: CAMELS (Vol. I); CARAVANS (Vol. II); CATTLE (Vol. I); CAVALRY (Vol. II); DOGS (Vol. I); GOATS (Vol. I); HORSES (Vol. I); PASTORALISM (Vol. I).

Donatism North African theological position within CHRISTIANITY that held that the clergy who administered the sacraments had to be holy themselves. This doctrine was at odds with the Church in Rome that took the posi-

tion that the sacraments came from God, not man, and thus God, not the individual administering the sacraments, made them holy. Rome considered Donatism as a heresy. This dispute, which erupted about 300 CE, led to a split between North African Christian BERBERS, who were the principal adherents of Donatism, and Rome. This religious schism weakened Roman North Africa in the face of, first, the Vandal invasion (c. 430 CE) and then the inroads made by ISLAM in the seventh century. Donatism disappeared from North Africa along with the disappearance of Christianity as the Berbers converted to Islam.

Dyula (Douala, Jula, Diula, Wangara, Kangan) MANDE-speaking traders who prospered in West Africa from the 14th through the 16th centuries. Dyula trading activities go back as far as the GHANA EMPIRE (as early as the eighth century CE). The MANDINKA called them *Dyula*, which means "Muslim trader," but West African ARABS knew them as Wangara. By the 14th century the term *Dyula* was widely used to name the many different traders—Malinke, BAMBARA, and SONINKE—who were doing business across the African savanna. The Dyula held prosperous commercial trade routes from SENEGAL to NIGERIA and from TIMBUKTU to the northern IVORY COAST. Eventually they became agents, brokers, and financiers.

They primarily traded in GOLD, salt, and kola nuts, but, as their trading networks grew, the Dyula moved into goods such as livestock, cloth, COPPER, silver, IVORY, beads, and glass. They also played a significant role in the trade from the western SUDAN to northern Africa, and their commercial expertise allowed them to trade with European MERCHANTS, who arrived in the 16th century. Besides being excellent merchants, they excelled in the arts. In their communities, Dyula traders usually separated themselves from their peasant neighbors, although they were themselves often treated as second-class citizens in some of the towns in which they settled.

As converts to ISLAM, the Dyula spread their religion to the various communities in which they settled. These included the SONGHAI trade centers of Timbuktu, JENNE and GAO, as well as to many BARIBA and Hausa towns. As a result they contributed enormously to the expansion of Islam in West Africa.

See also: DYULA (Vols. I, III); GHANA, ANCIENT (Vol. I); MALI EMPIRE (Vol. II).

Further reading: George E. Brooks, Landlords and Strangers: Ecology, Society, and Trade in Western Africa, 1000–1630 (Boulder, Colo.: Westview Press, 1993).

E

economy Subsistence agriculture continued to expand in Africa in the 1000 years after 500 CE and came to constitute the basis of the economy for most African societies. Farming was the most important form of AGRICULTURE, but herding was also an important activity. The availability of water sources and grazing land determined whether a pastoral group pursued a stationary or a nomadic form of subsistence. Among many of these peoples, cattle raising became the dominant means of meeting their subsistence needs, while for others camels were the main animals. Sheep and goats were also important in some societies. In addition to providing meat and dairy products for human consumption, cattle were used as currency, as bridewealth, and as a means of settling debts. In this way cattle became a determining factor in social stratification.

Shelter Thatched-roof homes provided shelter for people in wetter, heavily forested areas; mud and clay structures did the same for people in more arid climates. Some Africans, however, had more elaborate buildings. In the trading cities of the SWAHILI COAST, for example, well-to-do merchants lived in fine houses and also helped finance elaborate mosques, such as the one in KILWA. Similarly, in JENNE, located near the Inland Niger Delta in present-day Republic of MALI, the local Muslim rule oversaw the construction of the Great Mosque, made from adobe, in the 13th century. About the same period, the MAMLUKS, who ruled over EGYPT from their capital at CAIRO, presided over a major expansion of the city's economic activity.

Natural Resources Settling in close proximity to fertile fields and mineral deposits often was the means for acquiring immense power. The GHANA EMPIRE was a perfect example of the exploitation of both types of re-

sources. Because of its proximity to the WANGARA GOLD FIELDS and its taxation of commercial traffic on the trade routes, Ghana received immense revenues without any substantial capital outlay. This wealth facilitated the production of IRON tools, which in turn provided the kingdom with a distinct advantage in agricultural production. These high agricultural yields provided the GHANA EMPIRE with an additional source of revenue apart from the goods that flowed along the TRANS-SAHARAN TRADE ROUTES.

Trade The gold and SALT TRADE, which developed in later years between Sahara merchants and the empires of Ghana, MALI, and SONGHAI, was crucial for three reasons. First, it was the source of tremendous wealth for the rulers of these ancient empires. Second, because salt was scarce in the western regions of the SUDAN and gold was so abundant, salt assumed a higher value than gold. Third, due to the secrecy associated with the location of the Wangara gold fields, trade was conducted by dumb barter. In this process, merchants did not actually meet face to face but instead left appropriate amounts of goods in a prescribed place in exchange for the gold. In North Africa cities such as SIJILMASA became major economic centers as a result of the burgeoning trans-Saharan trade that expanded into other goods well beyond the trade in gold and salt.

Art and Crafts Artists, BLACKSMITHS, and other craftspeople and artisans increased their contribution to the African economy as the population grew and the economy expanded on the basis of trade and agricultural productivity. While the art and goods produced often had functional purposes, decorative aspects were also important.

See also: ECONOMY (Vols. I, III, IV, V).

Further reading: Ralph A. Austen, *African Economic History* (Portsmouth, N.H.: Heinemann, 1987).

Edo (Bini) People of the southern part of present-day NIGERIA who once ruled the historic kingdom of BENIN from c. 1400 to c. 1800. Prior to the colonial era the Edo, also called the Bini, made their living from farming, hunting, and trading their wares, eventually becoming one of the first African groups to trade with the Portuguese. They were also known for their intricate IVORY and BRONZE sculptures and plaques, which adorned, among other places, the palace of the *oba*, or king, and portrayed Benin's distinguished history. Other traditional skills were passed down through the generations, such as woodworking, metal arts, and the weaving of ceremonial CLOTH AND TEXTILES.

The Edo speak the Kwa language of the NIGER-CONGO LANGUAGE family and have historically been ruled both religiously and politically by their *oba*. The first *oba*, Eweka, was the son of Prince Oranmiyan of ILE-IFE, who arrived during the 13th century to govern the Edo people. It is traditionally believed that the Edo became discontented with the ruling dynasty of the semi-mythical kings known as the *ogisos*. The most celebrated *oba*, however, was EWUARE (c. 1440–1480), who extended the power and size of the kingdom of Benin and introduced the idea of a hereditary line of succession to the throne.

While today many of the Edo practice either ISLAM or CHRISTIANITY, there are many who still practice the traditional religion, which is based on allegiance to their gods, heroes, *ogisos*, and spirits of the afterlife.

See also: EDO (Vol. I).

Further reading: R. E. Bradbury, *The Benin Kingdom and the Edo-speaking Peoples of South-Western Nigeria* (London: International African Institute, 1964).

Egypt Present-day nation in the northeastern part of the African continent approximately 386,700 square miles (1,001,600 sq km). Egypt is bordered by the MEDITERRANEAN SEA, the Red Sea, and the modern-day countries of Israel, the Republic of the SUDAN, and LIBYA. The character of Egypt changed radically with the rise of ISLAM in the Arabian Peninsula. Before the year 1000, Egypt had been both Arabized and Islamized.

For thousands of years, Egypt has been an influential force on the African continent, as its ancient history attests. With the division of the Roman Empire in the late fourth century, Egypt became part of the Byzantine Empire, and by the fifth century Egypt had been subdivided into numerous provinces under local authority. However, political unrest soon led to a more centralized, authoritarian government. At the same time, the rapid spread of CHRISTIANITY led to conflict with adherents of the traditional religion.

The tenuous Byzantine grip on power ended around 639. At this time Arab Muslims invaded Egypt and forced the Byzantine rulers to retreat from Egypt to Anatolia

(present-day Turkey). The Muslim conqueror, Amr ibn al-As (d. 663), established the new Egyptian capital at al-Fustat. In general, non-Muslims were tolerated, although they were required to pay special taxes. Around 668 a new Muslim dynasty, the Umayyads, took the throne. During their reign, Muslim Arab immigrants arrived in large numbers.

Around 750 power in the region shifted to the Sunni Muslim Abbasid dynasty. From their capital in Baghdad, Iraq, the Abbasids ruled Muslim North Africa for more than 150 years. In 868 Turkish slaves united under Ahmad ibn Tulun (868–884) and overthrew the Abbasids. Tulun's reign was short-lived, as power shifted back to the Abbasids by 905. The FATIMIDS, a Shiite Muslim sect, captured Egypt in 969. They established their capital at CAIRO and conquered much of the Arabian Peninsula and North Africa.

Although the Fatimid rulers (969–1141) espoused an esoteric branch of Islam called *Ismaili Shiism*, the majority of Egyptians adhered to the orthodox Sunni branch and were generally tolerant of the dwindling number of Coptic Christians and Jews in the population. Ismaili Shiism was a religious and political movement that stressed esoteric knowledge and distinguished between the ordinary believer and the initiate. The Fatimid desire to propagate these beliefs and the development of al-Azhar mosque and university made Egypt a center of Islamic scholarship and missionary activity during this period.

Fatimid power in Egypt lasted more than 200 years until a Syrian army commander, SALADIN (c. 1137–1193), overthrew the dynasty in 1171. Saladin reestablished an Abbasid allegiance and formed the Ayyubid dynasty (1171–1250).

The Rise of the Mamluks The Ayyubid dynasty returned Egypt to Sunni Islam. Determined to build up Egypt's independent military strength, they took into their military service large numbers of Turkish slaves called MAMLUKS (from the Turkish word for "slave"). The Mamluks exploited a palace feud to put one of their own into power, and in 1250 began the Mamluk Period, which lasted until 1517. The non-Arab, non-Muslim Mamluks saved Egypt from Mongol attacks, defeating the invaders in 1260 at Ayn Jalut, near Nazareth in modern-day Israel. Mamluk strength made Egypt a stable country and an important center of the ARABIC-speaking world. Accompanying this growth, however, was a diminution of the rights of Coptic Christians, who were openly persecuted. Some historians believe that the Mongols' use of Christian auxiliaries in battle may have turned the Mamluks against Christianity.

Mamluk power began to decline after the plague, a disease known in Europe as the Black Death, beset Egypt in 1348 and often thereafter. Egypt's commercial rivals, the Portuguese, began to dominate trade with India in the early 1500s after a sea route around Africa to the Far East

was discovered in 1498. Even the strong Mamluk sultan Qait Bay (r. 1468–1496), who built a fort at Alexandria from the stones of the city's ancient lighthouse of Pharos, could not preserve Egypt's freedom. The land was beset by Turkish attacks from Anatolia and Azerbaijan near the Black and Caspian Seas.

By the end of the 15th century the Portuguese had displaced Egyptians as the dominant sea traders in the region. And, as internal conflict among the Mamluks increased, Turkish Ottomans easily conquered Egypt in 1517. Although the Ottomans retained ultimate authority over the Egyptian people, the Mamluks continued their administrative authority for the next 200 years.

See also: EGYPT (Vols. I, III, IV, V).

Further reading: Alfred Joshua Butler, *The Arab Conquest of Egypt and the Last Thirty Years of the Roman Dominion* 2d ed. (Oxford, U.K.: Clarendon Press, 1978); Thomas Phillip and Ulrich Haarmaan, eds., *The Mamluks in Egyptian Politics and Society* (New York: Cambridge University Press, 1998).

Ekiti Ethnic group related to the YORUBA located in present-day southwestern NIGERIA and known for their frequent conflicts with the kingdom of BENIN. The Ekiti were an agrarian group who lived in a patrilineal society based on the *ilu*, or town, which was headed by various chiefs from each village. The kingdom was ruled by the *oba*, or king, who held powers such as the ability to administer punishment and give out honors to his people. The power of the *oba* was kept in check, however, by a council of chiefs who acted as advisers on both palace and village matters.

The Ekiti trace their origins to ODUDUWA, the founder of the first Yoruba city of Ife. They believe that one of Oduduwa's sons migrated from Benin and established their capital and first kingdom of Ado. In the 15th century the kingdoms of Oye, Ikole, Ido, Ise, Ijero, Otun, Emure, Obo, Itaji, Effon, Ikere, Okemesi, Ogotun, Ise, Ara, and Isan developed when competing ruling factions broke away from Ado to form their own settlements.

The Ekiti people began their long history with the kingdom of Benin when their kingdoms became tributaries during the reign of EWUARE (r. c. 1440–1480). Until the colonial era in the 19th century the kingdoms of the Ekiti periodically went back and forth between being ruled by Benin and regaining their independence.

Eleni (Elleni, Illeni, Ileni) (c. 1468–c. 1522) (r. c. 1507–1516) Regent and queen mother of Ethiopia

Born a Muslim princess in the Ethiopian town of Hadya, Eleni married Baeda Maryam (r. 1468–1478) and began to have an impact on ETHIOPIA when her husband came to power.

During her time as Baeda Maryam's *itege* (chief wife), she converted to CHRISTIANITY and wrote two works on the subject, all the while managing to continue good relations with the Muslim world. Known for her gentleness and intelligence, Eleni continued to be influential after the death of her husband and acted as either a respected adviser or a regent for the subsequent four young rulers of Ethiopia.

During the reign of Eskender (1478–1494), another Ethiopian faction under the rule of Amda Michael attempted to gain control of the country. They were overthrown, however, by Empress Eleni and some of her aristocratic allies. Eskender's son and successor, Amda Siyon, (not to be confused with the earlier emperor of the same name) was a young boy when he came to power and died after a reign of only six months.

After Amda Siyon's death, another of Baeda Maryam's sons, Naod (r. 1494–1508), came to power. When Naod died, Eleni was instrumental in securing the throne for her grandson, Lebna Dengel (r. 1508–1540), for whom she served as regent for about the first half of his reign.

Initially, Eleni was also a powerful force in the relations between Ethiopia and Portugal, sending envoys c. 1509 to King Manuel (1469–1521), laden with gifts and expressing her country's desire to form an alliance with Portugal to defeat the Moors. The party sent in return by King Manuel did not arrive until 1520, though, and by then Eleni's influence was fading. By this time Lebna Dengel had become known as a greedy and despotic ruler and, disregarding Eleni's prior call to action, he did nothing to ensure the alliance with Portugal, thereby diminishing the authority of Ethiopia's SOLOMONIC DYNASTY in the region.

See also: CHRISTIANITY, INFLUENCE OF (Vol. II); LEBNA DENGEL (Vol. III); PORTUGAL AND AFRICA (Vols. III, IV, V).

Further reading: Taddesse Tamrat, *Church and State in Ethiopia*, 1270–1527 (Oxford, U.K.: Clarendon Press, 1972).

Engaruka City in the northern part of present-day TANZANIA that, from the 14th to the 17th centuries, possessed one of the best systems of effective irrigation. Engaruka was originally inhabited by farmers who built stone houses and devised an intricate irrigation system. Using gravitational force, they directed the water of the Engaruka River into inland waterways. This irrigation system, the earliest of its kind so far discovered in Africa, was enhanced by highly advanced aqueducts, sluices, and trenches, some with slopes of 1 degree or less, which were used to help channel the water flow.

The builders of the irrigation system also constructed stone terraces to aid in the cultivation of their land. These terraces were used to prevent erosion by acting as a break on the steep slopes, which lowered the amount of sediment the water would carry down to the farmland.

Little is known about the people of Engaruka, who probably spoke a Cushitic language. In time, a decrease in the annual rainfall led to deforestation and overgrazing, which changed the area in significant ways. As a result the land was no longer easily cultivated, and the inhabitants migrated from the area.

See also: FARMING TECHNIQUES (Vol. I); HILLSIDE TERRACING (Vol. I).

Ennedi Region in the northeastern part of present-day CHAD, known for its ancient rock art. Stone, cave, and cliff paintings dating back to as early as 6000 BCE have been found on the massif of the Ennedi region. The types of rock art have changed considerably over time, with different colors and styles used in the representation of animal species, dress, and weaponry, but they are generally classified into three periods: Archaic, Bovine, and Dromedary (or Equine).

The ART of the Archaic Period, which ended around 2000 BCE, consists mainly of depictions of animals and human figures wearing loincloths and jewelry and carrying clubs and sticks. Art from later in the Archaic Period also shows life scenes, including dancing, running, and women carrying baskets on top of their heads.

The Bovine Period, extending from 2000 BCE to 1000 CE, represents a significant change in the rock art of Ennedi. To a great extent this is due to the domestication of cattle and sheep as well as to the emergence of dogs as companions. Since these animals are consistently depicted as being healthy-looking and plentiful in number, it has been suggested by some scholars that the appearance of these domestic animals during this period is linked to climatic changes that brought about a general increase in prosperity in the area.

Human figures from the Bovine Period are shown as wearing more elaborate jewelry than the figures from the earlier Archaic Period. This ornamentation includes adornments for the ears and head as well as more extensive garments, such as headdresses, robes, and long, full skirts. Their weaponry also was more sophisticated, with spears, shields, and curved clubs all being depicted. The life scenes increased in scope as well, with depictions of containers filled from grain harvests, women in conversation or dancing, and musicians playing instruments.

The third period of Ennedi rock art ranges from the years 1000 to about 1700 and is called the Dromedary, or Equine, Period because camels, and later, horses, are widely represented. During this era, art initially was abundant, only beginning to decline with the introduction of ISLAM about the 11th century. The human figures from the Dromedary Period are less like hunters and more like warriors, using shorter spears and adding

spikes to the bridles and tails of their horses. As the period went on, the art became increasingly stylized, losing the realism of the previous eras.

It has been estimated that, over the centuries, there have been 15 or more styles of rock art in the Ennedi region, each differing in its depiction of humans, animals, and daily life.

See also: ROCK ART (Vol. I).

Equatorial Guinea Country in tropical west-central Africa, some 10,800 square miles (28,000 sq km) in size that is made up of a mainland coastal enclave of Río Muni and five Atlantic Ocean volcanic islands. Rio Muni features coastal plains and interior hills, and it borders CAMEROON to the north and GABON to the east. The largest island is Fernando Po (now Bioko), which is about 780 square miles (2,030 sq km) in size and, along with the small islands of Corisco and Great and Little Elobey, lies in the Gulf of Guinea about 100 miles (161 km) northwest of the mainland part of the country. The present-day capital city of Malabo is on Bioko. The country's fifth island, Annobon, is also small and is 350 miles (563 km) southwest of mainland Equatorial Guinea.

As in the rest of tropical west-central Africa, the farming population gradually expanded between 500 and 1500 CE. A dramatic new development took place in the last quarter of the 15th century, when Portuguese explorers began working their way down the coast of the west-ern side of the continent. In 1472 Portuguese navigator Fernando Po came upon the island that initially was called Formosa (beautiful) but eventually was to bear his name. He also explored the coastal mainland. Portugal gained formal recognition of its claims to the area through the Treaty of Tordesillas with Spain in 1494. In the meantime Portuguese planters had already established sugar plantations on both Fernando Po and Annobon, hoping to profit from the rich volcanic soils and the supply of slave labor from the mainland.

See also: Equatorial Guinea (Vols. I, III, IV, V); FERNANDO PO (Vol. III).

Eritrea Country some 46,830 square miles (121,200 sq km) in size located on the Red Sea, northeast of ETHIOPIA, in the Horn of Africa. Eritrea also shares borders with the Republic of the SUDAN, in the far northwest, and with DJIBOUTI, to the south. Southern Eritrea was the site of part of the Aksumite kingdom, which flourished about 400 to 600 CE. The most important Aksumite port, ADULIS (modern Zula), was located in Eritrea.

In the eighth century Muslim traders began to settle in Eritrea. From the ninth through the 13th centuries, Eritrea was controlled by the BEJA, a nomadic group also known as the Hedareb. During this time, AKSUM dimin-

ished in power and later came under the control of rulers of the ZAGWE and SOLOMONIC dynasties.

See also: Arab coastal trade (Vol. II); Asmara (Vol. II); Beja (Vol. I); Eritrea (Vols. I, III, IV, V); Ge'ez (Vols. I, II); Red Sea trade (Vol. II); Tigray (Vols. I, IV, V).

Ethiopia Country in northeastern Africa approximately 435,100 square miles (1,126,900 sq km) bordered by present-day eritrea, somalia, dibbouti, kenya, and the Republic of the Sudan. Following the expansion of Islam in the seventh century, the Christian kingdom of aksum went into a decline, and by the middle of the ninth century Red Sea and Indian ocean trade had been taken over—initially by the Persians and later by Arabic Muslims. At that time, remnants of the kingdom regrouped in the southern interior, where a semblance of Christian rule continued until the 10th century. The kingdom was then destroyed by an alliance of Muslim, Bejan, and Agaw rebels led by Queen Gudit (d. c. 970). Her open defiance of Christian rule was rumored to have culminated in the death of the last reigning king of Aksum.

Rise of the Zagwe Dynasty Few records are available to give a complete view of the disarray that followed. However, it is clear that a new ruling class, comprised primarily of Agaw-speakers who professed Christian beliefs, became known as the ZAGWE DYNASTY. The rise of this powerful ruling clan has been attributed to the value of the land they held and to their ability to create a FOOD surplus. Arranged marriages and tributary taxes added to the kingdom's wealth, which remained within the hands of the ruling elite. In power from as early as 916 to 1270, the Zagwe kings eventually established a capital city at al-Roha (Adefa). Located to the south, less than 240 miles (400 km) from the former kingdom of Aksum, this capital was later renamed the town of LALIBELA in honor of its most famous ruler, King LALIBELA (r. c. 1119–1159).

The Zagwe kings openly traded with Muslim MERCHANTS, but they reportedly set strict guidelines for those merchants' attempts to win converts to the Islamic faith. The groups most critical of the Zagwe were concentrated among the AMHARA, as well as in TIGRAY and the northern highlands of Eritrea. These groups were also the most resistant to Islamic conversion. The elite class that developed among these groups was extremely vocal in their condemnation of the Zagwe kings, whom they considered usurpers of the throne that they believed belonged to the SOLOMONIC DYNASTY traditionally thought to have been founded by Menelik I, supposedly the son of King Solomon and Makeda, the queen of Sheba (c. 10th century BCE).

Supported by the Ethiopian Christian Church, a powerful group of Amhara nobles seized the Zagwe throne in 1270. This restored the Solomonic Dynasty, bringing to power King YEKUNO AMLAK (r. 1270–1285) and helping

the Ethiopian Church to amass both land and wealth. Considered a legitimate heir to the throne, Amlak reasserted the original Christian character of Ethiopia, ushering in a period that many historians describe as a heroic or chivalrous age of warrior kings that included AMDA SIYON (r. 1313–1344), Dawit I (r. 1380–1409), and ZARA YAKOB (r. 1434–1468).

Centered in the Amhara region in the central highlands, this imperial kingdom was ruled by the Ethiopian Church and men whose exploits were chronicled by their closest advisers and royal scribes. In many instances, references are made to their royal queens or consorts, who not only participated in warfare but also had highly visible roles as state diplomats and administrators, mediators, and writers. Many of these queens also were Christian devotees known for their piety and good works.

However, the Solomonic dynasty was not without internal problems. After Amlak's death in 1285, his royal descendants engaged in their own battles for control well into the 16th century. To control succession rights, all but duly appointed sons were permanently imprisoned within a royal prison situated on an inaccessible mountain. By some reports, this prison fortress also supplied potential candidates for the throne when an unexpected death occurred. Other problems of the dynasty included centuries of Christian and Muslim conflicts.

Christian-Muslim Conflicts As the first of the Solomonic rulers, Amlak was able to extend his direct control over the northern highlands, the outlying Muslim states, and traditional societies to the south and east by using what historians describe as a "mobile kingdom," or tent city. In each region he settled, Amlak was supported by tribute. This led to grievances among the growing number of Muslim settlements. As Muslim trading sites expanded into city-states, Islamic conversion grew stronger among the SEMITIC and Cushitic speakers. By the ninth century Islam had gained a solid foothold along the southern coast of ADEN, the East African coast, and neighboring societies. This was accomplished largely through the efforts of Arab merchants.

One of the most persistent problems faced by Ethiopian monarchs was the kingdom of Ifat, also known as Wifat or Awfat, which was reportedly ruled by descendants of the prophet Muhammad. Established in the 12th century, Ifat became one of the richest Islamic city-states because of its close proximity to the trade between the port city and the country's central regions. This position also allowed Ifat's rulers to incorporate many traditional societies, including pastoralists and nomadic herders. Ironically, the first sultan of Ifat was Umar Ibn Dunya-Huz (d. 1275), appointed by King Amlak.

Other Muslim strongholds included Dawaro west of Harer, Sharka in Arusi, as well as BALI and Hadeya. The conflicts which arose from these established sultanates, or Muslim kingdoms, was based in part on their objections to demands for tribute. However, because they generally were allowed to maintain their local chieftaincies and cultural religious practices, they inevitably attempted to organize rebellions against their Amharic overlords.

See also: ETHIOPIA (Vols. I, III, IV, V); HARER (Vol. III). Further reading: Donald Crummey, Land and Society in the Christian Kingdom of Ethiopia: From the Thirteenth to the Twentieth Century (Urbana, Ill.: University of Illinois Press, 2000); Harold G. Marcus, A History of Ethiopia (Berkeley, Calif.: University of California Press, 1994); Richard Pankhurst, History of Ethiopian Towns from the Middle Ages to the Early Nineteenth Century (Philadelphia: Coronet Books, 1985); Taddesse Tamrat, Church and State in Ethiopia, 1270–1527 (Oxford, U.K.: Clarendon Press, 1972).

Etosha Pan Extensive salt pan of approximately 1,900 square miles (4,920 sq km) located in northern NAMIBIA. By 1500 Etosha was inhabited by the HERERO and OVAMBO ethnic groups. The Herero were generally pastoralists, and the Ovambo were farmers and hunters. Bands of nomadic hunter-gatherers also roamed the area.

It is from the dry season that Etosha, meaning "place of mirages," gets its name. The intense heat reflects off the greenish white expanse of flat land and mirages make it seem as if the animals searching for water are iridescent and walking on air.

Consisting of both salt and clay that is hard but rich in minerals, the Etosha Pan harbors an abundance of fauna during both the dry and wet seasons, as well as relatively seasonal and area-specific vegetation. The animals, including roan antelopes, zebras, elephants, leopards and black rhinoceroses, use the outcroppings of mineral-laden clay as a salt lick to nourish themselves during the demanding heat of the dry season. During the wet season, however, the vegetation flourishes and a wealth of bird species, including the pink flamingo, flock to the Pan and add color to the extensive landscape.

See also: Geography (Vol. I); Pastoralism (Vol. I); HERERO (Vols. III, IV, V).

Ewe Ethnic group located on the Guinea Coast in West Africa. The ancestors of the Ewe probably migrated from the OYO area of NIGERIA during the 15th century and set up villages in areas of modern-day GHANA, TOGO, and Republic of BENIN. These villages were based on the principle of *frome* (lineage), in which the eldest male in the

family acted as a judge, administrator, family representative to the village, and even the religious connection to the spirits of the dead. The power surrounding these communities remained decentralized, however, and the villages tended to band together only during a war or other intense strife.

While some of the Ewe who lived along the rivers and coastline were strictly farmers, historically many were known to use their crops for trade as well as for sustenance. The Ewe were also known to be skilled potters, blacksmiths, and weavers.

The Ewe traditionally have spoken variations of the Ewe language, which is a dialect of the Kwa language branch of the Niger-Congo language family. Their religion is based on allegiance to Mawa, their god of creation, and Trowo, a series of minor gods whom the Ewe worship and from whom they gain direction for their daily lives.

See also: Anlo (Vol. III); AJA (Vols. II, III); CLAN (Vol. I); DAHOMEY (Vol. II, III); EWE (Vol. III); LANGUAGES (Vol. I); LINEAGE (Vol. I); NIGER-CONGO LANGUAGES (Vol. I).

Ewuare (Ewuare Ne Ogidigan, Ewuare the Great) (c. 1440–1480) Oba, or king, of the West African kingdom of Benin

Generally regarded as the most powerful and influential ruler of the kingdom of BENIN, Ewuare the Great was known as the oba who successfully expanded his kingdom's territory and created a hereditary line of succession to the throne. Ruling from about 1473 to around 1480, Ewuare built many roads and surrounded EDO, his capital, with an extensive arrangement of protective moats and walls. He also is credited with changing the political structure from that of the UZAMAS, a powerful group of chiefs based on heredity, to that of selected chiefs known as the "town" chiefs and the "palace" chiefs. Through their taxation of the towns within the kingdom, these two groups of chiefs supplied the oba with his income, which usually consisted of such provisions as yams and palm oil. Under Ewuare's new political structure, any free man could vie for titles of power and seniority.

In Benin oral tradition, Ewuare is a larger-than-life figure. He is associated with the leopard and the viper, two animals that he believed foretold his destiny as a powerful and opportunistic ruler.

Beyond his political stature, Ewuare was also known as one of the greatest warrior kings of Benin. According to legend, he won more than 200 battles and assumed control of

72 Ewuare

each town he captured. His stature was made even greater by his reputation as an innovator—or even a magician—in the use of herbs for medicinal purposes.

Ewuare was eventually succeeded by a long line of powerful *obas* including his son Ozolua and his grandson

Esigie, both of whom continued Ewuare's tradition of strong central authority in matters of religion, politics, and economics.

See also: benin, republic of (Vol. I, III, IV, V); divine rule (Vol. II); ozolua (Vol. III).

F

Fada-n-Gurma (Gurma, Fada Ngourma) Kingdom considered one of the Mossi States, located near the northern bend of the NIGER RIVER, in present-day BURKINA FASO. About the beginning of the 16th century Fada-n-Gurma came under the rule of the warrior Mossi people, along with the four other main states of YATENGA, MAM-PRUSI, DAGOMBA, and OUGADOUGOU. The Mossi were known for their cavalry forces and their resistance to Islam, which made them a threat to the surrounding Muslim kingdoms, such as the SONGHAI Empire, throughout the 16th century.

family As African societies continued to develop over the first and early second millennia CE, families both assumed new roles and continued familiar ones. These roles had to do with their social as well as their economic functions. In addition to providing comfort and support, families served to socialize children. Within these families children learned not only about the culture and values of their societies but the various forms of LABOR necessary for family continuity over the generations. For example, children in farming cultures learned good agricultural practices by working alongside their parents in the fields. The sons of blacksmiths, on the other hand, learned the skills and secrets of the profession. One reason that African societies placed great value on large families was for the labor they provided. Indeed, for most families the best way to insure a sufficient work force to meet economic needs was by producing a large number of children. Another way was through marriage, which brought both productive and reproductive labor into the family.

Because of the dual value of women, many societies practiced bride-wealth, which compensated the family of the bride for the loss of her labor. For wealthy and powerful families, polygamy served to expand a family's social, political, and economic standing. The spread of ISLAM in Africa from the seventh century onward introduced some new elements into African families. For example, Islamic law allowed men to have up to four wives and gave full family recognition to the children of such marriages versus the children born outside legal unions.

The economic role of the family flowed readily out of its social role. As one author has written, "African families are family businesses." As businesses they could rely on members that had come to the family both by birth and through marriage. This dimension of African families greatly facilitated the expansion of TRADE AND COMMERCE on the African continent in the period following the fifth century. For example, families involved in trade stationed family members at key points on the TRANS-SAHARAN TRADE ROUTES to insure the safe purchase, sale, and transport of goods.

See also: BRIDE-WEALTH (Vol. I); FAMILY (Vols. I, III, IV, V); POLYGAMY (Vol. I).

Further reading: Mario Azevedo, "The African Family," in Mario Azevedo, ed., *Africana Studies: A Survey of Africa and the African Diaspora* (3rd ed.; Durham, N.C.: Carolina Academic press, 2004).

Fang Bantu-speaking people living in parts of West Africa. The Fang inhabit the areas of CAMEROON south of the Sanaga River, mainland EQUATORIAL GUINEA, and

the forests of the northern half of GABON south to the Ogooue River estuary. The earliest Fang groups migrated to the area before the arrival of the Portuguese in the 15th century, but the history of these peoples prior to that time is unclear.

The Fang speak a Niger-Congo language. Among the various Fang groups, there are three main linguistic divisions. The first, the Beti, is found in the north of the area inhabited by the Fang, and is spoken by the Yaounde, or Ewondo, and Bene. The second is Bulu, which is spoken by the Bulu, Fong, Zaman, and Yelinda. The third group is known as the Fang, which is spoken in the south by the Fang, Ntumu, and Mvae.

Some groups of the Fang, including the Balu, have traditionally been nomadic farmers, rotating their crops and moving on an annual basis in order to avoid soil erosion. Their traditional farming implement is the hoe, and their staple crops have included cassava and corn.

The Fang traditionally lived in bark houses arranged in a pattern along a straight central throughway. The various Fang subgroups belong to patriarchal clans and share similar political systems. Each village has a leader who is a descendant of the founding family of that village. The leader often serves as a judge in disputes and leads religious rituals.

Traditional Fang religion involves the honoring of ancestors, who are believed to wield powers in the after-life. Even the skulls and bones of deceased leaders are believed to influence the fortunes of the family.

Fang ART consists of simple masks and figures. Typical of this is a *bieri*, a carved box containing the skeletal remains of ancestors. Some authorities believe the figures to be abstract portraits of the deceased ancestors, while others suggest that they are meant to protect the ancestral spirit from evil. Fang masks are worn by entertainers, as well as by sorcerers involved in hunting and meting out punishment. The masks are painted white and are detailed with black outlines.

See also: Ancestor Worship (Vol. I); Fernando PO (Vol. III); MASKS (Vol. I); NIGER-CONGO LANGUAGES (Vol. I).

Fante (Fanti) West African ethnic group located along the coastal regions of present-day Ghana. The Fante and the Ashanti are the major subgroups of the Akan ethnic group, and both speak a Niger-Congo language called Akan. It is thought that the ancestors of most of the coastal peoples, including the Fante, migrated west from regions around Lake Chad and the Benue River. They first crossed the lower Niger River and the Volta River, then moved through the forest into what is modern-day Republic of Benin and togo before reaching the coast. The Fante migration through the forest is supported by the connection between Akan and the Twi language of the forest peoples. The final leg of Fante migration

gration to the coast was probably from the north, near Tekyiman, in central Ghana. When the Portuguese arrived in the 1470s, the Fante were one of the established Akan kingdoms along the Guinea Coast, with their capital at Mankessim.

Like other coastal peoples, the Fante lived in an autonomous kinship society. Their kings and queen held centralized power with the help of a priest who oversaw clan rituals and ceremonies. In the 15th century Fante society was largely organized around the production and trading of GOLD, which was mined in the region. They also traded captives with the MANDE and HAUSA peoples to the north and east.

All able-bodied Fante men were expected to be members of their kingdom's *asafo*, a military group that defended against invasion. Organized by patrilineage, the *asafo* was a common feature of Akan societies. Fante women could also be members of the asafo, and some even were respected war captains.

See also: AKAN (Vol. III); ASHANTI EMPIRE (Vol. III); FANTE (Vol. III).

Faras Settlement along the banks of the Nile River below the second cataract in Lower Nubia; it rose in importance during the period from the third century BCE to the fourth century CE. When Meroë ruled the region, Faras became the seat of one of the six bishoprics of Christian NUBIA and the site of a major cathedral. The list of bishops at Faras numbered at least 29, with the first dating from the third decade of the seventh century and the last to the end of the 12th century. The cathedral, which was begun in the second half of the seventh century, was built of stone. Even more remarkable than the construction were the 67 frescoes that decorated its walls. These unique pieces of art point to the existence of a welldeveloped school of Christian Nubian mural painters by the late eighth century. The last of the frescoes dates to the 14th century.

The site of Faras was inundated by Lake Nasser, which was formed in 1970 with the completion of the Aswan High Dam in upper EGYPT. Fortunately for posterity, a team of Polish archaeologists excavated Faras between 1960 and 1964. In the process, they uncovered the cathedral and its frescoes, which drifting sands had hidden from sight for centuries. The frescoes have thus been preserved in museums in Poland and the Republic of the SUDAN.

See also: NUBIA (Vol. I); ASWAN DAM (Vols. IV, V).

farim Titled leaders of the MALI EMPIRE, which flourished in West Africa from the 13th through the 15th centuries. Farim, meaning "ruler," refers to the representatives of the ruling power in the small states throughout the Mali Empire. Farim is equivalent to the title farma given to the leaders dispatched by Mali's mansa, or emperor, to represent his power in the widely dispersed outposts of the empire. The farim had power over the local chiefs in the states where they ruled. The decline of the empire in the 16th century increased the farim's autonomy, and they eventually ruled their states without allegiance to the mansa.

Fatimids Ruling dynasty of EGYPT from 969 to 1171. The Fatimids were Shiite Muslims who, early in the 10th century, came to the eastern MAGHRIB region of North Africa from Arabia. Claiming to be descended from Fatima, the daughter of the prophet Muhammad, they believed that they were the legitimate spiritual leaders of SHIISM, a sect of Islam that broke with the Sunni-led Abbasid caliphs of Baghdad, in present-day Iraq. The Fatimids converted many BERBERS during their conquests of North Africa and soon controlled most of TUNISIA and AL-GERIA. They also wrested Egypt from the rule of Baghdad. In 969, under Caliph al-Muizz, the Fatimids established their capital at al-Qahira (CAIRO).

Initially, the Fatimids enjoyed great prosperity in Egypt, especially as the country's ruling class. They controlled Egyptian AGRICULTURE and collected great revenue from taxes generated by Mediterranean trade and RED SEA TRADE. A major part of their success depended on a thriving textile industry that developed under the direct control of the caliphs. Through the extensive trade of COTTON and linen, MERCHANTS and caliphs alike grew wealthy.

Taxation was the main source of government income, but the Fatimid tax system was rife with corruption and contributed to the dynasty's downfall. By paying a certain sum to the caliph, for example, Fatimid Berbers were allowed to become "landlords" of the Nile Valley, with the right to institute unlimited taxes of their own. The Berbers frequently failed to pay the caliph, however, leaving him unable to pay for even the upkeep of his army. By the mid-12th century the situation had deteriorated to the point that soldiers were looting the countryside. At the same time, violence among MAM-LUKS, Berbers, and Sudanese disrupted trade and farming, leading to further weakening of Fatimid power. In the 1160s Christian crusaders from western Europe were on the verge of overrunning the Fatimids but were thwarted by SALADIN (c. 1137-1193), an army leader from Kurdistan. When the last Fatimid caliph, al-Adid, died in 1171, the vizier Saladin became ruler of Egypt and founded the Ayyubid dynasty.

Though devout Muslims, the Fatimids maintained peaceful relations with Christian and Jewish traders early in their rule. This contributed to their prosperity, as the riches that would be spent waging wars were used instead to glorify ISLAM. The situation changed, though, toward the end of the 11th century, when European Christians launched the first of several CRUSADES to reclaim the Holy Land.

See also: ISLAM, INFLUENCE OF (Vol. II); MAHDI (Vol. II). Further reading: Michael Brett, The Rise of the Fatimids: The World of the Mediterranean and the Middle East in the Fourth Century of the Hijra, Tenth Century CE (Boston: Brill, 2001).

Festivals are a long-standing tradition in Africa, and they often have been used to reinforce cultural values and to unify a community around common goals. Festivals have also served as traditional markers for significant rites of passage. The earliest festivals may have been initiated to mark the advent of agricultural seasons, including the success of a harvest or, as in ancient Egypt, to acknowledge the annual inundation of nourishing silt from the Nile River. In farming communities south of the Sahara, seasonal harvest celebrations like the new yam festivals, were held by many societies with widespread variation. These festivals frequently were marked by the wearing of specific colors and masks as well as by dance movements that were dictated by a specific tempo and style of drumming. Singing on the part of the spectators was another common feature.

The IGBO of NIGERIA, for example, traditionally incorporated many symbolic rituals into their yam festival, which marked the beginning of a new year. The festival, which dates back to antiquity, is still held yearly. In preparation, the homes of the Igbo are cleaned and painted in the traditional colors of white, yellow, and green, while the remnants of former harvests are discarded. One of the primary objectives of the festival is to honor the earth goddess Asase Yaa as well as the ancestors of specific clan lineages. As a result, the event begins with the sacrifice of the new yams to the regional deities and ancestors. This is followed by a feast that includes palm wine and the popular regional dish known as yam foo-foo.

Among the other societies with a long history of harvest festivals are the KAMBA and KIKUYU of KENYA, the Shilluk of present-day Republic of the SUDAN, the Shona of ZIMBABWE, and the Sonjo of TANZANIA.

Another type of festival was historically held in the ancient city of ILE-IFE, where special priestesses held a

time-honored festival that stretched over several weeks. Dominated by women, the celebration began with the decoration of a special shrine to the *orisha* of sickness and disease, Babaluaye. The painters of the shrine were women, and the special colors of the deity—red, black, and white—were applied. In addition, all objects within the shrine were thoroughly cleansed. The women then chanted, danced, sang, and painted in a sacred performance known among the YORUBA as *Oro*.

The FANTE of Cape Coast in central GHANA traditionally have held an annual Oguaa-Afahye festival that also is noteworthy. Meaning "the adorning of new clothes," this 17-day purification festival involves the ritual sacrifice of a cow to obtain the blessings of the 77 gods of Oguaa (the Cape Coast). Among the rituals is a procession (*durbar*) of the chiefs and major warrior societies.

Among the most important rites of many African festivals are those that honor the ancestors of a group. A long-standing tradition of offering gifts is maintained in many of these celebrations because this is believed to solidify the reciprocal relationship between humans and the spiritual world. In addition, festivals of this type often call for the reenactment of origin myths. Some of these festivals, like one celebrated by the EDO people of present-day Republic of BENIN, trace the arrival of the first inhabitants into the region. Other festivals, some of which involve animal sacrifice, honor specific deities. The Efutu, in present-day Ghana, have traditionally held a deer hunt as part of their annual festival. Their objective is to honor their most important deity, Penkye Out, who is considered to be the guardian of the people. Similarly, Ntoa, the spirit of Brong Ahafo, an AKAN state of West Africa, is honored at their annual Apoo festival through a special dance involving the use of ritual swords. This dance apparently symbolizes the origin of the nation's female founder, who is believed to have emerged from a cave near the Basuaa River. Other highlights of the festival include verbal dueling competitions between groups ordinarily divided by social rank or economic status.

One of the most important functions of festivals has been the recognition of divine kingship. Among the Akan, the Akwasidae festival honors the royal ancestors who were traditionally "enstooled," meaning that they were installed in the office of kingship. These stools, which came to embody the essence of the king, have been noted in rites of the *odwira* festival, which traditionally was held by the ASHANTI between August and September. In this festival, all the royal stools are purified, starting with the "First Paramount Stool" and proceeding until every stool, one by one, is purified. Specially inscribed brass bowls called *kuduo*, highly revered by the king, are also part of the festival activities. Believed to have first originated among the Akan during the 15th century, the *kuduo* most likely came from the northern Islamic cities

as a result of trans-Saharan trade. During the festival they hold water that is sacred and used to symbolically purify the souls of the reigning monarchs.

See also: DIVINE RULE (Vols. I, II); MUSIC (Vol. I); ORISHA (Vol. I); RELIGION, TRADITIONAL (Vol. I); STOOL, ROYAL (Vol. II).

Further reading: Anthony Ephirim-Donker, African Spirituality: On Becoming Ancestors (Trenton, N.J.: Africa World Press, 1998); Robert B. Fisher, West African Religious Traditions (Maryknoll, N.Y.: Orbis Books, 1998); Mary H. Noote, Secrecy: African Art that Conceals and Reveals (New York: Museum for African Art, 1993); Benjamin C. Ray, African Religions: Symbol, Ritual and Community (Upper Saddle River, N.J.: Prentice Hall, 1999).

Fetha Nagast (Judgment of Kings) Codified laws developed in ETHIOPIA between the 14th and 15th centuries. The Fetha Nagast made up a body of laws adapted from the COPTIC CHURCH of EGYPT and modified for civil use during Ethiopia's medieval period. Judges were appointed by the ruling king or emperor and served under the direction of provincial governors. Responsible for cases involving civil suits, land disputes, and money debts, the defendants and their accusers usually sat on either side of the judge with an array of witnesses, jurors, and onlookers.

Local judges were sometimes passed over in favor of a higher court judge known as a *wambar*. These officials were capable of dispensing justice in the form of floggings, imprisonment, or when necessary, the death penalty. In the case of failure to repay debts, money lenders and those who owed them money were chained together and imprisoned until witnesses could be called to verify the facts or for terms of repayment to be arranged.

See also: LAW AND JUSTICE (Vol. II).

Further reading: Harold G. Marcus, *A History of Ethiopia* (Berkeley, Calif.: Univ. of California Press, 1995).

Fez City in north-central MOROCCO, on the banks of the Wadi Fes River. The eastern bank was settled by Idris I, around 789, and the western bank was settled in 809 by Idris II. Idris I used a silver and gold pick axe, called a *fas* in ARABIC, to mark the boundaries of the city, hence the city's name. These two parts of the city were merged in the 11th century under the rule of the ALMORAVIDS.

Located on the trade routes that connected areas south of the SAHARA DESERT to the Atlantic Ocean, Fez had a busy market, or souk, and became an busy commercial center. There are more than 100 mosques in Fez, including some of the oldest and holiest shrines in North Africa. Pilgrims traveled long distances to visit the tomb of Idris II (r. c. 803–828). The al-Qarawiyin Mosque, the oldest and one of the largest mosques in northern Africa,

is located in the old city. Also in the old city, which is known as the Medina, is the mosque of Mawlay Idris, the city's founder, which is considered so sacred that non-Muslims and animals may not approach its entrance.

Residents during this period enjoyed a rich and varied existence. Scholars, for example, came to Fez to study at al-Qarawiyin University, which was founded in 859. It is one of the oldest institutions of higher learning in the world. A new section of the city, called Fes el-Jedid, was founded by the MARINIDS in the 13th century. They also built the Royal Palace and adjacent Great Mosque, known for its distinctive minaret. The Jewish quarter, called the *Mellah*, south of the Royal Palace, was home to the city's Jewish goldsmiths, silversmiths, and jewelers.

Traditional crafts flourished in Fez, including leather, POTTERY, jewelry, wrought IRONWORKING, and carpets. Different districts of the city became known for particular specialties, and professional guilds ensured that the quality of these goods remained first-rate. Up until modern times, this was the only place in the world to buy one of the most familiar items of Muslim dress in the Middle East: the brimless, round, red felt hat, known as a *fez*.

See also: FEZ (Vol. III); ISLAMIC CENTERS OF LEARNING (Vol. II).

Further reading: Titus Burckhardt, Fez: City of Islam (Cambridge, U.K.: Islamic Texts Society, 1992).

Fezzan (**Fezan**) Saharan region of LIBYA. Fezzan is among the most scenic areas of the SAHARA DESERT. Known in ancient times to both the Greeks and Romans, it was conquered in 666 by the ARABS, under whom ISLAM replaced Christianity throughout the region.

Fezzan was on the Trans-Saharan trade routes that connected the Mediterranean SEA with the Sudan. Caravans carrying GOLD, IVORY, and slaves from the Western Sudan to markets on the Mediterranean regularly passed through Fezzan, stopping at the oases along the way. Arabs ruled Fezzan until the 10th century, when the region regained its independence under various native Berber dynasties, who were supported by the Fatimids in EGYPT. In the 13th century the king of Kanem-Bornu, an African Muslim trading empire in the Lake Chad basin, invaded Fezzan from the south, and the Kanuri rulers of the Bornu kingdom maintained control over the important trade routes until the early 16th century.

Filippos (c. 1314–1341) Abbot of the early Christian monastery of Asbo in Ethiopia

As CHRISTIANITY expanded through ETHIOPIA in the 13th and 14th centuries, monasteries emerged as the primary vehicles for the expansion. One of the more important monastic groups was the House of Tekla Haymanot. Tekla Haymanot (c. 1270–1285) was a Christian reformer

who founded a monastic community called Asbo in his hometown of Shoa. (A famous 18th-century Ethiopian king was also named Tekla Haymanot.) Shoa had become an important center of the Christian state, so Asbo was able to win the support of both Egyptian bishops and the Ethiopian emperor, Amda Siyon.

Abba Filippos, the abbot of Asbo in the mid-14th century, led a revolt against two Ethiopian emperors, AMDA SIYON (r. c. 1314–1344) and his successor, Sayfa Arad, also known as Newaya Christos (r. c. 1344–1372). Although Christian, the emperors still adhered to the ageold practice of polygamy. Filippos won the support of a large number of Tekla-Haymanot followers, but he was soon captured by the emperors and sent into exile. With their leader in exile, Filippos's followers left Shoa and settled in surrounding areas in the central highlands with little Christian influence. In this way Abba Filippos's rebellion played an important role in the spread of Tekla Haymanot Christianity throughout Ethiopia.

Further reading: Taddesse Tamrat, Church and State in Ethiopia, 1270–1527 (Oxford, U.K.: Clarendon Press, 1972).

Fouta Djallon (Futa Jalon) Mountainous region in what is now west-central GUINEA, covering an area of more than 30,000 square miles (77,000 sq km), and the site of FULANI migration from the 13th to 15th centuries. The terrain of Fouta Djallon is mostly stepped sandstone plateaus with trenches and gorges. At 5,046 feet (1538 m), its highest point is Mount Loura (Tamgue) near the border with present-day Repbublic of MALI. The central plateau of the Fouta Djallon gives rise to the majority of the rivers of Upper Guinea, including the Gambia, the Senegal, and the Niger.

The region is named after the YALUNKA (Djallonke) ethnic group, its early inhabitants. The nomadic Fulani people, who had been moving south in search of grass and water for their cattle, settled in the region in the 13th century. In the 15th century, a second wave of Fulani, resisting assimilation into the sedentary peoples with whom they had been living in the GHANA EMPIRE and TEKRUR, began their great migration through the grasslands of the SUDAN, eventually reaching as far east as Adamawa in eastern NIGERIA. By the 15th century a large number of Fulani had settled in Fouta Djallon.

See also: FOUTA DJALLON (Vol. III); GHANA (Vol. I); NIGER RIVER (Vol. I).

Fulani (Fulbe, Peul, Pulo) West African people living in the sub-Saharan savanna and grasslands, from Lake Chad to the Atlantic Ocean coast. The Fulani were one of the few pastoralist groups of West Africa, and their lives were organized around their herds.

The ethnic group referred to here as the Fulani call themselves *Fulbe*. *Fulani* is the Hausa name of these people and the name by which they are known generally in English. In Fulfulde, the Fulani language, the singular of *Fulbe* is *Pulo*. Hence, the Fulani are called the *Peul* in French historical literature, which is abundant because of French colonization in West Africa in the 19th century.

Until the 11th century the Fulani lived primarily on the outskirts of the Ghana empire. As Ghana's power declined in the 12th century, some Fulani people merged with the local settled population who had formed a new Islamic state called Tekrur. The union of these two groups, the Fulani and the people of Tekrur, formed the Tukulor, who spoke Fulfulde, the Fulani language. However, a large segment of the population chose instead to preserve their pastoral and religious traditions and migrated east. By the 15th century, after years of migration to the south and east, the Fulani had settled in the Fouta DJallon massif, Fouta Toro, the Bundu region of present-day Guinea, and Macina in present-day Republic of Mali.

The Fulani then began intermarrying with the nomads and other herdspeople of the Sahel region under the rule of the Mali Empire. The Fulani remained independent from the Mali Empire in terms of their social and political customs, but they were required to pay rent on their grazing lands and to render military services to the local authorities. By the beginning of the 16th century the Fulani migration had reached the region of the HAUSA STATES and KANEM-BORNU, in present-day NIGERIA.

The social organization of the Fulani was determined by each autonomous clan, which had a leader or headman. Descent was partrilineal, and these lineage groups formed the basis of social organization. Because the Fulani were nomadic, they lived in small populations throughout the regions of West Africa and were never a dominant population themselves. The Fulani merged with other populations during this migration and gave rise to the many different groups who were all known as Fulani. As a group, the Fulani displayed distinct physical similarities, such as lighter skin, long, straight hair, and aquiline features. They also shared a common moral code known as *pulaaku*.

See also: CLAN (Vol. I); FULANI (III, IV); FULFULDE (Vol. I); LINEAGE (Vol. I); PASTORALISM (Vol. I); TUKULOR EMPIRE (Vol. IV).

G

Gabon Coastal country in western Central Africa measuring approximately 103,300 square miles (267,500 sq km). Present-day Gabon borders CAMEROON, the Republic of the CONGO, the Atlantic Ocean, and the mainland of EQUATORIAL GUINEA. After the 12th century the Gabon area was extensively settled by Bantu-speaking groups, including the Mpongwe and the Orungu. Evidence of earlier settlers includes spearheads dating back to c. 7000 BCE. Little, however, is known about these early inhabitants.

See also: GABON (Vols. I, III, IV, V); MPONGWE (Vol. III): ORUNGU (Vol. III).

Further reading: K. David Patterson, *The Northern Gabon Coast to 1875* (Oxford, U.K.: Clarendon Press, 1975).

Gabrel-Rufa'el One of 11 underground churches expertly carved out of rock in the mountain town of LALIBELA (originally called al-Roha) in north-central ETHIOPIA in the early 13th century.

See also: ABBA LIBANOS (Vol. II); GIYORGIS, ST. (Vol. II); LALIBELA, CHURCHES OF (Vol. II); MEDHANE ALEM (Vol. II).

Gabu (Kaabu, Quebu) Kingdom of West Africa, founded in the mid-13th century and lasting nearly six centuries, until it fell to FULANI attacks, in 1867. Gabu was founded by General Tiramakhan Traore, a subject of the famed MANDINKA emperor SUNDIATA (d. 1255) of the MALI EMPIRE. Gabu's first emperor, or *mansa*, was Mansa Sama Coli, who was said to be either Traore's son or grandson. Other historians credit Mansa Sama Coli himself, and not Traore, with founding Gabu.

The Mali Empire used Gabu to extend its influence into the SALT, GOLD, and slave trades along the coast. Gabu was well situated for this purpose. Kansala, located on the present-day border between GUINEA-BISSAU and SENEGAL, was the capital of the three royal provinces of Gabu. Pachana province bordered the headwaters of the Geba River. Jimara province was on the GAMBIA RIVER. Both of these rivers flow into the Atlantic Ocean. The third province, Sama, was located near the CASAMANCE RIVER in the southern region of what is now Senegal.

While Gabu was still a secondary kingdom of the Mali Empire, provincial governors had considerable local authority. Each had his own army and symbolic war drums. If there was no heir to succeed, a new king was chosen from the eldest leaders of these provinces. In time of war, command of these armies could be given over to the king. The *mansa* was considered sacred. In contrast to the system of inheritance that prevailed for people of lesser rank, the royal line of succession was matrilineal, or from a mother's side, rather than patrilineal, or from a father's side.

By 1500 most of the Mali Empire had come under the control of the Songhai Empire, which stretched from the Atlantic Ocean to what is now central NIGERIA. Despite its powerful neighbor, however, Gabu was able to maintain its independence and even expand.

See also: GABU (Vol. III).

Ga-Dangme (Ga, Ga-Adangme, Ga-Dangbe) Ethnic group located in the southern regions of the present-day countries of GHANA and TOGO. In the 13th century the closely related Ga and Dangme people probably

migrated together from present-day NIGERIA, settling in small villages and subsisting mainly through hunting, foraging, and some AGRICULTURE. They eventually developed IRON technology, which helped them increase their crop yield. Villages subsequently became bigger, and by the 15th century the Ga-Dangme had developed complex social structures.

Recent archaeological finds suggest that, prior to 1400, the Ga-Dangme had settled in Accra Plains, Gbegbe, Little Accra, Lolovo, Ladoku, and Shai. They organized themselves into small states with the capital or controlling town, known as an *akutso*, situated on the coast. Village economy was supported by coastal fishing and, in the inland regions, by the cultivation of crops such as yams, oil palms, and plantains.

Ga-Dangme society reflected patrilineal kinship ties. Great emphasis was placed on the circumcision of boys, particularly the first-born male. In addition, each patrilineal group, known as a we, was considered a political group, ranking its members by birth order and generational standing. Ritual authority among the Ga-Dangme was embodied in the village priest and the council of elders, who represented secondary, but no less important, leadership to the reigning chief. Among their various responsibilities, these village leaders directed the harvesting of crops, officiated during the celebration of a successful year of fishing, and performed rites of passage, such as male initiation and ritual planting of millet. One of the most prominent of these public ceremonies was the Homowo Festival, which called for special rites and songs, both known as kpele.

Ga-Dangme women, who acted as trade intermediaries between the coastal and inland populations, held some rights in Ga-Dangme society. They were able to succeed to public office and own property based on inheritance. Marriage was traditionally initiated and negotiated by the male's family. After marriage, women lived in their own compounds, which generally belonged to the husband's we.

Within the framework of RELIGION, the Ga-Dangme recognized a supreme being, whose omniscient presence has been equated with a natural, unseen life force. A strong belief in life after death has always been an influential factor among the Ga-Dangme as well, and has traditionally been symbolized in lavish funerary customs, one of the most important rites in their society. Their belief system maintains that, after death, the deceased must successfully cross a river to reach the land of the departed. Reaching this goal is dependent upon the rituals performed by the living. In addition, male and female mediums are often "called" by the gods to channel divine communications. Suitable candidates were generally isolated from society to the point of dissolving marital ties. While in a trance-like state called spirit possession, Ga-Dangme mediums have been known to participate in extraordinary feats of endurance that could not be accomplished otherwise.

See also: ACCRA (Vols. II, III, IV, V); CIRCUMCISION (Vol. I); GA-DANGME (Vol. III); SPIRIT POSSESSION (Vol. I).

Further reading: D. K. Henderson-Quartey, *The Ga of Ghana* (London: D. K. Henderson-Quartey, 2002); Marion Kilson, *Kpele Lala: Ga Religious Songs and Symbols* (Cambridge, Mass.: Harvard University Press, 1971).

Gama, Vasco da (c. 1460–1524) Portuguese navigator who founded the colonies of Mozambique and Sofala in Africa

In 1497 da Gama was commissioned by King Manuel I of Portugal (1469-1521) to sail from Portugal to India by way of the CAPE OF GOOD HOPE at the southern tip of Africa. The purpose of the expedition was to establish a sea trade route from western Europe to the East. For hundreds of years, caravans from the East had brought the spices and riches of the Orient to the tables and fine houses of Europe, but these caravan routes across Asia were now a monopoly of the Muslims. In a first-of-itskind voyage by a European, da Gama arrived in Callicut, the most important trading center in southern India, on May 20, 1498. His voyage made the small country of Portugal a major commercial power and initiated a period of extensive European exploration and expansion. Along his route to India, da Gama stopped in MOZAM-BIQUE, MOMBASA, MALINDI, and ZANZIBAR. Unable to establish a trade center in India, da Gama returned to Portugal in 1499.

A second expedition was commissioned in 1502 with the goal of asserting Portuguese authority over parts of East Africa. It was on this journey that da Gama established Mozambique and SOFALA, which the Portuguese ruled until 1729.

After establishing Portuguese sovereignty in East Africa, da Gama continued his commercial efforts in India. In 1524, King John III (1502–1547) appointed him the Portuguese viceroy to India. He died three months after assuming his new position.

See also: AGE OF DISCOVERY (Vol. II); PORTUGAL AND AFRICA (Vol. III).

Further reading: Eric Axelson, Congo to Cape: Early Portuguese Explorers (New York: Barnes & Noble, 1973).

Gambia, The Small country in West Africa approximately 4,360 square miles (11,290 sq. km) in size, situated midway between the Tropic of Cancer and the equator. With the exception of its eastern coastline, The Gambia is completely surrounded by SENEGAL. One of the smallest countries in present-day Africa, The Gambia's terrain is a mostly flat. The country is essentially a nar-

row strip of land 15 to 30 miles (25 to 48 km) in width flanking the banks of the GAMBIA RIVER.

Scholars have long been puzzled by the hundreds of stone circles found in the area. Most of the circles are cylindrical in shape with flat tops, although some are square and taper upwards. Made from a relatively common stone known as laterite, they are remarkably uniform in size. Most circles are made up of 10 to 24 stones ranging from between 2 and 8 feet (0.6 and 2.5 m) tall and 1 and 3 feet (0.3 and 1 m) in diameter. The largest stones weigh about 10 tons (10.1 m tons) each.

Studies undertaken at Wassu and N'jai Kunda suggest that the GAMBIA STONE CIRCLES, which date to somewhere between 640 and 860, most likely were the burial mounds of important chiefs or kings. V-shaped stones, it is thought, indicate that two members of a family died on the same day and were buried together. A small stone standing close to a larger one possibly means that a child was buried with a parent.

See also: GAMBIA, THE (Vols. I, III, IV, V).

Further reading: Charlotte A. Quinn, Mandingo Kingdoms of the Senegambia: Traditionalism, Islam, and European Expansion (Evanston, Ill.: Northwestern University Press, 1972); Donald W. Wright, The World and a Very Small Place in Africa: A History of Globalization in Niumi, the Gambia (Armonk, N.Y.: M. E. Sharpe, 2004).

Gambia River A 700-mile-long (1,126-km-long) river in West Africa that originates in the highlands of FOUTA DJALLON in present-day GUINEA and flows west to the Atlantic Ocean. It has two large tributaries, the Sandougou and the Sofianiama, and smaller creeks, or bolons, that include the Bintang, which joins the river at its southern end. In the middle region of the Gambia River, many small islands have formed, including Elephant and Mc-Carthy islands.

In the period prior to European colonization, the pastoralist FULANI people lived near the Gambia River, having migrated to the area bordering the river around 1000 in search of grazing land for their cattle. In the 12th or 13th century the WOLOF people, whose language is in the same family as the Fulani's, migrated as far west as the Atlantic coast following the fall of the GHANA EMPIRE.

In 1455 Alvise Ca'da Mosto (1432–1488), a Venetian explorer and trader in the service of Prince HENRY THE NAVIGATOR (1394-1460) of Portugal, was the first European to visit the Gambia River. He sailed 150 miles (241 km) inland but turned back when he found the inhabitants hostile. The second European to investigate the Gambia River was Diogo Gomes (d. 1484), a Portugueseborn explorer whom Prince Henry sent in 1456 to explore the coast of West Africa. He sailed as far south as the GEBA RIVER. On his way home, he sailed 200 miles (322 km) up the Gambia until he reached the market

town of Cantor (modern Kuntaur), which was under the rule of the MALI EMPIRE. The Portuguese closely guarded the information that Gomes's expedition reported regarding the area.

Geologists note that the high saline content of the Gambia's waters have contributed to the formation of 100-foot-high mangrove swamps in the lower inland regions of the river. These swamps have long been the home of diverse wildlife including hippopotamuses and crocodiles. Hundreds of wild birds, including the heron, sunbird, and hawk, also live within the swamplands, as does the deadly TSETSE FLY, which breeds in its waters. Some regions that border the Gambia have used its enriched silt, or sediment left by annual flooding, for the cultivation of rice and peanuts. Oil palm trees, an important dietary source and trade item, have also been

found growing wild in the valley regions of the

river as well.

The Gambia River has long been considered exceptional for its ease of navigation. Unlike other African rivers, which frequently hindered navigation with rock outcroppings, rapids, or waterfalls, the Gambia provided even large sailing vessels with a navigable waterway that allowed entry into the interior of the region. This proved advantageous to the other European traders who arrived in the 16th century.

Gambia stone circles Clusters of stone pillars found in the Senegambia region along Africa's western coast. The stone circles of Senegambia, which are located north of the GAMBIA RIVER, are actually a series of sites extending over more than 11,583 square miles (30,000 sq km) from Farafenni in the east toward Tambacounda in SENE-GAL. Generally known as megaliths, Greek for "large stones," the circular clusters are most concentrated at Dialloumbere, where 54 circles consisting of two or three pillars each were erected. Some pillars measure 26 feet (8 m) across and 3 to 7 feet (1 to 2 m) high. At other sites, they stand nearly 10 feet (3 m) high. Many of the pillars have rounded tops, while others were sculpted with a cup-like shape, possibly created to hold offerings. The different shapes, sizes, and styles of the pillars, and the fact that some stones are dressed or worked, are what first led archaeologists to suspect that the megaliths were built by a number of different groups at various times.

Scientists at the University of Dakar in Senegal have confirmed this theory by using carbon-dating methods to gain an approximate idea of the age of the megaliths. They have determined that the oldest stone pillars were located at Sine and Saloum in Senegal and date back to the fourth century. In the region of N'jai Kunda, in The GAMBIA, the stone pillars date back to c. 750, a time when IRON smelting was widespread. Since the stones are made of laterite, scientists have suggested a probable connection to iron making.

Based on archaeological evidence and recovered materials, the earliest burials within the stone circles may have initially been limited to the DYULA population, the most ancient inhabitants of the region, who may have been present when the circles were first created. Most archaeologists agree that the site became an exclusive burial ground for kings, chiefs, and priests at some point in history, with the sizes of the stones corresponding to rank. There is a possibility that some of the groups that built the megaliths to honor their rulers were linked by similar cultural practices regarding royalty. These grounds are believed to hold the remains of kings associated with the WOLOF or MALI EMPIRES, or the smaller coastal kingdoms established at Walo, Kayor, Baol, Sine, and Saloum. During the 11th century, when Islamic rulers governed the Senegambia region, they too were reportedly buried in this fashion. In some ways, the megaliths of Gambia compare with those types found in central Africa and the MAGHRIB. However, as Africa's smallest republic, Gambia is notable for having the greatest number of stone megaliths.

Ganda (Baganda, Luganda, Waganda) Bantuspeaking people who, today, are the largest ethnic group in UGANDA. According to oral tradition, the founder of the Ganda was a semimythical figure named SEKABAKA KINTU, a member of the BITO clan living in northwestern Uganda around 1400. When the Bito moved to the shores of Lake VICTORIA, they founded the kingdom of BUGANDA.

See also: GANDA (Vol. III).

Ganwa Ruling descendants of TUTSI royalty in BURUNDI; also known as the "ruling princes." Burundi was one of several lake-district kingdoms that existed between the 11th and the 18th centuries that included BUGANDA, BUNYOROKITARA, RWANDA, Burundi, Buha, and Buzinza. Abundant rainfall and fertile soil led to ample harvests, and trade between the various kingdoms brought in additional wealth. As a result the region attracted one of the highest population densities of any region south of the Sahara.

Burundi, Rwanda, and their neighboring areas were originally inhabited by the TWA people, who are believed to have occupied the region for as long as 70,000 years. It is believed that Bantu-speaking HUTU migrated into the area later, perhaps as early as the fifth or sixth centuries.

Although it has not been possible to determine exactly when the Hutu arrived, it is clear that they certainly were in place by the 11th to 14th centuries, at which time the Tutsi also invaded Burundi. Subsequently, the Twa were effectively marginalized by both the Hutu and Tutsi, and the Tutsi eventually gained preeminence over both the Twa and Hutu.

Once they had settled in the area, the Tutsi established a well-organized feudal system, within which the Ganwa served as a political arm of the Tutsi royals. The Tutsi maintained social control by demanding cattle as payment for their field labor and agricultural products. This practice, which resulted in a highly complex society, ensured that the Tutsi would not be limited to the single—and socially inferior—role of farmers. Through their participation in this system, many Hutu rose in status to become healers or judges, positions usually held by Tutsi pastoralists. The interchangeable roles of the peoples created a common social identity, known as *kwihutura*, which was based on shared work patterns and religious worship as well as a shared language known as Kirundi. Intermarriage between the two groups also was common.

In spite of these interconnections, however, the wealthiest cattle holders were traditionally Tutsi. The royal title also remained in their hands, and a series of dynastic families developed that were ruled by the *mwami*, or king, and the queen mother. Under the Tutsi system, the Ganwa received their power directly from the *mwami*, who made them responsible for controlling the land and ruling the provinces. The Ganwa also served as military leaders. Because so much of their authority came directly from the *mwami*, competition among the Ganwa was intense, often leading to fierce power struggles.

See also: BURUNDI (Vol. III); TWA (Vol. I).

Gao (Kawkaw) Important city of the SONGHAI kingdom and empire, located on the Niger River at the southern tip of the SAHARA DESERT, bordering ALGERIA, BURKINA FASO, and TIMBUKTU. The development of Gao has been difficult to trace, and the historical evolution of the area is not clear. It is believed, however, that the city of Gao was founded as either a fishing center in the seventh century or by Berber traders engaged in the GOLD trade. In time, it became one of the first great trading bases in West Africa. By the early 11th century Gao had become an important city within the Songhai kingdom, as well as a thriving center for trans-Saharan trade. The Songhai continued to rule the city for almost 500 years, and it eventually became the Songhai capital.

In the early 14th century Gao was annexed into the MALI EMPIRE, only to return to Songhai rule less than 50 years later. When MOROCCO took control of Gao, in 1591,

the city permanently disengaged itself from Songhai control and fell into decline soon thereafter.

See also: Gao (Vol. III); NIGER RIVER (Vol. I); TRANS-SAHARAN TRADE ROUTES (Vol. II).

Geba River A river situated at BISSAU, the coastal city and capital of present-day GUINEA-BISSAU. The Geba and its tributary, the Colufe River, are notable for having supported agricultural activities by groups such as the FULANI, MANDINKA, and Balanta in the period prior to European colonization. The river fostered the region's development as a center of trade because of its ease of navigation and access to the ocean. Following Portuguese exploration and settlement beginning around 1450, the river soon became the chief means of TRANSPORTATION for thousands of captives destined for overseas markets.

See also: GOLD (Vol. II); GUINEA (Vol. III); PORTUGAL AND AFRICA (Vol. III); SLAVERY (Vols. II, III).

Gedi Walled CITY-STATE situated along the coast of KENYA. Africa's eastern coast, also called the SWAHILI COAST, has been an active trading region for centuries. According to the Greek sailing guide, Periplus of the Erythrean Sea, written in approximately the second century CE, commercial trade in the region dates back 2,000 years or more. Commerce most likely began with indigenous inhabitants of the coast trading with those of the interior for items ranging from agricultural produce to salt and IRON tools. POTTERY also was apparently traded, and recovered remnants indicate that it was produced prior to the arrival of Arab settlers. Unglazed, with minimal decoration or color, these early forms of pottery have a marked resemblance to those types produced in various regions of central Africa as well as in ZIM-BABWE and MAPUNGUBWE, in present-day SOUTH AFRICA. Cooking pots with distinct fingernail designs have also been recovered at Gedi and may have been an early trade item. Their designs were similar to those made by the GIRIAMA.

Between 500 and 800, trading had become well established within the interior. Seagoing trade, which was associated with MERCHANTS from Arabia, Persia, and India, also was well established. The latter merchants and traders, who came to refer to the region and its population as al-ZANJ, or "the Blacks," subsequently settled in the region. Glazed earthenware from as far away as China suggests that these people expanded their commercial trading links quite far. To support this expanding trade, hundreds of independent ports flourished along the 3,000-mile coastline that stretched from MOMBASA, in the north, to SOFALA in the south. Some of these ports, like Gedi, became permanent city-states, but many others lasted only a brief time before being abandoned.

During the golden age between the 12th and 13th centuries, Swahili traders exported a wide range of items that included GOLD, IVORY, ambergris, tortoiseshell, leopard skins, sandalwood, and hard ebony woods. These were traded with merchants from the Middle East, Greece, Asia, and Europe. Enslaved individuals were also part of the trade, destined for the overseas markets of the Arabian Peninsula, Iraq, and India, where their labor was used for agricultural expansion.

A mere 10 miles from MALINDI, Gedi developed into a major city under Islamic rule. The cultural mix formed by ARABIC- and Bantu-speaking populations took many forms, including a distinctive language known as KISWAHILI. Although the word *swahili* is Arabic for "the coast," the language was primarily Bantu; however, it had strong Arabic elements, including its alphabet and many borrowed words and phrases. Swahili societies formed a class structure that consisted of ruling families of mixed Arabic and African ancestry. Within the main population were transient groups of merchants, buyers, and seamen.

Although largely in ruins today, the architectural style of Gedi was once a testament to a great culture. A large enclosing wall surrounded a former palace with courtyards, a large mosque, and many smaller ones, as well as many large houses and pillars said to be grave markers. These extensive ruins have contributed to the region's current status as a national monument.

Traditional forms of Swahili MUSIC have survived as well. One of the most distinctive forms is *taarab*, described as a poetic song that infuses Arabic and Indian melodies. Played on an *oud*, an Arabic type of lute, and the *darbuk*, a leather-topped drum with a pottery bottom, *taarab* was originally performed at such rites of passage as wedding ceremonies and male circumcision rites, as well as female initiation ceremonies.

After Vasco da GAMA (c. 1460–1524) arrived at the coast in 1498, a shift in power led to the Portuguese seizing Mombasa and establishing a monopoly over INDIAN OCEAN TRADE. As part of their conquest of the coastal citystates, they built Fort Jesus at Mombasa along with a customhouse on nearby Pate Island. Although Swahili trade merchants tried to resist Portuguese rule, they were forced to abandon their activities in many of the Swahili port cities for a period. Portuguese attempts to align themselves with the city of Malindi against Mombasa failed, but it was not until the late 17th century that Portuguese political dominance was broken, largely by a series of conflicts involving the imam of Oman.

See also: ARAB COASTAL TRADE (Vol. II); CHINESE TRADE (Vol. II); FORT JESUS (Vol. III); INDIAN OCEAN TRADE (Vol. II); PERSIAN TRADERS (Vol. II); PORTUGAL AND AFRICA (Vols. III, IV, V); SLAVERY (Vols. II, III); SWAHILI COAST (Vol. III).

Further reading: Mark Horton and John Middleton, The Swahili: The Social Landscape of a Mercantile So-

ciety (Malden, Mass.: Blackwell Publishers, 2000); Michael N. Pearson, Port Cities and Intruders: The Swahili Coast, India, and Portugal in the Early Modern Era (Baltimore: Johns Hopkins University Press, 1998).

Ge'ez (Geez) Afro-Asiatic language primarily associated with liturgical documents and literature of ETHIOPIA. Ge'ez is still used in liturgical celebrations of the Ethiopian Orthodox Church. Ge'ez, among Africa's earliest written languages, is the source of an extensive body of religious and historical writings. Sometimes identified as Lessana Ge'ez (the language of the free), Ethiopians consider Ge'ez a classical language because of its antiquity and the fact that it reflects the evolution of culture in the northern highlands. Although Ge'ez may have incorporated some indigenous elements of Cushitic speech patterns, its written form is largely attributed to Sabaean or Semitic Arabs who migrated from the southern Arabian Peninsula. Traders and agriculturists, the Sabaeans settled in the highlands during the first millennium BCE.

The early structural form of Ge'ez reportedly differed from other Semitic languages. It is written in a cursive script and is read from left to right. Ancient Ge'ez, like ancient Hebrew, had no letter forms for vowels; instead, it relied on small marks next to consonants to indicate the vowel sound to be used. By the second century CE, this script had developed sufficiently to include letter forms for vowels.

During the fourth century Ge'ez was largely associated with the Ethiopian Church. The resulting body of religious works emphasized stories of Christian saints, religious poetry, sacred law, and rituals. Monophysite monks translated the Bible into Ge'ez between the fifth and seventh centuries, and religious scholars note that the apocryphal books of the Bible—the Book of Enoch, Book of Jubilees, and others—were translated into Ge'ez as well. These translations may represent one of the few complete versions of these ancient texts in the world, an important contribution to biblical studies.

The language of Ge'ez also played an important role in the royal kingdom of AKSUM, appearing, for example, on numerous inscriptions, coins, stelae, and monuments created between the fourth and ninth centuries.

Ge'ez ceased to be used as a spoken language by 1200 but it was preserved until the 19th century as an official vehicle for religious writings. In addition, its widespread influence has had a direct bearing on the development of many of Ethiopia's modern languages including Tigrinya, Tigray, and AMHARIC.

See also: GE'EZ (Vol. I); WRITING (Vols. I, II).

al-Ghaba The non-Muslim section of KUMBI SALEH, which was the capital of the GHANA EMPIRE and location

of the palace of the king. Sometimes referred to as one of the "twin cities" of Kumbi Saleh, al-Ghaba traces its history to about 700 CE and the arrival of SONINKE peoples under the leadership of a *kaya maghan* (lord of the gold). The twin to al-Ghaba, called Kumbi, was located more than 3 miles (4.8 km) away at the time Kumbi Saleh was first established

Never intended as a commercial center, al-Ghaba boasted no marketplace but instead was comprised of the mud and thatch homes of non-Muslim residents of Kumbi Saleh and the grand timber and stone palace of the king. Al-Ghaba, a name that means "woods" or "forest," was indeed surrounded by woodlands. According to legend, the area was once prohibited to ordinary people because the forest was the provenance of the snake spirit OUAGADOU-BIDA. Each year, it was here that sorcerers would sacrifice a young virgin girl in order to appease the god. Al-Ghaba stood also as a symbol of religious tolerance: Although Kumbi Saleh was segregated along religious lines, native Ghanaians and Muslims peacefully coexisted here until about 1040, when a Muslim leader attempted to convert non-Muslims by force. After a decade of struggle the Muslims took control of the entire city.

Ghana Present-day coastal West African country, some 92,100 square miles (238,500 sq km) in size, that borders BURKINA FASO to the north, TOGO to the east, the Atlantic Ocean to the south, and IVORY COAST to the west. It has three distinct ECOLOGICAL ZONES—the coastal plains that give way to the rain forest that in turn give way to savanna woodlands in the northern part of the country.

By 500 CE the foundations were in place for the emergence of states and urban life in Ghana. The beginnings of the exploitation of the GOLD fields of central Ghana provided a new impetus for long-distance trade and contributed to the further development of TRANS-SA-HARAN TRADE ROUTE Around the middle of the first millennium CE the AKAN began moving from the savanna woodlands of northern Ghana deeper into the rain forest. By 1500 they fully occupied the rain forest areas, where they developed the gold fields. They also established states, the first of which was the city-state of BEGHO in their original woodland area. It was founded about 1000 CE and became a major hub for the trade routes that connected the forest Akan communities with the western SUDAN and the Sahara. A series of small Akan states centered on a large village began to emerge. Their economies were based on AGRICULTURE that now included the BA-NANA as a new FOOD crop and the production of kola nuts and gold for trade.

By 1200 CE or so, towns also began to emerge among the people along the lower reaches of the VOLTA RIVER, most notably among the GA-DANGME. Further north, new political developments took place in the 14th century.

Gur-speakers, who had earlier established Dagbon, fell to CAVALRY forces that established DAGOMBA, while MAMPRUSI also emerged in northern Ghana about the same time. ISLAM played an increasing role in the life of these northern Ghanaian states, and it also spread southward along the trade routes into the forest zone among the Akan.

The arrival of the Portuguese on the coast in the late 15th century provided new trade opportunities for both the coastal people and those of the interior. The Portuguese were particularly eager to obtain gold as well as ivory and pepper, and they had important trade items, including cloth, metal wares, and guns, to offer in exchange. Indeed, due to the plentiful trade in gold, the Europeans soon called the coast the Gold Coast. In 1482 the Portuguese began construction of a trading castle named Elmina, which means "the mine," to better tap this trade. During this early period, the Akan, who needed additional labor for clearing the forests, imported slave laborers, whom they purchased from the Portuguese for gold. The Portuguese also introduced important new crops from the Americas, particularly cassava, groundnuts (peanuts), and maize (corn), that were well suited for the agricultural conditions of the area.

See also: GHANA (Vols. I, III, IV, V).

ghana, the Official title for the succession of ruling kings of ancient Ghana. Called Ouagadou by its people, the GHANA EMPIRE flourished from the seventh through the 13th centuries. Although the origins and use of the title are not definitely known, the term ghana was a title of prestige that may have come from the MANDE language in which the word ghana means "warrior king." Kingship in ancient Ghana was based on matrilineal descent and traditionally passed to the son of the king's sister. As a result, women were often referred to as "king-makers" because they were in full charge of rearing children. Successors were installed as kings following a number of prescribed ceremonies held in a specially appointed sacred grove.

Based on the descriptions of Islamic historians, including al-BAKRI (c. 11th century), as well as early travelers in the region, the *ghana* ruled in sumptuous surroundings that included a domed palace that housed the royal family and members of the court. The king was reportedly adorned with golden bracelets and a gilded cap encased in a turban of the finest cloth. He was guarded by members of the state's large standing army, whose swords and shields were also trimmed in gold.

Both at court and in his travels the king retained a large entourage of official drummers, dancers, and jesters that served as a source of entertainment and as a means of heralding his appearance when he toured the kingdom. Among the king's many functions was the responsibility of serving as the nation's highest-ranking judge. He also created policy, presided over land disputes and capi-

tal cases, and addressed complaints. When necessary, the *ghana* was also responsible for leading the nation in war.

Rulers in ancient Ghana were entombed within large earthen mounds in the same sacred grove in which they were officially installed. Prior to entombment, however, they apparently lay in state for several days on a large wooden bier lined with special carpets and cushions. One of the most important traditions surrounding the death of the *ghana* was that all of the eating and drinking vessels used by the king during his lifetime were filled with offerings and placed by his side. Along with those were placed innumerable household comforts, including his servants. The traditional belief was that servants and household amenities should be made available to the king during his journey to the beyond.

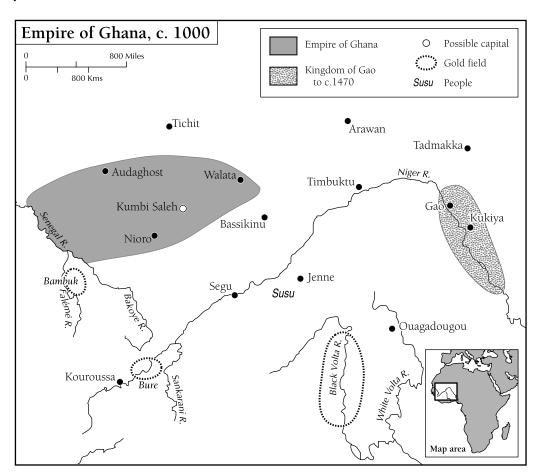
See also: DIVINE RULE (Vols. I, II).

Ghana Empire (c. 900–1240) Ancient empire of West Africa that thrived, along with the empires of Mali, Kanem-Bornu, and Songhai, along the Niger River. The economic prosperity of the Ghana Empire was based on trade in, among other items, Ivory, Gold, and kola nuts. The word *ghana* means "warrior king" and was the title given to the rulers of the original kingdom whose soninke name was Ouagadou. *Kaya Maghan* (lord of the gold) was another title for these kings. Ancient Ghana was one of the earliest Sudanic kingdoms of West Africa, with its original geographic borders established within the western part of present-day Republic of Mali and the southeastern part of Mauritania. The modern-day country of Ghana, situated 500 miles (805 km) to the southeast, named itself after ancient Ghana.

A great deal of mystery has surrounded the origins of ancient Ghana. Archaeological findings, oral traditions, and a thorough reassessment of accounts of the empire made by Arabic historians and cartographers have led to the current hypothesis that Ghana emerged as a CITY-STATE as early as the third century. It apparently was founded by SONINKE peoples as an arm of their extensive trading networks.

Ghana's original name, Ouagadou, derives from the name of the ancient Soninke god, OUAGADOU-BIDA, who was considered the guardian of the nation. Bida took the form of a snake.

The Soninke established KUMBI SALEH, which was located at the edge of developing TRANS-SAHARAN TRADE ROUTES, as the area's first capital city. Trade, along with a strong agricultural base, contributed to the early wealth



of the empire. A diverse number of ethnic groups existed within the capital, including BERBERS and, later, various Islamic groups. The EWE, MANDE, and ancestors of the GA-DANGME were also inhabitants of early Ghana.

By the eighth century North African traders had spread word of Ghana's prominence as the "land of gold" across vast international territories. Its reputation continued to grow after the 10th century, when the kingdom of Ghana conquered the important Saharan trading center of AUDAGHOST and began to emerge as an empire. Several small kingdoms to the north and south—including TEKRUR, SILLA, DIARA, and KANIAGA—also were conquered and became vassal states. The kings of these states were permitted to continue individual rule over their respective kingdoms, while the ruler of Ghana maintained centralized control over the empire.

At this point Ghana's wide-ranging trade network, which had been accumulating vast wealth from the caravan trade, expanded to include items such as salt, gold, COPPER, horses, and human captives. Many of these captives were enslaved and put to work in the gold mines that were located to the south. Slaves were also used for agricultural labor, which led to the production of even greater quantities of such crops as millet, sorghum, and COTTON.

Much of Ghana's wealth came from the taxes that it collected on trade. A donkey- or camel-load of copper, for example, reportedly was taxed at a rate of approximately half an ounce (14 grams) of gold. General merchandise apparently was taxed at the rate of 1 ounce (28 grams) of gold per load. These taxes made it possible for Ghana to maintain a standing army of as many as 200,000 warriors, which was used to provide MERCHANTS with security and safe passage along the trade routes.

Ghana's proximity to the gold-producing regions of Bambuk, Bure, and Wangara placed it in the unique position of controlling vast amounts of the gold being transported north by caravan. Although great amounts of gold were transported out of the region, there were also strict policies that helped reserve solid gold nuggets for the king. A certain amount of gold dust was also reserved for the regional population. In addition Ghana controlled the trade to the south, especially the trade in salt, which was a rare and highly prized item in West Africa.

By the 11th century Kumbi Saleh had developed to the point that the state was reportedly divided between traditional Ghanaian rulers and Islamic merchants who were invited to participate in the day-to-day affairs of the royal court. This era also saw the first stages of the crumbling of Ghana's infrastructure as a result of trading rivalries and internal conflicts. There is some speculation that because Ghana never fully embraced ISLAM, religious conflicts also had a role in this social disintegration.

However most of the causes and details of the final waning of Ghana's empire still remain unclear. It appears that Ghana's great wealth attracted competitors bent on loosening the empire's hold on trade. Led by a radically devout Muslim known as ABD ALLA IBN YASIN (d. c. 1059), BERBERS calling themselves ALMORAVIDS attacked Ghana's capital in the 11th century. Some reports claim that the Almoravids destroyed the Ghana Empire, while others assert that the Ghanaians converted to Islam and joined the Almoravid movement in order to spread Islam in Africa. It is not clear whether the Almoravids completely destroyed the capital or gained an appreciable measure of political and economic control over its inhabitants.

Ancient Ghana was rich in gold and blessed with an abundance of rain. According to Soninke legend, this prosperity was bestowed upon the land by the god Ouagadou-Bida, who took the form of a snake. In return for Bida's generosity, a virgin was sacrificed in his honor each year. The days of glory supposedly ended under the rule of ancient Ghana's seventh king, when the lover of the sacrificial virgin slaughtered the snake during the annual ceremony. In retribution, Ouagadou-Bida dried up the land and moved all the gold to Bure on the Upper Niger River. With the Ghana empire in ruins, the people were forced to leave their impoverished and barren homeland. Many Soninke clans trace their ancestry to this legend.

A number of feudal states rose within the void left by the Ghana Empire's demise, including the SUSU kingdom, in the northern part of the former empire, and the small KANGABA state, in the area that soon was part of the growing MALI EMPIRE. The Susu kingdom launched a second attack against Ghana about 1203. It has been reported that the Susu ruler, Sumanguru, successfully captured Kumbi Saleh, thus bringing a violent end to Ghana's economic and military power. Two decades later, in about 1240, SUNDIATA (d. 1255), the leader of the Kangaba, initiated a successful attack against Sumanguru and gained control of the area's gold trade. Remnants of the former

kingdom of Ghana were then incorporated into the Mali Empire founded by Sundiata.

See also: Ghana, ancient (Vol. I); kingdoms and empires (Vol. II); kingdoms and empires of the west african savanna (Vol. II); slavery (Vol. II); wangara gold fields (Vol. II).

Further reading: Nehemia Levtzion, *Ancient Ghana and Mali* (New York: Holmes and Meier Pub., 1973).

giraffes The world's tallest mammals. The giraffe's appearance has made it the frequent subject of comment, even among Africa's diverse and unusual animal kingdom. In the 14th century Arab historian and philosopher Ibn Khaldun (c. 1332–1400) documented the startled reaction of the royal court at TUNIS when a giraffe was presented to the ruling sultan from the *mai*, or king, of the KANEM-BORNU empire. The Chinese admiral Cheng Ho (1371–1433), who led a series of expeditions to Africa's Indian Ocean coast between 1405 and 1433, returned to China in 1417 with a delegation from MALINDI, who presented the royal court at Beijing with a giraffe.

See also: CHINESE TRADE (Vol. II).

Giriama Ethnic group of the northeast coast of KENYA. Inhabitants of relatively isolated areas, the Giriama reportedly have occupied this region of Kenya since the beginning of the common era. Primarily farmers who supplanted their ECONOMY by hunting, fishing, and raising livestock, they eventually played a prominent role in providing grain to the ships involved in the transatlantic slave trade.

Although this part of the African coast was strongly influenced by ISLAM in the 10th century, the Giriama apparently were less affected by this than were neighboring peoples. They retained many of their own linguistic forms and cultural modes of expression, including their distinctive POTTERY, which was decorated with fingernail designs. The Giriama were also noted for creating grave posts with intricately designed tops.

See also: GIRIAMA (Vol. III); KENYA (Vol. III); MOMBASA (Vols. II, III); SLAVERY (Vols. II, III).

Gisu (Bagisu) Bantu-speaking people of present-day UGANDA and KENYA; descended from the Luhya people, they speak a Western-Bantu language called Luluyia. From the time of the BANTU EXPANSION, the Gisu people, also known as Bagisu, have lived primarily around Mount Elgon, along the Uganda-Kenya border. While their society traditionally has been organized through paternal lineages, they generally have been less cohesive than the neighboring KARAMOJONG, Teso, and Soga peoples. The Gisu political structure is based on clans, with each clan

having an elder known as *umwami we sikoka*, or "chief of the clan." These leaders, whose job it was to preserve the clan and maintain law and order within it, generally were selected from among the richest members of the group. In spite of their fairly long history, the Bagisu remained divided, with no single clan or clan leader gaining any long-lasting prominence.

In Gisu culture the circumcision of young men remains one of the most basic rituals. Generally performed as part of an initiation into adulthood, the circumcision ritual also represents the young man's availability for marriage.

See also: Bantu Languages (Vol. I); Clan (Vol. I); Lineage (Vol. I).

Giyorgis, St. (St. George) Rock-hewn church situated at the town of LALIBELA (formerly al-Roha) in the Lasta Mountains of ETHIOPIA. The architectural splendor of St. Giyorgis Church has been credited to King LALIBELA (c. 1119–1159) of the ZAGWE DYNASTY. Lalibela's rock-hewn churches grew out of the king's religious visions in which, he claimed, he was instructed to build structures that represented a "New Jerusalem." He reportedly built two groups of churches, both considered to be monoliths, over a period of 25 years.

According to legend, after the completion of these churches Lalibela had a dream in which St. George, Ethiopia's patron saint, scolded him for not building a church in his name. Lalibela's promise to honor the saint resulted in a monumental structure that sources say was built by workers recruited from EGYPT.

The site where Beta Giyorgis (House of St. George) was built was first hollowed out in what has been described as a perfect cube. The three-tiered church was then sculpted from a rock pedestal within the center and shaped in the form of a religious cross. The church, measuring approximately 39 feet (12 m) high, had an adjoining courtyard surrounded by stone walls. In them are many small, sculpted caves, which over the centuries have served as homes to monks and priests as well as tombs for the dead.

See also: ABBA LIBANOS (Vol. II); ARCHITECTURE (Vol. II); GABREL RUFA'EL (Vol. II); GIYORGIS, ST. (Vol. II); LALIBELA, CHURCHES OF (Vol. II); MEDHANE ALEM (Vol. II).

Further reading: Marilyn Heldman, et. al. *African Zion: The Sacred Art of Ethiopia* (New Haven: Yale University Press, 1993); Richard Pankhurst, The *Ethiopians: A History* (Malden, Mass.: Blackwell Publishers, 2001).

Goba Ancient site noted for its rock-hewn church, located within the southeastern state of Bali, or Bale, in ETHIOPIA. Ethiopian sources maintain that Goba's church was built in an ancient tradition that predates the rock-

hewn churches credited to King LALIBELA of the ZAGWE DYNASTY (r. c. 1119–1159 CE). Similar rock churches have been found in such regions as AKSUM, TIGRAY, and ERITREA. The Ethiopian sources maintain that these edifices were built by Christian communities whose faith moved them to build churches able to withstand the ravages of time.

See also: Lalibela, Churches of (Vol. II).

Further reading: Richard Pankhurst, The Ethiopian Borderlands: Essays in Regional History from Ancient Times to the End of the 18th Century (Lawrenceville, N.J.: The Red Sea Press, 1997).

Gobir One of the HAUSA STATES established between the 10th and 13th centuries. In the Hausa-speaking regions of northern NIGERIA, several towns came to be the original Hausa settlements. These sites included Gobir, KANO, ZAZZAU, and KATSINA, among others. Most historical knowledge concerning these sites has come from the recorded observations of Islamic travelers in the region. According to their descriptions, Gobir and the other sites were part of a feudal system of walled towns called birnis. These birnis were regarded as ruling capitals governed by a sirki, a local ruler who controlled a number of armed horsemen. The towns were able to develop as a result of intensive AGRICULTURE that took place outside the walls. Crops probably flourished as a result of underground water sources. Within the walled town itself, marketplaces were established. There also were centers in which CRAFTSPEOPLE—blacksmiths, tanners, weavers, brewers, musicians, and ritual specialists—plied their trades.

The town of Gobir also has been mentioned in relation to the adaptation of Islamic teachings, which first began in the 14th to 15th centuries. Until that time the walled towns had continued to develop without interference but with a limited export market. By the 16th century trade routes established by TUAREGS had developed to such a degree that Hausa traders were able to incorporate their COTTON and leather goods into the North African and overseas trade markets. In addition, trading in the Sahara region led to a political alliance between the Hausa and the Tuaregs, who received a tax on trade items. In turn, the Tuaregs established a Gobir representative in their territory to serve as the sultan of Agades.

See also: AGADES (Vol. III); GOBIR (Vol. III).

gold Gold was obtained by mining or panning in several locations throughout Africa from ancient days through precolonial times. Gold was used by kings and traders to buy goods and services from other parts of the known world and was also used locally for adornment.

In EGYPT, gold was found in some abundance along streams in Nubia and Kush. Gold sources in non-Egyptian

Africa included the area of the headwaters of the Niger and Senegal Rivers, in what is now the countries of GUINEA and Republic of MALI. In the eighth and ninth centuries, gold was mined in southeast ZIMBABWE by means of excavations in the form of steps, or stopes. The ores were then crushed by pounding stones. Gold became important politically and economically in SUB-SAHARAN AFRICA as a trade item in the seventh century. African kings knew that their fame and wealth depended on precious metals, and they took measures to control the export of gold. Arab travelers and traders were forbidden to enter areas where gold was found lest they divulge the locations of the gold fields.

Located in the western SUDAN, near the great bend of the Niger River, the ancient GHANA EMPIRE became an important part of the trans-Saharan trade. The kingdom lay north of the region of WANGARA, which was rich in gold, and south of the salt mines of Taghaza. Ancient Ghana thus became the intermediary—the place where salt, rare in West Africa, was traded for gold.

In Ghana, by tradition all gold nuggets belonged to the king, and gold dust belonged to the people. The king



This 19th-century Ashanti gold plate is on display in a museum in Ghana. The plate gives testimony to the historical importance of gold in the African economy. Gold from the gold fields of Bure and Akan were important in trans-Saharan trade. © *Charles & losette Lenars/Corbis*

carefully controlled the flow of gold. Because the locations of the gold fields were kept secret, merchants from North Africa had to come to designated places on the border and leave their goods. Buyers of goods brought gold and left it beside the goods. The sellers returned and either took the gold or left it; if the gold was left, the buyers returned and added more gold. The process was repeated until the buyers accepted the amount offered by sellers by taking away the gold.

By about 950, Ghana's ruler was described as the richest in the world. He was known as the *kaya maghan*, or "lord of the gold." A visitor to court wrote that the emperor had a receipt for 42,000 gold dinars, obtained from trade. A dinar was a coin that represented the sovereignty of certain North African rulers. The gold from Ghana was one of the most prized forms of currency in trans-African trade.

The rulers of the MWENE MUTAPA kingdom, in present-day ZIMBABWE, also had titles related to gold. Named after its ruler, Mwene Mutapa controlled many of the mines supplying gold for the southern African gold trade. The title *mwene mutapa*, meaning "master pillager," was a reference to the king's ability to amass gold-wealth. The *mwene mutapas* used their gold to purchase Chinese porcelain, brocades, silks, and other luxuries for their courts. They also purchased fine weapons, which added to their stature.

Mansa Musa I (r. c. 1307–1337), the ruler of the Mali Empire, used gold to hire architects, writers, and priests. In 1324 he made a pilgrimage to Mecca, taking with him great amounts of gold, which he circulated so freely that the value of the Egyptian dinar was depressed for several years.

The gold of Africa became the lifeblood of trade, which brought new goods to sub-Saharan Africa from Asia and Europe. In the 14th century African gold became the basis for Europe's currency.

The Sources of Gold Although gold was produced on a large scale to meet the demands of northern traders and overseas markets from an early period, it played a prominent role in local regions as well.

During the rule of Georgios I (c. 856–915), a Nubian monarch in the Dongola region in present-day Republic of the SUDAN, foreign trade included gold and IVORY. The gold was extracted from mines situated near Abu Hamed and became the focus of armed conflicts between Georgios's forces and Arab-led armies.

Among West African gold producers was the GHANA EMPIRE, where the metal was panned at the Bambuk and Bure gold fields, situated to the south of Ghana near the head of the Niger and Senegal rivers. Based on the written sources of early Arabic traders, gold was produced on a rather large scale during the eighth and ninth centuries. According to these accounts, alluvial panning was optimal between January and May.

Other gold mines in West Africa included Lobi, in present-day BURKINA FASO. The Lobi gold mine helped to establish JENNE-JENO as a prominent trading depot between the 14th and 16th centuries. The WANGARA GOLD FIELDS, located south of the MALI EMPIRE in a place not yet identified by scholars, was the source of the gold that helped SUNDIATA (d. 1255) enrich his growing empire.

The method of alluvial panning was common in areas where swollen rivers and tributaries would recede, leaving behind gold dust and nuggets. This practice, still in use today, was shrouded in mystery for centuries, and as a result, a number of erroneous myths circulated. There were beliefs that gold represented a type of agricultural product that grew as a result of rainfall. Others believed that the gold traveled underground with the help of ants. One official in the North African city of TUNIS even proposed that wells be dug from MOROCCO to West Africa to extract the gold there. Because mines were always subject to collapse or other dangers, it is thought that many belief systems and rituals developed in response. These rituals may in fact have been the actual mystery that the gold miners sought

Gold mining also took place in various regions of southern Africa. One of the largest producers of gold was GREAT ZIMBABWE, where the mines and methods of extraction were concealed from outside traders. The resulting myths generated by the Portuguese included the notion that a permanent labor force lived within the mines, including whole families that raised children there. While these accounts were highly exaggerated, entire families apparently carried out panning and working with the ore.

to preserve from outsiders.

Gold ore was in fact very near the earth's surface in territories stretching from the Mazoe River, in the northeast region of Zimbabwe, to the LIMPOPO RIVER in the southwest. Alluvial gold was found in tributaries of the Zambezi River as well. Men were responsible for digging the gold ores retrieved, in some cases, from more than 100 feet (30 m) below the surface. A method of alternately heating and cooling the ore was then used to split it, at which point women were often responsible for extracting the gold from the ore. Combined techniques were used as well. For example, IRON picks could be used to collect ore, which was then crushed with a rock. The crushed rock could then be panned in order to retrieve the gold. Many historians surmise that these mining activities may have represented an alternative, seasonal means of supplementing family earnings.

The African Gold Trade There is little doubt that gold was one of the most highly valued commodities in Africa. Between the eighth and 16th centuries, much of Africa's gold was produced in West Africa and was transferred to the ports of North Africa by means of camel Caravans. After leaving these northern ports, the gold figured prominently in the economies of India, Arabia, and the Far East. The archaeological finds in West Africa of Roman-era weights for gold confirms the prominence of the gold trade to Europe as well and dates it back as far as the fourth century CE. The use of gold within Africa also was significant, especially in the building of the Sudanic empires, such as Ghana, Mali, Songhai, and KANEM-BORNU.

Once gold was exchanged for goods, the important task of transporting the gold came next. The development of a complex set of procedures provided checks and balances for the gold-producing countries as well as northern MERCHANTS. One aspect of these procedures involved the use of standardized weights, reportedly introduced to West African regions by Arab traders. In later centuries the use of gold weights was subsequently adapted and developed by the ASHANTI, in present-day Ghana. They created highly distinctive figures and symbolic shapes to weigh gold. Significantly, it was also in this century that the Islamic world began to mint gold for currency. It was therefore necessary for men such the 10th-century Arab traveler el-MASUDI to make accurate maps of the locations of the gold-bearing regions along with the routes used by merchants. Two of the better known routes were the road from Taghaza-Timbuktu and the route that passed through Wargla, TAKEDDA, and GAO.

The TRANSPORTATION of gold was often a dangerous proposition. On the trade routes, the transporters were faced with both the possibility of robbery and the very real chance of being stranded without water in the desert. The difficulties associated with transporting gold were underscored by the archaeological discovery of an entire gold caravan that perished in the Sahara centuries ago. The demise of the transporters was possibly the result of a surprise sandstorm but could have been caused by any number of reasons.

There are many conflicting views as to the amount of gold carried by these caravans. On one hand, the archaeological evidence suggests that 30 to 40 camels at a time might have been used to carry between 2 and 3 tons of the unrefined gold dust that Islamic traders called *tibr*. On the other hand, many historians maintain that this figure is too low, given the documented significance of the gold trade. To facilitate the transfer of gold received from the inland caravans, the gold was usually converted into ingots, or solid bars, at the trade depots of Timbuktu or SIJILMASA. The gold was then ready for transport to northern ports such as CAIRO. Merchants who purchased

the gold in its refined state offered to the northern transporters a return trade of COPPER, brassware, sword blades, and textiles.

The gold trade also effectively linked the eastern or SWAHILI COAST with other parts of southern Africa. For example, the gold trade south of the Zambezi River reached its height between the 12th and 15th centuries. A reported one-and-a-half tons of gold were extracted from the gold-producing regions of Zimbabwe and made its way to KILWA, one of the numerous city-states that formed the trade network of the Swahili coast. By the 16th century, the gold trade in the region had shifted to Portuguese traders, who exchanged cloth, IVORY, and other items. For reasons that are not entirely clear, the gold trade declined in the area by 1500. It is possible that the mines had been exhausted.

Although it is impossible to determine the exact amounts of gold exported from Africa in the precolonial period, estimates of the gold traded during the first millennium of the common era range from around 7,000 pounds (3,175 kg) up to 18,000 pounds (8,165 kg).

See also: ARAB COASTAL TRADE (Vol. II); CHINESE TRADE (Vol. II); GOLD (Vols. I, III, IV, V); KUSH (Vol. I); MINING (Vol. III); SOFALA (Vol. II); WANGARA GOLD FIELDS (Vol. II).

Further reading: Ralph Austin, Africa's Economic History (London: James Currey Ltd., 1996).

government, systems of Contemporary Westernstyle governments, divided into executive, judicial, and legislative branches, did not exist in the Europe or the traditional African societies of the medieval period. Most European governments, including the government of Portugal, the country with the closest links to Africa in the 15th century, were monarchies headed by a king or an emperor. Sometimes they had a judiciary system, but rarely was there a formal or regularized legislature. In traditional African societies of the time, the governing of the kingdom was the duty of the chief or king. Islamic government inside and outside Africa was also monarchic, with no formal legislative bodies and with a system of religious law called SHARIA.

Non-Muslim Stateless Societies Some traditional, non-Islamic African societies were loosely organized or had no defined governing bodies. Sociologists sometimes refer to these types of societies as stateless. The TWA of central East Africa, for example, lacked an organized government, making it impossible for them to defend their territory against the HUTU agriculturalists who moved into their territory in the fifth through the 11th centuries. The seminomadic Nuer of what is today the Republic of the SUDAN also maintained a society with minimal government. Their movement over vast areas and their constant struggle for subsistence left them little time to be concerned about a central, organizing body.

Such stateless societies were generally organized according to age sets and lineage, the latter being a system under which the older members of a clan established and maintained the rules of conduct between group members. The clan leaders were responsible for conducting ritual ceremonies, raids, and trade with other groups.

Non-Muslim Monarchies When IRON tools became widespread in the early part of the first millennium, agriculturalist groups discovered that it was possible to occupy one area or region for an extended period of time. These settled, or sedentary, societies found it necessary to organize themselves in a more structured way than people who were (or had been) hunter-gatherers and nomadic pastoralists. Though they still relied on age sets and lineages, they also organized their groups into hierarchies that were most often led by a clan headman.

If the headman became powerful enough, he would assume the title of chief or king (the African title often meant the equivalent of "the head man of the men" in the local tongue) and the society took on the aspects of a kingdom with a monarch. Monarchies were widely distributed throughout Africa. Among the larger, better known examples were the ASHANTI, GANDA, and KONGO.

Though most African societies were run by kings, some kingdoms were run by very capable female monarchs, whose power was equal to that of a king. Examples of these include ELENI, of ETHIOPIA, and DAHIA AL-KAHINA, of ALGERIA. Other women ruled as regents, governing a kingdom until the male inheritor of the throne reached a suitable age.

The chief or king always had a number of associates who shared the role of ruling the general population; the bigger the population, the more associates he might have. These aides most often included relatives, respected headmen from other lineages, the primary wife, diviners, healers, and military advisers.

As the leader of his people, the king had certain responsibilities, which included settling disputes, leading the group in the planting and harvesting of crops, controlling the importing and exporting of economic goods (in societies that traded), and, of course, the important task of producing male heirs to the throne. For this last duty, a king would often take multiple wives.

Under a monarchy based on lineage, a king rarely had to worry about rebellions, or what we today would call coups d'etat, from within his own group. The methods of government in traditional societies did not change quickly. The standard hierarchy of governing monarchs

did change, though, when monarchies arose whose power was based on military might rather than lineage. This development caused tension between lineage head men and military leaders, since the military chiefs were a threat to the traditional authority of the patriarchs and clan elders, whose right to rule depended on their supposed connection to the spirits of their ancestors.

In the agriculturalist societies of much of SUB-SAHARAN AFRICA, it was the responsibility of the chiefs to distribute FOOD in their villages. As a result they usually maintained large stores of foodstuffs for themselves, even when food was scarce for the rest of the people. Corpulence, then, became a sign of prestige, and the fatter the chief was, the more powerful an image he was able to project to his people and to foreign visitors.

Whether military monarchs or lineage headmen, the kings of African societies could generally control the affairs of their kingdoms through the use, or even just the threat, of force. Many kings, even those who did not maintain a military, would surround themselves with loyal armed retainers. In non-Islamic African societies during this period, there are no examples of kingdoms that were governed according to a written body of laws, or constitution. Instead, the rules of government were based on convention, passed down by village elders.

Islamic Government In Islamic societies of the time, the governments were theocracies rather than monarchies, run by religious leaders rather than kings. (Though non-Islamic kings commonly held their positions by rights of DIVINE RULE, their secular duties kept their kingdoms from being considered theocratic.) For Muslim leaders, the laws of government are to be found in the sacred writings of ISLAM: the QURAN and the *Sunna*.

The Quran leaves some rules of government open to interpretation, and, in practice, Muslim law is supplemented by regulations derived from local custom. Indeed, within the wider Muslim world, the Sunni branch of Islam, dominant in North Africa, often differed with the Shiites over matters of law and governance. These differing viewpoints meant that Muslim governments, though based on common principles, were not always consistent in their interpretations of the Quran, and the effects of local customs varied greatly.

The North African empires that were governed by Islamic BERBERS—including the ALMORAVIDS and ALMOHADS—were true theocracies. The conflicts among these groups were generally created by their different interpretations of Quranic law.

The Islamic kingdoms of Sub-saharan Africa were more diverse than the Saharan empires. Since Islam penetrated these kingdoms along trade routes, it was common for kings to convert to Islam primarily so that their kingdoms could participate in trade with Muslim traders. As a result, kingdoms like ancient Ghana were governed by kings who were avowed Muslims but ruled their subjects according to conventional, or customary, law.

The title *caliph* was given to the titular head of the entire Islamic world. Below the caliph were local sovereigns who, from the 11th century, in Africa as well as in other regions of Islam, generally bore the title *sultan*. Provincial governors and military leaders were given the title *emir*, a designation also sometimes adopted by rulers of independent states. *Sheik* (*sheikh*) is an Arabic title of respect accorded to chiefs, heads of villages, and males in other positions of influence.


See also: AGE SETS (Vol. I); GHANA, ANCIENT (Vol. I); GOVERNMENT, SYSTEMS OF (Vols. I, III, IV, V); ISLAM, INFLUENCE OF (Vol. II); QUEENS AND QUEEN MOTHERS (Vol. II).

Further reading: Peter J. Schraeder, *African Politics and Society: A Mosaic in Transformation* (New York: St. Martin's Press, 1999).

Great Kei River River in the eastern Cape Province of present-day SOUTH AFRICA. The Great Kei River originates at the junction of the White Kei and Black Kei rivers southeast of Queenstown. From that point it flows nearly 140 miles (224 km) toward the southeast, eventually draining into the Indian Ocean. It has several tributary rivers, including the Tsomo. A number of early Xhosaspeaking chiefdoms, including the Galeka and the Thembu, developed in the 15th and 16th centuries.

See also: MPONDO (Vol. III); SOUTH AFRICA (Vol. III); XHOSA (Vol. III).

Great Zimbabwe City in the southeastern region of present-day ZIMBABWE that was the heart of a major trading empire between 1100 and 1450. Population estimates vary, but at its height, the people living in or around Great Zimbabwe numbered between 11,000 and 18,000. By 1450 the region could no longer support its population; the site was abandoned and now lies in ruins. Oral tradition refers to a shortage of salt, but it is thought that the land was no longer suitable for AGRICULTURE and sources of wood for cooking and building had dwindled.



The wall of the Great Enclosure in Great Zimbabwe is 33 feet (10 m) high,16 feet (5.5 m) thick at its widest point, and more than 800 feet (244 m) in circumference. The tapered wall is broader at the base than at the top. © Colin Hoskins; Cordaiy Photo Library Ltd./Corbis

Built by the Late Iron Age ancestors of the Bantuspeaking SHONA people, Great Zimbabwe is one of some 300 known stone enclosure sites on the Zimbabwe Plateau. The name Zimbabwe in Bantu probably means "stone building," although it has also been taken to mean, very appropriately, "sacred house" or "ritual seat of a king." The ruins cover nearly 1,800 acres (728.5 hectares) and are divided into a hilltop complex and a valley complex. The site of Great Zimbabwe was well chosen to support a large city. The Zimbabwe Plateau offered a wide range of seasonal grazing land for the cattle that were the core of the region's economy. Game, especially elephants for the IVORY trade, was abundant; the soil was fertile and suited to AGRICULTURE; and timber, too, was in plentiful supply. From its location at the head of the Sabi River valley, the city could control passage between the gold fields of the western plateau and the trading city of SOFALA on the coast; in the 12th and 13th centuries, taxes levied on the trading CARAVANS were a major source of Great Zimbabwe's revenue. Its rulers ate from porcelain made in China and Persia. Its artisans produced fine GOLD and COPPER jewelry and ornaments for the king and royal court as well as for trade.

When, in the late 1500s, Portuguese traders began to hear rumors of Great Zimbabwe's existence, they thought it was a city of the legendary queen of Sheba or the biblical city of Ophir, from which the queen of Sheba raised gold for the Temple of Solomon in Jerusalem. Unwilling to admit the city's sub-Saharan African origin and arguing that these peoples had no history of building in stone, later visitors to the ruins surmised that Phoenicians, Arabs, Egyptians, or even the fabled Christian king, Prester John, had built Great Zimbabwe. The fact is, however, that unlike other regions of Africa where stone suitable for building is scarce, the Zimbabwe Plateau offers an abundance of stone outcroppings that have weathered into layers easily split into building blocks. The fact that Zimbabwean builders used no mortar to join the stone blocks indicates to archaeologists that these builders originated their own techniques for handling stone and are not indebted to Arab builders for their methods. Some 200 stone ruins can be found on the Zimbabwe Plateau, a memorial to these builders' craft. Stone was used whenever builders needed to create a structure of considerable size; ordinary dwellings were still made in traditional fashion of dried mud with a pole and thatch roof.

From its perch atop a granite dome, the Hill Complex, started about 1250, overlooks the rest of Great Zimbabwe. Construction of the Valley Complex began in the early 1300s, about the same time as construction of the outer wall of the Hill Complex.

All significant entrances and exits of the Great Enclosure were designed to ensure that access to and from the complex could be easily monitored. As a further security measure, the long, narrow passage to the Conical Tower allows only single-file movement.

Lying to the south of the Hill Complex, the Great Enclosure was the largest single structure in ancient SUB-SAHARAN AFRICA. The Great Enclosure is made of an outer wall that is 820 feet (250 m) in circumference with a height reaching as much as 80 feet (24 m). An inner wall runs beside the outer wall, forming the narrow, long passage that leads to the Conical Tower. The Conical Tower is 33 feet (10 m) high and 16 feet (9 m) in diameter. Its purpose is unknown, but many experts have theorized that it was a symbolic grain bin.

Researchers theorize that the original structures in the Hill Complex may have been intended for defense, but they point out that the high walls of the later structures offer no access to the top from which to hurl weapons or repel invaders. The walls may simply have been meant to impress people with the prestige and power of the king. Inside the Valley Complex was the palace of the king, where he and the court lived in luxury. Inside both the Hill Complex and the Valley Complex, archaeologists have found remains of mud-brick structures that may have matched the stone buildings in distinction.

See also: ARCHITECTURE (Vol. II); SALT TRADE (Vol. II); SHONA KINGDOMS (Vol. III).

Further reading: David N. Beach, *The Shona and Zimbabwe*, 900–1850 (Gwelo, Zimbabwe: Mambo Press, 1980); Peter S. Garlake, *Great Zimbabwe* (Harare, Zimbabwe: Zimbabwe Pub. House, 1985).

griot Oral historian or "praise singer" trained to recite the history, myths, and cultural beliefs associated with a kingdom, village, or individual lineage. No one has been able to say with any degree of certainty when griots first came into being, but it appears that they were certainly present in many regions of Africa prior to the period of European colonization, perhaps associated with the rise of city-states.

One of the earliest references made concerning griots occurred in Mali. After traveler IBN BATTUTA (1304–1369 visited the royal court of the MALI EMPIRE in 1352, he wrote of the man known as Dugha, the king's royal griot. Wearing a symbolic bird mask, Dugha stood before the king and recited the story of his predecessors, their accomplishments, and family history. However, Battuta, a staunch Muslim, was unable to see past appearances or protocol to understand Dugha's actual function, which entailed lengthy recitations. Details concerning births, deaths, members of the royal family, the results of various wars, achievements of the king and his predecessors, and countless myths associated with the original founders of their society were also important aspects woven into the repertoire of the griot.

Counterparts of the griot in West Africa were known in the eastern SUDAN as wali. In some Islamized North African regions they were called marabouts. More often than not, griots were single men who traveled without restraint. Their freedom was often weighed against responsibilities that ranged from simple to extraordinarily complex. For example, some griots were relegated to the category of a public musician-singer and played the kora, a small percussive instrument. Griot styles varied from region to region and sometimes included background singers who also played musical instruments. In other regions such as present-day GAMBIA, griots performed special chants.

At public events griots often created songs designed to invoke memories and emotions surrounding specific incidents or circumstances of the past. At other times, songs were related to experiences unfolding at the moment, such as rites of passage including baptisms, initiations, and funerals.

The range of the griots' artistry often included audience participation, and many historians have likened the call and response between griot and audience to modern day African-American church traditions.

It should be noted that the griots who performed for the public were often denied recognition beyond their caste. Reasons for this are not fully understood but may have been influenced by the class stratification of West African kingdoms. Within the WOLOF and SERER societies, griots were among the lowest echelon, which also included blacksmiths, butchers, leatherworkers, and other CRAFTSPEOPLE. These individuals were never able to rise above their occupations, which were positions usually passed on from father to son.

In contrast, griots who were part of the royal kingdoms of West Africa gained recognition, fame, and wealth but had much more complex responsibilities. Among the BAMBARA, griots were known as dyeli-faama meaning "royalty." They were also considered custodians or "keepers of words." In addition to the ability to entertain, they served as court historians, teachers, and mediators during disputes and trading transactions. They helped to facilitate political marriages by bringing together not only bride and groom but entire families. They kept history alive for the king, members of the court, and royal descendants by narrating their entire genealogy. Among the AKAN, the griot performed for local inhabitants when a new king was installed. This enabled them to judge the king's abilities and virtues based on the oral recitation given by the griot.

Griots therefore embodied the entire history of a people and, when able to pass their craft on to younger members of the caste, formed a continuous oral tradition that could be preserved for many generations. In many instances, modern griots' presentations have aided archaeologists and historians in significant ways, helping them to interpret the reconstruction of physical remnants of the past or supplying missing aspects about the life and culture of ancient and medieval Africa.

See also: MUSIC (Vol. II); ORAL TRADITIONS (Vol. I). **Further reading:** Robert B. Fisher, West African Religious Traditions (New York: Orbis Books, 1998).

Gudit (Judith, Yodit, Esato) (d. c. 970) Ethiopian queen who seized the Aksumite throne

Very little is known about Queen Gudit beyond scattered references in ancient texts and oral history. It is an accepted fact that she was violently opposed to the Monophysite beliefs of the Ethiopian Christian Church and orchestrated the destruction of the Aksumite kingdom in the late 10th century. Her followers razed churches and killed hundreds of Christian followers. Gudit's origins have been traced to the kingdoms in the country's southern region, specifically to DAMOT. It is believed that she was an AGAW speaker from the southwest whose reign either ushered in or influenced the rise of the ZAGWE DYNASTY (c. 12th century), who, like her, were originally Agaw speakers. She may also have been associated with the BETA ISRAEL (Falasha), since rumors persist that she was the daughter of their leader, Gideon.

Following the destruction of AKSUM, Queen Gudit maintained a 40-year rule over a region historians believe may actually have been Aksum. Islamic texts have reported how after claiming the throne, her co-ruler, known only by the title of Habani, was forced into exile in Shoa, where he died circa 970. Other sources that mention the queen include a letter sent by the last Aksumite king to church officials in Alexandria, EGYPT, that pleaded in vain for their intercession.

See also: MONOPHYSITE (Vol. I); QUEENS AND QUEEN MOTHERS (Vol. II); SHOA (Vols. III, IV).

Further reading: Richard Pankhurst, *The Ethiopians: A History* (Malden, Mass.: Blackwell Publishers, 2001).

Guinea Modern-day country on the Atlantic coast of West Africa that is some 95,000 square miles (246,100 sq km) in size and is bordered by GUINEA-BISSAU and SENE-GAL to the north, Republic of MALI to the north and east, IVORY COAST to the east, LIBERIA and SIERRA LEONE to the southwest, and the Atlantic Ocean to the west. The name was also used to describe the coast of West Africa south of the western SAHARA DESERT. Guinea once included what European traders labeled the Gold Coast (present-day GHANA).

The name *Guinea* is possibly derived from a Berber word meaning "land of the blacks."

Metal objects, especially IRON pieces from perhaps as early as 200 BCE have been found throughout Guinea, but it was GOLD that became the region's most valuable product, especially with the development of TRANS-SAHARAN TRADE ROUTES. Many peoples have dwelled within Guinea's

boundaries, the largest groups being the MANDE-speaking MANDINKA and SUSU and the Fulfulde-speaking FULANI.

Geography and Peoples Lower Guinea makes up the alluvial coastal plain that borders the Atlantic Ocean from present-day Ivory Coast, across Ghana, TOGO, and the Republic of BENIN to NIGERIA. Its earliest inhabitants were reportedly the Baga and the Nalu peoples, who were later displaced by the Susu and the Mandinka. The forest region, nearest to the Sierra Leone and Liberia borders, was inhabited by the Kpelle (Grerz), the Loma (Toma), and the Kissi peoples, who lived in relatively small villages. The forested Guinea highlands, which peak at the Nimba Range, are approximately 5,780 feet (1,752 m) above sea level. The Niger River originates in this dense forest, where the region's heaviest rainfall occurs. Archaeologists believe that yams, oil palms, and other crops were cultivated in the southeast part of the highlands by 100 BCE. Rice was grown in the swampy areas; elsewhere, kola nuts, mangos, and COFFEE were grown.

Rising some 3,000 feet (914 m) above the coastal plains at the headwaters of the GAMBIA RIVER, the mountainous FOUTA DJALLON region of Middle Guinea became prominent during the 15th and 16th centuries. Although the Fulani appear to have been present in this region from an early date, by at least the 15th century they were joined by additional Fulani migrants, many of whom were converts to ISLAM from Senegal. In the 18th century the Fulani developed what has been described as a theocratic state steeped in Islamic RELIGION and culture.

Upper Guinea, or the northeastern plains, was largely inhabited by the Mandinka. This region's characteristic grasslands supported a number of income-producing trees such as the baobab and the shea. The central area of Upper Guinea gives strong evidence of millet cultivation as early as 1000 BCE. To ensure successful harvests, many regional farmers created ancestral stone figures in human and animal likenesses. These figures, known as *nomoli*, were sometimes made of steatite or granite and were associated with fertility rites. They have been recovered by archaeologists in open fields and at sites that may have once been family or community shrines.

Archaeologists have also been able to create a link between early forms of metallurgy and the growth of Guinea's early city-states. Iron-smelting appears to have been actively done from at least 200 BCE to create a wide number of tools and perhaps some ritual objects.

Political Developments Three gold-trading empires developed in the West African savanna and controlled much of Guinea: Ghana, Mali, and Songhai. The GHANA EMPIRE (c. 900–1240) dominated the region between the third and 11th centuries. It was succeeded by the MALI EMPIRE (c. 1235–1400), whose most prominent CITY-STATE in the northeast region was NIANI. A major trading center situated along a tributary of the Niger River, Niani engaged in the gold, salt, and kola nut trade.

The SONGHAI Empire (c. 1375–1591) was the third prominent kingdom that arose in the region.

By the 15th century word of Guinea's gold had attracted Portuguese traders. Their caravels—sturdy, oceangoing ships with high sterns and broad bows—enabled the Portuguese to overcome the complex navigational problems associated with the west coast of Africa, and they soon made contact with groups of the interior regions. The Portuguese found Guinea's rich resources and location highly advantageous to trade, and in the 16th century the region supplied them with many captives. In later centuries the French, English, and Dutch also participated in trade in the area.

See also: Guinea (Vols. I, III, IV, V); KINGDOMS AND EMPIRES OF THE LOWER GUINEA COAST (Vol. II); KINGDOMS AND EMPIRES OF THE WEST AFRICAN SAVANNA (Vol. II); KISSI (Vol. III); NIGER RIVER (Vol. I); PORTUGAL AND AFRICA (Vols. III, IV, V); SLAVERY (Vols. I, III. IV).

Further reading: George E. Brooks, Landlords and Strangers: Ecology, Society, and Trade in Western Africa, 1000–1630 (Boulder, Colo.: Westview Press, 1993).

Guinea-Bissau Small, tropical West African country, some 14,100 square miles (36,500 sq km) in size, that is made up mostly of a coastal plain that rises to the savanna in the interior. It shares borders with SENEGAL to the north and GUINEA to the east and south, while its western border fronts on the Atlantic Ocean.

A Growing trade, which evolved out of the expanding coastal farming population and the demand for salt in the interior, led to increased interaction with the wider

world by the 13th century. One specific impetus was the break-up of the GHANA EMPIRE, which led to mass migrations from the interior to the coast. In the mid-1200s, under the influence of the expanding MALI EMPIRE, the kingdom of GABU was founded. Mali's control of Gabu helped it to establish control over the trade routes run by DYULA traders from the interior to the coast. These trade routes thus linked the people of Guinea-Bissau via the western SUDAN and the TRANS-SAHARAN TRADE ROUTES to the Mediterranean and to EGYPT, the Middle East, and beyond. In addition to facilitating the exchange of goods, trade also helped facilitate the introduction of new ideas, including ISLAM.

Guinea-Bissau had thus been in contact with the wider world via land routes for several centuries before the arrival of the Portuguese in the middle of the 15th century. Beginning in the 1440s, the Portuguese began to trade with Guinea-Bissau, opening up sea-borne trade. The Portuguese MERCHANTS were particularly interested in securing slave labor for the development of the CAPE VERDE ISLANDS, where they had established colonies. They also sought GOLD, IVORY, and pepper. Later they also sought skilled CRAFTSPEOPLE to develop a weaving and dyeing industry to take advantage of the COTTON and indigo that they were growing on the islands' plantations. On the mainland, a Luso-African population known as lançados emerged who facilitated trade between the Portuguese and the local population. The Portuguese did not establish trading posts as such until as late as 1600, when they began to face competition from other European powers.

See also: GUINEA-BISSAU (Vols. I, III, IV, V); PORTUGAL AND AFRICA (Vols. III, IV, V).

H

hajj (hadjdj, hadj) Pilgrimage to the holy city of MECCA located in present-day Saudi Arabia. The hajj is the fifth of the five pillars, or fundamental duties, of ISLAM; every believer, both male and female, who is physically and financially able is expected to make the hajj at least once in his or her lifetime. The leaders of the Muslim kingdoms in SUB-SAHARAN AFRICA were known to take this religious duty seriously. Mansa MUSA (d. 1332), who ruled the MALI EMPIRE from 1307 to 1332, undertook a famous hajj to Mecca in 1324 that had the further effect of bringing the wealth of Mali to the attention of the Muslim world. Similarly, Askia MUHAMMAD TOURÉ (r. 1493–1528), ruler of the SONGHAI Empire, made the hajj in 1495, two years after he ascended the throne.

The pilgrimage to Mecca—the city where the QURAN, the holy book of Islam, was revealed to the prophet Muhammad (570–632)—serves as a unifying force in the Muslim world. Rich and poor, ruler and ruled are expected to perform this holy ritual. The hajj begins on the seventh day of *Dhu al-Huijjah*, the last month of the Islamic year, and ends on the 12th day. According to tradition, the prophet Muhammad himself established the rituals the pilgrims follow.

The first part of the ritual begins when the pilgrim, or *hajjiyy*, is 6 miles (10 m) outside of Mecca. At this point, the pilgrim enters a state of holiness known as *ihram* and puts on an *ihram* garment made of two pieces of seamless white cloth, which will be worn for the rest of the journey. Until the second part of the ritual, pilgrims may not cut their hair or nails and must refrain from sexual activity and any impurity.

Upon entering Mecca, the pilgrims walk around the shrine in the Great Mosque, known as Kabah, seven

times, and then, going inside, proceed to the Black Stone, which they must kiss or touch. The rituals commemorate Ibrahim and his son Ismail's rebuilding of a shrine first erected at the site by Adam, the scriptural father of the human race. (This story suggests the likelihood that the Kabah antedates Islam as a site of pilgrimage.) The pilgrims then bend down to pray in the direction of the Magam Ibrahim and the Kabah, after which they run seven times between two small hills, Mount Safa and Mount Marwah.

When Muslims pray, it is toward the Kabah that they turn. In 622 Muhammad fled from Mecca to Medina in present-day Saudi Arabia to escape persecution. Muslims date the start of the Muslim era from this event, called the *hegira* (ARABIC for "flight"). Muslim dates are often preceded by the initials AH, which stand for *Anno Hegirae*, Latin for "In the year of the Hegira." Muhammad died, for example, in AH 10, or 632 CE.

When Muhammad returned from Medina and captured Mecca in 628, he had the pagan idols in the building surrounding the Kabah destroyed. The building has been a major site of Muslim piety ever since.

The second phase of the ritual begins on the eighth day of the month and ends on the 12th day. During this



Making the hajj, or pilgrimage to Mecca, located in modern Saudi Arabia, is an important duty of every observant Muslim. Pilgrims on the annual Grand Caravan from Cairo to Mecca, shown here in a woodcut from 1779, often numbered in the thousands. @ Hulton-Deutsch Collection/Corbis

period, the pilgrims visit the shrines of Jabar ar-Rahmah, Mina, and Muzadalifah outside Mecca. On the eighth day they pass through Mina and Muzadalifah and end their day ascending the mountain named Jabar ar-Rahmah. On the ninth day, the pilgrims spend the day in prayer, performing the ritual of wuquuf, or "standing"; then they go to Muzadalifah and stay the night. On the 10th day, the pilgrims return to Mina, where they gather stones to be used in a later ritual. They sacrifice an animal to commemorate Ibrahim's sacrifice. The pilgrims' heads may then be shaved. They then throw seven stones they have gathered at the pillars (called Jamarat) of Mina, symbolically reenacting Ismail's stoning of the devil. Once these rituals have been performed, the hajj is officially over. At this point the pilgrims usually shave their heads, and then they return to Mecca, where they will once again circle the Kabah before returning home. A muslim who does the hajj is entitled forever after to add the title *al-hajj* to his name.

Further reading: F. E. Peters, *The Hajj* (Princeton, N.J.: Princeton University Press, 1994).

Hambarketolo City located in the upper Niger Delta in a region located in what is the present-day Republic of MALI. Based on archaeological evidence, historians believe that Hambarketolo was part of a 100-acre (40.5-hectare) town complex that included JENNE-JENO. Both of these sites show that by the fifth century the towns had rather developed societies, used cemeteries, used a sophisticated system of AGRICULTURE, and traded with other cultures. Excavations have uncovered beads from Rome and COPPER and GOLD imported from distant mines. The region had access to major river channels and possessed excellent soil for growing rice.

The excavations at Hambarketolo and Jenne-Jeno are important. Findings from these sites revealed that complex social structures, urban settlements, and trading economies existed at an earlier date than previously thought. Before these discoveries, it was believed that the ARABS brought this type of social organization and trading to the the Sahel during the seventh and eighth centuries as TRANS-SAHARAN TRADE ROUTES developed.

See also: NIGER DELTA (Vols. I, IV, V).

Harer (Harar, Harrar) Capital of ADAL, a Muslim state in ETHIOPIA. The market town of Adal was originally established during the seventh century by Muslim Arab migrants. Located atop a plateau in the Chercher Mountains, Harer thrived as the capital of the state until 1577, when it was overthrown by Christian Ethiopians.

See also: ARAB COASTAL TRADE (Vols. I, II); HARER (Vol. III); ISLAM, INFLUENCE OF (Vols. II, III, IV, V).

Hausa States (Hausaland) Collectively, the seven true Hausa States (Hausa Bakwai) and the seven illegitimate Hausa States (Banza Bakwai), in what is now NIGE-RIA and NIGER. Hausa villages in the region can be traced back as far as the fifth and sixth centuries, although it was not until about the early 11th century that they came together in states ruled by semidivine kings. Hausa legends trace the origin of the kingdoms to Prince Bayajida of Baghdad, but scholars believe that these stories are an attempt on the part of the Hausa, after ISLAM began to filter into the region in the late 1300s, to align themselves with what they perceived to be the mainstream of history.

Each Hausa state played a specialized role based on need and location. RANO and KANO, the "chiefs of indigo," grew COTTON and produced fine CLOTH AND TEXTILES for export to other Hausa states and regions beyond Hausaland's borders. Kebbi, one of the lesser Hausa states, was the original seat of government. ZAZZAU, the "chief of slaves," supplied LABOR. KATSINA and DAURA were the "chiefs of the market" because they were important stops for the CARAVANS that brought salt from the Sahara as well as cloth, leather, and slave traders from the south. GOBIR was the "chief of war," protecting the Hausa States from both BORNU and the neighboring states of the GHANA EM-PIRE. Each of the Hausa cities was a walled city ruled by a king. A considerable rivalry existed among the states over land and control of trade routes, leaving them open to periodic attacks from KANEM-BORNU and SONGHAI.

According to Hausa oral history, Prince Bayajida journeyed from Baghdad (in what is now Iraq) to Bornu, near Lake Chad, at the request of its king. After a poor welcome, Prince Bayajida left Bornu and traveled west until he came upon a city ruled by Queen Daura. Prince Bayajida killed the snake that was terrorizing the city and then took Queen Daura as his bride. Daura bore him a son, Bawogari, whose six sons would become the chiefs of the first six Hausa states-Kano, Daura, Gobir, Zazzau, Katsina, and Rano. A son by another wife was the founder of the seventh Hausa state, BIRAM.

Islam came to Hausaland in the 1300s, but its progress was slow and mainly limited to the cities. Rural Hausa people maintained their traditional religion and their belief in a semidivine monarchy. However, in the 1450s, as a result of increasing desertification in northern Africa, large numbers of FULANI people began migrating into Hausa territory in search of land to support their cattle. Mostly Muslims, the Fulani set up Islamic schools throughout Hausaland and ultimately dominated their new territory. By the early 1800s all power was in their hands.

See also: AGADES (Vol. III); HAUSA (Vols. I, IV, V); HAUSA STATES (Vol. III); KEBBI (Vol. III); KINGDOMS AND EMPIRES (Vols. I, II, IV); KWARARAFA (Vol. III); ZAMFARA (Vol. III); ZARIA (Vol. III).

Hedareb See BEJA.

Henry the Navigator, Prince (1394-1460) Portuguese prince whose sponsorship of voyages of exploration began Europe's Age of Discovery and Portuguese expansion

Portuguese maritime exploration began in 1420 with voyages along the Atlantic coast of MOROCCO and continued, after 1441, with voyages along the West African coast as far south as SIERRA LEONE. Henry himself never set foot in West Africa or sailed on one of the many voyages he sponsored, but he bears the title "navigator" in honor of the developments in SHIPBUILDING, cartography, and navigation that took place during his lifetime. The third son of King John, Henry never assumed the throne, mostly because he never wanted to rule. His eldest brother, Duarte, became king in 1433 and ruled until 1438. The voyages that Henry sponsored are often seen as part of a grand scheme to outflank ISLAM, one of the major religious political forces of his day, by establishing contact with lands below Muslim North Africa and also by establishing direct contact with Asia.

Early Portugal and Africa Portugal, with its capital at Lisbon, is a small country along the Atlantic coast of the Iberian Peninsula, which it shares with Spain. Portugal became an independent monarchy in 1139.

Portuguese contact with Africa began early in its history. The region of the Iberian Peninsula that Portugal now occupies became Christian in the third and fourth centuries. In 406 it was captured by the Vandals, a Germanic people who were forced out in 416 by the Visigoths (another Germanic people) at the instigation of Rome. The Vandals fled to North Africa and established a short-lived Kingdom of the Vandals (428-534). When the Muslims invaded Spain in 711, Berber soldiers occupied central Portugal and Galicia to the north. The UMAYYAD dynasty under Abd ar-Rahman I (fl. 750-788) established its capital at Córboba in Spain in 756. By

1037, following rebellions by local lords against the Córboba caliphate, about three-quarters of the Iberian Peninsula, including Portugal, was divided into 10 constantly feuding emirates. By 1142, during the reign of Ali ibn Yusuf (1106-1142), most of the Iberian Peninsula had been annexed by the expansionist ALMORAVID dynasty of Morocco, and the union between Spain and Africa was consolidated. The Almoravids, however, were being pressured on two sides: in the Iberian Peninsula by a period of Christian reconquest that began at Saragossa in 1118 and in North Africa by the revolt of the ALMOHADS in 1125. In 1139 Alphonso I (c. 1109-1185) became the first king of Portugal, winning independence from the kingdom of León in 1139 and capturing the city of Lisbon from the Muslims in 1147. In the rest of Spain, however, Muslim domination persisted. Under ABU YAQUB YUSUF (r. 1163-1184) and his successor, Abu Yagub Yusuf al-Mansur (r. 1184-1199), Muslim Spain reached the height of its power. Muslim rule in Spain did not end until 1492, after a long period of conflict between Muslims and Christians.

The Development of Commercial Interests Acquiring direct control of trade was a major concern in the European nations of Prince Henry's day, since goods from the Far East usually passed through the hands of Muslim traders before reaching Western Europe. The famed Venetian trader, adventurer, and traveler Marco Polo (c. 1254–1324) had already traveled overland to China and India between 1271 and 1295 by way of the caravan routes across Asia. In 1428 Henry read a copy of *Il Milione* (The million), known in English as *The Travels of Marco Polo*, that his brother Pedro had brought back from a trip across Europe. By that time he had already begun his sponsorship of African exploration.

Prince Henry and Africa Henry's personal contact with Africa began in 1415 when, as a young man, he became governor of the city of Ceuta in Morocco after he convinced his father, King John, to attack it as a way for him and his brothers, Pedro and Duarte, to win their spurs as knights. In 1419 he returned home, retired from court, and formed a small princely court of his own at Sagrès, at the southern tip of Portugal, attracting seafarers, shipbuilders, and instrument makers. In 1420 he became Grand Master of the Order of Christ, a secular papal order that had replaced the Knights Templar. Funds made available by the Order of Christ for the conversion of pagan lands provided Henry with the monies he used to finance his expeditions; for this reason, the sails of his ships always bore a red cross. Starting in 1420, Prince Henry began to sponsor voyages along the Atlantic coast of Morocco.

By 1434 voyages sponsored by Prince Henry had sailed past Cape Bojador on the Atlantic coast of Africa, a point beyond which it had once been thought no ship could ever sail. After 1438, looking for additional sources of funding for his voyages and basing his hopes on infor-

mation from the Muslims at Ceuta, Henry hoped to find a source of African GOLD. In 1441 one of his captains returned from West Africa with gold dust and captive Africans. By 1448 his ships had sailed as far south as the GAMBIA RIVER, and trade in the region had increased. Henry then ordered the building of Portugal's first trading outpost, the ARGUIN TRADING FORT, on Arguin Island off the coast of modern-day MAURITANIA. In 1450 the king of Portugal granted Henry the sole right to send ships and trade with the GUINEA coast. Despite this provision, so great was Henry's investment in his voyages that he died penniless.

See also: AGE OF DISCOVERY (Vol. II); CEUTA (Vol. III); PORTUGAL AND AFRICA (Vols. III, IV, V).

Herero Bantu-speaking ethnic group that settled in regions of present-day BOTSWANA, southern ANGOLA, and NAMIBIA. Subgroups of the Herero include the HIMBA, Tijimba, and Mbanderu. Their oral tradition indicates that the Herero originated in the Great Rift Valley in East Africa. Cattle-keeping nomads and hunter-gatherers at the time of their migration, the Herero are unique among the peoples of southern Africa in recognizing both patrilineal and matrilineal descent. The roles of chief and priest, however, descended only through the male line. Traditional Herero RELIGION was based on animism and the honoring of ancestors.

See also: Ancestor Worship (Vol. I); BANTU EXPANSION (Vols. I, II); HERERO (Vol. III, IV, V); PASTORALISM (Vol. I); RIFT VALLEY (Vol. I).

Hima (Bahima) Related to the TUTSI, the cattle-owning upper class in several Bantu-speaking states located in the southern part of present-day UGANDA. Originally the Hima's Nilotic ancestors were pastoralists who survived almost exclusively on the products of their cattle. However, between the 10th and 14th centuries, they slowly migrated south into the Great Lakes region and peacefully assumed political control of a number of widespread, agriculturally based, Bantu-speaking settlements.

The HINDA clan made up the ruling aristocracy of the Hima caste. By the end of the 15th century Hima groups had established several chiefdoms in the area that became known as the KITARA COMPLEX. Hima chiefs called *mugabes* maintained their power by collecting tributes from local sub-chiefs.

See also: PASTORALISM (Vol. I, IV).

Himba (Ovahimba) Bantu-speaking people who belong to the HERERO ethnic group. By the mid-16th century the Himba had migrated to the region known today as Kaokoland. in northwestern NAMIBIA.

The Himba are nomadic pastoralists who are dependent upon their cattle. They are a politically decentralized ethnic group that recognizes both patrilineal and matrilineal systems of kinship and descent. The RELIGION of the Himba centers around the god Nyadami (sometimes called Karunga or Huku). They believe that Nyadami is the creator of the world but does not interfere with human activities.

The Himba practice the divination of future or past events through the inspection of animal entrails.

The Herero believe in a spiritual force known as *makuru*, which leads the hierarchy of ancestors, who have the ability to make their presence felt in the lives of their descendants. Rituals revolving around sacred fire, which symbolizes the continuity between the dead (ancestors) and the living (descendants), are other important religious practices of the Himba.

See also: Ancestor Worship (Vol. I); BANTU EXPANSION (Vols. I, II); DIVINATION (Vol. I); KAOKOLAND (Vol. III); PASTORALISM (Vols. I, IV).

Hinda (Bahinda) Royal clan of the cattle-owning HIMA caste of East Africa. As early as the 14th century Hinda aristocrats monopolized political power in a number of loosely organized states of the East African interior. The origins of the Hinda clan, also known as the Bahinda, are unclear. Their oral tradition claims that they descended directly from Wamara, the last ruler of the CHWEZI DYNASTY. In the latter half of the 14th century, Chwezi kings ruled the KITARA COMPLEX and dominated the surrounding Bantu-speaking chiefdoms in what is now western UGANDA. By the beginning of the 15th century, however, the Chwezi dynasty had been overthrown by LUO-speaking pastoralists. For years, Hinda and Luo rulers vied for political supremacy of the Kitara region. However the diversity of the inhabitants made the region difficult to control, and it was not until about 1500, with the rise of the Luo state of BUNYORO, that the region coalesced into a centralized state.

The ruling BITO clan forced the Hinda to move to the south, where they came to control a number of Bantuspeaking agricultural states, including NKOLE, BURUNDI, KARAGWE, Kyamutwara, and Ihangiro. In some kingdoms, including Nkole and Burundi, Hinda were also known as TUTSI. Hinda aristocrats also formed states in the northwestern regions of what is now TANZANIA.

See also: BANTU LANGUAGES (Vol. I); BANTU EXPANSION (Vols. I, II); HAYA (Vol. III); PASTORALISM (Vols. I, IV).

Hombori Mountain range near TIMBUKTU in the south-eastern region of the present-day Republic of MALI; also the name of a city in the Hombori Mountains. The highest point in Mali is Hombori Tondo, which has an altitude of 3,789 feet (1,155 m). It is a rugged and sparse landscape that gradually slopes westward toward the Niger River valley. To the southeast, the highlands end in steep cliffs.

The Hombori Mountains are home to the DOGON people who moved there sometime between the 10th and 15th centuries to preserve their culture and traditions in the face of advancing Muslim invaders. The Dogon cut homes and burial caves out of the cliffs and also constructed small huts at the base of the cliffs using stone walls topped with straw roofs.

See also: NIGER RIVER (Vols. I, III).

Husuni Kubwa Palace Immense palace built in KILWA, an Islamic CITY-STATE on the East African coast, in present-day southern TANZANIA. At the time of its construction in the late 13th or early 14th century, the Husuni Kubwa Palace, with more than 100 rooms, was the largest single building in SUB-SAHARAN AFRICA.

Husuni Kubwa Palace was probably built around the time that the Kilwa throne was taken by the Shirazi Arab leader Abu al-Mawahib. At that time Kilwa was the most prosperous of the trading centers on the SWAHILI COAST, trading cloth and glass, and controlling the GOLD trade with SOFALA, farther south along the East African coast. The city's riches were reflected in the splendor of its palace, whose design served as a model for the later dwellings of notables in Kilwa.

The ARCHITECTURE of the building was of an Arabic style and reflected a change in building materials in the 13th century from coral and mortar to stone. The palace had extensive ARABIC inscriptions and displayed new architectural features, including columns, cupolas, ornamental bas-reliefs, semicylindrical vaults, and carved wooden doors. The rooms in the palace were long, narrow, and parallel and did not have much light, since they lacked windows on the courtyard. There was a space that was probably a pool, and the back corner of the palace had indoor toilets.

See also: ARAB COASTAL TRADE (Vols. I, II).

Hutu (Bahutu, Wahutu) Bantu-speaking agricultural people who live in RWANDA and BURUNDI. The Hutu first came to the Rwanda-Burundi area during the BANTU EXPANSION, which occurred mainly from about 500 BCE to 1000 CE. That they spoke Bantu indicates that they must have come from Central Africa. The Hutu, who were farmers, took over the land from the TWA, who were accomplished hunters and potters.

The Hutu's new land was temperate, with a year-round temperature of about 70° F (20° C) and above. Their settlements were mostly in the mountains near hills and fertile valleys that were good for growing crops. The only major drawback of this type of land was that rainfall was uncertain.

The Hutu worshiped clan deities, and their religious practices also included animism, the belief that natural phenomena have souls. The social and political structure of the Hutu was kinship-based. Large family clans were ruled by clan chiefs called *bahinza*. The Hutu formed small kingdoms around a hill or a group of neighboring hills. This system of government worked well for administering work and settling disputes at a local level.

Around 1400 the TUTSI moved south from the Nile River and invaded Hutu lands. A Nilotic-speaking people, the Tutsi were warriors and pastoralists who came in search of better grazing land for their cattle. The nonmilitant, agragian Hutu soon became vassals to the Tutsi

lords, a social organization that used the strengths of each group. The Hutu cared for the Tutsi's cattle and used the manure to fertilize their fields. Tutsi military might protected both Tutsi and Hutu villages. The two cultures gradually became integrated, with the Tutsi adopting the Bantu language of the Hutu. Some historians believe that the Tutsi also adopted the clan system of government from the Hutu; others, however, assert that the Tutsi brought this type of government with them and introduced it to the Hutu system. Regardless, the Hutu were ruled by a succession of mwamis, or Tutsi kings. The social order included HIMA and IRU castes, with the mostly Tutsi Hima caste being socially and politically superior and having wealth and high status. The Iru caste, on the other hand, made up mostly of Hutu and Twa people, was socially inferior. By the 15th century larger states began to emerge, some of which eventually grew to include more than 1 million subjects.

See also: HUTU (Vols. I, III, IV, V); MWAMI (Vol. III).

I

Ibibio Ethnic group located in present-day southeast NIGERIA. The Ibibio speak Efik-Ibibio, a language belonging to the Kwa branch of the Niger-Congo family of languages. Different subgroups of the Ibibio include the Ibibio proper, Efik, Enyong, Eket, Andonio-Ibeno, and Annang. The first written records of the Ibibio date from the 1800s, but it is certain that they were present in the area before that time. There is no strong, single tradition of origin among the Ibibio, but Efik oral tradition asserts that the original home of all Ibibio people was the Akwa Akpa, or the western bank of the Cross River; the Andoni-Ibeno claim to have migrated from ancestral homelands in CAMEROON.

The Ibibio believe in an earth deity named Ala, who is celebrated during the Ogbom ceremony, which is performed for eight weeks in the middle of the year. The ceremony is supposed to encourage fertile crops and childbirth.

The Ibibio are primarily agricultural people, cultivating traditional crops like yams, cocoyams, and cassava. They were also known as accomplished CRAFTSPEOPLE, sculptors, and wood carvers (especially for masks). Early Ibibio villages were ruled by village elders known as Ekpe Ndem Isong and the heads of extended family. Rich male members of the village could become members of the Ekpe society, which granted them social status and political power. Ekpe society members acted as messengers of

their ancestors (*ikan*) and enforced the decisions of village leaders. The highest rank of Ekpe society, *amama*, often controlled most of a village's wealth. Ibibio people have long honored their ancestors, particularly those who achieve high social status during their lives.

See also: IBIBIO (Vol. III).

Ibn Battuta (Shams ad-Din) (c. 1304–c. 1369) *Arab traveler and author of the* Rihlah, *an important historical record of the* Muslim world during his time

The *Rihlah*, which translates as "Travels" or "Journey," chronicles the visits Ibn Battuta made, over a period of 25 to 30 years, to almost every Muslim country of his time as well as to many adjacent non-Muslim territories. Describing his adventures and brushes with death, it also includes details about the social, cultural, and political life of the places he visited, including China, Sumatra, Ceylon, Arabia, Syria, EGYPT, East Africa, and TIMBUKTU. Adhering to a self-imposed rule never to travel the same route twice, Ibn Battuta covered approximately 75,000 miles (120,700 km) by land and sea.

Abu Abdullah Ibn Battuta, also known as Shams ad-Din, was born in Tangier, in present-day MOROCCO. His well-educated family included several Muslim judges, and Ibn Battuta received a traditional juristic and literary education in his native town of Tangier. He left there in 1325, at the age of 21, to make his pilgrimage to MECCA and continue his studies there.

Instead of pursuing a career in the law, however, Ibn Battuta decided to see as many parts of the Muslim world as possible. Unlike his contemporaries, who traveled for such practical reasons as trade, pilgrimage, and education, Ibn Battuta traveled for the pleasure of seeing new places, learning about new countries, and meeting new people. He made a living from his scholarly status and later from his increasing fame as a traveler. Thanks to the generosity of the kings, sultans, and princes he met on his travels, at times he lived surrounded by luxury. On more than one occasion, however, he lost everything he owned and had to survive on almost nothing until he could regain the favor of another ruler.

Toward the end of his travels, Ibn Battuta befriended Sultan Muhammad, the ruler of Delhi, who appointed him the *qadi*, or judge, of that city. He held the post for several years before finally returning to his native Morocco in 1353. Toward the end of that year, he dictated his reminiscences at the sultan's request. Ibn Battuta's story was introduced to the Western world in 1829 with a translation of an abridged text of the *Rihlah*.

Further Reading: Noel King, *Ibn Battuta in Black Africa* (Princeton, N.J.: Marcus Weiner Publishers, 1994).

al-Idrisi (Abu Abdallah Muhammad ibn Muhammad ibn Abdallah ibn Idris al-Qurtubi al-Hasani) (c. 1100–1165) Arab geographer, cartographer, and author of the most important geographical text written in the 12th century

Al-Idrisi was born in Sabtah (present-day Ceuta), MOROCCO, to an aristocratic family that traced its ancestry to the prophet Muhammad. He was educated in Córdoba, in al-ANDALUS (Muslim Spain), and traveled throughout Europe, England, and the Mediterranean. About 1145 al-Idrisi moved to Palermo at the invitation of Roger II of Sicily, himself an amateur geographer. It is believed that al-Idrisi spent the rest of his life in Sicily, working first under the patronage of Roger II and then under that of Roger's son, William I. Among al-Idrisi's accomplishments were the making of a world map that divided the earth into seven horizontal climate zones and the construction of a planisphere made of silver and engraved with a detailed map of the world. His masterwork, though, was the Kitab nuzhat al-mushtaq, also known as Kita Rujar (The book of Roger). The study was published in 1154, shortly before the death of Roger II.

Al-Idrisi's text is a unique combination of Islamic and European scholarship and the results of al-Idrisi's own travels and research. The book offers the era's most comprehensive look at the geography of the world and is especially accomplished in the study of the Mediterranean and central North Africa. *Kitab nuzhat al-mushtaq* is striking in its detail, derived in part from al-Idrisi's interviews with travelers, sailors, and fellow cartographers. Some scholars fault al-Idrisi for his weak handling of known scientific data and for his less-than-accurate description of the geography of the Baltic area. Despite these critiques, the treatise, with its rich descriptions and dy-

namic prose, is considered a classic. The world map it contained was used hundreds of years later by Columbus.

In addition to his groundbreaking work in geography, al-Idrisi was interested in the natural sciences, studied medicinal plants, had a familiarity with several languages, and wrote poetry.

See also: ISLAM, INFLUENCE OF (Vol. II, III, IV, V); ISLAMIC CENTERS OF LEARNING (Vol. II).

Ifriqiya Early name for the region of the MAGHRIB that includes present-day LIBYA, TUNISIA, and ALGERIA south of the MEDITERRANEAN SEA. Muslims invaded the region in the seventh century, calling their newly conquered land Ifriqiya. Over the next centuries, various dynasties ruled Ifriqiya, including the Aghlabites, the FATIMIDS, and the Zeirids.

See also: ARABS (Vol. II); ISLAM, INFLUENCE OF (Vol. II).

Igala A people of present-day NIGERIA, related to the YORUBA who inhabit the left bank of the Niger River where it meets the BENUE RIVER. The Igala speak a Kwa dialect of the Niger-Congo family of languages.

Igala oral tradition tells of Ayagba, or Ajagba, an outsider of royal descent who was raised by a leopard and came to the city of Idah. Upon his arrival, he settled a heated dispute between two men and was immediately proclaimed the new *ata*, or king, of the region. Ayagba subsequently became the chief of the clan that would become the Igala.

The Igala probably separated from the Yoruba people who lived across the Niger River, to the west. They were an agricultural people who cultivated crops such as yams, maize, cassava, millet, and beans in the fertile triangular region of the Niger-Benue river confluence. Some traditions, though, link the Igala to the IGBO and the Jukun

Between the 12th and 14th centuries nine Igala settlements, known as the Igala Mela, moved toward greater economic and military unity as the kingdom of BENIN began to make advances into their territory. The Igala *ata*, or king, was considered divine and held absolute power over the kingdom. Traditionally the Igala also ruled over two other peoples, the Bassa Nge and the Bass Nkome, who are found by the Benue River. The Igala traded along the Niger and Benue rivers, exchanging items such as IVORY, BEADS AND JEWELRY, and textiles. They fought and lost a territorial war against Benin in 1516, then made attempts to expand into Lokoja, Idoma, and Igboland.

See also: DIVINE RULE (Vol. II); JUKUN (Vol. III); NIGER CONGO LANGUAGES (Vol. I); NIGER RIVER (Vol. I); ORAL TRADITION (Vol. I).

Igbo (Ibo) People living chiefly in the southeastern region of present-day NIGERIA who speak the Igbo language. Archaeological evidence indicates that traditional Igbo customs and traditions are more than 1,000 years old. Considered one of the largest stateless societies, the Igbo did not unite into a single kingdom as many of their neighbors did despite plenty of FOOD, a dense population, and substantial trade. Instead, they lived in small autonomous communities scattered over a wide geographical area. There were five main cultural groups: the Onitsha (northern), the Abakaliki (northeastern), the Cross River (eastern), the Owerri (southern), and the Ika (western). The Igbo language evolved into several distinct versions among these various Igbo communities, some of which were far apart from each other.

The Igbo were independent and democratic, with no centralized government and no dynasties of hereditary lineages. Except for the eastern Igbo, who tended to form larger units, usually referred to as clans, their largest political unit was the village group, a federation of several villages, encompassing on average about 5,000 people. Each village group shared a common market and meeting place. The leadership of each village group was entrusted to a village council made up of lineage heads, elders, and other influential and wealthy men. With no hereditary aristocracy, any Igbo man could become council leader through personal success. All Igbo men participated in important decisions that affected the village group. Decisions had to be unanimous, so even the young men in the village group were empowered politically. Women were not included in this political arena, although they played an essential role in the Igbo ECONOMY, growing much of the food and participating in the commercial life of the village.

Except for the northeastern groups, most Igbo lived in rain forest country. They were subsistence farmers, and there was a distinct gender-based division of LABOR in the fields, with the men in charge of yam cultivation, which was the Igbo's staple crop. The yam harvest was a time for great celebration. The women grew all the other crops, including cassava, taro, melon, okra, pumpkin, beans, and, after the Portuguese introduced it from the Americas, corn (maize). The Igbo also kept some livestock, which was a valued commodity that added to the owners' prestige in the community and was mostly for ritual use in sacrifices. Land was owned communally by groups of kinsmen and was made available to individuals for farming and building. An Igbo village consisted of a cluster of huts belonging to individual household units, usually of the same patrilineage.

Traditional Igbo religion included belief in a creator god, an earth goddess, and many other deities and spirits. Most Igbo religious practices revolved around ancestor worship. The Igbo believed that their ancestors could protect and help them with everyday life, and they relied on oracles and divination to receive messages from the spirit realm. But if their dead ancestors were angry, the Igbo believed that these restless spirits could cause tremendous trouble in the village. The Igbo had secret men's societies, which were called *mmo* among the northern Igbo. (Other Igbo groups had similar societies, but with different names.) The *mmo* conducted many rituals to appease these spirits and held elaborate funeral ceremonies to show their respect for their more recently departed kinsmen.

See also: IGBO (Vols. I, III, IV, V).

Ijebu The name of a people and their kingdom, found in southwest NIGERIA. The Ijebu are related to the YORUBA and, like other Yoruba people, are believed to have come from the central SUDAN in a series of migrations that began as early as 700. By the 16th century, when they first appear in written records, the Ijebu had for centuries dominated the trading routes between the ports of Lagos Lagoon and the area where Ibadan is now located. The Ijebu were renowned for their woven cloth, which they traded mostly with other Yoruba peoples.

The capital of the Ijebu kingdom was Ijebu-Ode, located between Benin City and Shagamu. Ijebu-Ode was the home of the *awujale*, the Ijebu spiritual and political leader. In the early 16th century a Portuguese sailor named Pereira described Ijebu-Ode as being "very large" and with "a great moat."

See also: ABEOKUTA (Vols. III, IV); IJEBU (Vol. III).

Ijo (Ijaw) Ethnic group found throughout the Niger River Delta region of NIGERIA. The Ijo speak a language that belongs to the Niger-Congo family of languages. The Ijo never formed a unified kingdom but rather settled in city-states, including BRASS (or NEMBE), BONNY, and Old Calabar. The Ijo occupied the forest around the Niger Delta but were widely respected for their mastery of the water. They were very capable boat handlers whose economy was based on fishing and some trade.

The original homeland of the Ijo people varies according to tradition. One claims that they are originally from Ogobiri and, hence, have always lived in the Niger Delta. Another tradition claims that they came from EGYPT. A third tradition, that of the Brass, claims that they migrated from kingdom of BENIN. According to the Brass tradition, a Benin king sent a group of soldiers on an expedition accompanied by the king's son. When the prince was killed, these soldiers were afraid to return and settled

in the delta. BRONZE objects found in the area support this claim

Ijo clans were governed by village assemblies known as the *amagula*, which were led by the oldest member of the village, called the *ama-okosowei*. A younger man known as the *ogulasowei*, or spokesman, usually carried out the decisions of the assembly. Each clan had a high priest, known as the *pere*, who conducted rituals honoring a local deity. Among the Ijo of the western and central delta, a single common ancestor often unified clans. In the east, clans were linked more by language and culture.

Out of small settlements, the Ijo developed a number of city-states, each led by a different king. By around 1500, when the first European written records of the area appear, these Ijo states were thriving and conducting trade among themselves. Shortly after making contact with Europeans, the Ijo began trading with them as well, exporting products from the Niger Delta, including palm oil, for manufactured goods.

See also: Calabar (Vol. III); Clan (Vol. I); IJO (Vol. III); NIGER-CONGO LANGUAGES (Vol. I); NIGER DELTA (Vols. I, IV, V); PALM OIL (Vols. III, IV).



This terra-cotta portrait head of an Ile-Ife king dates from between the 12th and the 14th centuries. It is 10 inches (26.7 cm) high. © Kimbell Art Museum/Corbis

Ilebo Town and river port in the central western region of present-day Democratic Republic of the CONGO, located near the junction of the Kasai and Sankura rivers. Prior to the year 1000 the region to the east of the Kasai was inhabited by the TWA people. Between around 1000 and 1500, however, people from the KUBA ethnic group began to migrate into the area from their previous homeland north of the Sankura River. Eventually the Kuba people absorbed the Twa population and transformed their numerous small villages into an empire of sorts that would flourish in the 17th century.

The Kuba economy around Ilebo was based on fishing and farming, with their major crops being maize and millet. Ilebo was also an important trading center for high-quality Kuba cloth, especially raffia cloth, which was greatly valued throughout Central Africa and even used as currency in some villages.

Ile-Ife (**Ife**) City in southwestern NIGERIA that is recognized as the oldest settlement of the YORUBA people. It is thought that Ile-Ife was established around 850. According to Yoruba tradition, Ile-Ife was founded by a legendary ancestor named ODUDUWA, who subjugated 13 nearby settlements and established a monarchy. Oduduwa's descendants would later leave the city to form Yoruba's six kingdoms—Ila, Ketu, Oyo, Owu, Popo, and Sabe—as well as the kingdom of BENIN.

By the 10th and 11th centuries Ile-Ife was a flourishing city with a lavish court for its ruler, who was known as the *oni*. In addition to his political leadership, the *oni* was also considered the spiritual leader of all the Yoruba. Although Benin and Oyo were more powerful cities, Ile-Ife was revered for its religious and cultural importance, especially its ART and sculpture. The artists of Ile-Ife were famous for their naturalistic terra-cotta sculptures of human heads, which were used to honor the *oni*, and are said to share traits with Nok sculpture, the work of a West African culture that flourished between 650 BCE and 200 CE. Ile-Ife was also renowned for its BRONZE castings, which were made using the LOST-WAX PROCESS, the same technique used by the ancient Greeks.

According to tradition, Benin's king was overthrown in a revolt and replaced by an Ile-Ife prince named Oranmiyan. Based on this story, a custom emerged whereby the king of Benin would be decapitated after death and buried in Ile-Ife in a sacred enclosure known as the *orun oba ado*. A head sculpted out of brass would be sent to Benin, where it would be placed on the altar of royal ancestors.

Ile-Ife reached the height of its power early in the 14th century, but by the 15th century Benin and Oyo had begun to assume much of the commercial and cultural influence that had previously been Ile-Ife's.

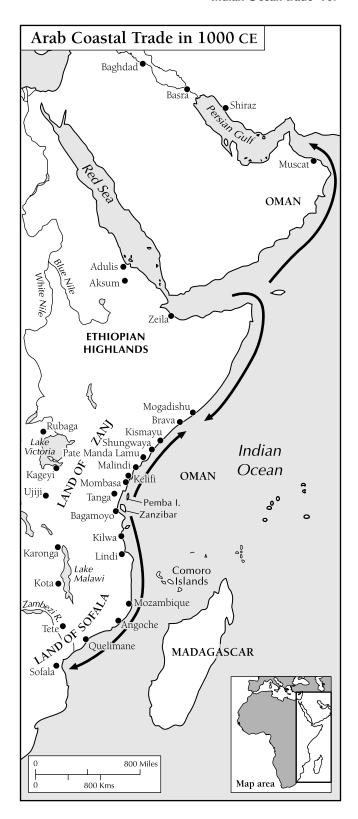
See also: Craftspeople (Vol. II); ile-ife (Vol. I); nok culture (Vol. I); old oyo (Vol. II); olorun (Vol. I); yorubaland (Vols. II, III).

Indian Ocean trade Goods have long been exchanged across the Indian Ocean, the large body of water that borders the East African coast south of SOMALIA. Trade on the Indian Ocean allowed contact between the African cities and faraway places like Arabia, southern Persia, and India, whose MERCHANTS sailed on wooden vessels known as dhows. Items of trade included exotic goods such as IVORY, rhinoceros horn, and tortoiseshell, and also more utilitarian goods like tools, glassware, and wheat.

Beginning about 700, Arab traders arrived on Africa's east coast south of present-day Somalia. They named the land the "Land of al-ZANJ" (*Zanj* was a name given to the region's black inhabitants). In the 10th century Arab traders also shipped GOLD from SOFALA in MOZAMBIQUE. Excavations conducted in the town of Manda, near LAMU, on the coast of KENYA, revealed that people living there in the ninth century were prosperous and heavily influenced by Persian culture. There may have also been an IRON-smelting industry in Manda.

Indian Ocean trade resulted in human migration. Between the second and 10th centuries Indonesians settled in MADAGASCAR and brought to Africa bananas and a canoe known as the ngalawa. Meanwhile some Arab traders founded communities on the African coast or on nearby islands, bringing ISLAM with them. At ZANZIBAR an inscription describing the construction of a mosque by Sheikh as-Sayyid Abu Imran Musa ibn al-Hasan ibn Muhammad indicates the establishment of a large Muslim settlement by the early 12th century. During this time the Muslim traders intermarried more readily with the local populations of the trade centers that dotted the coast. KISWAHILI became the trade language along the East African coast. Kiswahili is the maternal tongue of the Swahili, a loose association of East African coastal ethnic groups. Swahilized ARABS who lived on the coast from the Horn of Africa to MOZAMBIQUE used Kiswahili as the lingua franca for trade. This present-day, distinctly Bantu language reflects borrowed words from Arab regions, Persia (present-day Iran), India, and China.

Other trading posts along the Indian Ocean included Rhapta and MAFIA ISLAND, in present-day TANZANIA, and MOGADISHU, in present-day Somalia. By the 13th century Mogadishu competed for trading dominance with KILWA, which was located in southern Tanzania and ruled by the SHIRAZI ARABS, a powerful trading dynasty that controlled Zanzibar and PEMBA ISLAND.



See also: Arab Coastal Trade (Vol. II); Chinese Trade (Vol. II); Indonesian Colonists (Vol. III); Omani Sultanate (Vol. III); Swahili Coast (Vols. II, III, IV); Trade and Commerce (Vols. I, II, III, IV, V).

Indonesian colonists People who settled the island of MADAGASCAR, off the southern coast of East Africa, during the first millennium. Although linguistic evidence suggests that they may have arrived several centuries earlier, it is clear from archaeological evidence that Indonesian colonists had arrived in Madagascar by the 10th century, at the very latest. How and when they came to the island is still a topic of debate among historians and scholars.

According to one theory, the Indonesian colonists stopped in India, Arabia, and eastern Africa along the way, absorbing local customs and traditions from all of these places. This resulted in a mesh of Indian, Arabian, and African cultures that helped shape the development of Madagascar. Other historians account for this mixture of cultures with the theory that the Indonesian migrations were followed by separate migrations from other regions.

The language spoken by most of the inhabitants is MALAGASY, a member of the Malayo-Polynesian family of languages and related to the Maanyan language of Borneo. Malagasy contains many loan words from Sanskrit, ARABIC, and Bantu that linguists believe have been part of the language for a long time. Their presence may indicate contact with the speakers of these languages while taking a coastal route from India, along the Indian Ocean, and along Africa, on their voyage to the island. Other researchers posit a direct route from Indonesia. However, the Bantu elements may also have entered the language because of an earlier Bantu presence on the island, perhaps as early as 700. Arab and African influences after the 14th century may also account for the presence of Arabic words. Supporting the two-route theory is the fact that the people of the interior plateau exhibit many Indonesian genetic traits, whereas the coastal peoples have more African and Arab traits.

See also: BANANA (Vol. II).

iron The production of iron implements, mostly weapons and agricultural tools, significantly affected many aspects of African AGRICULTURE and trade, as well as its ART, culture, and history. The archaeological discovery of slag heaps, the remnants of iron production, indicates that during the first millennium CE, iron was being used along IVORY COAST as well as in Bahili in present-day CHAD and in Koulikoro in the modern-day Republic of MALI.

Iron swords and spears were used in West Africa from an early date. The SONINKE people, founders of ancient Ghana and the eventual GHANA EMPIRE, probably had the benefit of an advanced iron-making technology, giving them the superior weaponry they needed to seize better grazing lands from neighboring peoples. By the 13th century southern Africa had developed a prosperous trade in iron ore, with raw iron being shipped from so-

FALA to locations as far away as India, across the Indian Ocean. Higher-quality Portuguese iron implements began arriving in Africa by the 15th century, however, and the more sophisticated products quickly transformed not only the native Africa iron industry but also the balance of power among many kingdoms.

See also: IRON AGE (Vol. I); IRONWORKING (Vol. II).

ironworking Ironworking was introduced into Africa at various times, beginning, in ancient EGYPT and elsewhere, as early as the second millennium BCE. Opinions vary among scholars as to whether ironworking was learned from other cultures or whether African ironworking developed without outside influence. Archaeologists long held that the smelting of iron spread by a process of diffusion from a single point, probably in an area located in present-day Turkey. Recent research, however, based on differences in the slag heaps found in Europe and in Africa, indicates that smelting may have occurred independently in Africa.

Generally the ironworking process began with the mined iron ore being heated to temperatures of 1470° to 1650° F (800° to 900° C). The shape of the actual furnaces varied widely in design and shape. The Chewa of ZAMBIA and the SHONA of ZIMBABWE both used furnaces shaped like domes. In East and Central Africa, however, ironworking furnaces generally were made with shafts or with open hearths. Regardless of their shapes, the ironwork often was done near forested areas, since trees were needed to provide the necessary firewood and coal for the flames of the furnaces.

The iron produced frequently needed to be hardened, and this generally was done by means of a complex process of hammering the raw iron and heating it with charcoal. The iron that was produced could then be forged into tools, weapons, or even ornaments by BLACKSMITHS, who, because of the importance of their jobs, held a high place in many iron-producing societies.

See also: Bariba Metallurgy (Vol. II); NUMUW (Vol. II); NYAMAKALAW (Vol. II).

Iru (Bairu) Caste of agriculturalists in some states in the region west of Lake VICTORIA, in the southwestern part of present-day UGANDA. Mostly Bantu-speaking HUTU people, the members of the Iru caste were the subjects of the pastoralist HIMA caste in NKOLE society. Iru also served the cattle-owning royalty of BUNYORO-KITARA, the kingdom that dominated much of what is now Uganda, from the 16th century to the 19th centuries. Iru generally grew millet and lived in settlements of about 40 homesteads. In exchange for Iru services, Hima warriors defended the grazing land and protected Iru villages from attack by outsiders.

Islam Religion based on the teachings of the seventh-century Arab prophet Muhammad (570–632). Originating in Arabia, Islam soon spread throughout northern and SUB-SAHARAN AFRICA (as well as the Middle East and Asia).

Islamic Theology Islam, ARABIC for "submission to God," is one of the world's three major monotheistic religions. Muslims believe in a solitary, omnipotent God (in Arabic, *Allah*), who created and sustains the universe. Belief in more than one god is rejected. Allah's divinity does not extend to any person and, as a result, in Islamic theology Allah has no equal.

In Islamic belief, Allah plays four primary roles with respect to the universe and humankind: creator, sustainer, guide, and judge. As creator, Allah brought the world into being. As sustainer, Allah is obligated to maintain the world that he created. As guide, Allah teaches humanity proper moral and spiritual conduct. As judge, Allah will punish or reward individuals, communities, and nations on the basis of their actions.

According to Islamic thought, Allah created the universe as an act of mercy. Every element of this creation has been instilled with certain rules that govern its behavior. So while the universe is independent in that everything has its own inherent rules of conduct, it is not self-governing because the behavior has been set and limited by Allah. The universe, therefore, is harmonious and provides the ultimate proof of Allah and his oneness.

Violations in nature have occurred in the form of miracles. Allah, for example, saved Ibrahim from the fire, Noah from the flood, and Moses from the pharaoh. Islam recognizes these prophets and their miracles. However, Muhammad is considered to be the final and most perfect of the prophets. His miracle is the QURAN.

Although Muslims have developed sects that vary somewhat in their faith and practices, all Muslims adhere to certain central beliefs in addition to the belief in Allah. Most Muslims regard Muhammad as the last (and most perfect) of a line of prophets that includes Adam, Noah, Moses, and Jesus, among others. Muslims hold that God put humans—and especially Muslims—on earth in order to reform it. The struggle to do so, both individually and as a society, is known as JIHAD. Muslims stress the importance of FAMILY and fidelity in marriage, and consider it their duty to benefit humanity and improve human society. Muslims also believe in final judgment, a day when God will reward (through admission to the Garden, or Heaven) or punish (by consigning to Hell) individuals according to their deeds during life.

In order to keep central in their minds their obligation to serve Allah throughout their lives on earth, Muslims perform five duties, together known as the Pillars of Islam. A public profession of faith—using the words, "There is no God but Allah and Muhammad is his Prophet"—marks a Muslim's membership in the Islamic community. Every day Muslims say five prayers (known

as *salah*), intoned at different times of day and according to strict observation of ritual (e.g., facing MECCA). Muslims also have a duty to pay *ZAKAT* to help the poor. (Originally, *zakat* was a tax on the rich used not only to relieve poverty but also to support efforts to gain converts and to wage holy war.) The fourth duty of all Muslims is to fast during the daylight hours throughout Ramadan, the ninth lunar month of the Muslim calendar. (Anyone who cannot fast during Ramadan—due to illness, pregnancy, military service, or other unavoidable reasons—must do so for a month at the earliest opportunity.) The fifth duty is a pilgrimage (HAJJ) to Mecca, which must be completed at least once in the lifetime of each Muslim.

Muhammad, a rich merchant in Mecca (in modern-day Saudi Arabia), believed himself to be chosen by Allah (God) as the Arab prophet of a new religion. Muhammad received revelation of Allah's word through the angel Gabriel. He began preaching in 610 but was scorned and ridiculed by Meccans. In 622 he left for Yathrib (later MEDINA, Saudi Arabia), where he was accepted as a prophet. The year 622 marks the beginning of the Muslim calendar. Islam rapidly attracted converts among Arab peoples. Growing in numbers, Muslims declared war against Mecca, conquering the city in 630. By the time Muhammad died two years later, he had built the foundations for a long-lasting Islamic Arab kingdom.

History of Islam Within a few centuries after Muhammad's death, Islam had spread throughout North Africa, as well as sub-Saharan Africa, MADAGASCAR, and Asia. This expansion, which took place from the seventh through the 11th centuries, resulted primarily from three factors: Arab military conquests, the migration of Arab traders, and Sufi missionary work.

From the seventh to the 10th centuries Muslims from Arabia invaded and conquered lands throughout North Africa. The first Arab invaders conducted military campaigns from a base in EGYPT from 642 to 669. The first Islamic dynasty, the UMAYYADS (661–750), operating from their capital city of Damascus, later recognized the strategic importance of using the Syrian army to establish a Mediterranean presence. The Umayyads established a base in TUNISIA in 670 and launched many military expeditions from there. In 682, after establishing an alliance with Kusayla, the Berber leader in ALGERIA and a convert from CHRISTIANITY to Islam, the Umayyads conquered MOROCCO, where ARABS would remain in power for 150

years. By 711 the Umayyads controlled the MAGHRIB (present-day Morocco, Algeria, Tunisia, and LIBYA), establishing a new province they called IFRIQIYA.

By the middle of the eighth century Arabic Muslims had created a powerful empire that spread as far west as the Atlantic Ocean and into Morocco, MAURITANIA, and SENEGAL. In conquering African lands, the Muslim empire won many converts from both Christianity and indigenous religions, forcing both Islam and the Arabic language upon the vanquished. Arab Muslims treated these African converts to Islam poorly, imposing heavy taxes on all and enslaving some. Oppressed, the BERBERS eventually rebelled against Arab rule—but never against Islam. Around 740, Kharijites, an egalitarian sect of Muslims that believed that good works, rather than faith alone, defined Islamic life, led a revolt against the Arabs in the Maghrib. The Kharijites founded a number of short-lived Muslim tribal kingdoms before the Abbasids (750–1258), a second dynasty that succeeded the Umayyads, reestablished authority over Ifriqiya. West of Ifriqiya, the central Maghrib was ruled by the KHARIJITE Rustumid imams from 761 until the early 10th century.

The Spread of Islam throughout Africa In 909 FATIMIDS, leaders of a sect of Muslims called the Ismaili Shiites, conquered most of North Africa, imposing Shiite rule on Egypt and the Maghrib. The Muslim warrior SALADIN (c. 1137–1193), who deposed the Fatimid caliphs and founded the Ayyubid dynasty, in 1171, restored the supremacy of the more orthodox Sunni Islam throughout North Africa.

Beyond geographical and political conquest, another factor that helped spread Islamic influence through Africa was the spice trade. The Middle East had long been an important location along the trade routes from Africa to Asia. With the rapid spread of Islam, Muslims eventually controlled the spice trade. Breaking from the previous tradition of buying spices from local MERCHANTS and selling them nearby, Muslim traders eliminated the intermediaries by traveling the whole trade routes themselves. While traveling these routes, Muslim traders also spread the word of God as heard by Muhammad.

In East Africa, traders (as well as settlers and missionaries) from the Arabian Peninsula won many converts. Arab merchants also married into African families and began converting communities from within. In West Africa, Berber traders from the Maghrib, after converting to Islam, spread the religion south along the trade routes of the SENEGAL RIVER and the Niger River. By the beginning of the 11th century they were joined by the SONINKE people of Mauritania, who themselves had converted to Islam and then carried the word farther south and east.

The third influence that helped spread Islam was the movement of Sufi missionaries after the 12th century. The Sufis—Muslim mystics—won many converts to Islam as they moved westward across North Africa and

later through sub-Saharan Africa. Since SUFISM tolerated the preservation of local religious customs and beliefs alongside the adoption of Islam, the Sufi vision of Islam seemed less threatening than that of Arab invaders. As a result Sufism spread quickly, and Africans, especially in the countryside, came to revere Sufi holy men, bowing to their moral authority and wise judgment.

The spread of Islam through military force, trade, and missionaries had a greater impact on North Africa than anywhere else on the continent. By the mid-11th century the Maghrib had been ruled by Muslims—either Arabs or Egypt's Fatimid dynasty—for 350 years, and the majority of indigenous North Africans had adopted this new faith. Islam became even more entrenched in North Africa with the rise of two major Muslim dynasties that ruled over a unified Maghrib from the 11th to the 13th century: the ALMORAVIDS (c. 1060–1147) and the ALMOHADS (c. 1147–c. 1271).

A militant Islamic movement, the Almoravids arose from the Saharan Muslims in Mauritania around 1035. The cause of religious reform helped unify the disparate groups. By 1042 Almoravids had launched a jihad against heretics and nonbelievers. The Almoravids invaded Morocco in 1056, founded Marrakech as their capital in 1062, crushed the Ghana Empire by 1076, and established an Islamic empire that stretched from Mauritania to Algiers by 1082. Conquests north, east, and south enabled the Almoravids to gain control of the GOLD trade throughout the region and to force Islam upon its neighbors. By 1110 the Almoravids ruled all of al-Andalus (Muslim Spain) as well. After gaining power the Almoravids set up a political state that strictly applied the principles of Islam in all judicial and ethical matters.

Yet the narrow and restrictive rule of these applications of Islamic law gave rise to revolutionary movements. The Almohads, Islamic reformers who stressed the unity of God and urged a return to the Quran and the traditions of the prophet Muhammad, began organizing in the Atlas Mountains around 1120. Within five years Almohads had begun attacking Moroccan cities under Almoravid control. Between 1140 and 1158, the Almohads wrested all power from the Almoravids and conquered Morocco and all of North Africa west of Egypt. Muslim Spain, too, had fallen under their rule by 1172.

The Almohad dynasty ultimately broke up into factions. By 1269 the Almohads had been ousted from Marrakech, ending the rule of a united Maghrib by a Muslim dynasty. The Maghrib was divided into three separate Muslim states ruled by Berbers: the MARINIDS in Morocco; the Hafsid in Tunisia, eastern Algeria, and Tripolitania; and the Zayyanids in western Algeria. Under these Muslim rulers, who no longer imposed a single dogma on the people, Islamic culture and religion flourished. The rulers erected new mosques and colleges in their capital cities, which quickly became renowned as places to study Islam.

Muslims have long emphasized the importance of education. Universities in both Africa and the Middle East, originally founded as places to study Islam and train religious leaders, soon became centers for the study of literature, philosophy, mathematics, MEDICINE, and SCIENCE as well. Al-AZHAR, for example, founded in CAIRO during the 10th century by the Fatimid dynasty, is still one of the most important centers for Islamic studies in the world.

Today, Muslims still make up the vast majority of Arabic-speaking people in North Africa, from Mauritania to Sudan. Islam remains the primary religion of the peoples of GUINEA, SENEGAL, The GAMBIA, Mauritania, Morocco, Republic of MALI, Algeria, Tunisia, NIGER, Libya, Egypt, Republic of the Sudan, DJIBOUTI, SOMALIA, and the island of ZANZIBAR. In addition, large populations of Muslims reside in GHANA, NIGERIA, CHAD, ERITREA, ETHIOPIA, and Tanzania.

See also: ISLAM, INFLUENCE OF (Vols. II, III, IV, V); ISLAMIC CENTERS OF LEARNING (Vol. II).

Further reading: John L. Esposito, ed., The Oxford History of Islam (New York: Oxford University Press, 2000).

Islam, influence of ISLAM held great political, religious, and social prestige in Africa from the seventh through the 15th centuries. After the death of the prophet Muhammad in 632, Islam became highly influential in Africa. The traditions, or Sunna, of the prophet formed the cornerstone of Islam, governing worship, the law, education, and the promotion of a worldwide Islamic community. The mission to spread the truth of Islam began in the seventh century, the century of the hijira, or flight from Mecca, by Muhammad. Dar al-Islam, or Islamic expansion, became a holy obligation and the religion spread from Arabia to the Atlantic coast of MOROCCO and Spain.

Arab trading communities gathered significant knowledge about the interior regions of Africa. In the territories where the message of Islam was carried, Arab proselytizers encountered ethnic groups with deeply entrenched traditional beliefs as well as others who were Christians or Jews. The primary reasons given for the widespread appeal of Islam included its simple teachings, identification with the ruling class, and relief from forced tribute in exchange for the less burdensome taxation levied by Islam conquerors. Non-Muslims were forced to pay a djizya, or poll tax, which built the newly installed Islamic state treasury. This in turn supported those carrying the word of Islam.

Egypt and Nubia In 642 Egypt became the first African country to convert to Islam. Egypt may have been especially susceptible to conversion because the rule of the Byzantine Empire in Africa was oppressive and corrupt. The ARABS established the capital city of CAIRO near the ruins of the ancient city of Memphis, although not without some resistance from the departing Byzantine government. The resulting influx of Arabic Bedouins into the region led to intermarriage and the dominance of ARA-BIC culture and language. However, small groups of Coptic Christians and Jews have been able to retain their religious practices up to modern times.

Islam spread from the north into Nubia where, in the eighth century, nomadic Arabs settled between the Nile Valley and the shores of the Red Sea. Attempts to conquer Nubia were militarily rebuffed. The bakt, or treaty, of 652 stabilized social and trade relations between Islamic Egypt and the Nubian regions of Noba (Nobatia), Makurra (Makouria), and ALWA (Alodia), collectively known as Christian NUBIA. In the neighboring BEJA region, a stronghold of traditional religion, intermarriage among Arab and Beja ruling families created powerful lineage networks known as the hadariba and ababda. Most Beja converted to Islam by the 14th century but maintained their traditional practices as well.

North Africa In the MAGHRIB Arabs met renewed resistance from the Byzantine forces as well as the BERBERS. They entered into extended battles, defeating the Byzantine navy and combating various Berber groups, such as the Jarawa, led by legendary DAHIA AL-KAHINA (575-702). Some Berber peoples along the coast openly adopted Islam but reverted to their original religion many times—a recurring theme in Africa. To solidify the religion among the Berber population, imprisoned young NOBLES were reportedly freed and encouraged to embrace Islam and join the Arab army. By the eighth century Islam and Arabic culture was widespread. This Islamized Berber army was reportedly responsible for the Arab conquest of Spain in 711.

However, even when the tenets of Islam were observed, Arab domination did not necessarily follow. The Islamized Berbers in regions including IFRIQIYA and Morocco cultivated KHARIJITE doctrines, which, although Islamic, espoused democracy along with puritanical and fundamentalist practices. The Berber belief in frugality gave religious authority to their opposition to the luxury of the Arabic overlords. By the 10th century the Islamic FATIMIDS had destroyed many of the Kharijite states and established an empire in Egypt.

Sub-Saharan Africa At approximately the same time, Islam spread to regions south of the Sahara. Longdistance trade forged commercial contacts between the MERCHANTS of the north and the rulers of kingdoms, TOWNS AND CITIES of the SUDAN and West Africa. After initial exposure to Islam, Africans from these regions often transmitted the teachings of Islam to members of their population. The primary converts at these early urban sites were members of the royal hierarchy as well as traders exposed to the outside world. Other converts were attracted by Islamic rites that seemed similar to their own religious practice, such as belief in divination, use of charms and amulets, and praying to bring rain.

112 Islamic centers of learning

The coexistence of Islam with traditional African religion occurred in the ancient GHANA EMPIRE and its successor empires of Mali and SONGHAI. It was long thought that the Almoravid conquest in 1076 resulted in Ghana's forced adoption of Islam. However some historians now suggest that Islam was introduced through a social alliance rather than conquest and even then only to the Ghanaian ruler and not the entire population. This view is based on Ghana's long-standing trade contacts with North Africa and the fact that they were among the first to establish separate quarters for Islamic merchants in their city. It is also believed that the Islam first brought to the Ghana Empire was of the Kharijite type established centuries earlier in the Maghrib. However, these theories throw largescale migration and resistance by groups of SONINKE into question. It is known that the Soninke who embraced Islam were largely from the merchant class known as the Wangara (or DYULA). They spread the religion further into the Sudanic savanna regions by establishing commercial networks in the Sahel and tropical forest regions.

In the MALI EMPIRE, Islam was first practiced among the rulers who descended from SUNDIATA (d. 1255) during the 13th century. Sundiata's son Mansa ULI (d. 1270) was the first known member to have journeyed to MECCA and established the pilgrimage as a yearly tradition. The building of mosques and schools proliferated under the rule of Mansa MUSA I (r. c. 1307-1337) and Mansa SULAY-MAN (r. c. 1341–1360). Returning from his HAJJ (pilgrimage) to Mecca in 1324-25, Mansa Musa I visited al-AZHAR University in Cairo to convince Islamic clerics to join him in instituting the new Sankore University of TIMBUKTU. As a result, the region generated Islamic religious leaders known as the Torodbe. Another group to embrace the religion included the Hausa, who became actively involved in commercial trade and, along with the Dyula, carried Islam west, to the Gold Coast regions.

However not all African kingdoms south of the Sahara embraced Islam. From the lower SENEGAL region to Lake Chad, and particularly among the BAMBARA of Mali and the MOSSI STATES situated near the Niger bend, resistance was strong. After the Mossi, centered in what is now BURKINA FASO, began to expand, they incurred the wrath of Askia MUHAMMAD TOURÉ (1493–1528). A devout Muslim, Touré made annual pilgrimages to Mecca and used Islam as a unifying force in his vast kingdom. Already angered by the refusal of the Mossi to convert, in 1497 he launched an unsuccessful JIHAD, or holy war. The Mossi, however, maintained their traditional practices until the 17th century.

See also: Almoravids (Vol. II); Architecture (Vols. II, III, IV, V); Christianity (Vols. I, II); Gold Trade (Vol. II); Islam, Influence of (Vols. III, IV, V).

Further reading: Ali A. Mazuri, *The Africans: A Triple Heritage* (Boston: Little, Brown, 1986); Kevin Shillington, *History of Africa* (New York: St. Martin's Press, 1995).

Islamic centers of learning While Europe was emerging from its Dark Ages (c. 400-1000), Muslim culture and scholarship were rising toward their height. The major centers of learning in the Islamic world were at Baghdad in Iraq, CAIRO in EGYPT, and at Córdoba and Toledo in Spain. The Moorish kingdom of al-ANDALUS ruled large territories within the Iberian Peninsula from 711 to about 1492. (Moor is from the Latin word Maurus, meaning "inhabitant of Mauritania" or "Moroccan.") There are scholars who believe that the European Renaissance of the 14th-16th centuries had its roots in the Moorish renaissance in Spain. Islamic scholars in Spain and the Middle East made significant contributions to astronomy, MEDICINE, mathematics, and other secular fields. Islamic scholars in West Africa were more religion-directed and contributed to the development of Islamic law.

The major centers of Islamic learning in Africa were at Cairo and at TIMBUKTU, GAO, KANO, and KATSINA in West Africa. Centers of trade often became centers of learning. Funded in the 10th century by the Fatimid dynasty, the university of al-AZHAR, which is attached to the al-Azhar Mosque in Cairo, may be the world's oldest institution of higher learning; it is still in operation today, as it was in the 10th century, as a major Muslim theological school. Al-Azhar first taught Shiite doctrine, but when the Ayyubid dynasty came to power in Egypt in the late 12th century, al-Azhar became a center of the more traditional Sunni doctrine, which the vast majority of observant Muslims follow.


The regular subjects of study in the 10th to 15th centuries at al-Azhar University included grammar (nahw), literary style and rhetoric (balaghah), logic (mantiq), and the study of the QURAN. The latter included study of the Sunna, the body of traditional Muslim social and legal custom and practice, and fiqh, or jurisprudence, considered the most important subject in the curriculum. In classic Islamic thought, the four sources of Islamic law, or SHARIA, were called the usul al-fiqh. These were the Quran; the Sunna; ijma, or the consensus of scholars; and qiyas, or finding analogies with past practices and beliefs as guides to solve a present problem.

Ever since Islam's first appearance in West Africa, the *ulama*, or religious scholars, the leaders of prayer in the mosques, and the reciters of the Quran have been indigenous Africans. Thus, the mosque and the school attached to it, with living quarters for resident and itinerant scholars, was an important feature of a major Islamic African city and a point of contact with the Muslim world out-

side. The university at the Sankore Mosque in Timbuktu on the Niger River became second only to al-Azhar as the most important center of Islamic learning in Africa. Its cadre of clerics had been drawn for al-Azhar University by Mansa MUSA (r. c. 1307–1337) in 1325. This university attracted the sons of the local elite and scholars reputedly from as far as the Arabian Peninsula. Its graduates were widely respected and influential.

As was true of other Muslim universities, Sankore was made up of several independent schools, each run by a single master, or *imam*. Students associated themselves with a single teacher and studied with him in the open courtyard of the mosque or at a private residence. As the number of students increased, topics of study extended beyond the Islamic sciences of Quranic interpretation (*tafsir*), doctrinal theology (*tawid*), jurisprudence (*fiqh*), and the sources of the law (*usul*) to include secular studies also.

It is thought that at its height, as many as 25,000 students studied at the Sankore Mosque in a 10-year program



This manuscript illumination of a clock-making system from Al-Dzajari's *Book of Knowledge of Mechanical Processes*, created in 1206, is on display at the Topaki Library in Istanbul, Turkey. It gives evidence of the flourishing of Islamic science after the year 1000 and shows the type of books that would have been available to scholars throughout the Muslim world. © *Gianni Dagli Orti/Corbis*

that covered astronomy, medicine, history, cartography, mathematics, and Islamic sciences. Visiting non-Muslim traders and travelers were encouraged to meet the scholars in residence and were often converted to Islam.

The fortunes of the school depended on political realities. The SONGHAI leader Sunni ALI (r. 1464–1492), reviled as a tepid Muslim, almost an infidel, by the Muslim clerics of Timbuktu, persecuted the scholars of Sankore when he wrested Timbuktu from the MALI EMPIRE early in his reign. Under his successor, the fervent Muslim Askia MUHAMMAD TOURÉ (r. 1493–1538), Sankore once again thrived. When the northern Muslim kingdom of Morocco captured Timbuktu from the Songhai Empire in the early 1590s, however, Sankore's best scholars were deported, and the school never regained its former importance. Around the same time, the Moroccans also took control of Gao, the capital of the Songhai Empire.

Traders brought Islam to Kano, one of the HAUSA STATES, in the 14th century, during the reign of Sarki YAJI (r. 1349–1385). A mosque was built and a court established to hand down judgments in religious matters. By the time Sarki RUMFA (1463–1499) came to power, Islam was firmly rooted in Kano. Scholars connected with Sankore are thought to have opened schools in Kano to teach and preach Islam.

The Hausa state of Katsina had become a seat of learning in the 1400s. Both Katsina and Kano were known to have been visited by the famed 15th-century Muslim theologian al-MAGHILI from Tuat, in present-day ALGERIA, who wrote his influential treatise about Islamic government, *The Obligation of Princes*, during his stay at Sarki Rumfa's court late in the 15th century.

Itsekiri Ethnic group and kingdom located in what is today southern NIGERIA. Legend states that the kingdom of Itsekiri was founded by a former prince of the kingdom of BENIN named Ginuwa (or Iginua), who moved to the Niger Delta area of WARRI in the 15th century after being passed over as a potential *OBA* (king) of Benin. Evidence suggests, however, that the precursors to the Itsekiri peoples were of YORUBA origin and had already established a society based on AGRICULTURE and fishing by the 11th century.

By the time the Portuguese came into contact with Itsekiri in the 15th century, the inhabitants were skilled in trading their coastal wares with their inland neighbors. The kingdom thereafter became a significant center for European trade—even surpassing the powerful kingdom of Benin in importance—with commodities such as fish, palm oil, salt, and slaves.

The kingdom of Itsekiri was ruled by the *olu*, or king, who exercised priestly functions and headed a centralized government with a large governing council. The council, which included an *ologbotsere*, or military com-

mander, and an *iyasere*, or prime minister, acted in conjunction with the *olu* to decide important legislative matters. Succession to the throne could be from either the matrilineal or patrilineal side, so long as descent from Ginuwa could be claimed, therefore ensuring descent from the original *oba* of Benin as well.

The Itsekiri people, who share their origins with other groups such as the Yoruba and EDO, mainly practice a traditional religion based on worship of a creator-god, Ortise, and other lesser gods such as Umale Okun, the god of the sea.

See also: Itsekiri (Vol. III); Lineage (Vol. I); Niger delta (Vols. I, IV, V); Salt trade (Vol. II); Slavery (Vols. I, II, III, IV, V).

ivory Dentin harvested from elephant tusks that has long been prized for its color, texture, and durability. Ivory has been an important trade commodity throughout much of African history. It has been considered a luxury item since ancient Egyptian times, when it was carved into small sculptures, jewelry, and a variety of other decorative items. As Muslim ARABS began settling in northern Africa during the seventh and eighth centuries, the ivory trade continued to flourish. Arab MERCHANTS obtained ivory from sub-Saharan market towns such as KUMBI-SALEH, the capital city of the GHANA EMPIRE, as well as from TIMBUKTU and GAO. In exchange for this prized item, peoples from south of the Sahara were able to obtain salt, silk, COPPER, and weaponry from Arab traders.

By the 12th century a renewed demand for African ivory developed in Europe. Ivory was exported to Europe

via North African port towns, and later, along the western coast by Portuguese traders. At the same time, the ivory trade developed along the SWAHILI COAST in eastern Africa. The Swahili coast received its ivory supply from the interior, particularly from kingdoms in present-day KENYA, TANZANIA, and MOZAMBIQUE. The primary recipient of East African ivory was India.

See also: ELEPHANTS (Vol. I); INDIAN OCEAN TRADE (Vol. II); IVORY TRADE (Vol. III, IV); SALT TRADE (Vol. II); TRANS-SAHARAN TRADE ROUTES (Vol. II).

Ivory Coast (Côte d'Ivoire) West African country, approximately 124,504 square miles (322,465) sq km) in size, that is bordered to the east by GHANA, to the west by LIBERIA and GUINEA, to the north by the Republic of MALI and BURKINA FASO, and to the south by the Gulf of Guinea. Although reports of North African trade CARA-VANS operating in the area of Ivory Coast date to Roman times, little is definitively known of the original population of the region. According to some scholars, the earliest inhabitants were probably small-statured peoples who were eventually pushed out or absorbed into subsequent populations. By the second millennium, however, the area had come under the partial control of various Sudanic empires, particularly the MALI EMPIRE, which occupied the northwestern corner of the region during the early 14th century. Searching for IVORY and African captives, Portuguese explorers began visiting the region by the 15th century.

See also: IVORY COAST (Vols. I, III, IV, V); PORTUGAL AND AFRICA (Vol. III, IV, V).

J

Jenne (Djenné) City between Mopti and Segu in present-day Republic of MALI; it replaced the nearby ancient city of JENNE-JENO as a commercial center when the latter city went into decline and was abandoned around 1400. Jenne is located near the Niger and Bani rivers, its location providing a direct connection by water to the city of TIMBUKTU. This geographical placement attracted traders from throughout West Africa as well as the SUDAN. It was at the head of the trade routes from the GOLD mines at Bitou, in present-day IVORY COAST, and was an important center of the SALT TRADE.

The often-photographed Great Mosque of Jenne, is not the original one. The first Great Mosque was built in the 13th century by Koy Konboro, Jenne's first Muslim ruler, who erected the mosque on the site of his former royal palace. This building fell into ruin and was replaced in the early 19th century.

Jenne was captured by SONGHAI emperor Sunni ALI (r. c. 1464–1492), who transformed Songhai from a kingdom to an empire. A Muslim city since its foundation, Jenne became an Islamic center of learning in the 1600s.

See also: Islamic centers of learning (Vol. II); Jenne (Vol. III).

Jenne-Jeno Ancient African city, inhabited from around 200 BCE to 1400 CE, located in the western SUDAN, in what

is present-day Republic of MALI. Jenne-Jeno is a mound, located about 2 miles (3 km) from the modern city of JENNE. According to oral tradition, Jenne-Jeno was the original settlement of the town of Jenne. Excavations of the mound in the 1970s and 1980s have provided information about life in Jenne-Jeno.

By around 450 Jenne-Jeno had grown into a settlement that covered about 62 acres (25 hectares). The excavations indicate that the houses of this time were built on foundations of puddled mud, or *tauf*. There were also organized cemeteries, with human remains buried in urns as well as in simple pits.

From 450 to 850 much painted POTTERY was made at Jenne-Jeno. The population grew during this period, and Jenne-Jeno expanded to cover an area of about 82 acres (33 hectares). This expansion was probably due to the development of trade routes along the border between the dry savanna and the region to the south. The success of both the COPPER and GOLD trades in and around Jenne-Jeno probably led the city to become the center of the local government. One of the neighboring towns, HAMBAR-KETOLO, was connected to Jenne-Jeno by means of an earthen dike, and the two towns may have functioned as one. In the ninth century cylindrical bricks replaced the *tauf* foundations. The cylindrical bricks were also used to construct a city wall 12 feet (3.7 meters) wide and more than a mile (1.6 km) long that surrounded the town.

The presence of rectilinear houses and brass suggest that Jenne-Jeno had contact with North African Muslims in the 11th and 12th centuries. The people of Jenne-Jeno probably converted to ISLAM in the 13th century, but urn burial continued into the 14th century, suggesting that not all the residents had embraced the Muslim faith.

Excavations of Jenne-Jeno reveal that IRON, copper, and BRONZE adornments were produced in the area by middle of the first millennium. The absence of natural iron ore deposits in the INLAND NIGER DELTA region indicates that Jenne-Jeno was involved in long-distance trade long before the arrival of Muslim traders in the eighth century.

In the 13th century the nearby town of Jenne, (modern Djenné) was founded and became a center of trade between the central and western Sudan and the tropical forests of GUINEA. Jenne became a great center of trade in gold, slaves, and salt. The city was conquered in 1468 by SONGHAI and later became a center of Muslim learning.

Jenne's rise seems to have coincided with Jenne-Jeno's decline. By 1400 Jenne-Jeno was completely deserted. One theory to explain the desertion is that the dry climate started to become even drier around 1200, and there was no longer enough water for crops and herds. Another explanation is that people converted to Islam and moved to neighboring Jenne. Whatever the reasons, the decline of Jenne-Jeno was gradual and took place over a period of about 200 years.

See also: JENNE-JENO (Vol. I); TRANS-SAHARAN TRADE ROUTES (Vol. II).

Jeriba Ancient city in the western SUDAN. Jeriba was the location from which SUNDIATA (r. 1235–1255), the 13th-century MANDINKA ruler, established the MALI EMPIRE.

jihad (jehad) Muslim holy war or struggle against those labeled "infidels." In North Africa the religious reformer MUHAMMAD IBN TUMART (d. 1130) proclaimed himself the MAHDI, a messianic leader expected to initiate a period of righteousness, and called for moral reform and a return to fundamental Muslim beliefs. Ibn Tumart then waged a series of military campaigns that led to the fall of the ALMORAVIDS, the ruling dynasty of a Berber state in present-day MOROCCO and the establishment, in c. 1120, of the ALMOHAD dynasty. In earlier years an Almoravid jihad against nonbelievers within the GHANA EMPIRE, located across the desert to the south, led to the capture in 1076 of Ghana's capital city of KUMBI SALEH. The fall of Kumbi Saleh initiated the period of Ghana's decline.

The concept of jihad is rooted in the QURAN, the holy book of ISLAM, and its practice goes back to the seventh century and the earliest days of Islamic conversion and expansion. The laws defining jihad are laid out in the Quran and the Hadith (sayings), which instruct Muslims to wage war on nonbelievers who refuse to convert to Islam. One of the most important of the laws is that a *shahid*, a Muslim who has perished during combat, is considered a martyr. It is believed that the *shahid* is revered in paradise for sacrificing his life for Islam. Because jihad is a religious struggle its laws forbid unnecessary pillaging or the slaughter of women, children, religious leaders, the sick, the elderly, and anyone else not directly involved in the war.

After the death of prophet Muhammad in 632, the first jihad was launched by Muhammad's successor and father-in-law, Caliph ABU BAKR (c. 573–634), also called as-Siddiq (the Upright). During this period the major targets of the jihad were polytheists. (Because Jews and Christians were monotheistic and were considered to be people of the book, they were given a certain amount of immunity by early Islam. Instead of being killed, they were allowed to convert or at least submit to Islamic rule and pay a tax, called the *jizya*.) During the next two years the jihad became a war of conquest. Arab forces under the second caliph, Umar I (c. 586–644) the Caliphate spread into Mesopotamia and Syria and began the conquest of Iran and EGYPT.

See also: fulani jihads (Vol. III); sokoto caliphate (Vols. III, IV); usman dan fodio (Vol. III).

Judaism See Beta Israel (Vols. I, II, III, IV, V); Judaism (Vol. I); Monotheism (Vols. I, II).

Juhaynah (Juhayna, Juhaina, Djoheina) Large group of pastoralist peoples of present-day CHAD and eastern parts of the Republic of the SUDAN. The Juhaynah come from the upper portion of the eastern Sahara, near Aswan. By the 1400s they had migrated south into the the eastern Sudan, introducing ISLAM as they mixed and intermarried with local Nubians. Later the Juhaynah spread around the Nile River valley, converting local peoples they encountered as they moved.

The northern Juhaynah consider themselves ARABS, since they speak ARABIC, and they practice Islam almost exclusively. Some groups inhabiting the portion of the Sudan farther to the south, though, prefer to be called Africans and are either Christian or remain faithful to their traditional African religions. Primarily a nomadic people, the Juhaynah are divided into subgroups, including the Kababish, BAGGARA, Kawahla, and Shukriyah, who make their living herding either cattle or camels.

See also: ASWAN (Vol. I); DARFUR (Vols. II, III); NILE RIVER (Vol. I); NOMADS (Vol. I); PASTORALISM (Vols. I, IV).

K

kabaka Title given to the king of the GANDA people of BUGANDA. According to Ganda tradition, in the 14th century the legendary ruler SEKABAKA KINTU became the first Ganda *kabaka*. As *kabaka* he held supreme authority. However, he was not considered divine or sacred, nor was he associated with any gods. He was, instead, simply a monarch who reigned over his people in a feudal-like system of government.

Chiefs appointed by the *kabaka* ruled over the various regions of the kingdom, and the *kabaka* had full authority to dismiss, promote, or transfer these chiefs. Chiefs, therefore, tended to remain extremely loyal to the *kabaka*. However, the *kabaka* did not rely on this loyalty alone. Rather, he appointed another group of officers, the *mutongole*, as lesser chiefs, who were given authority over large estates and their people and who were used by the *kabaka* to spy on the greater chiefs.

Because the Ganda people did not practice primogeniture, an elder senior counselor selected the *kabaka* from among men whose father or grandfather had been a *kabaka*. Once selected, the *kabaka* ruled for life, since the system provided no way to depose him.

See also: Government, systems of (Vol. II).

Kaffa (**Kafa**, **Kefa**) African kingdom established in the forested mountain range of southwestern ETHIOPIA. Kaffa, known for its abundant rainfall, lush vegetation, and unusual animal species, is probably the area where COFFEE was first cultivated for export.

It is thought that Arab farmers first cultivated the coffee plant and brewed a beverage called *qahwah*, which became so popular that the plant and its beans quickly

became lucrative export items. Other trade items in Kaffa included cattle, horses, musk, and IVORY, along with manufactured cloth, IRON spears, and daggers.

The discovery of coffee's stimulating effects have been explained by a popular Ethiopian legend involving a young goatherd named Kalid. The story tells how Kalid observed the animated behavior of his goats after they consumed the red berries of a plant that grew on the mountain slopes. When the young boy tasted the plant, he also became animated, so he brought the beans to a nearby monastery. The monks there discovered the invigorating properties of a brew made from the roasted beans and felt that it could help them stay alert during the long hours that they spent praying. One of the monks then took a coffee plant to Lake Tana, where it was cultivated and came into widespread use by local people.

The indigenous people of Kaffa, believed to have been the Minjo, relied on hereditary rule to establish their kings, who took the title *tato*. One of their earliest known rulers was Minjo Tato, who became king in 1390. Crowned rulers in Kaffa were reportedly subject to the control of the Mikrichos, a council of governing priests who controlled succession to the throne. From the capital city situated at Andrachi, the *tato* and council of priests dominated the border states, eventually establishing an

empire made up of the regions of Jimma, Kulo, Konta, Koshya Mocha, and Enareya. These states were populated by ethnic groups that included the SIDAMO and OROMO. Forced to pay tribute to the *tato*, these groups eventually initiated widespread rebellion in the region. During the 15th century Emperor ZARA YAKOB (r. 1434–1468) promoted CHRISTIANITY in the region, but after his death the influence of the Christian faith diminished and traditional religious practices were restored.

See also: KAFFA (Vol. III).

Further reading: Harold G. Marcus, A History of Ethiopia (Berkeley, Calif.: University of California Press, 1994).

Kalahari Desert Vast, arid region located in present-day BOTSWANA, NAMIBIA, and SOUTH AFRICA inhabited by the !Kung San people and by Bantu-speaking peoples since the first millennium. The Kalahari lacks permanent surface water, and the only landforms that rise above the uniformly level plain are occasional outcroppings of old rock that form hills in the northwest, southeast, and southwest regions.

While technically not dry enough to be classified as a desert, the Kalahari is largely unsuitable for any form of AGRICULTURE. Its early inhabitants subsisted by hunting, foraging, and some herding of cattle. Due to the severe climate, little has changed in the Kalahari since before the period of European colonization. In the late 1400s and early 1500s the Kalahari was a barrier to the eastward expansion of the pastoral HERERO people and the agriculturalist OVAMBO people. The increasing competition for arable and grazing land between these peoples would lead to a series of bitter wars between them during the 1800s

See also: !KUNG (Vol. I); LANGUAGE FAMILIES (Vol. I); SAN (Vols. I, III).

Further reading: Jurgen Schadeberg, *The San of the Kalahari* (South Africa: Protea Book House, 2002).

Kamba East and Central African Bantu speakers who have long inhabited the highland regions of KENYA. The Kamba are related to the KIKUYU ethnic group, and they trace their ancestral homeland to the plains below Mount Kilimanjaro. In the 16th century the powerful MAASAI people forced the Kamba to flee and settle in their present location. Traditionally agriculturalists, the Kamba have also maintained substantial herds of cattle, sheep, and goats. They were also shrewd MERCHANTS, later controlling the coastal trade of Kenya for many years because of their access to IVORY from the interior.

Kamba society is patrilineal, with extended families living on large homesteads. Several homesteads form a village. No chieftains dominate Kamba society; rather, in-

dividuals are organized into age sets with the eldest members forming village councils. The traditional religion of the Kamba people focuses on the belief in a supreme god and ancestral spirits.

See also: AGE SETS (Vol. I); ANCESTOR WORSHIP (Vol. I); INDIAN OCEAN TRADE (Vol. II); KAMBA (Vol. III); SWAHILI COAST (Vols. II, III, IV).

Further reading: Mwikali Kieti and Peter Coughlin, Barking, You'll be Eaten: The Wisdom of Kamba Oral Literature (Nairobi, Kenya: Phoenix Pub., 1990); Joseph Muthiani, Akamba from Within: Egalitarianism in Social Relations (New York: Exposition Press, 1973); D. J. Penwill, Kamba Customary Law: notes taken in the Machakos District of Kenya Colony (Nairobi, Kenya: Kenya Literature Bureau, 1986).

Kanajeji (r. c. 1390–1410) Ruler of the Kano kingdom

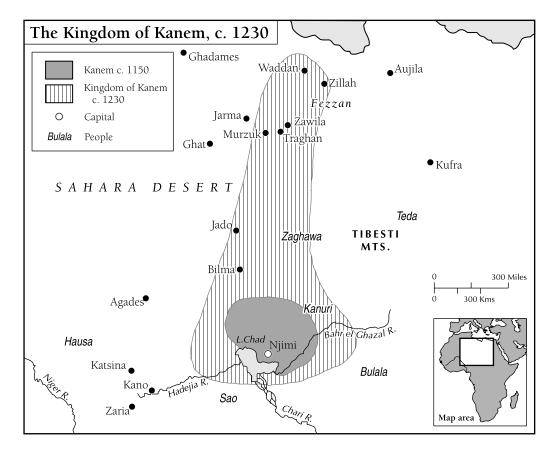
From around the end of the 14th to the beginning of the 15th centuries, Kanajeji was *SARKI*, or king, of KANO, one of the prominent HAUSA STATES. Under Kanajeji the inhabitants of Kano were a mixture of both converts to ISLAM and adherents of the local indigenous religion. Kanajeji is best known for introducing IRON helmets, chain mail, and *lifidi* (protective armor for horses) to the Kano armies, all of which aided them in their aggressive southward expansion of the kingdom during his reign.

See also: CAVALRY (Vol. II).

Kanem Kingdom centered on Lake Chad. Originally founded by Duguwa and Zaghawa people, with their capital at Manan, Kanem came under the rule of the SEFUWA mais, or kings, in the early 11th century. The mais ruled over a mostly KANURI-speaking population from their capital at NJIMI, east of Lake Chad. By the middle of the 13th century, Kanem controlled most of the Lake Chad area. Kanem's traders worked TRANS-SAHARAN TRADE ROUTES to the FEZZAN, in present-day LIBYA, as well as routes to the GOLD-bearing forest regions to the west. In the 14th century the BULALA people invaded Kanem, forcing the Sefuwa mai to move his capital to BORNU, southwest of Lake Chad. In the 15th century, still under Sefuwa rule, Bornu and Kanem essentially constituted one large trading empire known as KANEM-BORNU.

See also: ZAGHAWA (Vol. III).

Kanem-Bornu Large trading empire that was made up of the separate kingdoms of KANEM and BORNU and was centered on Lake Chad. At various times during their histories, Kanem and Bornu were separate states; at other times they were merged. In general, the histories of the countries are so closely aligned that they are usually discussed together.



According to records kept by Arab scholars, the kingdom of Kanem existed prior to the ninth century. Originally confined to the northeastern shore of Lake Chad, its subjects were a mixture of pastoral TOUBOU, Berber, Duguwa, and Zaghawa peoples. The kingdom of Bornu, on the other hand, was located southwest of Lake Chad. Founded by about 850 CE, Bornu was dominated by the SAO people, who were trans-Saharan traders.

The kings, or *mais*, who led Kanem ruled with the help of a council of peers, although the people apparently considered their kings to be deities. According to the kingdom's oral traditions, the *mais* were descendants of Sayf Ibn Dhu Yazan, a charismatic Arab who migrated to Lake Chad from the Sahara. He is generally considered the first ruler of the SEFUWA dynasty, which soon established dominion over the Lake Chad region, including most of Bornu. From the start, however, Kanem-Bornu was based more on trade than on military might. Its original capital was NJIMI, located northeast of Lake Chad. With its strategic location, Njimi became a crossroads for trade routes passing from North Africa, EGYPT, and the Nile Valley to SUB-SAHARAN AFRICA.

About the 10th century, ARABS brought ISLAM to the area, and by the end of the next century Kanem's Sefuwa Mai UMME (r. c. 1085–1097) had abandoned his people's indigenous RELIGION and converted to Islam. This association with Islam brought Kanem-Bornu into contact with

the Arab world and its ideas, but the extent of this influence was limited, as the KANURI people under Sefuwa rule refused to completely abandon their ancient beliefs.

For the next two centuries Kanem's kings enlarged the kingdom through warfare, using NOBLES and slaves trained as soldiers to do the fighting. Mai Dunama DIBBALEMI (r. 1221–1259), also of the Sefuwa dynasty, oversaw the greatest growth of Kanem. Dibbalemi's reign marked the beginning of diplomatic ties with North African kings, and it also saw the establishment of lodgings in CAIRO for Kanem's Muslims traveling to MECCA. In addition, Dibbalemi declared jihads in order to subdue neighboring states.

Eventually Kanem's empire extended as far west as the Niger River, east to Wadai (now part of eastern CHAD), and north into the SAHARA DESERT. This huge area, from Lake Chad to the HAUSA STATES, was directly in the path of those wanting to trade in North Africa, an enormous strategic advantage to Kanem. Another result of this accumulation of land and power was that the local Kanembu people became increasingly settled, exchanging their nomadic lives for sedentary ones. In time, however, dynastic disputes and other problems caused a decline, and by the late 13th century the Kanem-Bornu empire had begun to lose control of much of its territory.

Dibbalemi's death about 1259 also brought into the open a struggle for control among his sons, eventually

leading to armed strife. The peoples in the outlying kingdoms of Kanem-Bornu saw no reason to continue to pay taxes to a preoccupied and chaotic government, and the power of the *mai* dissipated.

In the late 1300s, with Kanem waning, the empire's internal struggles escalated. Around 1380 the BULALA people, who had chafed under the control of Kanem, rebelled. They fought aggressively until Kanem's leader, Mai Umar ibn Idris (r. c. 1382–1387), had no choice but to leave his capital at Njimi and move to the western shore of Lake Chad. The Bulala killed five of the six *mais* between 1376 and 1400, leaving the kingdom in disarray. This period also led to warfare between the armies of the leaders who hoped to ascend to the throne.

This internal strife marked the emergence of Bornu as the region's primary power. For the next several centuries, Bornu dominated the Kanem-Bornu alliance. Bornu rulers, like those of Kanem, were converts to Islam. Also like the Kanem *mais*, the Bornu leaders retained some indigenous practices. In the Bornu culture women had significant power; the queen mother, for example, advised the sitting king and enjoyed chief-like status. *Mais*, for their part, were elected by a group of elders and given divine status, an indigenous system that predated the people's conversion to Islam. Like Kanem before it, Bornu thrived on trade. Among Bornu's exports were slaves, eunuchs, livestock, saffron-dyed cloth, and salt.

The early years of the 15th century saw yet more turbulence in the kingdom. Between c. 1400 and 1472 there were at least 15 different *mais*. Finally, Mai Ali Gaji (r. late 15th century) stabilized the Kanem-Bornu region and solidified control of the outlying areas. He also established a new capital in NGAZARGAMU. Located west of Lake Chad, it was the first real capital of Kanem-Bornu since the Bulala captured Njimi.

See also: Chad, Lake (Vols. I, III); Nile Valley (Vol. I); Niger River (Vols. I, III) Kanem-Bornu (Vols. III, IV).

Further reading: Ronald Cohen, The Kanuri of Bornu (Prospect Heights, Ill.: Waveland Press, 1987).

Kangaba Ancient city in the western SUDAN, believed to have been established before 1000, that became part of the great MALI EMPIRE. Located on the Upper Niger River, Kangaba was inhabited by the MANDINKA (also called Mandingo), a West African people who spoke a MANDE language and who acted as mediators in the GOLD trade of the area. In the 13th century SUMANGURU (d. c. 1235), the ruler of neighboring KANIAGA, invaded Kangaba. Mandinka oral tradition says that Sumanguru killed all of the royal heirs but one, SUNDIATA (d. c. 1255), who could not walk and was not seen as a threat. Sundiata, whose name means "hungry lion," went into exile, where he learned to walk and became an expert hunter and horseman. He then returned to Kangaba. Aided by a coalition of Mandinka

chieftains as well as by the support of his people, Sundiata won the Battle of KIRINA in 1235 and restored Kangaba to its people.

In the coming years, Sundiata and his successors expanded the region they ruled, which came to be known as the Mali Empire. Ultimately, it comprised most of present-day SENEGAL, The GAMBIA, and Republic of MALI. Parts of modern BURKINA-FASO, GUINEA, NIGER, and MAURITANIA also fell within his empire's borders.

The Mali Empire remained strong until it grew too large to be controlled by its military resources. GAO rebelled around 1400, TIMBUKTU was taken by the TUAREGS, and the MOSSI STATES, in the southern reaches of the empire, refused to obey the Mali ruler. As a result, by about 1550 Mali had declined as a political power.

Kaniaga (Diafunu) Kingdom of the SUSU, a sub-group of the MANDE-speaking SONINKE, located in present-day Republic of MALI. Kaniaga was a thriving chiefdom by the eighth century, and it remained a major power as the trans-Saharan trade ECONOMY reached its peak after the ninth century.

In the 13th century Kaniaga was ruled by SUMAN-GURU (d. c. 1235), a despotic leader who lost his kingdom to SUNDIATA (r. 1235–1255), the MANDINKA warrior and chief. Kaniaga was then incorporated into the MALI EMPIRE

See also: Kirina (Vol. II); Trans-Saharan trade routes (Vol. II).

Kano Capital of the Kano state in present-day northern NIGERIA; historically one of the larger and more powerful of the ancient HAUSA STATES. An 11-mile (17 km) wall encircled the city of Kano. The wall was from 30 to 50 feet (9 to 15 m) high and up to 40 feet (12 m) thick in some places. Along the wall there were 13 gates with entrance towers that served as portals into the city within, which included the town, the palace, fields, and a pond. The town was divided into 14 neighborhoods of various ethnicities each with its own leader.

The Kano area boasts a rich past dating back hundreds of years. According to tradition, Kano was probably founded in the late 10th century by BAGAUDA, a descendant of Bayajida, the legendary Hausa forefather. Growing trade in the area quickly helped Kano become an important commercial center. ISLAM, introduced to Kano by way of the MALI EMPIRE, was adopted in the mid-14th century and has remained the dominant religion.

Kano's prosperity sparked long-lasting rivalries with other Hausa states, particularly with neighboring KATSINA, which was the largest and most politically influential state in Hausaland. As a result of the rivalries, throughout its history Kano was forced to become a tributary

state of several regional powers, including BORNU, of the KANEM-BORNU empire, to the west, as well as the SONG-HAI Empire.

See also: CITY-STATE (Vol. II); JUKUN (Vol. III); KANO (Vols. III, IV, V).

Further reading: M. G. Smith, Government in Kano, 1350–1950 (Boulder, Colo.: Westview Press, 1997).

Kano Chronicle Document that traces the history of the Hausa State of KANO, an important CITY-STATE and emirate in present-day northern NIGERIA. Many historians consider the chronicle to be not only a critical account of Kano itself but also the most important native history of the Hausa people. Written during the 19th century, it is believed to be the oldest written record of the area, and it is said to document the ancient kingdom from about the year 1000 to the early 20th century.

The chronicle follows the developments of Kano, from its founding as one of the Hausa Bakwai (the seven true Hausa States) in the 10th century by its first king, Bagauda. It traces the growth of the kingdom, its dealings and competition with the other Hausa city-states, and the introduction of Islam to the city by 14th-century religious scholars from the Mali Empire.

Kanuri People who have lived in the Lake Chad region for about 1,000 years; also the language spoken by this group. Languages related to Kanuri include TEDA, Daza, and Kanembu. By 1100 the Kanuri were settled throughout the KANEM kingdom. During the 13th century Kanem was led by Mai Dunama DIBBALEMI (r. c. 1210–1259), who converted the kingdom to Islam.

Much of the commercial traffic that went to northern Africa passed through Kanem. In light of the military and commercial activity in their territory, the Kanuri subsequently abandoned their nomadic lifestyle to adopt a more sedentary one based on trade. Near the end of the 14th century, however, Kanem was invaded from the east by the BULALA people. The Kanuri subsequently abandoned their capital at NJIMI and moved in large numbers to BORNU, on the western shore of Lake Chad. About 1488 the SEFUWA king, or *mai*, Ali Gaji (r. c. 1473–c. 1503), established NGAZARGAMU, in Bornu, as the new Kanuri capital. At the peak of its success,the Kanuri trading empire of KANEM-BORNU dominated the territory from present-day southern LIBYA to Lake Chad and as far west as the HAUSA STATES.

See also: KANURI (Vol. III).

Further reading: Ronald Cohen, The Kanuri of Bornu (Prospect Heights, Ill.: Waveland Press, 1987); Agustin F. C. Holl, The Diwan Revisited: Literacy, State formation and the Rise of Kanuri Domination (AD 1200–1600) (New York: Columbia University Press, 2000);

Karagwe East African chiefdom located west of Lake Victoria, near the modern border of UGANDA and TANZA-NIA. According to oral histories, in the 14th century the Bantu-speaking Sita clan ruled Karagwe (then called Bunyambo). At that time, the kingdom was considered part of the KITARA COMPLEX, a collection of chiefdoms ruled by kings of the CHWEZI DYNASTY. At the beginning of the 15th century, however, the Chwezi rulers were overthrown by invading LUO-speaking pastoralists. Displaced by these Luo newcomers, the royal chiefs of the HINDA clan, former Chwezi subjects, moved south and took control of a number of kingdoms, among them Karagwe. According to oral history, Ruhinda, a wealthy Hinda chief and, by some accounts, the brother of WAMARA, the last Chwezi king, founded Karagwe. The kingdom became a regional center of Hinda culture by the 17th century.

Karamojong (Bakaramoja, Ikaramojong) Nilotic pastoralists from East Africa whose lineage can be linked with the Jie, Teso, Dodoth, Labwor, and Turkana peoples. The seminomadic Karamojong are one of the largest ethnic groups in UGANDA. From about 1000 to 1600 their ancestors migrated south from areas in present-day southern ETHIOPIA and Republic of the SUDAN. The exact origins of the Karamojong are unknown, but their oral tradition points to either KAFFA or possibly the Omo River valley as their original homeland. They first moved toward a plateau in western KENYA that they called Moru Apolon and then continued on to locations north of Mount Elgon. The area in which they subsequently settled became known as the Karamoja region.

For centuries the Karamojong have engaged almost exclusively in cattle herding, the traditional form of subsistence. Despite drought and disease, over the centuries the Karamojong have been able to raise substantial herds for their milk, meat, and blood. Their entire culture centers around these prized animals that not only provide nourishment but also serve as a symbol of social status.

See also: PASTORALISM (Vols. I, IV).

Further reading: Bruno Novelli, Karimojong Traditional Religion: A Contribution (Kampala, Uganda: Comboni Missionaries, 1999).

Karanga Bantu-speaking people who have lived in the eastern region of present-day ZIMBABWE since around 950; the rulers of the great MWENE MUTAPA empire, which flourished from c. 1450 to c. 1650, were SHONA peoples, a subgroup of the Karanga. Beginning about the middle of the 10th century, the Karanga inhabited the area long known as the Acropolis, supplanting the indigenous Khoisan-speaking peoples. In time the Karanga established trading networks that reached as far as the Indian Ocean. Their trade items included GOLD, IVORY, and salt.

The center of the Karanga empire was located in the valley below the Acropolis known as the Great Enclosure or Great zimbabwe, meaning "stone dwelling." This massive compound, which was built about 1200, included the Conical Tower, small houses, and a surrounding wall of granite block that measured 32 feet (10 m) high and 800 feet (244 m) long.

About 1420, however, the Karanga abandoned Great Zimbabwe, probably because the city had grown so large that the surrounding land could no longer support it. By the beginning of the 16th century the Karanga empire had moved north, toward the Zambezi River, and had evolved into the MWENE MUTAPA state, which dominated the region for the next 200 years.

See also: CHANGAMIRE (Vol. II); ROZWI (Vol. III).

Further reading: Aenease Chigweder, *The Karanga Empire* (Harare, Zimbabwe: Books for Africa, 1985); Michael Gelfand, *An African's Religion: The Spirit of Nyajena; Case History of a Karanga People* (Cape Town, South Africa: Juta, 1966).

Karifa, Mansa (Khalifa) (c. 13th century) *Minor king of the Mali Empire*

Karifa was one of several sons of SUNDIATA (r. 1235–1255), the founder of the MALI EMPIRE, and the brother of Mansa ULI (r. 1255–1270), Sundiata's successor. After the death of Mansa Uli, Karifa and his brother WATI (also known as Wali) fought for control of the empire. Both had short reigns that left the empire weakened and in disarray. After Karifa's death power eventually passed to ABU BAKR (r. c. 1274–1285), Sundiata's grandson, who ruled until being overthrown by SAKURA (d. c. 1300).

Kasonko Site along the Katonga River, in the grasslands of what is now western UGANDA, known for its ancient ditches, or earthworks. The earthworks at Kasonko were dug by people under the rule of the CHWEZI DYNASTY. Like the neighboring BIGO and Munsa earthworks, which also date from the 14th or 15th centuries, the Kasonko ditches measure more than 10 feet (3 m) deep. Due to the absence of archaeological evidence at Kasonko, the purpose of the ditches remains unclear. However, excavations at Bigo and Munsa suggest that the structures there served some sort of agricultural or pastoral function. Some speculate that the earthworks formed a monument around which the local people would gather to worship hero spirits.

Katsina City and emirate in present-day north-central NIGERIA, near the border with NIGER; one of seven major HAUSA STATES, dating back to the 11th century. For hun-

dreds of years, Katsina played a vital role as a center of trade, culture, politics, and RELIGION.

Katsina's history can be traced to the 10th or 11th century, when it was founded and named after Kacina, a princess of the CITY-STATE of DAURA, some 50 miles (80 km) to the east. Katsina began as a walled-in community that, over time, added other walled-in sections for new arrivals. This gave the city a unique architectural structure that reflected its growth and diversity.

See also: KATSINA (Vol. III).

Further reading: Gretchen Dihoff, *Katsina: Profile of a Nigerian City* (New York: Praeger Publishers, 1970).

Keita clan Traders from the upper Niger Valley who ruled over the West African Mali Empire. The Keita, originally from lower Niger, were Mande-speaking traders. In 1235, under Sundiata (r. 1235–1255), they defeated the armies of Sumanguru (d. 1235) of Kaniaga and gained control of the newly formed kingdom of Mali. Over the next 200 years the Keita-led Mali Empire expanded eastward, conquering the important trans-Saharan trade cities of Timbuktu, Jenne, and Gao. At the height of its power the empire expanded over much of present-day Senegal, The Gambia, and Republic of Mali, as well as parts of Mauritania, Niger, Burkina Faso, and Guinea.

One of the clan's best known members was Sundiata. A MANDINKA warrior known as the "Lion Prince," Sundiata was the founder and first ruler of the Mali Empire. According to legend, Sundiata miraculously overcame a childhood disability that made him unable to walk. He later became one of the most powerful princes in the Keita clan.

The Mali Empire flourished under the rule of Sundiata's descendants, who continued the Keita clan's dominance. Mansa MUSA I (r. 1312–1337), one of Sundiata's relatives, encouraged the institution of ISLAM as the imperial religion of Mali. Musa was recognized as the Islamic ruler, or caliph, of West Africa, and he used his power to consolidate Mali's imperial authority. Under Musa's influence, trade flourished, new GOLD reserves were discovered, and Timbuktu became an important center for Islamic education.

By 1430 Keita control over Mali began to decline. When the autonomous kingdoms in the Mali confederacy asserted their independence, Mali's armies were unable to bring them back under control. By the close of the 15th century the kingdom of SONGHAI had captured what remained of the Mali Empire.

Kenya East African country approximately 224,900 square miles (582,488 sq km) in size, bordering the Indian Ocean and sharing borders with ETHIOPIA, the Republic of the SUDAN, UGANDA, TANZANIA, and SOMALIA.

Present-day Kenya has been home to more than 30 different peoples. One of the earliest groups to inhabit the region were the KHOIKHOI, who subsisted primarily by hunting and foraging. Other early residents included Cushite agriculturalists and Nilotic peoples, who migrated to areas in western Kenya from their homelands in the SUDAN. Kenyan chiefdoms prior to the era of European colonization were largely decentralized, with most groups practicing AGRICULTURE and animal herding, although both internal and coastal trade played an important role. FOOD, cattle, salt, IRON tools, and POTTERY were common trade commodities.

Limited commercial activity along the Kenyan coast greatly expanded with the arrival of Arab traders, who came in greater numbers beginning in the 11th century. IVORY, GOLD, beads, cloth, rhinoceros horns, tortoiseshell, and slaves were valued export items at Arab markets.

As the ARABS intermarried with the coastal people, a new ethnic group, the Swahili, emerged. Beginning in the 12th century the Swahili dominated Kenyan coastal trade, and by the 15th century the port town of MOMBASA was one of the most important trading centers along the East African coast.

When Portuguese merchants arrived in the late 15th century, they aligned themselves with the Swahili in an attempt to gain control of coastal trade. However, tension between the Portuguese and Swahili soon developed, and in 1529 the Portuguese gained autonomous control over this portion of the East African coast.

The word *swahili* is derived from the ARABIC word *sahel*, meaning "coast." The Swahili, then, were known as the "people of the coast." The same Arabic word is used to name the southern border of the Sahara, the Sahel.

See also: Indian ocean trade (Vol. II); kenya (Vols. I, III, IV, V); portugal and africa (Vol. III, IV, V); swahili coast (Vols. II, III, IV).

Further reading: Karega-Munene, Holocene Foragers, Fishers and Herders of Western Kenya (Oxford, U.K.: Archaopress, 2002); Robert M. Maxon and Thomas P. Ofcansky, Historical Dictionary of Kenya (Lanham, Md.: Scarecrow Press, 2000); Robert Pateman, Kenya (New York: Marshall Cavendish, 1998).

Keta Coastal town located on the Gulf of Guinea in present-day GHANA, between the mouth of the VOLTA RIVER and the border with present-day TOGO. As early as 1475 Keta was an important trade center of the Anlo people, a

subgroup of the EWE. When European traders arrived in the latter half of the 15th century, Keta, which means "head of the sand" in Ewe, was a prominent Atlantic coast market for the trading of GOLD, silver, IVORY, and spices.

See also: ANLO (Vol. III); KETA (Vol. III).

Further reading: Emmanuel Kwaku Akyeampong, Between the Sea & the Lagoon: An Eco-social History of the Anlo of Southeastern Ghana, c. 1850 to Recent Times (Athens, Ohio: Ohio University Press, 2001).

Kharijite Fundamentalist Muslim sect to which many North African BERBERS converted during the eighth century. Originally the Kharijites, or Khariji sect, supported Ali (r. 656-661), the fourth caliph and son-in-law of the prophet Muhammad (c. 570–632). This was during the civil war in Arabia between Ali's supporters and the Umayyads over control over the Caliphate, often called the Arab Empire. Unlike Shiites, the Karijites held that anyone, even a servant, rightfully could be elected caliph if he was pious and morally pure. For their fanatical devotion to Ali's cause and puritanical, deeply fundamentalist beliefs, the Kharijites have been called the earliest Islamic sect. The movement was suppressed in its native Abbasid Caliphate, in present-day Iraq, during the seventh century but, in more moderate forms, it spread to eastern Arabia, North Africa, and eastern Africa—carried by missionaries and believers—where it survives even today.

Kharijite doctrines were appealing to the non-Arabic-speaking Berber peoples in North Africa because they seemed to offer alternatives to Arab political domination of the Muslim world and allow rebellion against a ruler when the ruler acted in an unrighteous manner. Berber resentment against the ARABS stemmed in part from the way Berber warriors were treated when they served in the Muslim armies that invaded Spain in 711. They were treated as *malawi*, or clients, of the Arab states, paid less for their services, not allowed to share in the spoils, all of which went to Arabs, and forced to offer human tribute—slaves, especially female slaves—to the Arab rulers.

In 740 the Berbers rebelled against Arab rule in Tangier, in MOROCCO. By 742 they had taken all of present-day ALGERIA. At the same time, all of Tripolitania, in present-day northwest LIBYA, was won over to Kharijite control by the conversion of the Berber peoples who lived in the region.

In 750 the Abbasid dynasty (r. 750–1278) overthrew the reigning UMAYYAD caliph in Damascus, moved the capital to Baghdad in present-day Iraq, and turned the focus of the Caliphate eastward, toward Persia. For the first time, the Caliphate did not rule over the entire Muslim world. In EGYPT, North Africa, and Spain, local dynasties claimed the status of caliph, or ruler, of the local Muslims. In North Africa four separate Muslim

states claimed power, one of which nominally accepted Abbasid authority and three of which rejected it outright. The only state in Berber hands was the relatively insignificant state of the Banu Midrar, in Morocco. Their principal town, SIJILMASA, was primarily a trading community. The Banu Midrar fell to the FATIMIDS in 909.

See also: ANDALUS, AL- (Vol. II); ISLAM, INFLUENCE OF (Vols. II, III, IV, V).

Further reading: Aziz A. Batran, Islam and Revolution in Africa (Brattleboro, Vt.: Amana Books, 1984).

Khoikhoi (Khoe Khoe, Namaqua, Khoi, Hottentots) Khoisan-speaking pastoralists of southern Africa. Seminomadic herders, the Khoikhoi have inhabited present-day NAMIBIA for the majority of the second millennium. Descendants of an ancient Ethiopian people, the Khoikhoi migrated south to what is now Namibia in the 14th century, later moving on to the Cape of Good Hope, in present-day SOUTH AFRICA. They subsisted by hunting, gathering, and raising sheep, cattle, and goats. Their handicraft skills included POTTERY, basketry, weaving, and metalworking.

When the Portuguese arrived in 1488, the Khoikhoi responded aggressively, killing dozens of the foreign invaders. In retaliation the Portuguese slaughtered the Khoikhoi in large numbers several years later. By the mid-17th century European settlers had forced the Khoikhoi from their Cape homeland.

See also: Khoikhoi (Vol. III); Khoisan Languages (Vol. I); Pastoralism (Vols. I, IV); Portugal and Africa (Vols. III, IV, V).

Further reading: Alan Barnard, Hunters and Herders of Southern Africa: A Comparative Ethnography of the Khoisan Peoples (New York: Cambridge University Press, 1992); Emile Boonzaier, et al., The Cape Herders: A History of the Khoikhoi of Southern Africa (Athens, Ohio: Ohio University Press, 1996); Richard Elphick, Khoikhoi and the Founding of White South Africa (Johannesburg, South Africa: Ravan Press, 1985).

Kigali Capital city of present-day RWANDA, located in the rural highlands along the Ruganwa River. During the late 15th century Kigali served as a major trade center of the separate TUTSI monarchies that soon unified as the Rwanda kingdom.

Kikuyu East Africa people living mostly in present-day KENYA; also the language these people speak. Today numbering 4 million, the Kikuyu make up the largest percentage of Kenya's population. Although a well-defined Kikuyu ethnic group emerged only in the 17th century, it is theorized that the clans that made up the Kikuyu peo-

ple began moving into present-day Kenya from present-day southern SOMALIA during the great BANTU EXPANSION of the first millennium. The merging of multiple cultures produced an eclectic mix of Kikuyu rituals over the centuries. From the Thagicu the Kikuyu adopted ceremonial dances and initiation rites, which became common in Kikuyu culture. Young men and women were fully integrated into the social circles of the village, called *itura*, after circumcision and clitoridectomy ceremonies. After their initiation males became warriors, and the females' social responsibilities increased to include duties beyond the village proper.

According to oral tradition, Ngai, the Kikuyu god, commanded Gikuyu, the forefather of the Kikuyu, to build his home near Mount Kenya. Gikuyu settled in the center of the land. It was full of fig trees, so he named it the Tree of the Building Site (Mukurue wa Gathanga). Ngai sent Gikuyu a wife, Mumbi, who bore Gikuyu nine daughters. Along with one other child, these women became the progenitors of the 10 ancestral clans of the Kikuyu.

As early as the eighth century the proto-Kikuyu groups practiced clearing their woodlands for AGRICUL-TURE. Preparing land to sustain a single FAMILY required approximately 150 days of LABOR, so groups of men joined together to accelerate the process. These small groups (*mbari*) would clear a large plot of land and then divide it among themselves. Once the land was cleared, the *mbari* served as the political leaders of the area. The revered elders in each *mbari* were given the most power. Subsequent settlers (*ahoi*) could not become members of the ruling *mbari* council.

Famine was often a major problem in East Africa. Kikuyu agriculture suffered from the arid climate, and regular harvest failure affected the local *mbari* communities. Approximately every 70 years a major catastrophe struck that extended beyond the local *mbari*, and these severe famines resulted in massive death throughout the Kikuyu lands.

From the Thagicu the proto-Kikuyu learned irrigation techniques that became vital to their expanding agricultural Economy. Combined with their enterprising spirit, irrigation allowed them to produce enough food to sell to neighboring people, such as the Kamba and Maasai. They initially grew bananas, yams, millet, and sorghum. (Maize, cassava, and rice became important items in the 19th century, when the Kikuyu traded with European Merchants.)

See also: KIKUYU (Vols. I, III, IV, V).

Further reading: E. N. Mugo, Kikuyu People: A Brief Outline of their Customs and Traditions (Nairobi, Kenya: Kenya Literature Bureau, 1982); Godfrey Muriuki, People round Mount Kenya: Kikuyu (London: Evans Bros., 1985); David P. Sandgren, Christianity and the Kikuyu: Religious Divisions and Social Conflict (New York: P. Lang, 1989).

Kilwa (Kilwa Kisiwani) One-time trading center on the East African coast. Arabs and Merchants from the Iranian plateau established Kilwa as a trade center in the late 10th century. Spurred by a demand for Gold and Ivory, Kilwa became the preeminent coastal trading city in eastern Africa by about 1200. Kilwa was able to gain control of the gold exports from Sofala, a port city south of the mouth of the Zambezi River, through which MWENE MUTAPA gold flowed. By the end of the 15th century a series of internal struggles had greatly weakened the city's economic power. When the Portuguese seized Kilwa in 1505, Swahili traders responded by using other ports; within 10 years the city's role as a principal gold-trading center was greatly diminished.

See also: Arab Coastal Trade (Vol. II); Husuni Kubwa Palace (Vol. II); Kilwa (Vol. III); Portugal and Africa (Vols. III, IV, V); Shirazi Arabs (Vol. II); Swahili Coast (Vols. II, III, IV).

kingdoms and empires Historical records and the archaeological study of the ruins of palaces, mosques, royal cemeteries, and walled enclosures indicate that a substantial number of kingdoms and empires flourished in Africa between the fifth and the 15th centuries. A kingdom is a large territory or political unit that has a monarchical form of government usually headed by a king or queen. An empire, on the other hand, consists of a number of states or territories united by conquest or by diplomatic means and ruled by a central sovereign authority. Before the period of European colonization, Africa had many kingdoms, some large, most small, but usually inhabited by a single people or by a dominant cattle-raising people and a subject agriculturalist people. The major indigenous empires of West Africa encompassed vast territories and many different peoples under a single ruler.

In the lands of North Africa, collectively known as the MAGHRIB ("West," in ARABIC), empires flourished between 534 and 1554: first Byzantium and then, after the rise of ISLAM, the Caliphate, the empires of the ALMORAVIDS and the ALMOHADS, and the Ottoman Empire. In SUB-SAHARAN AFRICA, both kingdoms under local rule and empires under central rule flourished. By the 11th century ancient Ghana had transformed itself from a kingdom into an empire and began the process that culminated in 1464 with the rise of SONGHAI, the largest in-

digenous empire in the history of Africa. The kingdoms and empires of Africa were often highly complex and stratified societies that developed from modest beginnings as obscure villages, as commercial centers or depots established along trade routes, or as agricultural settlements. Although each was governed by its own political, social, and cultural beliefs, interregional trading probably exposed groups to different practices.

Dynastic rule was a feature of some African kingdoms. A dynasty is a series of rulers from the same FAMILY or a select group that maintains ruling authority over several generations. The royal line of the Christian kingdom of ETHIOPIA offers one such example. Known as the SOLOMONIC DYNASTY, it dates back allegedly to the marriage, about the 10th century BCE, of the Jewish king Solomon and the mythical Queen Makeda (queen of Sheba). According to Ethiopian legend, the son of this union, Menelik I, was considered the first dynastic ruler of the nation. The rulers of the ZAGWE DYNASTY gained control beginning in the 10th century, but they were violently overthrown by the Solomonic warrior king YEKUNO AMLAK (r. 1270-1285), who restored the dynasty to power.

The Importance of Diversification and Specialization Many kingdoms evolved because, once populations became self-sustaining, areas of specialization could be developed. One segment of the population would serve as an agricultural LABOR force to raise crops for sustenance and trade while others developed specialized skills and thus generated additional sources of income to bolster the ECONOMY. Specialists often included CRAFTS-PEOPLE, artists, and ironworkers, who all produced articles for trade. Specialized skills might also include the ability to perform religious rites as a way to reinforce ancient moral codes and religious values. Armies capable of defending the kingdom's resources represented another form of specialization. The kingdoms of ILE-IFE, GREAT ZIMBABWE, and KONGO show the effect of diversification and specialization on the development of kingdoms.

The 12th-century YORUBA kingdom of ILE-IFE in present-day NIGERIA was noted for its agricultural success in producing yams and oil palms and in raising livestock. Ile-Ife expanded as a result of cooperative work and the joining of villages. It had a central ruler or king and a profoundly important religious focus that fostered many areas of specialization, including the production of artistic metalwork. The layout of Ile-Ife, which included a royal compound on the city's interior and the farming

community on the outskirts, served as one of several early models for the cosmopolitan CITY-STATE.

The kingdom of Great Zimbabwe (c. 1100–1450) in southern Africa developed in a way similar to that of Ile-Ife, with farming serving as an important base. Although MAPUNGUBWE was the first kingdom in the region, Great Zimbabwe was the most notable, spread over 2.8 square miles (7.2 sq km) of open woodland and encircled by hills. Like Ile-Ife, the city of Great Zimbabwe was enclosed by a large wall, known as the Great Enclosure, which measured nearly 40 feet (12 m) high and had a circumference of approximately 800 feet (244 m). Equally notable were the odd shaped boulders that marked Great Zimbabwe's Hill Complex as a site of religious activities.

During the 15th century the KONGO KINGDOM grew even larger than Zimbabwe. The Kongo kingdom had landholdings of approximately 200,000 square miles (517,997 sq km) and a population estimated at between 4 and 5 million people. This large region was made up of six small states, each headed by a chief, who in turn was governed by the king, known as the *manikongo*. The Kongo people were primarily an agricultural society, but they also developed many diversified specialties that included weaving, ironwork, and the LOST-WAX PROCESS of casting metal. The goods they produced became valuable trade items.

The Importance of Trade The ability to engage in large-scale trade was also a common factor in many self-sustaining nations. The empire that began as the kingdom of KANEM, for example, was directly impacted by TRANS-SAHARAN TRADE ROUTES. In the early 1200s it developed lucrative trade networks that included sending large shipments of salt from Bilma, Agram, and other neighboring regions into the Sahel. Kanem also supplied alum to EGYPT and countries in the Maghrib, along with elephant tusks, ostrich feathers, live GIRAFFES, embroidered garments, and IRON weapons.

The most expansive trade links usually developed within regions that were in close proximity to the coast. Trade explains the rise in eastern Africa of the SWAHILI COAST region, which included approximately 170 city-states. These states extended along the coast from the southern region of present-day SOMALIA to present-day MOZAMBIQUE.

See also: Kingdoms and Empires of Eastern Africa and the Interior (Vols. II, III); Kingdoms and Empires of Equatorial Africa (Vol. II); Kingdoms and Empires of the Lower Guinea and Atlantic Coast (Vols. II, III); Kingdoms and Empires of the Maghrib (Vols. II, III); Kingdoms and Empires of Senegambia (Vol. II); Kingdoms and Empires of the West African Savanna (Vol. II).

Further reading: G. T. Stride and Caroline Ifeka, *Peoples and Empires of West Africa* (New York: Africana Publishing Corporation, 1971).

kingdoms and empires of eastern Africa and the interior There are two parts to the story of East Africa. One part traces the development of the Swahili trading states along the Indian Ocean coast that developed as a result of pre- and post-Islamic Arab trade. These mercantile city-states were wholly directed toward the sea and commerce and, until the 19th century, had little direct political impact on inland peoples; they were mainly transfer points for IVORY, GOLD, and other trade goods to their final destinations outside Africa. The second part records the rise of the inland kingdoms that resulted from the migration of Bantu-speaking peoples into the region.

Arab Coastal Kingdoms The East African coast was known to Greek and Roman traders of the first centuries CE. Arab traders settled in the region and intermarried with the local peoples, but there is no record of their living anywhere but in existing fishing and trading communities. The rise of ISLAM in the seventh and eighth centuries helped boost INDIAN OCEAN TRADE and the Arab presence along the coast. In the eighth century Shiite refugees from the Arabian Peninsula who were fleeing persecution by the dominant Sunni sect settled along the East African coast. They also intermarried with the local peoples, learned their language, and began trading with the rest of the Muslim world. Arab writers of the time called this portion of the coast the "Land of ZANJ." By the 13th century ARABS had also successfully established colonies along the eastern coast, including MOGADISHU, LAMU, MOMBASA, KILWA, PATE, and SOFALA, where they traded slaves, ivory, and gold.

African ivory, easier to carve than ivory from India, was especially prized in China and even in India, where it was used to make ceremonial objects and sword hilts.

The city-states along the coasts were commercial rivals but rarely military rivals. One historian notes that until the Portuguese arrived in the 15th century, there is little record of piracy. Relations with the inland peoples were generally good, as well, since it was to the advantage of the commercial states to stay on good terms with those who provided the goods that made their cities prosperous. There were occasional attacks from inland, often in retaliation for cattle raids or slave raids staged by rulers of the coastal cities, notably the sultans of Kilwa. These sultans gained their wealth from the Sofala gold trade to the south, and they did not fear risking a small portion of their wealth if it might eventually return greater gains. Leaders of other coastal cities were more cautious.

The Arab coastal cities never developed any kind of central authority or transformed themselves into a united kingdom or trading empire. They maintained their independence until the early 1500s when the Portuguese vaders established a new kingdom called BUNYORO-KITARA, HINDA clan leaders, who claimed to be direct descendants of the Chwezi rulers, moved south to establish tutsi monarchies in regions already inhabited by Bantu-

speaking HUTU farmers.

Linguistic and archaeological evidence and the oral traditions of the modern peoples of the region provide most of the information available about the kingdoms of the interior before the 19th century.

began a systematic conquest of the East African coast.

Kingdoms of the East African Interior With some exceptions, the East African interior is the story of peoples rather than kingdoms. Governance was local—by clan or village—rather than by central authority. In northwestern TANZANIA, for example, the Bantu-speaking Sukuma and Nyamwezi peoples were governed by chiefs called ntemi, whose duties were as much religious as political. This style of governance spread southward to include the Nyamwaga, the Hehe, the Safwa, and other peoples of the region. The other inhabitants of the region were the Nilotic, or Nilo-Saharan-speaking, peoples who moved into the northern and northwestern parts of East Africa under pressure from the Cushitic OROMO peoples from the Horn of Africa. They, as well as the Oromo, lacked a tradition of kingship; individual leaders were less important than the elders of the clans. Exceptions occurred where Nilotic peoples established dominance over peoples who previously evolved a form of political leadership. Such a kingdom was founded by the LUO people at the beginning of the 15th century, displacing an earlier kingdom ruled by the CHWEZI DYNASTY that had flourished in the lake region.

The lake region, Great Lakes region, and interlacustrine (meaning "between the lakes") region are the names given to the area of land between Lakes

Albert, Victoria, Tanganyika, Kyoga, and Edward.

The Chwezi rulers were known for their development of several sites, including KASONKO, Mubende, BIGO, Bugoma, Kibengo and Munsa, in what is now western UGANDA. At Bigo are the remains of an extensive earthen and stone channel network more than 6 miles (9.6 km) long that is thought to have encompassed both the capital and an ample grazing pasture for herds of cattle. These ditches also indicate that the Chwezi were sufficiently well-organized to field large teams of laborers to construct such a system.

In the early 15th century, Nilotic Luo-speaking people from present-day Republic of the SUDAN took over most of the KITARA COMPLEX, a region first unified by the Chwezi Dynasty during the 15th century. As the Luo in-

Further south are the ruins of an extensive city called GREAT ZIMBABWE, after which the present-day country of ZIMBABWE is named. At its peak between the years 1100 and 1450, Great Zimbabwe supported a population estimated between 10,000 and 20,000 people in the city and the surrounding valley. Built by the Bantu-speaking SHONA people and supported by a local economy based on AGRICULTURE and cattle, Great Zimbabwe was the center of a flourishing trading empire that sent gold and other trade goods as far east as the Arab trading towns on the Indian Ocean coast. There is some speculation based on the monoliths and sculptures found in the ruins that the city was also a religious center. By about 1450, however, the balance of trade had shifted to the north, and the city was abandoned. It is thought that local resources, including salt, had dwindled to dangerously low levels.

South of Great Zimbabwe, on the borders of present-day ZIMBABWE, BOTSWANA, and SOUTH AFRICA, lay the city of MAPUNGUBWE, claimed by some to be South Africa's first urban center. Having started as a large village, it rapidly developed into a town of perhaps 10,000 people. Mapungubwe was abandoned during the 12th century, very possibly because trade routes to the coast shifted northward and became dominated by Great Zimbabwe as that city grew into its prime. Both Great Zimbabwe and Mapungubwe, like other settlements of the Bantu speakers, were generally ruled by chiefs who had considerable power but who had to consult the elders on matters of importance. These settlements were highly stratified according to age, wealth, and gender.

Further south, in the Transvaal region of present-day South Africa, the Bantu speakers called Sotho-Tswana began to gather into larger settlements in the 13th and 14th centuries. The Fokeng and the Rolong were two of a number of powerful dynastic chiefdoms that started to emerge in the region. The Fokeng chiefdoms spread southward, and the Rolong chiefdoms spread over lands controlled by peoples of the KALAHARI DESERT, who either accepted Rolong rule or moved further west across the Kalahari. The Rolong cities developed as centers of farming, cattle raising, and commerce and featured a strongly hierarchical social structure. At its height in the late 16th century, Taung, the capital of the Rolong chiefdoms, had a population of as many as 15,000 to 20,000 people. The great kingdom of the Zulu peoples, so closely associated with this region in the popular mind, did not rise until the 18th century.

See also: KINGDOMS AND EMPIRES (Vols. II, IV); KINGDOMS AND EMPIRES OF EASTERN AFRICA AND THE INTERIOR (Vol. III); SWAHILI COAST (Vols. II, III, IV).

kingdoms and empires of the Lower Guinea and Atlantic coast In West Africa the Lower Guinea coast was home to several important kingdoms. Below the GAMBIA RIVER lived the MANDE, among the last people to settle along the coast. The kingdom of GABU, which they founded around 1250 in what is now GUINEA-BISSAU, was originally a tributary state of the MALI EMPIRE and provided Mali, which controlled the GOLD-producing regions of the upper SENEGAL RIVER and the upper Niger River, with access to the sea. The Gabu kingdom held power over various indigenous, non-Mande chiefdoms, such as the Kokoli, the Biafada, the Niumi, and the Badibu, that it conquered and reduced to servitude. Contributing to Gabu's autonomy in the late 15th and early 16th centuries was the weakening of Mali by attacks from the growing SONGHAI Empire. The Gabu state survived until the 19th century.

Farther down the Lower Guinea coast were the kingdoms of BIGO, BONO, BENIN, ILE-IFE, OYO, Nri, Ganeboafo, and AKAN. They evolved from the cultures of coastal peoples such as the Akan, the BRONG, the GA-DANGME, the EDO, and the peoples of YORUBALAND, whose success was intrinsically linked to the development of IRON technology. This technology enabled them to produce more crops and the appealing trade goods that brought them prosperity.

The Brong developed a site at Bigo between 965 and 1125 along the coast of what became modern GHANA. Bigo was a trading center from the 11th century onwards and reached its peak in the 14th century. At its height, 5,000 people lived in the compounds within the settlement. Archaeological evidence indicates that the city was divided into five different districts soon after the establishment of the permanent trade route to JENNE in the first half of the 15th century. Little else is known about Bigo other than that leadership fell to clan leaders rather than to any central authority. Trade was more important than political life.

Bono, located where the forest and the savanna meet, was a center of trade for the region, especially for gold and kola nuts (prized as a nonalcoholic stimulant by Muslims), which Mande traders from the north sought out for the Arab trade. Bono quickly dominated nearby settlements. Bigo and Bono gave rise to the Akan kingdoms of the 15th century.

Prior to 1400 the Ga-Dangme settled such sites as Gbegbe, Little Accra, Prampram, and Lolovo. These settlements supplanted Ladoku and Shai, which had emerged

between 600 and 1400. Life in these newer settlements revolved around pastoralism, fishing, the production of salt, and the cultivation of crops.

The YORUBA people established both Ile-Ife and Oyo. According to tradition, Ile-Ife was ruled by ODUDUWA, who founded it in the 11th century. Ile-Ife became one of the first kingdoms south of the Sahel. The sovereign power of the king was based on common territorial residence, common law, and his authority over the various Yoruba-speaking states. The city-states that made up the kingdom were organized around one city and its surrounding villages. Archaeological evidence suggests that the Ile-Ife dynasty was overthrown in the 16th century. This evidence includes the disappearance of potsherd floors—found throughout the kingdom from the 12th to the 16th century—that suddenly vanished from the local ARCHITECTURE.

The Oyo kingdom, which is believed to have evolved at approximately the same time that Oduduwa founded Ile-Ife, was another major center. There the Yoruba traded with peoples of the Sahel and the forest region. It became a substantial city by the 14th century but did not reach its zenith of imperial power until the 17th century.

The other major kingdom, Benin, was located southeast of Ile-Ife and became a kingdom in the 12th century. In the 14th century the people of Benin asked the king of Ile-Ife to send them a prince. The rule of the prince, who was named Oranyan, was limited by the powers of the local chiefs, known as *UZAMAS*. It is not clear whether or not the *uzamas* were allies of the king of Ile-Ife because the fourth ruler of Oranyan's dynasty battled with the *uzamas* to gain more power. He ultimately succeeded and upon his victory built a palace in his own honor and established titles as grants rather than birthrights. The *uzamas* did not concede, however, and still exercised their power until the 15th century, when an autocracy was installed under the leadership of EWUARE (r. 1440–1480).

Under Oba (King) Ewuare, the city of Benin was renamed Edo. During his rule, which lasted from 1440 to 1473, the political organization of the empire was created. Three groups of titled chiefs—the *uzamas*, the palace chiefs, and the newly created title of town chiefs—were responsible for Edo's leadership. During this period, Ewuare conquered the eastern and southern Yoruba territories, thereby consolidating the neighboring regions into his empire. Ewuare maintained Edo's independence from European control and established a peaceful relationship with the Portuguese upon their arrival to the region in 1472.

By the end of the 15th century at least 12 small kingdoms of coastal peoples, including Afutu and Gomoa, could be counted among the major kingdoms of Benin and Oyo. These major kingdoms held the reins of trade with other states in the region, a factor that made it very easy for the Portuguese to tap into the vast trading network by establishing an economic relationship with a few major kingdoms.

Atlantic Coast Kingdoms Kingdoms south of the equator on Africa's west coast originated with Bantu speakers and flourished between the 13th and 17th centuries. The kingdoms of Loango and KONGO had governments that were generally built on clan structures. AGRICULTURE, cattle-raising, and trade were the important elements in their economies. Toward the end of the 15th century, the kingdom of Loango, north of the Congo River, was settled by the Bantu-speaking Vili people.

To the south of the Congo River lay the KONGO KING-DOM, which was formed by Bantu-speaking peoples in the 14th century. It occupied an area stretching into what is now ANGOLA and the Democratic Republic of the CONGO.

The Kongo kingdom was ruled by a king, the manikongo, who was elected by a council of the ruling elite and presided over lesser kings and local hereditary governors. The manikongo ruled over a network of settlements spread out over a large geographical area. By the 14th century a sophisticated trading system with widely accepted currencies, including raffia cloth and shells, gave the various settlements of the Kongo kingdom a sense of unity.

See also: GOLD COAST (Vol. III); GABU (Vol. III); KINGDOMS AND EMPIRES (Vols. II, IV); PORTUGAL AND AFRICA (Vol. III, IV, V).

kingdoms and empires of the Maghrib The history of North Africa is almost entirely that of empires rather than kingdoms. From 428 until 534, the Kingdom of the Vandals, founded by invading Germanic warriors, supplanted the Western Roman Empire in the lands bordering the MEDITERRANEAN SEA. In 534 present-day ALGE-RIA and TUNISIA were subsumed into the Byzantine Empire, whose dominion lasted until 675, when all of North Africa fell to Muslim invaders and became part of the Caliphate, or Arab Empire. This included the Berber kingdoms of FEZZAN and LIBYA, in central North Africa. In 909 Algeria and Tunisia came under the control of the FA-TAMIDS, who ruled the region until 1015, and then the Hammadid dynasty, which ruled from 1015 until 1152. The empires of the ALMORAVIDS, centered in present-day MOROCCO, and the Berber ALMOHADS contended for dominion from 1152 until 1360, when the Almohad empire gained firm control and united the MAGHRIB for the first time under a single ruler. The region remained under Almohad control until it became part of the Ottoman Empire in 1554.

From the fifth to 14th centuries and later, the cities of the Maghrib were the African end points of the vast trans-Saharan networks of trade routes that brought GOLD, foodstuffs, and METALWORK from SUB-SAHARAN AFRICA for shipment to Europe, the Middle East, and

other lands that ringed the Mediterranean. The African goods were traded for European textiles, COPPER, beads, jewelry, and other items.

See also: ISLAM, INFLUENCE OF (Vols. II, III, IV, V); KINGDOMS AND EMPIRES (Vols. II, IV); OTTOMAN EMPIRE (Vol. III); TRANS-SAHARAN TRADE ROUTES (Vol. II).

kingdoms and empires of Senegambia Arab historians of the 10th and 11th century writing about the SENEGAL RIVER mention a number of black African states along its banks, the most important of which were TEKRUR and SILLA, just up river from the salt-exporting coastal town of Awil. It is thought that Tekrur, founded by the ancestors of the TUKULOR people, was established as early as the first century CE. By the 10th and 11th centuries it had become an orderly kingdom with a large army and an important commercial center, shipping GOLD and salt to North Africa in exchange for wool, COPPER, and BEADS AND JEWELRY, among other items. The local ECONOMY depended on farming, raising cattle, camels, and goats, and weaving the cloth that gave Tekrur considerable fame. Tekrur was one of the first kingdoms in western Africa to accept ISLAM and became for a time the staging area for a JIHAD, or holy war, against non-Muslim elements of the SANHAJA BERBERS, who were persecuting Muslim missionaries.

By the 11th century the GHANA EMPIRE, located further inland between the Niger and Senegal rivers, was the most important power in West Africa and had incorporated Tekrur as a semi-independent state within its empire. Eventually Tekrur joined forces with the militant Islamic force later known as the ALMORAVIDS in a war that led to the conquest in 1076 of Ghana's capital at Kumbi Saleh. Ghana's fall, however, did not increase Tekrur's power. The FULANI and WOLOF peoples, among others, carved kingdoms from Tekrur territory and weakened it. The WOLOF EMPIRE, originally a confederation of small, independent village-states in Walo, eventually consisted of the states of Kayor, Baol, and Walo and the former SERER states of Sine and Saloum, the rulers of each acknowledging kinship with the Wolof ruler, known as the burba jolof.

The Wolof system of government, based on individual wealth and the preservation of personal privilege and power, became one of the most autocratic systems of government in West Africa. Hereditary griots sang the praises of the divine leader and their aristocratic masters and transmitted the history of the people from generation to generation. A rigid caste system was in place, made up of royalty, nobility, free persons, and a class of forced laborers. Military service was an important element in Wolof life. In the early 16th century the Wolof empire could field an army of 10,000 CAVALRY and 100,000 foot soldiers. Islam made almost no inroads in this society, which

owed its achievements to few outside influences. The empire began to decline in the 16th century when Kayor, one of its constituent states, asserted its independence.

The former Serer states were similar to the Wolof empire in their deification of the king, or *bur*, and their rigid class structure. At the top was an influential warrior class from which rulers, soldiers, judges, and tax collectors were selected; at the bottom were those bound to domestic and agricultural service. The underclass did contribute to the growth of the Serer states, though, through their advanced farming techniques, which included crop rotation and the swampland cultivation of rice. The Serer states vigorously resisted conversion to Islam.

See also: KINGDOMS AND EMPIRES (Vols. II, IV); SENEGAMBIA (Vol. III); SENEGAMBIA REGION (Vol. IV).

kingdoms and empires of the West African savanna The West African savanna was home to the three great empires of Africa before 1450 (GHANA, MALI, and SONGHAI), as well as numerous smaller, often tributary, kingdoms.

Ghana Empire One of the oldest states in West Africa, founded according to some scholars as early as 300 CE, ancient Ghana was a powerful GOLD-trading kingdom situated between the SENEGAL RIVER and the Niger River, 500 miles (805 km) northwest of the present-day nation of GHANA. Originally called OUAGADOU by its SONINKE founders, the kingdom later adopted the name *Ghana*, or "war chief," after the title of the ruler, who enjoyed semidivine status as both king and chief priest of all the traditional cults.

By 1068 Ghana was the largest and wealthiest state in West Africa. The capital, KUMBI SALEH, was the most important trading center of the region, where salt, horses, and luxury goods from North Africa were exchanged for gold, ostrich feathers, IVORY, and other goods. The GHANA collected customs duties on all these goods. Kumbi-Saleh was actually two connected towns: Kumbi-Saleh proper was the Muslim section, with commercial areas, 12 mosques, and many North African merchants and Muslim scholars in residence. Set apart from this was the royal city, where the palace of the ghana was located. Buildings there were constructed in the traditional mud-and-thatch style, in contrast with the stone buildings of the Muslim quarter. Between these two were the houses of Soninke commoners. ISLAM was the religion of the commercial class, but, as commonly happened in many African societies, most Soninke practiced their traditional religion.

To govern the empire, which included many non-Soninke peoples, two types of provincial governments were used. In Soninke regions, the governor was often a close relative or friend of the *ghana*; in non-Soninke provinces, the governor was the local ruler selected according to local custom and confirmed in office by the

ghana. In return, after mutual exchanges of honors and expensive gifts, the ghana provided protection, the rule of law, and opportunities for trade. An important factor that enabled ancient Ghana to extend its borders was its military prowess. In the 11th century Ghana could field an army of 200,000 infantry and CAVALRY. The Soninke probably learned early on how to work IRON. Their well-equipped army carried metal swords and hurled iron-tipped spears and arrows at foes armed sometimes only with wooden war clubs and stones.

The rituals of the royal court were both splendid and rigid. The *ghana* held audiences inside a magnificent pavilion of state, which was guarded by armed warriors bearing shields and swords decorated with gold and by the king's constant companions, dogs in collars made from gold and silver. No petitioner was allowed to address the *ghana* directly. Non-Muslim petitioners approached the *ghana* on all fours, with dirt sprinkled on their shoulders. On tours of his kingdom, wild animals were driven into a town in advance of the *ghana*'s arrival, to signify his power over man and beast.

Ghana fell in 1076 after a 14-year JIHAD, or holy war, led against it by the SANHAJA BERBERS, Muslim neighbors to the north who founded the Almoravid empire and were bent on purifying the "pagan" Soninke people of Ghana. Undoubtedly they were also interested in gaining control of the gold trade. Although this takeover was temporary and Ghana reasserted control over the empire at the beginning of the 12th century, Ghana never fully recovered from the Almoravid invasion. Internal discontent, fueled by rivalries between client states as well as the desire of local chiefs to stop paying tribute to the central government may have been contributing factors. This was compounded by the fact that during the 11th and 12th centuries new gold fields and trade routes made Ghana less important to the gold trade. By the 13th century Ghana had lost its trading power and dispersed into small states. The power vacuum in the region was filled by the rise of the SUSU kingdom, also a warrior state ruled by a high priest-king. Susu acquired much of the territory of Ghana and existed until it fell, in 1235, to the rising power of the MALI EMPIRE.

Mali Empire Mali, founded in the 13th century by the MANDINKA prince SUNDIATA (r. 1235–1255), became heir to the Ghana Empire and the largest empire in West Africa up to that time. While Ghana was supreme, the Mandinka lived in scattered settlements between the upper reaches of the Senegal and Niger rivers. The Mandinka city

of KANGABA was founded in response to the despotic rule of the Susu king SUMANGURU (r. c. 1220), whose tyranny forced merchants to flee from Kumbi, thereby ruining the former capital of Ghana as a trading center. Sundiata's forces crushed the Susu at the battle of KIRINA, razed Kumbi, and destroyed all resistance within the kingdom of Susu. Sundiata then molded the conquered lands into an empire by restoring them to the rule of their rightful kings, not as independent monarchs but as sub-kings under his authority. In this way Sundiata became the first mansa (king) of Mali. He built up the region as an agricultural center, with COTTON as the prime crop. He captured the WANGARA GOLD FIELDS and diverted the gold trade through the city of NIANI, which attracted merchants from North Africa. The gold trade, plus the reputation Sundiata built for law and justice, made Mali prosper.

A mansa of Mali was expected to give expensive presents to his followers. Victorious warriors were given anklets, bracelets, necklaces, and other gifts and ornaments. The most distinguished received an enormous pair of trousers—the wider they were, the more esteemed was the wearer.

Dynastic disputes and power struggles following the death of Sundiata's son Mansa ULI (r. 1255-1270) left the kingdom in disarray until the most important ruler of Mali, Mansa MUSA I (1312-1337), came to power. He restored order and, because of his famed pilgrimage, or HAJJ, to MECCA (1324-26), he advertised the power and extent of his empire throughout the African and Muslim worlds. Mansa Musa was a strict Muslim who established ISLAM as the religion of the nobility and commercial class. Under his rule, the city of TIMBUKTU became an important center of trade as well as Muslim scholarship and law, adding further to the renown of Mali. This adherence to Islam also helped Mansa Musa consolidate his empire. Although his position as a semidivine priest-king of the Mandinka people might have worked to his disadvantage in the many non-Mandinka areas of Mali, when the rulers of those areas converted to Islam, they had a religious obligation to obey him as long as he acted justly. Thus he achieved unity and extended the greatness of his empire.

Mali's decline was gradual and was brought on by a combination of weak rulers and frequent struggles for power. By late in the 14th century, however, Mali had suffered substantial blows from which it never recovered, first at the hands of the MOSSI STATES, which captured TIMBUKTU in the late 1330s, and then from SONGHAI, which rebelled and gained its independence in the 1460s.

The BERBERS and TEKRUR nibbled at its western flanks. After 1464 all that remained was the Mandinka homeland. Songhai became the dominant power in the region. The Mali Empire continued its gradual decline until the mid-17th century.

The Mossi States The Mossi states were located to the southeast of Mali. By the 16th century five Mossi states had formed in the region of the upper VOLTA RIVER. These included OUAGADOUGOU, YATENGA, Nanumba, MAM-PRUSI, and DAGOMBA. Ouagadougou became the Mossi capital about 1495, when the first king, called the mogho naba, reigned. These states managed to maintain their independence until the 19th century when they fell to French colonial forces.

The Songhai Empire After Songhai declared its independence from Mali, it rapidly surpassed Mali in size and became the largest empire of West Africa. The original peoples of the area were the Da, who were farmers, the Gow, who were hunters, and the SORKO, fishermen whose boats gave them great mobility along the Niger River. The Sorko established a tyrannical dominance over the Gow and the Da that lasted until sometime between 690 and 850, when nomadic Zaghawa invaders from the Lake Chad region overran the Sorko, established the ZA dynasty, and began the Songhai state. The first important Za ruler was KOSSOI (r. c. 1000), who converted to Islam and moved the capital to the city of GAO, which was closer to the TRANS-SAHARAN TRADE ROUTES. Gao gradually attracted merchants from North Africa and became a major commercial center. The success of Gao made it attractive to Mali, whose army captured the unfortified city during the 13th century.

Not yet a military power, Songhai chafed under Malian rule. It gained its independence after the death of Mali's Mansa Musa I (d. 1337) but was mainly involved in fending off attacks from neighboring Mandinka, Mossi, and Tuareg peoples. The kingdom expanded slowly until the reigns of the warrior Sunni ALI (c. 1464-1492) and Askia MUHAMMAD TOURÉ (r. c. 1493-1528), who usurped the throne in 1493 and ruled until 1538. It was under Sunni Ali and Askia Muhammad that the Songhai Empire acquired most of its vast territory.

By all accounts Sunni Ali was a tepid Muslim, a fact that incurred the wrath of the ulama, Timbuktu's religious leaders, who considered him an infidel. However, as a semidivine king in the minds of traditional believers, Sunni Ali was all-powerful. Sometimes arbitrary or savagely cruel, he was also an outstanding soldier and strategist. His cavalry, according to Songhai oral tradition, never lost a battle. His large fleet of war canoes both protected the empire and helped it expand along the Niger. Sunni Ali captured JENNE in 1473, giving Songhai access to the gold resources of the region. In 1483, at the battle of Jiniki To'oi, he shattered the power of the Mossi but never incorporated them into the empire. Perhaps to

break the Muslim hold on trans-Saharan trade, he opened the empire to the Portuguese, allowing them to set up a trading outpost at Wadan, near the Atlantic coast.

Askia Muhammad, in contrast, was a devout Muslim. To solidify his power, he won the loyalty of his fellow Muslims with royal patronage and attention to their religious needs. To gain the support of the rural Songhai people, he made no attempt to convert them to Islam and allowed the Songhai chief priest to hold a high office in his government. He reorganized the government, deftly combining decentralization and strong central control and encouraged trade and education. In 1499 he began to send his armies westward. By 1507 his territorial conquests extended as far as Galam, at Mali's westernmost border, near TEKRUR. By 1513 he had marched southeast into the HAUSA STATES and plundered all its major cities except for KANO, which offered fierce resistance. He attacked the sultanate of Air (on the AIR MASSIF) in an attempt to defeat the TUAREGS and control Hausa trade. His success did not last, however. His allies, especially the Hausa state of Kebbi, rebelled, and the Hausa states once again became free.

Hausaland, located to the southeast of Songhai, was a group of large and small city-states that arose between the 10th and 11th centuries. Kano, Katsina, Kebbi, Kwararafa, Nupe, and Zazzau (with its capital of Zaria) were among the most notable. Although these states were unified culturally, they never established themselves as a kingdom or empire. When Kebbi broke free from Songhai in 1516, it assumed control over most of Hausaland.

In the last decade of Askia Muhammad's life and for the 50 years that followed, Songhai was shaken by dynastic struggles. By 1591 it was past its prime. That year, the Songhai army was defeated by the firearm-bearing forces of MOROCCO at the battle of Tondibi, near the Songhai capital of Gao. The collapse of Songhai was immediate. Moroccans occupied Gao, Timbuktu, and Jenne and established a local government at Timbuktu. The Moroccan victories all but destroyed trans-Saharan trade. Law and order in the region collapsed. The Tuaregs, the Mandinka, the Fulani, and the Mossi raided the lands of their former overlords, and the Moroccans themselves were more interested in taking what gold they found in Songhai cities than in developing large-scale commercial ventures. In this way, the fall of Songhai caused the economic collapse of the region.

Kanem-Bornu The empire of KANEM-BORNU (sometimes called the KANURI empire, after its founding people)

lay to the east and north of Songhai. Kanem-Bornu established its own sphere of influence to the north, across the Sahara, far distant from Mali and Songhai. The kingdom of KANEM, founded by the nomadic Kanuri people, emerged around 800 CE and built its wealth on its domination of the trade routes to FEZZAN and Tripoli on the Mediterranean coast, to CAIRO in EGYPT, and to the Arab traders of East Africa. It exported gold, ivory, and other products in exchange for, among other items, salt, COPPER, and horses. It is thought that by the 11th century Kanem had largely converted to Islam. By 1230, led by mais (kings) of the SEFUWA dynasty, it had expanded its territory as far north as Waddan, more than 1,000 miles (1,610 km) from its capital at NJIMI.

Pressured for years by attacks from the nomadic BU-LALA people to the east, the people of Kanem fled west, abandoning much of their Saharan territory. The Sefuwa *mai* founded their new capital in BORNU about 1386. For a time Bornu and Bulala-dominated Kanem were separate states, but in 1526 Bornu regained control of its former lands. One can properly speak of the trading empire of Kanem-Bornu after this time. Kanem-Bornu forged trade links with its neighbors, once again dominated the trade routes to North Africa, and competed with Songhai to expand into the Tuareg sultanate of Aïr and into the Hausa States. When Songhai collapsed in 1591, Kanem-Bornu was the most powerful empire in West Africa.

See also: Islam, influence of (Vols. I, II, III, IV, V); kingdoms and empires (Vol. II, IV); kingdoms and empires of west africa (Vol. III).

Further reading: Khephra Burns, Mansa Musa: The Lion of Mali (San Diego, Calif.: Harcourt Brace & Co., 2001); Nehemia Levtzion, Ancient Ghana and Mali (London, Methuen, 1973); Carol Thompson, The Empire of Mali (New York: Franklin Watts, 1998).

Kinshasa Important trading center, located on the Congo River about 320 miles (515 km) from the Atlantic Ocean, in present-day Democratic Republic of the CONGO. Although little is known about the early settlement of Kinshasa, by the 14th century it had become one of the most important ports of the KONGO KINGDOM.

See also: CONGO RIVER (Vol. I); KINSHASA (Vols. III, V); CONGO (Vol. III).

Kirina Ancient MANDE city in present-day Republic of MALI. In the 13th century Kirina was the site of an important battle between the SUSU and Mande. The early Mande inhabitants of southwestern Mali united under central rule in the 12th century. In the early 13th century, however, Mande peoples, including the Camara, Keita, Konate, and Traore clans, were confronted by Susu invaders. Under the leadership of SUNDIATA (r. 1235–1255),

the united Mande defeated the Susu, who were led by SUMANGURU (r. c. 1220), at the Battle of Kirina. The victory not only became a symbol of ancient Mali's emerging power but, since the Susu leadership had been anti-Muslim, it also enabled ISLAM to spread southward into the SUDAN.

See also: KEITA CLAN (Vol. II); MALI EMPIRE (Vol. II).

Kiswahili Language spoken among the various groups along Africa's Indian Ocean coast in regions of present-day SOMALIA, KENYA, TANZANIA, UGANDA, MOZAMBIQUE, and the COMOROS (countries whose shores collectively make up the SWAHILI COAST). Though it is difficult to ascertain information on the early development of Kiswahili, language historians believe that a form of proto-Kiswahili may have been spoken by trading communities in the region as early as the ninth century.

True Kiswahili did not emerge until the 13th century, when extensive coastal trade between Arab and African MERCHANTS required a common tongue in which to conduct business. Early Kiswahili was a Bantu-based language that had many borrowed words—up to 50 percent in some poetic forms—from the ARABIC language. The earliest written forms of true Kiswahili are probably East African folk tales written in Arabic script in the early 17th century.

Kiswahili stands out among African languages because it appears as a written language a few hundred years prior to the arrival of Europeans.

In many East African coastal communities, Kiswahili served as the main language or, at the very least, as a second language. Today, it is considered one of the 12 major languages of the world.

See also: Arab Coastal Trade (Vol. II); Indian ocean Trade (Vol. II); Kiswahili (Vol. III); Language Families (Vol. I).

Further reading: Rocha Chimerah, Kiswahili: Past, Present, and Future Horizons (Nairobi, Kenya: Nairobi University Press, 2000).

Kitara Complex Collective name for kingdoms and smaller chiefdoms located in the Great Lakes region of present-day northwest UGANDA. The term *complex* is used to emphasize the multiethnic nature of the region as well as to point to the varied traditions, both ritual and political, that characterized the region. Sometimes referred to as an empire, the Kitara Complex traced its roots to the

middle of the first millennium CE, when Nilotic peoples migrated to the region from what is now the Republic of the SUDAN. During the 10th and 11th centuries large numbers of Bantu-speaking agriculturalists began moving into the region from the west, joining the Nilotic pastoralists. The mixing of these cultures led to the rise of the Tembuzi kings, who reigned until the middle of the 14th century. Tembuzi rulers were succeeded by a new line of rulers, the CHWEZI DYNASTY, which established the first semi-centralized system of government in the Kitara Complex.

According to oral tradition, the greatest ruler of this period was the semimythical warrior king, NDAHURA. Ndahura eventually expanded his holdings and transformed them into an empire extending over much of the Great Lakes region of East Africa, as far south as presentday RWANDA. However, Ndahura had difficulty maintaining control over his empire. He was succeeded by his son WAMARA, who endured an equally unstable reign. For Wamara, the biggest obstacle to stability was the massive immigration into the Kitara Complex of LUO-speaking pastoralists from the north. Striving to appease them, Wamara gave many high-level posts to the leaders of the new arrivals. The immigrants were not satisfied, however, and they ultimately rose in rebellion, overthrowing the Chwezi aristocrats. Soon the Luo, led by their own aristocratic BITO clan, founded Bunyoro (also known as BUNY-ORO-KITARA), as well as a number of other states, including TORO and parts of NKOLE and BUGANDA. For their part the HINDA, a clan of aristocrats from the former Chwezi states of the Kitara Complex, moved south to found new states.

See also: BUNYORO (Vols. III, IV).

Kongo (Bakongo) Bantu-speaking people of present-day ANGOLA, Republic of the CONGO, and Democratic Republic of the CONGO. Several groups, including the SUSU, Pombo, Solango, and Ashiluanda make up the Kongo people. They all speak the Bantu language of Kikongo.

Kongo ancestors lived in the Congo forest, in Central Africa. In the 14th and 15th centuries, the Kongo developed a loose confederation of local states that would become the KONGO KINGDOM. The coastal Kongo region was sparsely populated, but the central area was lush with rich soil and was densely populated. AGRICULTURE became the predominant subsistence activity of these early Kongo people.

See also: KONGO (Vols. III, IV).

Further reading: Wyatt MacGaffey, Religion and Society in Central Africa: The BaKongo of Lower Zaire (Chicago: University of Chicago Press, 1986); Robert Farris Thompson and Joseph Cornet, The Four Moments of the Sun: Kongo Art in Two Worlds (Washington, D.C.: National Gallery of Art, 1981).

134 Kongo kingdom


Kongo kingdom Bantu-speaking state in western Central Africa that became a powerful trade kingdom in the 15th century. At the height of its influence, the Kongo kingdom covered much of the area along the Atlantic coast to the south of the Congo River and spread east as far as the Kwango River. In the 12th century the area that would become the Kongo kingdom was settled by agriculturalists. By the beginning of the 15th century many of the small, loosely organized farming communities had formed a cohesive kingdom. The settlement of MBANZA KONGO, located on the Congo River, became the center of this early kingdom.

The Kongo kingdom was strategically located at the junction of several West African trade routes. This enabled the Kongo king, known as the *manikongo*, to secure adequate wealth to dominate neighboring peoples. The *manikongo*'s means of conquest were generally peaceful, relying more on alliances and intermarriage than on warfare, and he increased his kingdom's wealth by levying taxes on the surrounding provinces. The *manikongo* managed a delicate balance of complex alliances in the king-

dom through his distribution of prestige items to his supporters. One such prestige item was captives. All captives from conquests belonged exclusively to the *manikongo*, who then redistributed them.

The ECONOMY of the early Kongo kingdom was based on trade and subsistence farming. Women typically tended the fields, while the men were responsible for more LABOR-intensive tasks, such as clearing forestland and building homes. The men also tended to the palmtree crops, which were valuable sources of wine, fruit, oil, and raffia.

The Kongo kingdom was exposed to European culture around 1483, when Portuguese explorers landed on the coast. The Kongo people, also known as Bakongo, were surprisingly receptive to the Europeans, and a number of Kongo emissaries even returned to Portugal along with the explorers. In 1491 the Portuguese returned to Kongo, but this time with Christian missionaries. Shortly thereafter the reigning *manikongo*, Nzinga Mbemba, converted to Christianity. (He later renounced the religion.) After a period of civil strife Nzinga Mbemba's son, a con-



This nineteenth-century illustration of Kongo people shows African peoples through European eyes. @ Leonard de Selva/Corbis

vert who adopted the Christian name Afonso I (1506–1543), came to the throne. Admiring Portuguese material culture, especially firearms, Afonso requested that the Portuguese king send him firearms, mercenaries, teachers, and artisans to teach the Bakongo their European trades. During Afonso's reign, the Portuguese took advantage of their friendly relationship with the Kongo kingdom, trading extensively at Kongo markets up and down the Atlantic coast. In time they were able to undermine the *manikongo*'s ability to distribute prestige goods by directly trading such goods at the local markets. In this way the Portuguese destroyed the alliances that the *manikongo* held in balance.

By the beginning of the 16th century Portugal had begun pressuring the people of Kongo into supplying them with captives taken from surrounding villages. In return, the Portuguese traded firearms, and they also assisted the Bakongo in the continuing warfare that stemmed from the raids that they instigated.

See also: Afonso I (Vol. III); Kongo Kingdom (Vol. III); Portugal and Africa (Vols. III, IV, V).

Further reading: Anne Hilton, *The Kingdom of Kongo* (New York: Oxford University Press, 1985); Manuel Jordán, *The Kongo Kingdom* (New York: Franklin Watts, 1998). Kenny Mann, *Kongo Ndongo: West Central Africa (African Kingdoms of the Past)* (Minneapolis, Minn.: Dillon Press, 1996)

Kono People who have long occupied eastern regions of present-day SIERRA LEONE; their language belongs to the family of Niger-Congo languages. Primarily rice farmers, the Kono also have grown palm oil, cassavas, millet, and groundnuts (peanuts), among their subsistence crops. For centuries, they have practiced a form of AGRICULTURE known as slash-and-burn, or shifting, cultivation. This involves establishing new farms every year between December and March, when hot, dry winds blow from the SAHARA DESERT. By cutting the brush of their former homesteads and burning it, the Kono create a thin layer of ash that fertilizes the land for future crops. These practices also helped bring the forest environment under their control by scaring off wild animals and, according to Kono belief, placating unseen forces.

Along with farming, raising livestock and producing such traditional handicrafts as woven cloth, leatherwork, baskets, and POTTERY supplemented the ECONOMY. Age and patrilineal ties have been two important elements of Kono society. Traditionally, only a select number of married men could receive farmland from village elders and rise to a position of social recognition.

See also: CLOTH AND TEXTILES (Vol. II); FARMING TECHNIQUES (Vol. I), NIGER—CONGO LANGUAGES (Vol. I).

Further reading: Kris L. Hardin, The Aesthetics of Action: Continuity and Change in a West African Town,

(Washington, D.C.: Smithsonian Institution Press, 1993); Robert Thomas Parsons, Religion in an African Society: A Study of the Religion of the Kono People of Sierra Leone in its Social Environment with special reference to the Function of Religion in that Society (Leiden, Netherlands: E. J. Brill, 1964).

Konso Cushitic-speaking ethnic group of present-day ETHIOPIA, KENYA, and UGANDA. Related to the OROMO, the Konso are made up of Garati, Takadi, and Turo peoples, all of whom have long inhabited the Ethiopian Highlands. The group's patrilineal society is largely egalitarian. AGRICULTURE historically has been the traditional means of subsistence, but they also raise cattle and goats.

Traditional Konso RELIGION centers on Waga, the sky god, who supposedly manifests his authority through village elders. Konso woodworkers are known for their statues, called waga, that commemorate the deeds of Konso warrior heroes.

Further reading: C. R. Hallpike, *The Konso of Ethiopia: A Study of the Values of a Cushitic People* (Oxford, U.K.: Clarendon Press, 1972).

Kossoi (early 11th century) Early ruler of the Songhai Empire in West Africa

Little is known about Kossoi, the *dia* (king) of the early songhai kingdom. He is thought to have converted to ISLAM in 1009 or 1010, becoming the first in a line of Muslim Songhai rulers. Although Dia Kossoi converted, the customs of the royal court remained traditional and therefore non-Muslim. During his reign Kossoi moved the capital of his empire to GAO. Gao then became an important city for both Muslims and the Songhai people, serving as an Islamic center of learning and a major commercial center, especially for GOLD and the SALT TRADE.

See also: ISLAMIC CENTERS OF LEARNING (Vol. II).

Kotoko Ethnic group of West Africa that is descended from the SAO ethnic group. Mostly Muslims, the Kotoko ruled a large kingdom in present-day CAMEROON and NIGERIA until the 15th century. After that, they became subjects of the KANURI trading empire of KANEM-BORNU.

Kukiya (Kukya, Kaw Kaw) Earliest city of the SONG-HAI people. Located on the Niger River, Kukiya eventually became the capital of the Songhai Empire. Kukiya was located in what is presently NIGERIA, down the Niger River from the city of GAO. Kukiya was the Songhai people's first major city, existing well before they acquired more territory and became recognized as an empire. When it became the capital of the Songhai Empire, Kukiya prospered as the rulers acquired more and more territory. Between 1000 and 1100, Songhai's rulers moved the capital to Gao, but when the MALI EMPIRE conquered Gao about 1300, the weakened Songhai moved back to Kukiya. They remained there until the 1400s, when the Songhai recaptured Gao after the fall of the Mali Empire.

Arab reports of Kukiya dating back to around the year 1000 CE state that COTTON, millet, and wheat were grown in the area. The land was said to be so fertile near the river that farmers could plant and harvest twice in a growing season. The catches of the SORKO fishermen were also known to be significant to the city. GOLD was found in the area around this time as well.

Kumbi Saleh (Koumbi Saleh, Koumbi Salih, Kumbi Salih) Capital of the GHANA EMPIRE, the first great trading empire in West Africa. Kumbi Saleh was located 200 miles (322 km) north of the city of BAMAKO, in present-day Republic of MALI.

During the 11th century Ghana was widely known as the "land of GOLD," and Kumbi Saleh—sometimes called simply Kumbi—was the empire's capital. The most important desert trading town of the time, Kumbi Saleh became a commercial and intellectual center. Its population grew to between 15,000 and 20,000 people, making Kumbi Saleh perhaps the biggest West African city of its time.

Like other cities of its era, Kumbi Saleh was made up of two towns. One town, called al-Ghana (the word ghana being the king's title), was the home of the king. Al-Ghana was fortified with strong walls that enclosed the king's palace. The Mande-speaking soninke people, who founded the Ghana Empire in the sixth century, lived away from the king's royal quarters in Kumbi's second town. This second town, which was larger, was home to Muslim traders and included as many as 12 mosques. About 6 miles (10 km) apart, the two towns were surrounded by farms that provided FOOD for the large population.

Trade was the lifeblood of the city, and gold was the empire's principal commodity. Ghana's MERCHANTS brought gold from the southern part of the empire to Kumbi, where it was traded, often for salt, which came from the SAHARA DESERT to the north. CARAVANS traveling along the TRANS-SAHARAN TRADE ROUTES also brought food, which was exchanged for such locally produced goods as COTTON, cloth, metal ornaments, and leather products. Regardless of the commodities involved, however, the king

taxed trade, which brought the empire enormous wealth and great quantities of natural resources.

With an abundance of wealth, Ghana's rulers could indulge themselves. TUNKA MANIN, for example, who was caliph of Ghana from about 1065, put glass windows in his palace. He even maintained a private zoo stocked with elephants and GIRAFFES.

Attacks from the ALMORAVIDS, a militant Muslim religious group from present-day MOROCCO, began to weaken the empire during the 11th century. In order to expand their territories and convert the indigenous peoples to ISLAM, the Almoravids declared a JIHAD, or holy war, against their neighbors. Led by Abu Bakr (d. c. 1087), the Almoravids invaded Ghana, seizing Kumbi in 1076. The Almoravids forced many of the SONINKE to convert to Islam, but the Soninke's military and religious activities disrupted trade, making the Almoravid empire difficult to control. In 1087 the Soninke regained control of Kumbi. They tried to rebuild their empire, but a number of states had adopted Islam and others were forming separate kingdoms, all of which prevented the empire from being reestablished. By 1203 Kumbi Saleh was under the control of one of these kingdom-states. King SUMANGURU (r. c. 1220), chief of the KANIAGA people called the SUSU, overthrew the Soninke king and ruled Kumbi Saleh for a short time. The city finally was destroyed by the Mande emperor SUNDIATA (r. 1235-1255), in 1240.

Kuranko (Koranko, Kouranko) West African ethnic group of Mande descent. Related to the Mandinka, the Kuranko were, and still are, a mixed group in a religious sense, with some converting to ISLAM, and others practicing non-Muslim religions. They were a loosely organized group who had settled in the forests of present-day Guinea. Beginning in the 15th century, however, they, along with the neighboring vai and Kano peoples (not of the Hausa confederation), were driven from their homeland by migrating Mandinka traders and warriors; they eventually settled in the forests of present-day SIERRA LEONE.

Further reading: Michael Jackson, Paths toward a Clearing: Radical Empiricism and Ethnographic Inquiry (Bloomington, Ind.: Indiana University Press, 1989).

Kurmina One of the two provinces, along with DENDI, that comprised the SONGHAI Empire, which flourished in the 15th century. Kurmina, the western province of the

empire, was considered more important than southeastern province of Dendi. The ruler of Kurmina, called the *kurmina fari* or *kanfari*, was second in power to the Songhai emperor. The *kurmina fari* was generally the crown prince of the region and ruled the territory west of TIMBUKTU. Kurmina was very important because of the many trade routes that crossed it, and its administration required strong leadership. To that end, the *kurmina fari* maintained a powerful army that not only kept peace in the region but also was used to keep the power of the Songhai monarch in check.

Kwahu (Akwahu, Kwawu, Quahoe) Ethnic group of present-day GHANA; also a plateau region in that same area. The Kwahu, a Twi-speaking subgroup of the

AKAN people, inhabited Ghana's Kwahu Plateau as early as the 11th century. Archaeological evidence from the area suggests that these people hunted, fished, and raised some cattle. It is known that most Akan groups were involved in the West African GOLD trade, as well. Archaeologists also have found items that indicate that Kwahu artists were skilled woodcarvers and made elaborate funerary ceramics.

Kyoga, Lake Body of water located in present-day central UGANDA. Between the 11th and 14th centuries, the KITARA COMPLEX, one of East Africa's earliest state systems, formed in the area between lakes Albert, Kyoga, and Victoria.

See also: KYOGA, LAKE (Vol. I).

labor From the sixth through 15th centuries patterns of labor in Africa continued along previously established lines. Africans were increasingly farmers and herders, for the most part producing their own FOOD through AGRICULTURE.

While growing crops and raising livestock provided Africans with greater control over their food supplies than did the preceding hunting-and-gathering modes of existence, agricultural labor was in many ways more demanding. Indeed, the biggest constraint to agricultural production was a shortage of labor. Partly for this reason and partly because of the nature of the soils and rainfall patterns, African agriculture was extensive rather than intensive in nature. Except in highly favored environments like the Nile Valley, in most regions there simply was not enough labor available to engage in intensive agricultural practices.

In addition to agriculture there were more specialized forms of labor. As IRON metallurgy continued to expand during this era, blacksmiths became increasingly important in many African societies. Other crafts such as basketry and POTTERY making were important at the local level. States such as GREAT ZIMBABWE, with its massive stone walls, and the kingdom of BENIN, with its extensive system of earth walls, engaged in major building projects of a "public works" nature. Such projects required skilled artisans as well as a large number of unskilled laborers. Likewise, the fine houses, mosques, and other buildings of the cities of the SWAHILI COAST required both skilled CRAFTSPEOPLE and builders.

The Swahili cities were built around trade. The ships that carried the INDIAN OCEAN TRADE required large numbers of sailors and supported a merchant class, while the

trade CARAVANS into the East African interior required large numbers of porters. Similarly the TRANS-SAHARAN TRADE ROUTES depended on the skills of those who managed the camels that were the beasts of burden for the desert. This trade connected with the shipping of the Mediterranean, which again employed large numbers of sailors as well as stevedores to load and offload the ships in North Africa's port cities.

Although warfare was a feature of African political relationships, most African states in this period did not deploy professional armies. The states of North Africa, however, were an exception. During the Abbasid era, which lasted from about 750 to 945, rulers employed rigorously trained professional soldiers knows as MAMLUKS. These continued as the professional soldiery after the end of the Abbasid caliphate, and in the 13th century they seized control of EGYPT to become that country's rulers.

See also: LABOR (Vols. I, III, IV, V).


Lalibela (c. 1119–1159) Ethiopian king known for directing the construction of the stone churches at the town that bears his name

Lalibela was the most famous king of the ZAGWE DY-NASTY, which ruled in northern ETHIOPIA during the 10th through the 13th centuries. His reign was marked by several accomplishments, including the construction of a series of churches carved out of volcanic rock.

The Zagwe kings were devout Christians who claimed to be descended from biblical ancestors. They identified themselves with Moses, who, according to them, came into Abyssinia and married the king's daughter, an Ethiopian woman.

Lalibela, like many other famous rulers the world over, is surrounded by legends of all kinds. One such legend tells how Lalibela came to have his name. According to it, a cloud of bees swarmed around the newly born Lalibela. Seeing the bees, the infant cried out: "Lalibela!" which means "the bees know he will rule."

Another legend tells of Lalibela as a youth, at a time when Lalibela's brother was king. Knowing of the legend surrounding Lalibela's name, the king was afraid that the bees' prophecy would come true. So the king poisoned the young prince, sending young Lalibela into a coma that lasted three days. During that time, says the legend, Lalibela was in Heaven, where God told the youngster that he would indeed survive to become king; God also commanded Lalibela to construct a series of unique stone churches. Lalibela survived and eventually came to power. The new ruler immediately started work on the churches, helped, according to the legend, by angels who had been sent by God to make sure that his command was carried out quickly and precisely.



The Church of St. Abba Libanos in Lalibela, Ethiopia, and its sister churches nearby are carved from solid rock. © *Roger Wood/Corbis*

Under Lalibela's direction, 11 churches were carved out of pinkish rock at the Zagwe capital of al-Roha, about 435 miles (700 km) from present-day Addis Ababa. Until this time, there had been very little Christian influence on African Architecture. Because Jerusalem had fallen under Muslim control, Lalibela made every effort to recreate the Christian Holy Land of Jerusalem, hoping that his new city of churches would become a major place of pilgrimage, since journeys to Jerusalem had become difficult. As part of this, he even gave biblical names to places in the city: A local hill, for example, was called Calvary, and a stream was renamed Jordan. After Lalibela's death, the city of al-Roha was renamed in his honor.

See also: Christianity (Vols. I, II); Lalibela, Churches of (Vol. II); Lalibela, Town of (Vol. II).

Further reading: Ralph Shepherd, ed., *Invisible Africa: Contributions to a Coming Culture* (Cape Town, South Africa: Novalis Press, 1996).

Lalibela, churches of Group of churches carved out of the rock in the Lasta Mountains of ETHIOPIA, probably during the ZAGWE DYNASTY (c. 916–1270). So far, 11 churches have been discovered, built over a series of passages and tunnels that form an elaborate maze. Though the exact purpose of the churches and the dates of their construction remain a mystery, Ethiopian tradition asserts that they were built during the reign of King LALIBELA (r. c. 1119–1159), who ruled from his capital, al-Roha, in the 12th century.

Ethiopian legend says that King Lalibela was magically transported to Jerusalem, where he was instructed to build the churches out of the rocks of the LASTA MOUNTAINS. Upon his return to al-Roha, Lalibela instructed his men, who were supposedly aided by the angels sent to help, to build the churches.

Lalibela's 11 churches were hewn out of solid rock entirely below ground level. To build these churches, trenches were dug in rectangular shapes, leaving isolated blocks of granite. Carvers worked from the top, carving both inside and outside the rock. There are two main clusters of churches, and they are linked by underground tunnels. One group of churches is surrounded by a trench that is 35 feet (11 m) deep and includes the House of Emmanuel, House of Mercurios, ABBA LIBANOS, and the House of Gabriel. All of these churches were carved from the same hill. Nearby, the House of MEDHANE ALEM has an external colonnade of pillars on all four sides. Medhane

Alem is also the largest church, measuring 109 feet (33 m) long, 77 feet (23 m) wide, and 35 feet (11 m) deep. The House of St. GIYORGIS is shaped like a cross, while the House of Golgatha is thought to contain Lalibela's tomb.

Recent archaeological excavations of the site indicate that the style of the construction is very similar to ancient Aksumite ARCHITECTURE, which would date the construction of the buildings to centuries before the Zagwe dynasty. An earlier construction date is also suggested by the architectural anomaly of the churches, which are not facing east, as would have been customary of religious architecture. This detail suggests that the buildings might not have been places of worship at all, and were perhaps palaces or royal residences for people of the Aksumite culture. However, the site was revered as a religious one, so much so that it was referred to as "New Jerusalem" after Lalibela's death

See also: ARCHAEOLOGY (Vols. I, II, III, IV, V).

Further reading: Irmgard Bidder, Lalibela: The Monolithic Churches of Ethiopia, Rita Grabham-Hortmann, trans (New York: Praeger 1959).

Lalibela, town of (Adefa, Edessa, al-Roha) Ethiopian town that was the capital of the ZAGWE DYNASTY for 300 years. Lalibela was originally called al-Roha, but the town was renamed after the famous 12th-century Zagwe king who oversaw the construction of 11 massive rock-hewn churches there. Al-Roha was also known to some as Adefa (sometimes spelled Edessa) because of its proximity to that nearby city. The remarkable rock churches made al-Roha a religious center and a place of pilgrimage over the centuries.

The Zagwe dynasty (r. c. 916–1270) was made up of a line of fiercely Christian kings who ruled most of northern and central ETHIOPIA from the 10th through the 13th centuries. Their capital city, al-Roha, was nestled safely in the LASTA MOUNTAINS. The Zagwe were descended from the AGAW people and led nomadic military lives. Their strong belief in CHRISTIANITY led them to erect many churches and monasteries. An early Zagwe king, Yemrahana Christos (c. 1039–c. 1079), built one of the finest cave churches of Lasta. But of all their buildings, the monolithic churches of Lalibela remain the most impressive. The Zagwe dynasty had come to an end by the close of the 13th century, replaced by the SOLOMONIC DYNASTY, a line of rulers who claimed to be descendants of King Solomon of Israel and Makeda, the queen of Sheba.

See also: LALIBELA, CHURCHES OF (Vol. II)

Lamu Oldest town in present-day KENYA, as well as a port, island, and archipelago in the same region. Known as a distribution center in the GOLD, IVORY, spice, and

slave trades, the area was settled by immigrants from Arabia in the late 12th century.

By the 15th century the islands of the archipelago, particularly PATE, had become centers of trade between Asia and Africa. Portugal, seeing the area's strategic economic value, began to exert influence over the islands. By the end of the 15th century Portugal had a firm grip on commerce in the region and continued its dominance until the 17th century.

See also: Arab Coastal Trade (Vol. II); Indian ocean trade (Vol. II); Lamu (Vol. III); Portugal and Africa (Vols. III, IV, V); Swahili Coast (Vols. II, III, IV).

Further reading: Patricia Romero, *Lamu: History, Society, and Family in an East African Port City* (Princeton, N.J.: M. Wiener, 1997).

Lango Large ethnic group of that, during the 15th century, settled in what is now UGANDA; also the language of these people. Unlike their Bantu-speaking neighbors, the Lango were part of a Nilotic migration and spoke LUO, a language that evolved into Lango.

Lango society was very decentralized, and conflicts were settled by a council of elders from the various clans. Traditionally the Lango were governed by nonhereditary chiefs, called *rwot*, who oversaw the hereditary chiefs. Relations between different groups were controlled by kinship, and descent was patrilineal. Typical Lango villages were small, and the villagers practiced pastoralism and also grew millet and sorghum.

Traditional Lango RELIGION revolves around a creator whom they call Jok. They practice ancestor worship and believe that every person has a guardian spirit that must be ritually freed from the body after death. They also believe in a shadow self or soul, which is thought to join the creator after the person dies.

See also: Ancestor worship (Vol. I); Clan (Vol. I); GOVERNMENT, SYSTEMS OF (Vol. II); LINEAGE (Vol. I); PASTORALISM (Vol. I).

Lasta Mountains Range located in southern ETHIOPIA that was the site of al-Roha, the capital of the ZAGWE DYNASTY, which ruled from the 10th through the 13th centuries. Al-Roha, renamed the town of LALIBELA in the 13th century to honor the great Zagwe emperor of the same name, is known for its monolithic churches, which were carved out of the rock in the mountains' highlands.

See also: LALIBELA, CHURCHES OF (Vol. II).

law and justice The concepts of law and justice varied greatly from group to group in Africa between the fifth and 15th centuries, but all societies had rules that its members thought it right to obey.

Non-Muslim Law and Justice in Traditional Societies In most traditional societies of non-Muslim Africa, the responsibility for maintaining the rules of conduct and the right to exercise judgment in disputes were assumed by the headmen of the social group. Laws were never preserved in written form but instead were incorporated into the social customs through example and practice.

Sometimes, as in the case of the Kuba, an ethnic group of Central Africa, the headmen constituted a kind of court whose job it was to examine disputes, recall customary law, and then make rulings based on consensus. The IGBO, who have inhabited parts of present-day southern NIGERIA for more than 1,000 years, long had a similar system. The *okpara*, or oldest male member of a lineage group, conferred with other lineage headmen and then exercised the authority of his judgment over younger, lower-ranking individuals.

The KAMBA people carried out a judgment called kingolle, whereby a member of the society would be condemned to death by the ranking elders who reviewed his case. In most instances, the offending individual was accused of a heinous crime like homicide or incest. However, there are cases of kingolle in Kamba lore that tell of a man who failed to pay back his debts, and another of a man who was remiss in his duties as a father and husband. Usually a close relative of the offender would approve of the kingolle judgment and promise not to avenge the death.

Among societies that were large enough to constitute kingdoms, judging disputes was one of the prerogatives of the chief or king. In cases in which the king held his power through military might (rather than through lineage ties), he might designate a special judge to help him settle disputes. This judge usually would be a wise, respected elder whose authority was based on his age and experience. Despite his position, though, the judge typically did not have the power to exercise the punishment he recommended. Instead, he would give his opinion, and the ultimate decision was left to the king.

The concept of an organized "police force" to enforce the laws was foreign to most traditional societies. Still, some chiefs employed armed retainers who kept them safe and maintained peaceful relations in the kingdom. Usually the mere presence of a chief (or one of his family members or wives) would be enough to keep the peace. For this reason many chiefs who practiced polygamy would install a wife in a village that was in upheaval.

Among pastoralists like the Nuer of the Republic of the SUDAN, the judgment in homicide cases might be paid in heads of cattle. Generally the person who owed the debt did not volunteer the cattle, but when the cattle were taken by the representatives of the offended, the theft would not be contested.

Muslim Law and Justice Prior to the spread of ISLAM, ARABIC-speaking North African peoples did not have a formal legal system, but they did have long-standing customary laws that guided their actions. After the seventh century CE, the concept of law and justice in many areas of North Africa was defined by the religious tenets of Islam, a religion that spread westward from Arabia. The system of Islamic law, called SHARIA, is based on the QURAN and the Sunna, texts based on the words and deeds of the prophet Muhammad. Since Muhammad was an Arab, the sharia actually incorporated many tenets of Arab customary law. In this way, the law that came to rule Muslim theocracies in parts of North Africa and the SUDAN was not that different from the law that was already in place. With Islam's emphasis on literacy, however, it became much more highly codified.

Eventually, differing interpretations of the Quran and Sunna led to the division of Islam into its major sects. For members of the Maliki Sunni sect of Islam, the most important legal interpretation of the Quran was presented by their founder, MALIK IBN ANAS (c. 715–795), a great jurist (legal scholar) and Islamic holy man. Differing interpretations of the Quran also led to the North African reform movements that created the dynasties of the ALMORAVIDS and ALMOHADS.

In the West African Muslim states, Islamic law had a different aspect. Often peoples in these states would nominally convert to Islam, which would allow them to participate more actively in the lucrative GOLD trade, which was also tied into the region's crucial SALT TRADE. These commercial ventures were run mostly by Muslim traders, such as the DYULA.

See also: CLAN (Vol. I); DIVINE RULE (Vols. I, II); GOVERNMENT, SYSTEMS OF (Vols. I, II, III, IV, V); ISLAM, INFLUENCE OF (Vols. I, II, III, IV, V); LAW AND JUSTICE (Vols. I, III, IV, V); MALIKI SUNNI DOCTRINE (Vol. II).

Leopard's Kopje See MAPUNGUBWE.

Lesotho Small, mountainous country, 11,716 square miles (30,344 sq km) in area, that is wholly surrounded

by present-day SOUTH AFRICA; more than 80 percent of the country lies at least 5,905 feet (1,800 m) above sea level.

The origins of present-day Lesotho (pronounced *lesutu* and meaning "the country of the Sotho people") lie with King Mshweshwe (1786–1870) and his founding of the Sotho kingdom of Basutoland in the early 1830s.

Until the end of the 16th century the region was populated by Khoisan people. At that time the Sotho migrated into the region seeking the high grasslands for their herds. The Sotho intermarried with the Khoisan, formed small chiefdoms, and began trading grain and hides for IRON tools.

See also: BASUTOLAND (Vol. IV); KHOISAN LANGUAGES (Vol. I); MSHWESHWE (Vol. III); SOTHO (Vols. III, IV).

Further reading: Peter Becker, Hill of Destiny: The Life and Times of Moshesh, Founder of the Basotho (Harlow, U.K.: Longmans, 1969); Scott Rosenberg, Richard F. Weisfelder, and Michelle Frisbie-Fulton, Historical Dictionary of Lesotho (Lanham, Md.: Scarecrow Press, 2004).

Liberia Independent republic on the Atlantic coast of West Africa 43,000 square miles (111,370 sq km) in area, bordered by the present-day countries of SIERRA LEONE, IVORY COAST, and GUINEA. Although Liberia was the only black state in Africa to avoid European colonial rule, from an African perspective, the creation of Liberia was very much a case of colonial conquest.

There were 16 ethnic groups that made up Liberia's indigenous population, including the Kpelle, Bassa, Gio, Kru, Grebo, Mano, Krahn, Gola, Gbandi, Loma, Kissi, VAI, and Bella. While the early settlers in the area were probably Mel-speaking relatives of the Kissi, Kruan, and Gola groups, the 15th century saw migrations into the region by members of such MANDE-speaking peoples as the Loma, the Mende, and the Bandi. The Kpelle, who settled in central and western Liberia, make up the largest ethnic group today. They moved into the region from the African interior in the 16th century. The Vai, who began their migration from the MALI EMPIRE, arrived about the same time, displacing Grebo people as they made their way to the coast. The Vai moved into the Cape Mount region, residing among the existing Gola inhabitants. Coastal peoples like the Bassa and the Kru were there to meet European explorers and traders when they first arrived. In fact the Kru became involved with European trade both as traders and as sailors.

In 1461 Portuguese sailor Pedro de Sintra was the first European to explore the Liberian coast. From that time forward the peoples of Liberia engaged in trading with Europeans for goods such as GOLD, spices, IVORY, dyewoods, and Malaguetta pepper, the highly prized commodity that became a major trade item and gave Liberia its nickname of the Grain Coast. However, the Mande- and Mel-speaking chiefdoms in the northern part

of the region sought to profit from the slave trade and conducted raids into the interior to trade for firearms, knives, jewelry, and liquor. In 1602 the Dutch and the English established trading ports around Cape Mount.

See also: LIBERIA (Vols. I, III, IV, V); MALAGUETTA PEPPER (Vol. III); GRAIN COAST (Vol. III).

Further reading: G. E. Saigbe Boley, Liberia: Rise and Fall of the First Republic (New York: McMillan, 1983); D. Elwood and Svend E. Holsoe Dunn, Historical Dictionary of Liberia (Metuchen, N.J.: Scarecrow Press, 1985).

Libya North African country located on the MEDITER-RANEAN SEA, that is approximately 680,000 square miles (1,770,000 sq km) in size. It is bordered by present-day TUNISIA, ALGERIA, NIGER, CHAD, the Republic of the SUDAN, and EGYPT. Between the fifth and 15th centuries the strategic geographical location of Libya between the Mediterranean to the north, the Sahara to the south, and its eastern border with Egypt, made it an important trade region, as well as a key entry point for the dissemination of ISLAM into SUB-SAHARAN AFRICA.

In the seventh century, Arab armies brought Islam to North Africa with the objective of conquering the vast continent. By the middle of the century ARABS controlled Tripolitania, the ancient Roman province on the Mediterranean coast, and proceeded to extend their influence westward into the region they called IFRIQIYA. During this period Libya was controlled first by a Muslim dynasty of emirs called the Aghlabids, and then by the Fatimid dynasty, which ruled from CAIRO. The region of Cyrenaica came under the control of the Arabs at this time as well. Despite the Arab dominance, Cyrenaica maintained its close political and economic ties with Egypt. (The Egyptian influence had begun in the fourth century when Christians in Cyrenaica came under the influence of the Egyptian Coptic Church.) It was Bedouin Arab chiefs, however, who maintained real political and economic control over Cyrenaica by taxing the CARAVANS of pilgrims and MERCHANTS on their way to Egypt.

Islam arrived at FEZZAN, located in the interior of the country, 20 years after it had reached Cyrenaica. The peoples of this region lived in oasis communities developed along the TRANS-SAHARAN TRADE ROUTES between the central SUDAN and the Mediterranean Sea. The Islamic KHARIJITE rulers established an Islamic theocracy at the oasis city of Zawilah, which guaranteed Islamic control of an important arm of the trans-Saharan trading route.

During the 11th century a massive influx of Hilalians moved into Tripolitania and Cyrenaica after being forced out of Egypt by drought, famine, and the political turmoil caused by the FATIMIDS. One Bedouin Arab group, the Banu Salim, resided in Tripolitania for the next two centuries. These migrations marked a linguistic shift for the

BERBERS, who had previously maintained their linguistic and cultural autonomy but now began to adopt the language of the Arab-speaking Muslim elite.

In the 13th century the Muslim Hafsids established a dynasty that would last three centuries. Under their rule, Tripolitania developed into a thriving Mediterranean trading center. This period of prosperity lasted until Christian and Muslim powers began to compete for control of the important Libyan seaports.

By the 14th century the Fezzan region was the northernmost boundary of the kingdom of KANEM-BORNU, which stretched as far as Wadai in the east. By controlling Zawilah in the Fezzan, Kanem-Bornu was guaranteed an important route to the Mediterranean coast for the SALT TRADE.

See also: CYRENE (Vol. I); LIBYA (Vols. I, III, IV, V).

Further reading: Ronald B. St. John, Historical Dictionary of Libya (Lanham, Md.: Scarecrow Press, 1998); Christides Vassilios, Byzantine Libya and the March of the Arabs Towards the West of North Africa (Oxford, U.K.: J. & E. Hedges, 2000).

Limpopo River A 1,100-mile (1,770-km) river located in southeast Africa that passes through the present-day countries of SOUTH AFRICA, BOTSWANA, ZIMBABWE, and MOZAMBIQUE before emptying into the Indian Ocean. The word *Limpopo* may come from the Sotho word meaning "river of the waterfall." Its main tributary is the Olifants River, which flows into the Limpopo about 130 miles (209 km) from its mouth, just north of Maputo, in Mozambique. The upper portion of the river is known as the Crocodile (Krokodil) River. The lower portion waters Mozambique's fertile agricultural region.

As early as the eighth century the Limpopo was an important artery connecting trade routes between the interior of southern Africa and the towns on the SWAHILI COAST. These connections made it possible for peoples of the interior to participate in INDIAN OCEAN TRADE. For instance, Africans brought IVORY, animal skins and, later, GOLD and COPPER from the interior and traded these goods for Arab wares. Archaeological finds at interior sites—in Botswana, GREAT ZIMBABWE, and present-day South Africa—attest to the vast distances traveled by Indian Ocean trade goods.

Before the fifth century the fertile valley between the Limpopo and Zambezi rivers was populated by the KHOIKHOI, whose culture did not reach its zenith until between the 11th and 15th centuries, after they converted to pastoralism from being nomadic hunter-gatherers. About 1100, Bantu-speaking peoples, including the Sotho, Chopi, and Tsonga, moved into the lower valley of the Limpopo. The SHONA, VENDA, and Shaba peoples also populated the region between the middle Zambezi and the Limpopo before the 15th century.

In 1498 Portuguese explorer Vasco da GAMA saw the Limpopo River for the first time and renamed it the Espiritu Santo (Holy Spirit) River.

See also: Lakes and Rivers (Vol. I); maputo (Vols. III, V); portugal and africa (Vols. III, IV, V); shona kingdoms (Vol. III); zambezi river (Vols. I, III).

lost-wax process Method of hollow metal casting that dates to approximately 3000 BCE. Also known by the French term *ciré perdue*, this type of casting was used in Africa during the 13th and 14th centuries, most notably by the YORUBA of present-day NIGERIA and the inhabitants of the kingdom of BENIN. Art historians consider the BRONZE sculptures of these peoples to be masterpieces. The strikingly realistic Yoruba and Benin sculptures portrayed kings and other members of the aristocracy, in whose tombs many of the sculptures were placed. Images of nature were also important subjects for the Benin and Yoruba sculptors

The lost-wax process, still in use today, begins with a wax mold that is encased between two heat-proof layers. The wax is melted and drained off, and the resulting hollow form is filled with molten metal, which assumes the desired form of the original wax mold. This process is also used to cast bronze sculptures using clay models. In this case a figure or shape is made out of beeswax and then covered in liquid clay and cooked over a fire. The heat of the flames dissolves the wax, and the wax is then replaced by empty space. At this point, tin and COPPER, which are the alloys used to make bronze, are melted and then poured into the cavity of the hardened clay. Once the object has cooled, the clay is knocked away from the metal and the bronze sculpture is cast.

See also: ART (Vols. I, II, III, IV, V); CRAFTSPEOPLE (Vol. II); METALLURGY (Vol. I).

Lualaba River Headstream of the Congo River, located entirely in present-day Democratic Republic of the CONGO. The river is about 1,100 miles (1,770 km) long. Archaeological discoveries indicate that several Iron Age groups had settled along the banks of the Lualaba toward the end of the first millennium. Excavation sites at Katoto and SANGA produced evidence of cultures that were involved in trade and small-scale mining.

The lakes formed by the Lualaba River created an important link for trade between the Shaba peoples of the savanna with peoples of the Luba and Lunda kingdoms, located to the west of the Lualaba. The region between the Lualaba and the Luapula rivers contained salt mines and COPPER deposits, which were mined, refined, and exported to the coastal regions by the kingdoms.

See also: CONGO RIVER (Vol. I); LAKES AND RIVERS (Vol. I); SALT MINING (Vol. II).

Luba (Baluba) Ethnic group of present-day ZAMBIA and the Democratic Republic of the CONGO. The Luba are regarded as one of the earliest peoples to practice IRON-WORKING in Central Africa. Their ancestors were farmers who, as early as 400 CE, inhabited the Lake Kisale region in what is now Katanga Province of the Democratic Republic of the Congo.

Oral tradition mentions Luba chiefs in MALAWI and Zambia, but very little is known about their early history. The area in which the Luba lived was well suited to the growth of powerful chiefdoms. The COPPER mines of the Katanga region were nearby; the soil was fertile and good for growing crops, especially cereals; nearby woodlands provided hunting grounds; waterways were an excellent source of fish; and ease of movement through the savanna stimulated trade. The Luba were an agricultural people whose communities slowly grew into small trading and farming chiefdoms. Between 1300 and 1400 they came under the sway of the Nkongolo dynasty, which, in turn, was conquered in the early 1400s by Ilunga Kalala, whom oral tradition describes as a fierce hunter. Ilunga Kalala expanded the kingdom's boundaries and took control of the Katanga copper mines and the trade routes to East Africa. Later in the 15th century, members of the Luba aristocracy left the kingdom and moved west, where they centralized their power among the Lunda people, beginning the ascendency of the LUNDA KINGDOM.

See also: Luba empire (Vol. III); Lunda empire (Vol. III); mining (Vols. I, II, III, IV, V).

Further reading: Thomas Q. Reefe, *The Rainbow and the Kings: A History of the Luba Empire to 1891* (Berkeley, Calif.: University of California Press, 1981).

Lunda kingdom Monarchy in Central Africa on the upper Kasai River. The area is within the boundaries of present-day ANGOLA and the Democratic Republic of the CONGO. Some histories place the foundation of the kingdom of the influential Bantu-speaking Lunda around 1450, when members of LUBA aristocracy—disappointed in their failed attempts to gain power in their own land—moved southwest into Lunda territory. Other histories suspect an earlier starting date for the kingdom but note that the Lunda state remained a loose confederation and did not develop strong centralized government until about 1450.

The Luba newcomers married into the families of the Lunda chieftains. Initially they made no major changes in

Lunda political structures; they simply collected tribute from their Lunda subjects. In time, however, the Luba chiefs began centralizing their authority, paving the way for the emergence of the Lunda empire that became a major regional trading state from the 16th through the 19th centuries.

The Lunda kingdom practiced "perpetual kingship," whereby a new king assumed the identity of the one he replaced. In essence, the successor to the title became the previous king. Through perpetual kingship, alliances and agreements could remain in force from generation to generation because they were made by the "same" king.

See also: BEMBA (Vol. III); BISA TRADING NETWORK (Vol. III); KASANJE (Vol. III); KATANGA (Vols. IV, V); KAZEMBE (Vol. III); LUBA EMPIRE (Vol. III); LUNDA EMPIRE (Vol. III); PORTUGAL AND AFRICA (Vols. III, IV, V).

Luo (Lwo, Lwoo, Dholuo, Kavirondo) Pastoralist people of the Great Lakes region of East Africa who steadily migrated there from the Nilotic SUDAN, perhaps as early as the late 14th century. Their language, Luo, belongs to the Chari-Nile branch of the family of Nilo-Saharan languages.

Luo society, governed by clan leaders and bound by ties of patrilineal kinship and marriage, was traditionally decentralized. The people lived in scattered homesteads and survived by hunting, fishing, farming, and cattle herding. Unlike many of their neighbors, they did not practice circumcision or group themselves in age sets. Their traditional RELIGION, still practiced by some today, is animist.

As they moved into what is now western UGANDA, the Luo displaced the people living in the KITARA COMPLEX of states, who were under the rule of the CHWEZI DYNASTY. The Luo reorganized Kitara as the kingdom of BUNYORO-KITARA, and, led by the aristocratic BITO clan, they established a number of kingdoms north and west of Lake VICTORIA, including Buddu, BUGANDA, Buruli, and Busoga.

See also: AGE SETS (Vol. I); BUNYORO (Vols. III, IV); LUO (Vols. III, IV, V); NILO-SAHARAN LANGUAGES (Vol. I); NKOLE (Vols. II, III); PASTORALISM (Vol. I, IV).

M

Maasai (Masai) Nomadic people of present-day central KENYA and northern TANZANIA. The Maasai ethnic group emerged around 500 BCE along the Nile River; however, it was not until the 16th century that they migrated into Kenya and Tanzania. As the Maasai moved through the Great Rift Valley of Kenya, they found the highland region inhabited by numerous pastoral groups. In order to open up pastures for their herds, the Maasai forced the local peoples from their lands. As a result they became a feared group that ultimately gained control over much of East Africa's best grazing lands.

Maasai society was based on age sets, which were established for military purposes. In the system of age sets, children, young adults, and elders each had their own duties and responsibilities. Young boys were given extensive military training because they were expected to serve as soldiers during their young-adult years. Their job was to guard the herds and secure grazing lands. Unlike many other African societies, Maasai society did not operate under a centralized authority, such as a monarch. Instead, it were organized into villages made up of several extended families and governed by a council of elders.

See also: AGE SETS (Vol. I); MAASAI (Vols. I, III, IV, V); PASTORALISM (Vols. I. IV); RIFT VALLEY (Vol. I).

Madagascar Indian Ocean island country of 226,700 square miles (587,200 sq km), the fourth-largest island in the world, located 242 miles (390 km) across the Mozambique Channel from present-day Mozambique, on the southern coast of East Africa. The present-day country of Madagascar is made up of the island of Madagascar and several much smaller islands that surround it.

Although significantly closer to Africa than to Asia or the islands of the Pacific, the first inhabitants of this mountainous island were probably INDONESIAN COLONISTS, who arrived by sea between 400 and 900. To account for the Bantu influence on the island, anthropologists theorize that en route to Madagascar in the ninth or 10th centuries, a second wave of Indonesian emigrants picked up Bantuspeaking peoples along the East African coast. It is also possible that the country's Bantu influence came with the arrival of Antalaotra traders in the 11th century. These ARABS, Bantu speakers, and Persians, (a cultural mixture known as MALAGASY), engaged in extensive trade with Arabia and the African coast.

Portuguese traders arrived in 1500, but they were not successful at colonizing the islands. By the middle of the 16th century three Malagasy groups, the Antemoro, Sakalava, and Merina, had developed monarchies. None of these groups, however, was able to dominate the greater part of the country until the Merina, operating from the central highlands, conquered many of the neighboring kingdoms almost 200 years later.

See also: Antalaotra (Vol. III); Antemoro (Vol. III); Indian ocean trade (Vol. II); Madagascar (Vols. I, III, IV, V); Merina (Vols. III, IV).

Mafia Island Island located off of TANZANIA on the East African coast, south of ZANZIBAR. For centuries, possibly as long as two millennia, ARABS and Persians traded from the port of Mocha, which is now located within present-day Yemen, down the African coast as far as MOZAMBIQUE, and including MADAGASCAR, ZANZIBAR, and Mafia Island. Though KILWA was the major port on the

Indian Ocean, Mafia Island was an important stop on the trade route.

According to the Kilwa Chronicle, the Mwera people lived on the island but were ruled by Muslim settlers from Songo Songo before Arab rule. This chronicle also records that the SHIRAZI ARABS bought the island of Kilwa around 975. The reigning sultan sent his son Bashat to rule Mafia Island. Kua and Kisimani, two ancient towns built around 1000 that are now in ruins, may have been founded by Bashat. For centuries the Shirazi were powerful in this area at the same time that ISLAM was being introduced throughout eastern Africa.

As was the case with much of the East African coast, the first Europeans to arrive were the Portuguese, led by explorer Vasco da GAMA (c. 1460–1524), in about 1498. Within seven years Arab control was minimized, and the Portuguese claimed Mafia Island, along with much of the coast, as their own. The ARABIC name for the island, *Morfiyeh*, or *Manifiyah*, meaning "archipelago," remained in use. Scholars speculate that the name *Mafia* could also be derived from the KISWAHILI words *mahali pa afya*, meaning "healthy dwelling place."

See also: Indian ocean trade (Vol. II); mafia island (Vol. I).

Maghan, **Mansa** (r. 1337–1341) Son of Mansa Musa I and short-term leader of the Mali Empire

Son of empire builder Mansa MUSA I (r. 1307–1337), Mansa Maghan assumed control of the MALI EMPIRE after his father's death. Little is known about Maghan's rule, but at the time he came to the throne, Mali was a powerful and prosperous nation. Brief references to Maghan by scholars make it clear that he was not able to lead with the same ability as his father, which led to invasions of Mali's territories, including GAO.

al-Maghili (late 15th century) *Arab cleric from the Saharan oasis region of Tuat, in present-day Algeria*

As a young man Muhammad al-Maghili was a North African Muslim scholar known for persecuting Jews. Around 1490 he left Tuat and traveled south to Agades, TAKEDDA, KANO, KATSINA, and GAO, where he converted many people to ISLAM. His primary goal was to get Muslim rulers to apply the teachings of Islam to state rule. He stressed the need for a militant foreign policy, limited or nonexistent taxation, and a good advisory board. During this time sharifs gained social prominence in Muslim society because al-Maghili adamantly encouraged states to respect them and compensate them generously. (Sharif, an ARABIC word meaning "noble" or "high born," is a title of respect given to members of the prestigious Hashim clan, of which the prophet Muhammad was a member.) Al-Maghili's work

played an important role in shaping the early HAUSA STATES, particularly the areas from Lake Chad to the middle Niger River.

In his *Obligations of Princes*, al-Maghili outlined his teachings. This work was commissioned by Sarki RUMFA (r. 1463–1470) of Kano, one of the first rulers in early Hausaland to accept Islam. Rumfa commissioned al-Maghili to write guidelines for princely behavior so that he could better serve his people. A few years later Askia MUHAMMAD TOURÉ (r. c. 1493–1528), a Muslim leader who took control of the songhai Empire at the end of the 15th century, also called upon al-Maghili for guidance. For Askia Muhammad, al-Maghili wrote a treatise called *Answers to the Questions of the Emir al-Hadjdj Abdullah ibn Abu Bakr.* Askia Muhammad commissioned al-Maghili to help him face the challenge of ruling a largely non-Muslim population, although it seems he did not heed much of al-Maghili's advice.

Despite al-Maghili's efforts, Islam did not penetrate more than a handful of small states, and it was almost 100 years after his death that al-Maghili's teachings reached the height of their influence.

See also: ISLAM, INFLUENCE OF (Vols. II, III, IV, V).

Further reading: John O. Hunwick, Shari'a in Songhay: The Replies of Al-Maghili to the Questions of Askia Al-Hajj Muhammad (Oakville, Conn.: David Brown Book Company, 1985).

Maghrib (Maghreb) Region of Northwest Africa along the MEDITERRANEAN SEA; it extends from the Atlas Mountains to the coast and includes present-day MOROCCO, ALGERIA, TUNISIA, and part of LIBYA. The Maghrib was originally inhabited by BERBERS. However, after the ARABS conquered EGYPT in 642, they extended their military campaign west into the Maghrib, which they also referred to as Bilad al-Maghrib, or "Lands of Sunset." The first capital of the Maghrib was Al-Qayrawan (Kairouan), founded just south of TUNIS by Uqbah Ibn Nafi (Sidi Okba), who was in charge of the Arab army that occupied TUNISIA in 670. Uqbah's successful military campaigns and dramatic death in battle made him a legendary hero of the Muslim conquest of the Maghrib.

The Maghrib became a province of the Arab Muslim empire in 705. ISLAM spread rapidly among the Berbers, and by the 11th century it had replaced CHRISTIANITY in almost all of the Maghrib. But the Berbers were not content under Arab rule, which was often oppressive and benefited only the Arab ruling class. The Arabs took Berber captives, especially women, which further infuriated the population.

In the ninth century the Berbers rebelled against the Arabs, fragmenting the Maghrib into separate Muslim states. The uprising was not a total success, however. In the end, only the small principality of SIJILMASA, in south-

ern Morocco, was ruled by Berbers, who came from the Banu Midrar confederation. The other states remained under Arab rule.

This changed during the 11th century, when the AL-MORAVIDS came to power. This Muslim Berber dynasty ruled Morocco and al-ANDALUS (Muslim Spain) in the 11th and 12th centuries and unified the Maghrib for a second time. The Almoravids were succeeded by the AL-MOHADS, Zenata Berbers who declared a successful JIHAD, or holy war, against the Almoravids, ending their empire.

See also: MAGHRIB (Vols. I, III, IV, V).

Maguzawa Ethnic group that has long inhabited the region south of KANO, one of the HAUSA STATES. Also called the Maguje, the Maguzawa probably settled in the area even before the founding of Kano by Sarki (King) BAGAUDA, around 1000. Though the Maguzawa share the Hausa culture and language, they historically have distinguished themselves from other Hausa people by rejecting ISLAM. In fact the name Maguzawa probably evolved from the ARABIC word *majus*, meaning "pagan."

Mahdi According to Islamic prophesies dating to around 680, the Mahdi is a messiah-like deliverer who is to arrive shortly before "the end of time" to restore justice and spread ISLAM throughout the world. The word *mahdi* means "enlightened" or "one who is divinely guided." The prophet Muhammad is reported to have promised that a descendant from his family would come to earth seven to nine years before the end of the world. This person would bring equity and justice to a world that would, at the time, be filled with neither. While some believe that Muhammad said that the Mahdi would bring people to God through Islam, others dispute this part of the prophecy.

Over the last two millennia several people have identified themselves as the Mahdi. Ubayd Allah, who declared himself the first Fatimid caliph in 909, is one of the best known. During the seventh century followers of Islam split into two factions, the SUNNI and the Shiites. Then, about 900, Shiite Muslims converted the Kutama BERBERS of LIBYA to Islam, which led to war between Shiites and Sunni Muslims in Libya over territory. The victorious Shiites installed Ubayd Allah, also known as Ubaidalla Said, as their political leader and imam. (The imam was the Shiite religious leader, believed to be the successor of the prophet Muhammad.) Berbers asserted that Ubayd Allah was the Mahdi, and the city of Mahdia was so-called in his honor.

Later, in the 12th century, the Shiite MUHAMMAD IBN TUMART (c. 1080–1130) emerged as the leader of the ALMOHADS. As a reformer of the established order, ibn Tumart was believed to be the Mahdi by many of his followers.

See also: AL-MAHDI, MUHAMMAD AHMAD (Vol. IV); FATIMIDS (Vol. II); MALIKI SUNNI DOCTRINE (Vol. II); SHIISM (Vol. II).

Maimonides (Musa ibn-Maimon) (1135–1204) *Jewish physician and philosopher*

Moses Maimonides has been called the most important figure in medieval Judaism. Son of a rabbi, he was born in Córdoba in al-ANDALUS (Muslim Spain) in 1135. The full freedom of RELIGION that the people of Córdoba enjoyed was abrogated in 1148 when Córdoba fell to the fundamentalist ALMOHADS of MOROCCO, who demanded that all nonbelievers submit to ISLAM or leave the city. For 11 years, Maimonides' family remained in the city, secretly practicing Judaism while living as Muslims. In 1159 they decided to flee Spain and move to FEZ in North Africa. Maimonides continued his religious studies at Fez and also began to study medicine. Fez, also under Almohad rule, was no more welcoming to Jews than Córdoba was. Thus Maimonides moved to Palestine in 1165 but soon left for EGYPT, where Iews were accorded freedom of religion. Maimonides stayed until his death in 1204.

In Egypt, he was at first the rabbi, or religious leader, of the Jewish community of al-Fustat (now CAIRO), the Egyptian capital. In need of money to support himself, he also became court physician to Sultan SALADIN (c. 1137–1193), the Egyptian leader who was victorious over the English monarch Richard the Lion-Hearted (1157–1199) in the Third Crusade (1189–92). Maimondes also served as a physician to Saladin's elder son, Sultan al-Malik al-Afdel.


It is as a writer and philosopher that Maimonides has had his greatest impact. At the age of 23 he wrote, in ARABIC, a commentary on Jewish law, the *Kitab al-Siraj*. In Hebrew he wrote a major codification of Jewish law, the *Mishne Torah* (The Torah reviewed), which he completed in 1178. He also translated many Arabic medical texts into Hebrew, making them accessible for subsequent translation into Latin. Maimonides' most famous and influential book, written in Arabic and completed in 1191, was his philosophical work, *Dalalat al-Hai'ran*, or *The Guide of the Perplexed*, in which he tried to reconcile logic and faith

Further reading: Kenneth Seeskin, Searching for a Distant God: The Legacy of Maimonides (New York: Oxford University Press, 2000).

Malagasy Ethnic group of the island of MADAGASCAR; also the language they speak. Malagasy dialects evolved exclusively on Madagascar, beginning with the arrival of the Malayo-Polynesian peoples who first colonized the island, perhaps as early as the fifth century CE. By the

10th century the original INDONESIAN COLONISTS had mixed with Bantu-speaking peoples from the African mainland, and the Malagasy language subsequently adopted many Bantu words. The diverse mix of African and Indonesian peoples established several agricultural chiefdoms on the island and also practiced animal husbandry and fishing.

After the 10th century Malagasy culture began to reflect the influence of the East African SWAHILI COAST kingdoms that were active in INDIAN OCEAN TRADE. Because of their influence, Malagasy came to include many ARABIC words as well. In the early 16th century Portuguese explorers visited Madagascar and came into contact with the Malagasy kingdoms of the Antemore, Antaisaka, and Merina. Fortunately for the Malagasy, the Portuguese were more interested in establishing strongholds on the East African mainland than they were on an



This carved wooden door in in the village of Ogdol in Mali follows an ancient tradition of symbolically decorated doors. © Charles & Josette Lenars/Corbis

offshore island and, therefore, never conquered or colonized Madagascar.

See also: BETSIMISARAKA (Vols. II, III); PORTUGAL AND AFRICA (Vols. III, IV, V).

Malawi Present-day southeastern African country approximately 45,700 square miles (118,400 sq km) in size, bordered by the present-day countries of TANZANIA, MOZAMBIQUE, and ZAMBIA. During the BANTU MIGRATION small groups of Bantu speakers gradually moved into the region and intermarried with the indigenous peoples. The Bantu speakers brought with them new technology in terms of ironworking and agricultural techniques. In the 12th century the Maravi peoples, for whom Malawi is named, migrated to the region.

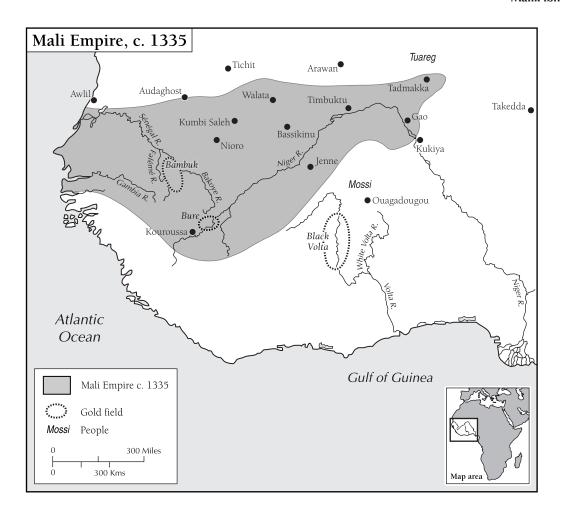
See also: MALAWI (Vols. I, III, IV, V); MARAVI (Vol. III). Further reading: Owen J. M. Kalinga and Cynthia A. Crosby, Historical Dictionary of Malawi (Lanham, Md.: Scarecrow Press, 2001).

Mali, Republic of Present-day West African nation approximately 478,800 square miles (1,233,400 sq km) in size, stretching north into the SAHARA DESERT, where it shares borders with ALGERIA and MAURITANIA. Other countries bordering Mali include (east to west) NIGER, BURKINA FASO, IVORY COAST, GUINEA, and SENEGAL. Mali derives its name from the MALI EMPIRE, which thrived from the 13th century into the early 16th century.

See also: MALI, REPUBLIC OF (Vols. I, III, IV, V).

Further reading: Pascal James Imperato, Historical Dictionary of Mali (Lanham, Md.: Scarecrow Press, 1996); Carol Thompson, The Empire of Mali (New York: Franklin Watts, 1998).

Mali Empire Empire in western Africa that flourished from the mid-13th century through the 15th century. At its zenith, Mali commanded not only the entirety of the ancient GHANA EMPIRE but surrounding territories from the coast of the Atlantic Ocean on the west to TADMAKKA on the east. As the empire of Ghana (c. 900-1240) declined, the once prosperous land became the target of invaders. Among those was the legendary MANDINKA leader SUNDIATA (r. 1235-1255), considered the first unifying king of Mali. Tradition holds that Sundiata (which means "the hungering lion") was a sickly boy who grew into a powerful ruler through sheer determination and remarkable skill. In 1230, after wresting control of Mali from SUMANGURU (d. c. 1235), king of the SUSU, Sundiata was declared the undisputed king of Mali. At the time of Sundiata's death in 1255, Mali was a greatly expanded, thriving empire. Sundiata had revived the GOLD trade and the SALT TRADE, started a rich agricultural system, and de-



veloped a political infrastructure with provinces and towns attended by royally appointed governors.

Sundiata was succeeded by a series of kings who did little to advance the empire. In 1307, however, Mansa MUSA I (r. c. 1307-1337), a descendant of Sundiata, began his extraordinary reign. Mali was at the peak of its political and economic influence when Mansa Musa made the HAJJ, or pilgrimage, to MECCA—a longstanding tradition of the Muslim rulers of Mali. In an impressive display of wealth and power, his journey, which took place in 1324, included an entourage of some 60,000 retainers. It also included so much gold that it depressed the CAIRO gold market. A man of culture and learning, Mansa Musa's renown spread to Western Europe, bringing the empire of Mali international fame. Moroccan traveler IBN BATTUTA (c. 1304-1369) chronicled his visit through Mali in 1352-53, further enhancing the empire's reputation as a land of plentiful lodgings, bustling markets, safe roads, and well-followed rules. Mansa Musa brought Muslim scholars into Mali and made the city of TIMBUKTU a center of learning for all ISLAM.

The golden age of the Mali Empire began to decline after Mansa Musa's death in 1332, although it enjoyed a brief return to glory from 1351 to 1359, during the reign of Mansa SULAYMAN (r. 1341-1360). Gradually, however, the rival SONGHAI Empire supplanted Mali in the lands that it once dominated; the city of GAO in Mali became the center of this new empire.

Askia MUHAMMAD TOURÉ, often called "Askia the Great," ruled Songhai from 1493 to 1528. During his reign, he seized vast lands from Mali as well as from the HAUSA STATES and the BERBERS. In those years, Timbuktu flourished again as an Islamic center of learning. Invaders from MOROCCO overran Songhai in 1591.

See also: KINGDOMS AND EMPIRES (Vols. II, IV); IS-LAMIC CENTERS OF LEARNING (Vol. II): KINGDOMS AND EM-PIRES OF THE WEST AFRICAN SAVANNA (Vol. II).

Further reading: N. Levtzion, Ancient Ghana and Mali (New York: Holmes and Meier Publishing, 1973).

Malik ibn Anas (Malik ibn Anas ibn Malik ibn **Abi 'Amir al-Asbahi)** (c. 715–795) Medina's leading Islamic legal scholar and theologian

Malik came from a family dedicated to the study and passing on of knowledge. His great-grandfather is believed to have been a companion of the prophet Muhammad (c. 570–632). The *Muwatta* is Malik's most famous work. It is heralded as being the foundation on which Islamic law is built and consists of Malik's interpretation of the doctrines and discussions of Muhammad and his companions and followers, as well as the most respected legal scholars of the city of MEDINA in what is today Saudi Arabia. The word *muwatta* means "the approved," and the work was so named because it was accepted by 70 of Malik's contemporaries in Medina. The title also means "the clear book" in that it can be understood by anyone interested in attaining knowledge. Ash-Shafii, Malik's most renowned student, declared that besides the QURAN, the *Muwatta* was the most important book in the world.

Malik was so respected and admired in his time that at the end of the UMAYYAD dynasty (c. 660–750), when the caliph, Abu Jafar al-Mansur, was trying to usurp political control from his rival Muhammad ibn Abdallah, the people of Medina sought Malik's advice as to where their loyalties should lie. Malik reasoned that allegiance to Mansur was not binding because it had been given under force. Malik eventually paid for his frankness: after securing power, Mansur executed Muhammad and had Malik beaten for his disloyalty during the rebellion.

In honor of their teacher, Malik's students formed the Maliki sect, which began in Medina but flourished throughout North and West Africa and in much of Arabia. Tradition, reason, and tolerance were the hallmarks of Malik's philosophy and the ideology of those who followed him.

See also: MALIKI SUNNI DOCTRINE (Vol. II).

Further reading: Mansour H. Mansour, The Maliki School of Law: Spread and Domination in North and West Africa 8th to 14th Centuries C.E. (Bethesda, Md.: Austin and Winfield Publishers, 1994).

Maliki Sunni doctrine One of four Sunni schools of Islamic law. Sunni ISLAM is the mainstream, traditionalist branch of the Muslim faith and also its largest. The Maliki sect is one of the four major orthodox Sunni sects and the one dominant in North and West Africa.

Sunnites, as the follower of Sunni law are called, believe that the rightful successors of the prophet Muhammad (c. 570–632) were the first four caliphs (a title, from the Arabic *kalifa*, meaning "successor," given to the civil and religious head of the Muslim state that came into being following Muhammad's death). These were ABU BAKR (c. 573–634), Muhammad's close companion and adviser, and the three caliphs that immediately followed. According to the Sunni, all caliphs thereafter were required to be descendants of Muhammad, although in practice they accepted the authority of any ruler who maintained order and promoted Islam, whatever his ori-

gins. In contrast, the minority Shiite sect of Islam, which followed the tenets of Shiism, believes that authority belongs solely to Muhammad's son-in-law, the fourth caliph, Ali, and his descendants. Disagreements regarding the source of political, and ultimately spiritual, power outlasted the end of the Caliphate in the 13th century.

The Hanafi, the Shafii, and the Hanbali are the three other orthodox Sunni sects. Each sect acknowledges three sources of Islamic law: the QURAN; the Sunna, or the words and deeds of Muhammad; and *qiyas*, or reasoning by analogy to similar situations at the time when Muhammad lived. The sects differ only in the amount of emphasis they give each legal source. The Maliki school, founded by MALIK IBN ANAS (c. 715–795) and centered in MEDINA, is the dominant Sunni sect in North and West Africa. Malik, an eighth-century imam, or religious leader, wrote the earliest surviving Muslim book of laws, the *Muwatta*. Malik's writings focus on practicing Islam in accordance with the Sunna of Muhammad. His followers established a school of *fiqh*, or religious law, called the Maliki Madhhab that is modeled after his teachings.


By the 13th century Islam had spread throughout much of Africa. Shortly thereafter, the ALMOHADS announced a return to the Maliki school of Islam. Maliki remains the most widely practiced sect of Islam in Africa today.

Further reading: Mansour H. Mansour, *The Maliki School of Law: Spread and Domination in North and West Africa 8th to 14th Centuries, C.E.* (Bethesda, Md.: Austin and Winfield Publishers, 1994).

Malindi Settlement on the SWAHILI COAST that was an important source of IRON ore in Africa as early as the 11th century. Like other East African coastal towns, Malindi attracted a large number of Arab, Persian, and Indian MERCHANTS. Although iron ore was the primary export, seashells, pearls, turtle shells, and fish were also traded in Malindi. The goods imported included glass beads, painted ceramic tiles, and POTTERY.

See also: ARAB COASTAL TRADE (Vol. II); MALINDI (Vol. III); PERSIAN TRADERS (Vol. II).

Mamluks Members of an elite military unit made up of captives enslaved by Abbasid or other Islamic rulers to serve in Middle Eastern and North African armies. The term *mamluk*, or *mameluke*, from an ARABIC word that means "one who is owned," has been used to describe the young children who were removed from their homelands to serve the Abbasid dynasty caliphs in North Africa from about 750 to 945. Rigorously trained as mounted horsemen and skilled archers, the Mamluks became powerful soldier-kings who enforced the payment of tax revenues to the ruling class. Many Mamluks were converted to



The Mamluk rulers of Egypt (r. 1250–1517) were descended from an elite force of fighters of Turkish, Afghan, Balkan, and Circassian origin whom the Ayabbid sultans of Egypt (r. 1099–1250) bought out of slavery as children, trained, and put into royal service. This 19th-century illustration gives a very romantic view of a Mamluk cavalryman. © Gianni Dagli Orti/Corbis

ISLAM and rose to positions of great influence and even royalty. Although guaranteed their freedom at age 18, the Mamluks were still restricted by their enslaved status and were unable to pass their status as soldier-kings or landowners on to their descendants. In the 13th century the Mamluks seized power and established a Mamluk state that encompassed Arabia, Syria, EGYPT, and parts of LIBYA and Nubia.

See also: MAMLUKS (Vol. III).

Mamprusi (Manprusi, Mampruli, Dagbamba) People who inhabit the region between the White Volta and Nasia rivers in present-day GHANA and BURKINA FASO; they established a West African kingdom during the 14th century. The Mamprusi speak a language of the Gur branch of the Niger-Congo language family. Known as the Dagbamba in ancient times, the Mamprusi changed their name to avoid confusion with the neighboring DAGOMBA.

Traditional Mamprusi society was patrilineal, with a strong emphasis on ancestor worship. Their agricultural ECONOMY focused on hoe cultivation to produce millet, corn, and yams. Hunting and fishing were a secondary means of subsistence. Mamprusi, like most of the kingdoms south of the Niger bend, also participated in exchange along TRANS-SAHARAN TRADE ROUTES.

According to oral tradition, Na Gbewa, the son of a semimythical figure named Kpogonumbo, was the founder of the Mamprusi kingdom. The three youngest sons of Na Gbewa led the three kingdoms of Mamprusi, Nanumba, and Dagomba.

See also: MAMPRUSI (Vol. III); MOSSI STATES (Vols. II, III, IV); NIGER-CONGO LANGUAGES (Vol. I).

Manan Pre-Islamic capital of the ancient KANEM kingdom, located in the Lake Chad region. Historical evidence suggests that the ancestors of Kanem's SEFUWA dynasty of rulers were the Duguwa, relatives of the Zaghawa people, who established their capital at Manan as far back as the sixth century. Nearly 100 years later, the Sefuwa *mais*, or kings, took control of Kanem and moved the capital to NJIMI. Sefuwa oral tradition, however, maintains that Manan remained the capital until the 13th century. This probably reflects changes in Sefuwa oral history that took place shortly after their conversion to ISLAM. These changes probably represent an attempt by the Sefuwa to establish a clear hereditary claim to Manan, which was the supposed birthplace of 13th-century Muslim sultans.

See also: Chad, Lake (Vols. I, III); Kanem-Bornu (Vols. II, III, IV); Zaghawa (Vol. III).

Mande (Manding, Mandingo, Mandingue) Language group of West Africa that includes the BAMBARA (Bamana), SONINKE, SUSU, and MANDINKA peoples. Mande-speaking people are credited with introducing AGRICULTURE, IRONWORKING, and advanced political systems to western Africa. They are divided into two groups, the Mande-tan and the Mande-fu.

The Mande-tan inhabited the region surrounding the upper Niger River. This area includes parts of present-day GUINEA, LIBERIA, Republic of MALI, SIERRA LEONE, and SENE-GAL. The Mande-tan traditionally established strict hierarchical class structures, with farmers holding the highest rank in society. In contrast, CRAFTSPEOPLE and other artisans were of lower social rank.



This almost 22-inch (52-cm)-tall mask in the form of a face with comb-like horns is of Mandinka origin. The mask is of a type used by the N'Tomo (Ndomo), a secret society that initiates young males into adulthood. © Bowers Museum of Cultural Art/Corbis

The Mande-fu migrated away from the Mande homeland and developed more egalitarian societies Most Mande-fu settled in present-day BURKINA FASO, The GAMBIA, GUINEA-BISSAU, IVORY COAST, and Senegal.

The Mande were among the first agriculturalists in Africa. They domesticated millet, sorghum, African rice, okra, and, later, groundnuts (peanuts), all of which became staple crops of SUB-SAHARAN AFRICA. The mining of GOLD became the primary source of income for some of

the more powerful Mande kingdoms. Both the GHANA EMPIRE, which flourished from c. 900 to 1200, and the MALI EMPIRE, active especially from c. 1200 to 1400, traded gold for salt and textiles. Nonetheless small-scale agriculture remained the primary economic activity of most Mande peoples prior to European colonization.

Mande social structures varied from group to group. Most were patrilineal and practiced polygamy. Those who converted to ISLAM (after their early contact with Arab traders starting in the seventh century) integrated Middle Eastern customs into their own traditions.

See also: MILLET (Vol. I); SALT (Vol. I); SORGHUM (Vol. I).

Mandinka (Malinka, Malinke) West African people who are part of the larger MANDE group; founders and rulers of the great MALI EMPIRE (c. 13th–15th centuries); also the name of the language spoken by these people. Historically, the Mandinka people have made their home in West Africa. As one of the Mande cultures, the Mandinka probably descended from the ancient agriculturalists who invented crop cultivation in western Africa. In addition to AGRICULTURE, the Mande were known to be skilled CRAFTSPEOPLE and traders.

One of the most famous, oldest, and largest of the Mande kingdoms was the Mali Empire, which was founded by SUNDIATA (r. 1235–1255), who is credited with unifying the people of his homeland of KANGABA in western Africa. Soon afterwards, Sundiata organized the Mandinka chiefs to fight in a war of independence against the SUSU people, and in the process he extended his rule over the ancient GHANA EMPIRE. In time the gold fields of western Africa also became part of the Mali Empire, and GOLD was added to the list of commodities traded by the Mandinka.

Unlike many other Mande peoples, the Mandinka adopted ISLAM. Although most Mandinka retained some of their traditional beliefs and spiritualist leanings, the majority had become Muslim by the 13th century. The people of the Mali Empire had religious freedom, even though their ruler, Sundiata, was Muslim.

In the male-dominated Mandinka culture, the oldest man in an extended family was considered the head of the whole family. Clans, or groups of families with the same name, lived together in a village, and LABOR was divided along gender lines, with men tending the farm and women the home. Traditionally, Mandinka homes were round, made of mud, and covered with a thatched roof. A wall generally enclosed the groups of homes that formed a village.

MUSIC always has been an important part of Mandinka culture, and the influence of Mandinka musical traditions is present in 21st-century music. Traditional drum music is used in many rituals, such as the marriage ceremony.

Mapungubwe City located in what is now ZIMBABWE, just south of where the Shashe (Sashi) and the Limpopo rivers meet. About 1075 a great influx of the Leopard's Kopje people, a Bantu-speaking group, emigrated from their site northwest of Mapungubwe, where they established a sophisticated community that thrived culturally, politically, and economically. Though they were a pastoral and agricultural society, the majority of their wealth came from the local and long-distance trading of GOLD, IRON, COPPER, IVORY, livestock, and BEADS AND JEWELRY. Local CRAFTSPEOPLE also produced and traded fabric, ceramics, bone tools, and sculptures. Spindle whorls, which were used as weights for weaving, were first introduced in this part of Africa.

The social structure of Mapungubwe was three-tiered. At the top of the political ladder were the chiefs or kings, who lived in stone houses high up on the hill. The second tier was occupied by their wives and associates, who lived nearby but separate. The third tier, the majority of the population, was made up of the peasants—craftspeople and laborers who were dependent on the elite. This system in which the aristocracy lived isolated from their subjects is one of the earliest found in southern Africa.

Initially there was much debate about the origin of the Mapungubwe inhabitants. Archaeologists who excavated sites in and around the region were slow to acknowledge the influence that the Leopard's Kopje people had on the area, for they felt that the society they were uncovering was so complex that it must have been heavily influenced by Muslims from the northern or eastern parts of Africa. But later discoveries of skeletal and cultural remains proved that the people of Mapungubwe were of sub-Saharan African descent. Between the 13th and 14th centuries the people of Mapungubwe headed north to GREAT ZIMBABWE for better trading resources and wealth.

Magurrah Christian kingdom on the upper Nile River with its capital at Dongola. One of three Nubian kingdoms, Maqurrah was Christianized between 543 and 575 CE by a missionary named Julian and his successor, Longinus. From religious texts it would appear that the people were enthusiastic in embracing CHRISTIANITY. Christian churches were built along the Nile, and ancient temples were converted into Christian places of worship. By the seventh century Magurrah had absorbed its neighboring kingdom, NOBATIA. After this missionary effort, there is little known about Christianity in this area until the Muslim ARABS spread southward into the upper Nile region after their invasion of Egypt, in 639. The Muslims marched south into Maqurrah, laying siege to the town before capturing it and destroying the Christian cathedral. At that time, the king of Maqurrah asked for an armistice. The Arabs, who had suffered heavy losses themselves, agreed. According to the treaty, the two groups established a working relationship in which they would engage in trade but not settle in each other's territory. This relationship lasted for 600 years and was beneficial to both parties; the Arabs gained a secure southern border, and Maqurrah was able to maintain itself as an independent entity.

See also: Christianity, influence of (Vols. I, II), dongola (Vol. III); egypt (Vols. I, II), nile river (Vol. I); nubia (Vol. I); nubia, Christian (Vol. II); islam, influence of (Vol. II).

Marinids Berber people who conquered the ALMOHADS in the 13th century. The Marinids, also called the Banu Marin, ruled MOROCCO and other parts of North Africa until the early 15th century. The Marinids were a nomadic group of Zanatah BERBERS. During the early part of the 13th century they began to migrate into northeastern Morocco from ALGERIA, as the Almohad empire slowly weakened. In 1248 the Marinid sultan Abu Yahya conquered the Almohad towns of FEZ, Taza, Meknes, Sale, and Rabat. Fez was rebuilt as the Marinid capital. During the reign of Abu Yusuf Yaqub (1258-1286), who was unrelated to the earlier Almohad ruler of the same name, MARRAKECH and the remaining Almohad-ruled lands of the High Atlas region came under Marinid rule. With the capture of Marrakech in 1269, the Almohad dynasty effectively came to an end.

By the beginning of the 15th century the Marinid dynasty was in chaos. After failed attempts under ABU ALHASAN ALI (1297–1351) to reconquer Christian Spain and to expand their territory in North Africa, Marinid resources were depleted. In Morocco they were overtaken by a related branch of people known as the Wattasids, who ruled until Fez was captured by the Sadian sharifs in 1548.

Marka (Marca, Merca) Indian Ocean port city located in present-day SOMALIA. Arab traders founded the city in the 10th century, but by the 13th century SOMALI immigrants had settled extensively throughout the area. Soon, the Somalis became involved in inland trade via the caravan routes from the African interior. Although the Indian Ocean coastline of Somalia does not have good harbors, Marka and the nearby towns of Brava and MOGADISHU are suitable ports. For this reason the stretch of coast where these towns are situated became known as the Benadir Coast, from the Persian word bandar, which means "port."

See also: Arab Coastal Trade (Vol. II); Benadir Coast (Vol. III); Brava (Vol. III); Indian Ocean Trade (Vol. II).

marketplaces There is little evidence to suggest that marketplaces were a regular feature of village life in most regions of SUB-SAHARAN AFRICA between the fifth and the eighth centuries. It is thought, however, that it was common for small villages to create marketplaces to facilitate barter between peoples living in close proximity. Later, as villages evolved in sub-Saharan Africa, peoples like the IGBO of present-day NIGERIA set up complex systems of organized markets that would be held on a regular basis, perhaps at intervals of four, 10, or 20 days, depending on the season. The commodities usually traded at these village marketplaces were local crops and foodstuffs and handmade items like baskets or jewelry. People who had no goods to trade would often barter for items by offering their LABOR in fair exchange.

Village markets existed primarily to balance the FOOD surpluses and deficits between neighboring villages. Until about the eighth century these local markets rarely played a role in long-distance trade, the exception being the local market that possessed rare items of high value—like beads or shells—or large volumes of less exceptional goods, such as certain grain crops. In these cases, goods might travel through a complex trade network run by professional merchants. The goods moved along with the merchants from village to village before eventually finding their way to a larger regional marketplace.

Village markets were also differentiated by function. For example, in seaside villages such as Yoff, in SENEGAL, a large marketplace traditionally would open when fishermen returned to shore with their catches. Hundreds of women would be involved in buying fish in bulk and then cleaning and preparing them for the village marketplace. In villages that had a mosque, the mosque served as a social center for the men, and the marketplace had the same function for the women. Many villagers visited the market once a day, if not more often, to obtain the goods they needed.

The larger regional markets usually developed along trade routes or near centers of government. In these places, unlike in the villages, there were always laborers for hire and accommodations for the traders and their pack animals.

A public market or market district in North Africa was called a souk, the ARABIC word for "MARKETPLACE." In the larger cities such as TUNIS, these would also have been places to import and export goods from the Mediterranean region. Visitors to the souk in 13th-century FEZ in MOROCCO would smell bread being made and sold, see piles of olives, peppers, and spices for sale, and be able to buy goods made from leather produced at the nearby tannery or purchase a variety of silk, COTTON, or woolen thread dyed in town. All of this took place within sight of the Qarawiyin Mosque and theological school, which was founded in 859 and is one of the oldest universities in the world.

Marrakech (Marrakesh) City in west-central Mo-ROCCO, on the fertile Haouz Plain. Marrakech has long been one of the principal commercial centers of Morocco. The old section of the city, called the medina, was surrounded by a large palm grove and featured fortified walls that were built in the 12th century. The medina is also known as the "red city," because its buildings and ramparts, built during the Almohad period, are made from beaten clay of a rusty color. The heart of the medina is the Jema al-Fna square, a busy souk, or MARKETPLACE. Nearby is the 12th-century Koutoubia Mosque with its 253-foot (77-m) high minaret. Other buildings of historic significance include the 16th-century Sadi Mausoleum, the 18th-century Dar el-Beda Palace (now a hospital), and the 19th-century Bahia royal residence. Much of the medina is still surrounded by 12th-century walls.

The city was founded in 1062 by YUSUF IBN TASHBIN (r. 1061–1106), the leader of the militant religious Muslim reformers called the ALMORAVIDS. As the Almoravid movement shifted its emphasis from promoting ISLAM to engaging in military conquest, the empire came to include territory as far east as ALGIERS as well as parts of Spain up to the Ebro River. Although it was not an entirely peaceful time for the region, North Africa benefited economically and culturally during the Almoravid period.

In 1147 Marrakech was captured by the ALMOHADS, who between 1152 and 1160 were able to conquer all of the eastern MAGHRIB. Then, in 1269, Marrakech passed into the hands of the MARINIDS, who moved their capital to FEZ, in northern Morocco. New caravan routes began to bypass Marrakech, and the city suffered economically. By the time the Sadian dynasty seized control of the city in 1525, it was a poor place, largely in ruins. The Sadian dynasty revitalized Marrakech, making it the new capital of southern Morocco. By the end of the 16th century Marrakech was once again the leading city of Morocco, culturally and economically, with about 60,000 inhabitants.

See also: Marrakech (Vols. III, IV, V); SADIAN DYNASTY (Vol. III).

Masmuda Group of sedentary BERBERS from MOROCCO who established the Almohad dynasty. In the 12th and 13th centuries the Almohad dynasty stretched from North Africa to Spain. The dynasty's founder, MUHAMMAD IBN TUMART (c. 1080–1130), was recognized by the Masmuda as the messiah-like figure known as the MAHDI, meaning "righteous leader."

The Masmuda lived in the High Atlas region of southern Morocco. Unlike nomadic Berbers, the Masmuda settled in permanent homes, farmed the land, and domesticated animals. The Masmuda were devout Muslims who often spoke both ARABIC and their native Berber dialect.

The ALMOHADS, like the Almoravids who preceded them, were Berbers. The Almohad founder, Muhammad ibn Tumart, was a Masmuda leader who sought to reform the excesses of the ALMORAVIDS. After studying in cities like Baghdad and MARRAKECH but failing to gain support, ibn Tumart returned to his home, where his teachings became popular among his fellow Masmuda. With their support, ibn Tumart began a rebellion against the ruling Almoravids by attacking their centers in Marrakech and Sus.

After ibn Tumart's death, his successor, ABD AL-MUMIN (c. 1094–1163), expanded the Almohad dominion to include Spain. Al-Mumin, who did not belong to the Masmuda, changed the Almohad leadership into a traditional monarchy based on heredity. As a result al-Mumin fought with Masmuda chiefs for control of the dynasty. Between the pressures of unrest at home and long wars against Christian crusaders in Spain, the Almohad empire collapsed in the middle of the 13th century.

See also: ISLAM, INFLUENCE OF (Vol. II).

Further reading: Michael Brett and Elizabeth Fentress, *The Berbers* (Malden, Mass.: Blackwell Pub., 1997).

Massawa (Metsewwa, Mitsiwa) Vital port city in northern eritrea, extending from the region's coast to the neighboring islands of the Dahlak archipelago. During Aksumite rule in the early Christian era, Massawa provided an essential link between Merchants of the Red Sea trade and the exotic export items they sought in the interior of ethiopia. It is thought that in the early part of the eighth century, Muslims captured Massawa and the entire Dahlak Archipelago, subsequently destroying the mainland city of adulis in reprisal for raids that the Aksumite rulers had made on southern Arabia.

Arab traders in Ethiopia made it impossible for AKSUM to resume its former status in the lucrative Red Sea trade. However, under the ZAGWE DYNASTY (c. 916–1270) trading briefly flourished, perhaps as a result of mutual cooperation between the Zagwe rulers and the early Muslim settlers in the region. By the time the SOLOMONIC DYNASTY reclaimed the Ethiopian throne about 1270, these Muslim settlements had developed into formidable city-states that dominated trade in Massawa and other ports along the Ethiopian coast.

Despite the attempts of several Solomonic rulers to restore control over trade, it was not until the mid-15th century that Emperor ZARA YAKOB (r. 1434–1468) was successful in regaining dominance. He accomplished this by organizing military units and keeping a watchful administration on the region.

See also: TRADE AND COMMERCE (Vol. II).

Further reading: Jean Doresse, *Ethiopia* (New York: Frederick Ungar Publishing Company, 1959); Harold G. Marcus, *A History of Ethiopia* (Berkeley, Calif.: University

of California Press, 1994); Richard Pankhurst, *The Ethiopian Borderlands* (Lawrenceville, N.J.: The Red Sea Press, 1997).

Masudi, el (Masudi, Abd al-Hasan Ali ibn al-Husayn; Mas'udi, al-; Mas'udi, al-Fustat; al-Mas'udi, Abu al-Husayn 'Ali ibn al-Husayn) (888–957) *Arab writer and traveler*

Masudi was born in Baghdad, in present-day Iraq, and exhibited a great capacity for learning from a young age. Not wanting to rely only on books and teachers for his knowledge, he chose to wander most of his life, learning about things firsthand and from those he met on his travels. He visited the east coast of Africa, Armenia, the Caspian Sea, China, India and the Indus Valley, Iran, Oman, Russia, Spain, Sri Lanka, and Syria before finally retiring to EGYPT about 947.

Masudi was a prolific writer and chronicler of all of the knowledge he gained on his travels. Though the manuscripts no longer exist, it is known that he wrote at least 20 titles, including volumes on Muslim beliefs and even one on poisons. It was his historical works, however, that earned him the title "Herodotus of the Arabs." Covering the breadth of world history, *Akhbar az-zaman* (The history of time) filled 30 volumes.

As a follow-up to this ambitious work, Masudi wrote Kitab al-awsat, a companion work probably covering history from a chronological standpoint. Masudi's bestknown work, however, was Murujadh-dhahab was ma'adin al'jawahir (The meadows of gold and the mines of gems). This work covered the same material as the previous two books but in far less detail, only 132 pages, thereby making it more accessible and readable. The book began with the creation of the world and covered a wide range of topics, everything Masudi deemed intriguing or of use, including reflections on the geography, climate, economies, calendars, RELIGION, literature, customs, and history of the various places he had visited. He described weather conditions, oceans, and the solar system as well. Masudi's final work was Kitab at-tanbih wa al-ishraf (The book of notification and verification) written in the year before his death. In it Masudi revised and recapitulated his earlier works.

See also: HERODOTUS (Vol. I); IBN BATTUTA (Vol. II).

Matope (d. 1480) Ruler of the Mwene Mutapa kingdom in southern Africa in the 15th century

Little is known of Matope's life. He left the throne to his son Mokombo, whose rule became a period of unrest. Finally in 1490, Changa, the governor of the southern and central provinces of the MWENE MUTAPA kingdom, rebelled against Makombo, declared the provinces independent, and named them the Rozwi kingdom. Changa added the

ARABIC title *amir* (commander) to his name and has became known to historians as CHANGAMIRE. The Rozwi kingdom is often called *Changamire*, after the Changamire dynasty, which was founded by Changa's son Changamire II. Changamire eventually became the greatest power in Central Africa until its fall, in 1830.

See also: Changamire Dynasty (Vol. III), rozwi (Vol. III).

Mauritania Present-day country of northwestern Africa, approximately 398,000 square miles (1,030,800 sq km) in size and bordered by ALGERIA, Republic of MALI, SENEGAL, and WESTERN SAHARA. As early as the third century, BERBERS from North Africa migrated into Mauritania. Many of the indigenous inhabitants were enslaved, while others were integrated into a feudal system. The Berbers succeeded in monopolizing trade in the Western Sahara over the next few centuries. Three dominant Berber clans, the Lamtuna, Messufa, and Djodala, formed an alliance known as the Sanhaja Confederation. By the ninth century the SANHAJA BERBERS administered all trade between KUMBI SALEH, AUDAGHOST, TIMBUKTU, and the salt mines of the northwestern Sahara.

In the late 10th century the armies of the Ghana Empire captured Audaghost, greatly cutting into the Berber trade monopoly. By the middle of the 11th century the ALMORAVIDS, who had organized in the coastal Mauritanian capital of NOUAKCHOTT, conquered most of the Saharan Berbers and converted them to the Maliki Sunni school of ISLAM. The Almoravids also gained control of the western Sahara trade network established by the Berbers. They ruled Mauritania well into the 13th century.

During the mid-13th century ARABS from North Africa moved west. For nearly four centuries they fought with the region's established Berber inhabitants, until finally gaining control over them by the middle of the 17th century.

See also: Islam, influence of (Vols. II, III, IV, V); maliki sunni doctrine (Vol. II); mauritania (Vols. I, II, III, IV, V); salt mining (Vol. II).

Mauritius Island nation in the Indian Ocean, spread over 720 square miles (1,870 sq km) and situated approximately 500 miles (805 km) east of MADAGASCAR. It includes the inhabited island of Rodrigues, 350 miles (563 km) to the northeast, as well as scattered coral atolls, including Cargados Carajos and Agalega. In the 10th century ARABS discovered the island, and it began to appear on maps by about 1500 under its Arabic name, *Dina Arobi*. While Arabs visited, they did not stay. The Portuguese arrived in the 16th century, bringing with them monkeys and rats. However, they also did not settle or develop the island. From 1638 to 1710 it was

colonized by the Dutch, who named it after Prince Maurice of Nassau.

See also: Mauritius (Vols. I, III, IV, V); NETHERLANDS AND AFRICA (Vol. III).

Further reading: Auguste Toussaint, History of Mauritius (London: Macmillan, 1977).

Mbanza Kongo (Mbanza Congo) Capital city of the KONGO KINGDOM during the early 15th century. This southwest African town, originally inhabited by the KONGO people, became an important trade port for early Portuguese explorers. As early as 1490, Portuguese missionaries arrived at Mbanza Kongo. The Portuguese then imported masons, carpenters, and artisans, enabling them to build a large town in a few years.

In 1491 Nzinga Mbemba, the son of the Kongo king Nzinga Nkuwu, was greatly influenced by the Portuguese missionaries. He converted to Christianity and changed his name to Afonso I. Nzinga Mbemba succeeded his father to the throne around 1505 and ruled for nearly 40 years as the Christian king of Mbanza. Portuguese customs were integrated into Kongo society along with the Christian religion. Mbanza Kongo was renamed São Salvador, in 1534.

See also: Afonso I (Vol. III); PORTUGAL AND AFRICA (Vols. III, IV, V); SÃO SALVADOR (Vol. III).

Mbundu Bantu-speaking ethnic group of ANGOLA, in Central Africa. They are sometimes called the North Mbundu or Kimbundu to distinguish them from a related Mbundu-speaking group, who call themselves OVIMBUNDU in their own language.

The North Mbundu descended from three distinct Bantu-speaking groups who arrived in what is now Angola during the 15th century. They introduced several technologies to the region, including IRONWORKING, new agricultural techniques, and superior hunting methods. In the absence of a centralized political system, North Mbundu society was organized around loose clan affiliations. However, toward the end of the 15th century the emergence of the powerful KONGO KINGDOM to the north forced the North Mbundu to centralize their leadership. They aligned themselves with the king of the Ndongo people, who were building an agricultural and trade kingdom at Kubasa.

The North Mbundu capitalized on their location to control the coastal trade routes, which brought them into contact with the Portuguese MERCHANTS who arrived on the coast around the same time that the Kongo kingdom emerged.

See also: CLAN (Vol. I); MATAMBA (Vol. III); MBUNDU (Vol. III); NDONGO (Vol. III); PORTUGAL AND AFRICA (Vols. III, IV, V).


Mecca City in what is now Saudi Arabia, located approximately 50 miles (80 km) from the Red Sea. Because Mecca is the birthplace of the prophet Muhammad (c. 570–632), the city is of central importance to the religion of ISLAM. In the seventh century, during the lifetime of Muhammad, Mecca was an important commercial center, bustling with trade from the CARAVANS crossing the Arabian Peninsula. Born into the influential Qaraysh family, Muhammad preached a monotheistic doctrine and sought to reform traditional Arab religious and social life. He quickly gained followers and became a threat to Mecca's established leadership. In 622 he accepted an invitation to go to the city of Yathrib, later known as MED-INA, where he successfully spread his teachings.

In 630, after a series of conflicts between rival sects in the city of Mecca, Muhammad returned to Mecca, accompanied by 10,000 troops. He quickly consolidated and expanded his power, and by his death in 632, he had become the spiritual and political leader of all Arabia.

By the end of its first century of existence, Islam had expanded westward into Africa and east and north into Asia. As time passed, however, the focal points of Islamic power moved as well, and by the ninth century the major centers of Islamic influence were located in EGYPT and India, far from Mecca and Medina.

Muhammad's move from Mecca to Medina in 622 is called the Hegira (Hijra). The year of this move is considered the beginning of the Islamic era and is commemorated by the annual Muslim pilgrimage to Mecca. According to Islamic doctrine, this pilgrimage, or HAJJ, is the duty of every true Muslim and is to be completed at least once during each believer's lifetime. The hajj takes place between the eighth and the 13th days of the last month of the Muslim year, and annually brings more than 2 million pilgrims to the city of Mecca. Among the many rituals and observances that are part of the hajj is each pilgrim's passage around the Kabah, the rectangular brick structure that the Muslim faithful believe was built by Ibraham and his son, Ismail.

Medhane Alem The largest of the underground churches carved out of rock in the LASTA MOUNTAINS of north-central ETHIOPIA. In the 12th century, LALIBELA, a



In the holy city of Mecca in Saudi Arabia, the Great Mosque, with the Kabah at the center, was the focal point of the devout Muslim's hajj. Thousands of the faithful are shown present in this 1854 print. © Corbis

devout Christian king belonging to the ZAGWE DYNASTY, directed the construction, or excavation, of the churches. Among the other churches are Golgatha, St. GIYORGIS and ABBA LIBANOS.

medicine The approach of traditional African medicine to restoring good health has been described as a combination of finding both the right cure along with the disease's underlying cause. In many traditional African societies, illness or premature death was viewed either as part of a larger, hidden problem within the FAMILY or community or as something associated with other, unseen forces. These possibilities inform the work of traditional healers, many of whom made extraordinary efforts to heal the ill. The efforts of these healers included everything from divination and intuitive knowledge to special rites and ceremonies. Another source of traditional cures. herbal remedies, were drawn from a vast knowledge of herbs and roots. Some of the ingredients used were gathered in the wild, some were cultivated, and others, such as fats or milk from DOMESTICATED ANIMALS, were commonly found in the home.

Traditional treatments might involve healing bath solutions, inhaled or ingested potions, or the fumigation of the sick person's home with special sprays. Someone with a fever might receive cooling substances made of water, plant essence, and ash. Incisions might be made to the skin so that medicine could be applied. Some healers used specially prepared medicine bundles that were intended to work as a type of charm. Beyond these physical treatments, one of the most potent aspects of medical treatment within many societies was the spoken word, which represented an important part of traditional healing; ritual chants and incantations were often used as part of the regimen.

The art of divination was also essential in the role of medicine and was considered the first step in understanding the underlying cause of illness. The results of the divination process might identify that cause as misdirected anger, envy, or even a deliberate act meant to inflict harm on another member of the community.

Divination might also be used to detect the effects of witchcraft, which many societies believed to be a prime cause of illness. Once the cause of an ailment or illness was identified, the healing medicine was dispensed. This could be done in a variety of ways. Often, special rites or ceremonies—sometimes including dancing and drumming—might be part of the process. Patients also might be asked to wear amulets containing certain protective medicines. The ASHANTI of present-day GHANA, for example, have traditionally worn a personal talisman, called a *nsuma*, that they believe has been made with the assistance of divinities known collectively as the Abosom.

Members of other societies often stored medicine within wooden carvings that appeared at first glance to be works of ART. Known as "power objects," these were mainly depictions of human figures. Some of these held medicines that were meant to remain hidden from public view, while others were meant to inflict harm upon unsuspecting members of the community. Other carved forms were made especially for public display. These were filled with or surrounded by medicine and then placed on shrines or used in rituals. For example, medicines were routinely applied to the masks of the Komo Society, a group associated with the BAMBARA of present-day Republic of MALI. The mask, in turn, was thought to be able to transmit healing at specially organized rites. The Bambara also used large sacred sculptures called boliw as repositories for their potent medicines.

Similarly many societies of Central Africa used wooden sculptures as a part of the healing process. Among the KONGO people, for example, sculptures known as *nkisi* were used to magnify the healing properties of traditional medicines. Kongo healers typically inserted herbal remedies, known as *bwanga*, into the head or abdomen of one of these figures. Thus, it was believed, the herbs were transformed into more potent forms of medicine known as *mankishi*. Peoples who used such methods, such as the Songye, often claimed that knowledge of this type of medicine was given to the first humans by their supreme being.

In some regions of southern Africa, divining "bones" were used to diagnose and treat illness. These items, which often consisted of an assortment of special stones, shells, nuts, or other sacred objects, were usually thrown onto a flat surface. The patterns that formed were then "read" by a healer, who was then able to determine the appropriate treatment.

Medicine also played an important role in societies that ascribed to DIVINE RULE. Inserted into the crown or royal headdress of ruling kings, certain medicines were considered an essential protective agent. YORUBA kings, for example, had medicine sewn into the top portion of their crowns, always hidden beneath beads or a symbolic bird perched at the top. It was generally believed that herbal medicines aligned the king's divine power with the *orisha*, the pantheon of spiritual deities who embodied the life-force referred to as *ashe*. The Yoruba also buried special medicines, known as *oogun*, under shrines dedicated to specific deities.

The Haalpulaaren people of northern SENEGAL practice a unique form of traditional healing. They were organized in lineage groups, each with its own special expertise in a certain craft. These crafts then determined an individual's status as healer. For example, BLACKSMITHS treated external burns and abscesses, while members of the societies who were weavers of cloth used specially tied knots to alleviate the pain of headaches and toothaches.

See also: DIVINATION (Vol. I); MEDICINE (Vols. I, III, IV, V); ORISHA (Vol. I); WITCHCRAFT (Vol. I).

Further reading: Rosalind J. Hackett, *Art and Religion in Africa* (London: Cassell, 1996); John S. Mbiti, *African Religions and Philosophy* (London: Heinemann Educational Publishers, 1999).

Medina Sacred city located in western Saudi Arabia, 110 miles (180 km) east of the Red Sea and 200 miles (320 km) north of MECCA. The prophet Muhammad (c. 570–632) fled to Medina in 622 but returned in triumph to Mecca in 630. His remains are buried in Medina, making it one of the holiest places of Muslim pilgrimage. Originally called Yathrib, the city came to be known as *Madinat an Nami* (the city of the Prophet), which was later shortened to *Medina*, ARABIC for "the city."

Muhammad's monotheistic beliefs met with great opposition in his native city of Mecca. In 622 he and his followers were forced to leave the city, and they chose Yathrib to be the administrative center of the new Muslim community. This flight, known as the Hegira (Hijra), marks the beginning of the Islamic calendar.

Despite constant conflict with the Meccans, Muhammad continued his attempts to unify the Arab people, and his teachings attracted a great following. As a result, Mecca began to decline as prominent citizens moved to Yathrib to follow ISLAM.

In 630 Muhammad and 10,000 of his disciples seized Mecca, and by 632 all of Arabia was united under Islam. While leading the annual pilgrimage to Mecca in 632, however, Muhammad died in Medina, before he could appoint an heir. This provoked a major crisis among his followers and later led to dynastic disputes that brought schism and civil war. Muhammad was buried in Medina, and a mosque was subsequently built around his grave. His daughter, Fatima, and Omar, the second caliph of the Muslim empire, are also buried within the mosque.

For nearly 30 years after Muhammad's death, Medina remained the capital of the Islamic community, serving as the administrative, cultural, and intellectual center of the Muslim empire. Years later it became a primary center for the legal discussions that codified Islamic law.

See also: ISLAM, INFLUENCE OF (Vols. II, III, IV, V); MALIKI SUNNI DOCTRINE (Vol. II); SHIISM (Vol. II).

Mediterranean Sea Body of water that provided a key link between the African continent, southern Europe, and the Middle East. Prior to the seventh century northern Africa and the Mediterranean Sea were controlled by the Byzantine Empire. Although a handful of Mediterranean coastal towns were still under Byzantine influence at the beginning of the seventh century, the arrival of Arab Muslims put an end to Byzantine rule. On a quest to spread ISLAM, these Arab immigrants used military force to dominate ancient coastal towns and establish new Muslim cities. EGYPT was the first access point of the Arab conquests as they made their way west, into the MAGHRIB. As a result the Mediterranean became an essential factor in the introduction of Islamic culture to Africa.

Equally important was the rapid economic growth in the area sparked by the Arab interest in Mediterranean trade. TRANS-SAHARAN TRADE ROUTES linked the Mediterranean coast with the African interior, where export goods, such as GOLD and slaves, were in high demand. The influx of gold into Western Europe enabled countries like Spain, which had previously relied solely on silver, to diversify their currencies and increase their financial stability. In addition, the growth of Mediterranean trade brought advances in SHIPBUILDING technology and sparked interest in areas as diverse as geography, banking, and astronomy. Partly because of this economic prosperity, Islam was fully incorporated into Mediterranean coastal towns by the 11th century and gradually began to spread southward along the trans-Saharan trade routes.

For the next several hundred years the Mediterranean figured prominently in shaping North Africa's history. It was as often the site of power struggles as it was a busy trade center. The Muslim ALMORAVIDS, centered in MO-ROCCO, dominated the western Mediterranean in the late 11th century and supplanted the UMAYYAD dynasty, which had ruled al-ANDALUS (Muslim Spain) since 756. (Spain had been invaded and conquered by Berber Muslim forces in 711.) At the same time, Christian crusaders attempted to wrest the Holy Land from its Muslim rulers. Control of much of the Mediterranean coastline passed to the ALMO-HADS, another Muslim reform group, in the late 12th century. Over the next 300 years, Christians and Muslims battled for control of Mediterranean trade and coastal dominance. Toward the end of the 15th century the Christians temporarily conquered the Mediterranean under the armies of the Spanish monarchs Ferdinand of Aragón and Isabella of Castile. Important North African port cities under Spanish control included Melilla, Oran, Ténès, Algiers, Bidjaya, and Tripoli.


The Ottoman Empire, which had steadily been growing in size and power since the early 14th century, began to seriously threaten Christian dominance of the Mediterranean by the beginning of the 16th century. After conquering key Egyptian cities, the Ottomans used their powerful navy and began raiding Mediterranean commerce vessels. By the middle of the 1500s the Ottomans controlled the North African coastal towns of TUNIS, Algiers, and Tripoli, thus shifting Mediterranean control to the Turks.

See also: BYZANTINE AFRICA (Vols. I, II); MEDITER-RANEAN SEA (Vol. I); OTTOMAN EMPIRE (Vol. III).

merchants A professional merchant class emerged in Africa as Trans-Saharan trade routes and Indian OCEAN TRADE developed after the rise of ISLAM in the seventh century. The BERBERS of North Africa brought their Islamic faith with them as they crossed the Sahara and converted many of the merchants who had traditionally dealt with the Arab traders. The conversion of a large percentage of traders brought many benefits to the region. It opened up markets for African trade goods in the Middle East and North Africa, and it provided a common language—ARABIC—that was spoken by both Arab Muslims and black African Muslims. (Until the 20th century the QURAN, the holy book of Islam, was read only in Arabic, which most believers learned.) Islam also provided the bond of Islamic law, or SHARIA, making it easier to solve disputes under one common legal system.

A powerful and influential merchant class existed in all the major cities of Muslim West Africa—TIMBUKTU, GAO, JENNE, KUMBI SALEH, KANO, KATSINA, and the other HAUSA STATES. By the 14th century clans of DYULA (meaning "itinerant traders"), or Wangara, as the Muslim traders of the Mali Empire came to be called, were active throughout West Africa and were known for organizing the large-scale movement of goods from the African interior to the coastal commercial markets and trade depots of the Sahara.

In other parts of Africa, notably the central and southern regions, there were merchants with little or no contact with North African traders or with Arab traders from the Indian Ocean cities. Significant among these in the early 15th century were the merchants of MWENE MUTAPA, a kingdom bearing the same name as the its king, whose most important trading center was the city of GREAT ZIMBABWE, south of the Zambezi River. As Mwene Mutapa expanded its trade routes by military means, their merchants gained access to the Zambezi region's salt, fabrics, and IVORY. They neither had nor sought direct contact with the cities of KILWA, SOFALA, MOMBASA, MALINDI, and others along the East African coast but were instead intermediaries who controlled



Arab and medieval European merchants conduct business at a port. @ Bettmann/Corbis

the inland trade networks that brought Zimbabwean GOLD and goods to the Indian Ocean coast. These goods were carried by foot or by pack oxen to Arab traders on the coast.

See also: Caravans (Vol. II); trade and commerce (Vol. II).

metalwork See Bariba Metallurgy (Vol. II); Bronze (Vol. II); Copper (Vol. I, II, IV); Craftspeople (Vol. II); Ironworking (Vol. II).

mining See COPPER (Vols. I, II, IV); GOLD (Vols. I, II, III, IV, V); IRON (Vol. II); LABOR (Vol. II); MINING (Vols. I, III, IV, V); SALT MINING (Vol. II).

Mogadishu Port city and present-day capital of SOMALIA, founded by Arab traders in the 10th century. Early Mogadishu, also known as Hammawein or Xamar Weyne, was one of the first Arab trading ports on the African mainland. Although originally established and ruled by Arab and Persian families, by the 13th century Mogadishu was governed by both ARABS and Arab-influenced SOMALI clans. Arab customs were integrated into local tra-

ditions, and many Somalis converted to ISLAM because of the influence of these ruling families.

The GOLD trade from southern Africa made the city prosperous, but leather, timber, pitch, and civet musk were also shipped abroad. Captives from the interior quickly became an important commodity, along with livestock and IVORY.

The strong influence of Islam was in evidence in the 13th century, when Fakhr al-Din established the first sultanate of Mogadishu. As the city's international prominence grew in the 15th century, political power shifted to the Muzaffar dynasty. Although the Muzaffar rulers were able to fend off Portuguese invaders, they could not resist the great influx of the Hawaya, a group of indigenous Somali nomads. Cut off from the interior, Mogadishu, along with the port cities of MARKA and Brava to the south, lost much of its trade. By the end of the 16th century Mogadishu was falling into a state of rapid decline.

See also: Benadir Coast (Vol. III); Indian ocean trade (Vol. II); mogadishu (Vols. III, IV, V).

Mombasa City in present-day KENYA that is the largest port in East Africa. Established as a trade center by Arab MERCHANTS in the 11th century, Mombasa quickly became a prominent marketplace for GOLD, IVORY, and slaves. It soon surpassed the coastal city of KILWA in importance, becoming East Africa's premier commercial center by the 15th century.

Portuguese explorer Vasco da GAMA (c. 1460–1524) visited Mombasa in 1498, and several years later the Portuguese captured the city in an effort to control INDIAN OCEAN TRADE.

See also: ARAB COASTAL TRADE (Vol. II); MOMBASA (Vols. III, IV, V); SLAVERY (Vol. II); PORTUGAL AND AFRICA (Vol. III).

monotheism Belief in one god, as typified by religions introduced to Africa like Judaism, Christianity, and ISLAM. Unlike pantheistic religious traditions, which are common throughout SUB-SAHARAN AFRICA, monotheistic religions center on one god, who actively intervenes with humankind. This god typically sets moral standards and is worshiped as the supreme creator. Monotheists often consider other religions intolerable, a fact that has resulted in friction between religious groups throughout much of African history.

The monotheistic religions commonly found in Africa differ in their interpretation of the supreme authority of the one god. The oldest of the three great monotheistic religions, Judaism, centers on the belief in an all-powerful creator sustained and revealed through human action. While early Jews tolerated the existence of other gods, monotheistic principles came to dominate Judaism as it

developed. Christianity, which emerged from Judaism, adheres to monotheistic principles as expressed in the Old Testament of the Bible. Catholicism and many Protestant denominations express their belief in a Holy Trinity of three persons in one God: the Father, the Son, and the Holy Spirit, as set forth in the New Testament of the Bible in the Gospel of St. Matthew and St. Paul's Letter to the Corinthians.

The concept of a single god may have originated in Africa during the reign of the pharaoh Akhenaten IV (c. 1379–1364 BCE), known also as Amenhotep IV. Akhenaten replaced the traditional worship of Amun with rites honoring Aten and the innovation that Aten was to be the only god. The so-called Amarna Period that he initiated was a time of religious and political turmoil in Egypt.

In contrast to Judaism and Christianity, Islam, which began in the seventh century, is a purely monotheistic RE-LIGION. Muslims strictly deny the validity of other religions, believing that Allah (the ARABIC word for "God") is eternal and unequaled and is the creator, sustainer, and restorer of the world. Islam views Adam, Noah, Moses, and Jesus Christ, among others, as members of a long line of prophets ending in Muhammad, whose revelations consummate and supercede the work of the prophets who preceded him.

See also: AKHENATEN (Vol. I); PANTHEISM (Vol. I); MONOTHEISM (Vol. I).

Morocco Country along the coast of North Africa, with the MEDITERRANEAN SEA to the north, the Atlantic Ocean to the west, WESTERN SAHARA to the south, and ALGERIA to the east; officially known in the present day as the Kingdom of Morocco. The Atlas Mountains in central Morocco separate the fertile coastal plain to the north from the Sahara Desert to the south.

The BERBERS, the indigenous people of Morocco, are an ancient group who were subjected to the invasions of a succession of foreign powers. The Mediterranean coast of Africa was under Roman rule until the area was invaded by the Vandals in 429 and later by Byzantium in 533. Although CHRISTIANITY spread throughout Morocco during Roman times, only pockets survived the Arab invasion that began in the seventh century.

Muslim Arabs came to Morocco around 685, replacing Christianity with ISLAM. (A few areas with Jewish populations were allowed to keep their RELIGION.) Arabic influence extended beyond religious reform, eventually

including the written language that has remained the primary language of business and culture ever since.

The Berbers did not accept Arab rule, however, and there were many conflicts between the two groups. In 788 Morocco became an independent state under the royal family of the *sharif* (descendant of the Prophet) Idris ibn Abd Allah, who was invited there by Ishaq ibn Abd al-Hamid, the chief of the Berber Awraba confederation, to lend religious authority to al-Hamid's rule. Arab and Berber dynasties succeeded the Idrisids. The first were the ALMORAVIDS (1062–1147), a Berber Muslim dynasty that united the country through religious reform and military conquests. They were succeeded by the ALMOHADS (1147–1258). Morocco became the center of the Almohad empire, which included modern-day ALGERIA, TUNISIA, LIBYA, and large areas of Spain and Portugal.

The Marinid dynasty (1259–1550) seized control of Morocco from the Almohads, but they could not entirely unify the country. The Berbers and Arabs continued their civil war, and the region was thrown into disorder.

See also: BYZANTINE AFRICA (Vols. I, II); MARINIDS (Vol. II); MOROCCO (Vols. I, III, IV, V).

Mossi States (Moshe, Moose, Mohe, Mosi) Confederation of states located in present-day Burkina Faso that organized under a single leader around 1500. The Mossi States included Mamprusi, Dagomba, Nanumba, Tenkodogo, Ouagadougou, Yatenga, and Fada-n-Gurma. The Mossi peoples have long spoken the Moré language (also called Voltaic). Their traditional religious rites involved nature worship and the honoring of ancestors. Their political system was a hierarchical one headed by a mogho naba, or great king, who resided in the capital city, Ougadougou.

According to tradition, the early ancestors of the Mossi people came to the VOLTA RIVER basin from the east as early as the 13th century. Other sources indicate that, about the year 1500, horsemen from northern reaches of what is now GHANA conquered the farming peoples of the area, including the DOGON, Lela, Nuna, and Kurumba. The conquerors and the conquered thus formed the Mossi States, also known as the Mossi kingdom, with the conquerors adopting the language of the area but retaining their own traditions.

In the early days of the kingdom, Mossi cavalry fought with the neighboring Mali and SONGHAI empires for control of the middle Niger River. The Mossi raids were unsuccessful, and Songhai remained in control of the lake region of the middle Niger.

AGRICULTURE was an important part of the Mossi economy, and people raised crops both for their own consumption and for trade. Leather workers, smiths, and other artisans were common as well. Located along the trade routes between the desert and forest, the Mossi also

were active in trade between the forest states and cities on the Niger River.

Mossi society traditionally was based on a feudal system, headed by the *mogho naba*, who surrounded himself with NOBLES, officials, bodyguards, and pages. The *mogho naba*'s many wives were kept secluded, with eunuchs the only males in attendance. Division chiefs were the *mogho naba*'s advisers, with the next government level being the village chiefs, who had power over the commoners and slaves.

See also: ANCESTOR WORSHIP (Vol. I); KINGDOMS AND EMPIRES (Vols. II, IV); MOSSI STATES (Vols. III, IV).

Mozambique Present-day country on the southern coast of East Africa. Mozambique borders SOUTH AFRICA, ZIMBABWE, ZAMBIA, MALAWI, and TANZANIA. The island country of MADAGASCAR is located in the Indian Ocean, off of Mozambique's coast. Because of its abundant natural resources, including GOLD, IVORY, COPPER, and IRON, Mozambique has been an important trade region since the middle of the first millennium.

Mozambique originally referred to the site of a coastal settlement occupied by Bantu-speaking peoples as early as the third century. Various groups also settled also in the highlands west of Mozambique along the Zimbabwe Plateau during the expansion of Bantu-speaking peoples from western Central Africa to the south and east. These people brought with them IRON technology and knowledge of grain cultivation, which enabled them to sustain an agrarian and pastoral economy in their new home. Among the numerous Bantu-speaking settlers, those in the southeast (the Chopi, Tonga, and Tsonga) formed cohesive village units; those who settled along the Zambezi River (the Barue, Maravi, Makua-Lomue, and SHONA) did not organize structured political units. Other Bantuspeaking peoples, like the Makonde and Yao to the north, lived in virtual isolation.

These Bantu speakers lived as simple farmers and herders until the arrival of Arab traders in the eighth century. The ARABS exchanged Middle Eastern products, including beads, POTTERY, textiles, glass, and salt, for African goods like gold, ivory, and rhinoceros horn. Arab trade was the dominant economic activity along much of the Zambezi River by the 15th century.

Early in the 15th century the KARANGA, a subgroup of the Shona, rose to power in the central regions of what is now Mozambique. The state founded by these people, known as the MWENE MUTAPA kingdom, attempted to conquer much of the Zambezi valley, leading to political unrest among the smaller Bantu-speaking kingdoms in the region.

In 1498 the Portuguese arrived and became heavily involved in the gold and ivory trades. After securing the coast, the Portuguese headed into the central regions of Mozambique, bringing Christian missionaries with them. Eventually they would dominate the region, setting up a feudal political structure and establishing a wide-ranging trade ECONOMY.

See also: Makua (Vol. III); Maputo (Vols. III, IV); Maravi (Vol. III); Mozambique (Vols. I, III, IV, V); Portugal and Africa (Vols. III, IV, V); Yao (Vols. III, IV); Zambezi river (Vols. I, III).

Muhammad ibn Tumart (1080–1130) Islamic religious leader, self-proclaimed Mahdi, and founder of the Almohad dynasty in Morocco in the 12th century

Born in 1080, ibn Tumart was a member of the MAS-MUDA group of BERBERS of the Atlas Mountain region of southern MOROCCO. After returning from a pilgrimage to MECCA, in 1117, he began to preach a doctrine advocating the social and religious reformation of the Almoravid dynasty. Ibn Tumart believed in the unity of God and strict adherence to the doctrines of ISLAM.

Declaring himself MAHDI (righteous leader), he initiated a JIHAD, or holy war, against all Muslims who disagreed with him. His extreme beliefs did not win him many friends, however, and his admonitions angered many local Almoravid rulers. In fact, in MARRAKECH, ibn Tumart was very nearly executed after an argument with local Muslim scholars.

Ibn Tumart returned to the Atlas Mountains in 1122, having failed to gain much support in Marrakech. Once home, he began gaining followers among the Masmuda. Ibn Tumart's supporters began the Almohad rebellion in 1125 with attacks on the centers of Almovarid power, the cities of Sus and Marrakech. Ibn Tumart died in 1130 and was succeeded by his lieutenant, ABD AL-MUMIN (r. 1130–1163), who was able to defeat the Almoravid dynasty. By the end of al-Mumin's reign, the ALMOHADS controlled much of Africa and Spain.

Although ibn Tumart founded the Almohad movement that rejected Almoravid rule, the MUMINID dynasty is named after his successor, Abd al-Mumin, under whose direction the Almohads began to flourish, in the middle of the 12th century.

Muhammad the prophet See ISLAM.

Muhammad Touré, Askia (Muhammad ibn Bakr Ture; Muhammad I) (r. c. 1493–1528) Ruler of the Songhai Empire

After assuming the throne of the SONGHAI Empire in 1493, Muhammad Touré embarked on a campaign to make Islam the state religion and to consolidate his power. These efforts occupied the bulk of his long reign.

See also: MUHAMMAD TOURÉ, ASKIA (Vol. III).

Muminid (Mu'minid) Period of Almohad rule in North Africa and Spain under the leadership of ABD ALMUMIN (r. 1130–1163), a caliph of the Berber Almohad dynasty, and his successors. Al-Mumin conquered Almoravid North Africa and united the BERBERS under a single rule.

The Muminid dynasty was founded shortly after the death in 1130 of MUHAMMAD IBN TUMART (c. 1080–1130), the Muslim religious reformer and military leader whose teachings laid the foundation for the Almohad empire in North Africa and Spain (1130–1269). Without their influential leader, the ALMOHADS, whose name, in ARABIC, means "those who affirm the unity of God," fell into a brief period of decline. By 1133, however, al-Mumin, a Qumiya Berber who had been ibn Tumart's trusted lieutenant, had regrouped his people and renewed ibn Tumart's revolt against the Almoravid empire. At that time, the Almoravid empire, dominated by the SANHAJA BERBERS, controlled MOROCCO and western ALGERIA as far as Algiers and all of Muslim Spain.

Al-Mumin gained control over key Berber trade routes, greatly increasing Almohad wealth. These new resources enabled al-Mumin to capture the city of MARRAKECH from the ALMORAVIDS in 1147 and make it the Almohad capital. Within a few years, al-Mumin dominated all of the MAGHRIB. In 1158–59 Abd al-Mumin conquered TUNISIA and Tripolitania, extending Berber rule to all of North Africa west of EGYPT. The Almoravids continued to resist Almohad domination, however, and during a revolt in 1163, Abd al-Mumin was killed.

Al-Mumin's son ABU YAQUB YUSUF (r. 1163–1184) succeeded him. He forced the surrender of Muslim Seville in 1172 and extended Almohad rule across Islamic Spain. However, a series of rebellions during his rule and a failed attempt to conquer the independent Muslim kingdom of Murcia in southwestern Spain stalled Almohad expansion.

Upon Abu Yaqub Yusuf's death, his son, Abu Yusuf YAQUB AL-MANSUR (r. 1184–1199), inherited the throne. Abu Yusuf Yaqub faced mounting opposition from the Banu Ghaniya, who were the descendants of the Almoravid leader YUSUF IBN TASHBIN (r. c. 1061–1106), in the central Maghrib. The Almohads eventually lost the eastern half of the Maghrib to the raiding Almoravids.

When Yaqub al-Mansur died in 1199, Almohad power passed to the fourth Muminid leader, Abu Abdallah Muhammad al-Nasir (r. c. 1205). Al-Nasir staged an offensive against the Banu Ghaniya in the early 13th cen-

tury, soundly defeating them in 1210. At the same time, Christian armies embarked to reclaim Spanish territories from the Muslims, forcing the Muminids to withdraw from Spain around 1212. Al-Nasir died shortly thereafter.

In 1194 Abu Yusuf Yaqub headed north, across the MEDITERRANEAN SEA, in order to conquer Spain. His Almohad forces captured many Christian territories, earning him the title *al-mansur* (the victorious).

In 1213 al-Nasir's son, al-Mustansir, took control of the empire and faced increasing resistance from the Christians, the Banu Ghaniya, and the Banu Marin, or MARINIDS. Upon al-Mustansir's death in 1227, the Muminid dynasty fell into disarray. By 1230 the Almohads had lost control of the rest of the Maghrib, and the Muminid dynasty came to an abrupt end.

Musa I, Mansa (r. c. 1307–1337) Muslim ruler of the Mali Empire

One of the most important Muslim rulers of the MALI EMPIRE, Mansa Musa I played a key role in the expansion of ISLAM into West Africa. He was also responsible for much of the expansion of the west African GOLD trade to the eastern parts of North Africa and the SUDAN. In addition, although he did not force Islam on his people, he was responsible for the construction of numerous mosques, and he encouraged the spread of Islamic learning throughout his empire. Because of this, during his reign the city of TIMBUKTU developed into a major Islamic center of learning.

Mansa Musa I as Ruler Based on evidence presented by Arab scholars, Mansa Musa I was one of the most widely known rulers of ancient Mali and perhaps the most famous person in all of the western Sudan. His rule lasted from roughly 1307 until his death in 1337. During this time the influence of Mali grew, and its government experienced greater development than it had under any of its former rulers. Mansa Musa I was also the leader who developed Mali's diplomatic relations with EGYPT and MOROCCO, sending ambassadors to both nations and receiving their consuls in return.

Mansa Musa's governance was equally commendable in that he administered justice fairly and impartially. Just as important, because of his strong religious faith, he also insisted on qualities of fairness and equity in his high-ranking subordinates. He traveled extensively throughout his own empire and abroad, most notably in his famous pilgrimage to MECCA, which was conducted in such splendor that it is still discussed today.

The Hajj of Mansa Musa I A devout follower of Islam, Mansa Musa set out for Mecca to fulfill the Islamic commandment that the faithful must make a pilgrimage, or HAJJ, to Mecca, the birthplace of their religion. Mansa Musa's journey began in 1324, in the seventeenth year of his reign, with his departure from NIANI, on the Upper Niger River, and lasted until 1325.

Mansa Musa's entourage for the journey was, according to all accounts, enormous. According to some witnesses he traveled with up to 60,000 courtiers and 12,000 servants. Leading the procession were at least 500 servants, each carrying a staff made from more than 4 pounds (1.8 kg) of gold. Behind them came Mansa Musa himself, on horse-back. His chief wife also was part of the procession, and she brought along as many as 500 servants of her own. Beyond this, there were as many as 100 camels—each carrying 300 pounds (136 kg) of gold—as well as thousands of Mansa Musa's subjects. Even the slaves and servants were well dressed for Mansa Musa's pilgrimage. According to most accounts, they were dressed in the finest silks available, and many apparently wore ornate brocaded clothing.

As Mansa Musa traveled to WALATA (in present-day MAURITANIA) and Tuat (now in ALGERIA), he and his retinue caused a sensation. His dazzling riches, which came from an area that was little known to North Africans, created a surge of interest in both Mansa Musa and his kingdom. The fact that he greeted his hosts both generously and graciously intrigued and pleased people even more.

In CAIRO Mansa Musa finally met with the Mamluk sultan al-Malik an-Nasir. (Musa was so devoted to his religious duties that he had been reluctant to take the time to meet with the sultan.) Mali's ruler proved to be an extremely generous guest, heaping gold upon the sultan and his other hosts.

The amount of gold Mansa Musa bestowed on others, particularly in Cairo, was so great that he depressed the market in the metal and caused a major decrease in the price of gold that lasted for at least a dozen years. According to the Arab historian al-Umari, the people of Cairo were still telling stories of their mysterious visitor's wealth and generosity when, more than a decade later, al-Umari visited the city. Mansa Musa's generosity eventually hurt him, though, and had negative effects on the gold market, as well. For although he had brought a huge amount of gold with him on his pilgrimage, it still was not enough to cover his enormous expenses and largesse. As a result he was forced to take out loans-at extremely high rates of interest-in order to pay for his return to Mali.

After Cairo, Mansa Musa continued on to Mecca to complete his hajj. Musa's entourage returned to Mali with an ARABIC library. It also brought with it many Islamic scholars who went on to help create Muslim schools in the empire. Equally important, Mali's king brought back with him the famous architect al-SAHILI, who set about building mosques in both GAO and Timbuktu that influenced generations of builders.

Ultimately, Mansa Musa's pilgrimage changed the way the world thought about Mali—and Africa. In 1339, four years after his return, Mali began appearing on Arabic maps. Indeed, by 1375 at least one cartographer included on a map an illustration of a clearly wealthy king carrying gold. In the wake of Mansa Musa's hajj, trade between Mali and Egypt soared, and as news of the riches and splendor of the king's entourage reached the Middle East and Europe, Mali became an object of fascination. The curious, the greedy, and the devout all were attracted to Mali, transforming it into a center for everything from Islamic scholarship to trade.

See also: Islamic centers of Learning (Vol. II); Kingdoms and Empires (Vols. II, IV); Kingdoms and Empires of the West African Savanna (Vol. II).

Further reading: Akbarall Thogbani, Mansa Musa: The Golden King of Mali (Dubuque, Iowa: Kendall/Hunt Publishing, 1998).

music Music has long been acknowledged as a major component of daily life in Africa, a presence in everything from religious worship and work routines to children's games, funerals, and rites of passage. Among the qualities that have marked African music as both timeless and yet constantly changing are its adaptability and innovation, traits that have been influenced by the internal growth of kingdoms and city-states as well as by the impact of trade, travel, and migration. During Africa's medieval period, greater emphasis appears to have been placed on musical performance and on individual singers, dancers, and storytellers. Along with the praise songs of the GRIOT, classical forms of poetry developed and were accompanied by music played on a number of instruments. Among the most notable were forms developed in RWANDA and YORUBALAND that relied on rhyme, rhythm, and tone to convey their meanings.

Drums and drum music were most commonly found in the woodland areas. One of the most popular drums to emerge was the *dundun*, an instrument that came into widespread use among the YORUBA of present-day southwestern NIGERIA at some time between the 14th and 15th centuries. Known as the "talking drum" because of its ability to closely imitate human language, the *dundun*, which had an hourglass shape, was made of a double membrane. It was played with a curved stick, and adjustments to its membrane covering, which was held in place

by leather, produced a rise and fall in pitch. The *iya-ilu*, or "mother drum," was another popular drum. It was often used for recitals and praise songs, as well as for announcing visitors to the kingdom. The kings of UGANDA were known to organize their own drumming ensembles, each made up of at least three to four drummers.

Although the drum held a central place throughout Africa's long history, with the advent of the Iron Age, a wider variety of musical instruments developed. This in turn generated an even wider variation in tone, pitch, and distinctive rhythmic patterns. These patterns, ranging from simple beats to more complex interlocking sound designs, were usually established and maintained by a master drummer. Diversity in instrumentation is corroborated by the ART that has survived from royal palaces, by the writings of Arabic travelers in Africa, and by archaeological evidence. Royal plagues from ILE-IFE and the kingdom of BENIN, for example, depict musicians playing instruments-flutes and horns categorized as aerophonesmade from the horns of animals. Also pictured are bow lutes that belong to the category of instruments known as chordophones, as well as calabash rattles and iron bells.

Archaeologists have recovered bells of a similar type from western and southern regions of Africa, including single and double iron bells without clappers that are believed to have originated among Kwa-speakers in West Africa. It is thought that these bells were transported into Central Africa by migrating Bantu-speakers. Another bell, the *ogan*, or double bell, was important to musicians in FON society. Their music was noteworthy for the development of a distinctive time-line pattern known as *toba*, which has remained an identifiable feature of the region's music for centuries.

Time-line patterns are generally described as a brief single note produced by striking a bell, drum, or calabash or by clapping the hands. They are the basis for creating great variation or improvisation in African music.

The rulers of BUGANDA had a specialized form of improvisational music known as *akadinda*. Similar to the way in which drummers created interlocking rhythms, this form of music was played by an ensemble of groups made up of two sets of two to three players each.

Other groups with a long tradition of musicality include the Mbuti of central Africa and the SAN of present-day SOUTH AFRICA. (The music of both groups was documented by European observers as early as the 15th century.) Known as *hocketing*, their music involved having each player use flutes or trumpets to play single notes in

repeated rotation. Depending on the number of musicians in the ensemble, the music became what musicologists describe as polyphonic, or textured, in pattern. Similar techniques were used later in the traditional choral arrangements of the Zulu people.

Migration clearly played an important role in the development of regional music, although that role is still not fully understood. For example, historians of music point out many marked similarities between the vocal chants of the Gogo, from the central region of TANZANIA, and the comparable style of the MAASAI in present-day KENYA. Other comparisons include the use of xylophone instruments by both the Makonde of present-day northern MOZAMBIQUE—who play a log xylophone known as the dimbila—and the instrument known as the jomolo, which is played by the Baule people of IVORY COAST.

See also: Archaeology (Vols. I, II, III, IV, V); Dance (Vol. I); Festivals (Vols. I, II); Funeral customs (Vol. I); Music (Vols. I, III, IV, V).

Further reading: Robert B. Fisher, *West African Religious Traditions* (Maryknoll, N.Y.: Orbis Books, 1998); Samuel A. Floyd Jr., *The Power of Black Music* (New York: Oxford University Press, 1995).

Muslim law See Islam; Law and Justice; Sharia.

Muslims See ISLAM.

Mwene Mutapa (Mwene Matapa, Mwene Mutabe, Monomotapa, Mwenenutapa, Mbire) Kingdom in southern Africa ruled by a line of monarchs who took the title mwene mutapa. The dominion of the mwene mutapa (a term meaning "master pillager" or "ravager of the land") extended from the Zambezi River to the LIMPOPO RIVER, in ZIMBABWE and MOZAMBIQUE. Legend attributes the founding of the Mwene Mutapa dynasty to Mbire, a semimythical 14th-century ruler from the Lake TANGANYIKA area. (The Mwene Mutapa kingdom is sometimes called the Mbire kingdom.) The kingdom proper, however, was formed in the 15th century by Nyatsimba, a leader of the KARANGA subgroup of the SHONA. Nyatsimba was the first ruler to bear the title of mwene mutapa.

Soon after its establishment Mwene Mutapa began to prosper. The kingdom maintained an army, which enabled it to secure tribute payments from nearby peoples, among them the Uteve and Manyika. With its influence growing, Mwene Mutapa was able to take advantage of its position along the trade route between the southern African interior and the Indian Ocean. The territory had plenty of laborers and was rich in GOLD deposits and salt, and by the end of the 15th century Mwene Mutapa was growing wealthy by trading these commodities with MERCHANTS along the SWAHILI COAST.

See also: Indian ocean trade (Vol. II); mwene mutapa (Vol. III); portugal and africa (Vols. III, IV, V); prazos (Vol. III); shona kingdoms (Vol. III); zambezi river (Vols. I, III).

N

Namibia Present-day country located on the south-western coast of Africa and measuring about 318,300 square miles (824,400 sq km). Namibia is bordered by ANGOLA, BOTSWANA, and SOUTH AFRICA. Although the area is rich in GOLD and gemstones and is today the world's largest source of diamonds, its history has been more influenced by its harsh climate and its two vast deserts—the Namib, on the coast, and the Kalahari, to the east—than by its natural riches.

The nomadic San people are the oldest inhabitants of the area, having settled there as early as 8000 BCE. The San later converged with the Khoi peoples to form the ethnic group known as the KHOIKHOI. The great expansion of Bantu-speaking peoples, which took place largely between 1000 BCE and 1000 CE, brought new peoples into the area, including the HERERO and OVAMBO. When these Bantu-speaking peoples reached Namibia, they eventually drove out the Khoikhoi, who found refuge in the KALAHARI DESERT. As elsewhere in SUB-SAHARAN AFRICA, the Bantu speakers' ability to displace such indigenous populations as the Khoikhoi was probably due to their knowledge of IRONWORKING, which led to their more sophisticated production of both tools and weapons.

See also: SAN (Vols. I, III); NAMIBIA (Vols. I, III, IV, V). Further reading: John Mendelsohn, *The Communal Lands in Eastern Namibia* (Windhoek, Namibia: RAISON, 2002).

Naod (r. 1494–1508) Ethiopian emperor

The brother of Ethiopian emperor Eskender (r. 1478–1494), Naod was part of a succession of underaged rulers

who came to the throne during a period of great turmoil in which Christian power declined within ETHIOPIA.

Upon the death of Eskender the army passed the crown to the late emperor's six-year-old son, Amda Siyon II, only to have a rival faction within the army elevate Naod to the throne. This created a schism among the administrators of the monarchy that accelerated the decline that had begun during the 1470s. The internal conflict left the empire vulnerable. During the reign of Naod's son, Lebna Dengel (r. 1508–1540), Muslim invaders occupied much of the empire, bringing about the decline of the oncepowerful Ethiopian Christian empire.

See also: LEBNA DENGEL (Vol. III).

Nara (Nera, Barea, Bareya) Small ethnic group populating the region near Juba, in ETHIOPIA, and the southern region of the present-day Republic of the SUDAN. Although sometimes referred to as *Barea*, the Nara themselves consider that term to be pejorative. From an early time the Nara have lived as farmers within a patrilineal society. Their language belongs to the Nilo-Saharan language family, which includes thousands of Nilotic and Nubian dialects and languages.

Part of a stateless society, the Nara were divided and regulated by a caste system that held that the practitioners of certain crafts, such as IRONWORKING and other trades, were inferior. In contrast, those who belonged to recognizable familial clans attained initiation, which included scarification and tooth modification for men and women. Male initiates subsequently entered age sets.

In the 13th and 14th centuries the Nara were also noted as skilled archers. They figure prominently in the chronicles of Ethiopian emperor AMDA SIYON (r. 1314–1344) as a crucial part of his military force.

See also: CLAN (Vol. I); LINEAGE (Vol. I); NILO-SAHARAN LANGUAGES (Vol. I); SCARIFICATION (Vol. I).

Ndahura (fl. 14th century) *Semimythical founder of the Chwezi dynasty*

According to oral traditions, beginning with a small chiefdom known as BUGANGAIZI, Ndahura created an empire that came to include BUNYORO, TORO, BUGANDA, and RWANDA, as well as other settlements in the interlacustrine region. Treated as a demigod by his subjects, Ndahura ruled from his capital on Mubende Hill, in the eastern part of Kitara.

Lacking any established governmental officials or structure, Ndahura was forced to rule his extensive empire through appointed agents, whose job it was to pay tributes and keep IRON, salt, and cattle flowing through the region. Ndahura was captured while attacking a rival state, and although his people probably would have invited him back to rule again, he instead chose self-imposed exile. The instability that plagued Ndahura continued during the reigns of other rulers of the CHWEZI DYNASTY, including his son and successor, WAMARA. Today Ndahura and the Chwezi chiefs are still venerated as ancestors in parts of UGANDA.

See also: BUNYORO-KITARA (Vol. II); KITARA COMPLEX (Vol. II).

Nema Town located in the southwestern corner of present-day MAURITANIA. In the 13th and 14th centuries Nema was an active trading center of the MALI EMPIRE. Along with WALATA and TIMBUKTU, Nema was a popular stop for MERCHANTS traveling the TRANS-SAHARAN TRADE ROUTES of the western region of the SUDAN.

By the beginning of the 15th century Mali was in decline. Invading Tuareg nomads were able to wrest control of Nema from the once-great empire. The TUAREGS, who came from the Aïr and Adrar regions of the Sahara, to the east of Nema, also took control of Walata and Timbuktu during this period, effectively marking the end of the Mali Empire as a power in the region.

Nembe Ethnic group of the southern Niger Delta region. It is thought that the Nembe, who are probably related to the IJO, migrated to the area some time around 1200 and had established a monarchy by about 1400. The Nembe absorbed and adopted the cultural practices of less organized groups in the area, including the ITSEKIRI, whose war god, Ogidiga, became the state god of the Nembe in the late 15th century.

See also: NIGER DELTA (Vols. I, IV, V).

Ngazargamu (Gazargamu) Beginning in the 15th century, the capital of the KANEM-BORNU trading empire, near Lake Chad. KANEM, to the northeast of Lake Chad, and the neighboring kingdom of BORNU, to the west, had a shared history that dated back to the 13th century, when Bornu was a tributary state of Kanem. The original Kanem capital was the city of NJIMI, but about 1488 the SEFUWA *mai* (king) Ali Gaji established a new capital at Ngazargamu, in Bornu. The city remained the capital for Sefuwa rulers for the next three centuries.

See also: NGAZARGAMU (Vol. III).

Niamey Capital city of present-day NIGER, located on the north bank of the Niger River, in the arid southwest part of the country. Archaeological evidence shows that the area of Niamey was settled by groups from various kingdoms, including both the SONGHAI people of the TAKEDDA kingdom and the KANURI people of KANEMBORNU. Niamey began as a small settlement of mostly agriculturalist nomads, including the Maouri, Zerma, and FULANI. By the 11th century it had become an important trade center for agricultural goods.

Niamey's location on the Niger River made it an ideal point from which to conduct commerce between the TRANS-SAHARAN TRADE ROUTES, to the north, and the heavily populated areas of present-day NIGERIA, downstream to the south.

See also: NIAMEY (Vol. V); NIGER RIVER (Vols. I, III).

Niani Key center of trade and business of the MALI EMPIRE. Niani was located near the confluence of the Niger and Sankarani rivers. It thrived in an area that was near the Bure GOLD mines and that also was good for farming. Rice, beans, yams, onions, grains, and COTTON were among the commonly grown crops. The area was densely populated, having at least 100,000 inhabitants in the 14th century.

Although Niani was a bustling commercial city during the rule of SUNDIATA (r. 1235–1255), it was during the later rule of Mansa MUSA I (r. 1307–1332) that the city reached its pinnacle as a trading center for the entire western region of the SUDAN. Scribes, judges, guild chiefs, and treasury officials managed their daily affairs in Niani, while gold, salt, and kola nuts were exchanged at the market. The SONGHAI raided Niani early in the 15th century and added the city to their expanding empire.

Niger Landlocked present-day country approximately 458,075 square miles (1,186,414 sq km) in size that is bordered to the north by ALGERIA and LIBYA, to the east by CHAD, to the south by NIGERIA and the Republic of BENIN, and to the west by BURKINA FASO and the Republic of MALI.

The region was controlled during this period by the savanna trading empire of KANEM-BORNU, which reigned from the 10th through the 13th centuries. The Romans sent expeditions to the AÏR MASSIF in the eleventh century CE. The TUAREGS moved into the region in the 11th century and established a state centered at Agades on the TRANS-SAHARAN TRADE ROUTES that linked EGYPT with the MERCHANTS in present-day Libya. The region was also a center of mining tin and salt. In the 14th century Agades was conquered by the MALI EMPIRE and then, in 1515, by the SONGHAI Empire.

See also: AGADES (Vol. III); KINGDOMS AND EMPIRES OF WEST AFRICA (Vol. III); NIGER (Vols. I, III, IV, V).

Nigeria Large West African country, 356,699 square miles (923,768 sq km) in size, located on the Atlantic coast and bounded by the present-day nations of CHAD, CAMEROON, NIGER, and the Republic of BENIN. The dominant ethnic groups in Nigeria are the Hausa-speaking FULANI in the north, the YORUBA in the southwest, and the IGBO in the southeast, near the Niger Delta.

From the eighth to the 16th centuries civilizations appeared in the region as people moved from the savanna. While the Yoruba appear to have been indigenous to the area, the ancestors of the Igbo moved into the region. By the 14th century these groups had formed state societies, the Yoruba-speaking state of the OYO KINGDOM and the EDO-speaking state of the kingdom of BENIN. These states dominated the region beginning in the 15th century. Benin was strong until the 17th century and Oyo dominated the Yoruba speakers of present-day southwestern Nigeria and their neighbors in DAHOMEY, located in present-day Benin. The Igbo, on the other hand, developed a stateless society. While urban in nature, Igbo administration originated with elders from each family of each community, who made the decisions by consensus.

In the north the state of KANEM-BORNU was forming around Lake CHAD in the seventh or eighth century CE. By the 11th century its SEFUWA rulers had converted to ISLAM and were participating in the trans-Saharan trade. Kanem-Bornu pushed westward to control its competition as their neighbors, the HAUSA STATES (BIRAM, DAURA, GOBIR, KANO, KATSINA, RANO, and ZAZZAU) attempted to join in the lucrative trans-Saharan trade. These states paid tribute to Kanem-Bornu, which dominated them. In the 16th century the SONGHAI Empire conquered the area. However, Kanem-Bornu returned as the chief state of the region. The northern region did not have direct contact with Europeans until the 19th century.

The Portuguese were the first Europeans to visit the coastal region of what is now Nigeria, and they set up trade relationships to purchase legitimate items and agricultural products, including palm oil. They also endeavored to purchase captive Africans for slave labor in their

New World colonies. The incipient trade in captives flourished, as African middlemen in the interior responded to rising demand on the coast.

See also: NIGERIA (Vols. I, III, IV, V); PORTUGAL AND AFRICA (Vols. III, IV, V); SLAVE TRADE, EXPANSION OF EUROPEAN INVOLVEMENT IN (Vol. III); SLAVE TRADE, THE TRANSATLANTIC (Vol. III); TRANS-SAHARAN TRADE ROUTES (Vol. II).

Nilotes A northeastern African people dating back to the Late Iron Age, Nilotes were established as a people by about 1000 CE in the southeastern sudanic belt. Their languages belonged to the Nilo-Saharan group, and their social organization was based on kinship. They were nomads and pastoralists who moved with their herds or flocks. It is believed that they migrated into East Africa as a result of drought, overpopulation, or, possibly, an increase in the size of their herds.

An early migration of the Nilotes took place from around 200 BCE to 1000 CE. At that time the southern Nilotes (known as the Paranilotes), who were ironworkers, cereal farmers, and pastoralists, moved into the highlands east of Lake VICTORIA. About the same time, other ironworkers, who spoke Bantu languages, moved into the area from the southwest. The region was already peopled by Kushites, who used stone tools. The Kushites were absorbed by the Paranilotes, and the merger gave rise to the Kalenjin people of the Kenyan highlands. After about 1000 CE the Kalenjin extended their range, intermarrying with other peoples as they spread. The Elgeyo, Nandi, and Pokot peoples came into being from these mergers.

See also: KALENJIN (Vol. III); NILO-SAHARAN LANGUAGES (Vol. I); NILOTES (Vols. I, III).

Nine Saints Syrian monks credited with establishing the first monasteries in ETHIOPIA. Toward the end of the fifth century the Council of Chalcedon expelled the nine men from Syria. At issue was a theological dispute. The saints, whose beliefs were called *Monophysite*, held that Christ had one divine nature; the council, in contrast, asserted that Christ was both human and divine.

Although there is some dispute over whether or not the saints ever actually traveled to Ethiopia, their supposed works in spreading the Christian gospel have been immortalized in numerous folk traditions. According to these traditions, the saints were given shelter by the rulers of AKSUM, after which they were able to practice their Monophysite beliefs. They then followed a path of self-imposed isolation in monasteries they built in the country's northern highlands. Known as *abunas*, the monks were credited with translating Greek scripture into Ethiopia's national language of GE'EZ. Their religious devotion also has been linked to elements of mysticism.

The most noted of the monks was Za Mikael Aragaw, who built the monastery known as Debre Damo. Also of note was ABBA LIBANOS, who lived and practiced his faith for seven years at a site deep in the interior region of MASSAWA. His monastery, known as Debre Libanos, was granted significant amounts of land by the Aksumite state and subsequent rulers in the region and has remained an active church for centuries.

See also: Christianity (Vols. I, II); Christianity, influence of (Vol. II); Monophysite (Vol. I).

Further reading: Harold G. Marcus, *A History of Ethiopia* (Berkeley, Calif.: University of California Press, 1994).

Njimi One-time capital city of KANEM, located northeast of Lake Chad. According to legend, a palace was built at the nomad village of Njimi, which became the first capital of Kanem during the mid-ninth century. The tradition goes on to state that the KANURI people of the area, who were of mixed Zaghawa, TOUBOU, and Berber ancestry, constructed the palace of red bricks, a technique they supposedly borrowed from the people of the Nile.

One reason for the establishment of the capital at Njimi may have been its proximity to the FEZZAN, an area of oases on the TRANS-SAHARAN TRADE ROUTES. Kanem managed to establish dominance over the trade routes and traded slaves, GOLD, and IVORY for salt, horses, and metal items.

The Kanuri were ruled by a king, or *mai*, who was considered divine. The *mai* was the head of a feudal society of regional governors. In return for the privilege of holding land, local chiefs were loyal to the king and provided him with tribute and soldiers. The area that was governed from Njimi included present-day southern CHAD, northern CAMEROON, southern LIBYA, and parts of NIGERIA and NIGER.

The religion of ISLAM came to Njimi via the trade routes as early as the 10th century. In the 11th century Mai UMME (r. 1085–1097), one of the first rulers of the SEFUWA dynasty, converted to Islam, using the religion to help him unify the kingdoms around Lake Chad. In the 14th century the BULALA people attacked Kanem from the east, forcing the Sefuwa *mai* to abandon Njimi and move his capital to BORNU, on the other side of Lake Chad.

See also: chad, lake (Vols. I, III); kanem-bornu (Vols. II, III, IV).

Nkole (Ankole, Nkore, Ankore, Nyankole) Bantu-speaking people who inhabit the area between Lakes Edward and VICTORIA, in southwestern UGANDA; also the name of their kingdom. The Nkole people were formed by two distinct ethnic groups who came to share a common language and similar cultures: the pastoralist TUTSI and the

agricultural HUTU. Nkole society was divided into two castes; the lords, or HIMA, were mostly Tutsi, and the underclass, or IRU, was mostly made up of Hutu.

Around the beginning of the 15th century, Tutsi groups migrated south, driven from their lands by LUO-speaking invaders from the north. Finding suitable pasture for their cattle, the Tutsi settled throughout Nkole, living in villages and surviving almost exclusively on the products of their herds. The Hutu were the descendants of the original Bantu-speaking people who moved into the area during the first millennium. They lived in permanent settlements of 40–100 homesteads, where they cultivated various crops, including millet. Although the Tutsi and the Hutu of Nkole shared a common culture, they were forbidden to intermarry.

See also: NKOLE (Vol. III).

Nobatia Christian kingdom on the upper Nile River with its capital at Pachonas. One of three Nubian kingdoms located in the middle Nile River that was Christianized between 543 and 575 CE by a missionary named Julian and his successor, Longinus. From religious texts it would appear that the people were enthusiastic in embracing CHRISTIANITY. Christian churches were built along the Nile and ancient temples were converted into Christian places of worship. By the seventh century Nobatia was absorbed by its neighbor MAQURRAH. After this missionary effort, there is little known about Christianity in this region of the middle Nile until the Muslim ARABS spread southward into the upper Nile region after their invasion of EGYPT in 639 CE. The Muslims marched south into Magurrah and Nobatia and captured Maqurrah's capital after laying siege to the town and destroying the Christian cathedral. However, the Arabs had suffered heavy losses. At that point the king of Maqurrah asked for an armistice and the Arabs agreed. According to the treaty, the two groups established a working relationship in which they would trade and not settle in the other's territory.

See also: CHRISTIANITY, INFLUENCE OF (Vols. II, III, IV, V); NILE RIVER (Vol. I); NUBIA, CHRISTIAN (Vol. II).

nobles Members of an aristocratic class whose status is usually determined by lineage. Within many of the KING-DOMS AND EMPIRES of Africa that developed between the years 900 and 1500, a class of hereditary nobles developed who served as counselors to the king, as in the WOLOF and the SERER states, and who were often responsible for choosing the next king, often from among their own class

In the GHANA EMPIRE (c. 800–1240) and its successor states, the MALI EMPIRE (c. 1200–1500) and the SONGHAI Empire (c. 1464–1591), the king was considered divine or semidivine, and he often ruled in an autocratic or

despotic manner. Local government—in provinces and districts—was often in the hands of the royal or aristocratic families, who enjoyed privileges not available to commoners. In the HAUSA STATES, for example, the nobility was exempt from taxation, thus placing a greater burden on the less privileged.

See also: GOVERNMENT, SYSTEMS OF (Vol. II); KINGDOMS AND EMPIRES (Vol. II); SOCIAL STRUCTURE (Vol. II).

Nouakchott Capital of the present-day country Mauritania, in West Africa. In the 11th century Nouakchott was the site of the monastery, or place of religious retreat, from which the Muslim Almoravids set off for their conquest of Africa and Spain and the eventual establishment of the Almoravid empire (1056–1147).

The monastery, or ribat, was built by the 11th-century theologian ABD ALLA IBN YASIN (d. c. 1059), who had returned with Yahya ibn Ibrihim, the leader of the SANHAJA BERBERS, when the latter completed his HAJJ to MECCA, in 1035. It was the intent of ibn Ibrihim and his followers to establish a place of worship for the members of the former Sanhaja Confederation. (This group, established in the ninth century, wished to practice a more orthodox form of ISLAM than was practiced by other Islamic groups in Mauritania.) In time ibn Yasin and his followers—who were called murabitum, or "men of the ribat"—launched a JIHAD, or holy war, against the former Sanhaja members who failed to practice Islam with the zeal and fervor of ibn Yasin's followers. This holy war has been viewed as the beginning of the Almoravid movement.

See also: NOUAKCHOTT (Vol. V).

Ntusi Site of a large Iron Age trading center from about 1100 to 1400, located in the Masaka district of present-day western UGANDA, in the Great Lakes region of East Africa. The relationship between Ntusi and the archaeological site at BIGO, 6 miles (10 km) farther south, is not yet understood. Bigo is the best-known earthwork complex in western Uganda. It features a system of concentric ditches 6.5 miles (10.4 km) in diameter, some of it hewn from rock, enclosing what is thought to be a large cattlegrazing area on a riverbank. Archaeologists believe that the site served as both a royal capital, probably for the kings of the CHWEZI DYNASTY, as well as a well-defended cattle enclosure.

Ntusi is important to archaeologists for large mounds of domestic debris resulting both from grain cultivation and cattle raising found there. POTTERY and bones found in two mounds at the site, called the Ntusi male and female mounds, are as deep as 13 feet (4 m). Ntusi also features man-made basins, or *bwogoro*, which were probably used to water cattle. Both Bigo and Ntusi suggest that the


distinction between pastoralists and agriculturalists, which are typical of this region, began hundreds of years ago.

Nubia, Christian The Christian religion arrived in Nubia in approximately 541 CE. Situated along the Nile River and site of the ancient kingdom of Kush (c. 2000 BCE–c. 300 CE), Nubia had long been a meeting point between Africa and the rest of the Mediterranean region. Little, however, is known about the years between the fall of Kush and the rise of ISLAM in the seventh century. The region was inhabited by a people called the Nobatae, whose origins are uncertain but whose customs and crafts show links to Meroë. The Nobatae occasionally allied themselves with one of the nomadic peoples of the desert to attack Roman towns in Upper Egypt, but they were always defeated.

Christian missionaries in the sixth century brought Nubia back into contact with the outside world. At that point, Nubia was divided into three kingdoms, NOBATIA (Nobadia), MAQURRAH (Makuria), and ALWA (Alwah), with capitals at Pachoras, Dongola, and Soba, respectively. In 543 the Monophysite monk Julian traveled to Nobatia at the request of both the Egyptian Coptic Church and the Empress Theodora of Byzantium. Because Nobatia was relatively close to Christian EGYPT, conversion occurred rapidly. Magurrah, which was located further from Egypt, between the third and fifth cataracts of the Nile, was converted by monks from Chaldedon, in 560. Possibly because it was the farthest from Egyptian influence, the kingdom of Alwa, located above the fifth cataract, was the last of the three kingdoms to convert, in 580. Churches were built and ancient temples rededicated to Christian worship. At this point, Nubia's history again becomes obscure.

After the death of the prophet Muhammad, in 632, Arab armies burst forth from Arabia in search of land and converts to Islam. Egypt was invaded in 639. In 652 a Muslim army captured Dongola, capital of the combined kingdoms of Maqurrah and Nobatia. Dongola was forced to pay tribute to Egypt but remained Christian until the 14th century. Alwa was Christian until the 16th century.

The treaty, called a *bakt*, that ended conflict with Egypt in 652 was without precedent in the Muslim world. It was both a truce between Egypt and Nubia and a nonaggression pact that guaranteed each country safety from attack, allowed the free passage of ARABS through Nubia as travelers but not as settlers, and required each to extradite fugitives from the other. Nubia also pledged the upkeep of a mosque in Dongola for use by visiting Muslims. By the terms of the *bakt*, Nubia sent the governor of Aswan, Egypt, 360 slaves a year, and in turn Nubia would receive specified quantities of foodstuffs and trade goods. This treaty was renegotiated in 835, in an unprecedented meeting between the caliph of Egypt and the head of a



This 12th-century wall painting shows Queen Martha of Nubia, the Virgin and Christ Child, and an unnamed martyr. It is in the Christian basilica at Faras, formerly the capital of the Nubian kingdom of Nobatia. This area was flooded when the Aswan Dam was built and Lake Nasser formed. © *Roger Wood/Corbis*

subject state—felt to be a diplomatic coup for the Nubians—when Nubia could not afford the demands of the *bakt*. Tribute became payable every third year.

In subsequent centuries trade with Islamic Egypt brought prosperity to Nubia. The Nubians sent GOLD, IVORY, ebony, ostrich feathers, and slaves, while importing textiles, glassware, glazed POTTERY, and other valuable items. At the same time, the Nubians were making

an elaborate pottery of their own, decorated with designs like those found on illuminated manuscripts. Brightly colored murals and paintings on church walls were also a feature of the art of Christian Nubia.

When the Mamluk sultans came to power in Egypt, in 1250, they repudiated the terms of the *bakt* and made a number of raids into Nubia, none of which led to any long-term conquest. In the two centuries that followed,

however, mass migrations of nomadic peoples from Egypt and the Arabian Peninsula changed the population and political balance in the region. The kingdom of Maqurrah was splintered into a series of petty chiefdoms ruled by Arab warlords. Geography preserved Nobatia to the north; the harshness of its desert location deterred Arab invaders. A small Christian kingdom named Dotawo remained in existence in the region until the end of the 15th century, when it, too, disappeared from history.

See also: COPTIC CHRISTIANITY (Vol. II); DONGOLA (Vol. III); KUSH (Vol. I); MAMLUKS (Vol. II).

numuw Name for the caste of blacksmiths among the BAMBARA people, a MANDE subgroup of the upper Niger region of present-day Republic of MALI. The Bambara blacksmiths created IRON tools and pieces of ceremonial ART that played an important role in their culture. Traditionally, the Bambara divided themselves into castes based on occupation; marriage with someone outside one's caste was forbidden. The Bambara recognized two broad castes of farmers and artisans. The artisan caste, which included leather workers, weavers, and poets as well as blacksmiths, was called collectively NYAMAKALAW, or "handlers of power." Although most of their time was taken up in the practice of their craft, they also had to maintain small subsistence plots to grow food.

The Bambara believed that a life force or spiritual power called NYAMA imbued everything in the universe. Nyama was especially strong among blacksmiths, who inherited it from their ancestors (a defense of the caste system) and used it to transform the objects they made at the forge. The blacksmith's activities were surrounded by rituals of prayer, meditation, and sacrifice. The people believed that the blacksmith put *nyama* into the knives, hoes, altar figures, hunting charms, and other objects he made, thus transforming energy into matter. Such power had the blacksmith that it was believed that he could cure infertility in a woman who joined him in prayer and meditation at his forge.

The Bambara blacksmiths also carved a variety of ritual masks and sculptures made from wood. The masks represented gods or ancestors, and only the blacksmith was thought to possess the spiritual power and knowledge to transform the wood for its new purpose. Their animal-head designs were sometimes abstract and sometimes very naturalistic; however, the masks of the Komo Society, the secret society of blacksmiths, were formless shapes of mud, horn, and animal parts applied over a simple frame. The Komo Society supervised important rituals, such as when new age sets were created or when circumcisions were performed.

See also: AGE SETS (Vol. I); CASTE SYSTEM (Vol. I); CIRCUMCISION (Vol. I); NIGER RIVER (Vols. I, III); SECRET SOCIETIES (Vol. 1).

nyama According to BAMBARA belief, the life force or spiritual power that fills everything in the universe. Bambara artisans of the 1200s and later were thought to imbue the practical and ritual objects they made with this power, causing these artisans to be called *NYAMAKALAW*, or "handlers of power." blacksmiths, or *NUMUW*, were thought to be especially powerful *nyamakalaw*.

See also: RELIGION, TRADITIONAL (Vol. I).

nyamakalaw BAMBARA sorcerers, leather workers, bards, and blacksmiths (*NUMUW*) who formed the artisan caste; they were trained to utilize *NYAMA*, the life force or spiritual power that Bambara people believe fills everything in the universe. The word *nyamakalaw* means "handlers of *nyama*."

The *nyamakalaw* were trained throughout their lives to control the power of *nyama*. Everything produced by the *nyamakalaw* was considered ART, whether it be the tools of the blacksmith, the spells of the sorcerer, the saddles of the leather worker, or the music of the bard. The Bambara believed that *nyama* shaped all of nature, and, likewise, the *nyamakalaw* had to learn how to shape *nyama*, whether for art or for healing. The *nyamakalaw* married only within their own caste because it was believed that the power to shape *nyama* passed from generation to generation.

See also: RELIGION, TRADITIONAL (Vol. I).

Nyoro (Banyoro, Bunyoro, Kitara) Bantu-speaking people who live in BUNYORO, east of Lake Albert in the Great Lakes region of present-day UGANDA. Whether as part of the Chwezi-ruled KITARA COMPLEX or as the BITO-ruled Bunyoro state, Nyoro chiefs dominated the region from the middle of the 14th century until the beginning of the colonial era, in the 19th century.

The early Nyoro people lived in a region in the fertile hills of East Africa. Little is known about the ancestors of the Nyoro, though they probably were a combination of Nilotic peoples and Bantu speakers who arrived in the region during the first millennium. They lived peacefully as farmers, subsisting mainly on millet and sorghum. Small banana groves were kept to make beer. Each family tended small plots of farmland and may have raised a small number of cattle. Individual family homes were not organized in structured villages, but the early Nyoro settled within close proximity of one another.


By the middle of the 14th century, Nyoro territory made up part of the Kitara Complex, a collection of chiefdoms first ruled by NDAHURA, the founder of the CHWEZI DYNASTY. Around the beginning of the 15th century, however, the Chwezi were deposed by LUO-speaking pastoralists, who moved into the region and lived among the earlier Bantu-speaking migrants. These later arrivals were

174 Nyoro

ruled by the BITO aristocracy, the people often named by Nyoro traditions as the true founders of Bunyoro. Under Bito leadership, Bunyoro grew into the most powerful kingdom in the region. Its kings often conquered outly-

ing villages and installed Bito representatives, thereby forming new states that paid great tribute to Bunyoro.

See also: MILLET (Vol. I); PASTORALISM (Vols. I, IV); SORGHUM (Vol. I).



oba Yoruba term referring to a local ruler, be it king or chief. It was applied to local chieftains in the OYO KINGDOM, in NIGERIA. In the Oya kingdom, the *oba* was responsible for all local government in the towns and provinces. Other issues of the kingdom were handled by the *ALAFIN*, or king, and the ruling council, which was called the *OYO MESI*.

Oduduwa Semimythical ruler and founder of the ancient Nigerian kingdom of ILE-IFE. YORUBA oral traditions tell how Oduduwa, the son of the supreme god, Olorun, founded the kingdom of Ife during the 11th century. He then sent his sons (or, as some legends say, grandsons) to rule over the kingdom of BENIN and the kingdoms of Oyo, Ila, Popo, Sabe, Owu, and Ketu, in YORUBALAND. According to other traditions, Oduduwa is considered the patriarch of Ife but not necessarily the founder of the Yoruba peoples themselves.

See also: Olorun (Vol. I); religion, traditional (Vol. I); yorubaland (Vol. III).

Ogboni Secret society of the OYO KINGDOM. According to the traditions of Oyo's YORUBA people, the Ogboni were spiritual leaders who rendered judgment in cases of bloodshed and other civil strife. Called *Osugbu*, in IJEBU, the Ogboni also were responsible for reviewing decisions made by the OYO MESI, or ruling council.

See also: SECRET SOCIETIES (Vol. I).

Ogoni Ethnic group from the delta region of present-day NIGERIA. Archaeological and linguistic evidence indi-

cates that the Ogoni have fished and farmed in their homeland, called *Ogoniland*, for more that 500 years. From early on the Ogoni practiced endogamy—marriage within the group—almost exclusively. This led to relative isolation for the Ogoni, but it also protected them from being preyed upon by European and African slave traders in later centuries

See also: OGONI (Vol. V).

Old Oyo (Katunga) Original site of the OYO KING-DOM, in southwestern Nigeria. According to a number of traditional sources, Old Oyo was founded by Prince Oranyan, the son or grandson of the semimythical ruler ODUDUWA. According to these legends, the prince was sent to rule the kingdom of BENIN during the 11th century and, upon his arrival, placed his capital at the city of Oyo. Other oral legends, however, say that the region's initial settlers were members of a YORUBA clan, who came to the area between the eighth and 11th centuries.

See also: EGBA (Vol. III); OYO EMPIRE (Vol. III).

oni (ooni) of Ife Title of the religious and political leader of ILE-IFE, the first capital of the YORUBA kingdom. The oni was believed to be the earthly representative of the Yoruba god Olorun. The position was elective, and the oni was chosen from among the aristocracy, which followed patrilineal descent. The oni resided in a walled palace located far from his subjects. Throughout his reign, the people of Yoruba did not see the oni. Therefore, officials, chiefs, and state leaders were delegated to oversee the lower levels of government.

Much of the sculpture of Ife was a tribute to the *oni*, as the position evolved into one of cultural importance. Among the various roles of the *oni* was the responsibility of handing over the traditional sword of justice, called Oranyan's Victory Sword (Ida Ajase or Ida Oranyan), to the new *ALAFIN*, or king, of Oyo. (Oranyan was the son or grandson of ODUDUWA, the legendary first king.)

According to Ife tradition, all Yoruba kingdoms were subject to the authority of the *oni*, as commanded by Oduduwa upon founding the Ife kingdom, which at the time was called Ile-Ife. Whether the *oni* had the absolute power that the people of Ife claim is uncertain. Eventually settlements such as the OYO KINGDOM and the kingdom of BENIN broke away and established themselves as autonomous states. Many of these states patterned their governments after the Ife monarchy.

See also: OLORUN (Vol. III).

Oromo (Galla) Ethnic group descended from a pastoral people in southern ETHIOPIA, near KENYA; also, the language spoken by these people. The Oromo language belongs to the Eastern Cushitic branch of the Afro-Asiatic language group. Early Cushitic speakers migrated to northern Kenya around 1000 and are assumed to be the ancestors of the Oromo and the SOMALI people in this area. Until the 16th century the Oromo, whom the Portuguese later called the *Galla* (a term now considered pejorative), lived a mostly pastoral existence according to their traditional system of age sets, called *gada*, which was made up of 11 generational grades in a 40-year cycle.

Starting in the 16th century the Oromo changed from their traditional social patterns and began an extensive expansion into northern regions of Ethiopia. Skirmishes and all-out wars between Muslims and Ethiopian Christians from 1520 to 1543 had left the Ethiopian Plateau open to expansion. By 1600 the Oromo were so widespread throughout Ethiopia that the Ethiopian emperor Sarsa Dengel (r. 1563–1597) controlled only ERITREA, Tigray, Gondar, and portions of Gojjam, Shoa, and Welo.

See also: AGE GRADES (Vol. I); AGE SETS (Vol. I); GOJJAM (Vol. III); GONDAR (Vol. III); OROMO (Vols. I, III, IV, V); PASTORALISM (Vols. I, V); SHOA (Vol. III).

Ouagadou See GHANA EMPIRE.

Ouagadou-Bida (Wagadu-Bida) Mythical serpent from West African folklore. The legend of Ouagadou-Bida describes how the GHANA EMPIRE (c. 800–c. 1200 CE) became rich in GOLD. The story is from the *Epic of the Dausi*, one of several surviving narrative poems composed and recited by traveling storytellers.

As with any oral history, the story of Ouagadou-Bida, commonly known as Bida, has different versions. For example, sometimes Bida is referred to as a dragon that arose from the desert sands, other times as a serpent or the offspring of a king. But although the details may vary, the allegory is the same.

The first part of the myth describes the origin of the city of Ouagadou. As Dinga, the leader of the SONINKE people, lay dying, he sent for his oldest son. But it was the youngest son, Lagarre, who came to his dying father's bed. Dinga told Lagarre to find nine jars of water; the person to wash in them would become king. Next, Dinga asked his son to find the drum Tabele, take it into the northern desert, and strike it. Lagarre carefully followed his father's instructions, and upon striking the drum, a city rose out of the sand of the desert, encircled by the dragon Bida. (Another version of the myth describes the birth of the serpent Bida from the first marriage of King Dinga.)

Lagarre bargained with Bida to gain entrance to the city. He promised that every year a beautiful young girl would be sacrificed in its honor. In return Bida agreed to scatter gold over the city. This was the city of Ouagadou, the beginning of the GHANA EMPIRE.

The tradition of human sacrifice continued for three generations, during which time the people of Ghana enjoyed tremendous prosperity, which they attributed to Bida. Then, according to tradition, one year came when the time for the annual sacrifice arrived and a girl had been chosen, the girl's fiancé, a brave, young Soninke warrior, could not bear to have his beloved die. He hid himself near where the serpent lived and waited. When Bida appeared, the Soninke warrior cut off his head. The severed head flew out of the kingdom to the town of Bambuk, where the people suddenly found their pockets full of gold.

The serpent, however, did not die. Its magical powers were so strong that it grew another head. The warrior cut off this second head, and the same thing happened again. Finally, after the warrior had cut off Bida's seventh head, the serpent's powers were exhausted, and it died. The Soninke warrior had saved his fiancée and the two of them rode away together. Soon after, however, the kingdom suffered a devastating drought. Animals died, and crops would not grow. The people knew that without Bida, their good fortune had ended. They fled with their belongings and became nomads, and the empire of Ghana had come to an end.

See also: WANGARA GOLD FIELDS (Vol. II).

Ouagadougou (Wagadugu) Largest and most powerful of the West African Mossi states of the Upper VOLTA RIVER region, in present-day BURKINA FASO. Ouagadougou existed as early as around 1050. During the 14th century, prior to the emergence of the Mossi people, Ouagadougou

was captured by warrior-traders during a period of conquest in which they also destroyed TIMBUKTU and attacked both WALATA and Banko. Like many of the future Mossi states, Ouagadougou at that time was an AGRICULTURE-based society that also participated in both local and long-distance trade. By the end of the 15th century, the kingdom had come under the rule of the first Mossi *mogho naba* (or "great king," as the supreme leader was called).

According to Mossi oral history, the kingdoms that became the Mossi States were unified, around the year 1500, by invading horsemen riding north from what is now Ghana. They conquered the southern region of the Upper Volta and assimilated with their Gur or Mandespeaking subjects. Eventually a distinctive Mossi society emerged, with the invaders as chiefs and the conquered as commoners. Together they dominated the states of Mamprusi, Dagomba, Tenkodogo, Fada-N-Gurma, Nanumba, Ouagadougou, and Yatenga.

According to oral tradition the original Mossi ancestor was Tohajie. It is said that his grandson, Na Gbewa, had three sons, who formed the kingdoms of Mamprusi, Dagomba, and Nanumba. Na Gbewa also had a daughter, named Yanenga, who was so esteemed as a combatant that her father refused to allow her to marry. Ignoring her father's orders, Yanenga stole away and married Riale, a MANDINKA prince, with whom she had a son named Ouedraogo (or Wedraogo).

Later the leaders of the rival Ninisi and Ziri kingdoms tried to win over Ouedraogo, an accomplished warrior, by bestowing upon him a wife. Ouedraogo, however, gave the wife to his son Zoungrana, for whom she bore a son named Oubri. Eventually, Oubri conquered the city of Ouagadougou and became the first *mogho naba*. In Mossi tradition, Oubri shares the title of founder of Ouagadougou with his grandfather, Ouedraogo, who died before the final conquest of the Mossi capital.

According to Mossi tradition, all those eligible for kingship had to be descended from Ouedraogo and Oubri. The Mossi of Ouagadougou believed their king, the *mogho naba*, to be superior to all other rulers.

Ovambo (Owambo) Bantu-speaking people, originally from Central Africa, who migrated to regions of present-day NAMIBIA and ANGOLA in the 14th century. Oshindonga and Oshikwanyama are the two major languages of the seven groups that make up the Ovambo people. These groups include the Eunda and Ukolonkazi (considered

to be one group), the Ondonga, the Ombarantu, the Ukwaluizi, the Ongandjera, the Ukwanyama, and the Ukwambi.

The Ovambo traditionally lived off the land as herders and farmers, with sorghum and millet their primary crops. Although each family worked its own section of land, which could be anywhere from 15 to 50 acres (6 to 20 ha), each family also was part of a larger farming community made up of several hundred people and headed by a king.

Ovambo religion focused on a main god, who was named Ilunga. According to Ovambo traditions, shortly after creating the world, Ilunga lured the first man and woman out of a termite hill. The couple had three children, two sons and a daughter. The Ukwanyama trace their lineage to the eldest son, Kanzi; the Ondonga believed themselves descendants of the second son, Nangombe.

See also: OVAMBO (Vol. IV).

Ovimbundu An ethnolinguistic grouping that emerged during the 16th century in the central highlands of ANGOLA. The Ovimbundu originally spoke several Bantu languages that evolved into the language they speak now, MBUNDU. The Ovimbindu are related to the nearby Mbundu, who are often called the North Mbundu or the Kimbundu, in order to distinguish the two.

Before the 16th century the Ovimbundu existed in separate subgroups. Of the 14 distinct Ovimbundu kingdoms that have been identified, Fetu (Feti) is believed to be the earliest settlement. Excavations have radiocarbondated this site to late in the first millennium. Later migration among the emerging coastal and interior kingdoms in western Africa created a shared, pastoral Ovimbundu identity during the 16th century. Though today the Ovimbundu are the largest ethnolinguistic group in Angola, historical information on them before the 16th century is sparse.

See also: OVIMBUNDU (Vols. III, IV).

Owo YORUBA town located in the present-day state of Ondo, in southwestern NIGERIA. Oral tradition states that the semimythical god ODUDUWA had a son named Owo, who died in the town of Upafa after conquering the local ruler. Owo's son then established the town at its present-day site and named it in honor of his father. Legends notwithstanding, archaeological evidence indicates that the town of Owo was inhabited by Yoruba people from the 15th century or earlier. The artistic culture of Owo was closely linked to the kingdoms of ILE-IFE and BENIN, and its created works of art in terra cotta and IVORY that rivaled the output of those two powerful kingdoms.

A distinctive feature of Owo was its elaborate palace, adorned with silver doors, finely carved veranda posts,

beaded, silk wall hangings, and royal gables known as *kobi*, said to have been the invention of the 15th-century ruler Oluaso. Another distinctive feature of Owo was its walls. A triple wall encircled the town, and an additional wall surrounded the perimeter of the palace.

Oyo kingdom YORUBA kingdom located in the savannas on the edge of the rain forest in the southwest of present-day NIGERIA; progenitor of the powerful Oyo empire of the 17th and 18th centuries. Linguistic evidence indicates that Oyo was established some time before the year 1000, during a wave of immigration into the region. The city of OLD OYO, the capital of the kingdom, had a favorable location for trade, but the Oyo kingdom was only a minor power in the region from the time of its founding well into the 16th century. In 1550 Oyo fell to the forces of the neighboring kingdoms of Borgu and Nupe and did not rise to become a major state until 1650.

During the 15th century, and perhaps earlier, goods came into Old Oyo from every direction, carried along the many trails and trade routes that converged at this centrally located town. The local soil was fertile enough to support both herding and farming, and a wide variety of foodstuffs and craftworks were traded at Old Oyo. The

primary business very possibly was commerce in horses. When the Oyo empire began to expand in the years after 1650, much of Oyo's military success resulted from its renowned cavalry.

The centralized government of Old Oyo was led by an ALAFIN, or king, who was the spiritual as well as political leader of the kingdom. Considered *ekeji orisa*, or a "companion to the gods," the *alafin* held vast powers. A council, called the *OYO MESI*, which was made up of chiefs from seven regions and provinces, served to keep the *alafin* in check. In addition the Oyo *mesi* was responsible for naming successors to the throne.

See also: BORGU (Vol. III); EGBA (Vol. III); NUPE (Vol. III); OYO EMPIRE (Vol. III).

Oyo mesi Ruling council of the OYO KINGDOM, which was a minor state in precolonial YORUBALAND. Traditionally, the Oyo mesi had power over the affairs of state. It also acted to select the next ruler upon the death of the existing king, or ALAFIN. Along with the basorum, or prime minister, and the people as a whole, the Oyo mesi also had the power to depose a ruling alafin and force him to commit suicide.

P

Pangani Town located on the northern coast of present-day TANZANIA, at the mouth of the Pangani River. In the eighth century Pangani became a slave-trading center. Muslim Arabs traded their Arabian goods for African captives, and then transported them by Indian Ocean and RED SEA TRADE routes to North Africa.

See also: Arab Coastal Trade (Vol. II); Indian ocean trade (Vol. II); Slave Trade on the Swahili coast (Vol. III); Zanj (Vol. II).

Further reading: Mark Horton and John Middleton, The Swahili: The Social Landscape of a Mercantile Society (Malden, Mass.: Blackwell Publishers, 2000); Chapurukha M. Kusimba, The Rise and Fall of Swahili States (Walnut Creek, Calif.: AltaMira Press, 1999).

Pate Trade center located on Pate Island, off the coast of KENYA. Pate was founded about 1300 as a SWAHILI COAST city-state. Along with Faza, Siyu, and Shanga, Pate formed an Indian Ocean trading empire that exchanged GOLD, captives, and IVORY for cloth and weapons. The Portuguese gained control of the area in 1498.

See also: Indian ocean trade (Vol. II); pate Island (Vol. III); portugal and africa (Vol. III).

Further reading: Mark Horton and John Middleton, The Swahili: The Social Landscape of a Mercantile Society (Malden, Mass.: Blackwell Publishers, 2000); Chapurukha M. Kusimba, The Rise and Fall of Swahili States (Walnut Creek, Calif.: AltaMira Press, 1999).

Pemba Island Small island in the Indian Ocean off the coast of TANZANIA, just north of ZANZIBAR. Known as

Kanbalu in the period prior to European colonization, Pemba was originally inhabited by the ZANJ, which is the the ARABIC name for the Bantu-speaking peoples who inhabited coastal East Africa. By 1100 Muslim MERCHANTS had begun settling in the area, and although their lineage is unclear, these migrants probably were descended from Arabo-Persian and Benadir coastal peoples. They eventually intermarried with the local Zanj, adopting elements of their culture at the same time that they introduced ISLAM to the island.

See also: Indian Ocean trade (Vol. II); Pemba Island (Vol. III); Portugal and Africa (Vol. III); Swahili Coast (Vols. II, III, IV).

Further reading: Mark Horton and John Middleton, The Swahili: The Social Landscape of a Mercantile Society (Malden, Mass.: Blackwell Publishers, 2000); Chapurukha M. Kusimba, The Rise and Fall of Swahili States (Walnut Creek, Calif.: AltaMira Press, 1999).

Persian traders Like the Arabs, the Persians were among the first settlers of the African coast, having claimed EGYPT as part of their empire as early as the sixth century BCE. Persia, a vast empire to the northeast of the Arabian Peninsula, sent traders to Africa via the MEDITERRANEAN SEA as well as the Red Sea. They exchanged cloth, incense, and spices for African captives, GOLD, IVORY, IRON, rhinoceros horns, and animal skins. Evidence suggests that African captives were present in Persia in the seventh century. By that time Persia's empire included ports in Arabia and what is now Iraq, allowing it to dominate sea trade in the Arabian Sea and along the Gulf of Aden, north of the Horn of Africa.

Persian merchants traded heavily with the Bantuspeaking Zanj, as they called indigenous East Africans, along Red Sea and Indian Ocean trade routes. As early as the 10th century Shirazi arabs, originally from Persia, were intermarrying with the local African traders. By the 12th century this mix of people was thriving as the SWAHILI COAST culture, which would come to dominate Africa's east coast by the 15th century.

See also: Indian ocean trade (Vol. II); persian conquest (Vol. I); red sea trade (Vol. II).

Pokomo Bantu-speaking ethnic group that inhabited parts of present-day KENYA and TANZANIA prior to European colonization. Pokomo oral tradition claims that their ancestors originated in the African interior and moved to a land along the East African coast, probably Shungwaya in present-day southern somalia. After conflicts with the OROMO the Pokomo moved farther south to the Tana River basin, in Kenya, and coastal areas of Tanzania. The Pokomo are related to the Mijikenda and the Taita, as well as several KISWAHILI-speaking coastal groups.

See also: MIJIKENDA (Vol. III); POKOMO (Vol. III); SHUNGWAYA (Vol. III).

Popo (Peda, Xwla) West African people, related to the EWE, who have long inhabited present-day TOGO along the Mono River. Most Popo are farmers who live in small villages and cultivate corn and yams. The Peda were named "Popo" by Portuguese explorers who arrived in the latter half of the 15th century, and that is how they are widely known today. The Portuguese found the Popo engaged in small-scale trade of their handcrafted goods including cloth, POTTERY, and IRON items.

See also: POPO (Vol. III); PORTUGAL AND AFRICA (Vols. III, IV).

pottery Handmade glazed or unglazed clay vessels used for cooking, mixing, measuring, and storing food, water, oils, and numerous other items. Broken pottery was used as tiles, weights, and gaming chips. The Fon of DAHOMEY, the ASHANTI of present-day GHANA, the IGBO of NIGERIA, the Bamun and Baya of CAMEROON, and the NYORO of UGANDA are known for especially fine examples of the potter's art. Terra cotta, or clay, is the most common substance used, though the Nuba people of Sudan make their pottery from dried dung, which they shape and paint.

Gender roles often determined who made a particular kind of pottery. In most African societies women, often the wives of the village *NUMUW*, or blacksmith, manufactured functional vessels, whereas the men



This fine example of Bambara pottery is on display at the Museum of Jos in Nigeria. The intersection of flat rectangles is a common feature of traditional Bambara design. © Paul Almasy/Corbis

shaped decorative vessels in the form of animals and humans. Some cultures believed that women could become infertile if they sculpted animals or humans. The purpose and status of specific pottery types varied among peoples. A container used in one culture as a sacred fertility vessel might be used in another culture as simply a drinking cup; the shape of the vessel alone did not make it sacred or commonplace. It was not uncommon for everyday ware to become a sacred container when the need arose.

Excavations in YORUBALAND, in southwestern Nigeria, have uncovered examples of naturalistic sculpture, possibly of YORUBA royalty, created in brass and pottery, that date from between 1100 and 1450 CE. Authorities believe that this style of pottery was influenced by Yoruba's neighboring state of ILE-IFE, whose products show a similar naturalism. Both Yoruba and Ife figures feature bulging eyes and stylized lips and ears.

Domestic pottery is made by molding, ring building, or modeling on a board or on a potter's wheel. The earliest potter's wheels, dating to around 3000 BCE, were simply turned by hand. Later models use flywheels to maintain a constant rotation. Just as the texture of *kente* cloth was influenced by the texture of a woven basket, pottery forms have been influenced by the shape of baskets and wood carvings and also by the shapes of such natural objects as calabash and other gourds. Pots not made on a wheel are baked in an open hearth or oven and are decorated with incised lines or colored with dyes.

Gourds provided convenient vessels to tie onto a camel and send off by caravan. Pottery in SUB-SAHARAN AFRICA was often made in the shape of a gourd for this same purpose.

North Africa also developed a pottery-making tradition, especially in the creation of fine pottery and in the more practical production of the two-handled amphora, or jug, that was often used for transporting olive oil. Early on the olive oil trade was centered near Carthage, in southern Tunisia, and along the northern slopes of the Aurès and Bou Taleb mountains. By the fourth century Africa was exporting olive oil in amphorae to all parts of the Roman Empire. Widespread Mediterranean trade in pottery lasted until the Islamic invasion of North Africa, in the eighth century, at which time pottery making became once again a mainly local craft.

During this period, North African pottery was also making its way into sub-Saharan Africa, due in part to the introduction of the camel, which made long-distance trade more feasible. North African—made pottery that dates back as far as the third century CE has been found in the Niger Valley.

Some art historians find evidence of classic Greek and Roman shapes in the pottery of the BERBERS, whose two-handled jugs resemble classical amphorae. Making pottery for domestic use was women's work in Berber society and often followed a prescribed ritual for the completion of each stage, from determining a favorable day to choose and knead the clay to the final firing and decorating.

Islamic Pottery The Islamic cultures of the Middle East, especially the cities of Damascus and Baghdad are well regarded for their sophisticated forms of pottery. Most of the major innovations in Islamic pottery originated there and not in Africa. A key exception, however, was the rediscovery in ninth-century EGYPT and Iraq of a tin glaze that had once been used in ancient Egypt but had been lost for centuries. The use of this glaze, which creates a grayish white opaque surface, was motivated by the growing popularity in the late eighth and early ninth century of imported Chinese porcelain, which was created by a process that Chinese potters kept secret. Egyptian and Iraqi potters used a fine white clay and the new tin glaze to create a close replica of the Chinese original.

Luster painting of pottery also originated in Egypt toward the end of the ninth or early in the 10th century. This decorative technique, first used by Egyptian glass-blowers in pre-Islamic times, uses silver and COPPER oxides and a second firing to lay down a very thin, shiny surface, more often than not colored ruby red. Many examples of this luster-painted pottery have been found in

excavations at Bahnasa/Oxyrhynchus, in Egypt, and also at Samarra, near Baghdad. By the middle of the 10th century this technique added colors that ranged from yellowish green to golden green and added birds, animals, and even human figures to the design. Luster painting became even more refined and sophisticated during the Fatimid period in Egypt (969–1171) and spread into Syria and North Africa from Egypt and Iraq.

The tin glaze technique spread from Egypt to Europe by way of al-ANDALUS (Muslim Spain) in the 13th century and is the basis for the fine Italian maiolica, French faience, and Dutch delft ware of the 15th to 18th centuries.

Other Imports Chinese ceramics and glass beads from about 1050 to 1200 have been found at MAPUN-GUBWE, the predecessor of GREAT ZIMBABWE, in southern Africa. According to written records from the time, these goods entered Africa as part of INDIAN OCEAN TRADE. The ARABS were also the main intermediaries between China and Europe in the ceramic trade until the 16th century. They had sole control over the shipping routes along the Mediterranean coast of Egypt and to Persia, India, and China. The main port for this activity was CAIRO. The Portuguese would not discover these sea routes until the 1600s, when they began to take over the porcelain trade.

Western and Eastern Africa Authorities believe that West African pottery traditions that began in the Early Iron Age persisted into the Late Iron Age and even into the 19th century. In eastern ZAMBIA, however, there appears to be a break in tradition, possibly associated with the migration of Bantu-speaking peoples across the continent. Pottery produced in the Lungwebungu and Luanga traditions (so-called from the rivers of the same names) frequently take the form of necked pots and shallow bowls, often with tapered rims instead of the thicker rims and beveled lips of earlier pottery. In another break with tradition, these vessels were apparently crafted by women instead of men.

Pottery remnants unearthed at Gokomere Mission near Great Zimbabwe indicate the development of another pottery tradition made up of stamped and grooved ware. Pottery in the Gokomere tradition has been found as far south as the LIMPOPO RIVER and dates from the third through the ninth centuries. Pottery found in an original dig site in ZIMBABWE, called Leopard's Kopje I, contains examples of the Gokomere tradition. However, pottery in a different site, Leopard's Kopje II, contains little in the Gokomere tradition and instead shows stylus-made designs. Undecorated beakers found there represent a new

182 pottery

pottery. Figurines of women, domestic animals, and cattle made from white clay figure prominently at this site, whose contents date to the 10th and 11th centuries. Enlarged buttocks and other features of the female figurines suggest a khoihkoi influence.

The SHONA people, the expert builders in stone who founded Great Zimbabwe, have a long tradition of pro-

ducing decorative pottery, which may represent a fusion of the techniques used by both the San and Bantu-speaking peoples. However, the discovery at Great Zimbabwe of Ming dynasty (1368–1644) pottery from China also indicates that Great Zimbabwe had extensive trade.

See also: POTTERY (Vol. I); SCULPTURE (Vol. I).



queens and queen mothers Female rulers of a chiefdom, kingdom, or empire. The words *queen* and *queen mother* do not always reflect the many characteristics and responsibilities of the African woman who held a prominent place in the court of a king.

Queens As in European cultures, the queen was usually the wife of the king. (In many polygamous African cultures, the title was given only to the first, or primary, wife of the king. The primary wife was the one who would bear the future king.) But she might also be the mother of the king, the sister of the king, or even a regent—an individual who manages a kingdom's affairs until a young inheritor of the throne is old enough to rule. Since African kingdoms usually developed in patrilineal societies, where the older men held the positions of leadership, it was unusual for women to assume positions of power equal to that of a king. Still, throughout Africa there are numerous examples of women who became powerful rulers in their own right.

Queen GUDIT of ETHIOPIA is one of the more remarkable female figures in African history. Although the details of her reign are lacking, it is known that she was a capable military commander who led her warriors to victory over the Christian kingdom of AKSUM.

In such cultures as the AKAN and ASHANTI of West Africa, the Loango of Central Africa, and the NYORO of UGANDA, the women related to the sitting king traditionally were given the status of chiefs, with all of the attendant responsibilities and respect associated with such a position.

Queen Mothers The most important female in a kingdom was sometimes called the "queen mother." This title, however, did not always fit the true nature of her re-

lationship to the king. In some kingdoms the woman holding the title of *queen mother* may have been the king's sister, grandmother, or a respected female elder such as the former king's primary wife (who was not always the reigning king's biological mother). Whatever her actual relationship to the king, the queen mother nevertheless represented a strong link to the king's royal line and therefore was often regarded as both a sacred entity and a keeper of genealogical history.

Queen mothers held considerable power and importance as they regularly served their kings and kingdoms as advisers, emissaries, and politicians. Queen mothers are prominent in the histories and lore of such diverse groups as the Akan peoples of GHANA, the TUAREGS of the arid plains of north-central Africa, and the LUBA of southern Central Africa.

In many cases, the histories of queen mothers have relied on oral traditions, some of which have been substantiated by pictorial documentation of women figures in both religious and royal splendor. An 11th-century drawing depicts Martha, a Nubian queen mother, dressed in royal garb and being watched over by the Virgin Mary.

Beyond being highly regarded for their secular wisdom, queen mothers sometimes had either a religious or mythical importance. They even held male rights and authority to confirm their chief-like status. In addition,

many kingdoms also provided the queen mother with her own royal palace and entourage, often including a personal army for protection.

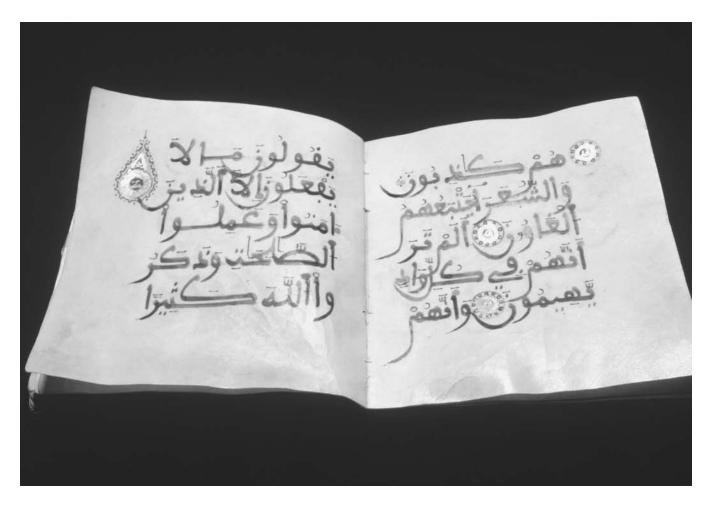
One of the roles most commonly performed by a queen mother was that of regent to a young king. A prominent queen mother was Ethiopia's Empress ELENI, who, after the death of her husband, Emperor Baeda Maryam (r. 1468–1478), became a powerful and respected queen mother and regent to four successive kings in the late 15th and early 16th centuries. Although she lacked blood ties with all except her grandson, Emperor Lebna Dengel (r. 1508–1540), Eleni routinely advised or acted on behalf of each to further the interests of both Ethiopia and the royal family.

Oral traditions throughout Africa honor the queen mother's presence at the king's court, and a prominent woman's visit to a neighboring kingdom was frequently recorded in royal chronicles.

See also: KANDAKE (Vol. I); MERINA (Vol. III); WOMEN IN ANCIENT AFRICA (Vol. I); WOMEN IN MEDIEVAL AFRICA (Vol. II); WOMEN IN PRECOLONIAL AFRICA (Vol. III).

Quran (Koran) Sacred book of ISLAM. According to Islamic belief, the Quran was revealed by God to the prophet Muhammad. Its tenets are strictly followed by devout Muslims around the world. The Quran is sacred in the same way to Muslims as the Bible is to Christians and Jews.

Allah is the ARABIC name for the Supreme Being, or God. Quran, in Arabic, means "recitation." Muslims, or followers of Islam, believe that Muhammad received the word of Allah through the mediacy of the angel Gabriel and then recited it to the faithful. Islam, which means "submission to the word of God," is one of the world's great monotheistic religions, along with Judaism and CHRISTIANITY. Devout Muslims believe that Allah sent several prophets, including Moses, Jesus, and, last but most important, Muhammad, to save humankind from its sins. The teachings of Muhammad were passed orally among believers until they were recorded in book form after his death in 632 CE. Devout Muslims regard the written text of the Quran to be an earthly copy of a book that exists as an eternal entity of the universe.



This Quran, dating from 1334 to 1345 and written on gazelle skin, is now on display in Jerusalem, a gift of Sultan Abdulah Ben Abdal Hag of Morocco. @ Bojan Brecelj/Corbis

The Oral Tradition The Quran was originally intended to be a spoken text. According to tradition, Muhammad, while in a heavenly trance, received the Quran from the angel Gabriel a few verses at a time over the years 610 through 632, the year Muhammad died. Thus, the teachings of the Quran follow the events of his life. Each time Muhammad awoke from his trance, he repeated Allah's revelations in Arabic to his followers. Legend states that scribes recorded the revelations on paper, palm-leaves, stone, or other objects that were on hand. Muhammad's followers then memorized the passages and recited them to other ARABS.

Shortly after Muhammad's death, Muslims grew concerned that the recited passages would be forgotten. In 633, Zayd ibn Thabit, a contemporary of Muhammad, compiled a written record of the revelations. Thabit recorded as many versions of each revelation as he could find. Several other versions of the Quran were compiled at the same time, but only Thabit's text was considered pure. A few years later Uthman, the reigning caliph, asked Thabit to edit his version of the Quran. The official version came about from Thabit's efforts to verify his document against those of oral scribes as well as other versions of the written text. Thus the Quran is the earliest existing work of Arabic literature.

Reverence for the Quran Understood to be the authoritative word of Allah, the Quran serves as the code of ethics for Islamic life and the highest authority in Islamic law. Believers firmly adhere to its teachings and treat the book itself with reverence. Muslims never carry it below the waist and always purify their hands before touching it. The Arabic text of the Quran is considered sacred and non-translatable because it is the direct Word of God. Almost all Muslims, even the illiterate, memorize at least portions of the text, and often the complete text. The proper recitation of the Quran is considered an art. The Quran remains the most widely circulated book in its original language. Muslims began to translate the Quran into other languages in the early twentieth century.

The passages in the Quran prescribe a Muslim's religious, social, and commercial commitments. It requires daily prayers, urges the practice of charity and brotherly love, and teaches that Muslims must be humble in spirit, temperate, and just. Upon death all people face final judgment by Allah. Those who have lived their lives according to the Quran will live in eternal paradise, but those who have sinned will suffer.

The Structure and Language of the Quran The body of the Quran is divided into 114 chapters, or *surahs*. The first chapter is a prayer (*fatihah*). The remaining chapters are revelations from the oral tradition. Chapters vary widely in length and content. Some chapters deal with one subject, while others address several topics. The text follows a rough chronology in that longer chapters corresponding to events that took place late in Muhammad's life

are generally found at the end of the book. Each chapter includes a title, which may not be directly related to the subject of the text, and an indication of where the revelations occurred, usually the cities of MECCA and MEDINA. Each chapter also contains a traditional prayer, or *basmalah*. During the holy month of RAMADAN, the chapters are rearranged into 30 segments, to correspond with each day of the month. A segment of the Quran is then recited during each day of the month.

The verses, or *ayats*, that make up the chapters are also diverse in their composition. When Allah speaks, the first person plural form (we) is used. Verses that correspond with Muhammad's early life are shorter than those found later. This early writing follows a form reminiscent of the rhymed prose used by ancient soothsayers, or *kahins*. Later chapters contain verses with a more complex sentence structures and embellished style. The verses place emphasis on the lessons learned from an event rather than on the narrative aspects of the revelation.

The dialect chosen for the Quran has significantly influenced Arabic linguistic studies. In ancient Iraq scholars at Basra established grammatical rules for the Arabic language based on the word structures found in the Quran. Scholars in neighboring Kufa also studied linguistic issues in the Quran, although they were more interested in exceptions to grammatical rules. The interest in the structure of the Quran has been an important means of preserving the classic Arabic language over time.

Historical Interpretations of the Quran Several theological disputes have arisen regarding the content of the Quran. Scholarship that focuses on *tafsir*, or interpretation of the Quran, has existed for centuries. The passages themselves and the literature surrounding the life of Muhammad (Hadith) are used to illuminate meaning from the revelations. Historically, orthodox Muslims rejected any interpretations that could not be supported by Hadith literature.

Medieval *tafsir* focused on two important works. The first, written by al-Tabari (839–923), was an encyclopedic volume summarizing the different interpretations of the Quran. The second, and more popular, volume was the *Kashshaf* of Zamakhshari (1075–1143), a liberal scholar from the Mutazilite branch of Islam. This work became the standard for traditional *tafsir* scholarship.

The different branches of Muslim thought used *tafsir* scholarship to support their doctrines. The Mutazilites challenged the idea that the Quran exists independently from Allah. Relying on logical arguments borrowed from Greek philosophy to support their theory, the Mutazilites propounded the belief that Allah in fact created the Quran, arguing that, if the Quran is independent of Allah, then something eternal other than Allah exists and Allah could not be the sole God of eternity. Thus Allah must have created the Quran, or his power as the single ruler of eternity would be challenged. Orthodox Muslims re-

ject the Mutazilite view in favor of the traditional idea that the Quran itself is eternal.

By the 19th century the revival of ancient interpretations of the Quran had replaced the more radical views. The modernists revived ancient texts in a quest to reveal an untainted Islamic faith. They also sought to link modern SCIENCE with the ancient teachings of the Quran. To that end, some passages were loosely interpreted to fit with popular notions of humanity, science, and culture.

The Quran and Muslim Law The Quran, Allah's revelation to Muhammad, lies at the center of Islam. His message was delivered to Muhammad by the angel Gabriel. Since Allah is the author of the Quran, its language is considered perfect. For this reason, believers read and learn the Quran in the original Arabic. In simple terms, the Quran is a set of rules that governs humankind. As a result, in Islam, there traditionally is no differentiation between church and state; RELIGION and social membership are one and the same. Therefore, Islamic law consists of both legal and moral mandates.

Islamic law, sometimes called *SHARIA*, is derived from several sources. The primary source is the Quran. A second source, called the *Sunna*, consists of rules of conduct set by the prophet Muhammad and complements the Quran. Because the *Sunna* was transmitted orally and not written down until the ninth century, it is not considered infallible. The values set forth in the Quran and the Sunna, though, are considered to be Allah's will and are to be strictly adhered to in all aspects of a Muslim's life—religious, social, economic, and political.

Stating that humans are the noblest of Allah's creatures, the Quran sees the purpose of humanity in serving Allah and reforming the earth into an ethical social system devoid of evil. However the Quran also criticizes humans for being proud, petty, closed-minded, and self-centered creatures that will, by their nature, prevent

good from spreading to others. The Quran instructs humans to overcome this pettiness, as Allah promises prosperity to those generous to the less fortunate.

Humanity's biggest sin, according to the Quran, is its overwhelming pride. By not recognizing the limitations set for them by Allah, humans become guilty of positioning themselves alongside God. In general, the Quran suggests, humanity only turns to Allah for help when the universe has failed it. This attitude violates the most sacred tenet of Islam, that God is one, with no partner and no equal. Only by transcending this petty behavior, therefore, can people develop *taqwa*, the internal ability to distinguish right from wrong. Humans possess free will, so Islamic practice does not simply involve obeying Allah but rather accepting the deity's mandates, which are transmitted through the prophets who show all creatures the "straight path."

Islam recognizes prophets from the Hebrew scriptures and the New Testament, as well as some extra-biblical characters. As a result, Muhammad is seen as the culmination of a long line of prophecy. He is, however, clearly the most important prophet, as his message from Allah resulted in the Quran. Prophets, even Muhammad, are considered to be human, but they are the most perfect examples of humanity. Holding no place in divinity, each prophet's message is believed to have been sent from the same divine source, Allah. Therefore, one must believe in the message of every prophet because to reject one is to deny the truth of Allah. The messages of the prophets guide individuals in their struggle to follow the will of Allah.

See also: Government, systems of (Vol. II); Islam, Influence of (Vols. II, III, IV, V); Islamic centers of Learning (Vol. II); Law and Justice (Vol. II).

Further reading: Thomas Wyatt, ed., and N.J. Dawood, trans., *The Koran* (New York: Penguin, 1990).

R

Ramadan Ninth month of the Muslim calendar; believed to be the month during which the QURAN was sent down from heaven as a guide for Muslims to gain salvation. People across the Islamic world fast during the entire month of Ramadan, concentrating on their faith and spending less time concerned with their everyday lives.

During Ramadan, Muslims follow strict restraints as they fast. They do not eat or drink during daylight hours, and physical pleasures such as smoking and sexual relations are also forbidden. Many Muslims also go to the mosque and pray for several hours. At the end of the day the fast is broken with a prayer, and the severe restrictions are lifted until the following dawn. It is customary for Muslims to visit with family and friends when they are not fasting. The Fast of Ramadan ends with a three-day celebration during which gifts are exchanged and families gather to pray and feast.

See also: ISLAM (Vol. II); ISLAM, INFLUENCE OF (Vols. II, III, IV, V).

Rano One of the seven true HAUSA STATES (called *Hausa Bakwai*) located east of SONGHAI, between the Niger River and Lake Chad. Other Hausa states established in the 10th through the 13th centuries under the trading empire of KANEM-BORNU included BIRAM, DAURA, KATSINA, ZAZZAU, KANO, and GOBIR.

Rano and Kano were dubbed the "chiefs of indigo" because the great plains of these states were conducive to the mass production of COTTON, which was woven and dyed before being exported to the other Hausa kingdoms, as well as to many lands beyond.

Red Sea trade Arab-dominated transport of captives, salt, GOLD, IVORY, and other goods via the Red Sea to and from Arabia and Asia. Beginning in the eighth century Muslim Arabs engaged extensively in Red Sea trade. They arrived in North Africa eager to spread Islamic doctrine and to sell and procure captives for forced LABOR. Salt, gold, and ivory were also traded, but the demand for captives outpaced those goods. Female captives usually became concubines and servants in Arabia.

Captives were procured from Asia, Europe, the Nile Valley, the Horn of Africa, and from the East African coast by local kings who raided neighboring villages and by pirates on the high seas. In Africa, captives were sold to brokers at local market towns in exchange for COTTON, spices, perfumes, and horses. From market towns the captives traveled on foot across the savanna to the coast. Persons kidnapped at sea were brought to trading ports. When captives arrived at such Red Sea ports as ADULIS, MASSAWA, and Suakin, they were put up for sale there. Captives were also shipped across the Red Sea to the Arabian Peninsula and Asia. Red Sea trade reached its height from the 12th to 16th centuries.

See also: Arab Coastal Trade (Vol. II); Indian ocean trade (Vol. II); Persian Traders (Vol. II); Salt trade (Vol. II); Slavery (Vol. II); Suakin (Vol. III).

religion Between the fifth and 15th centuries, African religious practices continued with few major changes in many parts of the continent, especially south of the Sahara. In cultures that practiced traditional religions, elders and ritual specialists, including priests, oracles, medicine men, and prophets, continued time-honored rituals in their at-

tempts to engage with and understand the supernatural world. The values and knowledge associated with the rituals of traditional religions gradually evolved, however, as they were passed down from generation to generation.

During the first half of the first millennium, in parts of North Africa and in the interior regions along the Red Sea coast, the monotheistic religion of CHRISTIANITY began to spread. By the beginning of the sixth century, however, Christianity began to lose much of its influence in Africa. The various heads of the Eastern churches had previously deferred to Rome's authority. Beginning in the fifth century, however, numerous disputes among Church leaders resulted in schisms that led to the founding of such independent sects as COPTIC CHRISTIANITY and the Orthodox Church in ETHIOPIA.

Not long after, the first converts to ISLAM began moving westward from the Arabian peninsula into North Africa. With military backing and an agenda to drive nonbelievers from the territory, these Arabic-speaking Muslims moved swiftly, conquering lands and gaining converts as they went. Islam was used as a unifying force by the Arab UMAYYAD (661–750), FATAMID (909–1171), and Ayyubid (1171–1250) dynasties, all of which ruled over vast regions of North Africa. Other powerful, militant North African dynasties, including the ALMORAVIDS (1062–1140) and the ALMOHADS (1140–1269), called for widespread JIHAD to force conquered people to convert to Islam. Their jihads were waged in North Africa and as far north as present-day Spain, across the Mediterranean Sea.

Between 1095 and 1291, European Christian soldiers waged the CRUSADES against Muslim forces. This succession of military expeditions to the Middle East had little effect on the history of Africa.

During the same period, in contrast to the strict, militant Islam encouraged by the leaders of Almoravid and Almohad dynasties, a more personalized and mystical form of Islam, SUFISM, became popular in North Africa. In large part, African converts were more open to Sufism because of its tolerance of syncretism, or the combination of new and old beliefs. For the same reason, Sufism found numerous converts in sub-Saharan Africa, as well. Sufis often organized into brotherhoods that were led by revered holy men, whose moral authority and wise judgment earned them a loyal following.

By the middle of the eighth century Islam was making inroads into areas south of the Sahara, beginning within areas of present-day SENEGAL and MAURITANIA. In the following centuries, Arab Muslim traders won many converts among West African peoples, such as the SONINKE, who

previously practiced traditional religion. In many cases, conversion to Islam was required in order to participate in the lucrative trade of GOLD and the equally important SALT TRADE. Islam also brought with it a respect for literacy and education, since the religion is accessed through the reading of the QURAN, the Muslim holy book.

Islam was connected with trade in East Africa, as well. Muslim Arab merchants won many converts among indigenous Africans in the port cities along the SWAHILI COAST. Arab traders also married into African families and began converting communities from within.

In the 12th and 13th centuries Christian missionaries began spreading their teachings southward from Ethiopia. This was a slow process, however, primarily because of the dominance of Islam along the Indian Ocean coast. Toward the end of the 15th century the arrival of European merchants on the shores of southern Africa presaged the arrival of European Christian missionaries, who later had a profound effect on Africa.

See also: Arochukwu oracle (Vol. II); Babalawo (Vol. II); Christianity, Influence of (Vols. I, III, IV, V); DIVINE RULE (Vols. I, II); ISLAM, INFLUENCE OF (Vols. I, III, IV, V); NINE SAINTS (Vol. II); RELIGION (Vols. I, III, IV, V); RELIGION, TRADITIONAL (Vol. I).

Río de Oro Berber trade region in present-day WESTERN SAHARA, situated between Cape Blanco and Cape Bojador. Due to its unsuitable climate for AGRICULTURE, the area developed into a thriving marketplace in which Berber MERCHANTS sold GOLD dust to Portuguese traders. The first Portuguese ships passed Cape Bojador in 1434, and Río de Oro in 1436.

See also: Berbers (Vol. II); Henry the Navigator, Prince (Vol. II); Portugal and Africa (Vol. III); Spain and Africa (Vols. III, IV, V).

al-Roha See Lalibela, Town of.

Rumfa, **Sarki (Muhammad Rumfa)** (r. 1463–1499) Ruler of the Hausa state of Kano

During his long reign Sarki Rumfa made ISLAM the official religion of KANO, one of the seven "original" HAUSA STATES. Islam had already been practiced in Kano before Muhammad Rumfa became *SARKI*, or local ruler, in about 1463, but under his rule Muslim scholars became part of the government and ARABIC writing was again practiced. Sometimes force was used to ensure that the laws of Islam were followed. Even though Sarki Rumfa was a devout Muslim, he may have practiced some traditional rituals. This type of Islam, in which some traditional rituals were still practiced along with orthodox Muslim practices, was typical throughout Hausaland and other areas

of Africa at this time. Compromise in religious matters was often necessary to maintain the *sarki's* power and keep nonbelievers from rebelling. To strengthen his authority, Sarki Rumfa made marriage alliances with influential non-Muslim subjects.

Sarki Rumfa considered himself *caliph*, a title that proclaimed him both the political and the Muslim spiritual leader of Kano. The most famous of scholars that Sarki Rumfa embraced in his kingdom was the fiery al-MAGHILI, adviser to several rulers in the SUDAN. This Muslim reformer set about to firmly establish Islamic practices and law in Kano, and he established Muslim courts and recommended Muslim judges for appointment. Sarki Rumfa's request that al-Maghili write about Islamic government prompted the famous book, *Obligation of the Princes*. Al-Maghili was a believer in JIHAD, or holy war, even against other Muslims if they practiced Islam half-heartedly.

Sarki Rumfa was one of the most important rulers of Kano. Trade flourished under his rule, and to ensure that Kano would continue to prosper from its trans-Saharan trade, Muhammad Rumfa began a war with the competing kingdom of KATSINA. He also established the Kurmi market.

Rwanda Country in eastern Central Africa measuring 9,600 square miles (24,900 sq km) that borders on the Democratic Republic of the CONGO to the west, TANZANIA to the east, BURUNDI to the south, and UGANDA to the north. Located south of the equator, its capital and largest city is KIGALI.

The TWA, who make up one percent of the contemporary population, were the first to inhabit Rwanda. They were displaced by the HUTU, Bantu-speaking migrants who arrived about 1000 CE. However, in the 14th or 15th century another group, the TUTSI, migrated into the area and gained dominance over the Hutu. Initially they established several states, but by the 18th century a single Tutsi-ruled state occupied most of present-day Rwanda. The Tutsi, who were cattle herders, constituted a minority while the Hutu, who were farmers, made up the majority. However, the ownership of cattle and the Tutsi's prowess as warriors put them at a higher position in the social hierarchy.

See also: RWANDA (Vols. I, III, IV, V).

S

Sabbatarians In ETHIOPIA, a dissident group of 14th-century monks whose ideology challenged the imperial authority of church and state. Headed by Abba, or Father, Ewostatewos (c. 1273–1352), the monks adopted a critical stand against the moral attitudes of state rulers and church officials. Chief among their grievances was the enslavement and sale of men, women, and children to Arabian, Sudanese, and Egyptian traders. They also advocated a return to the tenets of the Bible, insisting on observing Saturday as the traditional day of Sabbath.

The Sabbatarians' refusal to accept financial offerings or to pay tribute to the state incurred the wrath of officials from both church and state. Ewostatewos and his followers were subsequently barred from church and state positions, and eventually they were driven from their towns. Isolated in the northeastern region encompassing the highlands of ERITREA, they created numerous communities in which they practiced their principles through missionary work. They built their own churches and won many converts. The best-known of their monasteries was Debre Bizen. Ewostatewos, who reportedly traveled to the Middle East, achieved sainthood upon his death, which occurred in Armenia.

The strength and prosperity of the Sabbatarian movement attracted the attention of state officials again, in 1400. Brought to court by Emperor Dawit I (1380–1412), their new leader voiced the group's refusal to conform to state dictates. Despite imprisonment, the Sabbatarians clung to their beliefs, which were subsequently adapted by large segments of the population. Forced by popular demand to release the dissidents in 1403, Dawit allowed them to return to their beliefs and activities until his successor took office.

Sahara desert World's largest desert. Parts of the Sahara, such as the Libyan and the Arabian deserts, have separate names. The northern rim of the desert that centers on modern MOROCCO, ALGERIA, TUNISIA, and sometimes LIBYA, is often called the MAGHRIB (in ARABIC, "the west"). The Maghrib encompassed much of Roman Africa besides EGYPT and was the first region of Africa to accept ISLAM during the seventh century. *Sahel*, meaning "border," is the Arabic-derived name for the semiarid fringe of the Sahara that stretches from MAURITANIA, in the west, to CHAD, in the east. Between 450 and 1450 the Sahel saw the growth of the African empires of GHANA, MALI, and SONGHAI. The inhabitants of the Sahel are sometimes called *Sudanese*, from the Arabic word meaning "black."

At the start of the first millennium the Sahara, from the Arabic word for "desert," was a wilderness of sand sparsely populated by nomads and isolated farmers who were confined to oases on the desert's fringe. Despite the unforgiving terrain, farmers developed agricultural techniques that werer well suited to the Sahara's arid conditions. Oasis gardens were tended by hand hoe and irrigated with spring water or water brought to the surface with primitive wells. Water made possible the cultivation at the larger oases of fruits and vegetables and an array of grains, including wheat, barley, and millet. Fig trees and grapevines blossomed in the hard conditions, and date palms grew at nearly every oasis.

The Fifth Through the 15th Centuries In the fifth century the main inhabitants of the western Sahara were Berbers, whose descendants are the Berber-speaking Tekna people of present-day Morocco and Western Sahara. Originally agriculturalists before they entered the desert, the Berbers became nomadic to protect themselves

from the anarchy and strife that resulted from the fall of Roman Africa to the Vandals in 430. By the ninth century the Berbers had developed a warlike reputation for their frequent raids on CARAVANS as well as for their ongoing feuds with rival groups. In the 14th century Arab peoples who had swept across North Africa from Egypt after the rise of ISLAM began to settle in the Sahara. From 1400 to 1700 the ARABS and the Berbers formed alliances and intermarried. In many regions the Arabic language all but replaced the Berber languages, and most Berber peoples were converted to Islam. By the 18th century most Berbers claimed Arab descent. The TUAREGS were the largest group of Berber speakers in the desert. They roamed the region from the Niger bend to the Azben highlands in what is now NIGER.

Not until the European nations carved up Africa in the 19th century did the western Sahara come under the control of any central authority. The rule of the Roman Empire, which ended in the fifth century, never extended into the desert. Only the south Moroccan Berber Almoravid dynasty (1061–1147), which originated as a religious movement that preached Islamic puritanism, ever held power over the region. In the 11th century the ALMORAVIDS conquered the western Maghrib and al-ANDALUS (southern Spain) and ruled them for a century.

In the eastern Sahara the primary inhabitants were the TEDA people, who are closely related in language and culture to the DAZA people, who live south of the Sahara. The Teda inhabited the Kufra Oasis in Libya and were a strong presence in the FEZZAN. They also inhabited the Tibesti and the ENNEDI Mountains in the desert proper.

The sub-Saharan kingdoms of ancient Ghana and the nomadic Zaghawa people of CHAD probably had an early strong presence in the desert. In the east, during the 13th century, the KANEM-BORNU trading empire ruled the central Sahara as well as the Fezzan until 1591, when the sultan of Morocco captured TIMBUKTU.

Pastoralism and Trade The two pillars of the ECON-OMY in the desert were pastoralism and trade. The primary animals raised were sheep, goats, and camels. When camels were introduced into the desert, in the first centuries of the common era, regular trade became possible. Unlike most other pack animals, camels could work efficiently for several days without water or nourishment. Most oasis settlements were connected with the trade routes and with the local pastoral population.

The major trade item was salt, and the Tuareg SALT TRADE continues even to the present day. Large slabs of salt could be extracted from the mines at TAGHAZA (between Mali and Morocco) and transported by camel to the south, where it was exchanged for millet or other foodstuffs. The main products carried north along the caravan routes were GOLD, spices, and leather. Weapons, horses, paper, and CLOTH AND TEXTILES were transported south. The oases through which the caravans passed ei-

ther provided MARKETPLACES for these foreign traders or collected tolls and tribute. The monies passed into and supported the local economy.

See also: CAMELS (Vol. I); SAHARA DESERT (Vol. I); SUB-SAHARAN AFRICA (Vol. II); TRANS-SAHARAN TRADE ROUTES (Vol. II); ZAGHAWA (Vol. III).

Further reading: Gianni Guadalupi and Paolo Novaresio, *The Sahara Desert: From the Pyramids of Egypt to the Mountains of Morocco* (Cairo, Egypt: American University in Cairo Press, 2003).

al-Sahili (Abu Ishaq as-Sahili Tuwajjin, Abu Ishaq al-Sahili, Abu-Ishaq Ibrahim-es-Saheli) (early 14th century) Architect and poet employed by Mansa Musa I of the Mali Empire

Originally from Granada, in al-Andalus (southern Spain), al-Sahili was brought to the Mali Empire in the year 1324 by Mansa Musa I (r. c. 1307–1337) who was returning from a pilgrimage to MECCA. Al-Sahili designed a mosque in the city of GAO and built another mosque and a palace in TIMBUKTU. His buildings in Mali represented an early northern, or Andalusian, influence on African design and Architecture that became apparent in the style of later Arabic structures from areas as diverse as MOROCCO and the SWAHILI COAST.

Saho (Shaho, Afar-Saho) Eastern Cushitic dialect and the collective name used for a number of pastoral groups living in the desert region bordered by the Red Sea, the MASSAWA escarpment, and the southern highlands of Ethiopia. Saho speakers make up diverse groups that include the Irob people, in northeastern Tigray, and nomadic groups such as the Asaorta and Hadu. Before the spread of ISLAM in the eighth century, little was known about the character of Saho society except for its warlike reputation. They reportedly launched numerous attacks on the Christian societies of the highlands. It has also been noted that they followed an ancient tradition of electing their rulers based on an age-grade system.

After Islam penetrated into the Horn of Africa, the prevalence of rock salt, a much coveted trade item, attracted Muslim MERCHANTS to the Saho region. Saho inhabitants reportedly used camels to bring the salt up from the coastal region to the highlands near Massawa, where Arab merchants used these animals for the internal and export trade markets.

The Arab merchants eventually intermarried with members of the Saho population, converting them to the Muslim faith. However, it appears that many Saho converts chose to practice SUFISM, an Islamic form of mysticism. An even smaller number of Saho, such as the Minifere in the southern region of ERITREA, were converted to CHRISTIANITY by the AMHARA.

See also: Arab Coastal Trade (Vols. I, II); Salt Trade (Vol. II); Tigray (Vols. I, IV, V).

Sakura, Mansa (r. 1285–1300) Ruler of Mali

Sakura was a person of royal ancestry who had once been held in bondage and later became a general of SUNDIATA (r. 1235–1255), the founder of the MALI EMPIRE. In 1285 Sakura wrested control of the empire from ABU BAKR (r. 1274–1285), Sundiata's grandson, temporarily interrupting the succession of the KEITA CLAN. Sakura's greatest feat was his capture of the prominent commercial city of GAO, a victory that made Mali a center for MERCHANTS and traders from as far away as the MAGHRIB and the SUDAN.

About 1300, after securing control of Mali, Sakura set off on a hajj, or pilgrimage, to Mecca. On the way he paid a visit to the sultan of Cairo, al-Malik al-Nasir ibn Qulaun. While returning from his pilgrimage Sakura was killed by nomadic thieves at Tajura, near Tripoli. Leadership of Mali then reverted back to Keita control.

Much of what is known about Sakura and the Keita dynasty is known only through the chronicles of the 14th-century writer Ibn Khaldun (1331–1382), considered the prominent Arab historian of the western Sudan from the ninth to the 14th centuries. His emphasis on both written records and oral tradition separates him from his more traditional Arab counterparts. In his travels, Ibn Khaldun met people with first- or secondhand knowledge of the events that he chronicled, and he was then able to fill many of the gaps in the written perspective.

Saladin (Salah ad-Din ibn Ayyub; Al-Malik an-Nasir Salah ad-Din Yusuf I) (c. 1137–1193) Renowned sultan of Egypt (as well as Yemen, Syria, and Palestine), founder of the Ayyubid dynasty (1174–1250), and respected adversary of the Christian crusaders

As sultan, Saladin earned a reputation for firmness tempered with generosity and virtue; as a warrior, he became the greatest military hero of the Muslims in their battles against the Christian crusaders. Saladin was born in Mesopotamia, near present-day Tikrit, Iraq, to a powerful Kurdish family. His father served in the court of the Turkish governor of northern Syria. At the age of 14 Saladin followed in his father's footsteps, serving in the Damascus court of Syrian emir Nur al-Din (1118–1174).

De A. Theuet, Liure VIII. 627 SALADIN SOLDAN D'EGIPTE.

Chapitre. 137.



VELQVES vns, subtilisans sur l'axiome tresveritable, qui porte en substance, qu'vn bien mal-acquis ne peut estre de durée, pensent auoir trouué (comme l'on dit) la febueau gasteau, quant ils se representent l'histoire de ce Saladin. Alors presument ils, que ceste regle fait vn faux bon parce que les Historiens rap-lisquels portent, que Syracon Medien pere de Sala-latin est

din sutaffeublé du Royaume d'Egypte par moyen tres-illegitime, Parame alcauoir pour auoir traistreusement tué Calyphe Soldan du Caire d'Egypte,

Saladin (c. 1137–1193) was sultan of Egypt and Syria and a friend to the Coptic Church of Ethiopia, to which he granted control of a chapel in the Church of the Holy Sepulchre in Jerusalem. Undated woodcut. @ Bettmann/Corbis

Saladin helped his uncle, Asad al-Din Shirkuh, a commander of Nur al-Din's armies, in three separate military campaigns (1164, 1167, 1168) that succeeded in keeping the Christian crusaders from overtaking EGYPT, which was then ruled by the weak Fatimid caliphates. By the end of the last campaign, Saladin had risen to second in command of the Syrian army under Shirkuh, who had become the vizier (senior minister) of the Fatimid caliph. When his uncle died, in 1169, Saladin took his place, both as vizier and as commander of the Syrian troops in Egypt.

As vizier, Saladin quickly placed fellow Kurds in positions of power and reorganized Egypt's military forces. By 1171 he had seized power in Egypt from the Fatimid caliphate in the name of the emir. When Nur al-Din died, in 1174, Saladin claimed the throne of Egypt for himself.

As sultan, Saladin founded the Ayyubid dynasty, using his military forces to seize control of Syria (left leaderless at the death of Nur al-Din), conquer Yemen, and expand his empire westward as far as present-day TUNISIA. He used both diplomacy and military strength in an attempt to unite all Muslim territories in Egypt, Palestine, Syria, and northern Mesopotamia.

An ardent student of Sunni Muslim theology in his younger days, Saladin (whose full name means "righteousness of the faith, Joseph, son of Job") restored the supremacy of the Sunni faith throughout his realm. Devoted to the cause of spreading and strengthening Sunni Islam, Saladin waged a JIHAD, or holy war, against the Christian crusaders who had invaded and conquered parts of the Holy Land.

Saladin set out to capture the Latin kingdom of Jerusalem, which had been occupied by Frankish (Latin-Christian) crusaders since 1099, and to drive the crusaders from Africa. To accomplish this end, Saladin first seized Aleppo, Syria, in 1183, and Mosul, Iraq, in 1186. He then consolidated his growing kingdom by capturing many cities from Muslim rivals.

On July 4, 1187, Saladin led Muslim forces in crushing an army of Christian crusaders in a furious battle at Hattin, in northern Palestine. By year's end he had also retaken the city of Jerusalem—which Muslims, who call it *Bayt Quds* (the House of Holiness) regarded as holy because Muhammad stopped there on his journey to Heaven—as well as most of the cities of the Latin kingdom of Jerusalem. His failure to recapture the coastal fortress of Tyre, however, gave the crusaders both a refuge and a base from which to launch the Third Crusade (1189–1192).

In 1189 King Richard I (the Lion-Hearted) of England led the Christian armies in their attempt to recapture Jerusalem from the Muslims (whom the Europeans called *Saracens*). The two opposing leaders admired each other for their gallantry and mercy as well as their skill in battle and mastery of their troops. Saladin's armies prevailed, limiting Richard's crusaders to the conquest of the fortress of Acre, in 1191. A year later Saladin negotiated an end to the battles. The armistice agreement, known as the Peace of Ramla, conceded to the Christians only a small strip of land on the coast between Tyre and Jaffa. Muslims retained control of Jerusalem.

His battles won, Saladin returned to Damascus, where he died less than six months later. With his death the Ayyubid dynasty became fractured and factionalized yet continued to rule Egypt until 1250.

See also: ISLAM, INFLUENCE OF (Vol. II).

Further reading: Yaacov Lev, Saladin in Egypt (Boston, Mass.: Brill, 1998); Geoffrey Regan, Lionhearts: Saladin, Richard I, and the Era of the Third Crusade (New York: Walker, 1999).

salt mining Process of excavating salt from the earth or collecting it from surface deposits. As far back as the beginning of the 10th century the mining of salt was a major factor in the African Economy. The earliest known salt mine was at Idjil, in present-day MAURITANIA, which was worked from the 10th to the 15th centuries. Another productive mine was at TAGHAZA, in the SAHARA DESERT, near MOROCCO. Taghaza served as the main source of salt in western Africa from before the 15th century until it was destroyed in the 16th century and replaced by the mines at nearby Taghza al Ghizlan. Other important saltmining areas in Africa were the Kisama region of present-day ANGOLA, in southern Africa, and the AFAR region of present-day SOMALIA, in the Horn of Africa.

In Taghaza, salt was prepared for the market by cutting it into large 200-pound (90.7 kg) blocks that were stored 10 to 15 feet (3 to 4.5 m) below the surface until they were shipped. Blocks were then taken from the mine, packed two per camel, and sent to TIMBUKTU or some other major trade and distribution center. Once there the salt was dispersed throughout western Africa.

The conditions for the workers in Taghaza were terrible by any standard. As reported by Arab traveler IBN BATTUTA in 1353, the mine was controlled by the *farba musa*, or king, of the Berber Massufa people, and it was worked solely by people who labored only for his profit. Local FOOD supplies were scarce, and provisions such as camel meat, millet, and dates all were brought from elsewhere. In contrast to food, salt was so abundant that both the local mosque and the workers' living quarters were made from rock salt.

By the end of the 15th century, after being the main source of salt in the trans-Saharan economy for nearly 500 years, the salt of Taghaza was virtually depleted. The size of the bars and the quality of the salt they contained had diminished. Salt was being shipped in bars half the weight of those 150 years before, and they were thin and prone to falling apart.

Kisama, in northern Angola, was the major salt mine in southern Africa. In the 15th century Europeans commented on how the miners excavated the salt and then carefully packed it into blocks that measured about 23-inches (60-cm) wide. From there the blocks were taken up the Kwanza River, where they were sold or distributed throughout the CONGO BASIN.

The Afar region, in Somalia, became the dominant center of salt production in northeastern Africa. A volcanic eruption 2,000 years earlier had cut off a section of the ocean, turning it into a saltwater lake. This area, which

eventually became the Danakil salt pans, spanned more than 100 miles (161 km) and lay 37 feet (60 m) below the sea. Every year the pans filled with rainwater. Miners would then break and mold the deposits into bars 7 inches (18 cm) in length. Other deposits were mined in shallow ditches.

The Uvinza salt pans in what is today TANZANIA were a major source of salt in eastern Africa for 1,500 years. Ugogo, in central Tanzania, was another source of salt, but its product was inferior to that of Uvinza.

See also: KISAMA (Vol. III); SALT (Vol. I); SALT TRADE (Vol. II); SLAVERY (Vol. II).

salt trade Salt, along with GOLD, slaves, and horses, was a major commodity in trans-Saharan and intra-African trade. The main sources of salt in western Africa were the mines at Idjil, in MAURITANIA, and at TAGHAZA, in the SAHARA DESERT, near the Moroccan border. In southern Africa, in what is now ANGOLA, the salt market at Kabaso, which was adjacent to the salt mines at Kisama, grew into a major commercial center. A fourth major center, with profits going to the local Aksumite rulers as early as the 12th century, was the Danakil salt pans in the AFAR region of SOMALIA, in the Horn of Africa.

Salt was valued for health reasons (the body must replace the salt it loses in perspiration) and was needed to flavor and preserve FOOD. The salt trade existed on both local and long-distance levels. Farmers obtained the salt they needed locally, but this salt was often of poor quality. Better-quality salt, if locally available, was transported to nearby markets, where it was bartered for other products. The best-quality salt, desired by the wealthy, was the rock salt mined at the larger production centers, such as Idjil and Taghaza; bars of this salt were strong enough to be transported by CARAVANS across long distances. By contrast, sea salt obtained by solar evaporation in places along the Atlantic coast did not travel well in the humid climate of West Africa.

The Arab traveler Leo Africanus (1485–1554) reported that the best salt was often bought for its equivalent weight in gold.

By 1000 CE four major TRANS-SAHARAN TRADE ROUTES had been established. The first two trade routes were in western Africa and were monopolies under the control of the rulers of the GHANA EMPIRE and its successor states, the MALI EMPIRE and the SONGHAI Empire. Both trade routes began in SIJILMASA in MOROCCO. One led to Taghaza and then to AUDAGHOST; the other went south to TIM-

BUKTU and GAO. Another heavily traveled trade route passed through the FEZZAN, connecting TUNIS and Tripoli with the HAUSA STATES and BORNU. A less-frequented route linked West and Central Africa to the Nile Valley. In return for salt, the kingdoms of West Africa sent Malaguetta pepper, acacia gum, kola nuts (prized for their caffeine content), leather goods, cloth from Hausaland, and slaves destined for the Mediterranean and Arabian markets. Cargoes were taxed en route and at both ends of the journey. Still, despite the cost of transport and the risk of the loss of caravans to bandits, the trade was immensely profitable, with a value estimated at several hundred thousand ounces of gold annually.

Rock salt from Kisama in northern Angola was widely distributed throughout the CONGO BASIN, with traders journeying nearly a month to obtain it. The salt was carried overland and by canoe from the Kisama mines to the town of Kabaso along the Kwanza River on its route to market. The land along this river was traditionally ruled by the MBUNDU people.

Salt from Uvinza, in present-day TANZANIA, was traded within an area extending from the southern end of Lake Nyanza to the southern end of Lake TANGANYIKA and from the eastern Congo to the Ruaha Valley.

See also: KISAMA (Vol. III); SALT (Vol. I); SALT MINING (Vol. II).

Sanga Town in Central Africa located along the LUAL-ABA RIVER, in what is today the Democratic Republic of the CONGO. It is significant for its necropolis, or burial ground, built by an Early Iron Age civilization, otherwise unknown, that thrived there from around 800 to 1000 CE. Excavations at Sanga suggest that the people who inhabited the area practiced hunting, fishing, and farming. AGRICULTURE flourished due to the richness of the land and climatic conditions that were ideal for the cultivation of sorghum, millet, oil palms, and bananas. The people had established IRON smelting by around 1000 CE, and this development had a profound impact on agricultural practices. In turn, surplus crop production enabled the people of Sanga to seek profit through trade.

The CRAFTSPEOPLE of Sanga were accomplished ironsmiths, creating items like needles, bells, and tools, but their greatest advances were made in coppersmithing. COPPER was purchased from local traders in exchange for grains, fish, salt, palm oil, and other regional products. Also, after the farming season was over, Sanga craftspeople themselves would set out with large contingents of workers to seek copper ore. Much of what they brought back to Sanga was used to beautify and honor the bodies of the deceased. Corpses were adorned with bracelets and anklets fashioned from fibrous copper wiring, and necklaces were fashioned from beads and thicker wiring. Rings, pendants, and shells

were also common funerary items. Recent excavations at Sanga unearthed vast accumulations of copper buried alongside the tombs, which suggests that the metal was collected for commercial purposes as well as for funeral practices.

See also: IRON AGE (Vol. I).

Sanhaja Berbers Nomadic peoples of western North Africa. During the eighth and ninth centuries ARABS referred to the inhabitants of the western Sahara as Anbiya, but that name was changed in the 10th century to Sanhaja. The Sanhaja were known to wear veils over their faces and loose-fitting, flowing garments. They produced no crops, choosing to live on wild dates and various camel products, moving frequently and becoming masters of the western Sahara's harsh environment.

Though the Sanhaja were not traders, they became powerful by controlling TRANS-SAHARAN TRADE ROUTES and commercial centers, collecting taxes and tributes, and acting as paid guides and sentinels. During the 10th century the chiefs of the Sanhaja Berbers became one of the most powerful Saharan rulers. His title was "Sanhaja of the AUDAGHOST," but there is little evidence to indicate that he was ever a permanent resident of that Sudanic trade center. It is more likely that he governed the region from a desert camp north of Audaghost proper.

Sanhaja chiefs maintained diplomatic and trade relations with the rulers of the GHANA EMPIRE. Because he controlled the SALT TRADE, the Sanhaja ruler held the upper hand in these relationships. His power was recognized both near and abroad, and virtually all the leaders of the western SUDAN paid heavy taxes to him.

The Sanhaja rulers were so influential that they could determine the balance of power in the western Sudan. According to one story, a Sanhaja chief helped decide the outcome of a dispute between two Ghanaian provinces, Masin and Awgham. The chief supplied Masin with more than 50,000 camels, allowing the Masin to overwhelm the unsuspecting Awgham.

By the middle of the 10th century the Sanhaja maintained a heavy political and military presence in Ghana. Despite their influence, though, the people of Audaghost favored the ruler of the Ghana Empire, indicating, perhaps, a shift in regional power. Details regarding this period remain uncertain and highly debated.

The Sanhaja Berbers were made up of two powerful groups, the Juddala and the Lamtuna. The two formed a union, possibly through intermarriage, that eventually split when the Juddala fell out with the teachings of the Muslim cleric ABD ALLA IBN YASIN (d. c. 1059). Following a period of 120 years of infighting and discord between the Juddala and the Lamtuna groups, a new leader, Muhammad Tarashna al-Lamtuna, emerged. When he died, his in-law (sihr), Yahya ibn Ibrahim, of the Juddala, became the new Sanhaja leader.

The history of the Sanhaja in the western Sudan is rather incomplete. The Arab historian al-BAKRI (c. 1094), who documented many of the events in the region during the 10th and 11th centuries, had few details of the situation regarding Audaghost's shift to the Ghana Empire. In the 14th century the Arab historian ibn Abi Zar collaborated with Ibn Khaldun on a history of the western Sahara during the eighth through the 11th centuries. Their history was considered the definitive version until recently, but modern scholars now dismiss Abi Zar's history as revisionist.

Prior to the close of the ninth century there was no evidence of either ISLAM or rule of law being practiced by the Sanhaja. Muslim traders in the MAGHRIB brought Islam to the region in the mid-10th century. The Sanhaja chief Muhammad Tarashna was probably the first to convert, and became known as an emir, the name for a Muslim ruler, rather than simply a chief.

Muhammad Tarashna was highly regarded for his participation in a JIHAD and for carrying out a HAJJ, or pilgrimage, to MECCA. A succession of devout Sanhaja emirs, including Umar, his son Yahya ibn Umar, and Abu Bakr all followed the example of Muhammad Tarashna.

Yahya ibn Umar was the emir who brought the devout Islamic holy man Abd Alla ibn Yasin to the Sanhaja. Ibn Yasin's teachings were popular among many of the Sanhaja Berbers, but his extremist approach regarding purity and conversion created conflict among the Juddala elders. As a consequence ibn Yasin retreated to a Muslim monastery, where he founded the Almoravid movement. When ibn Yasin returned to secular society, he found sympathizers among the Lamtuna. With the help of Yahya ibn Umar and Yahya's brother, Abu Bakr, the AL-MORAVIDS ultimately gained control of the Sanhaja confederation by about the year 1056. The new movement was founded in the Moroccan city of MARRAKECH, north of the Atlas Mountains, which indicated that the Almoravids were less interested in controlling the desert regions of the western Sudan and would concentrate instead on areas farther to the north.

The Almoravids eventually controlled much of western North Africa and southern Spain, also known as al-ANDALUS, until about 1147. At that time the Zenata and MASMUDA Berbers—rivals of the Sanhaja—unified themselves against the Almoravids. Their resistance became known as the Almohad movement. By 1172 the ALMOHADS had taken control of much of the former Sanhaja Almoravid territories, including all of al-Andalus (southern Spain).

Further reading: Michael Brett and Elizabeth Fentress, *The Berbers* (Malden, Mass.: Blackwell Pub., 1997).

Santolo City in the HAUSA STATES in northern NIGERIA. Santolo was located in a fertile area and benefited from migration from nearby areas beset by famine, as well as from trade with MERCHANTS from the western SUDAN and the SAHARA DESERT. One of the walled cities of Hausaland. Santolo managed to keep its sovereignty, unlike many cities in the area that fell to neighboring kings. As a result, when ISLAM began spreading in the area in the late 14th century, the city became a prime target for attack by Muslim converts. Sarki YAJI (r. 1349–1385), from the city of KANO, southeast of Santolo, fought alongside Muslim Wangarawa to subdue Santolo. Muslim accounts of the battle depict the encounter as a holy war. Santolo's traditional RELIGION was repressed with the hope that ISLAM would replace the ancient religion as part of the victorious sweep of Islam through Hausaland. Yaji's soldiers and their Muslim reinforcements were successful in destroying Santolo, but Islam was not as firmly established in the region as its adherents had hoped.

Sao (So) Sudanic people who settled south of Lake Chad as early as circa 500 CE. The Sao were the original inhabitants of the region that became part of the kingdom of BORNU, around 850. According to Sao legend their ancestors were successful elephant hunters and trans-Saharan traders. It is believed that the Sao introduced coppersmithing to the central SUDAN. Due in part to their knowledge of metallurgy, the Sao civilization flourished from the ninth through the 15th centuries.

After the founding of Bornu (c. 850), the Sao maintained close trading ties with the neighboring KANURI people of KANEM. Despite the fact that they spoke different languages and practiced different religions, the two groups coexisted relatively peacefully. Early in the 13th century, however, the SEFUWA dynasty *mai*, or king, Dunama DIBBALEMI (r. c. 1210–1248) declared an Islamic JIHAD against the Sao. During their raids, the Kanuri took Sao captives, forcing them into servitude or trading them for horses and other goods from North Africa. By the end of the 15th century the Sao had been supplanted by the KOTOKO people, leaving an incomplete history that is informed mostly by oral tradition.

Forge remnants and artifacts, including ornaments made of BRONZE, an alloy of copper and tin, indicate that the Sao were accomplished metalsmiths. Archaeological evidence also suggests that they used COPPER as currency in the 14th century, in addition to GOLD and cowrie shells.

See also: Chad, Lake (Vols. I, III); Kingdoms and Empires (Vol. II); Kingdoms and Empires of the West African Savanna (Vol. II).

São Tomé and Príncipe Present-day country made up of two large islands—São Tomé and Príncipe—and a number of smaller islets located off the coast of GABON, in the Gulf of Guinea. Measuring about 390 square miles (1,010 km) in all, São Tomé and Príncipe is the smallest country in Africa. It is believed that São Tomé was uninhabited until after 1400. Portuguese MERCHANTS were the first outsiders to visit Príncipe, late in the 15th century.

See also: SÃO TOMÉ AND PRÍNCIPE (Vols. I, III, IV, V).

sarki Name given to the leaders of the HAUSA STATESLOCATED in an area that is now present-day northern NIGERIA. *Sarki* is a term similar in meaning to the KANEMBORNU *mai* and the SONGHAI *askia*. According to the *sarki* system of leadership, kings were determined by heredity. The *sarki* was considered sacred and was responsible for the overall welfare of his people. He possessed absolute power but generally shared it with a select group of officials and advisers to whom he was usually related. The *sarki* was at the top of the social pyramid of influence, with the village chief (*sarkin gari*) below him and the family clan (*gida*) at the base.

See also: Abdullahi burja (Vol. II); dauda, sarki (Vol. II); rumfa, sarki (Vol. II); yaji, sarki (Vol. II).

Saylac See ZEILA.

science Some scientific knowledge is theoretical. In traditional societies, however, scientific knowledge is often practical and is achieved by trial and error; it does not necessarily require a full understanding of basic principles in order to reach a desired result. An herbal healer, for instance, can effect a cure without understanding the pharmaceutical properties of the botanical items in a poultice or a rub.

In the fifth through the 15th centuries there were two types of science in Africa: one based on the work of Arab and Muslim physicians and scientists in the cosmopolitan world of Islamic culture, the other a more traditional, applied science in SUB-SAHARAN AFRICA.

North Africa and Egypt The ISLAMIC CENTERS OF LEARNING in the MAGHRIB and in such cities as TIMBUKTU and GAO, in West Africa, tended to focus their academic attention on Islamic theology and law. The major advances in physics, chemistry, MEDICINE, astronomy, mathematics, and other areas of investigation that have given Muslim science its deserved reputation for accomplishment tended to be made in other parts of the Arab world, notably at Damascus, in present-day Syria, at Baghdad, in present-day Iraq, at Córdoba and Toledo, in what is today Spain, and, to a lesser extent, at CAIRO, in EGYPT. These cities were the sites of extensive libraries. Modern Western science is indebted to the work of Arab and Muslim scientists, who not only preserved the ancient Greek, Persian, and Hindu texts by translating them into ARABIC but also added to them extensively. The common use of Arabic throughout Islamic lands made those writings and discoveries accessible to a broad base of peoples.

Many ancient Greek scientific works were preserved by Monophysite monasteries in Egypt and Syria, where the Greek texts had been translated into Syriac, in the fourth century. These texts fell into Arab hands in the seventh century.

Islamic scientific study sometimes had religious purposes. The QURAN praised medicine as being close to God, and the movement of the stars and planets was believed to indicate God's will for humans. Astronomy could also help determine the direction of prayer (devout Muslims face east to MECCA when they pray) and the correct date and time on which RAMADAN, the most sacred month in the Muslim calendar, should begin. Mathematics was needed to solve problems related to the Islamic law of inheritance. The expansion of science led, in Africa, to the founding of important hospitals, among them, in 832, the Qayrawan hospital in TUNISIA, in which female nurses from West Africa worked, reportedly, for the first time in Arabic history; the al-Fusta hospital in Cairo, in 872; the Marrakech hospital in MOROCCO, with aqueducts that brought in water, in 1190; and the al-Mansuri hospital, also in Cairo, which reportedly served 4,000 patients a day and was open to rich and poor alike, in 1284.

Not all who wrote in Arabic were Muslims. One of the most important scientists in 10th-century Africa was the Jewish physician Ishaq al-Israili, or Isaac Judaeus (c. 832–932), who was born in Egypt and worked in TUNIS. His treatises on fevers, simple drugs and nutrients, and urine were later translated into Latin and influenced European medicine.

In the first half of the 11th century lived Ibn Yunis of Cairo, considered by some the greatest astronomer and trigonometrician of his time. Working in Cairo at the same time was Ibn al-Haitham, the most important physicist that Islamic science produced. He did important work measuring the specific gravity of objects and calculating the speed of light. He also did research in optics. Masawaih al-Mardini, or Mesue the Younger (915-1015), first worked in Baghdad and then moved to Cairo, where he died at the age of 90. He wrote extensively on purgatives and emetics, and his textbook on pharmacy became, in Latin translation, the standard text on pharmacy in the West. Arguably the most significant figure in African Islamic science was Ibn el Nafis (1208-1288), head of al-Mansuri Hospital in Cairo and the dean of the School of Medicine there. He made important discoveries regarding the physiology of the human circulatory system.

After the 12th century Islamic science in the West began to stagnate and decline; in the east, it remained vigorous into the 15th century. The reasons given for the decline include a religious reaction to trends perceived in the writings of such scientists as al-Razi (1149–1209) or in the works of Ibn Rushd (1126–1198). Known in the west as Averroës, this highly influential religious philosopher from MARRAKECH tried to reconcile Islamic thought with Greek philosophy and stressed reason over faith. However, ISLAM is faith-based and sees itself as being in contact with the eternal. In this view, nature contains signs of God's will; unearthing those signs brings a believer closer to God. A science that is not anchored in faith seemed worthless, if not dangerous, to pursue.

The class A star Sirius, or the Dog Star, in the constellation Canis Major, figures strongly in DOGON myths because its position in the sky customarily regulated their AGRICULTURE. It is the only star to which Dogon tradition gave a name. Although their myths contain astronomical data about Sirius (the existence of an invisible companion star, Sirius-B) that they could not have gathered by naked-eye observation, various explanations have been offered to account for this fact. The most cogent is that the Dogon, with a talent shared by many other traditional peoples, seamlessly absorbed modern data about Sirius, in the form of interesting new stories, into their traditional myths because of the star's importance to their people.

Sub-Saharan Africa As in most traditional regions of the world, scientific study in sub-Saharan Africa may have begun with simple applications, such as the processing and preservation of FOOD or the brewing of palm wine and grain-based beers. The clearly visible stars, comets, and movement of planets helped to regulate agriculture and led to the widespread development of solar-based calendars among a diverse number of people, including the Dogon, the AKAN, and the early city-states of Hausaland and BORNU. These calendars included lunar cycles, mathematical formulas detailing the best times for planting, the direction of seasonal winds, and necessary periods of seed germination.

A great deal of information concerning scientific knowledge in West Africa has come from firsthand accounts by Arabic travelers. The use of an astrolabe (a primitive sextant in wide use in the Islamic world) and compass in nautical expeditions by Arabian navigators was prominently mentioned. Records indicate that Chinese navigators were using a magnetic compass circa 1000 CE, European navigators by 1187, and the ARABS by 1220. It is unknown whether use of the compass developed simultaneously in these places or whether it was introduced by one culture and transmitted to the others.

Other navigation systems were also in use. The MANDINKA, for example, navigated the far reaches of the desert by using the rising and setting of the Sun, the stars, and a compass as a guide. The art of navigation along with surgery and astronomy were all taught at Timbuktu in ancient Mali, financed by the fourteenth emperor Abubakari II (1307–1311). Descriptions of his magnificent palace include mention of numerous doctors and other learned people within the royal court. A high value was apparently placed on books transported to the court from the Barbary Coast as well.

See also: Arabs, influence of (Vols. II, III) astronomy (Vol. I); science (Vols. I, III, IV, V).

Sefuwa (Saifawa, Sayfawa) African dynasty of kings, known as mais, who ruled the the KANEM-BORNU trading empire, around Lake Chad. From the ninth through 19th centuries, the Sefuwa dominated parts of present-day southern CHAD and LIBYA, northern NIGERIA and CAMEROON, and eastern NIGER. Their roots can be traced to the Kanembu people who set up their capital at NJIMI. At the close of the 11th century ISLAM was adopted as the state RELIGION by Mai UMME (r. 1085-1097). After a series of invasions by the BULALA people, in 1396 King Umar al-IDRISI moved the Kanembu capital to BORNU, on the southwestern shore of Lake Chad. Almost a century later Mai Ali Gaji chose NGAZARGAMU as his capital city. He eventually conquered the Bulala and reclaimed Njimi for the Sefuwa. The most notable of the Sefuwa kings was Mai Idris Alawma (r. c. 1570-1603). It was during his reign that the dynasty reached the height of its military power and economic prosperity.

See also: Chad, Lake (Vols. I, III); idris alawma (Vol. III); sefuwa (Vol. III).

Further reading: Augustin F. C. Holl, *The Diwan Revisited: Literacy, State Formation and the Rise of Kanuri Domination (AD 1200–1600)* (New York: Columbia University Press, 2000).

Sekabaka Kintu (Kebaka Kintu, Kintu) Mythical founder of the Bantu-speaking Kintu clans of BUGANDA. The Kintu clans migrated to the area around Lake Victoria between about 1100 and 1400. They settled in the area to the south of Lake KYOGA and established several small kingdoms, including Buganda. It is uncertain whether a man named Kintu actually existed, but tradition holds that he was the only inhabitant of Buganda until Ggulu, or God, sent his daughter, Nnambi, to marry Kintu and populate the region. *Kintu* means "first man" in the Buganda Bantu language.

Senegal Present-day country in West Africa that shares borders with MAURITANIA, the Republic of MALI, GUINEA, and GUINEA-BISSAU, and almost completely surrounds The GAMBIA. The SENEGAL RIVER separates it from Mauritania. Senegal is Africa's westernmost country and covers approximately 76,000 square miles (196,800 sq km). The country has an Atlantic Ocean coastline that measures about 330 miles (531 km).

As early as the ninth century the pastoralist Fulani and Tukulor peoples of the Tekrur kingdom inhabited the Senegal River valley. During the 10th, 11th, and 12th centuries the Tukulor, who converted to Islam in the 11th century, became prosperous trans-Saharan traders and broke away from the declining Ghana empire. By the end of the 13th century, though, the Tekrur state fell within the sphere of influence of the larger, more powerful mali empire.

During the 1300s the WOLOF EMPIRE supplanted Tekrur. The empire was made up of five coastal kingdoms—the Wolof states of Walo, Kayor, and Baol, and the SERER kingdoms of Sine and Saloum.

The Portuguese reached Cape Verde in 1444 and explored the Senegalese coast in 1445, but no formal European settlement was built in Senegal until the French opened a trading post at the mouth of the Senegal River, in 1638

See also: SENEGAL (Vols. I, III, IV, V).

Senegal River Waterway in present-day SENEGAL that empties into the Atlantic Ocean. In the period before European colonization the Senegal River served as a

source of water for farming and as an avenue for trade with the interior. As early as the 11th century, according to Arab accounts, the river was used to transport salt from Ganjor on the coast to be exchanged for GOLD from the kingdoms upriver. Ganjor's salt mines provided the WOLOF EMPIRE of Kayor with a consistent source of wealth.

See also: SALT TRADE (Vol. II); SENEGAL RIVER (Vol. I).

Serer Ethnic group that inhabited regions of present-day SENEGAL; also the language they speak. During the 11th century the Serer migrated to their territory between the Lower Senegal and the Lower Gambia rivers.

Serer legends indicate that they once lived as far north as the valley of the SENEGAL RIVER.

The Serer were agriculturalists who resisted mounting pressures from their more powerful neighbors—the Muslim TUKULOR, WOLOF, and MANDE—to convert to ISLAM. In the 12th or 13th century the Serer formed the small kingdom of Sine, and by the end of the 15th century they had founded the kingdom of Saloum. Both Serer states were absorbed into the Wolof empire, which dominated the region in the 14th and 15th centuries. The Serer were known for their adherence to a traditional animist RELIGION, and even today only a few people among them have converted to either Islam or CHRISTIANITY.

Seychelles Island country measuring approximately 180 square miles (470 sq km) located off mainland Africa, north of MADAGASCAR and east of MOMBASA, KENYA. Victoria is the capital and largest city. The country is made up of 115 islands, of which Mahe, which covers about 59 square miles (153 sq km), is the largest. Approximately 85 percent of the population lives on Mahe Island. Other major islands are Praslin and La Digue. There are mainly two types of islands, granite and coral. Most of the 40 islands are granitic with hills of up to 3,000 feet (914 m) high while the remaining islands are coralline. These islands are flat and have no fresh water. Most of the population lives on the granitic islands. Seychelles has well-developed coral reefs on the east coast because of the southwest trade winds and equatorial current. The islands are home to many plants, birds, and fish that are not found anywhere else in the world.

Not much is known about the Seychelles before the ninth century, and what little there is is contained in Arab charts and maps. The islands first appeared, in the ninth century, on Arab charts, where they were known as the "Tall Islands." A few centuries later the ARABS referred to Seychelles as *Zarin* (the Sisters). A Portuguese map from 1544 records them as the "Seven Sisters."

See also: SEYCHELLES (Vols. I, III, IV, V).

Shafii Sunni doctrine. One of four schools of Islamic law, or SHARIA. It deals with matters of faith and morals, behavior and manners, and practical daily matters. As sources of guidance and rulings, it includes the QURAN, the Sunna (the sayings of the prophet Muhammad) and qiyas (or reasoning by analogy to similar situations during the Muhammad's lifetime). The ARABIC word figh (meaning "knowledge" or "understanding") refers to the legal rulings of Muslim scholars, based on sharia and is the third source of guidance rulings for an observant Muslim. The science of figh developed when an expanding ISLAM had to face and resolve issues not explicitly covered in the Quran or the Sunna. The rulings of Islamic law categorize actions in one of five ways: prescribed, recommended, permissible, disliked, and unlawful. Further distinctions exist within each category.

Two Sunni schools of law have been dominant in Africa: the Shafii school, dominant in East Africa and the neighboring Arabian Peninsula, and the MALIKI SUNNI DOCTRINE in North and West Africa. The Shafii school of law is named for its founder, Muhammad ibn Idris al-Shafii (767–819), who was a pupil of MALIK IBN ANAS (c. 713–c. 795), the founder of the Maliki school. However, Shafii began to believe in the overriding authority of the traditions from the life of the prophet and gave them equal authority with the Sunna.

See also: ISLAM, INFLUENCE OF (Vols. II, III, IV, V).

sharia Islamic law. *Sharia* comprises the rules by which a Muslim society is organized and governed. It is based on writings found in the QURAN, the Islamic holy book, as well as the complementary texts of the Hadith and Sunna. Although these books do not specifically present codified laws, Muslims believe that their sacred words present the divine will of Allah to humanity. Because of this, the regulations related to personal, political, and legal conduct are all intertwined.

In a legal sense the tenets of *sharia* were basically defined by Muslim scholars within two centuries of the death of the Prophet Muhammad, in 632 CE. *Sharia* has its roots in Arab customary law, with some features borrowed from Roman and Jewish law, as well. Islamic jurisprudence, called *fiqh*, is divided into the interpretation of the sacred texts and the practical application of the methods discovered therein.

According to the Quran, human actions can be classified under five categories: prescribed, recommended, permissible, disliked, and unlawful. By studying the Quran

devout Muslims have long believed that they can develop *taqwa*, the innate ability to determine right from wrong. *Taqwa* has traditionally guided Muslims to lead lives that followed the "straight path." However, in many situations regarding questions of law and justice, the words of the Quran have historically been open to vastly different interpretations.

After ISLAM took hold in parts of West Africa, it was not uncommon for Islamic legal regulations to run contrary to the longer-standing customary laws of a society. In the GHANA EMPIRE (c. 800–1240), for example, *sharia* was seen as helpful as a guide to legal matters regarding trade, but the Quran was generally not accepted as absolute authority in situations outside of that arena. When Quranic law disagreed with customary law—which was often—the arbiters of justice usually followed customary law.

See also: Islam, influence of (Vols. II, III, IV, V); LAW AND JUSTICE (Vol. II); SHARIA (Vol. V).

Shiism Smaller of the two major branches of ISLAM; its adherents are called Shiites and today represent about one-tenth of all believers. The majority of Muslims are members of the Sunni branch. Shiism is the majority faith in modern Iran and Iraq and has followers in East Africa as well as in the Middle East, India, and Pakistan.

Shiites and Sunnis differ on various religious practices but most especially in their belief regarding the identity of the proper successors of the prophet Muhammad. Historically, the Shiites were the shiah, or "partisans," of Muhammad's son-in-law, Ali, whose direct descendants, Shiites believed, were the only ones qualified to be caliph, the temporal and spiritual ruler of the growing Muslim empire. The Sunnis, on the other hand, were willing to accept as caliph anyone who would rule according to the precepts of Islamic law, regardless of lineage. The crisis of succession became a major cleft in the Muslim world as early as around 660. Another major difference between the two groups is that Shiites believe that the QURAN was created by humans and that it is not eternal, whereas orthodox Sunnis believe that the Quran was created by God and thus is eternal.

A subgroup within the Shiites is called the "Twelvers." They believe that, including Ali, 12 rightful descendants of Muhammad existed as religious leaders, or imams, of the people and that the twelfth imam, the Hidden Imam, did not die but still exists on a metaphysical plane and will return at the end of the world to begin a new era for humankind. Belief in the Hidden Imam has evolved into belief in the MAHDI, a leader who Muslims believe will rise and usher in a reign of righteousness. Self-styled Mahdis have often been proclaimed in Muslim communities; most important among them in precolonial Africa were Ubayd Allah, founder of the FATIMIDS (c. 909),

in EGYPT, and MUHAMMAD IBN TUMART (c. 1080–1130), leader of the ALMOHADS, in MOROCCO.

See also: ISLAM, INFLUENCE OF (Vol. II, III, IV, V).

shipbuilding In Africa oceangoing and river-borne vessels have been used for thousands of years for trade, transportation, and war.

Sub-Saharan Africa The ancient Africans of SUB-SA-HARAN AFRICA did not go to sea. Coastal trade, both on the Atlantic coast in the west and the Indian Ocean coast to the east, was in the hands of Arab traders, as was most of the shipping on the MEDITERRANEAN SEA to the north. Very little is known about the kinds of vessels that the African people used on the rivers that transverse Africa south of the SAHARA DESERT. The rivers were used for fishing as well as for TRANSPORTATION, local trade, and war. The SONGHAI Empire had both a standing army and a navy; Sunni ALI (d. 1492), its first emperor and a major expansionist, captured the Tuareg-held trading city of TIMBUKTU, on the Niger River, in 1468. He then used his fleet of war canoes to expand Songhai along the Niger. Askia MUHAM-MAD TOURÉ (d. 1538), Sunni Ali's great successor as emperor of Songhai, also relied on his navy as an instrument of conquest and control. With the help of its fleet, Songhai became the most extensive colonial empire in West Africa. The size and appearance of the vessels in the Songhai fleet has not been recorded. If they followed a pattern used by the Bijogo people of what is now GUINEA-BISSAU, the prows, or fronts, of the vessels may have been carved into the shapes of traditional masks.

Chinese Oceangoing Ships The largest vessels to have visited Africa before 1500 were not from Europe but from China during the time of the Ming dynasty (1368-1644). The Emperor Yongle (r. 1403-1424) sent seven expeditions to Southeast Asia, the Persian Gulf, the Indian Ocean, and the east coast of Africa between 1405 and 1433. All were headed by Admiral Cheng-Ho (1371–1433), whose name is also rendered as Zheng-He, who commanded a fleet of merchant ships and warships that were in some cases 500 feet (152 m) long and weighed 1,500 tons (1,515 metric tons). By comparison, the oceangoing European ships of the time were 100 feet (30.5 m) long and weighed perhaps 500 tons (505 metric tons). Cheng-Ho's ships had many masts, a feature found on Chinese ships for centuries, and were divided into as many as 13 watertight compartments. By comparison, Portuguese shipbuilders introduced a second mast for the first time when they produced the caravel, the oceangoing ship that became Portugal's standard vessel for exploration and trade in the late 1300s. Watertight compartments were not a feature of European-built ships until the 19th century.


Arab and European Advances It is impossible to separate the arts of navigation, naval architecture, and

sail technology; each plays an important role in the design and use of a ship. The earliest sailors stayed within sight of land. Without maps and charts or the ability to determine the direction of sail, mariners felt safer hugging the coast. The Chinese discovered the magnetized needle in the eighth century. By the 11th century a form of the mariner's floating compass was in use, developed either by the ARABS or by the Europeans. In the 14th century both Arab and Portuguese navigators had developed devices to help in celestial navigation, or navigation by the stars; these were the cross-staff and, later, the astrolabe, which were used to determine latitude based on a known star's altitude above the horizon. With these devices and the astronomical information gathered by Islamic astronomers and mathematicians-knowledge that was accessible to Europeans as well-ship captains were better equipped to find their way across oceans, without the aid of a landmass to guide them.

By the 16th century advances in European shipbuilding methods made European ships equal or better than their Chinese counterparts. In addition, not long after Cheng-Ho's voyages, the Chinese dismantled their fleet and entered a period of isolationism, shunning all foreign contact.


Another important advance in sailing technology was the development of the sternpost rudder, placed amidship, which made it easier to steer a large vessel in bad weather than the traditional steering oar that extended from the starboard (the right or steor, "steering paddle") side of the vessel. The Chinese had used sternpost rudders since the first century; this rudder style did not appear in Europe until the 14th century.

The type and positioning of sails is also important. Going out to sea in a ship totally dependent on oars is dangerous. Galleys powered only by rowers were a feature of the Mediterranean region but not in the coastal trade. Venturing out of sight of land required sails, and the best sails were the ones that maximized maneuverability and let the ship sail into the wind. The early European ships, a good example of which is the oceangoing Viking long ship, had a single square sail mounted on a mast. Such a sail needed to have the wind behind it to propel a ship forward. A major Arab contribution to sailing technology was the development of the triangular, or lateen, sail, which is used even today on oceangoing and lake-borne dhows. The lateen sail allowed the ship to travel along any course, no matter the direction of the wind. The Arab ships that followed the monsoon winds and associated currents from Africa and southern Arabia to



1. Caravel

Portuguese development of the caravel, with its lateen sail and center-mounted rudder, made long voyages of exploration possible. Some caravels also mounted a square sail, which enabled them to take advantage of tailwinds.



2. Junk and caravel

Chinese ships in the years 1200 to 1500 far surpassed what European shipbuilders constructed. The treasure ships of Admiral Cheng-Ho, who visited the Indian Ocean coast of Africa as far south as Kilwa in the early 15th century, weighed 1,500 tons (1,515 metric tons) or more; in comparison, a Portuguese caravel was a third or less its size.

India used this style of sail well before the sixth century. Arab traders are known to have traveled as far south as so-FALA in present-day MOZAMBIQUE in pursuit of goods. The rise of ISLAM in the seventh century gave impetus to the introduction of the lateen sail into Mediterranean waters, where it became used on larger, more powerful ships constructed by Syrian and Greek shipbuilding techniques. The Arabs to the south lacked the money and the supplies of wood to adopt the Mediterranean methods of hull construction, and their fleets fell into decline in the 13th century.

Portuguese Vessels The earliest Portuguese vessels of exploration were fishing vessels. Most European ships up to that time were clinker-built; that is, their hulls were constructed of overlapping boards. If sail-powered, they had square sails mounted on a single mast. The galleys used in the Mediterranean by Genoa, Venice, and the Turks had limited carrying space for provisions and cargo and were unsuited for oceangoing exploration.

In the 15th century a new type of caravel, of 50 to 60 tons (50.1 to 60.1 metric tons), was introduced. Its smooth hull was made of fitted boards. Its lateen sails, mounted on two, three, or sometimes four masts (the fourth mast carrying a square sail), enabled it to sail into the wind and made it capable of great speed. The caravel's broadbeamed hull had substantial space for cargo and provisions, and its tall forecastle and stern castle enabled the ship to withstand heavy seas. The caravel is the ship that opened Africa to the Portuguese. Almost all of Portugal's voyages of exploration in the 15th century were made aboard caravels.

When longer voyages of exploration began, such as when Vasco da GAMA (c. 1460–1524) sailed to Callicut, a seaport in southwest India, in 1498, voyagers used a rounder, heavier ship, the three-masted, square-rigged carrack. (A square-rigged ship has its main sails set at right angles to the masts, in the fashion of most later European ships.) These carracks were armed with cannons, probably swivel-mounted or breech-loading deck guns located in the raised stern castles and forecastles of the ships. Shipboard artillery gave the Portuguese, and later the Spanish and French explorers, a strong advantage over their Muslim foes in the East.

The *Niña* and the *Pinta*, two of Christopher Columbus's ships, on his voyage to the New World in 1492, were caravels.

See also: AGE OF DISCOVERY (Vol. II); ARAB COASTAL TRADE (Vol. II); INDIAN OCEAN TRADE (Vol. II); SHIPBUILDING (Vol. I).

Shirazi Arabs Group of immigrants believed to have originated in Persia and settled the East African coast during the 12th to 15th centuries. The Shirazi Arabs were traders who had come from the Iranian town of Shiraz.

(See map in this volume, page 107.) Small numbers of Shirazi traders are thought to have visited the East African coast as early as the 10th century. By the 12th century larger groups began to immigrate to Africa.

Beginning in the second half of the 12th century the Shirazi settlers made their way to eastern Africa, particularly to the coastal towns of MOGADISHU and KILWA, as well as to PEMBA, MAFIA ISLAND, the COMOROS, and LAMU Island. They soon formed a powerful dynasty that controlled much of the important trade in the northwestern area of the Indian Ocean. By the 15th century the Shirazi had extended their rule to MOMBASA and ZANZIBAR, where they ruled primarily through an organization of independent city-states. At the same time, other large groups of Shirazi Arabs came to the Comoros, where they introduced the Islamic faith and turned the islands into an important center of trade.

See also: Arab Coastal Trade (Vol. II); Indian ocean trade (Vol. II); Kiswahili (Vols. II, III, IV); Shirazi Dynasty (Vol. III); Swahili Coast (Vols. II, III).

Shona Ethnic group that has lived in the area of present-day ZIMBABWE for more than 1,000 years. Predominantly farmers, the Shona grew maize, millet, sorghum, sweet potatoes, and pumpkins and raised chickens, cattle, and sheep. About 600 CE Shona ancestors built GREAT ZIMBABWE and other walled cities in the region. More recently they have lived in small, scattered communities made up of extended families. The Shona language is one of the Bantu languages, and the Shona probably moved into the Zimbabwe area some time late during the great expansion of Bantu-speaking peoples (c. 1000 BCE-c. 1500 CE).

See also: BANTU EXPANSION (Vols. I, II); MAPUNGUBWE (Vol. II); SHONA (Vol. IV); SHONA KINGDOMS (Vol. III).

Sidamo People and region of southern ETHIOPIA. It is assumed that the Sidamo are one of the patriarchal groups that migrated from central Ethiopia between the 10th and 15th centuries. There is little written or recorded information about their culture during the period of their migration. However, anthropologists and archaeologists have been able to cull some information from the thousands of massive stelae (large vertical stones or pillars with inscriptions or patterns serving as commemoratives or shrines), which they left behind.

The Sidamo cultivated several crops, including *ensete*, or "false banana," and some grains, vegetables, and spices. Researchers believe that the harvest was an important part of Sidamo culture, with many traditions and rituals built around it.

As early as the middle of the ninth century ISLAM had penetrated the Horn of Africa. The Sidamo, along with

other groups located between the Gulf of ADEN and the Blue Nile, were converted in large numbers. (Traditional Sidamo religious belief was animistic.) Soon thereafter, Islamic culture became the center of both spiritual and economic life in southern Ethiopia.

During the 12th and 13th centuries ISLAM was at its height in the Sidamo region. Tensions mounted, though, when ruling Muslim sultans began to encroach on Christian Ethiopia, which was in the process of passing from Zagwe to Solomonic rule. Fighting lasted to 1340, and eventually the Muslim states were defeated by the Ethiopian Christian empire. As a result of this history the Sidamo population came to represent the different influences of three belief systems: traditional animism, Islam, and CHRISTIANITY.

See also: Christianity, influence of (Vol. II); SIDAMO (Vol. III).

Sierra Leone Present-day country measuring about 27,700 square miles (71,700 sq km) located in West Africa. It is bordered by GUINEA to the north and east, LIBERIA to the south, and the Atlantic Ocean in the west. The comparatively small country of Sierra Leone was occupied by fishing and agrarian peoples as early as 2500 BCE. Its later inhabitants, possibly ancestors of the Limba people, were known to be working iron by the seventh century. The main precolonial inhabitants of Sierra Leone were the Temne, the Bullom (or Sherbro), and the Limba, who fished, herded cattle, and/or grew such crops as rice and yams. Palm oil and salt were also sought after for household uses and as trading commodities.

These groups, as well as sporadic bands of mandespeaking peoples who migrated to Sierra Leone from inland in the 15th and 16th centuries, generally tended to form small independent kingdoms ruled by a chief and a council of subchiefs. Religious authority was held by secret societies, such as the women's Sande or Bundu and the men's Poro Society, which were responsible for marriage preparation, curing the sick, and military training and education of the village's young people.

Muslim traders introduced ISLAM into the northern part of Sierra Leone; it soon spread through the rest of the region.

In 1460 Pedro da Sinta, the first Portuguese sailor to visit the region, named it *Serra Lyoa* (later corrupted to *Sierra Leone*), after the rugged "lion mountains" he saw around the fine natural harbor. From the 15th century on, European traders came together on the Sierra Leone coast to exchange their manufactured goods for African products, including IVORY. The area in which they conducted their markets would later become Freetown, the modern capital.

See also: PORTUGAL AND AFRICA (Vols. III); SECRET SOCIETIES (Vol. I); SIERRA LEONE (Vols. I, III, IV, V).

Sijilmasa City in southeast MOROCCO, important for its location along ancient TRANS-SAHARAN TRADE ROUTES. From the 10th to the 14th centuries Sijilmasa, which ancient scholars and writers called the "city of GOLD," was a city of great power and wealth.

Sijilmasa was originally established as a city of AGRI-CULTURE and trade during the eighth century. Founded in an oasis near the SAHARA DESERT, Sijilmasa was located between the Muslim, Mediterranean, and West African worlds, which made it a strategic point for economic and political control along the trans-Saharan gold trade routes. This was especially true for the routes that connected Sijilmasa to the GHANA EMPIRE, Tuat, GAO, and TIMBUKTU.

In its early history Sijilmasa was an independent CITY-STATE ruled first by the Banu Wasul and then by the Banu Midrar. The city quickly benefited from its strategic location, particularly through the trade route to AUDAGHOST. In the 11th century several groups fought for control of Sijilmasa, and around 1054 the ALMORAVIDS (c. 1056–1147), BERBERS from the western Sahara, took hold of the city. The Almoravids, as well as their successors the ALMOHADS (c. 1130–1269), used Sijilmasa's wealth and importance to spread the Islamic RELIGION and build an empire that controlled much of what is now Morocco, ALGERIA, and Spain.

Under the Almoravids and during subsequent periods of Berber control, Sijilmasa became an even greater city. Capital of the empire, it was the center of a vast economic system. It was at this time, during the first half of the 14th century, which is generally considered the height of Sijilmasa's power and glory, that Arab writers described the city as one of the most impressive and famous in the world.

After the Berber leadership came to an end in the late 14th century, there was another period of civil strife, during which the MARINIDS fought for control of Sijilmasa. A civil war in 1393 led to the destruction of the city's walls and many of its architectural achievements. At this time many of the people living in the city moved out into smaller villages in the surrounding countryside. After this time Sijilmasa is still mentioned in various writings, but it was no longer the center that it had once been.

See also: SIJILMASA (Vol. III).

Further reading: Julian Clancy-Smith, ed., North Africa, Islam, and the Mediterranean World: From the Almoravids to the Algerian War (Portland, Ore.: Frank Cass, 2001).

Silla Trading kingdom located in the valley of the SENE-GAL RIVER, in the western SUDAN. The agricultural kingdom of Silla came into existence about the 11th century. Like the kingdom of TEKRUR, Silla was inhabited by the pastoral FULANI peoples. According to the Arab writer al-

BAKRI, Silla's main crops during this period were COTTON and sorghum. In addition, Silla, along with Tekrur, held sway over the Senegal River trade routes, where they were known mostly for commerce in GOLD.

slavery Scholars have long debated the extent of slavery in Africa prior to the coming of Europeans in the 15th century. Some have argued that it was practically nonexistent, while others claim that many societies had classes of masters and enslaved individuals. Although ARABIC-speaking travelers and writers have provided a glimpse of the Saharan and Red Sea slave trades, SUB-SAHARAN AFRICA offers a major challenge. This has generally been attributed to a lack of written records and reliance instead on oral traditions. However, one fact that is generally accepted by scholars of African history is that slavery within the continent had very little in common with the massive kidnapping and subjugation that characterized the transatlantic slave trade.

Slavery in Africa, sometimes referred to as "forced servitude," was a well-regulated social institution. The rights of the enslaved were defined and governed by tradition. The enslaved were often procured through purchase or as captives in land disputes or regional wars. Also, individuals could be reduced to bondage for failure to settle a debt (debt bondage) or for violation of some cultural taboo. Technically, these forms of bondage cannot be called slavery, mainly because debt bondage had a fixed termination point and did not necessarily involve the children of the bondsperson. There existed many other forms of bondage throughout Africa that have inaccurately been lumped under the general category of slavery. Thus the number of slaves in Africa during any period of time is impossible to estimate with any degree of accuracy.

The North African slave trade was not a one-way phenomenon, as slaves were transported across the Sahara in both directions. Europeans and Asians who were enslaved found themselves in North Africa as well as sub-Saharan Africa.

While those in servitude were at the bottom of the social ladder, they were not chattel (i.e., they could not be sold indiscriminately and they could not be separated from their families). Domestic servants could not be punished with impunity, and masters suffered severe penalties if it was found that they mistreated them. Servants could, and did, rise above their station by industry and diligence with or without the approval of their masters. They often married into their masters' families and some became rich and powerful. In many cases it was impossible to know by simple observation if a person was a servant. Their dress, duties, demeanor, and speech were the same as the free persons' with whom they were associated.

Two examples include the IGBO, mainly a patrilineal society that consisted of NOBLES, peasants, and those who were either partially or fully in servitude. Usually those in semi-servitude were individuals given to creditors as collateral. Those who were in full servitude were more likely to be strangers to the village. Referred to as Ohu or Oru, they were used to perform domestic tasks. Senegambian societies, also patrilineal, were structured in a slightly different way. They consisted of a free population and two groups that were outside mainstream society but which nonetheless cultivated their own wealth and power. The first were caste groups that included blacksmiths, griots, woodworkers, and potters, and the second group consisted of people in servitude who were sub-stratified. Many individuals from this class took on the skills of those who held them in bondage. It was not unusual for individuals of both the caste and those in servitude groups to accumulate greater wealth than those who were technically free but poor because of their status as herders.

In the western SUDAN servitude was often tied to economic expansion. Some scholars argue that in this region, women were preferred to men and sometimes purchased for as much as one- to two-thirds more. Generally they were valued for their reproductive capabilities and their role as concubines among the elite, including the households of Islamic marabouts and MERCHANTS. Women in servitude also produced agricultural products for use by the armies as well as wealthy households, thereby freeing noble women from agricultural and domestic tasks.

See also: Labor (Vols. I, II, III, IV, V); SLAVERY (Vols. I, III, IV, V).

Further reading: I. Kopytoff and S. Miers, *Slavery in Africa: Historical and Anthropological Perspectives* (Madison, Wisc.: University of Wisconsin Press, 1977).

social structure The anthropologists who study class and social arrangement in Africa from around 500 to 1500 generally map ways in which power was organized within the three main sociopolitical structures that existed at the time: clans, kingdoms, and empires. Within these three social structures, a system of rank, or hierarchy, generally existed that divided the members into four divisions: elders, freepersons, slaves, and NOBLES.

The role of elder served as a hierarchical structure primarily in clan societies, but it did so without creating strictly defined classes. The clan was mainly a biologically linked group that occupied a more or less clearly defined territory. The clan itself was dedicated to fulfilling its FOOD needs through hunting or AGRICULTURE.

Within a clan, the system of hierarchy usually was based on precedence, antecedence, or a combination of these. A group might establish precedence, for example, by clearing an unoccupied territory and establishing their homes and fields there. This traditionally was accomplished in accordance with a particular ceremony between the clan and the land's tutelary spirits.

Once this precedence was established, all groups coming into the area were obligated to acknowledge the original group's primacy in order to maintain peaceful relations. To accomplish this, new families sent representatives to meet in council with the original families. (The first families generally presided over these councils.) This council then delegated various duties among the families, including divination, rituals, or even warfare.

Antecedence, the other principle upon which clan hierarchies were based, passed power through a hierarchy based on kinship. The elders of the clan, who possessed the most power, passed that power down to their junior relatives. (Upon entrance into the clan, each new member was invested with the powers of an elder.) However, final authority always belonged to the elders, who, in turn, were subject to the ancestors, who had negotiated for the clan's land with its tutelary spirits. The role of elder was the provenance of the oldest males; however, elder females were in many societies allowed to participate in a debate.

Warfare and the demand for laborers established slaves, or more accurately, a servile class, as part of the social structure in such kingdoms as Mali, Kongo, and the kingdoms of the western and central SUDAN. Kingdoms or empires like these usually were an amalgamation of clans in which the central figure, the king, governed with the help of a council. The king was often the religious head as well, although various clans were allowed to retain particular customs.

Kingdoms such as Mali that grew into empires generally had an aristocracy. Rank among the nobility was determined by the king, and a hereditary aristocracy was a common feature of such societies.

See also: CLAN (Vol. I); LINEAGE (Vol. I); SLAVERY (Vols. I, II, III, IV).

Sofala Ancient East African harbor and trading CITY-STATE, in what is now MOZAMBIQUE, first inhabited by Bantu-speaking people in about 400 CE. The city and seaport of Sofala, located south of present-day Beira, at the end of the Great Rift Valley, became one of the first harbors in southern Africa on the Mozambique Channel. Though the harbor is no longer usable and the ancient town is gone, the port was once large enough to accommodate approximately 100 trading ships.

After the arrival of Bantu-speaking people, the area prospered. From about 915 on, ARABS traded salt, metal

wares, cloth, and other goods for GOLD, IVORY, and other African commodities. Sofala was one of several cities on the Mozambique coast using the KISWAHILI language to facilitate trade in and around Africa. Starting in about the year 1000, Muslims from Persia moved into Sofala and introduced ISLAM into this area. Trade between East Africa, Arabia, and India prospered, as did trade among the East African coastal states and offshore islands. With the spread of Islam throughout Africa, the Muslim sultanate of KILWA rose to prominence in what is now TANZANIA. Between 1300 and 1500 Sofala became one of Kilwa's important southern outposts.

The Portuguese first arrived in roughly 1480, when Pero da Covilha passed through Sofala and proved to his Portuguese king that the Indian Ocean does indeed flow into the Atlantic Ocean at the CAPE OF GOOD HOPE.

A Portuguese writer who traveled with Vasco da GAMA (c. 1460–1524) in the early 1500s wrote a narrative about Sofala and, believing Sofala to be the legendary land of Ophir, as described by the biblical Solomon, he claimed that Queen Makeda (queen of Sheba) had lived there. Scholars now know that Sofala was not Ophir and not the home of the queen of Sheba.

About 1505 Portuguese settlement began with the building of a fort. In a few short years, by the early 16th century, the Portuguese had seized control of Sofala, as well as the lucrative gold trade. The city remained a port for three to four more centuries, though its importance declined. The great harbor eventually became obstructed by a sandbar as the harbor filled with silt.

Once one of the most important seaports on the Indian Ocean, the old city of Sofala is gone, but today Nova Sofala on the Mozambique Channel is a reminder of the once-great harbor. At one time, the coastal area around the seaport city of Sofala was also called Sofala; in Mozambique today, the province of Sofala includes this coastal area.

See also: Indian Ocean Trade (Vol. II); Makeda, Queen (Vol. I); Portugal and Africa (Vols. III, IV, V); Sofala (Vol. III); Swahili Coast (Vols. II, III, IV).

Soga (Busoga) People of present-day UGANDA. The Soga people have inhabited the Great Lakes region of Uganda since about the 14th century. Oral traditions, however, push their arrival back further, possibly to as early as the 13th century. According to these traditions, the Soga originated with a central figure named SEKABAKA

KINTU, who traveled into the area with bananas, grain, and cattle and founded the Soga clans.

The Soga speak a Bantu language and are known as an agricultural people. They have traditionally operated in smaller divisions of clans, called *nda*, that claim descent to a particular ancestor through their paternal line. The traditional RELIGION of the Soga peoples was based on the honoring of ancestral spirits and the worship of natural features of the earth, such as trees, rivers, and hills.

Prior to the period of European colonization the Soga were organized into independent states rather than into a system ruled by one main source of political power. Succession to power in these states was generally patrilineal. Since the eligible princes often held some of the same power as the state ruler, the common classes of the Soga were often instrumental in choosing the particular prince they saw fit to raise to supreme leadership. There was also a hierarchy of tribal members—some royalty and some commoners—who were given chiefly authority by the state ruler and performed such functions as collecting tribute, organizing the armies in times of war, and acting as an administrative council.

See also: CLAN (Vol. I).

Solomonic dynasty Line of rulers that governed ETHIOPIA from 1270 until the 1700s; traditionally accepted as descended from Menelik I, the son of King Solomon of Israel and Queen Makeda (commonly known as the queen of Sheba). Tradition holds that the dynasty had virtually unbroken rule throughout Ethiopian history. Historians, however, believe that the dynasty actually began in 1270 with the emperor YEKUNO AMLAK, who, with the support of the Ethiopian Church, overthrew the ZAGWE DYNASTY, which had ruled Ethiopia since sometime during the 10th century.

The legend of the Ethiopian rulers' descent from the biblical King Solomon is part of the rich tapestry of Ethiopian history. In the 14th century the Ethiopian text known as the *Kebra Nagast* (Glory of Kings) legitimized the claim with a retelling of the famous biblical story of King Solomon and Queen Makeda. According to the legend, Makeda traveled from Ethiopia to Jerusalem to meet with and learn from the famously wise King Solomon. While there, she and Solomon became lovers, and, when she returned to Ethiopia, she bore their son, who eventually became King Menelik I.

Beginning with Yekuno Amlak, in 1270, the Solomonic kings formed a strong alliance with the Ethiopian Orthodox Church, and, after several successful campaigns, gained control over what had for some time been Muslim territory. The struggle with the Muslims proved to be a back-and-forth affair, however. In the 16th century a Muslim JIHAD, or holy war, ultimately took territory back from the Christian forces.

The link to King Solomon provided a strong foundation for Ethiopian national unity. In fact, despite the fact that the dynasty officially ended in 1769 with Emperor Iyaos, Ethiopian rulers continued to trace their connection to the famous dynastic line right up to the last 20th-century emperor, Haile Selassie (1892–1975).

See also: Haile Selassie (Vols. IV, V); Makeda, queen Vol. I); Menelik I (Vol. I).

Further reading: Donald Crummey, Land and Society in the Christian Kingdom of Ethiopia: From the Thirteenth to the Twentieth Century (Urbana, Ill.: Univ. of Illinois Press, 2000); Taddesse Tamrat, Church and State in Ethiopia, 1270–1527 (Oxford, U.K.: Clarendon, 1972).

Somali Nomadic East African pastoralists who lived in what is now SOMALIA and parts of northwestern KENYA, DJIBOUTI, and the Ogaden region of eastern ETHIOPIA. While there is the question as to whether the ancestors of the Somali originated in the Arabian Peninsula or possibly the highlands of Ethiopia, the Cushitic-speaking Somali peoples had immigrated and settled in present-day Somalia by about the 10th century.

The Somali were converted to ISLAM by the 1300s, probably by ARABS from across the Red Sea. Oral traditions among the Somali trace their Arab connection back to the 10th century, when, it is said, two Arab sheiks, Darood Ismail and Ishaq, married two women of the ancient Dir ethnic group from the Gulf of ADEN and became the forebears of two of the major subgroups of Somali peoples, the Darood and the Ishaq.

Somali *rer*, or clans, are self-contained groups of families that claim descent from a common ancestor. A Somali owes allegiance both to his clan and to the loosely knit group of clans that his *rer* belongs to. In the 13th century a system known as *diya* (blood compensation), based on Islamic law, was instituted to make reparations and resolve blood feuds without resorting to more violence. The basis of this payment system is still practiced.

By the 14th century the nomadic Somali were located in parts of Ethiopia; in the 15th century their migrations continued into the arid region of the Ogaden, causing the displacement of the resident pastoral Oromo peoples. In a common pattern found throughout Africa, Islam took hold in a highly orthodox way in the larger urban centers along the coast. In the countryside, however, orthodox and traditional beliefs were intermingled.

The Somalis' advantageous location on the Horn of Africa, along the Indian Ocean, made them the intermediaries between Arab coastal traders and the peoples of the interior. The centuries prior to the colonial era saw a marked increase in trading activities, notably Somali involvement in INDIAN OCEAN TRADE.

See also: Arab coastal trade (Vols. I, II); Clan (Vol. I); Red sea trade (Vol. II); Zanj (Vol. II).

Somalia, Republic of Country measuring approximately 246,000 square miles (637,100 sq km), located in northeastern Africa. It borders DJIBOUTI to the northwest, KENYA to the southwest, and ETHIOPIA to the west. Located north of the equator between the Gulf of ADEN and the Indian Ocean, Somalia, together with Ethiopia and Djibouti, is referred to as the Horn of Africa. MOGADISHU is the country's capital city and main port. The country has also been known as Somaliland.

There is archaeological evidence that parts of Somalia, including the coastline, were inhabited by about 100 CE. Its original settlers were the Kushites, who migrated from southern Ethiopia. From the second to the seventh centuries, some parts of Somalia belonged to the Ethiopian kingdom of AKSUM. Persians and ARABS started developing trading posts along the Gulf of Aden and the Indian Ocean in the seventh century. It was at this time that the people of the area came into contact with Arab traders who had arrived by way of the Red Sea and the Indian Ocean. As a result of increased contact with these Arabs, the indigenous people were converted to ISLAM. In the 10th century Somalia's population included SOMALI nomads and pastoral OROMO from southwest Ethiopia. For the next 900 years the Somalis spread throughout the Horn of Africa. Meanwhile Arab activities in the area increased. It was during the 1300s that the Arabs established the city that would later be known as Mogadishu, which started as a trading station. Later, Mogadishu acquired the popular reputation of being a "party town" for Arab seamen. The Arabs also established ZEILA on the Horn of Africa, and it became a busy trading area until the 17th century. In the 15th and 16th centuries Somalia and Ethiopia were engaged in constant battles. In 1530-31, Ahmad Grañ (c. 1506-1543), a Muslim Somali leader, conquered much of Ethiopia, and Ethiopia was compelled to ask Portugal for intervention.

See also: Arab coastal trade (Vols. I, II); benadir coast (Vol. III); somalia (Vols. I, III, IV, V).

Songhai (Songhay, Songhray) West African empire and people located mostly in present-day eastern MALI and western NIGER, flourishing between around 1400 and 1591. Songhai was the largest empire ever created in the western and central SUDAN. At the height of its expansion, in the early 16th century, it stretched west to the border of present-day SENEGAL, north beyond the salt-mining city of TAGHAZA, in the Sahara, and east to include the HAUSA STATES and the sultanate of Aïr. It also spread as far south as BORNU and the MOSSI STATES, formerly the norhern boundaries of the old MALI EMPIRE (c. 1200–c. 1400), which Songhai replaced.

Conflicting models exist about the origins of Songhai, making the history of the empire's first centuries obscure. According to one model, around the early 11th

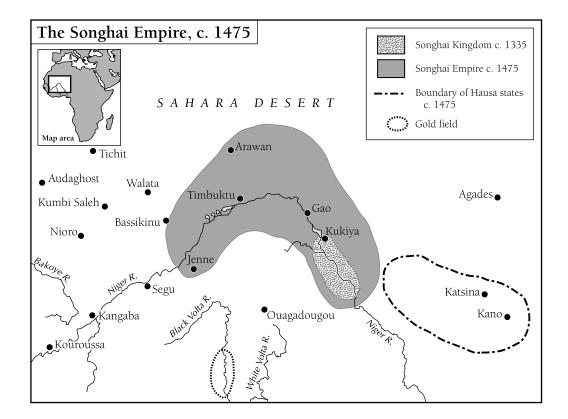
century the ZA people, Malian in origin, ruled the city of GAO on the north bank of the Niger River. In 1080, it is thought, the ZAGHE, a dynasty of Almoravid Berber traders, from their stronghold in nearby Gao-Sané, seized control of Gao with little violence and intermarried extensively with the MANDE-speaking Za population. Their assimilation was so great that by the middle of the 13th century the Zaghe considered themselves Za and adopted the name as their own. By the 1300s the region was firmly under the rule of the Mali Empire. In the early 1400s the Za were invaded by large groups of SORKO warriors who, according to this interpretation, were the original Songhai, from Kebbi to the southeast. These attacks led to Mali's loss of Gao and the rise to power of Sunni ALI (r. c. 1464–1492), the founder of the Songhai Empire.

A conflicting model places the hunter-fisher Sorko (by language a Songhai people) in the region as early as the seventh century. Their settlement at Gao was on the other side of the Niger from the trade routes and was thus protected from attack by BERBERS. The Sorko had ties with the nearby town of KUKIYA, a settlement of the Za—by language also a Songhai people—who began to dominate the right, or southern, bank of the Niger, on which Gao was built.

The location of Gao near the caravan routes, however, led to the development of trading relationships with the now Islamized Berber MERCHANTS and the establishment of the Berber settlement of Gao-Sané, on the opposite bank of the Niger from Gao, to promote trade in salt, slaves, grain, and cloth. By the beginning of the 11th century King KOSSOI (r. c. 1000) and the Gao court had converted to ISLAM and even shared a common place of prayer with their Berber allies. The kingdom began to gain importance as a trading center. Late in the 11th century Almoravid Berbers seized control of Gao-Sané but soon became assimilated into the existing Berber population or drifted off into the desert. By the 12th century Gao and Gao-Sané had become united in what later became known as Old Gao. By 1300 the Za had fallen and Mali ruled Gao. The vacuum left by Mali's decline allowed the descendants of the Za from Kukiya to rise to power in Gao by the middle of the 15th century. By warring against such other peoples as the Mossi and MANDINKA, Songhai began to expand its territories.

The Songhai Empire truly flourished during the reign of Sunni Ali. Known as a powerful but ruthless ruler, Ali conquered the trading centers of TIMBUKTU and JENNE, increasing the size of the Songhai Empire to include much of Mali and parts of what is now NIGER and NIGERIA. He relied on his highly mobile CAVALRY and naval control of the Niger River to build his empire.

At that time Islam was still the RELIGION of the city dwellers and had not gained many rural converts. Sunni Ali incurred the wrath of Muslim clerics, or *ulama*, for tolerating paganism, which was how the clerics regarded



the people's traditional beliefs, and for not supporting a theocratic form of government, which would have placed Songhai directly and fully under Muslim law and *ulama* authority. Although his government, unlike Mali's, was highly centralized, Sunni Ali favored a more traditional balance of power in which the interests of Muslim and non-Muslims were heeded.

Upon Sunni Ali's death, Songhai was taken over by the Muslim general Askia Muhammad Touré (r. 1493–1528), who created a centralized government, continued the expansion of the kingdom, and increased the importance of some of its major cities as trading, religious and educational centers. The Songhai Empire remained powerful until the late 16th century under the ASKIA DYNASTY, a succession of Muhammad Touré's descendants.

See also: KINGDOMS AND EMPIRES (Vols. II, IV); KINGDOMS AND EMPIRES OF THE WEST AFRICAN SAVANNA (Vol. II); SALT TRADE (Vol. II); SONGHAI (Vol. III); TRANSSAHARAN TRADE ROUTES (Vol. II).

Soninke (Sarakole, Serahuli, Marka, Wakore)

Northern MANDE peoples (in contrast to the southern Mande, or Malinke) who founded many of the cities and kingdoms that comprised the ancient GHANA EMPIRE, originally called Ouagadou, in West Africa. Early Soninke peoples developed IRON tools that allowed them to establish thriving farming communities. The founding of an-

cient Ghana, perhaps as early as 200 CE, may in fact have been a response by the Soninke farming communities to the threat of raids by BERBERS of the western Sahara.

Originally, the Soninke were not converts to ISLAM but had established close, generally peaceful trading contacts with Muslim GOLD traders as early as the eighth century. The trans-Saharan gold trade was extremely lucrative, and through time Muslims came to possess prestigious administrative positions in the Ghanaian high court. The majority of the Soninke population practiced a traditional polytheism, but the ascension of Muslims in the ruling structure of the kingdom encouraged many to convert.

It is speculated that *Soninke*, a name that the founders of Ghana would not have called themselves, comes from "Sonni." The Sonni were a people who became a ruling dynasty of the SONGHAI kingdom of GAO in the 14th century. In the late 15th century the Sonni were chased from Gao by Askia MUHAMMAD TOURÉ (c. 1493–1528), and the name *Soninke* may have been used to designate the "fugitive Sonni."

By the middle of the 11th century the kingdom of Ghana was at its height of power, and the Soninke controlled an area that stretched from the SENEGAL RIVER in the west to the Niger River in the east, and from JENNE in the south to the important trans-Saharan trade outpost of AUDAGHOST, to the north.

In 1055 Audaghost was raided by the ALMORAVIDS, a dynasty of SANHAJA BERBERS led by Abu Bakr (d. c. 1087). This act led to a period of unrest that came to a head, in 1076, when the Almoravids conquered the Ghanaian capital of KUMBI SALEH and began a large-scale conversion of the Soninke people to Islam. From the time of the Almoravid conquest of Ghana to the middle of the 12th century, the Soninke lost their control over the Ghanian gold trade and began to be torn by internal dissent and civil war. Many of the Soninke groups that rejected Islam migrated south and west, away from Kumbi Saleh, and east to the fertile lands along the Niger valley.

By the beginning of the 13th century a large percentage of the Soninke who had remained in Ghana were Muslims, but their kingdom had weakened to the point that they were defenseless against an invasion from the south by the SUSU people, led by their vehemently anti-Muslim leader SUMANGURU (d. c. 1235).

See also: SONINKE (Vol. III).

Sorko SONGHAI fishermen who lived and worked in the Niger River valley during the time of the Songhai Empire, providing TRANSPORTATION to traders on the river. The Sorko were among the inhabitants of one of the largest African empires of precolonial times, the Songhai Empire, located in what is presently the Republic of MALI. As one of the groups of Songhai, the Sorko may have been descended from the people of the ZA kingdom, which ruled the area from around 800 to 1300. They subsisted by fishing in the Niger River and lived in small communities in the river valley. The Songhai Empire became a trading power, and the Sorko capitalized on the GOLD and SALT TRADE by controlling transportation on the Niger River during this time. Though ISLAM was introduced in the Songhai Empire, perhaps as early as the latter half of the 11th century, most Sorko people did not convert.

South Africa Present-day country covering about 470,700 square miles (1,219,100 sq km) that is bordered by the Atlantic Ocean to the west, the Indian Ocean to the east and south, the countries of BOTSWANA and ZIMBABWE to the north, NAMIBIA to the northwest, and MOZAMBIQUE and SWAZILAND to the northeast.

The oldest indigenous people in the region that is now South Africa are the San, who were present while South Africa was still in the midst of the last Ice Age, some 20,000 years ago. With no hereditary leaders, they lived in fluid bands whose numbers would vary from about 20 to 50 members, depending on the availability of FOOD. Descendants of the original San still live in the KALAHARI DESERT.

About 2,000 years ago the cattle-raising KHOIKHOI people migrated southward, perhaps from Botswana, and settled mainly in the southern coastal region. This Khoikhoi migration put pressure on the hunter-gatherer San. Some San made their peace with the Khoikhoi, intermarrying and becoming full members of the Khoikhoi community; other San fled to less hospitable desert or mountainous areas; still others turned to brigandage and raided the herds of the intruders.

As Bantu-speaking peoples migrated into their lands, beginning during the fifth to eighth centuries, the Khoikhoi engaged in extensive trade, bartering their fat-tailed sheep and cattle for the IRON and COPPER they used to make tools, weapons, and bodily adornments. Sources record that the Khoikhoi even traded with the coastal peoples of present-day Mozambique to obtain *dagga* (cannabis), which they grew and used for trade. Although they were pastoralists, Khoikhoi settlements often numbered several hundred people and featured a more hierarchical style of leadership than San settlements, which had one chief elder governing in consultation with other elders. Groups, however, responded flexibly to new circumstances; as the Khoikhoi moved in search of better pastureland, patrilineal bands often broke away to start their own communities.

The southward migration of the Nguni, a cluster of Bantu-speaking peoples perhaps from the CONGO BASIN, started as early as the fifth century. This second influx of peoples is best regarded not as a sudden invasion but as the slow, southward movement of farmers in search of new farmland and grazing land. In a common pattern, the Bantu speakers sometimes shared resources and sometimes went to war for resources with the people they encountered. Intermarriage was common. At times even the Bantu languages commingled with the local tongues. Unique to the Nguni branch of the Bantu language family are imploded clicking sounds, which became part of the Nguni tongue through intermarriage with the Khoikhoi, whose language is a click language.

The Bantu-speaking peoples who moved into South Africa in the Early Iron Age first settled in low-lying areas, such as river valleys and the coastal plain, which responded well to slash-and-burn AGRICULTURE. From the 11th century they began to settle the grasslands north of the Drakensberg Mountains and on the interior plateau, where they began to build villages of stone and assume a more settled lifestyle. Cattle-raising increased in social and economic importance at this time. Cattle grew to be a concrete and highly visible sign of wealth; they were used as a source of milk and hides but rarely as a source of meat and were generally killed only at ceremonial occasions. The most important uses of cattle were as bride-

wealth, or *lobola*, paid to the FAMILY of a man's new wife, and as tribute paid as the result of war.

The Bantu-speaking people were also very successful farmers, a factor that allowed their settlements to grow larger and more numerous than those of their San or Khoikhoi neighbors. Hunting and domesticated herds of sheep and goats provided meat; those who lived on the coast fished and gathered shellfish. Their farms supplied beans, sorghum, millet, and melons, along with other produce. In this way the Bantu-speaking peoples managed to maintain an ongoing supply of food despite the threat of drought, crop failure, and famine.

Some Bantu speakers' settlements were quite large. Archaeologists have found evidence of seventh-century villages of several thousand people each. One, at Toutswe in present-day Botswana, consisted of cultivated lands and cattle pastures. Evidence suggests that the inhabitants worked iron and traded with peoples as far distant as the Indian Ocean coast.

Starting about 800 CE Arab traders in search of IVORY and other exotic products established small trading towns on the coast of present-day TANZANIA and Mozambique. The beads they offered in trade have been found in villages in the interior. The LIMPOPO RIVER, which today separates northern South Africa from Botswana and Zimbabwe, became a conduit for trade between the coastal regions and the interior. Many large Bantu-speaking communities arose around the beginning of the 11th century just south of the Limpopo River. The most important of these were the city-states of Bambandyanalo and MAPUNGUBWE. In addition to extensive farming and cattle raising, the residents of these states produced fine GOLD and copper work and engaged in considerable long-distance trade.

Mapungubwe has been called South Africa's first city. It was founded in about the year 1000, probably as a trading town, and was abandoned around 1200, when GREAT ZIMBABWE, to the north, began to dominate local trade. At its height, the population of Mapungubwe reached 10,000. The wealthy lived up the hill at the center of the city, and the commoners lived in the valley below. Archaeologists have unearthed lavish burial goods, including a gold rhinoceros, from the graves of the wealthy.

In general, those peoples who settled inland tended to cluster around trading towns that were near sources of water. Those who settled the coastal plains lived in smaller, more scattered towns and moved often to find new grazing land. By 1600 all of present-day South Africa had been set-

tled. The coast was inhabited by Nguni, one of whose most famous clans became the mighty Zulu people, the largest ethnic group in contemporary South Africa; the north, west, and south had been settled by other Bantu-speaking peoples, the Sotho and their westerly branch, the Tswana. The west and southwest was populated by Khoikhoispeaking peoples. Portuguese travelers and shipwrecked sailors reported encountering large towns and relative prosperity.

See also: Arab Coastal Trade (Vols. I, II); Bantu expansion (Vols. I, II); Bride-Wealth (Vol. I); Cattle (Vol. I); Nguni (Vol. III); San (Vols. I, III); Sotho (Vols. III, IV); South Africa (Vols. I, III, IV, V); Zulu (Vols. III, IV, V).

Further reading: Leonard Thompson, A History of South Africa (New Haven, Conn.: Yale Univ. Press, 2001).

stool, royal Symbol of the power of a chief or king; thought by some traditional believers to be the repository of the king's spirit or soul. In other cultures, the stool would be the equivalent of a crown. Only royalty and other figures of high social stature have the right to sit during rituals or other court ceremony.

Many of the peoples of West Africa, including those of the powerful empires of ancient Ghana, Mali, and Songhai, as well as smaller kingdoms such as Tekrur and those of Yorubaland, believed that their kings possessed both secular and religious authority over their subjects. The royal stool was a reminder that members of the royal family once sat on the backs of subjects during their highly ritualized court ceremonies.

Among the AKAN people of present-day GHANA, a new king carved a stool for himself as part of his coronation ceremony. The stool was the symbol of his authority while he was alive; on his death, his stool was blackened and kept at the shrine of his ancestral spirit. Each lineage group had an ancestor shrine containing blackened stools.

Use of a royal stool and a war stool among the GADANGME of the Gold Coast of West Africa has been traced to 1610. The Portuguese explorer Diogo Cão noted in 1487 the use of an IVORY royal stool by the king of the Kongo at his capital at Mbanza.

Among the LUBA and Songye peoples of present-day Democratic Republic of the CONGO, the stool was traditionally designed so that the ruler's feet never touched the ground, thereby protecting him from illness. The stool itself was carved with a human figure holding up the seat, a sign that the ruler had power over his people. If a usurper stole the king's stool, he could claim the authority that went with it. Accordingly, royal stools were always safeguarded by trusted officials and rarely used in public.

See also: DIVINE RULE (Vols. I, II); GOLDEN STOOL (Vol. III); OSEI TUTU (Vol. III).

sub-Saharan Africa Term used to describe the part of the African continent that lies south of the great SAHARA DESERT. Sub-Saharan Africa begins where the southern edge of the Sahara meets the SUDAN (between approximately 15° and 18° N latitude) and stretches to the CAPE OF GOOD HOPE, at the southern tip of SOUTH AFRICA.

Sudan, the An inexact term for the geographical area just south of the Sahel, or southern borderland of the SA-HARA DESERT; not to be confused with the modern country known as the Republic of the SUDAN. Arab geographers and historians from the eighth century describe a land south of the Sahara as BILAD AL-SUDAN, or "Land of the Blacks." Originally Bilad al-Sudan referred to the trade region that contained the southern ends of TRANS-SAHARAN TRADE ROUTES; northern ends were controlled by Arab traders. Early trade items in the Sudan included shells, IVORY, beads, salt, cloth, GOLD, slaves, and kola nuts.

The Sudan is often broken into three areas: the western Sudan, the central Sudan, and the eastern, or Nilotic, Sudan. The western Sudan includes the coastal region around the mouth of the SENEGAL RIVER to west of the Niger bend. Important kingdoms of western Sudan included the GHANA EMPIRE, the MALI EMPIRE, with its important trade center at TIMBUKTU, the SONGHAI Empire, with its capital at GAO, and the MOSSI STATES.

The central Sudan includes the region west and north of Lake Chad. Kingdoms of the central Sudan included KANEM-BORNU and the HAUSA STATES. The FULANI, a pastoralist people who also settled in parts of the western Sudan, ruled over areas from Lake Chad to the Atlantic Ocean.

The eastern Sudan begins around the hills near ENNEDI and extends eastward to include DARFUR and the expanse of land around the White Nile and Blue Nile rivers. Some geographers and historians stretch the eastern Sudan all the way to the Red Sea, which would make the coastal trading kingdom of AKSUM, near the Red Sea, an eastern Sudanic kingdom.

See also: DYULA (Vols. I, II, III, IV); KINGDOMS AND EMPIRES OF THE WEST AFRICAN SAVANNA (Vol. II); SAHEL (Vol. I); TAKEDDA (Vol. II); TA'RIKH AL-SUDAN (Vol. III).

Sudan, Republic of the Country measuring approximately 966,800 square miles (2,504,000 sq km) located in northeastern Africa. It is bordered by EGYPT and LIBYA to the north, ETHIOPIA and ERITREA to the east, CHAD and the CENTRAL AFRICAN REPUBLIC to the west, and KENYA. UGANDA, and the Democratic Republic of the CONGO to the south. The Republic of the Sudan is the largest country in Africa. The city of KHARTOUM is the capital.

In the seventh century Sudan was made up of small, independent kingdoms and principalities. The oldest of these were Nubia south of the First Cataract of the Nile. the Makoritae at Old Dongola, and the kingdom of the Alodaei around Soba on the Blue Nile. The Makoritae and Nubians later merged to form the kingdom of MAQURRA. About 600 CE Arab Muslims conquered Egypt and controlled Nubia. This led to an influx of Arab MERCHANTS and Muslim religious leaders. By the early 1500s the last of the Christian North had come under Muslim control. In the 1500s Black Muslims called Funj conquered a large part of Sudan. At the same time many African groups, including the DINKA, Shilluk, Nuer, and Azande, settled in central and southern Sudan.

See also: SUDAN, REPUBLIC OF THE (Vols. I, III, IV, V).

Sufism Ascetic and mystical movement within ISLAM. Two central concepts in Sufism are tawakkul and dhikr, which refer to the believer's need for total reliance on God (Allah) and perpetual remembrance of God. The Sufi's desire is to achieve a direct personal experience of God by creating feelings of divine intoxication and restoration during prayer. The rise of the Sufi movement is explained by some authorities as an organized attempt among pious Muslims to add a spiritual dimension to what believers felt was a growing secularism among Muslims during the early UMAYYAD dynasty. From their capital in Damascus, Syria, the Umayyads ruled the Arab empire, also known as the Caliphate, between about 661 and 750.

The Sufi Rifaiyya order, named after its founder, Ali al-Rifai (1106-1182), was extremely widespread, with adherents in EGYPT, Syria, Palestine, and elsewhere in the Near East. Members of this order became famous for their extreme practices, such as eating live snakes and handling fire. The Shadhiliyya order, named after its founder, Abu el-Hasan Ali al-Shadhili (1196-1258), became popular in North Africa, Arabia, and Syria because of its tolerance of syncretism, or a combination of new and old beliefs, among converts.

Through the efforts of Sufi missionaries, Islam was extended into SUB-SAHARAN AFRICA; they met with success because they were more willing than the strictly dogmatic adherents of Islam to integrate aspects of traditional indigenous religions into their religious practices.

See also: ISLAM, INFLUENCE OF (Vols. II, III, IV, V); RELIGION (Vol. II); SUFISM (Vols. III, IV).

Sulayman, Mansa (Sulayman Nar) (r. 1341–1360) Muslim ruler of the ancient Mali Empire

According to tradition Sulayman should have become ruler of the MALI EMPIRE when his brother, Mansa MUSA I, died in 1337. Mansa Musa broke with tradition, however, and left the kingdom to his son. As a result Sulayman had to wait four years to take the throne.

Medieval traveler IBN BATTUTA (c. 1304-c. 1369) called Sulayman "a miserly king" because he failed to greet the arriving traveler with a customary hospitality gift in a timely manner. However, Sulayman apparently was not miserly in other areas, since Ibn Battuta also described one of Sulayman's opulent palaces as a "most elegant" building.

Elsewhere, Ibn Battuta noted a ceremony involving Sulayman that included hundreds of people, MUSIC, and much fanfare. It was further noted that no common person was allowed to speak to Sulayman. Instead, the commoner spoke to an interpreter, who in turn spoke to another, who was then allowed to address the ruler.

During Mansa Sulayman's reign Mali was at its safest and most powerful, able to expand its trade and to convert many neighboring people to ISLAM. Both Mansa Musa and Mansa Sulayman increased the scope of Islam in the empire by encouraging the development of Islamic learning and by supporting the building of mosques.

Sulayman died in 1360. The civil war that was fought to determine his successor ultimately was won by Mari-Djata II, a ruler whose reign nearly ruined the kingdom. Sulayman's death, therefore, is often considered to mark the beginning of the decline of the empire of Mali.

Sumanguru (Sumanguru Kante, Sumaoro Kante) (d. c. 1235) Ruler of the kingdom of Kaniaga, in what is now southwestern Republic of Mali

The leader of the Kante clan, a group of SUSU people, Sumanguru conquered several small Susu states that had once paid tribute to the GHANA EMPIRE, which was then in decline. Sumanguru molded these states into a single kingdom called Kaniaga. About 1203 he captured Kumbi saleh, Ghana's capital. It is thought that the ambitious Sumanguru hoped to gain control over the profitable trade routes to Muslim-controlled North Africa.

According to many accounts, Sumanguru was a cruel and tyrannical ruler. His inability to maintain order caused discontent among the SONINKE people, who began to leave the region. In addition, Sumanguru's strict adherence to traditional Susu religious practices alienated Muslim traders, who soon abandoned Kumbi and established JENNE and WALATA as important trading centers.

Around 1235 the MANDINKA king, SUNDIATA (r. 1235–1255) challenged and defeated Sumanguru in the Battle of KIRINA, in present-day Republic of MALI. This victory led to the foundation of what became the vast MALI

EMPIRE, which began a period of rapid expansion under Sundiata's leadership.

Sundiata (Mari Diata, Mari Jata) (r. 1235–1255) Conqueror of the Ghana Empire and founder of the Mali Empire

About 1203 the small SUSU kingdom of KANIAGA, under the leadership of SUMANGURU (d. c. 1235), successfully invaded and conquered KUMBI SALEH, the weakened capital of the once-powerful GHANA EMPIRE. However, Sumanguru's greed ultimately led to Kaniaga's downfall. As king he overtaxed commerce and caused most of the traders to leave the territory and migrate about 100 miles (161 km) north to WALATA.

After occupying Ghana, Sumanguru turned his armies against the nearby small kingdom of Mali, located to the east of Ghana. According to traditional tales and legends, Sumanguru killed the princes of Mali, sparing only one, the handicapped Sundiata. During a period of intense training and study, Sundiata overcame his disability and organized an army of his own, which was made up mostly of hunters whose respect he had earned by his bravery and skill.

Sundiata ultimately embarked on a campaign of conquest and seized several small states near Mali, including WANGARA, Labe, and the BAMBARA kingdom. With each conquest he annexed the conquered army to his own, thus building a sizable military force within a relatively short time. By 1234 he was ready to challenge the Susu for primacy in the western SUDAN. He returned home in triumph and was immediately viewed as a threat by Sumanguru, who, in 1235, fought with Sundiata. Sumanguru was killed at the decisive battle of KARINA (near modern Koulikoro). In 1240 Sundiata seized and razed the city of Kumbi and conquered all of what remained of the Ghana Empire.

While Sundiata did not lead another expedition of conquest after 1240, he proved to be an able leader. Indeed, through the wise utilization of his army and generals, Sundiata directed the kingdom of Mali to become the MALI EMPIRE. This successful period of growth lasted until his death, about 1255.

See also: KINGDOMS AND EMPIRES (Vols. II, IV); KINGDOMS AND EMPIRES OF THE WEST AFRICAN SAVANNA (Vol. II).

Sunni See Maliki sunni doctrine.

Susu (Soso, Soussou, Soosoo) Mande-speaking ethnic group that dominated the Ghana empire for a brief period in the 12th and 13th centuries. The Susu settled throughout parts of present-day guinea, sierra leone, and senegal.

As Ghana's regional power disintegrated toward the end of the 12th century, the Susu, operating from their capital at Susu, north of BAMAKO, began to dominate the Soninke people who populated the southern provinces of the declining empire. According to Susu oral tradition, a Susu king named Kemoko united his people with the people of KANIAGA, creating a union that ruled the region for nearly 50 years. Kemoko's son, SUMANGURU (r. c. 1203–1235), continued the conquest of the regions once controlled by Ghana.

The Susu people were animists who largely resisted conversion to ISLAM, even as Muslims began to maintain a strong presence in the SONINKE provinces. Sumanguru proved to be an especially ardent believer, beheading as many as nine of the Muslim kings who opposed his rule. Today, however, about 85 percent of the Susu in Africa are devout Muslims, having been converted by the FULANI in the 18th century.

The Susu reign was short-lived, as the MANDINKA king, SUNDIATA (d. 1255), triumphed over Sumanguru's forces around 1235. By 1240 Sundiata had conquered all the territory that had been controlled by the Susu just a few decades prior.

See also: SUSU (Vol. III).

Swahili Coast Area along the East African shoreline on the Indian Ocean that developed an interconnected trading society between the eighth and 15th centuries. The Swahili Coast extends, at a width varying from 12.4 to 124 miles (20 to 200 km) over a distance of 1,864 miles (3,000 km), from 1° N, in southern SOMALIA, to 25° S, at the mouth of the LIMPOPO RIVER (roughly, from MOGADISHU, in Somalia, to Cape Delgado, in MOZAMBIQUE).

The major communities were Shanga and Manda, as well as the island communities of PATE, Siyu, Faza, and LAMU, which represented the northern reaches of the region. South of these, near the Tamu River, were the mainland communities of Shaka and Urgwana, with MALINDI, MOMBASA, Vumba, and Utondwe occupying the central coast. Further to the south, representing the other end of the area, lay KILWA and ZANZIBAR.

The history and culture of the Swahili Coast always have been interrelated with its geography and ecology. For one reason, this is because the land has never been more than marginally arable, and even the narrow strip of land that can be used for AGRICULTURE produces satisfactory yields only at the expense of intense LABOR. Over the

centuries, the basic regional crop has been rice, with the region's poor relying more on millet, sorghum, cassava, and maize. As a result of these conditions, the people of the coast always have tended to be small-time farmers or even just gardeners rather than full agriculturalists. Fishing and trade have been the mainstay of the regional economy.

Beyond this, the topography effectively divides the region into two distinct but related areas. The first is the seacoast proper, which has been the location of the various merchant communities for which the Swahili Coast is famous. These towns, built primarily of one form of stone or another, have long been inhabited by a mixed population that has looked to the sea for its livelihood. Beyond this, between the coast and the vast interior, was what have long been known as the "hinterlands." These lands served as a buffer between the coast and the interior, and its peoples not only helped protect the coastal communities from hostile attacks from inland populations but also served as intermediaries in the active trade that went on between the interior and the coast.

Language, People, and Culture The name Swahili means "people of the coast" and derives from the Arabic word sahel, meaning "coast." Swahili represents a collection of diverse and widely scattered peoples who share a common history and Religion but who are especially closely related because of their shared language, KISWAHILI. Swahili culture and the Kiswahili language spread throughout the region through trade and migration.

The people of the Swahili Coast have been, for centuries, the product of a mixture of ethnic groups and cultures. The original population probably was made up of hunter-gatherers. They were followed, long before the beginning of the common era, by pre-Bantu, Cushitic -speaking pastoralists, the people who probably constructed the first permanent settlements in the region. After them, probably during the first or second century, came Bantuspeaking groups from the northwestern Congo.

Early Swahili communities around the ninth century generally consisted of villages located along the coast or on small islands just off the coast. Farming, including the cultivation of crops like sorghum, millet, bananas, and sugarcane, and fishing were the main means of subsistence. There was also some small-scale trade of POTTERY and IRON tools between neighboring villages. Despite their proximity to the coast, these villages were not yet able to conduct extensive overseas trade. Commercial activity was generally restricted to exchanges of goods within the local complex of villages.

Another early model of Swahili culture is the culture of the SHIRAZI ARABS of the northeastern African coast. They dominated coastal trade along the Indian Ocean from the eighth to 11th century. Their proximity to the ocean also allowed them to gradually develop an international maritime economy that separated them from their

inland counterparts. Upon their arrival in Kilwa, off the coast of Zanzibar, the Shirazi offered gifts to, and began trading with, the original Bantu-speaking mainland inhabitants, whom earlier Arab traders had called ZANJ, or "Blacks."

Glass beads unearthed in BOTSWANA, on the Zimbabwe Plateau, and at various sites in SOUTH AFRICA offer evidence that trade with the interior started as early as the eighth century.

During the first half of the second millennium, Swahili trade rapidly expanded to include captives, GOLD, IVORY, and leopard skins, which were exchanged mostly for Arab glass, pottery, and gold. Later, Swahili trade expanded further to include African hardwoods like sandalwood and ebony. Trade routes at this time extended as far east as China and India. As a result, a few Swahili Coast families became wealthy, claiming royal titles and authority.

Although little evidence exists of the widespread penetration of ISLAM among the Shirazi, the group was known to invoke forms of Islamic ritual and magic to prevent the previous landowners from reclaiming their land. These practices and rituals became models for future Swahili groups in their dealings with existing landowners.

The development of Swahili culture was subject to tension between village and town life. Early Swahili communities were homogeneous and agrarian, with most members either related or familiar enough that disputes could generally be resolved through informal discussions by elders. However, as maritime trade developed, once-small coastal farming communities were steadily replaced or absorbed by larger towns. These communities became diverse urban centers, attracting migrants from a variety of ethnic and occupational backgrounds. Local and egalitarian ideals gave way to class and status-based institutions, which led to conflict between old and new inhabitants. Yet, these competing groups were mutually bound by the framework of the Swahili culture and language.

This mixture of diverse groups began to emerge as a recognizable entity—the Swahili—about 1100, with the general acceptance of Islam and the appearance of Kiswahili, the modern Swahili language. The various groups within the Swahili mix are diverse socially, politically, and economically. But they have, over time, been amalgamated quite successfully, primarily through marriage, patronage, and conversion to Islam.

Islam was widely adopted by the culture around the turn of the 12th century, especially along the Somali

coast. The influence of the religion was widespread and transcended local governing bodies. Although several important Swahili commercial city-states, including Kilwa, SOFALA, Malindi, and Mogadishu, became rich and powerful trading centers, there is no indication that any of these cities ever aspired to become an empire or possess unilateral authority.

Political Organization The many towns up and down the Swahili Coast never really united into a single state. Instead, they formed a network of independent communities, each with its own government, trade relationships, and so on. Except for Lamu, which was gov-



The triangular lateen sail of the dhow, a common sight up and down the Swahili Coast, enabled the ship to steer into the wind. Arab traders used ships of this type to pursue Indian Ocean trade. © David G. Houser/Corbis

erned by a type of oligarchy, each town was ruled by its own king or queen. These monarchs had limited powers, which involved trade and economic affairs as well as government and justice. It frequently fell upon the monarchs, for example, to bring together the various parties involved in both single business deals and long-term trade agreements. These kings and queens were so involved in their community's economic life, in fact, that they often housed—within the ground floors of their palaces—goods that were being warehoused before or after shipment.

Like the monarch, those holding other positions of authority often obtained these positions through heredity. However, they were awarded in ways that would help maintain the balance of the various ethnic groups within the community.

Trade The backbone of the Swahili Coast's economy was long based on trade. Swahili traders mastered a mercantile network that stretched from the African interior to Arabia, India, and beyond, dealing in everything from gold, ivory, and slaves to textiles, ironwork, and even Chinese porcelain. Throughout the centuries, however, the Swahili functioned primarily as brokers and intermediaries, as facilitators rather than as primaries in the countless dealings with which they were involved.

One of the more interesting facets of Swahili culture was its ironwork, which included both carbon steel and cast iron as well as more familiar ironwork. Dating back to at least the 10th century, Swahili ironwork was described in detail by several Arab geographers, historians, and scientists. Swahili smiths carried out the smelting process in bowl furnaces, where the raw ore was melted and refined. Using small crucibles, the smiths then heated the "bloom," as it was called, until it was liquefied.

The refined iron was then cooled and, often, transported elsewhere for finishing. There, in other towns and villages, it was forged into the desired shapes. As it did elsewhere, the creation of iron remained, among the Swahili, a specialized activity, often shrouded in mystery. But, given the commercial orientation of Swahili culture, it is not surprising that their sophisticated ironwork gave rise to a prosperous trade.

The trading system maintained by the Swahili was based, essentially, on personal rather than market, polit-

ical, or corporate relationships. As a general rule, each merchant established a relationship with an "opposite number," someone, like himself, who had wealth, social position, honor, and even the trust and respect of his fellow citizens. Helping them do this was the fact that, regardless of where they might be located, the trading partners tended to have much in common with their opposite numbers. Swahili Coast merchants shared a common religion and culture (Islam), they had common values, and they even employed common business practices. In addition, many of these relationships were long-lasting, frequently being cemented through marriage and FAMILY ties.

The trade carried out by the Swahili was complex, ranging from simple coastal voyages and exchanges to trips taking them to India, Southeast Asia, and beyond. To begin with, Swahili trade had to be organized on the basis of the prevailing monsoon winds. The northeast monsoon, which runs from approximately November to March, leads to hot, dry, rainless weather. This provided the perfect weather and winds needed to carry ships from India and Arabia to the shores of East Africa. This season was followed by a period of heavy rainfall, lasting from April to June. During this period, only limited coastal sailing was possible. Finally, there was the season of the southeast monsoon. Lasting from July to September, it was the time when ships could make the voyage north and east, carrying African goods to far away markets in Arabia and Asia.

In truth, however, even with the knowledge of this seasonal pattern, sailing was never easy. The dates for the different monsoons varied from year to year. As a result timely and reliable shipping required careful planning, as well as experience. Otherwise, cargoes could rot on board a becalmed ship. Or, equally ruinous, ships could get stranded, leaving cargoes unable to be delivered at one end of the voyage and unable to be picked up at the other.

The actual sailing done by the Swahili captains and MERCHANTS was equally complex. But the Swahili solved their problems with skill and knowledge rather than with machinery and technology, maneuvering their simple lateen-sailed ships across remarkable distances. They navigated the coast of East Africa the same way, using experience rather than compasses and other instruments as their guide.

See also: SWAHILI COAST (Vol. III, IV).

Swaziland (Kingdom of Swaziland) Southern African country measuring approximately 6,700 square miles (17,400 sq km) and bordered to the north, west, and south by SOUTH AFRICA and to the east by MOZAMBIQUE. Archaeological evidence indicates that, by about 100 BCE, ironworking, Bantu-speaking people had begun

216 Swaziland

settling in coastal villages near Maputo, in present-day southern Mozambique. However, it wasn't until about 300–400 CE, during the middle of the period of BANTU EXPANSION, when agricultural peoples moved into the

higher elevations of the Swaziland region. Despite this migration, the area remained sparsely populated until the 18th century.

See also: SWAZILAND (Vols. I, III, IV, V).

T

Tadmakka (Tadmekka, Es-Souk) Trading town in West Africa. Tadmakka's strategic location along the Trans-Saharan trade routes between Gao, on the Niger River south of the Sahara, and Tarablus al-Gharb (modern Tripoli), on the coast of the Mediterranean Sea, helped the city maintain its importance while it was subject to the rule of the Mali Empire. Trade Caravans traveled from east to west and from north to south along the various routes that crossed the Sahara, passing through Tadmakka on their way. The region surrounding Tadmakka was also known for its Salt Mining.

Taghaza Important salt-mining village in the central SAHARA DESERT, located in present-day MALI, close to the Mauritanian border. Because salt was an important trade commodity, as early as 500 CE Taghaza became a major point in the GOLD and SALT TRADE. Originally the Taghaza SALT MINING operations were controlled by the Massufa Berber people. However, in the early 14th century, under the reign of Mansa MUSA I (r. 1307–1337), the MALI EMPIRE took control of the Taghaza region and the trade routes leading to the mines from the south.

About 1352 IBN BATTUTA, the famous Muslim traveler, visited Taghaza. He described the village as an unattractive, desolate place of sand, with salty water and no trees. He reported that houses were built from blocks of rock salt, with roofs of camel skins. He also described how salt was mined almost exclusively by slaves, whose work was dangerous and exhausting.

In the 15th and 16th centuries the SONGHAI Empire, which displaced the Mali Empire as the major power in the region, extended its dominance into the desert and

appointed a governor in Taghaza. Rule later would pass to MOROCCO when the Songhai Empire fell in 1591.

See also: SLAVERY (Vol. II).

Takedda (Takadda, Tigidda, Azelik) Major trading center in the western SUDAN beginning in the seventh century. With the expansion of the MALI EMPIRE during the 14th century, Takedda also became a major site for the mining of red copper, which was exported from Takedda throughout West Africa.

During the ninth century Takedda was a center for Muslim missionaries from North Africa seeking to convert the peoples of the western Sudan to ISLAM. Takedda was also a trading center at the start of one of the main TRANS-SAHARAN TRADE ROUTES. The route originated in Takedda and ran north through Ghat, in present-day LIBYA. From there it continued on to Wargla, in present-day northern ALGERIA, thereby linking the MAGHRIB with the Sudan. Along the trade route that ran east-to-west through Takedda, GOLD was brought from the WANGARA GOLD FIELDS of the GHANA EMPIRE.

In the 10th century Takedda was ruled by SANHAJA BERBERS. Unlike the Sanhaja rulers, however, the ordinary inhabitants of the city were of Tuareg descent and were followers of Islam. Later, merchants from the Mali Empire, located to the west, traded extensively at Takedda. Indeed, it was Mali's ruler Mansa Musa I (r. 1307–1337) who apparently realized the vast income potential of Takedda's COPPER resources. Sold to various peoples to the south, the city's red copper added to Mansa Musa's already considerable fortune and helped finance his architectural endeavors and other projects.

Meanwhile, Takedda was where gold was shaped into bars and sold at wholesale prices. Copper also was a familiar commodity, sold at rates based upon the weight of gold. The buyers came from a vast area. In parts of the Sudan, for example, small pieces of Takedda copper were used as currency. Elsewhere, there is evidence that copper from Takedda was transported as far south as present-day NIGERIA, to YORUBA and the IGBO territories. The Igbo needed the copper to make the BRONZE alloy they used to create statues. Takedda copper also reached as far east as EGYPT, where it was exchanged for cloth.

Tanga Port city in present-day Tanzania, located on the Indian Ocean's Pemba Channel. Although archaeological evidence suggests settlements in the area dating back to the Early Iron Age (c. 1000 BCE), Tanga proper was not established until the 14th century, when it was founded by Persian Traders. Along with the other ports along the SWAHILI COAST, Tanga was part of an extensive trading link between the interior of East Africa and lands as far away as China. Evidence of the extensive nature of this trade includes the elaborate GOLD decorations in the homes of local Merchants and the presence of Chinese porcelain.

See also: Chinese trade (Vol. II); Indian ocean trade (Vol. II).

Tanganyika, Lake Freshwater lake located on the border between present-day TANZANIA and the Democratic Republic of the CONGO. Various nomadic clans of Bantuspeaking hunter-gatherers lived on the eastern shores of Lake Tanganyika before the 15th century. Archaeological evidence suggests that the ancestors of the Lega people lived on the eastern shores of the lake during this period, as well as on the shores of Lake Kivu, to the north. These peoples lived in socio-political structures known as *bwami*, which constituted a collective moral and political authority that later gave rise to concepts of kingship.

See also: Great lakes region (Vol. III); lakes and rivers (Vol. I); rift valley (Vol. I); tanganyika, lake (Vol. I).

Teda (Toda, Todaga, Todga, Tuda, Tudaga) Ethnic group of the Tibesti Massif in modern-day northern Chad. The Teda live a solitary existence in the mountainous plateaus of the remote Tibesti, close to the Transsaharan trade routes. They are divided into a number of clans with no central authority.

Historically the Teda were nomadic pastoralists who also raised crops such as dates and grains. However, before the period of European colonization, they extracted payment from the CARAVANS that crossed their isolated lands and served as a conduit for captives being exported to

EGYPT, the MAGHRIB, and IFRIQIYA, in TUNISIA. A seventh-century Arab chronicle mentions the region, but sources do not mention the Teda people living there until the 13th century. It is speculated that the Teda migrated into what is now Chad from desert oases in LIBYA and further west in the SUDAN. The Teda are Muslims whose conversion occurred during the early days of ISLAM. The DAZA people, also trans-Saharan traders, are a Teda subgroup.

See also: pastoralism (Vol. I); slavery (Vol. II); tibesti (Vol. III).

Tekrur (Takrur) Kingdom and empire (c. 900–1700) established by the TUKULOR people in the valley of the SENEGAL RIVER. Though the Tukulor established a powerful Islamic kingdom in western Africa, the state was controlled first by the GHANA EMPIRE and then by the MALI EMPIRE. The Tukulor people first inhabited the Senegal River valley about 800, supplanting the FULANI, though some Fulani people settled in Tekrur and became Tukulor. In the 11th century the Tukulor became the first people of the Senegal River area to convert to ISLAM, and the Tekrur kingdom became known as an Islamic state.

Tekrur came under the control of the Ghana Empire after the SONINKE people gained control around the year 700. During the decline of the Ghana Empire (c. 1100 to c. 1200) Tekrur declared its independence, as did other Ghana states. After the fall of the Ghana Empire, Tekrur was conquered by the Mali Empire, around 1300, when the rulers who succeeded SUNDIATA (r. c. 1235–1255) followed his practice of expanding the kingdom.

See also: KINGDOMS AND EMPIRES (Vols. II, IV); KINGDOMS AND EMPIRES OF THE WEST AFRICAN SAVANNA (Vol. II); WOLOF EMPIRE (Vol. III).

Tenkodogo See mossi states.

Thulamela Archaeological site that lies within the boundaries of the modern Kruger National Park in SOUTH AFRICA. Important skeletal remains and other artifacts have been found at Thulamela, which takes its name from the VENDA language and means "place of birth." The first occupants apparently came to the site during the 13th century, and it was populated, at times densely, until the mid-1600s.

Among the early discoveries at Thulamela were a GOLD bracelet and beads dating from 1240 to 1630. Later, two skeletons were uncovered. The first belonged to a female who was approximately 43–50 years of age and in apparently good health when she died. The other was of a man, possibly a ruler. It is thought that his body, following Venda custom, was allowed to decompose in another area before being moved to this site.

thumb piano Musical instrument found all over Africa that is also known variously as the mbira, *sanza*, *likembe*, and *timbrh*. The thumb piano apparently was invented by the KHOIKHOI about 1,000 years ago. Since then it has spread to most of SUB-SAHARAN AFRICA. It is especially important to the SHONA peoples of present-day ZIMBABWE.


A thumb piano is made by fastening five to 28 metal or wooden strips to a wooden soundboard. During performances it is often placed inside a gourd, or *geze*, which acts as an amplifier. It can be played on its own, but during some celebrations as many as 20 are played at once—all delivering different overlapping melodies. The wooden board is held with both hands and, as the name suggests, played with the thumbs.

Thumb piano songs have neither an end nor a beginning. The musician, usually a man, starts when he hears the melody. If there is more than one musician, each does the same, waiting for the melody to take him over and one by one starting when each feels it. Usually the melodies are cyclical, and the musician changes the sound slightly each time he plays the melody. In this way the thumb piano player is a lot like a jazz improviser.

Shells and bottle caps are often attached to the thumb piano, creating a vibrating sound that may sound like static to the Western ear. The desired effect, however, is quite the opposite, as the vibrating is supposed to clear the mind of thoughts and worries and allow the MUSIC to fill the consciousness of the listener.

There are many ways of tuning a thumb piano, the only rule being that if two musicians are playing together, their instruments must be tuned the same. Pitch can be changed by adjusting the free ends of the strings or by increasing or decreasing their length.

Today the thumb piano serves as an essential part of popular African music. In fact, it is unusual for a mbira song—a Zimbabwean genre that takes its name from the instrument—not to have a thumb piano playing throughout. Traditionally, it is the bridge between human and spiritual worlds and at the center of the Shona religion. The thumb piano is used to bring rain in drought, stop rain in floods, chase away spirits, and cure illnesses. After a Shona chief's death, the *mbira* is played straight for one week. The spirits of ancestors are called by playing their favorite songs, and it is through this tradition that some Shona songs have been popular for as long as 500 years.



The mbira, or thumb piano, has several tongues, or keys, that can vibrate freely. The body of the thumb piano is often a gourd. © *Peter Johnson/Corbis*

Timbuktu (Timbuctu, Tombouctou) Major trade city located in the central region of present-day Republic of Mali, near the Niger River, at the southern edge of the Sahara Desert. Timbuktu began in the 11th century as a seasonal camp for Tuareg nomads. The Gold trade and its growth as a major commercial center helped Timbuktu become an important city by the 14th century, when it became part of the Mali empire. At that time it served as the beginning and ending point for Caravans crossing the Sahara desert. Timbuktu's location near the Niger River also allowed for trade by water through the port of Kabara, which was linked to the city by a series of canals. In Timbuktu's markets, salt and cloth from North Africa were traded for gold and for captives. IVORY, COPPER, horses, and other luxury goods were also traded there.

With the decline of the Mali Empire, by 1433 the TU-AREGS had regained Timbuktu. They ruled the city from

outposts in the desert rather than within the city itself, demanding excessive tributes and periodically attacking the city for plunder. Tuareg control had little effect on the day-to-day trade and the learning occurring within Timbuktu itself, which continued at a rapid pace. The Tuareg held Timbuktu until 1468, when they were driven from the city by Sunni ALI (d. 1492), the leader of the SONGHAI Empire.


The Great Mosque, known as Djinguereber, and the Madugu Palace were built by Mansa MUSA I after his great pilgrimage to Mecca in 1324. During the 1400s and 1500s, more mosques were built, and Timbuktu became known as an Islamic center of learning, with more than 100 schools teaching the Quran. The university at the Sankoré mosque was staffed with well-trained Islamic scholars from as far away as Mecca and Egypt and had as many as 25,000 students, one-quarter of Timbuktu's population at the time.

Because of its remoteness, Timbuktu was an almost mythical place to Europeans, who did not actually see it until 1826. Most of the information Europeans did have about the city came from the account written by el Hasan Ben Muhammad el-Wazzan-Ez-Zayyati, also known as Leo Africanus (1485–1554). A former slave who was freed by Pope Leo X (1475-1521), he was commissioned to write his account of a trip he had taken as a teenager, around the turn of the 16th century. He described thatch and clay huts as well as the Great Mosque and Madugu. The wealth of the inhabitants and the abundance of trade goods were points of special emphasis, with details being given on everything from clothing, FOOD, and livestock to the inhabitants' love of MUSIC and dancing. Leo Africanus also outlined the nature of the royal court, WRITING of its ruler and the armies under his control. He also described how enemies—including children—were sold into SLAVERY.

See also: Islamic centers of learning (Vol. II); leo africanus (Vol. III); timbuktu (Vols. III, IV).

Tlemcen (Tilimsan) City located in northwestern ALGERIA. The Islamic history of the city dates back to the eighth century, when newly Islamized BERBERS, who became adherents to the egalitarian, anti-Arab KHARIJITE movement that had spread to North Africa from the Middle East, founded the theocratic kingdom of Agadir, which is translated as "fortress."

In the 11th century the ALMORAVIDS led by YUSUF IBN TASHBIN (1062–1106) claimed Agadir as their new capital, calling it Tlemcen. Over the next decade, Tlemcen grew



Shown is a recent photograph of one of Timbuktu's mosques, the oldest mosques in West Africa, dating back to the 14th century. Such structures were centers of religious study and scholarship as well as houses of prayer. © Wolfgang Kaehler/Corbis

into a center of considerable religious, educational, and cultural importance.

Yusuf ibn Tashbin is credited with commissioning the Great Mosque of Tlemcen, which was begun in 1082 but not finished until 1136. Combining designs from both al-ANDALUS and Iran, this remarkable mosque measures approximately 165 feet (50 m) by 200 feet (60 m).

Throughout its history, Tlemcen was occupied by various North African Berber dynasties who hoped to profit from its location as a center along TRANS-SAHARAN TRADE ROUTES. By the 13th century Tlemcen became the

center of a kingdom controlled by the Abd al Wadid, or Zayyanid, dynasty (r. 1236-1550), the Berber dynasty that succeeded the Almohad empire in northwestern Algeria. In 1299 it was taken by the MARINIDS (r. c. 1300c. 1500), the Berber dynasty that supplanted the ALMO-HADS in MOROCCO. The Marinid leader, Abu Yaqub (d. 1307) (not to be confused with the Almohad caliph of the same name), built a new capital nearby and called it al-Mansura. This town was considered the new center of the Tlemcen kingdom and all trade was redirected through it. However, when Abu Yaqub died, the Marinids retreated from al-Mansura, and the Zayyanids reclaimed their city and demolished the Marinid capital.

The struggle for dominance over Tlemcen continued over the next 50 years until the victorious Marinids once again set their capital at al-Mansura. In the 15th century another Berber dynasty, the Hafsids (r. c. 1300-1600) of IFRIQIYA (in TUNISIA and eastern Algeria), fought the Marinids for Tlemcen. By the 16th century, however, the city was ruled by the Ottoman Turks, who allowed it to fall into ruin.

See also: TLEMCEN (Vol. III).

Toro (Batoro, Tooro) Kingdom located south of BUNYORO in the Great Lakes region of East Africa. The people of Toro, who are also called the Batoro, live in a high plateau between Lake Mobutu and Lake Edward, in present-day UGANDA. The first settlers in the area were probably Nilotic-speaking pastoralists, who migrated there from the north as early as the fourth century CE. During the 10th and 11th centuries Bantu-speaking agriculturalists arrived from the west. It is thought that some of these groups very quickly created small states, and the Toro tradition of a central government headed by a royal family dates from this time.

The Batoro consider themselves descendants of the legendary Tembuzi kings, who are credited with creating the earliest political organization in the area. In the 14th century the CHWEZI DYNASTY of kings overthrew the Tembuzi but were themselves succeeded by rulers of the BITO clan, a Nilotic, LUO-speaking group to whom today's Batoro trace their ancestry. Under both the Chwezi and Bito rulers, Toro society was sharply divided into two castes, the wealthy pastoralist HIMA and the agriculturalist IRU.

See also: PASTORALISM (Vols. I, IV).

Toubou (Tubu) Nomadic pastoralists and agriculturalists of the central SUDAN; also the language they speak. Some Toubou claim to be related to the BERBERS, although the fact that the Toubou speak a Nilo-Saharan language and the Berbers an Afro-Asiatic language fails to support this assertion. The Toubou are related to the TEDA people of the Tibesti Mountains, in northern CHAD.

The Toubou probably came to the central Sudan from the Nile Valley about the seventh century. Upon their arrival they joined with local Kanembu speakers to create the kingdom of KANEM. Linguistically, the Toubou are closely related to the Kanembu.

During the 13th century, the Toubou had to contend with their regional rivals, the TUAREGS, and ultimately lost much of their control over the Kanem SALT TRADE. In later years the Toubou continued their agricultural practices, supplementing their income by levying tariffs on CARAVANS in exchange for safe passage along the TRANS-SAHARAN TRADE ROUTES.

See also: Kanem-Bornu (Vols. II, III, IV); KINGDOMS AND EMPIRES (Vols. II, IV); KINGDOMS AND EMPIRES OF THE WEST AFRICAN SAVANNA (Vol. II); SALT MINING (Vol. II).

towns and cities Although EGYPT has historically been depicted as Africa's primary urbanized center, recent scholarship has confirmed that a number of regions in SUB-SAHARAN AFRICA had comparable degrees of urbanization. Popular misconceptions about these regions have included depictions of vast desert or jungle tracts with isolated villages of simple thatch houses or huts. However, these images do not take into account the impact of import-and-export trading, the influence of RELI-GION and culture, or the changing perspectives of African societies. In addition, rather than using size, population, or structure as the defining criteria, modern historians describe a town or city as a centralized site under the jurisdiction of a king or ruler. From these centers, rulers controlled all government policy making, various sociocultural activities, early forms of industry, and even the organization of military units. These centers often depended on the LABOR of people who resided in the town or, sometimes, in outlying areas. For example, citizens might be responsible for supplying crafts or crops for the region's FOOD supply and trade, on which the rulers relied.

One of the earliest and most common ways in which cities and towns developed was through the growth and organization of trade and associated industries. By the 11th century, for example, KUMBI SALEH had become one of the most prominent capital cities of the ancient GHANA EMPIRE, noted in particular for its production of GOLD. Built in stone, the city stood in the southeastern region of modern-day MAURITANIA and at its peak had a population of more than 15,000 people. The city was described by Arab geographer al-BAKRI (b. c. 1094) as having a main thoroughfare nearly 40 feet (12.2 m) in width, an Islamic center, residences made of stone and acacia wood, and a walled "royal town," some 6 miles (9.7 km) away that consisted of a palace and conical huts.

During the period prior to European colonization, the western SUDAN produced a number of small trading centers that eventually grew into the important towns and cities of TIMBUKTU, GAO, and JENNE. (Archaeological evidence indicates that Jenne was built sometime between the ninth and 10th centuries and that Timbuktu was built slightly before.) These centers showed strong Islamic influence, including educational and religious centers and an architectural style that has been described as box-under-a-dome (a style that became the model for many buildings in West Africa).

Typically, African Islamic towns included mosques with minarets, or towers, that were used for calling the faithful to prayer. There were also embankments for defense and gated walls that led to the outer regions and the city's cemeteries. The densest population clusters were concentrated near rivers, agricultural sites, and trading centers. Unlike some of the river and agricultural communities, a number of these trading towns survived even into modern times, having sustained themselves through commerce with the outlying farms, even after the decline of the trans-Saharan trade in the 16th century.

Between 800 and 1500, INDIAN OCEAN TRADE led to the founding of a number of port cities and towns along Africa's eastern coast. From MOZAMBIQUE in the south to SOMALIA on the Horn of Africa, these cities, which included SOFALA, GEDI, ZANZIBAR, and KILWA, became part of the Swahili culture. They were inhabited by a mix of indigenous Bantu speakers, Omani ARABS from the Arabian Peninsula, and SHIRAZI ARABS from Persia (presentday Iran). In line with this, villages made of mud bricks, bamboo, and palm leaves gave way to brick and stone buildings built by wealthy Islamic MERCHANTS. Each of these cities had its central ruler, or sultan, who headed an autonomous governmental council of elders culled from the community's wealthiest families. When the noted traveler IBN BATTUTA (1306–1369) visited Kilwa in the 14th century, he described it as being one the most beautiful and well-constructed towns in the world, elegantly built and inhabited by people noteworthy for their religious devotion and piety.

Walled towns and cities were fairly common in both the western and eastern regions of Africa, the walls having practical as well as political purpose. Walls, for example, provided controlled entryways and gates, which gave inhabitants security from theft and vandalism. Gates also enabled cities to collect tolls from outsiders. Beyond this, walls afforded privacy to the ruling king, his court, and the city's priests, so that governmental and ritual activities might be kept from view by outsiders. Abeokuta and BENIN CITY are two notable examples of cities whose common features included a royal compound, a designated ceremonial site, and a central MARKETPLACE in which trade could be conducted. Elsewhere in Africa, methods other than the construction of walls were used to create many of these same benefits for

towns. Deep trenches, surrounding moats, or even thickets were all used to notable effect.

For the most part African cities and towns—like cities and towns the world over-developed by extending their influence beyond their own borders. For example, radiocarbon testing done at the site of the circular walled city of ILE-IFE, in present-day NIGERIA, has confirmed that it existed as far back as the ninth century. Archaeologists maintain that this city began as an extended family compound, from which the early rulers of Ife and their descendants moved to create many new kingdoms and dynasties. These expansionist policies were carried out by both conquest and the peaceful absorption of smaller villages. Its ethnic lineage and religious cohesion solidified Ife, which was considered highly traditional in its perspective and operation. In this way, a deep sense of shared values and beliefs were the foundations of the city's growth and influence. In addition, the local CRAFTS-PEOPLE attracted traders and visitors to the city.

See also: Archaeology (Vols. II); Architecture (Vol. II); Festivals (Vol. II); Great Zimbabwe (Vol. II); Swahili Coast (Vols. II, III); Towns and Cities (Vols. I, III, IV, V).

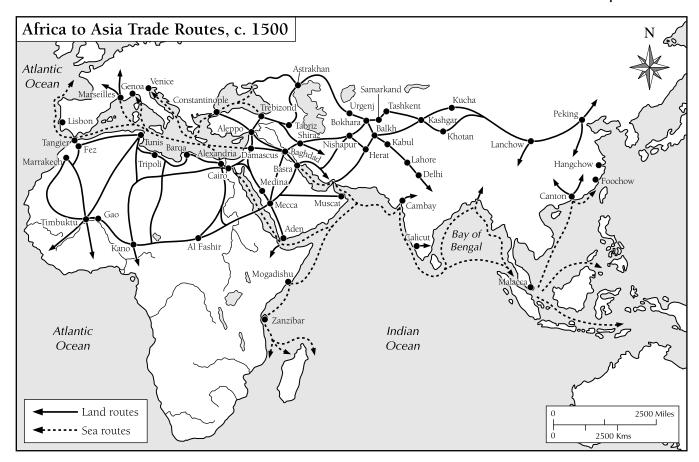
Further reading: Richard W. Hull, African Cities and Towns before the European Conquest (New York: Norton, 1976).

trade and commerce Between the fifth and 15th centuries, lively trading activity regularly occurred in Africa. Throughout SUB-SAHARAN AFRICA local and regional MARKETPLACES bustled with the exchange of everyday items such as clothing and seasonal food products. In North Africa luxury goods such as GOLD, silver, copper, perfumes, and spices were transported thousands of miles by CARAVANS along the trade routes that criss-crossed the Sahara desert. At the Mediterranean coastal termini of these trading routes, ARABIC-speaking merchants conducted bustling trade with Europeans.

On the Red Sea and along East Africa's SWAHILI COAST, Arabic-speaking merchants exchanged African goods, such as exotic animals, skins, and IVORY, for Asian goods, such as fine CLOTH AND TEXTILES and porcelain. The African goods traveled as far east as China. Great revenues generated by this maritime trade created wealthy merchant families that wielded political power both in Arabia and in Africa.

As the 15th century came to a close Portuguese merchants began to establish trading forts as they explored all along the sub-Saharan African coast, both in the east and the west. This presaged the influx of European explorers and traders that would change the face of Africa forever in the years to come.

See also: ARAB COASTAL TRADE (Vol. II); ARGUIN TRADING FORT (Vol. II); CHINESE TRADE (Vol. II); INDIAN



OCEAN TRADE (Vol. II); MEDITERRANEAN SEA (Vol. II); MONEY AND CURRENCY (Vols. I, II, III, IV, V); PERSIAN TRADERS (Vol. II); RED SEA TRADE (Vol. II); SALT TRADE (Vol. II); TRADE AND COMMERCE (Vols. I, III, IV, V); TRADING STA-TIONS, EUROPEAN (Vol. III); TRANS-SAHARAN TRADE ROUTES (Vol. II).

transportation The forms of transportation used in Africa from the fifth through the 15th centuries varied depending on the terrain of the region. Throughout Saharan Africa, pack animals, such as camels and donkeys, were relied upon to transport both goods and people through the harsh desert environment. While evidence suggests that the region's inhabitants were familiar with wheeled transport as early as the last few centuries BCE, there is no doubt that such vehicles, especially when laden with cargo, often proved ineffective on the sandy terrain.

Camels were introduced to the Saharan trade routes by the fifth century CE. They proved to be the best mode of transport in the desert, as they could travel great distances with very little rest or water. In West Africa and other non-desert areas, goods such as kola nuts were carried to market by human porter, and the ox was the common beast of burden.

Evidence from rock paintings and the writings of the Greek historian Herodotus (c. 484-425 BCE) has been brought forth to support a theory that chariots were used in the desert as early as 2000 BCE. He wrote of how the Garamantes people of LIBYA used chariots to attack their Ethiopian rivals in the desert. The depiction of chariots-generally light, two-wheeled versions with tracks that seem to point to the Niger bend-in rock paintings found in Tassili and southern MOROCCO has led many to believe in the existence of chariot routes across the desert. However, to many scholars the lightness of the chariots, their relative uselessness for carrying heavy trade items across sandy terrain, and the lack in the Sahara of the skeletal remains of horses contemporaneous to the time of the paintings all serve to cast doubt on the chariot theory.

In North Africa, the use of horses dates to the 17th century BCE. Although the exact date of their appearance in SUB-SAHARAN AFRICA is unknown, horses probably crossed the Sahara as early as 2,500 years ago. According to the writer al-Muhallabi, by the late 10th century horses were widely used throughout the SUDAN, the area between the Sahara desert and the tropical forests of West and Central Africa. In West Africa, in the 12th century, mounted soldiers greatly contributed to empire building. In expansive states like the MALI EMPIRE, for example, mounted armies, or CAVALRY, easily covered more terrain than foot soldiers. This allowed them to strike quickly when attacking neighboring peoples. All this meant that, throughout the continent, the horse was a symbol of wealth and prestige.

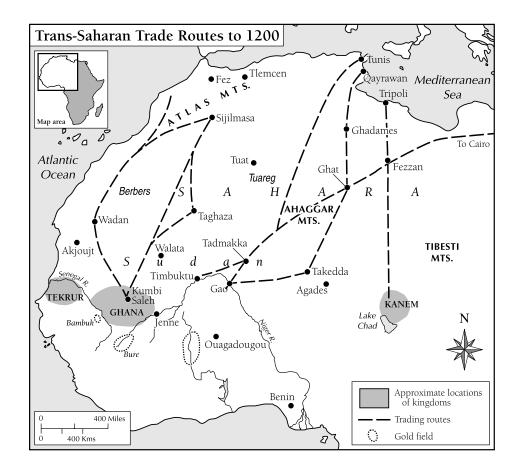
Many cultures in Africa relied heavily on water transport. This was specially true for those with access to the Niger River, which was a major transportation route that flowed from the highlands of West Africa and through the western Sudan, before emptying into the Bight of Benin, on the Gulf of Guinea. For centuries, dugout canoes have been used on the rivers and coasts of West Africa. A 6,400year-old canoe, the second-oldest known boat in the world, was found by well diggers at the town of Dujuna, in present-day northeastern NIGERIA. (The oldest boat was unearthed in the Netherlands.) It is estimated that this 25foot (8-m)-long canoe could carry five to ten camel loads of salt, an important trade item throughout most of Africa. Portuguese sailors traveling up West African rivers in the early 16th century reported seeing dugout canoes 80 feet (25 m) long carrying passengers and crew that numbered

more than 100. With the invention of the IRON saw, even larger vessels were built. It is likely that war canoes similar to the trade canoes the Portuguese saw were used by the SONGHAI Empire to extend its domination over other kingdoms that border the Niger.

Along the eastern coast Arab traders used ships called dhows. These sailing vessels featured triangular lateen sails that accorded the traders great maneuverability while sailing into the wind. Such vessels were used in both INDIAN OCEAN TRADE and ARAB COASTAL TRADE in the sixth century and later.

See also: Camels (Vol. I); Caravans (Vol. I); Garamantes (Vol. I); Horses (Vol. I); Lakes and Rivers (Vol. I); Shipbuilding (Vols. I, II); Transportation (Vols. I, III, IV, V); Trans-Saharan trade routes (Vol. II)

trans-Saharan trade routes Routes across the SA-HARA that trade CARAVANS followed to bring goods from sellers to potential buyers. The major trans-Saharan caravans in the ninth through the 12th centuries started from KUMBI SALEH, in ancient Ghana, from TIMBUKTU and GAO, in Mali, and further east, from the HAUSA STATES and KANEM-BORNU. Goods from Kumbi Saleh were carried north across the desert to SIJILMASA, in MOROCCO. Goods from Timbuktu often went by way of the salt mines at



TAGHAZA to TLEMCEN, near the border of present-day AL-GERIA and MOROCCO. A second route from Timbuktu brought goods to FEZ, in present-day Morocco, by way of WALATA and Wadan.

GOLD, salt, COPPER, and captives were among the most profitable items exchanged along the trans-Saharan trade routes, although there was also commerce in IVORY, fabrics, animal skins, ostrich feathers, and other local goods. The West African gold fields at Bambuk, Bure, and Galam were so important to the fortunes of the rulers of ancient Ghana that they banned Berber traders from entering them. Gold from there as well as from the VOLTA RIVER region, Lobi lands in present-day BURKINA FASO, and the AKAN states also passed through the Sahara to final destinations in North Africa and Europe. Copper, mined at TAKEDDA, in present-day Mali, was traded in local markets, where it became the raw material for local artifacts. In addition, copper was an important part of trade with EGYPT, where it was exchanged for fine CLOTH AND TEX-TILES and manufactured goods. Arab slave traders also used the trans-Saharan trade routes to transport captives, sometimes as many as hundreds at a time, for use as domestic servants, agricultural laborers, soldiers, and concubines. From the 15th century on, these people were ever more frequently transported as far as the Middle East or to the cities of southern Europe.

Caravans from Gao went to TUNIS, in present-day TUNISIA, to Tripoli, on the Mediterranean coast of modern LIBYA, and to CAIRO in Egypt, heading to their destinations either by way of Tuat or the FEZZAN region of what is now southwestern Libya. At Gao goods were often transported by way of Hausaland and Kanem-Bornu to destinations on the lower Niger River. JENNE, located south of Kumbi Saleh and Timbuktu, was a major redistribution point for goods from further south.

On the North African side, trans-Saharan trade was the provenance of Berber Arabs. On the sub-Saharan side, the DYULA, SONINKE, Mossi, Hausa, and SONGHAI were the peoples who headed trading efforts. Though it existed to some extent in earlier centuries, trans-Saharan trade underwent a dramatic increase at the start of the ninth century. Typically gold and foodstuffs were carried north in exchange for salt from Taghaza and manufactured goods from the North African coast. By the 12th century the trade routes extended as far as the fringes of present-day Ghana. In central and southern Africa during this same time period, very little trade with the coast occurred. In West Africa, trading involved and affected very few people directly, although it enriched the traders themselves considerably. Trading here did not create a local market economy where people brought goods to sell directly to the Arab traders.

See also: CAMELS (Vol. I); DUTCH WEST INDIA COM-PANY (Vol. III); ISLAM, INFLUENCE OF (Vol. II); SALT TRADE (Vol. II); TRADE AND COMMERCE (Vol. II).

tsetse flies Bloodsucking flies that are found throughout central and coastal West Africa. As a transmitter of the parasite Trypanosoma, which causes sleeping sickness (called nagana in animals), the tsetse fly has wreaked havoc upon both the human and animal population in Africa. They have also affected the history of the continent. For instance, the ruler Sundiata II (not the founder of the empire), of the MALI EMPIRE, was killed by the sleeping sickness in 1374.

The tsetse fly includes several different species of flies that feed off the blood of both humans and animals. The large flies reach a length of about 1 inch (2.5 cm) and are brown with yellow stripes or spots on their undersides. Sleeping sickness gradually progresses by attacking a person's nervous system, causing an irregular heartbeat, fever, and an enlarged spleen. If untreated, the disease causes mood swings, profound sleepiness, coma, and then death. The disease attacks animals in a similar manner, with death their inevitable end.

Because of Africa's dependence upon agriculture and cattle, the tsetse fly has had a profound impact on the continent. Tsetse larvae develop in animal fecal matter, so the presence of tsetse flies leaves farmers unable to use animal dung as fertilizer on their crops. Further, they are unable to plow their fields using livestock, for fear that the animals will contaminate the soil, forcing them to hoe the earth by hand. The large population of tsetse flies in West and Central Africa has also limited the areas to which pastoral peoples could migrate in order to feed their livestock. Both factors in turn affected population growth.

See also: DISEASES (Vols. I, II, III, IV, V).



This tsetse fly's abdomen is swollen after a meal of human blood. The bite of the tsetse fly is harmful to humans and animals. @ Anthony Bannister; Gallo Images/Corbis



This 1835 lithograph gives an idealized view of Tuaregs in the Sahara. @ Christel Gerstenberg/Corbis

Tuaregs Seminomadic ethnic group that has inhabited the SAHARA DESERT and Sahel for centuries; they claim to be descendants of the BERBERS. From the rise of ISLAM until the beginning of the period of European colonization, the Tuaregs exercised a strong influence upon the trans-Saharan trade in the southern Sahara.

After the Arab invasion of North Africa in the seventh century, the Tuaregs, like many other indigenous peoples, were converted to Islam. As a result their traditional clan system of matrilineal descent switched to a patriarchal system, and their traditional religious practices were replaced by Islam. Despite their conversion, however, the Tuareg maintained many of their own cultural traditions, including their language, written script, and class structure. The latter divided Tuareg society into five ranks, with warriors and religious figures at the top of the

hierarchy and slaves and descendants of slaves at the bottom. They also maintained several of their traditional religious practices, most notably a religious ceremony that centered around asking a viper to foretell events. The snake remained an important symbol within Tuareg folklore as a sign of both good and evil.

As the Arab invasion continued, the Tuaregs migrated to the south, moving into the western and central SUDAN. There they organized themselves into political clan structures known as *kels*, each of which was led by a chief. Some of these clans engaged in frequent raids on other groups, using these raids as an opportunity to acquire slaves and exact tribute. These same *kels*, as well as other Tuareg groups, also continued to carry on their traditional pastoralist activities, combining them with agricultural pursuits and participation in trans-Saharan trade.

Throughout this period the Tuareg eschewed permanent settlements. Preferring to live primarily as nomads, they set up temporary camps that could be easily taken down and transported to their next destination. TIMBUKTU, which was founded by the Tuaregs during the 12th century, was originally just such a camp settlement that the Tuaregs had used during their travels through the region.

By the 14th century the Tuaregs had gained control over TAKEDDA, an important trading center and COPPER mining area located west of the AÎR MASSIF, on the fringes of the MALI EMPIRE. The acquisition of Takedda gave the Tuaregs far more power in the region. It also gave them increased revenues from TRANS-SAHARAN TRADE ROUTES that connected the western SUDAN with trade depots in Morocco and Algeria. By the end of the 14th century, though they gained Takedda, the Tuaregs ceded control of Timbuktu to the Mali Empire.

By the 15th century their increased population led the Tuaregs to establish a more complex class system. This new system, which had important similarities to the existing class system they maintained, made distinctions between slaves, the descendants of slaves, peoples who paid tributes to the Tuaregs (usually other ethnic groups they had raided), and the Tuareg noble class. By this time, too, the various *kels* had established vast power in the region, due in large part to their control over portions of the trans-Saharan trade routes. With this increased power the Tuaregs began to establish a kingdom, with several *kel* leaders creating a seat for that kingdom in AGADES, or Agadez, in present-day NIGER.

Facing competition from the HAUSA STATES as well as the nomadic FULANI of Sokoto, the Tuaregs attempted to consolidate and centralize their increased power over the southern Sahara. This attempt was successful and, in 1433, they recaptured Timbuktu and took control over the trans-Saharan GOLD and SALT TRADE centered in that city. The Tuaregs' power, however, never matched the centralized authority exercised by the kingdoms of KANEMBORNU and the Hausa. Yet they remained an influential force in the southern Sahara for many years to come.

See also: SOKOTO CALIPHATE (Vol. III); TUAREGS (Vols. I, III, IV, V).

Tukulor (Tukolor, Toucouleur) West African Muslim people who live in what is now SENEGAL and in adjacent regions in present-day Republic of MALI. This region was occupied by the ancient GHANA EMPIRE from the fourth to the 11th centuries and then by the MALI EMPIRE in the 13th century. The Tukulor speak Fulfulde, a language of the West Atlantic branch of the Niger-Congo family, and are related to the SERER and WOLOF peoples.

The Tukulor were converted to ISLAM during the 11th century, as were other peoples of the western SUDAN.

When the Ghana Empire fell, in 1076, the Tukulor and a group of nomadic Fulani formed a new kingdom, TEKRUR, which lasted into the 1700s. Tekrur was generally governed by non-Tukulor rulers.

The Tekrur kingdom was rooted in the Islamic beliefs of its people. The SOCIAL STRUCTURE was hierarchical, highly stratified, and based upon patrilineal groups. The Tukulor also practiced polygyny. Their economy was based on AGRICULTURE, cattle raising, and fishing.

See also: fulfulde (Vol. I); tukulor (Vol. III); tukulor empire (Vol. IV).

Tunis Strategic port located on the MEDITERRANEAN SEA in the present-day country of TUNISIA. The history of Tunis goes back to the first millennium BCE and the Phoenician settlement of North Africa. However, the city did not begin to rise to prominence until the Arab conquests that began in the seventh century, at which time the city became a vital commercial and military stronghold.

During the eighth century the Arab leader Hassan ibn Numan used Tunis as the base for his military campaigns against Berber resistance to the west. The subsequent influx of ARABS to the region helped transform Tunis into a cosmopolitan center that attracted a diverse population of MERCHANTS, scholars, and bureaucrats. As the terminus of the trans-Saharan trade route, Tunis became a major center for commerce between Africa, the Middle East, and Europe.

Because it was both a point of strategic importance and the origin of Arab attacks on Berber strongholds, Tunis frequently became embroiled in the military campaigns that marked the next centuries of North African history. During the 10th, 11th, and 12th centuries the city was frequently involved in the struggles for control of the western Sahara, or MAGHRIB, between warring factions of the ALMOHADS, the MARINIDS, the Zayyanids, and the Hafsids.

Later, during the 13th century, when the Berber Hasids came into power, Tunis was revitalized as a royal city replete with mosques, palaces, and schools. Under the Hasids, the city maintained its significant role in the trade between the Mediterranean and the trans-Saharan routes, leading to a period of great prosperity. By the 14th century, however, battles between the Hasids and their rivals, the Zayyanids, erupted, with the main issue being control over Tunis and its trade. Although the Hasids were able to rule the city until the 16th century, control over Tunis ultimately passed first to Spain and then, by the end of that century, to the Ottoman Empire.

See also: ARAB COASTAL TRADE (Vol. II); GRECOROMAN PERIOD (Vol. I); OTTOMAN EMPIRE (Vol. III); PHOENICIANS (Vol. I); TRANS-SAHARAN TRADE ROUTES (Vol. III); TUNIS (Vols. IV, V).

Tunisia North African country measuring approximately 60,000 square miles (155,400 sq km) that borders the MEDITERRANEAN SEA to the north and east, LIBYA to the southeast, and ALGERIA to the west. The site of the powerful merchant city of Carthage, Tunisia fell under the control of the Vandals and BYZANTINE AFRICA before being seized by invading Muslim ARABS, near the end of the seventh century. The region then became a province of an Islamic empire that was expanding rapidly across North Africa, from east to west.

In time, however, the region's indigenous BERBERS chafed under the harsh control of their Islamic overlords, and by the end of the 12th century a Berber dynasty known as the ALMOHADS had taken back much of the region, including the Mediterranean coast. In the 13th century a group of Berbers called Banu Marin, or MARINIDS, took control of Tunisia and much of the rest of the MAGHRIB, holding sway into the 15th century.

See also: TUNISIA (Vols. I, III, IV, V).

Tunka Manin (r. c. 1063–unknown) King of the ancient Ghana Empire

Ruling from the capital city of KUMBI SALEH, the SONINKE king, Tunka Manin, was the most powerful leader of the GHANA EMPIRE during the 11th century. He assumed kingship upon the death of his maternal uncle, King Basi, in 1063.

Most of what is known about Tunka Manin comes from the accounts of the Arab scholar al-BAKRI (D. C. 1095) from around 1068. Relying on the reports of Arab traders who witnessed the grandeur of Ghana's empire, al-Bakri wrote detailed descriptions of the king, his magnificent court, and the imposing Ghanaian army numbering more than 200,000 warriors. According to al-Bakri, Tunka Manin was widely respected by both his subjects and foreigners, and Ghana flourished under his rule.

Tunka Manin was able to increase the wealth and power of his empire by controlling trade and levying taxes on the great amounts of salt and GOLD that passed through his territory. His tight grip on power eventually loosened around 1073 when the ALMORAVIDS, invading North African Muslims, began to conquer northern and eastern parts of his kingdom, converting many of his subjects to ISLAM.

See also: SALT TRADE (Vol. II).

Tutsi (Batusi, Batutsi, Tussi, Watusi, Watutsi, Hima) Ethnic group that today lives primarily in BURUNDI and RWANDA, in the highlands of central East Africa. Prior to the 15th century the pastoralist Tutsi migrated to the region, probably from the southern SUDAN, in search of new land on which to raise their cattle. These early Tutsi were closey related to the cattle-owning HIMA

caste that emerged in states such as NKOLE and TORO, in present-day UGANDA, near Lake Victoria. In fact, depending on the kingdom, Tutsi were often called Hima and vice-versa.

Although archaeological evidence makes it clear that the Tutsi had not settled in the area prior to the 15th century, Tutsi legend puts the founding of Rwanda on a par with the birth of civilization itself. The major Tutsi clans claim to have descended from a mythical ancestor, Gihanga, the founder of several dynasties including the Sindi, Nyakarama, Shambo, Ega, Sita, Ha, Shingo, KONO, and Hondogo.

Partly due to the wealth provided by their vast herds of cattle, the Tutsi rather quickly established dominion over the HUTU and TWA, the original inhabitants of the region. The Tutsi were overwhelmingly superior warriors and, perhaps precisely for that reason, the shift in power from the Hutu to the Tutsi was largely peaceful. Although the Tutsi assumed the language and culture of the Hutu, what eventually developed was a feudal system in which the Tutsi formed an aristocracy and the Hutu took on the role of the peasantry.

Eventually, the Hutu and Twa adopted many aspects of Tutsi culture, including the Tutsi system of government in which the *mwami* (king) was the supreme ruler, wielding both political and religious power. The *mwami*, thought by the Tutsi to be divinely chosen, was usually a Tutsi. However, another social group, the GANWA, acted as ruling princes and served as intermediaries between the *mwami* and the other Tutsi. Also aiding the Tutsi in their dominion over the Hutu and Twa was their larger physical stature. Whereas the Hutu are generally small, muscular people, and the Twa are especially diminutive, it is not uncommon for a Tutsi male to stand over 7 feet (2.1 m) tall.

Over time there was much intermarriage between the Tutsi and the other ethnic groups in the region. There also was a change of status as cattle were lost or acquired. So, as a result, it eventually became more difficult to distinguish between Tutsi and Hutu.

See also: TUTSI (Vol. III, IV, V).

Twa (Batwa, Gwa) Subgroup of the Mbuti (who are sometimes referred to by the term *Pygmy*), an ethnic group of equatorial Africa. During the fifth through the 15th centuries the Twa inhabited territory around Lake Kivu, in what is now RWANDA, BURUNDI, and the Democratic Republic of the CONGO.

When the HUTU first encountered the Twa, they believed that the diminutive people possessed magical powers. As a result the Twa received gifts in exchange for their supposed powers, which were used to maintain the rule of the Hutu kings. Twa people functioned as storytellers, mystics, dancers, and musicians in the king's court.

The seminomadic Twa had occupied the Lake Kivu region for thousands of years before the first major influx of Hutu settlers. Though there is evidence of Hutu migration to the area as early as the first century CE, it wasn't until the fifth century that the Hutu began to migrate in great numbers. By the 11th century the Twa were being incorporated into Hutu society, and they established a cooperative agricultural relationship. Twa artisans also produced excellent POTTERY that was valued by the Hutu.

Despite being included in Hutu society, the Twa were given lower social standing, probably because of their different appearance and cultural practices. By the 15th century the TUTSI—an aristocratic, warrior people—had begun to dominate the region occupied by the Hutu and Twa agriculturalists. Under Tutsi domination, the Twa became even more segregated from larger society

than they had been under the Hutu, and this marginalization continued into the European colonial period, which began toward the end of the 16th century.

See also: Hunter-Gatherers (Vol. I); Mbuti (Vol. I).

Twifo Term that describes the Twi-speaking peoples that populated the forest region of present-day Ghana beginning in the 15th century. The Twi language is related to the languages of the ASHANTI, AKYEM, AKWAMU, SEFWI, NZIMA, and FANTE. The early Twifo, who probably migrated from the area that is now northern Ghana, lived in small clan groups, providing for themselves by means of AGRICULTURE and fishing. Eventually, though, they became skilled traders. Because of their strategic location between the coast and the GOLD-producing forest regions, Twifo MERCHANTS were able to participate in the SALT TRADE as well as the gold trade. Other items that moved through Twifo markets included luxury goods like BEADS AND JEW-ELRY and cloth.

The increase in trade had an enormous impact on the Twifo, for in addition to the sudden creation of vast wealth, they also grew in number and developed more complex political structures. Because of this, when the Portuguese arrived in the mid-15th century, they preferred dealing with the Twifo over other cultures in the region. It is through this early Twifo culture that the later AKAN and Ashanti kingdoms traced their ancestry.

See also: PORTUGAL AND AFRICA (Vols. III, IV).

U

Uganda East African country measuring approximately 91,100 square miles (236,000 sq km) that borders the Republic of the SUDAN to the north, KENYA to the east, TANZANIA and RWANDA to the south, and Democratic Republic of the CONGO to the west. Kampala is the largest city in Uganda and is also the country's capital.

Bantu-speaking people migrated from the west into what is now modern Uganda between 1000 BCE and 1000 CE. During the course of this gradual resettlement, they honed their AGRICULTURE and IRON technology. At the same time they established a sophisticated system of government under which they were ruled by clan chiefs. The Bantu speakers, however, held a military and political disadvantage compared to the groups of Nilotic pastoralists who invaded the region beginning in the 10th century.

The Bantu speakers and their Nilotic-speaking overlords developed a two-tiered hierarchy in which the herders secured the region from external aggression and the agriculturalists became the laborers and food producers. This upper class, called HIMA in certain Ugandan kingdoms, incorporated some of the existing political practices into their own system of government.

The first state to emerge from this system was the KITARA COMPLEX, a collection of chiefdoms that was ruled, albeit briefly, by the CHWEZI DYNASTY. Beginning in the middle of the 14th century, NDAHURA, the Chwezi king, or *mulama*, delegated palace officials and chiefs to help run the kingdom. By the beginning of the 15th century, however, the Chwezi dynasty had been replaced by rulers from the BITO clan, an aristocratic group of LUO-speaking pastoralists who invaded from the north. The Bito conquered a number of kingdoms in the Kitara region and

established Bunyoro, also known as BUNYORO-KITARA, the most powerful Bito state between the 16th and the 19th centuries. At its height Bunyoro-Kitara and the Bito clan controlled a number of smaller states, including Bukoli, Bugwere, Bulamogi, TORO, Busoga, Bugabula, Kiziba, and parts of NKOLE and RWANDA. Eventually these kingdoms rebelled against the Bito empire, leading to the decline of Bunyoro-Kitara in the 1800s.

See also: UGANDA (Vols. I, III, IV, V).

Further reading: Christopher Wrigley, *Kingship and State: The Buganda Dynasty* (New York: Cambridge University Press, 1996).

Uli, Mansa (r. 1255–1270) Son of Sundiata and ruler of the Mali Empire

One of several sons of SUNDIATA (r. 1235–1255), the founder of the MALI EMPIRE, Mansa Uli came to the throne following the death of his illustrious father. During his reign he continued Sundiata's policy of expanding MANDINKA territory. However, dynastic disputes between his brothers Karifa and Wati followed Mansa Uli's death and left the empire weakened and in disarray until the early 14th century.

Umayyad Muslim dynasty, based in Damascus, Syria, that ruled the Arab Empire, or Caliphate, a territory that extended from the Arabian Peninsula through North Africa and into Spain during the seventh and eighth centuries. The caliph had both religious and secular authority over believers and was seen as the successor to the prophet

Muhammad. Bringing an end to the civil war of 656–61 that followed the murder of Uthman (r. 644–656), the third caliph, Muawiya (c. 602–680), was victorious over Muhammad's son-in-law and later the fourth caliph, Ali (r. 656–661). Muawiya then established the Umayyad dynasty.

During Umayyad rule ARABIC was made the official language of the Arab Empire, accompanying an extensive Arabization of the financial system and civil administration. The eight governors who ruled over the MAGHRIB from 697 to 740 and promulgated these policies eventually brought about changes in the politics and culture of the region. This achievement was especially notable given the brief span of Umayyad rule. Cultural biases led some Arabs, despite the injunctions of the QURAN and the sympathetic actions of many other ARABS toward the BERBERS, to treat the indigenous Berbers as social and even racial inferiors. This pattern continued even as more and more Berbers converted to ISLAM, leading to resentment of the Arabs by the indigenous population.

Further reading: G. R. Hawting, *The First Dynasty of Islam: The Umayyad Caliphate AD 661–750* (New York: Routledge, 2000).

Umme, Mai (Dunama bin Hummay, Umme-Jimi, Mai Humai) (r. 1085–1097) Sefuwa king

The second SEFUWA king, Mai Umme, was a follower of the teachings of Muhammad bin Mani. During the late

11th century Umme converted the people of KANEMBORNU to ISLAM. One of the more important results of this conversion was that the Zaghawa people, the original founders of the KANEM kingdom, cut themselves off from Kanem-Bornu and headed east.

During his lifetime Umme traveled to MECCA on two occasions, but he perished in EGYPT before completing his third pilgrimage. His son, Dunama I (1092–1150), was with him on his HAJJ and was crowned shortly after his father's death.

See also: ISLAM, INFLUENCE OF (Vols. II, III, IV, V); ZAGHAWA (Vol. III).

uzamas Hereditary local chiefs of the EDO-speaking peoples of the kingdom of BENIN, in what is now NIGERIA. The *uzamas* reached the zenith of their power in the period from the 11th to the 14th centuries, ruling local villages and serving as members of the royal council that administered the kingdom. Traditionally, the *uzamas* also were responsible for selecting the king of Benin.

The *uzamas* lost power during the reign of EWUARE (r. 1473–1480), who incorporated the *uzamas* into a new, more centralized monarchy. The power of the *uzamas* was counterbalanced by the creation of a new hierarchy of palace chiefs and town chiefs. The dilution of the *uzamas* power created a rift between the them and the monarchy.

See also: GOVERNMENT, SYSTEMS OF (Vols. I, II, III).

V

Vai (Vei) MANDE people living in what is now LIBERIA and SIERRA LEONE. Called the *Gallinas* (chickens) by early Portuguese explorers because of their domesticated fowl, the Vai were farmers, fishers, expert metalworkers, and active traders. Along with their Mande-speaking neighbors, the Vai migrated south from their homelands in present-day Republic of MALI and GUINEA several thousand years ago. During the 15th century the Vai of the Sierra Leone region merged with the indigenous KONO people.

See also: VAI (Vol. III).

Vasco da Gama See GAMA, VASCO DA.

Venda (Bavenda) Bantu-speaking people living in the region between the Limpopo and Zambezi rivers, south of ZIMBABWE, in the eastern half of what is now SOUTH AFRICA. They migrated into the area from the Great Lakes region to the north. The Venda capital city, founded during the 13th century by the legendary king Toyandou, was at Dzata, in the Njelele valley of the Zoutpansberg Mountains. The ruins of Dzata can still be seen today. In the colonial period the Venda fought off Zulu attempts to conquer them, and they were among the last of the peoples in the region to succumb to European domination.

Venda culture was defined by patrilineal inheritance, polygamy, clan totems, and circumcision. They depended on hunting and gathering, trade with neighboring groups, and the mining of COPPER and IRON. The Lembaa are a Venda-speaking Jewish people claiming descent from the BETA ISRAEL.

Victoria, Lake The continent's largest lake, located in East Africa. Numerous peoples have inhabited the lake's coastal regions since the middle of the first millennium, but it seems that the first influential group was a Bantuspeaking population that lived on the northwestern coast of the lake as early as the 10th century before migrating further south during the 16th century. In the 12th century a wave of Bantu speakers settled on the eastern shores of the lake, from Mara in the south to the Kavirondo Gulf in the north. These settlers acculturated with the Nilotic and Cushitic pastoralists who already lived in the region. The Bantu-speaking farmers adopted some of the local practices, such as male and female circumcision. The ancestors of the Haya and Zinza peoples inhabited the southwestern shore of the lake during the 13th century. Southern Cushitic peoples lived on the eastern and southern shores of the lake during the 12th century but were replaced by the Sukuma peoples on the southern shore by the 16th century.

See also: VICTORIA, LAKE (Vols. I, V); BANTU EXPANSION (Vols. I, II).

Volta River Thousand-mile (1,600-km) river system in present-day GHANA, formed from the confluence of the Black Volta and the White Volta rivers. Before the 16th century several powerful kingdoms emerged in the Volta basin. The river's name, given by Portuguese explorers in the 15th century, means "turn," after its twisting course.

Beginning around 1260 Diamare people from the east invaded long-established communities along the Volta. For the next 200 years intermittent raids were carried out throughout the region, and by 1480, because of ease of

transport and local trade, numerous riverside kingdoms had emerged. These came to include the MOSSI STATES of DAGOMBA, MAMPRUSI, OUAGADOUGOU, and YATENGA, all of which were well established by the middle of the 16th century.

The adjective used to describe the peoples and languages originating in the Volta River region is *Voltaic*.



Wagadu See OUAGADOU.

Walata (Oualata) Major center of trade in the early 11th century, located on the edge of the Sahara, in what is presently MAURITANIA. Walata was an important stop on the TRANS-SAHARAN TRADE ROUTES between the upper Niger River region and MOROCCO. Walata was one of two cities that replaced the Ghanaian imperial capital of KUMBI SALEH as a major trading center of the area. Near the beginning of the 13th century, SUMANGURU (d. c. 1235), the reportedly cruel founder of the KANIAGA kingdom, conquered Kumbi. This caused traders, MERCHANTS, and even the native SONINKE people to leave the city. They established new trading settlements at Walata and JENNE. By about 1230 Walata had become a main center of commerce in this part of Africa. During one period it was perhaps the best-known caravan stop on the Sahara trade routes. About 1480 Sunni ALI (r. c. 1464-1492), ruler of the SONGHAI Empire, took control of Walata, adding this great city to his vast kingdom.

See also: GHANA EMPIRE (Vol. II); WALATA (Vol. III). Further reading: Timothy Cleaveland, Becoming Walata: A History of Saharan Social Formation and Transformation (Portsmouth, N.H.: Heinemann, 2002).

Wamara Son and successor of Ndahura, founder of the Chwezi dynasty that briefly ruled the Kitara Complex of kingdoms in present-day Uganda.

Archaeological evidence suggests that Chwezi rule in Kitara was limited to the 14th century. However, because much of the information about Kitara and the CHWEZI DYNASTY comes from oral traditions, there is debate over

what is fact and what is mythology. Many local legends are associated with the Chwezi kings and chiefs, who were widely revered and thought to have mystical powers. Even today Chwezi ancestors are revered in parts of UGANDA and neighboring TANZANIA.

Many legends are associated with the Chwezi kings and chiefs, who were revered as sons of God and thought to have mystical powers. It was said, for example, that these individuals wandered without fear and that their eyes were as bright as the Sun.

Following traditions, it is generally accepted that there were three Chwezi kings who ruled over Kitara: NDAHURA, Mulindwa (about whom there is little information), and Ndahura's son, Wamara. Ndahura founded the first Chwezi dynasty but abdicated the throne after he was captured in battle. Convinced that he had disgraced his title and his subjects, Ndahura asked his subjects, sometimes called the Bachwezi ("people of the Chwezi"), to elect a successor to the throne from among his children. Although the Bachwezi probably would have welcomed Ndahura back, they respected his decision and chose his eldest son to be their king.

Upon taking the throne, Wamara moved his capital from Mubende Hill to Bwera, where he divided the states in the Kitara Complex among his brothers and chosen associates. Under Wamara, Kitara was faced with constant strife and social unrest. This was mainly due to the influx

of immigrants to the region, especially waves of LUO-speaking pastoralists, who came south from the southern SUDAN in search of suitable pastures for their herds.

The growing number of diverse subjects proved to be a discontented lot, but Wamara tried to appease them. He attempted, for example, to integrate them within the kingdom, giving members of different ethnic groups prominent positions in the government. However, the new arrivals resented the Chwezi kings for demanding exorbitant tribute payments. The Chwezi dynasty met its end with the rise of the Luo-speaking BITO clan. One tradition says that the Chwezi rulers were forced to move south to found new states. Another widely accepted tradition says that, following a famine and an epidemic that struck the region's cattle, one of Wamara's appointed generals, Kagoro, staged a coup, during which the Chwezi aristocracy was wiped out.

See also: DIVINE RULE (Vols. I, II).

Wangara See DYULA.

Wangara gold fields Regions in western Africa that provided the DYULA, or Wangara, traders with the resources to become the largest commercial brokers between the 1300s and 1500s. Based on the accounts of 13th century observers and on recent geological surveys, it is commonly believed that the main Wangara gold fields were located in Bambuk, Bure, and other forested regions of present-day GHANA and IVORY COAST. Bambuk is near the SENEGAL and Faleme rivers, and Bure lies between the Niger and Tinkisso rivers, southeast of Bambuk.

Despite the importance of GOLD in the trans-Saharan trading economy, there is limited information about where the metal was mined and the way in which it was processed. To avoid competition the savvy Dyula managed to maintain secrecy regarding the location of their gold fields. They even went so far as to practice dumb barter, a method of commerce in which neither party ever met face to face. The Dyula would place their merchandise at the side of a riverbank and then retreat while the interested parties paid for their goods. A Dyula trader would rather face death than reveal the source of his people's wealth. Even royalty respected this secrecy. Had they not, they would have suffered the repercussions of the Dyula's withholding trade.

See also: TRANS-SAHARAN TRADE ROUTES (Vol. II).

waqlimi Title that the ZANJ of East Africa gave their king. The term waqlimi, or wafalme, comes from the phrase Morwa wa ka Limi and means "Son of the Supreme Lord." Although al-Zanj, meaning "blacks," was the term ARABS used to describe all Africans, it came to refer more specifically to the group of people who lived south of the SOMALI region of the Horn of Africa on the Indian Ocean coast.

In 943 the famous Arab geographer el MASUDI, who had sailed as far south as the island of PEMBA (Kanbalu), described the Zanj system of government in his book, *The Meadows of Gold and Mines of Gems.* He noted that the Zanj elected the *waqlimi* as a divine representative who was entrusted with leading the kingdom justly.

The Zanj were a spiritual people, although they did not subscribe to an organized RELIGION. Their name for God was *Mkalanjalu*. According to the ninth-century Arab author al-Jahiz, Zanj sermons were delivered before the *waqlimi* by holy men, illustrating the interconnectedness of government and reli-

gion in Zanj society.

The idea of justice was extremely important to the Zanj. The *waqlimi*'s role was considerable in this system because he was in charge not only of his own army, which was substantial, but also of the armies of all the lesser kings or chiefs within the empire. This was not an easy task considering that the Zanj's interests were in GOLD MINING and trading—ventures that were notoriously rife with corruption in some areas of East Africa. If the Zanj people felt that the *waqlimi* had failed to perform his duty of dispensing justice then he was no longer the "son of God," and they could put him to death and end his line of succession to the throne.

See also: DIVINE RULE (Vol. II).

Waqwaq People who settled the islands called Kunlun, which were later renamed the land of Waqwaq by Arab sailors in the 10th century. There is some debate as to the exact location of the islands and the origin of the people. One group of Waqwaq is believed to have inhabited a region in Southeast Asia near China. The other appears to have settled along the East African coast prior to the age of intensive Arab exploration in the area starting in the 10th century. This second group of Waqwaq settled primarily in MADAGASCAR, the PEMBA Islands, and on the mainland from the modern border of KENYA and TANZANIA to as far south as SOFALA. Arab geographers claimed that the Waqwaqs were of Indonesian descent, but to add further confusion, the name Waqwaq is also synonymous in some accounts with Khoisan.

It is generally accepted that the Waqwaqs came to Africa early in the common era. They prospered through GOLD MINING and became ruthless traders. Around 945 they invaded Pemba, called Kanbalu at the time, in an infamous attack that is described in *The Book of the Wonders of India*. The Waqwaqs came in 1,000 ships, and their

journey to Kanbalu, they claimed, took almost a year, as they subjugated several coastal towns and villages along the way.

Kanbalu was of interest to the Waqwaqs for two reasons. First, they were after goods to trade with China. These included IVORY, ambergris (perfume made from whales), frankincense, myrrh, panther skins, tortoiseshell, and, most important, the ZANJ people whom they captured and forced into servitude. Second, the Muslims posed a serious threat to the Waqwaqs. Not only did the Waqwaqs want to prevent ARABS from infiltrating their gold and IRON mines but they also wanted to hinder the longstanding Muslim dominance of local trade.

The Waqwaqs were a powerful force and managed for a time to impede some Muslim activities. Ultimately, however, they were no match for the Arabs, who had firmly established themselves in the area by the end of the 10th century. As East Africa increasingly converted to ISLAM in the 11th century, the Waqwaq trading empire collapsed.

See also: ARAB COASTAL TRADE (Vol. II); INDIAN OCEAN TRADE (Vol. II); SLAVERY (Vols. II, III, IV).

warfare and weapons Although the details of early African warfare are vague, by 1200 distinct military tactics had emerged throughout the continent. The severity of warfare depended largely on the size, government structure, and location of the communities involved.

The earliest known conflicts occurred between loosely organized peoples like the DINKA, Nuer, MAASAI, and San. Although their villages, with their elder-dominated SOCIAL STRUCTURE, usually lacked a clear hierarchical system, these communities were able to organize into bands during warfare. Bands (groups of related nomadic or foraging peoples) and groups of agriculturalists often raided neighboring villages, but they seldom engaged in long battles. Few people died in these conflicts because of the limited killing power of their weapons, which were generally just modified hunting and farming tools. This early warfare tended to center on domestic disputes, such as conflicts over cattle, land, LABOR, or social status. Opponents were never really defeated; rather they were simply kept at bay for a period of time.

In the seventh century Arab Muslim armies from Saudi Arabia advanced westward across the Red Sea and into EGYPT, first establishing a base of operations at CAIRO. Mounted on horseback and armed with strong iron swords—as well as religious fervor—they quickly conquered weakly defended agricultural villages in the hinterland. Along the coast they faced stiff Byzantine opposition, which included naval ships, but even the Byzantines eventually fell to the overwhelming Arab forces. Although they also faced fierce resistance from indigenous BERBERS in present-day ALGERIA and MO-

ROCCO, by the beginning of the eighth century Muslim ARABS had conquered nearly all of North Africa. They also crossed the Straight of Gibraltar and conquered the southern part of Spain. In the west the Muslim expansion southward was limited only by the forbidding environment of the SAHARA DESERT. In the east, however, the expansion was forestalled by the armies of MAQURRAH, in Christian Nubia. In addition to fighting with as much religious fervor as the invading Muslim armies, Nubia's Christian armies were made up of highly skilled archers who had a tactical advantage over their sword-wielding, horse-mounted enemies.

From the eighth through the 10th centuries Abbasid dynasty rulers in North Africa maintained armies of well-trained MAMLUKS, who were used for protection as well as to enforce Islamic law throughout the realm. By the 13th century, however, the Mamluks had established their own Islamic state, spread over most of Egypt and parts of present-day LIBYA.

In the northern parts of SUB-SAHARAN AFRICA horses were used extensively in the cavalries of the Ghana, Mali, and SONGHAI empires as early as the ninth century because they could survive in the savanna climate. CAVALRY forces could be large; Ghana, for example, could field as many as 200,000 armed horsemen. To the west only smaller horses could survive, so the cavalries were dependent on hand-to-hand combat with sabers and attacks with javelins and bows. Coastal areas of West Africa, such as Senegambia and the Gold Coast, organized armies that used handheld weapons in combination with tactical support from archers. In present-day ANGOLA loosely organized infantries were made up of soldiers highly skilled in hand-to-hand combat who relied on their ability to dodge weapons rather than utilize shields.

At GREAT ZIMBABWE (c. 1200–1450 CE), an Iron Age empire that flourished in the southeastern part of modern ZIMBABWE, archaeologists have found iron tools, but these could be ceremonial or hunting implements. Because communities south of the Sahara were generally small and scattered, it is likely that any disagreement led to the dispersal of peoples rather than to conflict.

See also: Warfare and Weapons (Vols. I, III, IV, V).

Warri Capital city and port of the ITSEKIRI kingdom of southern NIGERIA. Founded in the late 15th century, Warri was situated just south of the kingdom of BENIN, in the western Niger Delta region. According to oral tradition, a prince of Benin named Ginuwa, or Igunwa, who was proving to be unpopular at home, was sent to Warri by his father, Oba Olua. Once in Warri, Ginuwa established the Itsekiri kingdom and assumed the name Olu, in honor of his father. Ginuwa's was succeeded by his sons, Ijijen and Irame, who led Warri and the Itsekiri kingdom to great political and economic success.

Itsekiri tradition holds that ghosts, called *imale*, occupied the region before the arrival of Ginuwa.

The Itsekiri traded salt, clay pots, and palm oil with other peoples of the Niger Delta. They also traded large amounts of CASSAVA flour with the Portuguese MERCHANTS who began visiting the delta city-states in the second half of the 15th century. Because of their strong trading ECONOMY, the Itsekiri were influential throughout southern Nigeria, and their customs were practiced among both the Liama and Soku communities. The NEMBE people of the Niger Delta adopted the Itsekiri god Ogidiga.

After the 15th century the Portuguese attempts to establish Catholic missionaries in the Niger Delta region were more successful in Warri than in any of the other neighboring kingdom.

See also: ITSEKIRI (Vol. III); PALM OIL (Vols. III, IV); PORTUGAL AND AFRICA (Vols. III, IV, V).

Wati, Mansa (c. 13th century) Son of Sundiata and minor ruler of the Mali Empire

Following the death of Mansa ULI (r. 1255–1270), dynastic disputed broke out between Wati and his brother KARIFA. Both had brief, troubled reigns that left the MALI EMPIRE weaker than it had been at the death of its founder, SUNDIATA (r. 1235–1255). Following the death of Karifa, power passed to Sundiata's grandson, ABU BAKR (r. 1274–1285), who ruled until being overthrown by SAKURA (d. c. 1300).

Western Sahara North African country measuring approximately 103,000 square miles (266,800 sq km) that borders on MOROCCO to the north, ALGERIA to the northeast, and MAURITANIA to the south and east. The entire western part of Western Sahara borders on the Atlantic Ocean. The largest city is Laayoune, which is also the capital.

Western Sahara is mostly low desert land that receives very little rainfall, making permanent AGRICULTURE impossible. In the eighth and ninth centuries rival Zenata and Sanhaja Berber confederations controlled much of northwest Africa, including what is now the country of Western Sahara. By the 10th century Muslim ARABS had swept across North Africa, converting many in the region to ISLAM. Berbers accepted the new religion as a tool for social organization, but, unlike other North African groups, they rejected ARABIC, the language of Islam, in favor of their own Berber language, called Tamazight.

With its inhospitable climate, the Western Sahara region remained sparsely populated, even along the coast. To the east the Islamized Zenata and Sanhaja groups continued to make their living by acting as guides and guards for traders who transported GOLD, ostrich feathers, and other luxury items along the TRANS-SAHARAN TRADE ROUTES running from the western SUDAN to depots in Morocco and Algeria.

In the 13th and 14th centuries Yemeni Arab tribes invaded Sanhaja territories after being expelled from southern Morocco by the ALMORAVIDS. Known as the Maqil and led by a tribe called Hassan, these invaders eventually mixed with the local Sanhaja Berbers. The language of the Maqil, called Hassaniya, reflected the combination of Arabic and Berber tongues. This mixed group evolved into the Saharawi people of present-day Western Sahara. Saharawi still speak Hassaniya.

In 1434 Portuguese navigators sailed down the African Atlantic coast as far south as Western Sahara's Cape Bojador. However, since the area was sparsely settled and offered few prospects for trade, the region remained free of European influence until the 19th century.

See also: WESTERN SAHARA (Vols. I, III, IV, V).

Wolof People, originally of FULANI origin, who migrated to the SENEGAL and the GAMBIA region (Senegambia) in the 1300s. The Wolof settled among the Jolof people and gradually began to set up the states that ultimately formed the WOLOF EMPIRE. The first of these states to organize was Jolof, and by the 15th century their extensive kingdom included Kayor, Walo, Baol, and the SERER states of Sine and Saloum. Wolof society adhered to a strict class structure that was divided into three major groups: freeborn, low-caste or unfree, and slaves. Each of these groups had its own hierarchical system. Included in the freeborn (jambur, in Wolof), in order of importance, were royalty, NOBLES, clerics, and peasants. The low-caste or unfree (nyenyo) were the working class made up of laborers (blacksmiths, jewelers, tanners, and cobblers) and CRAFTSPEOPLE (griots or praise-singers, weavers, and other artisans).

Although the blacksmiths and griots were from a lower class, their positions earned them a certain amount of respect. The upper class required the services of the GRIOT, and his was the only position from which a member of the low caste could speak frankly to the freeborn without suffering serious repercussions. The blacksmith was an important member of society because he built instruments of warfare. The slaves (*jam*) were defined as all owned persons, though there was a distinction between those who were born into SLAVERY, those who were bought, and those who were captured. The social position of the slave depended on the position of his owner. For instance, if the slave was owned by a member of the

freeborn, he could be given an honorable position that might surpass the low caste. Although moving from caste to caste was possible, it was uncommon. Intermarriages between castes were rare.

In 1455 Cada Mosto, a Venetian writer, described the Wolof system of government. He noted that the leader of all the Wolof states was called the *burba jolof*, and, although each state was given autonomy over its kingdoms, allegiance to the empire concerning economic and security issues was expected.

ISLAM came to the Wolof region between the 11th and the 16th centuries. The lower castes were more willing to convert than were those of the royalty or nobility, but Wolof rulers often would feign conversion to maintain control over their Muslim subjects. The Wolof empire declined in the 16th century when the states began to fragment.

See also: SENEGAMBIA (Vol. III); WOLOF (Vol. IV) WOLOF EMPIRE (Vol. III).

Further reading: Samba Diop, The Oral History and Literature of the Wolof People of Waalo, Northern Senegal (Lewiston, N.Y.: E. Mellen Press, 1995).

Wolof empire Five states in the West African region of SENEGAL and The GAMBIA (also called Senegambia) that accepted the dominion of the WOLOF state of Jolof during the 14th through the 16th centuries The first *burba jolof*, or king, of the Wolof empire is said to have been Ndiadiane Ndiaye of Jolof, who assumed power in the late 1300s. He was able to unite his state with the three other Wolof states in the region (Kayor, Baol, and Walo) and two states (Sine and Saloum) of the neighboring SERER people that had large Wolof minorities.

The Wolof empire was more a voluntary confederation than a highly centralized kingdom. The rulers of the other states elected the *burba jolof* and voluntarily paid him tribute for the upkeep of his royal dignity. Beyond that they were free to rule their states independently, although they were expected to cooperate with the *burba jolof* in matters of defense, trade, and taxation.

Heredity was not the important factor in the choice of a ruler; lineage, however, was. The rulers of the individual Wolof states had to be descendants of the founders of their individual states and must have been born of a noble woman. The *burba jolof* had to be a descendant of Ndiadiane Ndiaye himself in the male line of succession. Once appointed, the *burba jolof* and the lesser kings of the other states underwent elaborate installation rituals that, it was thought, gave them magical powers and made them divine

Since it was the nobility who elected the *burba jolof*, they saw to it that he ruled as they wanted, or they removed him from the throne. The *burba jolof* was given an army over which he had control, and if his soldiers were

powerful enough, they could sometimes prevent the king from being dethroned. The people of the lower stations of society had no political power.

The responsibilities of a Wolof leader were spiritual as well as political. He was seen as a divine representative and, as such, was the link between his subjects and their ancestors. Despite the fact that the king could be easily overthrown, he was highly esteemed and treated with the utmost respect by all those under him. The authority of the *burba jolof* and the lesser kings depended on their personal wealth and power. All had private armies and often acted autocratically and in their own best interest because there was often no need to maintain a common front. When rulers appeared in public, they were accompanied by a large retinue of courtiers and warriors.

Starting in 1444 Portuguese MERCHANTS began entering the Wolof empire to develop a profitable trading partnership, and this turn of events led to conflict among the Wolof states. Kayor was the first of the states to break away from the empire, doing so about 1556. Kayor declared its independence, thereby cutting off the inland Jolof state from access to the sea and European trade. The leader of Kayor, whose name is lost to history, then captured the neighboring Wolof state of Baol, repulsed an invading army from Jolof, and killed the *burba*. The other Wolof rulers refused to accept Kayor's dominion and created independent local states.

See also: PORTUGAL AND AFRICA (Vols. III, IV, V); SENEGAMBIA (Vol. III); WOLOF EMPIRE (Vol. III).

women in medieval Africa The history of women in Africa is elusive at best, and, as a result, researchers frequently have had to rely on nonconventional sources in order to reconstruct it. These sources increasingly have included oral tradition, mythology, and findings associated with archaeological excavations. Because of this, many historians have found it useful to look for certain themes that recur from period to period or from region to region, rather than following a strict chronology.

For example, with the rise of ISLAM and the shift toward more complex city-states, new divisions along gender lines began to appear in many African societies. Around the same time, many female networks were formed, apparently to meet the needs of female members of society as well as to create autonomous means of generating income. Among the most important of these networks were initiation rites and secret societies, both of which ultimately served to transmit a society's culture and RELIGION.

Religion was an arena in which women could gain power, although in many societies it was only male priests who were able to lead most ceremonies. However, many women were noted for their ability to serve as spirit mediums, which frequently led to greater and more significant responsibilities for women as a whole group. In the Great Lakes region, for example, the CHWEZI DYNASTY employed priestesses who led a women's ceremony known as *kubandwa*. This rite of passage, which represented a "marriage" between young girls and specific deities, served as an important method for transferring traditions from generation to generation.

The middle centuries also afforded women opportunities to move beyond narrow domestic roles. As a result they often generated wealth through nonagricultural forms of LABOR. Because trade was already fairly well-established, women generally placed more emphasis on the production of items such as textiles. In what is now SOUTH AFRICA, for example, women of the Inka people earned revenue from their skills as weavers and, like SHONA women, also worked in early MINING operations. Other women supplemented agricultural work with forms of labor dictated by the length of the lean times between dwindling FOOD supplies and the new harvest. Afikpo women, a subgroup of the IGBO of NIGERIA, traditionally made pots that were sold in the larger cities of Calabar or the communities bordering the Cross River. Female networks were the basis of women's dominance in the MAKETPLACE. Agricultural produce, cooked items, cloth, beads, and many other types of crafts were all sold to visiting traders or at the local markets. This source of income not only benefited the women themselves but also figured significantly in the urbanization process of West and Central Africa.

The formation of city-states that took place during the medieval and subsequent periods appears to have lessened the influence of matriarchal societies. This has largely been attributed to the influence of Islam, with its emphasis on patrilineal descent, especially in the selection of political and religious leaders. Noteworthy in this regard were the women of the early SWAHILI COAST culture, whose activities became more regulated as a result of the gender inequality that accompanied religious conversion and the resulting Arabization.

In spite of the spread of Islam, however, there were many groups that maintained long-standing traditions of powerful female leadership and networks. The MANDE and YORUBA societies of West Africa were prime examples of this. Women leaders among the Yoruba were known as *iyalode*, and one of their primary responsibilities was the protection of market women. Elsewhere the TUAREGS of the western Sahara, who had developed their own tradition of indigenous feudalism and rituals well before their conversion to Islam, also maintained the notion of female independence and matrilineal inheritance.

In royal societies, such as those developed by the AKAN of present-day GHANA, a long line of queen mothers, referred to as the *ohemma*, maintained and exercised power on the basis of their relationship to the king. Considered female kings, their divinity stemmed from their ability to bring forth kings. As such, these women

ruled informal networks of family clans that included both men and women. The queen mother's symbol, a knotted cloth tied around a long staff, has been noted among Tuareg women rulers as well. In contrast, queen mothers of the LUBA people of present-day southeastern Democratic Republic of the CONGO, although aware of the secrets associated with powerful rule, could not be rulers outright. Instead, as wives and mothers, they remained in the background, serving primarily as counselors to the king.

See also: INITIATION RITES (Vol. I); KANDAKE (Vol. I); ORAL TRADITIONS (Vols. I, IV); QUEENS AND QUEEN MOTHERS (Vol. II); SECRET SOCIETIES (Vol. I); WOMEN IN ANCIENT AFRICA (Vol. I); WOMEN IN COLONIAL AFRICA (Vol. IV); WOMEN IN INDEPENDENT AFRICA (Vol. V); WOMEN IN PRECOLONIAL AFRICA (Vol. III).

Further reading: Iris Berger and E. Francis White, eds., Women in Sub-Saharan Africa (Bloomington, Ind.: Indiana University Press, 1999); Catherine Coquery-Vidrovitch, African Women: A Modern History (Boulder, Colo.: Westview Press, 1997); Ivan Van Sertima, ed., Black Women in Antiquity (New Brunswick, N.J.: Transaction Publishers, 1997).

writing About a century before the beginning of the common era the Semitic Sabaean people of southern Arabia introduced a system of writing. Commonly referred to as Sabaean script, this system evolved into the Ethiopic writing system, Africa's oldest alphabet. (It is still in use today.) The Ethiopic writing system gave rise to many variations, including GE'EZ, AMHARIC, Tigray, and Tigrinya.

Of particular interest are the Nsibidi and Mende styles of African writing. Nsibidi script is the writing system of the Ejagham people of NIGERIA. It is found on tombstones, secret society buildings, costumes, ritual fans, headdresses, and textiles. Mende script, the writing system of the Mende people of modern-day SIERRA LEONE, is considered one of the more artistic examples of written language, with its many curlicues and figures.

The oldest existing examples of Ge'ez writing date back to around the fourth century CE, though the roots of the language date to pre-Christian times. There are translations of the Bible in Ge'ez from between the fifth and seventh centuries. Ge'ez further modified Sabaean script and used different vowel sounds to create syllables. Ge'ez and subsequent Ethiopic writing systems are read exclusively left to right (like English), unlike other Semitic

languages, which are read right to left. Ge'ez script was in common use until about the seventh century. After that it was used only for religious purposes, in writings and observances in the Ethiopian Orthodox Church.

The oldest examples of Amharic writing are songs and poems that date back to the 14th century. Amharic included additional characters to represent sounds acquired from Cushitic languages and further modified the Ethiopic alphabet (which they called *fidel* or *feedel*) to include 33 consonant characters. Amharic has seven vowel sounds. Each consonant character can form seven syllables, depending on which vowel sound is used, so Amharic has a total of 231 syllables.

A completely different writing system arrived in Africa with the Muslim invasion, which began around 646 when Arab Muslims conquered EGYPT. The Muslims were an intensely religious people and their religious

texts were written using the ARABIC alphabet. Their influence quickly extended across northern Africa and throughout the continent as the Muslim world expanded through military victories. Until that time African writing systems were localized. But as ISLAM spread throughout Africa, so did the Arabic language. Literacy increased as more and more Africans converted to Islam. At first, many Africans became bilingual, able to speak both their mother tongues and Arabic. Later they began using the Arabic alphabet to write their own languages. Now Arabic script is one of the most common scripts for writing African languages.

See also: ALPHABETS AND SCRIPTS (Vol. I); DEMOTIC (Vol. I); EJAGHAM (Vol. III); HIERATIC (Vol. I); HIEROGLYPHICS (Vol. I); LANGUAGE FAMILIES (Vol. I); NSIBIDI WRITING (Vol. III); WRITING (Vol. I).



Xhosa Bantu-speaking people of present-day SOUTH AFRICA who inhabited the region for several centuries before the arrival of European colonists in the 16th century. The Xhosa, whose roots are traced to a number of eastern Nguni ethnic groups, moved south across the Kei River

to establish themselves as the southernmost of the Nguni peoples. Highly retentive of their cultural systems and traditions, they were prosperous and prolific pastoralists.

See also: Great kei river (Vol. II); nguni (Vol. III); xhosa (Vols. III, IV, V).



Yaji, **Sarki** (r. 1349–1385) Ruler of Kano; believed to be the first Muslim Hausa king

Sarki Yaji was one of a series of kings, or sarkis, who ruled in Hausaland during the 14th century. The king of the major Hausa kingdom of KANO, Yaji saw the introduction of ISLAM to the region. Evidence suggests that Yaji was helped by pro-Islamic groups in his takeover of Santolo, a "pagan" city to the southeast of Kano. However, even though Yaji captured Santolo, ending its role as a center of traditional worship, the spread of Islam was not very successful overall in the HAUSA STATES at that time. This was primarily because the sarkis often allowed subject populations to follow their own local beliefs rather than be fully subject to Islam. It can be argued, however, that the sarkis had no choice, reliant as they were on the cooperation of their followers, some of whom refused conversion to the new religion. Sarkis did not rule with the same undisputed authority enjoyed by SONGHAI rulers at the height of their power.

After Yaji's death, his son, KANAJEJI, became *SARKI* of Kano. Reigning from 1390 to 1410, Kanajeji restored traditional religious practices after Kano was defeated by another Hausa city-state. It was not until the mid-15th century that Islam again became dominant in the region.

Yalunka (Dialonke, Jallonke) A people of MANDE descent who were among the earliest inhabitants of the FOUTA DJALLON highlands in what is now GUINEA. The Yalunka primarily resided in the northern and eastern regions among the Temne, Baga, Daebe (Bari), and Fula, where they hunted and worked the land. Although, more often than not, they coexisted peacefully with these groups, friction

sometimes arose between the various clans. The Yalunka became increasingly hostile as more immigrants continued to move into the region. These tensions mounted in the 15th century when the immigrants, particularly the newly converted Fula, started bringing their Islamic RELIGION with them.

The Yalunka speak a MANDINKA language that is very similar to the SUSU language. In fact, they are so closely related to the Susu, who live in the coastal regions of southern Guinea, that some historians think of the Yalunka and the Susu as the same people.

Yaqub al-Mansur (Abu Yusuf Ya'qub Ibn 'abd al-Mu'min al-Mansur, Ya'qub II) (c. 1160–1199) Third king of the Almohad Muminid dynasty, which ruled North Africa and Spain from 1184 to 1199

At the age of 24, Yaqub al-Mansur succeeded his popular father, ABU YAQUB YUSUF (r. 1163–1184), and took the Almohad throne. Unfortunately, Yaqub's reign was not as peaceful as his father's.

After serving as his father's vizier, Yaqub seemed the obvious choice as his successor, though this sentiment was not shared by his brother Umar, who later betrayed him and was executed for his disloyalty.

Almost immediately upon Yaqub's taking power, internal difficulties arose among his MASMUDA clan and rival

BERBERS in the central MAGHRIB and IFRIQIYA. One of these rival clans, the Banu Ghaniya, began to take lands in the eastern part of the Almohad empire, near TUNISIA. The Ghaniya rebellion lasted several years and, although the ALMOHADS eventually recovered all the territory they lost, the revolt took its toll on the empire.

In 1194 Yaqub turned his attention to al-ANDALUS—Arab territory in what is now southern Spain—in order to check the advances of the Portuguese and Castilians on Almohad territories. Castilian king Alfonso VIII had led his troops to take Seville, but was surprised when Yaqub and Pedro Fernandez de Castro, a longtime rival of King Alfonso, joined forces. With Fernandez de Castro's backing, the Almohads successfully defended their territory, finally winning a decisive victory at Alarcos, in 1195. After this battle, Yaqub was known to the Almohads as al-Mansur, which means "one made victorious by God." With renewed confidence, al-Mansur made his way through southern parts of the Iberian Peninsula, conquering Toledo, Madrid, Alcalá, and Cuenca.

The strong Almohad interest in artistic and intellectual culture waned during al-Mansur's rule. Instead, he encouraged adherence to strict Islamic doctrine, which, Yaqub felt, had been rather slack during the reigns of both his father, Yusuf I, and grandfather, ABD AL-MUMIN.

Al-Mansur is remembered for his stellar military leadership and for bringing glory to the Almohad empire. The great caliph was succeeded by his son Muhammad al-Nasir, whom al-Mansur had named his successor upon returning to his capital at MARRAKECH after his victories in al-Andalus.

Further reading: Roger Le Tourneau, *The Almohad Movement in North Africa in the Twelfth and Thirteenth Centuries* (Princeton, N.J.: Princeton Univ. Press, 1969).

Yatenga One of the independent West African states that made up the the MOSSI STATES, which flourished between about 1500 and 1895 at the headwaters of the VOLTA RIVER. Named after Naba Yadega (r. 12th century), a OUAGADOUGOU prince and the grandson of Naba Oubri, Yatenga was founded about 1170 but did not become one of the Mossi states until the mid-16th century.

According to traditional tales, before King Yadega ruled Yatenga the region was dominated by Rawa, the son of Ouedraogo, founder of the Mossi peoples. Rawa successfully took over this area, which included Zandoma, by allowing its people, the Ninsi, religious autonomy. The

DOGON, another group in the region, were not so easily pacified and moved north to the Bandiagara cliffs.

Upon the death of Ouagadougou's Naba Nyingnemdo, Yadega's younger brother Koudoumie took advantage of the fact that Yadega was engaged in battle elsewhere and claimed the throne. When Yadega discovered this betrayal, he tried to fight for his throne but found Koudoumie's forces too strong. With the help of his sister, Pabre, who stole the royal charms of Ouagadougou to use on Yadega's behalf, Yadega retreated to Gourcy, where he founded the capital of Yatenga. The royal charms, ownership of which was believed to ensure a successful reign, served Yadega well, as Yatenga eventually gained independence from Ouagadougou. By the 16th century Yatenga had become an important Mossi state, sending warriors along the Niger bend to plunder the towns of JENNE, Sarafere, TIMBUKTU, and WALATA.

Yekuno Amlak (Yekuno Amlahk, Yekuno Amiak, Yekunno-Amlak) (r. c. 1270–1285) Solomonic ruler of Ethiopia

Yekuno Amlak, a nobleman from AMHARA, overthrew the ZAGWE DYNASTY in 1270. He was supported by the Ethiopian Orthodox Christian Church, specifically by influential monks from an island monastic school located in Lake Hayq. Yekuno Amlak claimed to be a direct descendant of King Solomon and Queen Makeda (queen of Sheba) through their son, Menelik I, who was the first emperor of Ethiopia.

The reign of Yekuno Amlak and his descendants became known as the SOLOMONIC DYNASTY, as they all claimed Solomonic descendancy even though the union itself is most likely a legend. During the 15 years Yekuno Amlak ruled, his empire widened in influence, continuing the spread of CHRISTIANITY southward and reaching out for contact with Europe and the Middle East. He solidified control of his empire, primarily by keeping his court mobile—traveling to areas in need of overseeing rather than establishing a permanent capital. He also successfully defended it against surrounding pagan and Muslim groups. One of his greatest triumphs was against the Muslim state of Ifat, the defeat of which was important to controlling trade routes.

See also: MAKEDA, QUEEN (Vol. I); MENELIK I (Vol. I).

Yitbarek (r. c. 1207–1247) Emperor of the Zagwe dynasty of Ethiopia

Yitbarek was a descendant of King LALIBELA (r. c. 1119–1159), the most famous king of the ZAGWE DYNASTY and the monarch responsible for the carving of churches from solid rock at the Zagwe capital of al-Roha (which, in his honor, is now the town of LALIBELA). Despite King Lalibela's shows of devotion, the church, es-

pecially the monastic leaders, continued to favor the previous SOLOMONIC DYNASTY of AKSUM, both during Lalibela's life and after his death.

Yitbarek's reign lasted from 20 and 40 years. It is possible that Yitbarek was succeeded by another Zagwe king, Mairari (r. c. 1247–1262), but it is also believed that he reigned until 1270, when he was killed by YEKUNO AMLAK (r. 1270–1285), a prince from Shoa. Amlak's claim to legitimacy was based on his supposed descent from King Solomon and Queen Makeda (queen of Sheba).

One theory about Yitbarek's death and the subsequent fall of the Zagwe dynasty holds that Yitbarek succumbed because the church backed Yekuno Amlak's claim of descent from King Solomon Another version says that a monk named Yasus Moa convinced Yekuno Amlak that he had an ancestral right to the throne. According to this legend, Yitbarek retreated to Gaynt, where he sought refuge at the church of Qirqos. He was soon discovered by Yekuno Amlak and assassinated at the altar.

Yoruba General term used to describe the language, peoples, and kingdoms of YORUBALAND. The Yoruba inhabit parts of present-day NIGERIA, Republic of BENIN, parts of GHANA, SIERRE LEONE, and TOGO. They speak a common Yoruba language (in the Kwa group of the Niger-Congo languages), and share a common culture but never became a single, unified political group in the same way as, for instance, the MANDINKA founders of the MALI EMPIRE did.

The Yoruba were a highly urbanized people in precolonial times, forming numerous kingdoms of varying sizes that were ruled by different kings who bore the hereditary title *oba* and were considered the descendant of the founding *oba*. Each *oba* was assisted by a council of chiefs, usually six, whose positions were also hereditary. The *oba* lived in a palace at the center of the town with the compounds of the various FAMILY groups surrounding it. Farmland surrounded these urban centers.

The most important precolonial Yoruba state was the OYO KINGDOM, which did not expand to become an empire until after 1550 and, as one of the largest states of West Africa, dominated the neighboring states of Republic of BENIN and DAHOMEY. The city of ILE-IFE—in Yoruba tradition, the birthplace of humanity—remained an important religious center. The kings of Ife still traditionally bear the title *oni*, meaning "this one," the person whom the gods have chosen as ruler.

According to Yoruba tradition, the Yoruba people have their origins with the earth itself. The supreme being, Olorun, sent a lesser god named Obtala to create land upon the water. Olorun instructed him to place some pieces of IRON upon the water and then empty a snail shell full of soil onto them. Oblata was then to release a rooster with five toes to scratch the soil and make



This bronze head of an unnamed king from Yorubaland is of a style that goes back to before the 14th century. © Paul Almasy/Corbis

it become land. There are two versions of the myth. In one, Obatala does as instructed. In the other version, he becomes drunk, and the task must be finished by ODUDUWA. Oduduwa plants on the land a seed that grows into a huge palm tree with 16 branches. These branches are said to symbolize the original kingdoms of the Yoruba. The place where creation is purported to have taken place is called *Ife* and has remained a sacred city for the Yoruba.

Probably closer to actual events is a second myth about Yoruba beginnings in which an invading group led by Oduduwa defeats the people already living at Ile-Ife, who are led by Obatala. Either way, Oduduwa claims the role of the founder of the Yoruba.

AGRICULTURE was the predominant way of life, growing such crops as cocoa, yams, corn, millet, CASSAVA, COTTON, plantains, peanuts, peas, and beans on a rotating basis. The market ECONOMY was mainly controlled by women, and their status was determined by their place within this system. This complex economy eventually allowed for an arts culture to develop, and the Yoruba became well-known CRAFTSPEOPLE. Craft work included metalsmithing, most notably BRONZE casting; sculpture in

IVORY, wood, brass, and terra-cotta; weaving; beadworking0; glassmaking; leather working; and cotton spinning. The brass and bronze that Yoruba craftspeople used was an important trade item; their constituent metals, COP-PER, tin, and zinc, were imported from North Africa or from mines in the Sahara and in West Africa.

The Yoruba also developed the literary arts, constructing short stories, proverbs, poetry, and myths, many telling the tales of the deities and spirits that make up the pantheon of their traditional religion. The supreme being is called Olorun. Others are Shango, the god of thunder; Ogun, the god of iron; and Eshu, the trickster.

Moremi is one of the celebrated deities of the Yoruba. She earned her place through loyalty to her people and her own unselfishness. According to legend, the Yoruba were being beset by IGBO raiders. The Igbo, dressed in frightful costumes, wanted to drive off the inhabitants of Ile-Ife and then burn and sack the city. With the people helpless against the enemy, Moremi turned to the spirit, or orisha, of the Esinminrin River for help. Following its advice, Moremi allowed herself to be taken captive by the Igbo in order to learn their ways. She found that the raiders were merely people dressed in palm leaves. When she escaped, she passed this information on to the Yoruba, who were then able to defeat their enemy easily. Of course, advice from an orisha has its price. Moremi was forced to sacrifice her only son, Oluorogbo, but through this sacrifice, she gained immortality for herself.

See also: DIVINATION (Vol. I); ESHU (Vol. I); OLORUN (Vol. I); ORISHA (Vol. I); RELIGION, TRADITIONAL (Vol. I); SHANGO (Vol. I); NIGER-CONGO LANGUAGES (Vol. I); YORUBA (Vols. I, IV, V).

Further reading: Nike S. Lawal, Matthew N. O. Sadiku, and Ade Dopamu, eds., Understanding Yoruba Life and Culture (Trenton, N.J.: Africa World Press, 2004); Robert Smith, Kingdoms of the Yoruba (Madison: University of Wisconsin Press, 1988).

Yorubaland Region in present-day southwestern NIGE-RIA in which, during the 11th through the 17th centuries, several city-states flourished. The most notable of these states were ILE-FE, the OYO KINGDOM, and IJEBU. Ife was the first YORUBA capital and, according to oral tradition, the place at which Olodumare, the god of the sky, created humankind. All royal lineage had to be descended from the mythical ODUDUWA, who subsequently founded Ife.

Oduduwa's sons and grandsons were believed to have founded the other Yoruba states.

Migration to the area began about 700 and increased steadily over the next three centuries. Various clans and peoples assimilated or clashed, and by the year 1000, several state-like communities were established throughout the region. These were primarily agricultural societies, which, in later years, profited from both local and longdistance trade, including the trade in captives.

The EDO-speaking people of Benin, who share many political and religious traditions and an intertwined history with the neighboring Yoruba, began to develop their monarchial system of government around the same time that Ife was developing its own. As in Yoruba tradition, the ruler of the kingdom of BENIN was also called the OBA, and also traced his origins back to the god Oduduwa. By the 16th century Benin's area of control expanded eastward to the Niger River and westward to the Lagos Lagoon as well as to areas directly to the north and south.

In the 14th century OLD OYO began to usurp the political dominance of Ife and became an important trading state. However, territorial conflicts with Borgu and the Nupe kingdom forced the Oyo people into an exile from which they did not recover until the early 17th century. However, Oyo eventually became the most powerful of all the Yoruba kingdoms.

Renowned the world over are the Yoruba BRONZE, brass, and COPPER castings that evidence use of the LOST-WAX PROCESS, and terra-cotta sculptures that often were created as tributes to Ife gods and kings.

See also: OYO EMPIRE (Vol. III); YORUBALAND (Vol. III).

Yusuf ibn Tashbin (Yousef ibn Tashbin, Yusuf **ibn Tashfin)** (r. c. 1061–1106) Almoravid ruler who established Marrakech as the capital of Morocco

Ruler of the Almoravid dynasty from about 1061 to 1106, Yusuf ibn Tashbin succeeded Abu Bakr al-Lamtuni, the close associate of ABD ALLAH IBN YASIN (d. c. 1059), the founder of the Almoravid movement. Ibn Tashbin assumed power in 1062, designating himself amir al-muslimin (commander of the Muslims). That same year he founded the city of MARRAKECH, which remained the capital of MOROCCO until the year 1147.

Under ibn Tashbin's leadership, the ALMORAVIDS were an unstoppable force whose holdings extended north and east beyond present-day Morocco and ALGERIA. In 1086,

246 Yusuf ibn Tashbin

after the Muslims in al-ANDALUS (today's southern Spain) solicited his help, ibn Tashbin led his armies across the Mediterranean Sea and into Spain, defeating Alfonso VI of Castile and León at the Battle of al-Zallaqah. Ultimately

ibn Tashbin's forces went on to take control of the rest of al-Andalus. After his death in 1106, Yusuf ibn Tashbin was succeeded by his son, Ali.

Z

Za Line of SONGHAI-speaking people possibly MANDE in origin, whose ancient court was located at the town of KUKIYA, on the Niger River; they ruled GAO from about 1100 to 1300. The Za dynasty was originally established at the town of Kukiya, and its influence spread and led to the establishment of the town known as Old Gao, on the banks of the Niger River.

There is historical evidence to suggest that the SORKO people established a camp on the right, or southern, bank of the Niger as early as the eighth century. (The Sorko, whose ECONOMY was primarily based on fishing, were a branch of the Songhai people.) Eventually, this camp became the town of Gao. Later, BERBERS established a merchant camp on the river's left, or north, bank. From here they traveled to Gao to exchange salt from the Sahara for captives and grain. With good access to TRANS-SAHARAN TRADE ROUTES, in time this camp developed into the town of Gao-Sané.

The Za rulers of Kukiya, who had dealings with the Sorko of Gao, prospered from this trade. As they became more powerful they extended their reign to the surrounding area. The Za eventually moved their base of operations to Gao in order to better control trade with the Berbers. As a result Gao became an important trading center.

Originally, the Za practiced an animistic religion that involved the worship of natural spirits such as the river, earth, and wild animals. When the Za converted to ISLAM, about the year 1000, they retained a number of their original beliefs, integrating them into their new religion.

About 1100 the Za moved across the river to the left bank and established a royal court at what would come to be known as Old Gao. From there the Za presided over the area's trans-Saharan trade and ruled the economy, which was agriculturally based. The Berbers of Gao-Sané, also known as the ZAGHE and the Sunni, took over Old Gao, intermarrying with the Mande Za and adopting the title of Za.

About 1300 the MALI EMPIRE conquered Gao, and the Za were forced back to the old Songhai town of Kukiya. The last descendant of the Sunni dynasty, Sunni ALI, took the throne in 1464, a date which is also considered to be the beginning of the Songhai Empire. Sunni Ali was a capable warrior-king who greatly expanded his territory, and during his time the Songhai reclaimed Gao, which became the center of a revitalized Songhai state. Thus the descendants of the original Za came to rule Gao again a few centuries later. After the reign of Sunni Ali, his son was ousted by Askia MUHAMMAD TOURÉ (r. c. 1493–1528), who made Songhai the largest empire in West Africa.

See also: NIGER RIVER (Vols. I, III); SALT TRADE (Vol. II).

Zaghe Dynasty that came to power about 1080 in Old Gao on the left, or north, bank of the Niger River. Descended from the BERBERS, the Zaghe were ancestors of the rulers of the SONGHAI state. Trade brought the Berber MERCHANTS who were the ancestors of the Zaghe to the SORKO fishing camp of GAO, on the right, or southern, bank of the Niger River. Gao was probably established about 700 CE. Trading salt from the Sahara for grain, captives, and CLOTH AND TEXTILES, these merchants eventually settled and established a base of operations on the left, or north, bank of the Niger River. Called Gao-Sané, this location was chosen because it was directly connected to TRANS-SAHARAN TRADE ROUTES.

248 Zagwe dynasty

The Sorko-Za dynasty that ruled Gao also established a new capital on the left bank around 1100, which became the important trading center of Old Gao. The Zaghe of Gao-Sané were Muslim, and some historians believe that the Zaghe worshiped in common with their Za neighbors of Old Gao, who had been converted to ISLAM around 1000. The Zaghe eventually took over Old Gao in a mostly nonviolent struggle, ultimately intermarrying with the Za. By the 13th century the Zaghe had adopted the title of *Za*.

When the MALI EMPIRE conquered Gao, about 1300, the Zaghe moved downriver to the old Songhai town of KUKIYA, where they again rose to power as the Sunni dynasty. In the 15th century Sunni ALI (r. 1464–1492), the last Songhai ruler, reclaimed Gao and made it the center of the expanded Songhai Empire.

See also: NIGER RIVER (Vols. 1, III).

Zagwe dynasty (c. 10th century–1270) Line of rulers whose capital was located in the LASTA MOUNTAINS, in ETHIOPIA. In the 10th century, during the decline of the kingdom of AKSUM, Zagwe kings rose to power. Although written sources in this period are scarce, the Zagwes have been portrayed as part of an elite class, the progeny of intermarriage between colonizing Aksumite military officials and indigenous AGAW speakers.

Part of the Zagwe dynasty's power came from its large army, which helped it spread CHRISTIANITY by colonizing other regions. The building of monasteries concentrated their power and included influential sites such as Debre Bizan and Debre Maryam.

Much of what is known about the Zagwe period is derived from the surviving ARCHITECTURE of the churches built under Zagwe direction. Yemrehana Christos (r. c. 1039–1079) built several important Christian churches. King Harbe I (r. c. 1079–1119), Christos's cousin and successor, tried to end the age-old practice of the Egyptian Church appointing the head of the Ethiopian Orthodox Church. During negotiations with the Egyptian Church, ETHIOPIA faced a severe drought that ravaged the country with famine and fire. Harbe interpreted these catastrophes as heavenly signs that he should not break with the Egyptian Church, so the Christian Agaws remained dependent on EGYPT for another seven centuries.

In the southern regions of Gojjam and Shoa, populations that included the people of Amhara received Christian instruction and later became formidable opponents to Zagwe rule. King LALIBELA (r. 1119-1159), known for his Christian piety, expressed his devotion by becoming a prolific builder of numerous rock churches, constructed in the Zagwe capital of al-Roha (later renamed the town of LALIBELA, in his honor). Some historians believe that Lalibela's spiritual goal was to pay tribute to Jerusalem by creating an imitation. Others, however, have commented that the construction of Lalibela's churches was shown to him in a dream. To accomplish his goal Lalibela recruited both local workers and others from as far away as EGYPT and Jerusalem. Using only hammers and chisels, these workers fashioned 11 churches from volcanic rock. To this day these buildings, which include St. GIYORGIS and MEDHANE ALEM, rate among the architectural wonders of the world.

Overall the Zagwe kings were denied recognition as legitimate heirs to the Ethiopian throne and historically have been categorized as usurpers. Despite the controversy surrounding their rule, however, the Zagwe dynasty probably remained in power for more than 300 years. Their longevity resulted from their practice of appointing governing officials who were either well known or directly related by blood to the monarchy. These officials were given large tracts of land and allowed to exact tribute from their subjects. The Zagwe reinforced this form of rule by annual visits to various regions of the kingdom.

One of the significant factors in their rule was the development of trading routes through the Lasta Mountains to the Muslim trading ports along the coast. This trade and the empowerment it afforded to Muslim settlers outraged Ethiopian church officials. According to Ethiopian traditions, rebellions against Zagwe rule began in the Christian province of Shoa, led by YEKUNO AMLAK (r. 1270–1285). Imprisoned by YITBAREK (r. c. 1207–1247), Yekuno Amlak escaped, gathered his forces, and successfully diverted trade from the Lasta Mountains.

Eventually Yekuno Amlak killed Yitbarek and claimed the title of emperor. He won the support of the Ethiopian Orthodox Church and created allies among the Christian Tigray by claiming descent from King Solomon and Queen Makeda (queen of Sheba). Yekuno Amlak's rule marked what is generally regarded as the restoration of the SOLOMONIC DYNASTY.

See also: CHRISTIANITY, INFLUENCE OF (Vols. II, III, IV, V); RED SEA TRADE (Vol. II); TIGRAY (Vol. I).

Further reading: Harold G. Marcus, A History of Ethiopia (Berkeley, Calif.: University of California, 1994).

zakat Islamic practice of giving alms to the poor. Among the Five Pillars of Faith of ISLAM is the requirement to make an annual contribution to the needy. This may take the form of sadaqah, which is a free-will offering, or zakat,

which requires that Muslims annually contribute two and a half percent of their wealth to the poor.

See also: ISLAM, INFLUENCE OF (Vols. II, III, IV, V).

Zambia Country in southern Africa measuring approximately 290,600 square miles (752,700 sq km) that borders the Democratic Republic of the CONGO and TANZANIA to the north, MALAWI and MOZAMBIQUE to the east, ZIMBABWE, NAMIBIA, and BOTSWANA to the south and ANGOLA to the west. Lusaka is Zambia's present-day capital and largest city. Starting about the beginning of the common era, Late Stone Age inhabitants of Zambia began to be overrun by migrating peoples, most likely Bantu speakers, who were firmly established in the region by about 800. Their way of life involved AGRICULTURE and livestock, MINING and metalworking, and POTTERY making. The metalworking itself, primarily with IRON, may have enhanced the ability of these people to change to an agrarian society, since iron tools, such as the ax, allowed slash-and-burn agriculture to transform forests and woodlands into farmlands. COP-PER was also worked by the metalsmiths into ingots or cross shapes that were used for currency. It was also used for jewelry. There is evidence that copper, along with iron, was a traded commodity-most likely for items, such as salt, which were difficult to get in the area. Around 800 the first traces of political divisions emerged, probably spurred on by the need to control trade routes and to protect mineral resources. The making of COTTON thread was added to the list of cultural accomplishments around the year 1000. Pipe smoking also appeared at around the same time. Cattle husbandry increased as well on the Batoka Plateau.

By 1300 an even more economically complex society had evolved. Excavations at Ingombe Ilede, at the junction of the Kafue and Zambezi rivers, have uncovered distinct class differences among burial practices. Some of those buried, presumably the NOBLES, had elaborate jewelry incorporating GOLD, glass beads, and seashells. These would have had to come through trade from as far away as Zimbabwe and the east coast of Africa.

Eventually, this trade led to Zambia's first contact with Europeans, and the domination of INDIAN OCEAN TRADE by the Portuguese beginning in the late 1400s would eventually lead to Zambia's colonization by foreign powers.

See also: Bantu Expansion (Vols. I, II); PORTUGAL AND AFRICA (Vols. III, IV, V); SALT TRADE (Vol. II); ZAMBIA (Vols. I, III, IV, V); ZAMBEZI RIVER (Vols. I, III).

Zanj (Zandj, al-Zanj, al-Zandj) Bantu-speaking people who lived along the Juba and Shebelle rivers of present-day SOMALIA. Little is known about these East African coastal people before the arrival of Islam. Arab historians Ibn al-Fakih and al-IDRISI (c. 1100–1165) men-

tion the Zanj as early rulers of the eastern coast. They engaged in commerce with ARABS, Persians, and Indians, probably trading tortoiseshell and small amounts of GOLD. According to al-Idrisi, early Zanj territory included the settlements of Badhuna, Karkuna, MALINDI, MOMBASA, and al-Banas. It is possible the Zanj were also living somewhere in al-Kumr. These settlements were among the first in Africa to be exposed to ISLAM. Muslim missionaries arrived in the eighth century, but a distinct Islamic kingdom did not emerge until around the 14th century with the rise of the SWAHILI COAST culture.

In pre-Islamic times the Zanj traded slaves to Arabia, Persia, Mesopotamia, and Iraq. These slaves were usually captured in raids, but sometimes kings would sell subjects who had violated cultural norms. About 750, Muslim invaders conquered the Zanj, reducing them to servitude. This Muslim Arab state soon became one of the largest traffickers of Zanj, who were used as servants, concubines, CRAFTSPEOPLE, soldiers, or hard laborers.

The Zanj slaves revolted in 689. Although small, this rebellion was followed by a more substantial uprising in 694. The leader of the Zanj, Riyah (called the "lion of the Zanj"), led a group of revolutionaries in a series of battles that posed a considerable threat to the local Muslim army. One hundred years later, more than 10,000 Zanj were slaughtered by Caliph Abu Abbas al-Saffah's army. In 869 Zanj laborers launched their largest revolt. Led by an Arab, Ali ibn Muhammad, also known as Sahib al-Zanj (Master of the Zanj), this 14-year rebellion eventually turned into a political insurrection against the Muslim caliphate. Those who participated in the revolt included the Zanj proper, the Kharmatiyya, the Nuba, the Furatiyya, and the Shuridjiyya.

Early in the revolution the Zanj captured and destroyed part of al-Ubulla. They soon conquered Djubba and an important port center, Basra. Proceeding north, they gained control of Wasit, Numaniya, and Djardjaraya but were unable to advance further. In 883 their capital, Mukjtara, was captured by an Abassid prince, and the Zanj slaves were again suppressed.

See also: NUBA (Vol. I); SLAVE REBELLIONS (Vol. III).

Zanzibar Island in the Indian Ocean, off the coast of East Africa, that was a major center of trade in precolonial Africa. The relative proximity of Zanzibar to the Middle East and India contributed to its importance as a trading center in this part of the world. Separated from Africa by only 22 miles (35 km) and located off the coast of what is now Tanzania, the island of Zanzibar was conveniently located along popular routes for Indian Ocean Trade. With a landmass measuring approximately 640 square miles (1660 sq km), this low island has been home to many peoples. The original inhabitants probably were the Bantu-speaking people whose descendants have long lived on the island.

Persians were the first foreigners to visit and inhabit Zanzibar, perhaps as early as the seventh century. They did not, however, retain a distinct ethnic group of their own but instead blended into the African population. By the 12th century ARABS established an important presence on the island as well, creating trade settlements, owning land, and dealing in the trade of captives to and from the African mainland for export to Arabia, India, and other eastern regions.

Vasco da GAMA (C. 1460–1524) was the first European to visit Zanzibar, in 1499. Within a few short years after his arrival, the Portuguese conquered this territory and subjected it to their rule.

See also: Persian traders (Vol. II); Portugal and Africa (Vols. III, IV, V); Swahili Coast (Vols. II, III, IV); Zanzibar (Vols. I, III, IV, V).

Zara Yakob (Zar'a Yaeqob) (r. 1434–1468) Ethiopian king best known for his military achievements and church reforms

Ruler of a tributary state made up of central ETHI-OPIA, Zara Yakob established for himself the title of *bahr negash*, which means "ruler of the lands by the sea." The title referred to jurisdiction over the north, including Hamasien, Seraye, and the peninsula of Bur. As ruler of a Christian state, Zara Yakob felt threatened by the surrounding Islamic states. He warred against them and, in 1445, defeated the sultanate of ADAL and its Muslim allies. This fear of ISLAM may have also spurred his sending Ethiopian monks to the Conciliate of Firenze (1439–1443), thus aligning himself with Rome and initiating Ethiopia's first contact with western Europe.

As emperor Zara Yakob was the head of Ethiopia's Church, he appointed bishops and initiated church reforms. With the aid of an inquisitor and a network of spies, he hunted down and executed the leaders of heretical sects as well as innocents who had been falsely accused. Taking the title "Exterminator of the Jews," he tried, unsuccessfully, to wipe out the Jewish group known as the Falasha, or BETA ISRAEL. In 1450 Zara Yakob called a council and settled a schism in the church by accepting the observation of the Sabbath.

During Zara Yakob's mostly peaceful reign, literature and the arts were able to flourish. Zara Yakob contributed to this by writing several books of theology.

See also: Christianity, influence of (Vols. II, III, IV, V).

Zazzau One of the original Hausa Bakwai, or seven true HAUSA STATES; it's capital was the city of Zaria, the name by which Zazzau was later known. Zazzau's function as the southernmost of the seven Hausa city-states was to capture people from neighboring villages for the

slave trade that thrived in other Hausa states, especially KANO and KATSINA. Saharan CARAVANS traveled south to Zazzau to exchange much-needed salt for captives, cloth, grain, and other products. Zazzau was converted to ISLAM about 1456. As related by Leo Africanus, the Moroccan traveler who chronicled the history of the SONGHAI Empire, Askia MUHAMMAD TOURÉ (d. 1538), the expansionist emperor of Songhai, captured Zazzau, in 1512, and made it part of his growing empire.

See also: LEO AFRICANUS (Vol. III); ZARIA (Vol. III).

Zeila (Seylac, Zayla) Trading port in present-day northwest SOMALIA, on the Gulf of ADEN. Even prior to the spread of ISLAM in the seventh century, Arab traders from Baghdad, in present-day Iraq, referred to the existence of Zeila, citing it as a lucrative marketplace. The port had grown into a town of significant size with a large Muslim population by the 12th century.

Geographer al-IDRISI (c .1100–1165) described Zeila as an international marketplace that attracted traders from around the world. The city's markets offered GOLD, horses, IVORY, musk, and other rare commodities and manufactured items brought from the interior regions of ETHIOPIA. Men, women, and children destined for servitude in foreign markets were sold at Zeila as well.

See also: Arab Coastal Trade (Vol. II); red sea trade (Vol. II) slavery (Vol. II); zeila (Vol. III).

Zimbabwe Country in southern Africa measuring approximately 150,900 square miles (390,800 sq km) that borders ZAMBIA to the north, MOZAMBIQUE to the east, SOUTH AFRICA to the south, and BOTSWANA to the west. Harare is its capital and largest city. Based on archaeological findings and numerous paintings found in caves and rock shelters, Zimbabwe has one of the oldest established records of human settlement in Africa. The earliest known groups to inhabit the region were the KHOIKHOI, who were primarily hunter-gatherers. They were followed by Bantu-speaking SHONA pastoralists who migrated to the area between the second and fifth centuries. Their skills in GOLD mining as well as in IRON smelting and other forms of metalwork were well established by the fourth century. The Shona, in particular, were noted for their ability to build in dry stone, and the name Zimbabwe means "stone building" in the Shona language. The name was chosen for the modern country in memory of the ancestral city of GREAT ZIMBABWE and the culture that ruled an empire based there.

Archaeological evidence, including the ruins of stone cattle kraals and other enclosures, suggests that cattle were of primary importance to the Shona. In fact, cattle apparently formed the basis not only for individual wealth but also for early forms of class structure.

By the 12th century the Shona dominated the region, having pushed the Khoikhoi south into regions within present-day South Africa or, if they remained in Zimbabwe, marginalizing them within outlying areas. As a result the early success of Zimbabwe was primarily the result of Shona trading networks. Trade was essential to the growth and development of early Shona states. However, it was the monopoly some states held in the gold and IVORY trade that actually led to the centralization of power. The most powerful Shona states traded with MERCHANTS associated with both the SWAHILI COAST kingdoms, along the east coast of Africa, and the INDIAN OCEAN TRADE. The prosperity that resulted led to an unusual hierarchy of wealthy kingdoms and empires, as well as smaller confederated chieftancies.

The first Shona city in the region was MAPUNGUBWE, which archaeologists believe rose to prominence around 1075. From its early days, Mapungubwe exhibited aspects of a class structure that ultimately became an essential feature of Zimbabwe culture. Archaeologists have discovered that the royal palace was built at the top of a hill and that the king lived apart from his people. Wealthy inhabitants'

desire for goods may have led to artistic specialization in the production of ceramic POTTERY, cotton cloth, and jewelry. (Gold served as the most important status symbol of the empire, and gold artifacts have been recovered from numerous graves of the ruling elite.)

Great Zimbabwe, which includes the Hill Complex, CONICAL TOWER, and Great Enclosure, was perhaps the most notable example of Shona wealth and power. Although there are conflicting reports as to when the city first rose to prominence, it appears that Great Zimbabwe may have been built while Mapungubwe still existed. Regardless, Great Zimbabwe was established by the middle of the 13th century. However, by the middle of the 15th century it had been abandoned.

See also: Cattle (Vol. I); Pastoralism (Vols. I, IV); ROCK ART (Vol. I); SHONA KINGDOMS (Vol. III); ZIMBABWE (Vols. I, III, IV, V).

Further reading: Thomas N. Huffman, Snakes & Crocodiles: Power and Symbolism in Ancient Zimbabwe (Johannesburg, South Africa: Witwatersrand University Press, 1996).

GLOSSARY

agriculturalists Sociological term for "farmers."

agro-pastoralists People who practice both farming and animal husbandry.

alafin Yoruba word for "ruler" or "king."

Allah Arabic for "God" or "Supreme Being."

Americo-Liberian Liberians of African-American ancestry.

ancestor worship Misnomer for the traditional practice of honoring and recognizing the memory and spirits of deceased family members.

al-Andalus Arabic term for Muslim Spain.

animism Belief that inanimate objects have a soul or life force.

anglophone English speaking.

apartheid Afrikaans word that means "separateness"; a formal system and policy of racial segregation and political and economic discrimination against South Africa's nonwhite majority.

aphrodesiac Food or other agent thought to arouse or increase sexual desire.

askia Arabic word meaning "general" that was applied to the Songhai kings. Capitalized, the word refers to a dynasty of Songhai rulers.

assimilados Portuguese word for Africans who had assimilated into the colonial culture.

Australopithicus africanus Hominid species that branched off into Homo habilis and A. robustus.

Australopithicus anamensis Second-oldest species of the hominid Australopithicus.

Australopithicus ramadus Oldest of the apelike, hominid species of Australopithicus.

Australopithicus robustus A sturdy species of Australopithicus that came after A. africanus and appears to have been an evolutionary dead end. Australopithecus robustus roamed the Earth at the same time as Homo habilis.

balkanization The breaking apart of regions or units into smaller groups.

barter Trading system in which goods are exchanged for items of equal value.

bey Governor in the Ottoman Empire.

Bilad al-Sudan Arabic for "Land of the Blacks."

bride price The payment made by a groom and his family to compensate the bride's father for the loss of her services because of marriage.

British Commonwealth Organization of sovereign states that were former colonies under the British Empire.

caliph Title for Muslim rulers who claim to be the secular and religious successors of the Prophet Muhammad.

caliphate Muslim state ruled by a caliph.

caravel A small, maneuverable ship used by the Portuguese during the Age of Discovery.

caste A division of society based on wealth, privilege, rank, or occupation.

circumcision The cutting of the clitoris (also called clitorectomy or clitoridectomy) or the prepuce of the penis; a rite of passage in many African societies.

cire perdu French for "lost wax," a technique used to cast metals.

254 Glossary

clan A group that traces its descent from a common ancestor

conflict diamonds Gems that are sold or traded extralegally in order to fund wars.

conquistadores Spanish for "conquerors"; term used to describe the Spanish leaders of the conquest of the Americas during the 1500s.

constitutional monarchy State with a constitution that is ruled by a king or queen.

customary law Established traditions, customs, or practices that govern daily life and interaction.

degredados Portuguese criminals who were sent to Africa by the Portuguese king to perform hazardous duties related to exploration and colonization.

dhow Arabic word for a wooden sailing vessel with a triangular sail that was commonly used to transport trade goods.

diaspora Word used to describe a large, readily distinguishable group of people settled far from their ancestral homelands.

divination The interpretation of supernatural signs, usually done by a medicine man or priest.

djembe African drum, often called "the healing drum" because of its use in healing ceremonies.

emir A Muslim ruler or commander.

emirate A state ruled by an emir.

endogamy Marriage within one's ethnic group, as required by custom or law.

enset Another name for the "false banana" plant common in Africa.

ethnic group Term used to signify people who share a common culture.

ethno-linguistic Word used to describe a group whose individuals share racial characteristics and a common language.

eunuch A man who has been castrated (had his testicles removed), generally so that he might be trusted to watch over a ruler's wife or wives.

francophone French speaking.

government transparency Feature of an open society in which the decisions and the policy-making process of leaders are open to public scrutiny.

griot Storyteller, common in West African cultures, who preserves and relates the oral history of his people, often with musical accompaniment.

gross domestic product (GDP) Total value of goods and services produced by a nation's economy, within that nation. GDP is measured within a certain time frame, usually a year.

gross national product (GNP) Total value of goods and services produced by the residents of a nation, both within the nation as well as beyond its borders. Like GDP, GNP is measured within a certain time frame, usually a year.

hajj In Islam, a pilgrimage to Mecca.

hajjiyy "Pilgrim" in Arabic.

hegira Arabic for "flight" or "exodus"; generally used to describe the move of the Muslim prophet Muhammad from Mecca to Medina.

hominid Biological term used to describe the various branches of the Hominidae, the family from which modern humans descend according to evolutionary theory.

ideology A coherent or systematic way of looking at human life and culture.

imam A spiritual and political leader of a Muslim state.

imamate The region or state ruled by an imam.

indigénat Separate legal code used by France in its judicial dealings with the indigenous African population of its colonies

infidel Term used as an epithet to describe one who is unfaithful or an unbeliever with respect to a particular religion.

infrastructure Basic physical, economic, and social facilities and institutions of a community or country.

Janissary From the Turkish for "new soldier," a member of an elite Ottoman military corps.

jebel "Mountain" in Arabic.

kabaka The word for "king" in Babito and Buganda cultures.

kemet Egyptian for "black earth."

kora Small percussion instrument played by some griots.

kraal Enclosure for cattle or a group of houses surrounding such an enclosure.

lineage A group whose individuals trace their descent from a common ancestor; usually a subgroup of a larger clan.

lingua franca Common language used by speakers of different languages.

Luso-African Word that describes the combined Portuguese and African cultures, especially the offspring of Portuguese settlers and indigenous African women. (The Latin name for the area of the Iberian Peninsula occupied by modern Portugal was Lusitania.)

madrasa Theological school for the interpretation of Islamic law.

Mahdi Arabic word for "enlightened one," or "righteous leader"; specifically, the Muslim savior who, in Islamic belief, is to arrive shortly before the end of time.

mamluk Arabic for "one who is owned"; capitalized, it is a member of an elite military unit made up of captives enslaved and used by Islamic rulers to serve in Middle Fastern and North African armies

mansa Mande term for "king" or "emperor."

marabout A mystical Muslim spiritual leader.

massif A mountainous geological feature.

mastaba Arabic for an inscribed stone tomb.

matrilineal Relating to descent on the maternal, or mother's, side.

medina Arabic word for the old section of a city.

megaliths Archaeological term meaning "large rocks"; used to describe stelae and such features as cairns and tumuli that mark important places or events for many ancient cultures.

mestizo Adjective meaning "of mixed blood."

mfecane Zulu word meaning "the crushing." When capitalized, the word refers to the nineteenth-century Zulu conquests that caused the mass migration of peoples in southern Africa.

microliths Archaeological term meaning "small rocks"; used to describe sharpened stone blade tools of Stone Age cultures.

Monophysite Related to the Christian tradition that holds that Jesus Christ had only one (divine) nature.

Moor An Arab or Berber conqueror of al-Andalus (Muslim Spain).

mulatto The offspring of a Negroid (black) person and a Caucasoid (white) person.

mwami Head of the Tutsi political structure, believed to be of divine lineage.

negusa negast "King of kings" in Ethiopic; traditional title given to the ruler of Ethiopia.

neocolonialism Political or economic policies by which former colonial powers maintain their control of former colonies.

Nilotic Relating to peoples of the Nile, or Nile River basin, used especially to describe the languages spoken by these peoples.

Nsibidi Secret script of the Ekoi people of Nigeria.

oba Yoruba king or chieftain.

pasha A high-ranking official in the Ottoman Empire.

pashalik Territory or province of the Ottoman Empire governed by a pasha.

pass book A feature of apartheid-era South Africa, pass books were identification documents that black Africans, but not whites, were required by law to carry at all times.

pastoralists People whose livelihood and society center on raising livestock.

patriarch Male head of a family, organization, or society.

patrilineal Relating to descent through the paternal, or father's, side.

poll tax A tax of a fixed amount per person levied on adults.

polygyny The practice of having more than one wife or female mate at one time.

prazeros Portuguese settlers in Africa who held prazos.

prazos Similar to feudal estates, parcels of land in Africa that were leased to Portuguese settlers by the Portuguese king.

primogeniture A hereditary system common in Africa by which the eldest child, or more commonly, the eldest son, receives all of a family's inheritance.

proverb A short popular expression or adage. Proverbs are tools for passing on traditional wisdom orally.

pygmy Greek for "fist," a unit of measurement; used to describe the short-statured Mbuti people.

qadi Arabic for "judge."

Quran (also spelled Koran) Arabic for "recitation," and the name of the book of Muslim sacred writings.

ras A title meaning "regional ruler" in Ethiopia.

rondavel Small, round homes common in southern Africa.

salaam Arabic for "peace."

sarki Hausa word for "king."

scarification Symbolic markings made by pricking, scraping, or cutting the skin.

secret society Formal organizations united by an oath of secrecy and constituted for political or religious purposes.

shantytowns A town or part of a town consisting mostly of crudely built dwellings.

sharia Muslim law, which governs the civil and religious behavior of believers.

sharif In Islamic culture, one of noble ancestry.

sheikh (**shaykh**, **sheik**) Arabic word for patrilineal clan leaders.

sirocco Name given to a certain type of strong wind in the Sahara Desert.

souk Arabic word for "market."

stelae Large stone objects, usually phallus-shaped, whose markings generally contain information important to those who produced them.

stratified Arranged into sharply defined classes.

stratigraphy The study of sequences of sediments, soils, and rocks; used by archaeologists to determine the approximate age of a region.

sultan The king or sovereign of a Muslim state.

sultanate The lands or territory ruled by a sultan.

syncretism The combining of religious beliefs to form a new religion.

taboo (adj.) forbidden by custom, usually because of the fear of retribution by supernatural forces; (n.) a prohibition based on morality or social custom.

tafsir Arabic for "interpretation," especially as regards the Quran.

taqwa In Islam, the internal ability to determine right from wrong.

taro Another name for the cocoyam, an edible tuber common throughout Africa.

tauf Puddled mud that, when dried, serves as the foundation for some homes in sub-Saharan Africa.

teff A grass native to Africa that can be threshed to produce flour.

theocracy Government of a state by officials who are thought to be guided by God.

ulamaa Islamic learned men, the inheritors of the tradition of the prophet Muhammad.

vizier A high-ranking official in a Muslim state, esp. within the Ottoman Empire.

SUGGESTED READINGS

Abu-Lughod, Janet L. *Before European Hegemony: The World System A.D.* 1250–1350. New York: Oxford University Press, 1989.

Abun-Nasr, Jamil M. A History of the Maghrib in the Islamic Period. New York: Cambridge Univ. Press, 1987.

Ajayi, J. F. A. and Crowder, Michael, eds. *History of West Africa*. *Vol.* 1, 3rd ed. Burnt Mill, Harlow, Essex, UK: Longman, 1985. *Vol* 2. 2nd ed. Burnt Mill, Harlow, Essex, UK: Longman, 1987.

Anderson, Martha G., and Christine Mullen Kreamer. Wild Spirits, Strong Medicine: African Art and the Wilderness. New York: Basic Civitas Books, 1999.

Awolalu, Omosade. *Yoruba Beliefs and Sacrificial Rites*. New York: Longman, 1979.

Baur, John. 2000 Years of Christianity in Africa: An African History, 62–1992. Nairobi, Kenya: Paulines, 1994.

Beach, David N. *The Shona and Zimbabwe*, 900–1850: an Outline of Shona History. Gwelo, Zimbabwe: Mambo Press, 1980.

Berens, Penny, Candy Malherbe, and Andy Smith. *The Cape Herders: A History of the Khoikhoi of Southern Africa*. Emile Boonzaier, ed. Athens: Ohio Univ. Press, 1998.

Birmingham, David and Phyllis M. Martin, eds. *History of Central Africa*. 2 vols. New York: Longman, 1983.

Bovill, Edward William. *The Golden Trade of the Moors:* West African Kingdoms in the 14th Century, 2nd ed. London: Oxford University Press, 1968.

Brett, Michael, and Elizabeth Fentress. *The Berbers (The People of Africa)*. Malden, Mass.: Blackwell Pub., 1997.

Brooks, George E. Landlords and Strangers: Ecology, Society, and Trade in Western Africa, 1000–1630. Boulder, Colo.: Westview Press, 1993.

Brooks, Miguel F., trans. and ed. *Kebra Nagast* [The Glory of Kings]. Lawrenceville, N.J.: Red Sea Press, 1998.

Bulliet, Richard W. *The Camel and the Wheel.* Cambridge, Mass.: Harvard University Press, 1975.

Butler, Alfred Joshua. *The Arab Conquest of Egypt and the Last Thirty Years of the Roman Dominion*, 2d ed. P. M. Fraser, ed. Oxford: Clarendon Press, 1978.

Buxton, David. The Abysinnians. New York: Praeger Publishers, 1970.

Chauveau, Michel. Egypt in the Age of Cleopatra. Ithaca, N.Y.: Cornell University Press, 2000.

Chami, F. A. *The Tanzanian Coast in the First Millennium AD*. Uppsala, Sweden: Societas Archaeologica Upsaliensis, 1994.

Connah, Graham, ed. *Transformations in Africa: Essays on Africa's Later Past.* Uppsala, Sweden: Societas Archaeologica Upsaliensis, 1994.

Curtin, Philip D. *The Rise and Fall of the Plantation Complex*, 2nd ed. New York: Cambridge Univ. Press, 1998.

DeCorse, Christopher R. *An Archaeology of Elmina: Africans and Europeans on the Gold Coast*, 1400–1900. Washington: Smithsonian Institution Press, 2001.

Duffy, James. *Portuguese Africa*. Cambridge, Mass.: Harvard University Press, 1959.

El Fasi, M., ed. Africa from the Seventh Century to the Eleventh Century. Vol. 3, UNESCO General History of Africa. Berkeley, Calif.: Univ. of California Press, 1988.

Elleh, Nnamdi. African Architecture: Evolution and Transformation. New York: McGraw-Hill, 1996.

Ephirim-Donkor, Anthony. *African Spirituality*. Trenton, N.J.: Africa World Press, 1998.

258 Suggested Readings

Esposito, John L., ed. *The Oxford History of Islam.* New York: Oxford University Press, 2000.

Fisher, Robert B. West African Religious Traditions. Maryknoll, N.Y.: Orbis Books, 1998.

Garlake, Peter S. *Great Zimbabwe*, rev. ed. Harare, Zimbabwe: Zimbabwe Pub. House, 1985.

Garrard, Timothy F. Akan Weights and the Gold Trade. London: Longmans, 1980.

Hall, Martin. Farmers, Kings, and Traders: The People of Southern Africa 200–1860. Chicago: University of Chicago Press, 1990.

Hilton, Anne. *The Kingdom of Kongo*. Oxford: Oxford Studies in African Affairs, 1985.

Hiskett, Mervyn. *The Course of Islam in Africa*. Edinburgh: Edinburgh University Press, 1994.

_____. The Development of Islam in West Africa. New York: Longman, 1984.

Holt, Peter Malcolm, and M. W. Daly. The History of the Sudan, from the Coming of Islam to the Present Day, 4th ed. New York: Longman, 1988.

Horton, Mark. *Shanga: The Archaeology of a Muslim Trading Community on the Coast of East Africa.* London: The British Institute in Eastern Africa, 1996.

Ifeka, Caroline, and G. T. Stride. *Peoples and Empires of West Africa*. New York: Africana Publishing Company, 1971.

Isichei, Elizabeth Allo. *A History of the Igbo People*. New York: St. Martin's Press, 1976.

_____. A History of Nigeria. London: Longmans, 1983.

Kallen, Stuart. *The Lost Kingdoms of Africa: Black Africa Before 1600*. Edina, Minn.: Abdo & Daughters, 1990.

Kimambo, I. N., and Temu, A. J. A History of Tanzania. Nairobi: East African Publishing House, 1969.

Kusimba, Chapurukha M. The Rise and Fall of the Swahili States. Walnut Creek, Calif.: Altamira Press, 1999.

Law, Robin. The Horse in West African History: The Role of the Horse in the Societies of Pre-colonial West Africa. New York: Oxford University Press, 1980.

Levine, D. N. Wax and Gold: Tradition and Innovation in Ethiopian Culture. Chicago: Univ. of Chicago Press, 1965.

Levtzion, Nehemia. *Ancient Ghana and Mali*. New York: Holmes and Meier Publishing, 1973.

Lovejoy, Paul E. *Transformations in Slavery: A History of Slavery in Africa*, 2nd ed. New York: Cambridge University Press, 2000.

Mansour, H. Mansour. The Maliki School of Law: Spread and Domination in North and West Africa 8th to 14th Centuries, C.E. Bethesda, Md.: Austin and Winfield Publishers, 1994.

Marcus, Harold G. A History of Ethiopia. Berkeley: University of California Press, 1994.

McCarthy, Justin. *The Ottoman Turks: An Introductory History to 1923*. New York: Longman, 1997.

McIntosh, Roderick J. *The Peoples of the Middle Niger.* Oxford, U.K.: Blackwell Publishers, 1998.

McIntosh, Susan Keech. Excavations at Jenne-Jeno, Hambarkatolo, and Kanianga: The 1981 Season. Berkeley: University of California Press, 1995.

Middleton, John. *The World of the Swahili*. New Haven, Conn.: Yale University Press, 1992.

Miers, Suzanne and Igor Kopytoff. *Slavery in Africa: Historical and Anthropological Perspectives*. Madison: University of Wisconsin Press, 1977.

Miller, Joseph C. Kings and Kinsmen: Early Mbundu States in Angola. Oxford: Clarendon Press, 1976.

Mudenge, S. I. G. A Political History of Munhumutapa, c. 1400–1902. Harare: Zimbabwe Publishing House, 1988.

Niane, Djibril Tamsir, ed. *Africa from the 12th to the 16th Century, Vol 4*. UNESCO General History of Africa. Berkeley, Calif.: University of California Press, 1984.

Northrup, David. *Africa's Discovery of Europe:* 1450 to 1850. New York: Oxford University Press, 2002.

Nurse, Derek, and Thomas Spear. *The Swahili: Reconstructing the History and Language of an African Society,* 800–1500. Philadelphia: Univ. of Pennsylvania Press, 1985.

Ojo, G. J. Afolabi. *Yoruba Culture: A Geographical Analysis*. London: University of London Press, 1966.

Pankhurst, Richard. History of Ethiopian Towns from the Middle Ages to the Early Nineteenth Century. Philadelphia: Coronet Books, 1985.

. The Ethiopian Borderlands. Lawrenceville, N.J.: The Red Sea Press, 1997.

Parry, J. H. The Age of Reconnaissance. Berkeley: University of California Press, 1982.

Pearson, Michael N. Port Cities and Intruders: The Swahili Coast, India, and Portugal in the Early Modern Era. Baltimore, Md.: Johns Hopkins University Press, 1999.

Peters, F. E. The Hajj. Princeton, N. J.: Princeton University Press, 1994.

Phillipson, D. W. Ancient Ethiopia: Aksum, Its Antecedents and Successors. London: British Museum Press, 1998.

Pouwels, Randall Lee. Horn and Crescent: Cultural Change and Traditional Islam on the East African Coast, 800-1900. New York: Cambridge University Press, 1987.

Quarcoopome, Tno West African Traditional Religion. Ibadan, Nigeria: African Universities Press, 1987.

Reefe, Thomas Q. The Rainbow and the Kings: A History of the Luba Empire to 1891. Berkeley: University of California Press, 1981.

Scarr, Deryck. Slaving and Slavery in the Indian Ocean. Hampshire, UK.: Palgrave, 1998).

Schoenbrun, David Lee. A Green Place, a Good Place: Agrarian Change, Gender, and Social Identity in the Great Lakes Region to the 15th Century. Portsmouth, N.H.: Heinemann, 1998.

Shaw, Thurstan, Paul Sinclair, Bassey Andah, and Alex Okpoko, eds. The Archaeology of Africa: Food, Metals and Towns. London and New York: Routledge, 1993.

Sweetman, David. Women Leaders in African History. Exeter, N.H.: Heinemann, 1984.

Taddesse Tamrat. Church and State in Ethiopia, 1270-1527. Oxford: Clarendon Press, 1972.

Thogbani, Akbarall. Mansa Musa: The Golden King of Mali. Dubuque, Iowa: Kendall/Hunt Publishing, 1998.

Thomas-Emeagwali, Gloria, ed. Science and Technology in African History with Case Studies from Nigeria, Sierra Leone, Zimbabwe and Zambia. Lewiston, N.Y.: The Edwin Mellen Press, 1992.

Thornton, John. Africa and Africans in the Making of the Atlantic World, 1400-1800. New York: Cambridge Univ. Press, 1998.

Van Sertima, Ivan. They Came Before Columbus: The African Presence in Ancient America. New York: Random House, 1976.

____, ed. Blacks in Science: Ancient and Modern. New Brunswick, N.J.: Transaction Publishers, 1983.

Vansina, Jan. The Children of Woot: A History of the Kuba Peoples. Madison: University of Wisconsin Press, 1978.

___. Paths in the Rainforests. Madison: University of Wisconsin Press, 1990.

Welsby, Derek A., The Medieval Kingdoms of Nubia: Pagans, Christians and Muslims along the Middle Nile. London: British Museum Press, 2002.

Wright, Donald R. The World and a Very Small Place in Africa. Armonk, N.Y.: M.E. Sharpe, 1997.

Wyatt, Thomas, ed. The Koran. Translated by Dawood, N. J. New York: Penguin, 1990.

INDEX

Bold page numbers indicate main entries. Page numbers followed by the letter c refer to a timeline; the letter f refers to illustrations; and the letter m indicates a map.

4	416 7 (1: 677	~ 4	6 1 45: 200 210
A	Alfonso I (king of Kongo)	cotton 54	South Africa 209, 210
Aba 1	xxxviiic, 134–135	disease in medieval	Swahili Coast 213
Abba Libanos 1	Africa, Physical Map (2005	Africa 61–62	tsetse flies 225
Abbasid dynasty	CE) ixm	domesticated animals 65	Twifo 229
Abu Salih (I) 2–3	Africa, Political Map (2005	economy 66	Uganda 230
Egypt 67	CE) viiim	Engaruka 68–69	Yoruba 244
Islam 110	Africa and the	Equatorial Guinea 69	Yorubaland 245
Kharijite 123, 124	Mediterranean Region:	Etosha Pan 71	Zambia 249
Mamluks 150	Major Empires and	family 73	Ahmad ibn Tulun 67
Abd Alla ibn Yasin 1	Kingdoms (400–1500)	Fatimids 75	Aïr Massif 8–9
Almoravids 13	viim	festivals 75	Aja 9, 32
Nouakchott 171	Africa to Asia trade routes	Ga-Dangme 80	Akan xxxvic, xxxviic, 9
Yusuf ibn Tashbin 245	(c. 1500) 223m	Ganwa 82	akofena 10
Abd al-Mumin xxxvic, 2	Agades	Geba River 83	Akyem 10
Abu Yaqub Yusuf 3	Aïr Massif 9	Ghana 84, 85	Ashanti 23–24
Almohads 12–13	Tuaregs 227	Gobir 88	Banda 28
Masmuda 155	9		
	Agaw 5–6	Great Zimbabwe 92, 93	Brong 37
Muminid 163	Aksum 10	Guinea 95	Fante 74
Abd al-Rahman ibn	Amda Siyon 14	Hambarketolo 98	festivals 76
Muawiya 15	Amharic 14	Hutu 102	Kwahu 137
Abdullahi Burja 2	Agbor 6	Ibibio 103	royal stool 210
Abu al-Hasan Ali 2	Age of Discovery xxxviiic,	Igala 104	Twifo 229
Abu Bakr 2	6-8, 7m	Igbo 105	women in medieval
Abu al-Hasan Ali 2	Bartolomeu Dias 59	Ilebo 106	Africa 239
Almoravids 13	Henry the Navigator 99	Iru 108	Akhenaten IV 161
jihad 156	Aghlabids 142	Itsekiri 113	Akil, Chief xxxvic, 9–10, 12
Mansa Karifa 122	agriculture 8	Kenya 123	akofena 10
Kumbi Saleh 136	Aba 1	Kikuyu 124	Aksum viim, xxxvc, 10
Maliki Sunni doctrine	Acholi 3–4	kingdoms and empires	Adal 4
150	Adulis 5	125, 126	Adulis 5
Abu Salih (I) 2–3	Agaw 6	Kongo kingdom 134	Agaw 6
Abu Salih (II) 3	Agbor 6	Kono 135	Arab coastal trade 15
Abu Yaqub (Marinid) 221	Akan 9	Konso 135	Arabs, influence of 18
Abu Yaqub Yusuf (Almohad)	Akure 10	Kukiya 136	Asmara 24
3	Akyem 10	labor 138	Beja 31
Almohads 13	Alur 14	Mande 152	Christianity 45
Muminid 163	Angola 15	Mossi States 162	Debre Damo 59
Accra 3	Audaghost 24	Niamey 168	Eritrea 69–70
Acholi 3–4	Bambara 28	Niani 168	Ethiopia 70
Adal 4	banana 28	Ouagadougou 177	Gudit 95
Adar 5		Ovambo 177	Yitbarek 244
Harer 99	Bantu expansion 29		Akure 10
	Benue River 33	Popo 180	
Zara Yakob 250	Beta Israel 33	Sahara desert 190	Akyem 10
Aden, Gulf of 4–5	Bissau 35	Sanga 194	Ala 103
Adulis 5	Buganda 37	science 197, 198	alafin 10–11
Aksum 10	Burundi 38	Serer 199	oni of Ife 176
Afar 5	coffee 51	Sidamo 202	Oyo kingdom 178
salt mining 193–194	Democratic Republic of	Sijilmasa 203	Oyo mesi 178
salt trade 194	the Congo 52	Silla 203–204	Alexandria viim, 68

Alfonso VIII (king of	Morocco 162	al-Azhar 24	architecture 20-22, 21f. See
Castile) 243	Muminid 163	Islam 110	also Lalibela, churches of
Alfonso VI (king of Castile	Nouakchott 171	Juhaynah 156	Conical Tower 53
and León)	Sahara desert 191	Kiswahili 133	Gedi 83
al-Andalus 15	Sanhaja Berbers	Malagasy 148	Great Zimbabwe 93
Yusuf ibn Tashbin 246	195–196	Quran 184, 185	Husuni Kubwa Palace
Algeria viiim, 11	Senegambian kingdoms	trade and commerce	101
Abu al-Hasan Ali 2	and empires 129	222	labor 138
Dahia al-Kahina 56–57	Sijilmasa 203	Umayyad 231	Lalibela (king) 139
Tlemcen 220	Soninke 209	Arabic alphabet 240	Njimi 170
Ali, Sunni xxxviic, 11–12	Tlemcen 220	Arabic Muslims 70	Owo 177–178
Chief Akil 10	Tunka Manin 228	Arabs xxxvc, xxxvic,	towns and cities 222
Islamic centers of learn-	Yusuf ibn Tashbin	17–18	Zagwe dynasty 248
ing 113	245–246	Algeria 11	Arguin trading fort xxxviic,
Jenne 115	Alur 14	al-Andalus 15	22, 100
Songhai 207–208	Alwa 14, 171	Chad 43	Arianism 45
Songhai Empire 131	Amda Michael 68	Dahia al-Kahina 56–57	Armenia 3
Timbuktu 220	Amda Siyon xxxviic, 14	Daria al-Kanina 30–37 Daza 58	Arochukwu Oracle 22
Walata 234	Afar 5		Aro people 22
Za 247	Damot 57	Egypt 67 Indian Ocean trade 107	art 22–23
Allada 12, 32	Amda Siyon (son of	Islam, influence of 111	Abu Yaqub Yusuf 3
Allah 109	Eskender) 68	ivory 114	kingdom of Benin 33
alluvial panning 89, 90	Amhara xxxvc	Juhaynah 156	Ennedi 69
Almohads viim, xxxvic,	Ethiopia 70	Kenya 123	Fang 74
12–13	Yekuno Amlak 243	Kharijite 123	Ile-Ife 106
Abd al-Mumin 2	Amharic 5, 14	Mafia Island 145	numuw 173
Abu Yaqub Yusuf 3	Amharic writing 240	Maghrib 146	nyamakalaw 173
Almoravids 14	Amr ibn al-As 67	Maqurrah 153	Owo 177
al-Andalus 15	ancestors 76	Mauritius 156	artisans. See craftspeople
Henry the Navigator	al-Andalus xxxvic, 14–15	Mogadishu 160	arts and crafts
100	Abu al-Hasan Ali 2	Morocco 161–162	Aba 1
Islam 110	Abu Yaqub Yusuf 3	Mozambique 162	beads and jewelry 31
jihad 156	Almohads 12, 13	Nobatia 170	craftspeople 54
Maghrib 147	Almoravids 13	Red Sea trade 187	economy 66
Maghrib kingdoms and	Berbers 33	Sahara desert 191	Fez 77
empires 129	Islam 110	shipbuilding 201–202	kingdoms and empires
Marinids 153	Islamic centers of learn-	Sofala 205	126
Marrakech 154	ing 112	Republic of the Sudan	Kono 135
Masmuda 155	Maimonides 147	211	pottery 180–182
Mediterranean Sea 159	Sanhaja Berbers 196	Tunis 227	Yorubaland 245
Morocco 162	Yaqub al-Mansur 243	Tunisia 228	Zimbabwe 251
Muminid 163	Yusuf ibn Tashbin 246	Waqwaq 236	Ashanti 23–24
Sijilmasa 203	Angola viiim, 15	warfare and weapons	beads and jewelry 31
Tunisia 228	Bantu expansion 29	236	festivals 76
Yaqub al-Mansur 242,	Lunda kingdom 144	Western Sahara 237	gold trade 90
243	Mbundu 156	Zanzibar 250	Twifo 229
Almoravid Empire (1055– 1146) xxxvic, 13m	Ovambo 177 Ovimbundu 177	Arabs, influence of 18–19,	Ashanti fertility statuettes
		18 <i>f</i> archaeology 19–20	23f
Almoravids 13m, 13–14	salt trade 194 animals 41		Ashanti gold plate 89f
Abd Alla ibn Yasin 1	Anlo 123	Angola 15 art 22	Asia, trade routes to (c. 1500) 223 <i>m</i>
Algeria 11 Almohads 12	antecedence 205		Askia Muhammad 132
al-Andalus 15		Bigo 34 Gambia stone circles	Asmara 24
Fez 76	Arab coastal kingdoms viim, 126–127	81–82	
Ghana Empire 87, 130		Hambarketolo 98	Asodeboyede 10 astronomy 197
	Arab coastal trade 15–16, 16f, 107m	churches of Lalibela	
Henry the Navigator 100 Islam 110	Arabs, influence of 19	140	Aswan High Dam 74
jihad 156	Augila 24	music 165	Atlantic coast kingdoms 129
Kumbi Saleh 136	8		
Maghrib 147	transportation 224 Arab conquest of North	Ntusi 171 pottery 180–182	Audaghost xxxvc, 24, 195
Maghrib kingdoms and	Africa (640–711) 18m	Thulamela 218–219	Augila 24 Averroës
empires 129	Arica (040–711) 18m Arabia xxxvc	towns and cities 222	
Marrakech 154	Arabic 16–17, 17f	Zimbabwe 250–251	Abu Yaqub Yusuf 3 science 197
Mauritania 156	Algeria 11	Archaic Period 69	Ayagba 104
Mediterranean Sea 159	Arab coastal trade 16	archery 167–168	Ayn Jalut 67
carterranean oca 137	Time consultance to	101 100	

Ayyubid dynasty	Kamba 118	al-Andalus 15	Kanem-Bornu (empire of
al-Azhar 25	kingdoms of the East	Augila 24	Kanem) 120
Egypt 67–68	African Interior 127	Chad 43	Kanuri 121
Islam 110	Kongo 133	Dahia al-Kahina 56	Sao 196
Saladin 193	Madagascar 145	Donatism 65	Botswana viiim, 36
al-Azhar xxxvic, 24–25	Malagasy 148	Fatimids 75	Bovine Period 69
Cairo 40	Mbundu 156	Fezzan 77	Brass (kingdom) 36
Islamic centers of learn-	Mozambique 162	Islam 110	brick
ing 112, 113	Nyoro 173–174	Kharijite 123, 124	architecture 21
8 , -	Ovambo 177	Libya 143	Njimi 170
В	Ovimbundu 177	Maghrib 146–147	Brong 37, 128
babalawo 26	Soga 206	Marinids 153	bronze 37
Baeda Maryam 4	South Africa 209, 210	Masmuda 154–155	archaeology 19
Bagauda xxxvic, 26, 120	Swaziland 215–216	Mauritania 156	art 23
Baggara 26–27	Lake Tanganyika 218	merchants 160	kingdom of Benin 33
Bakongo 134, 135	Toro 221	Morocco 161–162	Edo 67
al-Bakri 27	Uganda 230	pottery 181	Ile-Ife 106
Sanhaja Berbers 195	Venda 232	Sahara desert 190–191	lost-wax process (ciré
towns and cities 221	Lake Victoria 232	Sijilmasa 203	perdue) 143
Tunka Manin 228	Xhosa 241	Taghaza 217	Sao 196
Bali 27	Zanj 249	Tlemcen 220, 221	Takedda 218
balls 165	Zimbabwe 250	Toubou 221	Yoruba 244
Bamako xxxvic, 27	Banu Ghaniya 243	trans-Saharan trade	bubonic plague. See plague
Bambara 27–28, 27 <i>f</i>	Bariba 29–30	routes 225	Buganda xxxviic, 37
griot 94	Bariba metallurgy 30, 32	Tuaregs 226	music 165
numuw 173	bark fiber 30	Tunis 227	Sekabaka Kintu 198
nyama 173	Barmandana xxxvic, 31	Tunisia 228	Bugangaizi 37
nyamakalaw 173	Bayajida, Prince 99	Umayyad 231	Bulala 37
Bambara wood-and-metal	beads and jewelry 31	warfare and weapons 236	Kanem 118
door lock 27f	copper 53	Western Sahara 237	Kanem-Bornu (empire of
banana 28	Twifo 229	Yaqub al-Mansur 242	Kanem) 120, 132
agriculture 8	Bedouins 17	Zaghe 247	Bunyoro 38
Bantu expansion 29	Beja xxxvc, 31-32	Beta Israel 33–34, 250	Bito 35
Buganda 37	Agaw 6	Betsimisaraka 34	Nyoro 173
Banda 28	Eritrea 69	Bida. See Ouagadou-Bida	Bunyoro-Kitara viim,
Banjul 29	Benin, kingdom of viim,	Bigo 34	xxxviic, 230
Bantu expansion xxxvc, 29	32–33, 32f	Lower Guinea kingdoms	Burkina Faso viiim, 38
agriculture 8	Akure 10	and empires 128	art 22
Democratic Republic of	art 23	Ntusi 171	Dogon 63
the Congo 52	craftspeople 54	Bilad al-Sudan 34, 211	Fada-n-Gurma 73
disease in medieval	Ekiti 68	Bini. See Edo	Mamprusi 151
Africa 61	Ewuare 71–72	Biram 35	Mossi States 162
Hutu 101–102	Lower Guinea kingdoms	Bissau 35 , 83	Ouagadougou 176
Kikuyu 124	9	Bito xxxviiic, 35	Burundi viiim, xxxvic, 38
_ *	and empires 128		Ganwa 82
Malawi 148	Nigeria 169	Bunyoro 38 Hinda 101	
Namibia 167 Shona 202	Oduduwa 175		Hutu 101
	Old Oyo 175	Nyoro 173, 174	Tutsi 228
South Africa 209	oni of Ife 176	Toro 221	Busoga 35
Swaziland 216	Owo 177	Uganda 230	bwami 218
Bantu-speaking people	uzamas 231	Black death. See plague	Byzantine Africa xxxvc,
XXXVC	Yorubaland 245	blacksmiths	38–39, 39 <i>f</i>
Angola 15	Benin, Republic of viiim, 32	art 23	Algeria 11
Atlantic coast kingdoms	Allada 12	economy 66	Tunisia 228
129	Bariba 29, 30	numuw 173	Byzantine Empire
Bantu expansion 29	Dahomey 57	Bobo 22, 35	Christianity 48
Botswana 36	Yoruba 244	Bonny xxxviic, 35–36	Egypt 67
Chokwe 44	Benin City 222	Bono 36, 128	Maghrib kingdoms and
Fang 73–74	Benue River 33	Book of Knowledge of	empires 129
Gabon 79	Berbers xxxvc, xxxvic, 33.	Mechanical Processes (Al-	Mediterranean Sea 159
Ganda 82	See also Sanhaja Berbers	Dzajari) (manuscript illu-	warfare and weapons
Herero 100	Abd al-Mumin 2	mination) 113f	236
Himba 100–101	Abu Yaqub Yusuf 3	Borkou 36	
Hinda 101	Algeria 11	Bornu viim, xxxvc, xxxviic,	C
Hutu 101–102	Almohads 12, 13	36	Cabinda viiim
Kalahari Desert 118	Almoravids 13	Abdullahi Burja 2	Ca'da Mosto, Alvise 81

6	F 1: 60	Diag 24	Lualaha Diman 142
Cairo viim, xxxvic, 40	Ennedi 69	Bigo 34	Lualaba River 143
al-Azhar 24	Juhaynah 156	Kasonko 122	Luba 144
economy 66	Teda 218	kingdoms of the East	Lunda kingdom 144
Egypt 67	Chad, Lake viim	African Interior 127	Sanga 194
Fatimids 75	Chad 43	Kitara Complex 133	Lake Tanganyika 218
trans-Saharan trade	Kanem-Bornu (empire of	Ndahura 168	Congo, Republic of the
routes 225	Kanem) 119	Toro 221	viiim, 52–53
caliph 92	Kanuri 121	Uganda 230	Congo basin 51–52, 194
camels	Changamire xxxviiic, 43–44	Wamara 234–235	Congo River viim, 51–52
caravans 41, 42	chariots 223	women in medieval	Conical Tower 53, 122
domesticated animals 64	Chemama 44	Africa 239	copper 53
Sanhaja Berbers 195	Cheng-Ho xxxviic, 44	city-state 49	archaeology 20
		Daura (Hausa States)	Sao 196
transportation 223	China xxxviic, 200–201		
Cameroon viiim, 20, 40–41	Chinese trade 44, 181	58	Yoruba 245
Canary Islands viiim	Chokwe 44	Gedi 83	Zambia 249
canoes 224	Christian Ethiopian Empire	Ghana Empire 85	copper mines 53
Cape of Good Hope 41	xxxviic	Ijo 106	Aïr Massif 9
Age of Discovery 7	Adal 4	Sijilmasa 203	Takedda 217
Vasco da Gama 80	Amda Siyon 14	women in medieval	copper trade
Cape Verde viiim	Filippos 77	Africa 239	Aïr Massif 9
Cape Verde Islands 41	Sidamo 203	clans	Jenne-Jeno 115
caravan routes	Christianity 44–47, 46f	Akan 9	Takedda 218
Gulf of Aden 5	Afar 5	Akyem 10	trans-Saharan trade
Aïr Massif 9	Aksum 10	Ashanti 24	routes 225
Arabs 17	Alwa 14	Atlantic coast kingdoms	Coptic Christianity 53–54
Ivory Coast 114	Beja 31	129	Christianity in Egypt
caravans 41–42	Byzantine Africa 38	Republic of the Congo	47
	,	52	
archaeology 20	Coptic Christianity		Egypt 67
gold trade 90	53–54	Fang 74	Fetha Nagast 76
Kumbi Saleh 136	the Crusades 54–55	Fulani 78	cotton 54
Sahara desert 191	Debre Damo 59	Ga-Dangme 80	agriculture 8
Tadmakka 217	Donatism 65	Hutu 102	Hausa States 99
Teda 218	Egypt 67	Ijo 106	Rano 187
Timbuktu 219	Eleni 68	Kamba 118	Zambia 249
Toubou 221	Ethiopia 70	Keita clan 122	craftspeople 54
trade and commerce	Filippos 77	Nara 167	Bariba 30
222	jihad 156	social structure	beads and jewelry 31
trans-Saharan trade	Juhaynah 156	204–205	kingdom of Benin 33
routes 224, 225	Kaffa 118	class structure. See social	Bobo 35
Zazzau 250	Kongo kingdom 134	structure	economy 66
caravel 201f	Lalibela, town of 140	cloth and textiles 49–51,	Gobir 88
Age of Discovery 8	Maqurrah 153	50f	Ibibio 103
shipbuilding 202	Mbanza Kongo 156	agriculture 8	labor 138
Casamance River 42	Mediterranean Sea 159	bark fiber 30	nyama 173
cassava 42	monotheism 161	Edo 67	nyamakalaw 173
cats 64	Nine Saints 169–170	Fatimids 75	Sanga 194
cattle	Nobatia 170	Hausa States 99	Yoruba 244
domesticated animals	Nubia, Christian 171	trade and commerce	crops 42
64–65	religion 188	222	crucibles 20
Karamojong 121	Sabbatarians 190	trans-Saharan trade	Crusades, the 54–55
South Africa 209–210	Yekuno Amlak 243	routes 225	Cairo 40
Zimbabwe 250–251	Zagwe dynasty 248	clothing and dress 49	Fatimids 75
cavalry 42	Christianity, influence of	coffee 117	Saladin 192, 193
Sunni Ali 11, 12	xxxvc, xxxviiic, 47–48	coins	currency
transportation 224	Christians 75	Adulis 5	Adulis 5
warfare and weapons	Chukwu 22	archaeology 20	archaeology 20
236	churches. See also Lalibela,	Columbus, Christopher 8	copper 53
celebrations 187	churches of	Comoros viiim, 51	cotton 54
celestial navigation 201	Byzantine Africa 38	compass, magnetic 201	Cushitic languages
Central Africa viiim	Goba 88	Congo, Democratic	Ethiopia 70
Central African Republic	Lalibela (king) 139	Republic of the viiim, 52	Oromo 176
viiim, 42–43	Chwezi dynasty xxxviic,	Alur 14	Saho 191
Chad viiim, 43	48–49. See also Kitara	beads and jewelry 31	Cushitic-speaking peoples
Borkou 36	Complex	Ilebo 106	Konso 135
Daza 58	Alur 14	Kinshasa 132	Somali 206
Daza 30	711U1 1 J	Milishasa 132	Joinan 200

D	donkeys 64	Persian traders 179	Zagwe dynasty 248
Daboya 56	door with carvings (Ogdol,	Saladin 192–193	Zara Yakob 250
Dagomba 56	Mali) 148f	science 197	Ethiopian Orthodox Church
Dahia al-Kahina 11, 56–57	Dromedary (Equine) Period	towns and cities 221	Adal 4
Dahlak Archipelago 57	69	trans-Saharan trade	Agaw 6
Dahomey 57	drums 165	routes 225	Christianity 45
Aja 9	Dyula 65	Egyptian dialects 16	Christianity 48
Allada 12	Banda 28	Ekiti 68	Ethiopia 70
Yoruba 244	Bobo 35	elders 204, 205	Ge'ez 84
Dala Hill 57	Gambia stone circles 82	Eleni xxxviiic, 68, 184	Yekuno Amlak 243
Dali 58	Wangara gold fields 235	eleusine millet 4	Zagwe dynasty 248
Damot 57	E	Ella Saham 18	Ethiopic writing system 239
Darfur 57–58 Dauda, Sarki 58	E Eannes, Gil 6	Elmina, Fort	Etosha Pan 71 Europe
Daura 58, 99	earthworks 122	Age of Discovery 7 Ghana 85	Age of Discovery 6–8
Data 58	East Africa viiim, xxxvic,	Engaruka 68–69	shipbuilding 201
Debo, Lake 58	XXXVIIc, XXXVIIIc	Ennedi 69	Ewe 9, 71
Debre Birhan 58–59	Sofala 205	Equatorial Guinea viiim, 69	Eweka 67
Debre Damo 59, 170	Toro 221	Equine Period 69	Ewostatewos 190
debt bondage 204	Lake Victoria 232	Eritrea viiim, xxxvc, 69–70	Ewuare xxxviiic, 71–72
Dendi 12, 59	ecological zones 84	Afar 5	kingdom of Benin 32
dhow 16f, 214f, 224	economy 66	Agaw 5	Edo 67
Diara 59	Adulis 5	Asmara 24	Ekiti 68
Dias, Bartolomeu 59	family 73	Dahlak Archipelago 57	uzamas 231
Age of Discovery 7–8	kingdoms and empires	Massawa 155	exploration 99-100
Cape of Good Hope 41	125	Sabbatarians 190	Ezana (king of Aksum) 10
Dias, Dinis 6	Kongo kingdom 134	Eskender	
Dibbalemi, Mai xxxvic,	Kono 135	Adal 4	F
59–60	Mali Empire 148–149	Eleni 68	Fada-n-Gurma 73
Kanem-Bornu (empire of	Mamprusi 151	Ethiopia viim, viiim, xxxvic,	family 73
Kanem) 119	Mossi States 162	xxxviic, xxxviiic, 70–71.	architecture 20, 21
Kanuri 121	Sahara desert 191	See also Christian	art 22
Sao 196	salt mining 193–194	Ethiopian Empire	Bariba metallurgy 30
Dinka 60–61	Senegambian kingdoms	Abu Salih (II) 3	Islam 109
disease in medieval Africa 61–62	and empires 129 Warri 237	Adal 4 Afar 5	Kikuyu 124
domesticated animals	Yoruba 244	Agaw 5, 6	kingdoms and empires 125
64	Edo 67	Aksum 10	Mandinka 152
tsetse flies 225	Agbor 6	Amda Siyon 14	social structure
divination	kingdom of Benin 32	Amharic 14	204–205
Himba 101	Ewuare 71	Arab coastal trade 15	Swahili Coast 215
medicine 158	festivals 76	Arabs, influence of 18	Yoruba 244
divine rule 62	Yorubaland 245	Beta Israel 33, 34	famine 124
Mai Dibbalemi 60	Egypt viim, viiim, xxxvic,	Christianity, influence of	Fang 73-74
medicine 158	67–68	47–48	Fante 74
Njimi 170	Abu Salih (I) 2–3	Debre Birhan 58–59	Bono 36
royal stool 210	Agaw 6	Debre Damo 59	festivals 76
women in medieval	Aksum 10	Eleni 68	Faras 74
Africa 239	Arabic 16	Fetha Nagast 76	Far East trade 6, 8
diwan 62	Arabs, influence of 18	Goba 88	farim 75
djallaba 62	al-Azhar 24, 25	Gudit 95	farming. See agriculture
Djenné. See Jenne	Cairo 40	Kaffa 117	Fatima 75
Djibouti viiim, 62–63	Christianity, influence of 47	churches of Lalibela 139–140	Fatimids viim, xxxvic, 75 al-Andalus 15
Dogon 63–64, 63 <i>f</i> architecture 20	Coptic Christianity 53	Lalibela, town of 140	al-Aridarus 13 al-Azhar 24, 25
art 22–23	divine rule 62	Lasta Mountains 140	Berbers 33
Hombori 101	Faras 74	Naod 167	Cairo 40
science 197	Fatimids 75	Nara 167	Egypt 67
Yatenga 243	gold 88–89	Nine Saints 169–170	Islam 110
dogs 64	ironworking 108	Oromo 176	Libya 142
domesticated animals 8, 64	Islam, influence of 111	Sabbatarians 190	Maghrib kingdoms and
Donatism 65	Islamic pottery 181	Saho 191	empires 129
Christianity 44-45	Maimonides 147	Sidamo 202-203	Saladin 192
Christianity in North	Nubia, Christian	Solomonic Dynasty 206	Fernandez de Castro, Pedro
Africa 47	171–173	Yekuno Amlak 243	243

festivals 22, 75–76	shipbuilding 202	Islam, influence of 112	Kilwa 125
Fetha Nagast 76	Zanzibar 250	jihad 156	Kwahu 137
Fez 76–77	Gambia, The viiim, xxxviic,	Kumbi Saleh 136	Mali Empire 131
Maimonides 147	29, 80–81	Ouagadou-Bida 176	Mogadishu 161
marketplaces 154	Gambia River 81	Sanhaja Berbers 195	Senegambian kingdoms
trans-Saharan trade	Gambia stone circles 81,	Senegambian kingdoms	and empires 129
routes 225	81–82	and empires 129	Sijilmasa 203
Fezzan 77, 142, 143	Ganda 82	sharia 200	Soninke 208
Filippos 77, 190	craftspeople 54	Soninke 208–209	Taghaza 217
Fipa viim	kabaka 117	Sundiata 212	Takedda 218
fishing	Ganwa 82, 228	Susu 212	Timbuktu 219
Ijo 105	Gao xxxvc, 82–83	Tekrur 218	towns and cities 221
Ilebo 106	Sunni Áli 11	towns and cities 221	trans-Saharan trade
Sorko 209	Kossoi 135	Tukulor 227	routes 225
	Mansa Sakura 192	Tunka Manin 228	Tuaregs 227
folklore. See mythology			
food	Songhai 207	West African savanna	Tunka Manin 228
agriculture 8	trans-Saharan trade	kingdoms and empires	Twifo 229
Ashanti 24	routes 224, 225	130	Gomes, Diogo 81
banana 28	Za 247	Gihanga 228	gong 219
cassava 42	Zaghe 247, 248	giraffes 87	gourds 181
coffee 51	Geba River 83	Giriama 87	government
Ethiopia 70	Gedi xxxvic, 83-84	Gisu 87–88	Atlantic coast kingdoms
government 92	Ge'ez 84	Giyorgis, St. 88	129
Kikuyu 124	Amharic 14	goats 64	kingdom of Benin 32
marketplaces 154	writing 239–240	Goba 88	city-state 49
salt trade 194		Gobir 88	Fetha Nagast 76
	geography, study of 104		
science 198	al-Ghaba xxxvc, 84	gold xxxiii, 88–91, 89f	Ijo 106
women in medieval	Ghana viiim, xxxvc, 84–85	Afar 5	Itsekiri 113–114
Africa 239	Accra 3	Arguin trading fort 22	kabaka 117
Fouta Djallon 77, 242	Akyem 10	Beja 32	kingdoms of the East
fowl 64	Banda 28	economy 66	African Interior 127
France 198	Bono 36	Fante 74	Oyo mesi 178
frescoes 74	Brong 37	Ghana 84	Swahili Coast 214-215
Adam and Eve 46f	Daboya 56	Ghana Empire 86	Toro 221
fruit 28	Dagomba 56	Guinea 95	towns and cities 221
Fulani 77–78	Fante 74	Henry the Navigator	Tuaregs 226
Akan 9	Ga-Dangme 79	100	Tutsi 228
Sunni Ali 11	ghana, the 85	Indian Ocean trade 107	Twifo 229
Ashanti 24	Guinea 95	Keita clan 122	Wolof 238
beads and jewelry 31	Keta 123	Kumbi Saleh 136	Wolof empire 238
	_		<u> -</u>
Cameroon 41	Kwahu 137	Mansa Musa I 164	government, systems of
Fouta Djallon 77	Lower Guinea kingdoms	Ouagadou-Bida 176	91–92
Gambia River 81	and empires 128	Takedda 217, 218	Abd al-Mumin 2
Senegal 198	Mamprusi 151	Tanga 218	divine rule 62
the Sudan 211	Ouagadougou 177	Thulamela 218	diwan 62
Tekrur 218	trans-Saharan trade	gold mines xxxviic	Gran 4
Tuaregs 227	routes 225	gold 89–90	Grand Mask 22–23
Wolof 237	Twifo 229	Mande 152	Great Enclosure xxxvic
Fulfulde language 227	Volta River 232–233	trans-Saharan trade	Conical Tower 53
funerary items 194–195	ghana, the 85	routes 225	Great Zimbabwe 93,
,	Ghana Empire viim, xxxvc,	Wangara gold fields 235	93f
G	xxxvic, 85–87, 86m	Waqwaq 235	Great Kei River 92
Gabon viiim, 29, 79	Akan 9	gold trade xxxvc, xxxviic,	Great Lakes region
Gabrel-Rufa'el 79	Almoravids 13	90–91	
			Bantu expansion 29
Gabu viim, xxxvic, 79, 128	Audaghost 24	Akan 9	Bugangaizi 37
Ga-Dangme xxxvc, 79–80	Barmandana 31	Chief Akil 9	Kitara Complex 133
Accra 3	beads and jewelry 31	Almoravids 14	Ntusi 171
Lower Guinea kingdoms	Diara 59	Arab coastal kingdoms	Soga 205–206
and empires 128	Dyula 65	126	Great Mosque (Jenne) 66
royal stool 210	economy 66	Audaghost 24	Great Mosque (Mecca, Saudi
Galla. See Oromo	Fulani 78	Banda 28	Arabia) 157f
Gama, Vasco da xxxviiic, 80	ghana, the 85	Bono 36	Great Mosque (Timbuktu)
Age of Discovery 8	gold 89	Ghana Empire 130	220
Limpopo River 143	Guinea 95	Jenne 115	Great Mosque (Tlemcen)
Mafia Island 146	Guinea-Bissau 96	Jenne-Jeno 115	220
		, , , , , , , , , , , , , , , , , , ,	

Great Zimbabwe viim,	Hegira xxxvc, 157	Taghaza 217	Zambia 249
xxxvic, 92-94, 93f	Hehe viim	towns and cities 222	Zanzibar 249
Bantu expansion 29	Henry the Navigator (prince	Ibn Khaldun 192	Zimbabwe 251
Changamire 43	of Portugal) 6, 7, 99–100	Ibn Tumart. See Muhammad	Indonesian colonists 108,
gold 90	herding. See also pastoralism	ibn Tumart	145
Karanga 122	Baggara 26–27	al-Idrisi 104, 250	industry 221
kingdoms and empires	Fulani 77, 78	Ifat, kingdom of	iron 108
126	Kalahari Desert 118	Ethiopia 70	Acholi 4
kingdoms of the East	Kenya 123	Yekuno Amlak 243	Akure 10
African Interior 127	Khoikhoi 124	Ife viim	Angola 15
pottery 181, 182	Ovambo 177	kingdoms and empires	Bariba metallurgy 30
Shona 202	Tutsi 228	125–126	Republic of Benin 32
warfare and weapons	Herero 100	Lower Guinea kingdoms	Burundi 38
236	Etosha Pan 71	and empires 128	economy 66
Zimbabwe 251	Himba 100–101	Ife king (Yorubaland) 244f	Ga-Dangme 80
griot 94, 237	Kalahari Desert 118 Herodotus 223	Ifriqiya 104, 242	Gambia stone circles 82
Gudit 70, 95 Guinea viiim, xxxvic,	Hill Complex xxxvic	Igala 104–105 Igbo 105	Kanajeji 118 Malindi 150
xxxviic, 95–96	Conical Tower 53	Aba 1	Namibia 167
Akan 9	Great Zimbabwe 93	Agbor 6	numuw 173
akofena 10	Hima 100	Arochukwu Oracle 22	Soninke 208
Ewe 71	Hinda 101	festivals 75	Uganda 230
Fouta Djallon 77	Hutu 102	slavery 204	Yoruba 244
Kuranko 136	Iru 108	Takedda 218	Zambia 249
Yalunka 242	Nkole 170	Yoruba 245	ironworking 108
Guinea-Bissau viiim, 96	Toro 221	Igbo Ukwu	Bariba 29
Guinea Coast 10	Tutsi 228	archaeology 19	Bariba metallurgy 30
Gur	Himba 100–101	art 22	Swahili Coast 215
Dagomba 56	Hinda 100, 101	Ijebu 105	irrigation
Dogon 63	historians	Ogboni 175	banana 28
	Abu Salih (II) 3	Yorubaland 245	Engaruka 68–69
H	al-Bakri 27	Ijo 105–106	Iru 108
Hafsids	griot 94	Ilebo 106	Hutu 102
Libya 143	Ibn Battuta 103–104	Ile-Ife 106–107	Nkole 170
Tunis 227	el Masudi 155	Akure 10	Toro 221
Hagia Sophia	historical documents 121	archaeology 19, 20	Ishaq al-Israili (Isaac
(Constantinople) 39f	Hombori 101	art 23 festivals 75–76	Judaeus)197 Islam 109–111 . <i>See also</i>
hajj xxxvii <i>c</i> , 97–98, 98 <i>f</i> Mali Empire 149	horses cavalry 42	music 165	Shiism; Sufism
Mecca 157	domesticated animals 64	Oduduwa 175	Abd Alla ibn Yasin 1
Mansa Musa I 164–165	transportation 223–224	oni of Ife 175	Adal 4
Mansa Sakura 192	warfare and weapons	Owo 177	Gulf of Aden 4
Hambarketolo 98, 115	236	towns and cities 222	Afar 5
Harer 4, 99	hospitals 197	Yoruba 244	Akan 9
Hattin, Battle of 193	housing 21f	Yorubaland 245	Aksum 10
Hausaland 58	architecture 20	Ile-Ife king 106f	Algeria 11
Hausa States viim, xxxvic,	Dogon dwellings 63f	Indian Ocean viiim	Sunni Ali 12
xxxviic, xxxviiic, 99	Fang 74	Indian Ocean trade xxxvc,	Almoravids 13
Abdullahi Burja 2	Husuni Kubwa Palace	107, 107m	Alwa 14
Aja 9	xxxvii <i>c</i> , 20, 101	Arab coastal kingdoms	Amda Siyon 14
Biram 35	Hutu xxxvc, xxxvic,	126	Arab coastal kingdoms
Daura 58	101–102	Arab coastal trade 15	126
Gobir 88	Burundi 38	archaeology 20	Arabic 16, 17
Kano 120–121	Ganwa 82	Comoros 51	Arabs 17
Katsina 122	Nkole 170 Rwanda 189	Ethiopia 70 Vasco da Gama 80	Arabs, influence of 19 Bali 27
Maguzawa 147 Rano 187	Tutsi 228	Gedi 83	Bambara 28
Santolo 196	Twa 229	Limpopo River 143	Barmandana 31
sarki 196	1114 229	Marka 153	Beja 32
trans-Saharan trade	I	Pate 179	Berbers 33
routes 224	Ibibio 1, 103	pottery 181	Bilad al-Sudan 34
Tuaregs 227	Ibn Battuta 103–104	Shirazi Arabs 202	Byzantine Africa 39
Sarki Yaji 242	Mali Empire 149	Sofala 205	Chad 43
Zazzau 250	salt mining 193	towns and cities 222	the Crusades 54–55
heddle loom 50, 50f	Mansa Sulayman 212	transportation 224	Djibouti 63

Islam (continued)	Tuaregs 226	Itsekiri 113–114, 236–237	Kamba 118
Dyula 65	Tukulor 227	ivory 114	festivals 75
economy 66	Tunka Manin 228	art 22	law and justice 141
Egypt 67	Umayyad 231	Edo 67	Kanajeji 118, 242
Ennedi 69	Mai Umme 231	Owo 177	Kanem xxxvc, 118
Eritrea 69	Western Sahara 237	trade and commerce 222	Bulala 37
Ethiopia 70	Wolof 238	Yoruba 245	Chad 43
Fatimids 75	women in medieval	Ivory Coast viiim, 114	Kanuri 121
Ghana Empire 130	Africa 238	,	kingdoms and empires
hajj 97–98	writing 240	Ī	126
Hausa States 99	Sarki Yaji 242	Jenne xxxvic, 115	Manan 151
Henry the Navigator 99	Yalunka 242	Sunni Ali 12	Njimi 170
Jenne 115	Yaqub al-Mansur 243	archaeology 19–20	Toubou 221
jihad 156	Yusuf ibn Tashbin 245	economy 66	Kanem-Bornu (empire of
Juhaynah 156	zakat 248–249	Jenne-Jeno 156	Kanem) viim, xxxvc,
Kanajeji 118	Zanj 249	Songhai Empire 131	xxxvic, xxxviic, 118–120,
Kanajeji 110 Kanem-Bornu (empire of	Zara Yakob 250	towns and cities 222	119m
Kanem) 119, 120	Zeila 250	trans-Saharan trade	Mai Dibbalemi 59–60
Kano 120	Islam, influence of xxxvc,	routes 225	Kotoko 135
Kano 120 Keita clan 122	xxxvic, xxxviic, 111–112		
	al-Andalus 14–15	Jenne-Jeno xxxvc, xxxvic,	Ngazargamu 168
Kharijite 123–124	Arab coastal trade	xxxviic, 115–116	Niger 169
Kossoi 135	15–16	archaeology 19	Nigeria 169 Sefuwa 198
al-Maghili 146		Jenne 115	trans-Saharan trade
Maghrib 146–147	Augila 24	Jeriba 116	
Mahdi 147	Comoros 51	Jerusalem viim, 193	routes 224
Maimonides 147	Ethiopia 70–71	jewelry. See beads and jew-	Mai Umme 231
Mali Empire 131	family 73	elry	West African savanna
Maliki Sunni doctrine	Gobir 88	Jews and Judaism	kingdoms and empires
150	Jenne-Jeno 115, 156	Beta Israel 33–34	132
Mamluks 150–151	Libya 142	Dahia al-Kahina 56	Kangaba viim, xxxvic, 120
Mandinka 152	Mansa Musa I 164–165	Egypt 67	Kaniaga xxxvc, xxxvic, 120
Mecca 157	Sahara desert 190, 191	Fatimids 75	Sumanguru 212
Medina 159	Santolo 196	Fez 77	Sundiata 212
Mediterranean Sea 159	science 197	jihad 156	Kano xxxvic, xxxviic,
Mogadishu 160, 161	Sidamo 202–203	al-Maghili 146	120–121
monotheism 161	Sierra Leone 203	Maimonides 147	Abdullahi Burja 2
Morocco 161–162 Muhammad ibn Tumart	Sijilmasa 203 towns and cities 222	monotheism 161 Zara Yakob 250	architecture 21
			Bagauda 26 Dala Hill 57
163	Islamic centers of learning	jihad 116 Abd Alla ibn Yasin 1	
Nigeria 169	xxxvic, xxxviic, 112–113,	Almoravids 14	Sarki Dauda 58 Hausa States 99
Njimi 170 Nobatia 170	113 <i>f</i> Chief Akil 9	Islam 109	Islamic centers of learn-
Nouakchott 171	al-Azhar 24–25	Kumbi Saleh 136	
Nubia, Christian	Bamako 27	Muhammad ibn Tumart	ing 113
171–173	Cairo 40	163	Kanajeji 118 Kano Chronicle 121
Quran 184–186	Fez 77	Saladin 193	Sarki Rumfa 188–189
Ramadan 187	Islam 111	Sao 196	Sarki Yaji 242
religion 188	science 197	Senegambian kingdoms	Kano Chronicle 26, 121
Sarki Rumfa 188–189	Timbuktu 220	and empires 129	Kanuri 77, 121
Sanhaja Berbers 195	Islamic empire	Judah viim	Karagwe 121
Sefuwa 198	Tunisia 228	Judaism. See Jews and	Karamojong 121
Senegambian kingdoms	Umayyad 230–231	Judaism	Karanga xxxvic, 121, 162
and empires 129	Islamic government 92	Juhaynah 116	Karifa, Mansa 2, 122
Somali 206	Islamic law and justice 141.	junk (ship) 201f	Kasonko 122
Songhai 207–208	See also sharia	Justinian xxxvc	Katsina 122
Songhai Empire 131,	Islam 110	Algeria 11	Hausa States 99
132	Maliki Sunni doctrine	Byzantine Africa 38	Islamic centers of learn-
Soninke 209	150	Christianity and the	ing 113
Mansa Sulayman 212	Quran 185, 186	Byzantine Empire 48	Kano 120
Susu 213	Shafii Sunni doctrine	Dyzantine Empire 10	Keita clan 122
Swahili Coast 214, 215	199	K	kel 226, 227
Takedda 217	Ismaili Shiism	kabaka 117	Kenya viiim, xxxvic,
Teda 218	al-Azhar 24, 25	Kabaso 194	122–123
Tekrur 218	Egypt 67	Kaffa 117–118, 121	Bantu expansion 29
Timbuktu 220	Islam 110	Kalahari Desert 118, 167	Gedi 83
		-,	

Giriama 87	Bunyoro 38	Lalibela (king of Zagwe dy-	kingdoms of the East
Gisu 87	Chwezi dynasty 48	nasty) xxxvic, 138-139	African Interior 127
Kamba 118	Hima 100	Abba Libanos 1	Kitara Complex 133
Karamojong 121	Karagwe 121	Ethiopia 70	
Kikuyu 124	kingdoms of the East	churches of Lalibela 139	M
Lamu 140	African Interior 127	Yitbarek 243	Maasai 118, 145
Maasai 145	Lake Kyoga 137	Zagwe dynasty 248	Madagascar viiim, 145
Mombasa 161	Luo 144	Lamu 140	Betsimisaraka 34
Pokomo 180	Nyoro 173	Lango 140	Indian Ocean trade 107
Keta 123	Uganda 230	languages	Indonesian colonists
Kharijite 123–124	Kivu, Lake xxxvc, 228, 229	Akan 9	108
Islam 110	Kongo 133	Amharic 14	Malagasy 147–148
Libya 142	art 22	Ge'ez 84	Mafia Island 145–146
Tlemcen 220	medicine 158	Igbo 105	Maghan, Mansa 146
Khoikhoi viim, 124	Kongo kingdom xxxviic,	Kanuri 121	al-Maghili 146, 189
Kenya 123 Namibia 167	xxxviii <i>c</i> , 134–135 , 134 <i>f</i> Angola 15	Kikuyu 124 Kiswahili 133	Maghrib viim, xxxvic, 146–147
South Africa 209	Atlantic coast kingdoms	Mande 151–152	Almohads 12–13
thumb piano 219	129	Yoruba 244	Almoravids 13
Zimbabwe 250, 251	Republic of the Congo	Las Navas de Tolosa, Battle of	Fatimids 75
Kigali 124	52–53	Almohads 13	Ifriqiya 104
Kikuyu 124–125	kingdoms and empires	al-Andalus 15	Islam 110
festivals 75	126	Lasta Mountains 140	Islam, influence of 111
Kamba 118	Kinshasa 132	Medhane Alem	kingdoms and empires
Kilwa viim, xxxvic, xxxviiic,	Kongo 133	157–158	125
125	Mbanza Kongo 156	Zagwe dynasty 248	Sahara desert 190
archaeology 20	Kongo people 134f	lateen sail 201, 214f	Tunis 227
economy 66	Kono 135	law and justice 140-141	Yaqub al-Mansur 242
Husuni Kubwa Palace	Konso 135	Fetha Nagast 76	Maguzawa 147
101	Kossoi 135	waqlimi 235	Mahdali dynasty 20
kingdoms and empires	Kotoko 135	Lebna Dengel 68	Mahdi 147
125–126, 170–171. See	Kuba 106	Lega people 218	Almohads 12
also specific kingdoms and	Kukiya 135–136	legends. See mythology	jihad 156
empires	Za 247	Leo Africanus	Muhammad ibn Tumart
kingdoms and empires of	Zaghe 248	salt trade 194	163
eastern Africa and the inte-	Kumbi Saleh 136	Timbuktu 220	Shiism 200
rior 126–127	al-Ghaba 84	Lesotho viiim, 141–142	Maimonides 147
kingdoms and empires of	Ghana Empire 130	Liberia viiim, 142, 232	mais 119
the Lower Guinea and	jihad 156	Libya viiim, 142–143	Makeda (queen of Sheba)
Atlantic coast 128–129	Sundiata 212 towns and cities 221	Augila 24 Fezzan 77	206 Malagaey 147 148
kingdoms and empires of the Maghrib 129	trans-Saharan trade	transportation 223	Malagasy 147–148 Betsimisaraka 34
kingdoms and empires of	routes 224	trans-Saharan trade	Indonesian colonists
Senegambia 129–130	Tunka Manin 228	routes 225	108
kingdoms and empires of	Kuranko 136	Limpopo River 143	Jenne-Jeno 115
the West African savanna	Kurmina 136–137	literature 245	malaria 61, 62
130–132	Kushites 207	Loango Kingdom viim	Malawi viiim, 148
kingdoms of the East African	Kwahu 137	looms 49, 50	Mali viiim
Interior 127	Kyoga, Lake 137	lost-wax process 143	Mali, Republic of xxxvc,
kingship, divine 76	, ,	art 23	xxxvic, 148
Kinshasa 132	L	Yorubaland 245	archaeology 19
Kirina 132–133	labor 138	Lower Guinea coast 128	architecture 20
Kangaba 120	family 73	Lualaba River 143	Bamako 27
Mali Empire 131	Igbo 105	Luba 144	Bambara 27
Kisama	Red Sea trade 187	art 22	Lake Debo 58
salt mining 193	women in medieval	Lunda kingdom 144	Dogon 63
salt trade 194	Africa 239	royal stool 210	Hambarketolo 98
Kiswahili 133	Lalibela, churches of xxxvic,	Lunda kingdom xxxvii <i>c</i> ,	Hombori 101
Arab coastal trade 16	139–140, 139 <i>f</i>	144	Jenne 115
Gedi 83	Abba Libanos 1	Luo 144	Kirina 132
Swahili Coast 213, 214	Gabrel-Rufa'el 79	Acholi 3	numuw 173
Kitara Complex xxxviic,	St. Giyorgis 88	Alur 14	Songhai 207
133 Alur 14	Medhane Alem 157–158	Bito 35 Hinda 101	Sumanguru 212
Bugangaizi 37	Zagwe dynasty 248 Lalibela, town of 6, 140	Karagwe 121	Taghaza 217 Takedda 217
Duguiiguizi Ji	Lambera, cown or 0, 170	114145WC 121	Tancuua 211

		1 154 155	311 4
Mali, Republic of (continued)	Mamprusi 151	Masmuda 154–155	millet 4
Timbuktu 219	Manan 151	Abu Yaqub Yusuf 3	mining 53
Tukulor 227	Mande 151–152	Almohads 12	Mogadishu viim, 160–161,
Mali Empire viim, xxxvic,	Bambara 27	Muhammad ibn Tumart	207
xxxvii <i>c</i> , 148–149, 148 <i>f</i> ,	Dyula 65	163	Mombasa viim, xxxvic, 161
149m	Kirina 132, 133	Yaqub al-Mansur 242	monarchies, non-Muslim
Abu Bakr 2	Kuranko 136	Massawa 155, 191	91–92
Chief Akil 9	Lower Guinea kingdoms	Masudi, el 155, 235	monasticism 53
Sunni Ali 11	and empires 128	Matope 155–156	money. See currency
Barmandana 31	Mandinka 152	Mauritania viiim, xxxvic,	Monophysite
Bissau 35	numuw 173	156	Ge'ez 84
cavalry 42	Ouagadougou 177	Arguin trading fort 22	Gudit 95
,	Soninke 208	Nema 168	science 197
Dendi 59			
economy 66	Susu 212	Nouakchott 171	Monophysitism
farim 75	Vai 232	salt mining 193	Christianity 45
Fulani 78	Yalunka 242	towns and cities 221	Christianity in Nubia 48
Gabu 79	Mandinka xxxvic, 152,	Mauritius viiim, 156	Coptic Christianity 54
Gao 82	152 <i>f</i>	Mbanza Kongo 134, 156	Nine Saints 169
griot 94	Barmandana 31	Mbemba, Nzinga xxxviiic,	monotheism 161
Guinea 95–96	Kangaba 120	134	Moors 8
Guinea-Bissau 96	Mali Empire 130–131	mbira. See thumb piano	Moremi 245
Islam, influence of 112	science 198	Mbundu 156	Morocco viiim, xxxvc,
Jeriba 156	Yalunka 242	Angola 15	161–162
Kangaba 120	al-Mansur. See Yaqub al-	Ovimbundu 177	Abu al-Hasan Ali 2
Mansa Karifa 122	Mansur	Mbuti 228	Age of Discovery 6
Keita clan 122	al-Mansura 221	Mecca viim, xxxvc, xxxviic,	Almoravids 13
Kukiya 136	Manuel (king of Portugal)	157, 157 <i>f</i>	Fez 76–77
,	Eleni 68	hajj 97–98	Islam 110
Mansa Maghan 146 Mandinka 152	Vasco da Gama 80	55	
		Medina 159	jihad 156
Mansa Musa I 164–165	Mapungubwe xxxvic, 153	Medhane Alem 157–158	Kharijite 123
Nema 168	kingdoms of the East	medicine 158–159	Marrakech 154
Niani 168	African Interior 127	Medina viim, xxxvc, 159	Sijilmasa 203
Mansa Sakura 192	pottery 181	Malik ibn Anas 150	Songhai Empire 132
Songhai Empire 131	South Africa 210	Mecca 157	Taghaza 217
Mansa Sulayman	Zimbabwe 251	Mediterranean Sea viim,	transportation 223
211–212	Maqurrah 153	159	trans-Saharan trade
Sundiata 212	Nobatia 170	Arab coastal trade 15	routes 225
Tadmakka 217	Nubia, Christian 171,	Tunis 227	Yusuf ibn Tashbin 245
Taghaza 217	173	Mende script 239	mortuary rituals
Takedda 217	Republic of the Sudan	Menelik I 206	Jenne-Jeno 115
Tekrur 218	211	merchants 160, 160f	Sanga 194–195
Timbuktu 219	Marinids 153	Berbers 33	Thulamela 218
transportation 224	Almohads 13	Dyula 65	mosques
tsetse flies 225	Fez 77	Ethiopia 70	economy 66
	Marrakech 154		Fez 76–77
Tuaregs 227 Tukulor 227	Tlemcen 221	Islam 110 Kiswahili 133	Timbuktu 220
Mansa Uli 230	Tunisia 228	Pemba Island 179	Mossi States viim, xxxviiic,
Mansa Wali 237	Marka 153	Swahili Coast 215	162
West African savanna	marketplaces 154	towns and cities 222	Sunni Ali 11–12
kingdoms and empires	Agbor 6	trade and commerce 222	Fada-n-Gurma 73
130–131	Río de Oro 188	metal	Ouagadougou 177
Za 247	towns and cities 222	art 23	West African savanna
Zaghe 248	trade and commerce	bronze 37	kingdoms and empires
Malik ibn Anas 149–150	222	copper 53	131
Maliki Sunni doctrine 150	women in medieval	metallurgy	Yatenga 243
Malindi viim, 150	Africa 239	Guinea 95	Mozambique viiim, xxxviiic,
Mamluks 150–151, 151f	Marrakech 154	ironworking 108	162–163, 205
Cairo 40	Abd al-Mumin 2	lost-wax process 143	Muawiya 231
economy 66	Almohads 12	Sao 196	Muhammad ibn Idris al-
Egypt 67–68	Almoravids 14	metalworking	Shafii 199
Fatimids 75	Yusuf ibn Tashbin 245	Bariba metallurgy 30	Muhammad ibn Tumart
Nubia, Christian		bronze 37	xxxvic, 163
	Martha (queen of Nubia)		Abd al-Mumin 2
172–173	172f Maryam Baada 68	military	
warfare and weapons	Maryam, Baeda 68	Fante 74	Almohads 12
236	mask (Mandinka) 152f	Ghana Empire 130	jihad 156

Mahdi 147	Ouagadougou 177	Ewe 71	Marinids 153
Masmuda 154, 155	Owo 177	Gobir 88	marketplaces 154
Muhammad (prophet of	Sekabaka Kintu 198	Hausa States 99	Morocco 161–162
Islam) xxxvc	Tutsi 228	Ibibio 103	pottery 181
Arab coastal trade 15	Wamara 234	Igala 104	Sanhaja Berbers 195
Arabs, influence of 18	Yatenga 243	Igbo 105	science 197
hajj 97	Yoruba 244	Ijebu 105	Nouakchott 171
Islam 109	Yorubaland 245	Ijo 105–106	Nsibidi script 239
Mahdi 147		Ile-Ife 106–107	Nta 9
Maliki Sunni doctrine	N	Itsekiri 113–114	Ntusi 171
150	Na Gbewa 177	Kano 120	Nuba 20
Mecca 157	Namibia viiim, 167	Katsina 122	Nuba-style house 20, 21f
Medina 159	Etosha Pan 71	Kukiya 136	Nubia viim, xxxvc
Muslim law and justice	Khoikhoi 124	oba 175	Abu Salih (II) 3
141	Ovambo 177	Ogoni 175	Arabs, influence of 19
Quran 184–186	Naod 167	Owo 177	Christianity, influence of
Muhammad Tarashna 195	Nara 167–168	Oyo kingdom 178	48
Muhammad Touré, Askia	natural resources 66	transportation 224	Islam, influence of 111
xxxviiic, 163	navigation	Yorubaland 245	Maqurrah (Christian
Aïr Massif 9	science 198	Niger River viim, 224	kingdom) 153
Islamic centers of learn-	shipbuilding 201	Nile River viim, 170	Nubia, Christian 171–173,
ing 113	Ndahura 168	Nilo-Saharan languages	172 <i>f</i>
al-Maghili 146	Bugangaizi 37	Acholi 3	Alwa 14
Songhai 208	Chwezi dynasty 48–49	Alur 14 Dinka 60	Faras 74 Nuer 141
Songhai Empire 131 al-Mumin. See Abd al-	Kitara Complex 133 Ndiadiane Ndiaye 238	Nilotes 169	numuw 173
Mumin	necropolis 194	Nilotic peoples	Nur al-Din 192, 193
Muminid 163–164	Nema 168	Bito 35	nyama 173
Musa I, Mansa xxxviic,	Nembe 36, 168	kingdoms of the East	art 23
164–165	Ngazargamu 168	African Interior 127	numuw 173
architecture 21	Kanem-Bornu (empire of	Kitara Complex 133	nyamakalaw 173
gold 89	Kanem) 120	Nine Saints 59, 169–170	nyamakalaw 173
Keita clan 122	Kanuri 121	Njimi 118, 170	art 23
Mali Empire 131, 149	Nguni viim, 241	Nkole 170	nyama 173
Taghaza 217	Niamey 168	Nobatia 170, 171, 173	Nyatsimba 166
Takedda 217	Niani 168	nobility	Nyoro 38, 173–174
Timbuktu 220	Niger viiim, xxxviic,	farim 75	, ,
Musa ibn Nusayr 14	168–169	Ghana Empire 130	O
music 165-166	Aïr Massif 8	nobles 170-171	oba 175
Gedi 83	Akure 10	nomadism	kingdom of Benin 32
griot 94	Hausa States 99	Arabs 17	Edo 67
Mandinka 152	Niamey 168	Baggara 27	Ekiti 68
thumb piano 219	Songhai 207	Beja 31	Ewuare 71–72
musical instruments 219	Niger-Congo language	Berbers 33	Yoruba 244
Mutazilites 185–186	Edo 67	Daza 58	Yorubaland 245
mwami 228	Ewe 71	Fulani 78	Oduduwa 175
Mwene Mutapa xxxviic, 166	Fang 74	Himba 101	Ekiti 68
Changamire 43	Fante 74	Teda 218	Ile-Ife 106
gold 89	Igala 104	Tuaregs 227	Owo 177
Karanga 121, 122	Ijo 105	Twa 229	Yoruba 244
Kilwa 125	Niger Delta 168	North Africa xxxvc, viiim	Yorubaland 245
Matope 155–156	Nigeria viiim, xxxvc, 169	Abd al-Mumin 2	Ogboni 175
merchants 160	Aba 1	agriculture 8	Ogoni 175
mythology	Abdullahi Burja 2	Algeria 11	Ogunja 10
Abba Libanos 1	archaeology 19	Almohads 12	Old Oyo xxxvic, 175
Agaw 6	Arochukwu Oracle 22	Almoravids 14	Oyo kingdom 178
Akan 9	Bariba 29, 30	Arabs, influence of 19	Yorubaland 245
Chief Akil 9	Benin, kingdom of 32	Augila 24	olive oil 181
alafin 10–11	Bonny 35–36	Byzantine Africa 38–39	oni of Ife 175, 244, 244f
Allada 12	Bornu 36	Christianity 47	oral history 94
Ijo 105–106	Brass (kingdom) 36	disease in medieval	oral traditions
Kaffa 117	Daura 58	Africa 61	griot 94
Lalibela (king) 139	Dendi 59	Islam 109–110	queens and queen moth-
Ndahura 168 Ouagadou-Bida 176	Edo 67 Ekiti 68	Islam, influence of 111 Maghrib 129	ers 183, 184 Quran 185
Ouagauou-Diua 170	LKIU UU	IVIAGIIIID 129	Quian 100

Oranmiyan xxxvi <i>c</i>	Pelagianism	Madagascar 145	religion 187–188. See also
alafin 11	Christianity 44–45	Mafia Island 146	Islam
Ile-Ife 106	Christianity in North	Mbanza Kongo 156	Akan 9
Oranyan	Africa 47	Mombasa 161	Aksum 10
Old Oyo 175	Pemba Island 179, 236	Mozambique 162–163	Arabs 17–18
oni of Ife 176	Persians xxxviic, 250	Nigeria 169	Arabs, influence of 18
		C	· · · · · · · · · · · · · · · · · · ·
Oromo 176	Persian traders 179–180,	Pate 179	babalawo 26
Damot 57	218	Río de Oro 188	Bambara 28
Pokomo 180	pigs 64	shipbuilding 200, 202	Christianity 44–45
Republic of Somalia	pilgrimage	Sofala 205	Dinka 60–61
207	Augila 24	Songhai Empire 132	Dogon 63-64
Ottoman Empire	Bali 27	trade and commerce 222	Edo 67
Egypt 68	Borkou 36	transportation 224	Ewe 71
Mediterranean Sea 160	caravans 41, 42	Twifo 229	
			Fang 74
Tunis 227	Fez 76	Warri 237	Ga-Dangme 80
Ottoman Turks 221	Medina 159	Wolof empire 238	Himba 101
Ouagadou	plague	Yaqub al-Mansur 243	Ibibio 103
kingdoms and empires	disease in medieval	Zanzibar 250	Igbo 105
130	Africa 61	Portuguese exploration	Itsekiri 114
Ouagadou-Bida 176	Egypt 67	(1434–1498) 7m	Juhaynah 156
Ouagadou-Bida 85, 87, 176	plantations 69	pottery 180–182, 180f	Kanajeji 118
Ouagadougou xxxviii <i>c</i> ,	Plant With Birds (Abdullah	Angola 15	
			Kanem-Bornu (empire of
176–177	ibn al-Fadl) (illuminated	archaeology 19	Kanem) 119
Ovambo 177	manuscript page) 17f	Gedi 83	Kuranko 136
Etosha Pan 71	Po, Fernando 69	Jenne-Jeno 115	Lango 140
Kalahari Desert 118	poetry 165	Nubia, Christian 172	Luo 144
Ovimbundu 177	Pokomo 180	Thulamela 219	monotheism 161
Owo 177-178	political structure 229	Twa 229	Ovambo 177
Oyo kingdom viim, 178	Popo 180	Prester John 33–34	Santolo 196
alafin 10–11	Portugal xxxviic, xxxviiic	riester john 99 91	Serer 199
Ewe 71	Accra 3	0	Soninke 208
		Q	
Lower Guinea kingdoms	Age of Discovery 6–8	Qait Bay 68	Tuaregs 226
and empires 128	Angola 15	queens and queen mothers	women in medieval
Nigeria 169	Arab coastal trade 16	183–184	Africa 238–239
oba 175	kingdom of Benin 32	Dahia al-Kahina 56–57	Yoruba 245
Ogboni 175	Cape Verde Islands 41	women in medieval	Za 247
Old Oyo 175	Bartolomeu Dias 59	Africa 239	Renaissance, the 6
oni of Ife 176	Edo 67	Quran 184–186, 184f	Río de Oro 188
Oyo mesi 178	Egypt 67–68	Arabic 16	rock art
Yoruba 244	Eleni 68	Islam 109	Ennedi 69
Yorubaland 245	Equatorial Guinea 69	Islamic centers of learn-	transportation 223
Oyo mesi 178	exploration (1434–1498)	ing 112	Roger II (king of Sicily)
alafin 11	7 <i>m</i>	Islamic government 92	104
Oyo kingdom 178	Fante 74	jihad 156	Roman Empire
	Vasco da Gama 80	Muslim law and justice	Aksum 10
P	Gambia River 81	141	Algeria 11
pack animals	Gedi 83	Ramadan 187	Byzantine Africa 38–39
caravans 41	Ghana 85	Shafii Sunni doctrine	Coptic Christianity 53,
transportation 223	Great Zimbabwe 93	199	54
	Guinea 96	sharia 199–200	
Pangani 179			Egypt 67
pastoralism	Guinea-Bissau 96	Shiism 200	Rome viim
Baggara 26–27	Henry the Navigator	Timbuktu 220	royalty
Dinka 60	99–100		ghana, the 85
domesticated animals	iron 108	R	royal stool 210
64	Itsekiri 113	Ramadan 187	Rumfa, Sarki xxxviic,
Fulani 77–78	ivory 114	Rano 99, 187	188-189
Karamojong 121	Kenya 123	Red Sea trade 187	Rwanda viiim, xxxvc,
Khoikhoi 124	Khoikhoi 124	Adulis 5	xxxvic, 189
Nilotes 169	Kilwa 125	Agaw 6	Hutu 101
		Aksum 10	
Sahara desert 191	Kongo kingdom		Kigali 124
Senegal 198	134–135	Arab coastal trade 15	Tutsi 228
Somali 206	Lamu 140	Arabs, influence of 18	6
South Africa 209	Liberia 142	Ethiopia 70	S
Tutsi 228	Lower Guinea kingdoms	Fatimids 75	Sabaean script 239
Pate 179	and empires 128–129	Massawa 155	Sabbatarians xxxviic, 190

Sahara desert 190-191	Cameroon 41	Shiism 200	domesticated animals 64
Borkou 36	Kotoko 135	Egypt 67	tsetse flies 225
Fezzan 77	São Tomé and Príncipe	Fatimids 75	Soba 14
Taghaza 217	viiim, 196	Islam 110	social structure 204–205
Timbuktu 219	sarki 196, 242	Mahdi 147	Akyem 10
trans-Saharan trade	Sarsa Dengel 176	shipbuilding 159, 200–202,	Bobo 35
routes 224	Sassinian Persians 5	201f	Buganda 37
Tuaregs 226	scholarship, Arabic	ships 44	city-state 49
al-Sahili 21, 191	al-Bakri 27	Shirazi Arabs 202	Democratic Republic of
Saho 191–192	al-Idrisi 104	Arab coastal trade 16	the Congo 52
Sakura, Mansa xxxviic, 2, 192	scholarship, Islamic Abu Yaqub Yusuf 3	Mafia Island 146	Republic of the Congo 52
Saladin 192–193 , 192 <i>f</i>	Bilad al-Sudan 34	Persian traders 180 Swahili Coast 213–214	craftspeople 54
Cairo 40	Egypt 67	Shoa xxxvc	Dagomba 56
the Crusades 55	al-Maghili 146	Shona 202	Damot 57
Egypt 67	Malik ibn Anas	Karanga 121	Dogon 63
Fatimids 75	149–150	pottery 182	Fante 74
Islam 110	el Masudi 155	thumb piano 219	Fulani 78
salt xxxviic	Quran 185–186	Zimbabwe 250, 251	Ga-Dangme 80
Etosha Pan 71	science 197	Shungwaya 29	Ganwa 82
Saho 191	Timbuktu 220	Sidamo 27, 202–203	Gisu 87–88
salt mining xxxvic, xxxviic,	scholarship, Jewish 147	Sierra Leone viiim, 203	griot 94
193–194	science 3, 196–198	Kono 135	Hutu 102
Tadmakka 217	Sefuwa xxxvc, 198	Kuranko 136	Ibibio 103
Taghaza 217	Bornu 36	Vai 232	Igbo 105
salt trade xxxvc, xxxviic,	Bulala 37	Sijilmasa xxxvc, 203	Kamba 118
194	divine rule 62	Almoravids 13	Kikuyu 124
Afar 5	Kanem 118	economy 66	Lango 140
Chief Akil 9	Manan 151	trans-Saharan trade	Luo 144
Angola 15	Mai Umme 231	routes 224	Maasai 145
beads and jewelry 31	Sekabaka Kintu 198	Silla 203–204	Mamprusi 151
Daboya 56	kabaka 117	slash-and-burn cultivation	Mande 151–152
economy 66	Soga 205–206	Kono 135	Mapungubwe 153
Jenne 115	Semitic languages	South Africa 209	Mossi States 162
Kumbi Saleh 136	Arabic 16–17	slave revolts 249	Nara 167
Sahara desert 191	Djibouti 63	slavery xxxiii–xxxiv, 204	nobles 170–171
Sanhaja Berbers 195	Ethiopia 70	Adulis 5	numuw 173
Senegal River 199	Ge'ez 84	Mamluks 150–151	queens 184
Senegambian kingdoms	Senegal viiim, xxxviic, 198	social structure 205	Rwanda 189
and empires 129 Taghaza 217	medicine 159 Serer 199	Wolof 237–238	sarki 196
Toubou 221	Tukulor 227	Zanj 249 slave trade xxxiii–xxxiv,	slavery 204 Soga 206
trans-Saharan trade 225	Senegal River viim,	XXXVIIC	Somali 206
Tuaregs 227	198–199	Arabs, influence of 18,	Swahili Coast 214–215
Tunka Manin 228	Chemama 44	19	Tuaregs 226–227
Twifo 229	Silla 203–204	Arguin trading fort 22	Tukulor 227
Zazzau 250	Tekrur 218	Augila 24	Tutsi 228
San	Senegambia	Fante 74	Twa 229
Namibia 167	Gambia stone circles 81,	Geba River 83	Venda 232
South Africa 209	82	Ghana Empire 86	Wolof 237-238
Sanga 194–195	Wolof 237	Giriama 87	Sofala xxxvc, xxxviiic, 125,
Sanhaja Berbers xxxvic,	Wolof empire 238	Kanem-Bornu (empire of	205
195–196	Serer 130, 199	Kanem) 120	Soga 205–206
Abd Alla ibn Yasin 1	Seychelles viiim, 199	Nigeria 169	Solomonic Dynasty xxxviic,
Almoravids 13	Shafii Sunni doctrine 199	Pangani 179	206
Berbers 33	Shams al-Din ibn	Persian traders 179	Agaw 6
Ghana Empire 130	Muhammad 4	Red Sea trade 187	Beta Israel 34
Mauritania 156	sharia 199–200	Sabbatarians 190	Eleni 68
Takedda 217	Muslim law and justice	Zanj 249	Eritrea 70
Western Sahara 237	141	Zazzau 250	Ethiopia 70
Sankore Mosque 113	Quran 186	Zeila 250	kingdoms and empires
Santolo 196	Shafii Sunni doctrine	sleeping sickness (try-	125
Sao 196	199	panosomiasis)	Massawa 155
beads and jewelry 31	sheep 65	disease in medieval	Yekuno Amlak 243
Bornu 36	shelter 66	Africa 61	Yitbarek 244

C1: 206	Creain records Congles al	C 211	Cl-:l:l 222
Somali 206	Spain xxxvic. See also al-	Sufism 211	Swahili culture 222
Afar 5	Andalus	Islam 110	Swahili people 123
Marka 153	Age of Discovery 8	religion 188	Swaziland viiim, 215–216
Republic of Somalia	Muminid 163–164	Saho 191	Т
207	spice trade 110	Sulayman, Mansa xxxviic,	T
Somalia viiim	stateless societies, non-	211–212	Tadmakka 217
Somalia, Republic of 207	Muslim 91	Sumanguru xxxvic, 212	Tado 12
Gulf of Aden 5	stool, royal 210	Kangaba 120	Taghaza xxxvc, xxxviic,
Mogadishu 160–161	sub-Saharan Africa xxxviic,	Kaniaga 120	217
Zeila 250	211	Keita clan 122	salt mining 193
Somolo-style house 21, 21f	cassava 42	Kumbi Saleh 136	trans-Saharan trade
Songhai viim, xxxvc,	Christianity, influence of	Mali Empire 131	routes 225
xxxviic, xxxviiic, 207–208,	47	Sundiata 212	Takedda xxxvc, 217–218
208m	disease in medieval	Walata 234	Aïr Massif 8
Aïr Massif 9	Africa 61	Sundiata xxxvic, 212	Tuaregs 227
Aja 9	Fulani 77–78	Abu Bakr 2	Tanga xxxviic, 218
Chief Akil 10	gold 89	Bambara 28	Tanganyika, Lake viim, 218
Sunni Ali 11, 12	government 92	Ghana Empire 87	Tanzania viiim, xxxviic
cavalry 42	Islam 109	Islam, influence of 112	Bantu expansion 29
Dendi 59	Islam, influence of	Jeriba 156	Engaruka 68–69
economy 66	111–112	Kangaba 120	Maasai 145
Fada-n-Gurma 73	kingdoms and empires	Kaniaga 120	Pangani 179
Gao 82–83	125	Keita clan 122	Pokomo 180
Jenne 115	marketplaces 154	Kirina 132–133	salt mining 194
kingdoms and empires	pottery 181	Mali Empire 130,	Tanga 218
125	science 198	148–149	Lake Tanganyika 218
Kossoi 135	shipbuilding 200	Mandinka 152	tato 117–118
Kukiya 135–136	slavery 204	Niani 168	taxation
Kurmina 136–137	Sufism 211	Sumanguru 212	Abd al-Mumin 2
Mali Empire 131	thumb piano 219	Susu 213	economy 66
Askia Muhammad Touré	towns and cities 221	Tekrur 218	Ewuare 71
163	trade and commerce 222	Mansa Uli 230	Fatimids 75
shipbuilding 200	transportation 223	Sundiata II 225	Ghana Empire 86
Sorko 209	trans-Saharan trade	Sunna	Great Zimbabwe 93
Taghaza 217	routes 225	Islam, influence of 111	Kumbi Saleh 136
transportation 224	warfare and weapons	Quran 186	Sanhaja Berbers 195
West African savanna	236	Sunni Islam	Teda 218
kingdoms and empires	Sudan, the viim, xxxvc,	Mahdi 147	Daza 58
131–132	xxxvic, 211	Maliki Sunni doctrine	Toubou 221
Za 247	Acholi 3	150	Tekla-Haymanot 77
Zaghe 247	Chief Akil 9	Saladin 193	Tekrur viim, xxxvc, 218
Soninke xxxvc, 208–209	Alur 14	Shafii Sunni doctrine	Bilad al-Sudan 34
Abd Alla ibn Yasin 1	architecture 21	199	Fulani 78
Diara 59	Bilad al-Sudan 34	Shiism 200	Senegambian kingdoms
Ghana Empire 85, 130	djallaba 62	Susu 212–213	and empires 129
iron 108	economy 66	Kaniaga 120	Tukulor 227
Islam, influence of 112	griot 94	Kirina 132, 133	Thulamela 218–219
Kaniaga 120	Jenne 115	Yalunka 242	thumb piano 219, 219f
Kumbi Saleh 136	Jeriba 156	Swahili Coast 213-215, 214f	Tigray
Sumanguru 212	Juhaynah 156	Arab coastal trade 15	Debre Damo 59
Tekrur 218	Kangaba 120	archaeology 20	Ethiopia 70
Tunka Manin 228	Niani 168	Democratic Republic of	Timbuktu xxxvic, xxxviic,
Sonni 208	slavery 204	the Congo 52	219–220, 220f
Sorko 209	Songhai 207	economy 66	Chief Akil 9, 10
Sotho-Tswana 127	Takedda 217	gold trade 91	Sunni Ali 12
South Africa viiim, xxxvic,	Toubou 221	ivory 114	Jenne 115
209–210	towns and cities 221	kingdoms and empires	Mali Empire 131, 149
Great Kei River 92	transportation 224	126	towns and cities 222
kingdoms of the East	Tuaregs 226	Limpopo River 143	trans-Saharan trade
African Interior 127	Tutsi 228	Malagasy 148	routes 224
Lesotho 141–142	Sudan, Republic of the	Malindi 150	Tuaregs 227
Thulamela 218	viiim, 211	Pate 179	Tiramakhan Traore 79
Venda 232	Bito 35	Tanga 218	Tlemcen 220–221
Xhosa 241	Darfur 57–58	trade and commerce 222	Abd al-Mumin 2
Southern Africa viiim	Nara 167	Zimbabwe 251	Abu al-Hasan Ali 2

43 . 13	F.1	M M 166	
Algeria 11	Ethiopia 70	Mwene Mutapa 166	transportation 223–224
trans-Saharan trade	family 73	Nema 168	Benue River 33
routes 225	Fatimids 75	Niamey 168	gold trade 90
Togo viiim	Fez 76	Niani 168	Sorko 209
Akyem 10	Gabu 79	Niger 169	trans-Saharan trade routes
architecture 21	Gao 82	Nigeria 169	xxxvc, xxxvic, xxxviic,
Ga-Dangme 79	Geba River 83	Ntusi 171	224m, 224–22 5
Popo 180	Gedi 83	Pate 179	Aïr Massif 9
Tohajie 177	Ghana Empire 85–86	Sahara desert 191	Chief Akil 10
Tordesillas, Treaty of 69	Gobir 88	Mansa Sakura 192	Almoravids 13
Toro 221	gold 89	Santolo 196	Arabs, influence of 19
Toubou 221	Great Zimbabwe 92, 93	Sao 196	Audaghost 24
towns and cities 221-222	Guinea-Bissau 96	Senegambian kingdoms	Barmandana 31
trade and commerce xxxiii,	Hambarketolo 98	and empires 129	Borkou 36
xxxvic, xxxviic, xxxviiic,	Hausa States 99	Shirazi Arabs 202	caravans 41–42
222–223, 223m. See also	Henry the Navigator	Sierra Leone 203	cavalry 42
Indian Ocean trade; salt	100	Sijilmasa 203	Sarki Dauda 58
trade	Igala 104	Silla 203–204	Mai Dibbalemi 60
Aba 1	iron 108	Sofala 205	economy 66
Accra 3	Islam 110	Songhai 207	family 73
Gulf of Aden 5	ivory 114	Soninke 208	Fezzan 77
Adulis 5	Ivory Coast 114	South Africa 209, 210	Ghana 84
Afar 5	Jenne 115	Swahili Coast 213–215	Guinea 95
Age of Discovery 6	Jenne-Jeno 156	Takedda 217, 218	Guinea-Bissau 96
Aja 9	Kaffa 117	Tanga 218	Kanem 118
Chief Akil 9	Kamba 118	Timbuktu 219	Kaniaga 120
Aksum 10	Kanem-Bornu (empire of	towns and cities	kingdoms and empires
Akyem 10	Kanem) 119, 120, 132	221–222	126
Allada 12	Kano 120	trans-Saharan trade	Maghrib kingdoms and
Arab coastal kingdoms	Kanuri 121	routes 224–225	empires 129
126	Karanga 121	Tuaregs 226	Mediterranean Sea 159
Arab coastal trade	Keita clan 122	Tunis 227	Niamey 168
15–16	Kenya 123	Tunka Manin 228	Njimi 170
Arabs 17	Keta 123	Twifo 229	salt trade 194
Arabs, influence of 18,	Kigali 124	Volta River 232–233	Sanhaja Berbers 195
19	Kilwa 125	Walata 234	Sijilmasa 203
Arguin trading fort 22	kingdoms and empires	Wangara gold fields 235	the Sudan 211
Asmara 24	126	Waqwaq 236	Tadmakka 217
Audaghost 24	kingdoms of the East	Warri 237	Takedda 217
Banda 28	African Interior 127	Wolof empire 238	Tlemcen 220
Benue River 33	Kiswahili 133	Yekuno Amlak 243	Toubou 221
Bonny 35–36	Kongo kingdom 134,	Yorubaland 245	transportation 223
Bornu 36	135	Za 247	
	Kumbi Saleh 136		Tuaregs 227 Tunis 227
Cape Verde Islands 41	1.1	Zaghe 247	Walata 234
caravans 41–42 Casamance River 42	labor 138 Lamu 140	Zambia 249	Vvalata 254 Za 247
		Zanj 249	
cavalry 42	Liberia 142	Zanzibar 249	Zaghe 247 travelers
Chinese trade 44 cloth and textiles 51	Lower Guinea kingdoms	Zeila 250 Zimbabwe 251	Ibn Battuta 103–104
	and empires 128–129 Lualaba River 143	_	el Masudi 155
Democratic Republic of		trade routes	
the Congo 52	Mafia Island 145–146	Arabic 17	Tripoli viim, 54–55
Congo basin 52	Maghrib kingdoms and	Berbers 33	trypanosomiasis. See sleep-
copper 53	empires 129	Bobo 35	ing sickness
cotton 54	Manue 152	Bono 36	tsetse flies 225, 225 <i>f</i> disease in medieval
Dahlak Archipelago 57	Mapungubwe 153 Marka 153	Dahlak Archipelago 57	
Daura 58		economy 66	Africa 61
Dendi 59	marketplaces 154	Vasco da Gama 80	domesticated animals 64
Mai Dibbalemi 60	Massawa 155	Guinea-Bissau 96	Gambia River 81
disease in medieval	Mauritania 156	Jenne 115	Tswana 36
Africa 62	Mbundu 156	Kanem-Bornu (empire of	Tuaregs xxxvic, xxxviic,
djallaba 62	Mecca 157	Kanem) 119	226–227, 226f
Dyula 65	Mediterranean Sea 159	Kongo kingdom 134	Aïr Massif 8–9 Chief Akil 9
economy 66	merchants 160 Mombasa 161	Zagwe dynasty 248	
Egypt 67–68 Eritrea 69	Mozambique 162–163	trade routes, Africa to Asia (c. 1500) 223m	Sunni Ali 11, 12 Berbers 33
Littica 09	wiozambique 102-103	(C. 1500) 225III	Delbels 33

Tuaregs (continued)	Umar I 156	Wolof empire 238	Itsekiri 113
Nema 168	Umayyad 230–231	Senegal 198	Lower Guinea kingdoms
Takedda 217	Algeria 11	Senegambian kingdoms	and empires 128
Timbuktu 219–220	al-Andalus 15	and empires 129–130	medicine 158
Toubou 221	Egypt 67	women in medieval Africa	music 165
women in medieval	Henry the Navigator	238–239	Nigeria 169
			0
Africa 239	99–100	cloth and textiles 50	Oduduwa 175
Tukulor 227	Islam 109–110	festivals 75–76	Ogboni 175
Fulani 78	Malik ibn Anas 150	Ga-Dangme 80	Old Oyo 175
Senegal 198	Sufism 211	government 91	oni of Ife 175, 176
Tekrur 218	Umme, Mai xxxvic, 231	Igbo 105	Oro festival 76
Tunis 227	Uvinza	Kanem-Bornu (empire of	Owo 177
Abu al-Hasan Ali 2	salt mining 194	Kanem) 120	women in medieval
trans-Saharan trade	salt trade 194	Kikuyu 124	Africa 239
routes 225	uzamas 71, 231	Kongo kingdom 134	Yorubaland 245
Tunisia viiim, 228	uzumus 71, 231	marketplaces 154	Yorubaland viim, 245
· · · · · · · · · · · · · · · · · · ·	V		the state of the s
Abd al-Mumin 2		pottery 180	Oyo kingdom 178
Abu al-Hasan Ali 2	Vai 232	queens and queen moth-	pottery 180
Tunis 227	Vandals viim	ers 183–184	Yoruba 244
Tunka Manin xxxvic, 136,	Algeria 11	Yoruba 244	Yoruba-style house 21f
228	Maghrib kingdoms and	woodcarving	Yusuf ibn Tashbin 245–246
Turks 68	empires 129	Aba 1	Almoravids 13
Tutsi xxxvic, 228	Venda 218, 232	art 22	al-Andalus 15
Burundi 38	Victoria, Lake viim, 232	writing 239–240	Marrakech 154
Ganwa 82	Buganda 37	Arabs, influence of 18,	Tlemcen 220
Hima 100	Iru 108	19	Tienicen 220
Hutu 102	Volta River 232–233	Kiswahili 133	Z
		Riswaiiii 133	Za 207, 247
Kigali 124	Bobo 35	V	,
Nkole 170	Mossi States 162	X	Zaghe 247–248
Rwanda 189	Ouagadougou 176	Xhosa 241	Zagwe dynasty xxxvic,
Twa xxxvc, 228–229	Yatenga 243		xxxviic, 248
Ganwa 82		Y	Abu Salih (II) 3
Ilebo 106	\mathbf{W}	Yadega 243	Agaw 6
Rwanda 189	Walashama 4	Yahya ibn Umar 195	Christianity in Ethiopia
Tutsi 228	Walata 234	Yaji, Sarki xxxviic, 196,	48
Twelvers 200	walled cities 222	242	Eritrea 70
Twifo 229	wall of the Great Enclosure	Yalunka 77, 242	Ethiopia 70
Twi language	(Great Zimbabwe) 93f	Yaqub al-Mansur 242–243	kingdoms and empires
Akyem 10	Wamara 234–235	Abu Yaqub Yusuf 3	125
Fante 74	Bito 35	Almohads 13	Lalibela, churches of
Twifo 229	Chwezi dynasty 49	Muminid 163	139–140
TWHO 229	, ,		
TT	Hinda 101	Yatenga 243	Lalibela, King 138–139
U	Kitara Complex 133	Yekuno Amlak xxxviic,	Lalibela, town of 140
Ubayd Allah 147	Wangara gold fields 235	243	Massawa 155
Uganda viiim, 230	economy 66	Agaw 6	Sidamo 203
Acholi 3–4	Takedda 217	Ethiopia 70	Yekuno Amlak 243
Alur 14	waqlimi 62, 235	Solomonic Dynasty 206	Yitbarek 243, 244
Bigo 34	Waqwaq 235–236	Yitbarek 244	zakat 109, 248–249
Buganda 37	warfare and weapons 236	Zagwe dynasty 248	al-Zallagah, Battle of 246
Bunyoro 38	iron 108	Yemen 18	Zambia viiim, 249
Ganda 82	Nara 167–168	Yitbarek 243–244	Luba 144
Gisu 87	Warri 236–237	Agaw 6	pottery 181
Hima 100	Wati, Mansa 237	Zagwe dynasty 248	Zanj 249
Iru 108	Abu Bakr 2	Yoruba 244–245, 244f	divine rule 62
Karamojong 121	Mansa Karifa 122	Akure 10	Pemba Island 179
Kasonko 122	Uli, Mansa 230	alafin 10–11	_
	,	3	Persian traders 180
Kitara Complex 133	weaver 50f	archaeology 19	waqlimi 235
Lake Kyoga 137	West Africa viiim, xxxvc,	architecture 21	Waqwaq 236
Lango 140	xxxvic, xxxviic	art 23	Zanzibar viim, 249–250
Nkole 170	Akan 9	babalawo 26	Zara Yakob 250
Ntusi 171	Songhai 207–208	divine rule 62	Adal 4
Soga 205–206	Western Sahara viiim, 188,	Ekiti 68	Asmara 24
Toro 221	237	festivals 76	Bali 27
ulama 112	Wolof viim, xxxviic, 81,	Ijebu 105	Beta Israel 34
Uli, Mansa 131, 230	237–238	Ile-Ife 106–107	Debre Birhan 58–59

Kaffa 118 Massawa 155 Zayd ibn Thabit 185 Zayyanid (Berber) dynasty 221, 227 Zazzau 99, 250 Zeila xxxvc, 7m, 107m, 250 Gulf of Aden 5 Djibouti 63 Zimbabwe viiim, xxxvic, 250–251 Changamire 43 gold 89 Great Zimbabwe 92–93 Karanga 121 Mapungubwe 153 pottery 181 Shona 202 thumb piano 219