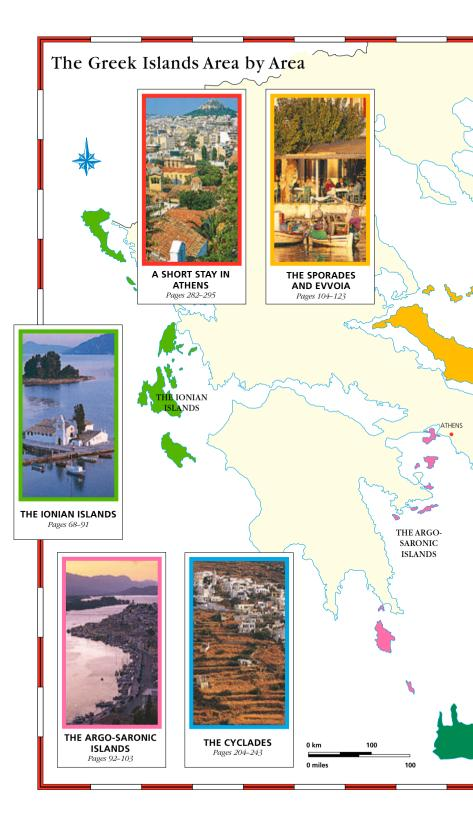
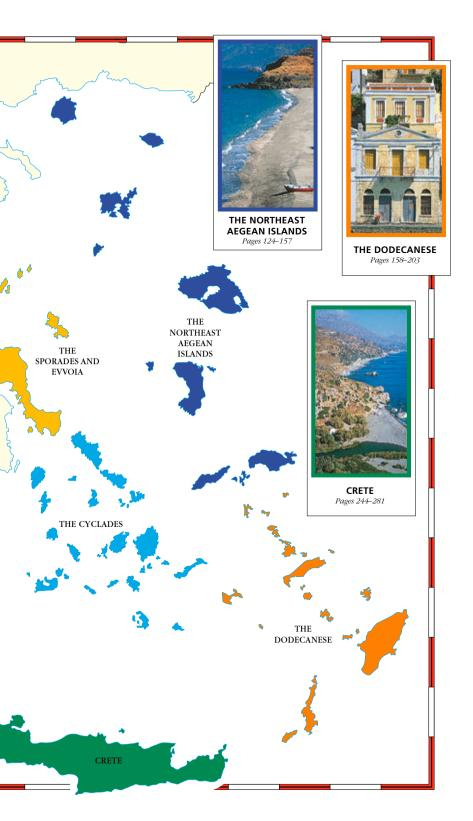

EVEWITNESS TRAVEL THE GREEK ISLANDS

BEACHES - ANCIENT SITES WATERSPORTS - FERRIES MAPS - MONASTERIES TEMPLES - RESORTS - TOWNS SEAFOOD - TAVERNAS - HOTELS

THE GUIDES THAT SHOW YOU WHAT Others only tell you









EYEWITNESS TRAVEL
 THE GREEK
 ISLANDS

MAIN CONSULTANT: MARC DUBIN





IEPONYMOE NM 53



LONDON, NEW YORK, MELBOURNE, MUNICH AND DELHI www.dk.com

PROJECT EDITOR Jane Simmonds ART EDITOR Stephen Bere EDITORS Isabel Carlisle, Michael Ellis, Simon Farbrother, Claire Folkard, Marianne Petrou, Andrew Szudek US EDITORS Michael Wise, Mary Sutherland DESIGNERS Jo Doran, Paul Jackson, Elly King, Marisa Renzullo MAP CO-ORDINATORS Emily Green, David Pugh VISUALIZER JOY Fitzsimmons LANGUAGE CONSULTANT Georgia Gotsi

CONTRIBUTORS AND CONSULTANTS Rosemary Barron, Marc Dubin, Stephanie Ferguson, Mike Gerrard, Andy Harris, Lynette Mitchell, Colin Nicholson, Robin Osborne, Barnaby Rogerson, Paul Sterry, Tanya Tsikas

MAPS

Gary Bowes, Fiona Casey, Christine Purcell (ERA-Maptec Ltd)

PHOTOGRAPHERS Max Alexander, Joe Cornish, Paul Harris, Rupert Horrox, Rob Reichenfeld, Linda Whitwam, Francesca Yorke

ILLUSTRATORS Stephen Conlin, Steve Gyapay, Maltings Partnership, Chris Orr & Associates, Mel Pickering, Paul Weston, John Woodcock

Reproduced by Colourscan (Singapore) Printed and bound in China by Toppan Printing Co, (Shenzhen Ltd)

> First American Edition, 1997 07 08 09 10 9 8 7 6 5 4 3 2 1

Published in the United States by DK Publishing, Inc., 375 Hudson Street, New York, New York 10014

Reprinted with revisions 1998, 1999, 2000, 2001, 2002, 2003, 2004, 2006, 2007

Copyright © 1997, 2007 Dorling Kindersley Limited, London

ALL RIGHTS RESERVED UNDER INTERNATIONAL AND PAN-AMERICAN COPYRIGHT CONVENTIONS. NO PART OF THIS PUBLICATION MAY BE REPRODUCED, STORED IN A RETRIEVAL SYSTEM, OR TRANSMITTED IN ANY FORM OR BY ANY MEANS, ELECTRONIC, MECHANICAL, PHOTOCOPYING, RECORDING OR OTHERWISE, WITHOUT THE PRIOR WRITTEN PERMISSION OF THE COPYRIGHT OWNER. PUBLISHED IN GREAT BRITAIN BY DORLING KINDERSLEY LIMITED.

> ISSN: 1542-1554 ISBN: 978-0-75662-637-2

FLOORS ARE REFERRED TO THROUGHOUT IN ACCORDANCE WITH EUROPEAN USAGE; IE THE "FIRST FLOOR" IS THE FLOOR ABOVE GROUND LEVEL

Front cover main image: blue domed church near Thíra, Santoríni

The information in this DK Eyewitness Guide is checked regularly.

Every effort has been made to ensure that this book is as up-to-date as possible at the time of going to press. Some details, however, such as telephone numbers, opening hours, prices, gallery hanging arrangements and travel information are liable to change. The publishers cannot accept responsibility for any consequences arising from the use of this book, nor for any material on third party websites, and cannot guarantee that any website address in this book will be a suitable source of travel information. We value the views and suggestions of our readers very highly. Please write to: Publisher, DK Eyewitness Travel Guides, Dorling Kindersley, 80 Strand, London WC2R 0RL. Great Britain.



The harbour at Réthymno, Crete

CONTENTS

HOW TO USE THIS GUIDE **6**



The Turkish Prince Cem arriving in Rhodes (15th century)

INTRODUCING THE GREEK ISLANDS


DISCOVERING THE GREEK ISLANDS 10

CHOOSING YOUR ISLAND 12

PUTTING GREECE ON THE MAP **14**

A PORTRAIT OF THE GREEK ISLANDS **16**

> THE HISTORY OF GREECE **26**



THE GREEK ISLANDS THROUGH THE YEAR **46**

ANCIENT GREECE

GODS, GODDESSES AND HEROES **54**

THE TROJAN WAR 56

GREEK WRITERS AND PHILOSOPHERS **58**

TEMPLE ARCHITECTURE **60**

VASES AND VASE PAINTING 62



THE GREEK ISLANDS AREA BY AREA

THE GREEK ISLANDS AT A GLANCE **66**

THE IONIAN ISLANDS 68

THE ARGO-SARONIC ISLANDS **92**



Gorgon's head from Evvoia

THE SPORADES AND EVVOIA **104**

THE NORTHEAST AEGEAN ISLANDS **124**

THE DODECANESE 158

THE CYCLADES 204

CRETE **244**

A SHORT STAY IN ATHENS **282**



Garídes saganáki, prawns with feta in a tomato sauce

> TRAVELLERS' NEEDS

WHERE TO STAY 298

WHERE TO EAT 322

SHOPPING IN GREECE 342

SPECIALIST HOLIDAYS & OUTDOOR ACTIVITIES **344**



Kámpos beach on Ikaría in the Northeast Aegean Islands

BEACHES AND WATERSPORTS **348**

SURVIVAL GUIDE

PRACTICAL INFORMATION **352**

TRAVEL INFORMATION **362**

GENERAL INDEX 372

PHRASE BOOK 404

MAP OF FERRY ROUTES Inside back cover

> Néa Moní on Chíos, Northeast Aegean Islands

HOW TO USE THIS GUIDE

THE DODECANESE

ATMOS - LIPR - LEROS - KALYMNOS - KOS - ASTYPALAIA - NISYRE THOS - SYM - RHODES - CHAIRI - KACTULORIZO - KARPATHOS

This guide helps you to get the most from your visit to the Greek Islands. Introducing the Greek Islands maps the country in its historical and cultural context, including a quick comparison chart with Choosing Your Island. Ancient Greece gives a background to the many remains and artifacts to be seen. The seven regional chapters, plus *A Short Stay in Athens*, describe important sights, with maps and illustrations. Restaurant and hotel recommendations can be found in *Travellers' Needs*. The *Survival Guide* has tips on everything from the Greek telephone system to transport networks.

Introduction

The landscape, history and

character of each island group

is described here, showing how

THE GREEK ISLANDS AREA BY AREA The islands have been

The islands have been divided into six groups, each of which has a separate chapter. Crete has a chapter on its own. A map of these groups can be found inside the front cover of the book. Each island group is colour coded for easy reference.

Regional Map

The main ferry

routes, roads and

transport points

are marked on


each map.

This shows all the islands covered in the chapter. Main ferry routes are marked and there are useful tips on getting around the islands.

Islands at a Glance lists the islands ~ alphabetically. Each island has a cross reference to its entry.

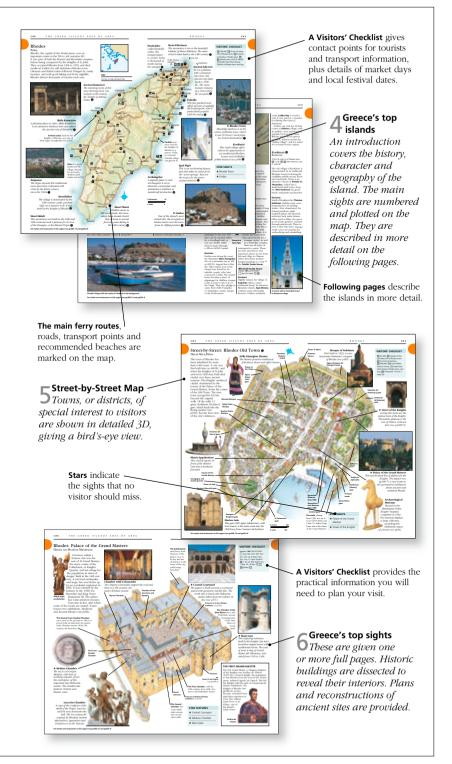
A locator map

shows you where you are in relation to other islands in the group.



3Detailed information Most of the islands are described individually. Within each island entry there is detailed information on all the sights. Major islands have an island map showing all the main towns, villages, sights and beaches.

Story boxes highlight special or unique aspects of a particular sight.





INTRODUCING The greek Islands



DISCOVERING THE GREEK ISLANDS 10–11 Choosing your Island 12–13 Putting greece on the Map 14–15 A Portrait of the greek islands 16–25 The History of greece 26–45 The greek islands through The year 46–51

DISCOVERING THE GREEK ISLANDS

t first glance, the hundreds of islands scattered in the seas around Greece may seem similar, with landscapes of terraced fields, olive groves, vineyards and barren goat pastures, but each is distinct in character even from its nearest neighbour. From party resorts and sybaritic hotels to artists'



Monkey Orchid, Crete



Agios Nikítas beach and harbour on Lefkáda, Ionian Islands

THE IONIAN ISLANDS

- Maiestic island scenery
- Buzzing resorts and nightlife
- Corfu's Venetian architecture

With golden sands, greenshadowed mountainsides and bright blue water, it is no wonder these film-set islands attract attention.

Relive the myth hiking Odysseus' rugged island, Ithaca (see pp86–7), take a boat ride around Zákynthos' (see pp90–1) striking Blue Grotto or get underground in the subterrannean caves of mountainous Kefalloniá (see pp88–9), the island famous for its star-turn in Captain Corelli's Mandolin.

Corfu (see pp68–79), the largest and perhaps most scenic of the Ionians, throngs in peak season but has wide beaches, lively nightlife and elegant cafés amid Venetian architecture in Corfu Town.

Close by, tiny **Paxós** (*see p84*) is a haven of peace and

pretty villages, while **Lefkáda** (*see p85*) offers sheltered bays busy with windsurfers.

THE ARGO-SARONIC

- Chic harbour towns
- Kýthira's deserted beauty
- Daytrips to Athens

The rocky Argo-Saronics once contained some of the wealthiest seaports in Greek waters and the harbours of **Aigina** (*see pp92–5*), **Póros** (*see p100*) and car-free **Ydra** (*see pp100–1*), are still lined with dignified Neo-Classical mansions – picturesque reminders of that era.

Kýthira (*see pp102–3*), lies far to the south, just off the tip of the Peloponnese. Its deserted beaches, rugged coastline and sleepy hilltop villages offer welcome respite from the summer crowds of its noisier siblings.

Just a short hop from the mainland, frequent ferry

retreats, temples and hillsides ablaze with wild flowers, these glorious, gold-fringed islands offer holidays in all guises.

Divided into six groups, plus Crete, the largest of all, this section introduces the main groups, highlighting their top

attractions. See also *Choosing Your Island*, pages 12–13.

> routes mean the Acropolis and other fabled sights of Athens are only hours away.

THE SPORADES AND EVVOIA

- First-class beachlife
- Island tradition on Skýros
- Unspoilt hinterland of
- Evvoia

The popular islands of **Skiáthos** (*see pp108–9*) and **Skópelos** (*see pp112–13*) attract many visitors with their endless sparkling bays, crystal water and colourful harbours filled with glossy yachts. Watersports, boat hire, plus a vast choice of tavernas and bars do a roaring trade here.

Lonely **Skýros** (*see pp116–* 17) is an artists' retreat offering traditional island culture in costumes, oldfashioned villages and herds of wild ponies, while **Evvoia** (*see pp118–19*) is an unsung hero of deserted coastline and wild, mountainous space.



Ydra harbour, surrounded by 18thcentury ship-owners' mansions



The fortified towers of the Palace of the Master, on Rhodes

THE NORTHEAST AEGEAN ISLANDS

- Uncrowded beaches
- Ancient and medieval sites
- Eastern flavour of Lésvos

Surprisingly untouched by tourism, this dispersed cluster of islands is rich with ancient sites, natural charms and some superb beaches for the crowd-weary.

Take your pick from mastic villages and the Byzantine monastery, Néa Moní, on **Chios** (see pp146–53), ancient temples, woods and waterfalls on **Samothráki** (see pp132–3), **Ikaría**'s (see p153) rocky coastline and lush valleys, or pretty villages on **Thásos** (see pp128–31) and wine-tasting on **Sámos** (see pp154–7).

Lésvos (see pp136-45) with its Ottoman domes and lively bazaar has an eastern feel. Be sure to take a plunge in a natural thermal spa.

THE DODECANESE

- Ideal for island-hopping
- Monastery of St-John
- Rhodes' sun, sand and sights

The sizzling Dodecanese, the hottest of all the islands, are perfect, in their variety and mutual proximity, for a combination holiday. Hop by ferry or hydrofoil from the large island of **Kos** (see

pp170–73) to **Pátmos** (see pp164–5), the "Jeruselem of the Aegean", and the 11thcentury Monastery of St John. Then on to the utter tranquillity of dots on the map like **Lipsi** (see p166), **Symi** (see pp178–9) and **Tilos** (see p177). There is even a bubbling semi-active volcanic crater on **Nisvros** (see p176).

Rhodes (see pp180-95) rewards a longer visit for its world-class sights including the hilltop acropolis at Lindos and the fortified Palace of the Masters in Rhodes Old Town. Happily for some, history comes combined with fabulous beaches, raucous nightlife and 300 sunny days a year.

THE CYCLADES

- Pretty hillton villages
- Chic bars and nightclubs
- Ancient temples on Delos

The Cyclades, a volcanic archipelago of wide horizons and whitewashed villages. pretty with windmills and blue-domed churches, typify the Greek Islands ideal - and their variety. Sophisticated hedonists flock to the stylish hotels and cosmopolitan nightclubs of Mýkonos (see pp214-15), Amorgós (see bb233) and Santoríni (see pp238-41), with its sea-filled volcanic caldera, while nature-lovers will find excellent hiking on Naxos (see pp230-1) and snorkling on Páros (see pp226-9). Central to them all, minute

Delos (*see pp218–19*) is one of the most important archaeological sites in Greece and one huge outdoor museum.



Minoan Palace of Knosós, Crete, built around 1700 BC

CRETE

- Spring flowers and wildlife
- Minoan palaces
- Hiking the Samariá Gorge

Sprawling Crete, Greece's largest island, attracts return visitors for its wealth of beaches, natural beauty – in spring, the hillsides burst with wild flowers and birdsong – and excellent facilities. Relics such as the Minoan palaces of **Knosós** (*see pp272–5*) and **Phaestos** (*see pp266–7*) wait to be explored as do busy port towns and museums.

The **Samariá Gorge** (*see pp250–1*) is one of Crete's top sights. Hikers will relish the tortuous 18-km (11-mile) route and the reward of glorious mountain scenery.



The crystal waters of Síkinos, typical of the Cyclades

Choosing Your Island

One great appeal of the Greek Islands is the sheer variety of attractions and activities on offer. Choosing the right island for the type of holiday you want – whether it be action-packed, historical or lazy (or a combination) – can be a bewildering decision, however. This chart gives a quick reference point to the strengths, charms and facilities of each island covered in this guide.





Kayaks for hire in Skiáthos, The Sporades and Evvoia

KEY				
★ Available		U		TS I
Excellent			PS	SPOR
	DNING	NORKEL	AY TRIPS	VTER:
	6	SN	DA	Ň
THE IONIAN ISLANDS				
CORFU (see pp72-83)	•	٠	*	*
PAXOS (see p84)				
LEFKADA (see p85)	٠	•	*	*
ITHACA (see pp86–7)				
KEFALLONIA (see pp88–9)	•	•	٠	•
ZAKYNTHOS (see pp90-1) THE ARGO-SARONIC ISLANDS	•	•		•
SALAMINA (see p96)	-		•	
AIGINA (see pp96–9)	•	_		
POROS (see p100)	•			
YDRA (see pp100–1)	٠			
SPETSES (see p101)	٠			•
KYTHIRA (see pp102–3)	•			
THE SPORADES AND EVVOIA				
SKIATHOS (see pp108–9)	•	•		•
SKOPELOS (see pp112–13)	•	٠		٠
ALONNISOS (see p114) SKYROS (see pp116–17)				
EVVOIA (see pp118–23)			•	•
THE NORTHEAST AEGEAN ISLANDS				
THASOS (see pp128–31)		٠		
SAMOTHRAKI (see pp132–3)				
LIMNOS (see pp134–5)				
LESVOS (see pp136–45)				•
CHIOS (see pp146–53)				•
IKARIA (see p153)	-			
SAMOS (see pp154–7) THE DODECANESE			•	•
PATMOS (see pp162-5)	-	•	•	•
LIPSI (see p166)	-	-		-
LEROS (see pp166–7)				
KALYMNOS (see pp168–9)			٠	•
KOS (see pp170–3)			•	•
ASTYPALAIA (see p174)				
NISRYOS (see pp174–6)				
TILOS (see p177)	-			
SYMI (see pp178–9)		•	•	
RHODES (see pp180–97) CHALKI (see pp198–9)	•	•	×	٠
KASTELLORIZO (see p199)		*		
KARPATHOS (see pp202–3)	1			•
THE CYCLADES				
ANDROS (see pp208–11)				
TINOS (see pp212–13)				
MYKONOS (see pp214–15)	٠	٠		•
DELOS (see pp218–19)				
SYROS (see pp220-23)	-			
KEA (see p223)	-			
KYTHNOS (see p224) SERIFOS (see pp224–5)	-			•
SIFNOS (see p225)		•		-
PAROS (see pp226–9)	*	*	•	•
NAXOS (see pp220-33)				
AMORGOS (see p233)	•			
IOS (see p234)				
SIKINOS (see pp234–5)				
FOLEGANDROS (see p235)				
MILOS (see pp236–7)				
SANTORINI (see pp238–41)	•	•	•	٠
CRETE (see pp244–81)	*	*	*	•

CAMPING	HORSERIDING	BEACH SPORTS	SWIMMING	HIKING	FISHING	BIRDWATCHING	SAILING/BOAT HIRE	MARINE LIFE	CYCLING	KAYAKING	GOLF	ARCHAEOLOGY	FAMILY BEACHES	NUDIST BEACHES	NIGHTLIFE	UNSPOILT ISLANDS	GAY SCENE	RESTAURANTS	WINE	DNIAOHS	SCENIC	SPA/LUXURY HOTEL	ART SCENE	MUSEUMS	MAJOR AIRPORT
*	٠	۰	٠	*	٠	٠	٠		٠	•	*		*	•	*			*	٠	•	٠	•	٠	•	٠
•		•	•	•			•		•	•			•	•											
	•		٠	•						•		•				•									
٠	•	•	•	٠			٠		٠	•			•	•	•				٠		٠				
٠		•	٠				•	٠					٠	•	•										
			٠																						
•			-						-			•						•							
										•				•											
															۰		٠	٠		۰			*		
		•	•	•			•		•				•								•				
			-				-		-				-								-				
٠	٠	٠	٠	٠			•		٠				٠	•	٠		٠	٠		•					
		٠	٠	٠			٠		٠				٠	٠											
			٠	•		٠		٠	٠					•		٠					•		•		
•		•	•	•	•	•	•		•				•	•				•			•		•		
٠	•	•	•	٠			٠		٠				•	•	•										
			•	•					۰			•				•					٠				
•		•	•	•	•	*	•		•	•		۰	•	•		•	•		٠	•			•	•	•
•		•	•	•	-		•		•				•	•		~					•		-	*	•
				٠					٠							•									
		٠	٠	•			•		٠				٠	•					٠		•			•	٠
•		•	•	•	•		•		•				•	•							•				
		-	•	-	-		-		-				-	•							-				
٠			•	٠					٠					•											
•		•	•	٠			•						•	•	•										•
•		•	•				•						•	•	•	•									•
				٠					٠							٠									
			•	٠					٠				٠	•		٠									
			•	•	٠								-	•	+			•		+					
•	•	٠	•	•			•		٠	•	•	•	٠	•	*	•	٠	•	•	*		•		•	•
				•												•					•				
		•	•	٠	٠		•	٠	•	•				•		٠					*				
•			•	*					*	•			•	*											
•			•	*					×					×		•								•	\square
•		•	•				•						•	*	*		*	•		*		*	•		•
٠												*				*									
			٠	•			•		٠					٠		•									٠
•				•			•				•					•									\square
•			•	*			•							•		•									
٠			•											•				٠							
•	٠	•	•	•	٠		•		•	٠			•	•	*		٠	•							•
•		•	•	•					•				٠	•	•						•				•
•		•	•	^			•							•	~										
•			٠													*									
٠			٠	٠																					
•			•	•					٠	*		*		•		٠	*			*	*	*		*	•
•	*	•	•	*	•	*	•	•	*	•	•	*	*	*	*		*	•	•	•	× *	*	•	*	•







A PORTRAIT OF THE Greek Islands

reece is one of the most visited European countries, but also one of the least known. At a geographical crossroads, the modern Greek state dates only from 1830, and combines elements of the Balkans, Middle East and Mediterranean.

Of the thousands of Greek islands, large and small, only about a hundred are today permanently inhabited. Barely 10 per cent of the country's population of just over ten million lives on the islands and for centuries a large number of Greek islanders have lived priest abroad: currently there are over half as many Greeks outside the country as in. The proportion of their income sent back to relatives significantly bolsters island economies. Recently there has been a trend for reverse immigration, with expatriate Greeks returning home to influence the architecture and cuisine on many islands.

Islands lying within sight of each other can have vastly different

histories. Most of the archipelagos along sea lanes to the Levant played a crucial role between the decline of Byzantium and the rise of modern Greece. Crete, the Ionian group and the Cyclades were occupied by the Greek Priest Venetians and exposed to the influence of Italian culture.

The Northeast Aegean and Dodecanese islands were ruled by Genoese and Crusader overlords in medieval times, while the Argo-Saronic isles were completely resettled by Albanian Christians.

Island and urban life in contemporary Greece were transformed in the 20th century despite years of occupation and war, including a civil war, which only ended after



Fishermen mending their nets on Páros in the Cyclades



A village café on Crete's Lasíthi Plateau

the 1967–74 colonels' Junta. Recently, based on the revenues from tourism and the EU, there has been a rapid transformation of many of the islands from backwater status to prosperity. Until the 1960s most of the Aegean Islands lacked payed roads and basic utilities. Even larger islands boasted just a single bus and only a few taxis as transport and Frescoed saint emigration, either to Athens from monastery of St John, Pátmos or overseas, increased.

RELIGION, LANGUAGE AND CULTURE

During the centuries of domination by Venetians and Ottomans *(see pp40–41)* the Greek Orthodox church preserved the Greek language, and with it Greek identity, through its liturgy and schools. The query *Eísai Orthódoxos* (Are you Orthodox?) is virtually synonymous with *Ellinas eísai* (Are you Greek?). Today, the Orthodox Church is still a powerful force, despite the secularizing reforms of the first democratically elected PASOK government of 1981–5. While no self-respecting couple would dispense with church baptisms for their children, civil marriages are now as valid in law

as the religious service. Sunday Mass is popular, particularly with women, who often socialize there as men do at *kafeneía* (cafés).

> Many parish priests, recognizable by their tall stovepipe hats and long beards, marry and have a second trade (a custom that helps keep up the numbers of entrants to the church). However, there has also been

a recent renaissance in celibate monastic life, perhaps as a reaction to postwar materialism.

The beautiful and subtle Greek language, that other hallmark of national identity, was for a long time



Traditional houses by the sea on Kefalloniá, the Ionian Islands



Stepped streets and pastel colours at Oía on Santoríni in the Cyclades

a field of conflict between the written *katharévousa*, an artificial form hastily devised around the time of Independence, and the slowly evolved everyday speech, or *dimotikí* (demotic Greek).

Today's prevalence of the more supple *dimotiki* was perhaps a foregone conclusion in an oral culture. Storytelling is still as prized in Greece as in Homer's time, with conversation pursued for its own sake in *kafeneia*. The bardic tradition is alive with poet-lyricists such as Mános Eleftheríou, Níkos Gátsos and Apóstolos Kaldáras. Collaborations such as theirs have produced accessible works which have played an important role keeping *dimotiki*

alive from the 19th century until today.

During recent times of censorship under dictatorship or foreign rule, writers and singers have been a vital source of news and information.



A beach at Plakiás on Crete

DEVELOPMENT AND DIPLOMACY

While compared to most of its Balkan neighbours Greece is a wealthy and stable country, by Western economic indicators Greece languishes at the bottom of the EU league table and will be a net EU beneficiary for several years to come. The country's persistent negative trade deficit is aggravated by the large number of luxury goods imported on the

basis of xenomanía - the belief

that goods from abroad are of a superior quality to those made at home. Cars are the most conspicuous of these imports, since Greece is one of the very few European

A family in Kos on their scooter

countries not to manufacture any of its own.

Greece still bears the hallmarks of a developing economy, with profits from the service sector and agriculture accounting for two-thirds of its GNP. With EU membership since 1981, and an economy that is more

> capitalist than not, Greece has lost its economic similarity to Eastern Europe before the fall of the Iron Curtain. Recent years have seen many improvements: lossmaking enterprises



Windmills at Olympos on the island of Kárpathos, in the Dodecanese

have been sold off by the state, inflation has dipped to single figures for the first time since 1973, interest

rates are falling and Greece was accepted as a member of the EU monetary union. The euro has been its sole currency since March 2002.

Tourism ranks as the largest hard currency earner, compensating for the depression in world shipping and the fact that

Mediterranean agricultural products are duplicated within the EU. Now the lifeblood of many islands,



Threshing with donkeys in the Cyclades

appearance of many island tourist

Children dressed for a festival in Koskinoú village, Rhodes

facilities owes much to a megadevelopment ethos and permit-granting policy formulated under the Junta. More recent developments have an appearance that is more in harmony with their natural surroundings. Planners hope that traditional high-volume and

tourism has only been crucial since

the late 1960s. The unprepossessing

low-spending package tourism will defer to the new rich of central Europe, pan-Orthodox pilgrimages and special-interest tourism. To attract higher spenders the infrastructure of the islands is being upgraded, with plans for spas, yacht marinas, new airports and telecommunication links.


The fact that the Greek state is less than 200 years old

and in the years since 1922 has been politically unstable means that Greeks have very little faith in government institutions. Everyday life operates on networks



Festival bread from Chaniá's covered market on Crete

of personal friendships and official contacts. The classic political designations of Right and Left have only acquired their conventional meanings in Greece since the 1930s. Among politicians, the dominant figure of the early 20th century was the anti-royalist Liberal Elefthérios Venizélos, who came from Crete. The years since World



Thriving Pythagóreio harbour on the island of Sámos

War II have been over-shadowed by two politicians: the late Andréas Papandréou, three times premier as head of the Panhellenic Socialist Movement (PASOK), and the late conservative premier Konstantínos Karamanlís, who died in 1998.

With the Cold War over, Greece looks more than likely to assert its underlying Balkan identity. Relations with its nearest neighbours, and particularly with Albania, have improved considerably since the fall of the Communist regime there in 1990. Greece is already the numberone investor in neighbouring Bulgaria, and after a recent rapprochement with Skopje, (formerly Yugoslavian Macedonia) it seems as if Greece is now poised to become a significant regional power.



A man with his donkey in Meykonos town in the Cyclades

HOME LIFE

The family is still the basic Greek social unit. Under traditional island land distribution and agricultural practices, one family could sow, plough and reap its own fields, without the help of cooperative work parties. Today's familyrun businesses are still the norm in the many port towns. Arranged marriages and granting

of dowries, though not very common, persist; most single young people live with their parents or another relative until marriage; and outside the largest university towns, such as

Rhodes town, Irákleio or Mytilíni, few couples dare to cohabit "in sin". Children from the smaller islets board with a relative while attending secondary school on the larger islands. Despite the renowned Greek love of children, Greece has



Fish at Crete's Réthymno market

a very low birth rate – in Europe, only Italy's is lower. Currently, the Greek birth rate is less than half of pre-World War II levels.

> Macho attitudes persist on the islands and women often forgo any hope of a career in order to look after the house and children. Urban Greek women are seeing a rise in status as new imported attitudes have started to creep in. However, no amount of outside influence is likely to jeopardize the essentially Greek way of life, which remains vehemently traditional.

Vernacular Architecture on the Greek Islands

Greek island architecture varies greatly even between neighbouring islands. Yet despite the fact that the generic island house does not exist, there are shared characteristics within and between island groups. The Venetians in Crete, the Cyclades, Ionian Islands and Dodecanese, and the Ottomans in the Northeast Aegean strongly influenced the indigenous building styles developed by vernacular builders



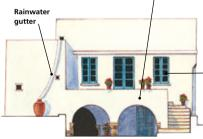
Venetian-style town houses on Crete date from Venice's 15th- to 17th-century occupation. Often built around a courtvard, the ground floor was used for storage.



Carved stone ornamentation

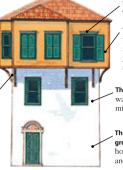
Sachnísia, or overhangs, were built of lath and plaster and supported by wooden cantilevers

> Arcade on around floor supporting veranda





View of the town of Chóra on Astypálaia in the Dodecanese, with the kástro above



Sash windows with shutters

The top floor was for receiving guests and sleeping.

The kitchen was on the middle storev

The stone around floor housed animals and toole

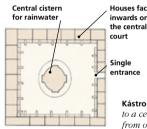
Lesvian pýrgoi are fortified tower-dwellings at the centre of a farming estate. First built in the 18th century. most surviving examples are 19th century and found near Mytilíni town.

> Double "French" windows of the parlour

Sífnos archontiká or town houses are found typically in Kástro. Artemónas and Katavatí. They are two storeyed, as opposed to the one-storey rural cottage.

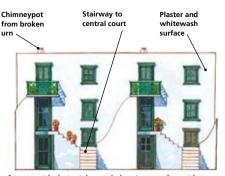
KASTRO ARCHITECTURE

The kástro or fortress dwelling of Antíparos dates from the 15th century. It is the purest form of a Venetian pirate-safe town plan in the Cyclades.

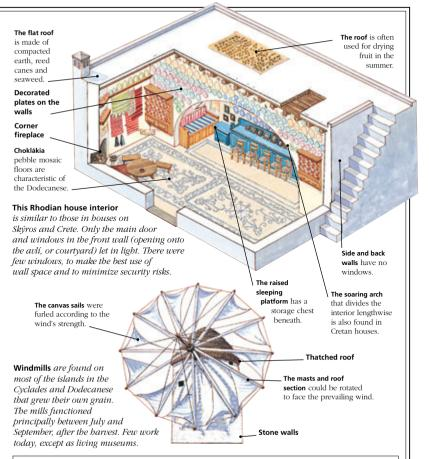


Plan of a courtvard kástro

Houses facing inwards on to



Kástro housefronts, with their right-angled staircases, face either on to a central courtyard or a grid of narrow lanes with limited access from outside. The seaward walls have tiny windows. Kástra are found on Síkinos, Kímolos, Sífnos, Antíparos and Folégandros.



LOCAL BUILDING METHODS AND MATERIALS

Lava masonry is found on the volcanic islands of Lésvos, Límnos, Nísyros and Mílos. The versatile and easily split schist is used in the Cyclades, while lightweight lath and plaster indicates Ottoman influence and is prevalent on Sámos, Lésvos, the Sporades and other northern islands. Mud-and-rubble construction is common on all the islands for modest dwellings, as is the *dóma* or flat roof of tree trunks supporting packed reed canes overlaid with seaweed and earth.



Slate (or "fish-scale") roof



Pantiled roof, found in the Dodecanese



Unmortared wall of schist slabs



Flat earthen roof or dóma



23

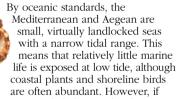
Masoned volcanic boulders



Arched buttresses for earthquake protection

Tama risk Yellowhorned poppy

Marine Life



Triton shell

you snorkel close to the shore or dive below the surface of the azure coastal waters, a wealth of plant and animal life can be found. The creatures range in size from myriad shoals of tiny fish and dainty sea slugs to giant marine turtles, huge fish and imposing spider crabs.



The great pipefish's elongated body is easily mistaken for a piece of drifting seaweed. It lives among rocks, pebbles and weed, often in rather shallow water, and can be spotted when snorkelling.

aull

Sea

spurae

Mediterranean

Mackod

crah



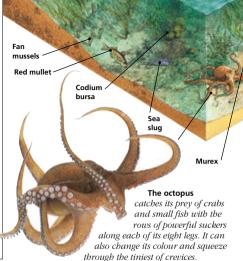
The spiny spider crab is ungainly when removed from water but agile and surprisingly fast-moving in its element. The long legs allow it to negotiate broken, stony eround easily.

Neptune grass (Posidonia)




TOP SNORKELLING AREAS

Snorkelling can be enjoyed almost anywhere around the Greek coast, although remoter areas are generally more rewarding.
Kefalloniá and Zákynthos: you may find a rare loggerhead turtle *(see p91)* off the east coast.
Rhodes: wide variety of fish near Líndos on the sheltered east coast.
Evvoia: the sheltered waters of the west coast harbour sponges.
Santoríni: the volcanic rock of the caldera has sharp drop-offs to explore.





The sea turtle, or loggerhead, needs sandy beaches to lav its eggs and has been badly affected by the intrusion of tourists. The few remaining nesting beaches are now given a degree of protection from disturbance.





This iellyfish, called a "by-the-wind-sailor", uses a buoyant float to catch the wind and skim across the sea. Storms will often wash them up on to the beach. Swimmers beware: even the detached threadlike tentacles of some species can inflict painful stings.

Sea horses are surprisingly common in the seas around Greece. They often live among beds of seagrass and curl their tails around the plants to provide a firm anchorage. Unusually for fish, they show parental care, the male baving a brood bouch in which he incubates his offspring.

- Pilchard



The swimming crab is one of the most aggressive of all crabs and can inflict a painful nip. It can swim using the flattened, paddlelike tips of its back legs.

SAFETY TIPS FOR SNORKELLING

· Mediterranean storms can arrive out of nowhere so seek local advice about weather and swimming conditions before you go snorkelling.

- · Do not go snorkelling if jellyfish are in the area. Take your own snorkel and mask with you to

- Wear a T-shirt or wet suit to avoid sunburn.
- harbours. The waters will be cloudy and there
- Always stick close to the shore and check your

2.5



THE HISTORY OF GREECE

The history of Greece is that of a nation, not of a land: the Greek idea of nationality is governed by language, religion, descent and customs, not so much by location. Early Greek history is the story of internal struggles, from the Mycenaean and Minoan cultures of the Bronze Age



Alexander the Great, by the folk artist Theófilos

to the competing city-states that emerged in the 1st millennium BC.

After the defeat of the Greek army by Philip II of Macedon at Chaironeia in 338 BC, Greece became absorbed into Alexander the Great's empire. With the defeat of the Macedonians by the Romans in 168 BC, Greece became a province of Rome. As part of the Eastern Empire she was ruled from Constantinople and became a powerful element within the new Byzantine world.

In 1453, when Constantinople fell to the Ottomans, Greece disappeared as a political entity. The Venetian republic quickly established fortresses on the coast and islands in order to compete with the Ottomans for control of the important trade routes in the Ionian and Aegean seas. Eventually the realization that it was the democracy of Classical Athens that had inspired so many revolutions abroad gave the Greeks themselves the courage to rebel

and, in 1821, to fight the Greek War of Independence. In 1830 the Great Powers that dominated Europe established a protectorate over Greece, marking the end of Ottoman rule.

After almost a century of border disputes, Turkey defeated Greece in 1922. This was followed by the dictatorship of Metaxás, and then by the war years of 1940–4, during which half a million people were killed. The present boundaries of the Greek state have only existed since 1948, when Italy returned the Dodecanese. Now an established democracy and member of the European Union, Greece's fortunes seem to have come full circle after 2,000 years of foreign rule.



A map of Greece from the 1595 Atlas of Abraham Ortelius called Theatrum Orbis Terrarum

²⁷

Prehistoric Greece



During the Bronze Age three separate civilizations flourished in Greece: the Cycladic. during the 3rd millennium: the Minoan, based on Crete but with an influence that spread throughout the Aegean Islands; and the

Myconaoan nold brooch

Mycenaean, which was based on the mainland but spread to Crete in about 1450 BC when the Minoans went into decline. Both the Minoan and Mycenaean cultures found their peak in the Palace

periods of the 2nd millennium when they were dominated by a centralized religion and bureaucracy.



PREHISTORIC GREECE Areas settled in the Bronze Age


Neolithic Head (3000 BC) This figure was found on Alónnisos in the Sporades. It probably represents a fertility goddess who was worshipped by farmers to ensure a good harvest. These figures indicate a certain stability in early communities.



The town is unwalled, showing that inhabitants did not fear attack.

Cvcladic Figurine

Marble statues such as this, produced in the Bronze Age from about 2800 to 2300 BC, have been found in a number of tombs in the Cyclades.





Minoan Bathtub Sarcophagus

This type of coffin, dating to 1400 BC, is found only in Minoan art. It was probably used for a high-status burial.

TIMELINE

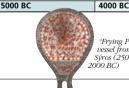
7000 Neolithic farmers in northern Greece

3200 Beginnings of Bronze-Age cultures in Cyclades and Crete 2000 Arrival of first Greek-speakers on mainland Greece

2000 BC

200,000 BC

200,000 Evidence of Palaeolithic civilization in northern Greece and Thessaly



"Frying Pan" vessel from Sýros (2500-2000 BC)

2800-2300 Kéros-Sýros culture flourishes in Cyclades

2000 Building of palaces begins in Crete, initiating First Palace period

3000 BC

Mycenaean Death Mask


Large amounts of worked gold were discovered in the Peloponnese at Mycenae, the ancient city of Agamemnon. Masks like this were laid over the faces of the dead.

Forested hills



WHERE TO SEE PREHISTORIC GREECE


The Museum of Cycladic Art in Athens (see p291) has the leading collection of Cycladic figurines in Greece. In the National Archaeological Museum (p286) Mycenaean gold and other prehistoric artifacts are on display. Akrotíri (p241) on Santoríni in the Cyclades has Minoan buildings surviving up to the third storey. The city of Phylakopi on Mílos (p237) also has Mycenaean walls dating to 1500 BC. Crete, the centre of Minoan civilization, has the palaces of Knosós (pp272-5), Phaestos (pp266-7) and Agia Triáda (b263).




Cyclopean Walls Mycenaean citadels. as this one at Tirvns in the Peloponnese, were encircled by walls of stone so large that later civilizations believed they had been built by giants. It is unclear whether the walls were used for defence or just to impress.



Oared sailing ships



Mycenaean Octopus Jar This 14thcentury BC vase's decoration follows the shape of the pot. Restrained and symmetrical. it contrasts with relaxed Minoan prototypes.



MINOAN SEA SCENE

The wall paintings on Santoríni (see pp238-41) were preserved by the volcanic eruption at the end of the 16th century BC. This section shows ships departing from a coastal town. In contrast to the warlike Mycenaeans. Minoan art reflects a more stable community which dominated the Aegean through trade, not conquest.

Bronze

The Dark Ages and Archaic Period



In about 1200 BC. Greece entered a period of darkness. There was widespread poverty, the population decreased and many skills were lost. A cultural revival in about 800 BC accompanied the

Silver coin from Athens

emergence of the city-states across Greece and inspired new styles of warfare, art and politics. Greek colonies were established as far away as the Black Sea, present-day Syria, North Africa and the western Mediterranean. Greece was defined by where Greeks lived.



MEDITERRANEAN AREA, 479 BC

Areas of Greek influence

The double flute player kept the men marching in time.

> Bronze greaves protected the legs.

Solon (640-558 BC) Solon was appointed to the highest magisterial position in Athens. His legal, economic and political reforms heralded democracy.

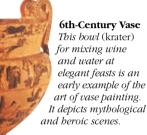
Kouros (530 BC) Koúroi *were early* monumental male nude statues Idealized representations rather than portraits, they were inspired by Egyptian statues. from which they take their breastplate frontal, forwardstepping bose.



HOPLITE WARRIORS

The "Chigi" vase from Corinth, dating to about 750 BC, is one of the earliest clear depictions of the new style of warfare that evolved at that period. This required rigorously trained and heavily armed infantrymen called hoplites to fight in a massed formation or phalanx. The rise of the city-state may be linked to the spirit of equality felt by citizen hoplites fighting for their own community.

TIMELINE			
	Vase fragment sbowing bands of distinctive geometric line patterns	ופרפרי	900 Appearance of first Geometric pottery
	1100 BC	1000 BC	900 BC
	1100 Migrations of different peoples throughout the Greek world	1000–850 Formation of the Homeric kingdoms	



Bronze helmets

Spears were used for thrusting.

WHERE TO SEE ARCHAIC GREECE

Examples of *koúroi* can be found in the National Archaeological Museum (see p286) and in the Acropolis Museum (p290), both in Athens. The National Archaeological Museum also houses the national collection of Greek Geometric, red-figure and black-figure vases. Old koúroi lie in the old marble quarry on Náxos (pp230-33). Sámos boasts the impressive Efpalíneio tunnel (p155) and a collection of koúroi (p154). Delos has a terrace of Archaic lions (bb218-19) and the Doric temple of Aphaia on Aígina is well preserved (pp98-9). Palaiókastro on Nísvros has huge fortifications (p175).

The phalanxes shoved and pushed aiming

pushed, aiming to maintain an unbroken shield wall, a successful new technique.

Gorgon's head decoration

Characteristic round shields



Darius I (ruled 521–486 BC) This relief from Persepolis shows the Persian king who tried to conquer the Greek mainland, but was defeated at the Battle of Marathon in 490.

	776 Traditional date for the first Olympic Games 675 Lykourgos initiates austere reforms in Sparta	600 First Doric columns built at Temple of Hera, Olympia	Doric capital 490 Athenians defeat Persians at Marathon				
800 BC	700 BC	Contraction of the second seco	600 BC	500 BC			
		over Ionia flourishes Peisistra	under the tyrant, atos, and his sons Spartans at The Greek victory ppho 479 Persians annihilate	vho defeat ermopylae; at Salamis ed at Plataiai			

31

Classical Greece



The Classical period has always been considered the high point of Greek civilization. Around 150 years of exceptional creativity in thinking, writing, theatre and the arts produced the great tragedians Aeschylus, Sophocles and Euripides as well as the great philosophical thinkers

Trading amphora

Socrates, Plato and Aristotle. This was also a time of warfare and bloodshed, however. The

Peloponnesian War, which pitted the city-state of Athens and her allies against the city-state of Sparta and her allies, dominated the 5th century BC. In the 4th century Sparta, Athens and Thebes struggled for power only to be ultimately defeated by Philip II of Macedon in 338 BC.





Fish Shop This 4th-century BC Greek painted vase comes from Cefalù in Sicily. Large parts of the island were inhabited by Greeks who were bound by a common culture, religion and language.

Perikles

This great democratic leader built up the Greek navy and masterminded the extensive building programme in Athens between the 440s and 420s, including the Acropolis temples.

ted d

450 BC

Theatre used in Pythian Games

Temple of Apollo —

Siphnian Treasury



THE SANCTUARY OF DELPHI

The sanctuary in central Greece, shown in this 1894 reconstruction, reached the peak of its political influence in the 5th and 4th centuries BC. Of central importance was the Oracle of Apollo, whose utterances influenced the decisions of city-states such as Athens and Sparta. Rich gifts dedicated to the god were placed by the states in treasuries that lined the Sacred Way.

TIMELINE

Detail of the Parthenon frieze

462 Ephialtes's reforms pave the way for radical democracy in Athens

475 BC

478 With the formation of the Delian League, Athens takes over leadership of Greek cities

451–429 Perikles rises to prominence in Athens and launches a lavish building programme **431–404** Peloponnesian War, ending with the fall of Athens and start of 33-year period of Spartan dominance

447 Construction of

the Parthenon begins

c.424 Death of Herodotus, historian of the Persian Wars

Bust of Herodotus, probably of Hellenistic origin







Gold Oak Wreath from Vergina By the mid-4th century BC, Philip II of Macedon dominated the Greek world through diplomacy and warfare. This wreath comes from his tomb.



WHERE TO SEE CLASSICAL GREECE

Athens is dominated by the Acropolis and its religious buildings, including the Parthenon, erected as part of Perikles's mid-5th-century BC building programme (see pp288-90). The island of Delos, the mythological birthplace of Artemis and Apollo. was the centre for the Delian League, the first Athenian naval league. The site contains examples of 5th-century BC sculpture (pp218-19). On Rhodes, the 4th-century Temple of Athena at Líndos (pp196-7) is well preserved.





Athenian Treasury

Slave Boy (400 BC) Slaves were fundamental to the Greek economy and used for all types of work. Many slaves were foreign; this boot boy came from as far as Africa.



Athena Lemnia

This Roman copy of a statue by Pheidias (c.490-c.430 BC), the sculptor-in-charge at the Acropolis, depicts the goddess protector of Athens in an ideal rather than realistic way, typical of the Classical style in art.

Hellenistic Greece




Alexander the Great of Macedon fulfilled his father Philip's plans for the conquest of the Persians. He went on to create a vast empire that extended to India in the east and Egypt in the south. The Hellenistic period Alexander was extraordinary for the dispersal of

Greek language, religion and culture

the Great

throughout the territories conquered by Alexander. It lasted from after Alexander's death in 323 BC until the Romans began to dismantle his empire in the mid-2nd century BC. For Greece, Macedonian domination was replaced by that of Rome in AD 168.



Alexander Defeats Darius III

This Pompeiian mosaic shows the Persian leader overwhelmed at Issus in 333 BC. Macedonian troops are shown carrying their highly effective long pikes.

Terracotta Statue

This 2nd-century BC statue of two women gossiping is typical of a Hellenistic interest in brivate rather than bublic individuals

TIMELINE



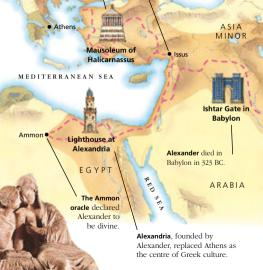
Relief of Hero-Worship (c.200 BC) Hero-worship was part of Greek religion. Alexander, however, was worshipped as a god in his lifetime.

The Mausoleum of Halicarnassus was one of the Seven Wonders of the Ancient World

Pólla

Issus. in modern Turkey, was the site of Alexander's victory over the Persian army in 333 BC.

BLACK SEA

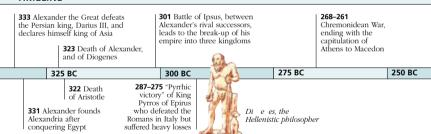



KEY

Alexander's route

Alexander's empire

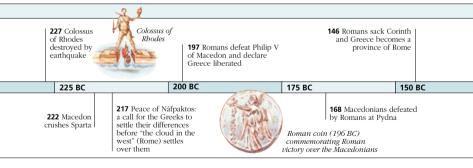
Dependent regions





ALEXANDER THE GREAT'S EMPIRE

In forming his empire Alexander covered huge distances. After defeating the Persians in Asia he moved to Egypt, then returned to Asia to pursue Darius, and then his murderers, into Bactria. In 326 his troops revolted in India and refused to go on. Alexander died in 323 in Babylon. The Death of Archimedes Archimedes was the leading Hellenistic scientist and mathematician. This mosaic from Renaissance Italy shows his murder in 212 BC by a Roman.



Roman Greece



After the Romans gained control of Greece with the sack of Corinth in 146 BC, Greece became the cultural centre of the Roman Empire. The Roman nobility sent their sons to be educated in the schools of philosophy in Athens. The end of the Roman civil wars between leading Roman statesmen was played out on

Mark Antony

Greek soil, finishing in the Battle of Actium in Thessaly in 31 BC. In AD 323 the Emperor Constantine founded the new eastern capital of Constantinople; the empire was later divided into the Greek-speaking

East and the Latinspeaking West.

Bema, or raised platform, where St Paul spoke



ROMAN PROVINCES, AD 211

Roman

hacilica

Mithridates

In a bid to extend bis territory, this ruler of Pontus, on the Black Sea, led the resistance to Roman rule in 88 BC. He was forced to make beace three years later.



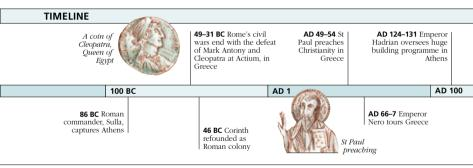


Notitia Dignitatum (AD 395) As part of the Roman Empire, Greece was split into several provinces. The proconsul of the province of Achaia used this insignia. Springs of Peirene, the source of water

RECONSTRUCTION OF ROMAN CORINTH

Corinth, in the Peloponnese, was refounded and largely rebuilt by Julius Caesar in 46 BC, becoming the capital of the Roman province of Achaia. The Romans built the forum, covered theatre and basilicas. St Paul visited the city in AD 50–51, working as a tent maker.

Baths of Eurycles





Mosaic (AD 180) This bighly sophisticated Roman mosaic of Dionysos riding on a leopard comes from the House of Masks, on Delos.

Temple of Octavia



Odeion or Roman covered theatre

Greek open-air

WHERE TO SEE ROMAN GREECE

In Athens the Theatre of Herodes Atticus (see p288) at the foot of the Acropolis is an example of Roman architecture. To the southwest of the Acropolis. Hadrian's Arch, which leads from the Roman into the old Greek city, is still standing next to the Temple of Olympian Zeus (p284). On Sámos (p155) and Santoríni (b260) there are remains of Roman baths. On Delos, Roman houses with mosaics survive (pp218-19). Among them, the House of the Dolphins and the House of the Masks are particularly well-preserved examples.

Arch of Galerius This arch at Thessaloniki commemorates the Emperor Galerius's victory over the Persians. The carved panel shows Galerius in his chariot.

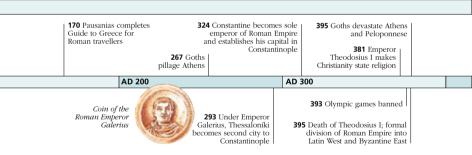
Archaic Greek

. Apollo

Temple of



Apollo Belevedere Much Greek sculpture is known to us only through Roman copies of Greek originals, like this statue of Apollo.



Byzantine and Crusader Greece



Under the Byzantine Empire, which at the end of the 4th century succeeded the old Eastern Roman Empire. Greece became Orthodox in religion and was split into administrative themes. When the capital,

Byzantine court dress arm band

Constantinople, fell to the Crusaders in 1204 Greece was again divided, mostly between the Venetians and the Franks. Constantinople and Mystrás were recovered by the Byzantine

Greeks in 1261, but the Turks' capture of Constantinople

in 1453 marked the final demise of the Byzantine Empire. It left a legacy of hundreds of churches and a wealth of religious art.

> Watchtower of Teimiekíe



GRFAT I AVRA

This monastery is the earliest (AD 963) and largest of the religious complexes on Mount Athos in northern Greece. Many parts have been rebuilt, but its appearance remains essentially Byzantine. The monasteries became important centres of learning and religious art.



Defence of Thessaloníki The fall of Thessaloníki to the

Saracens in AD 904 was a blow to the Byzantine Empire. Many towns in Greece were heavily fortified against attack from this time

TIMELINE

Two-Headed Eagle

In the Byzantine world, the

emperor was also patriarch

represented in this pendant

of the church, a dual role

of a two-headed eagle.

578-86 Avars and Slavs invade Greece

600



Gold solidus of the Byzantine Empress Irene, who ruled AD 797-802

800

400

529 Aristotle's and Plato's schools of philosophy close as Christian culture supplants Classical thought

680 Bulgars cross Danube and establish empire in northern Ĝreece

726 Iconoclasm introduced by Pope Leo III (abandoned in 843)

841 Parthenon becomes a cathedral

CONSTANTINIOR HESSALON

BYZANTINE GREECE IN THE 10TH CENTURY

Chanel



Constantine the Great

The first eastern emperor to recognize Christianity, Constantine founded the city of Constantinople in AD 324. Here he is shown with his mother. Helen.

Cypress tree of Agios Athanásios

Christ Pantokrátor Tbis 14th-century fresco of Christ as ruler of the world is in the Byzantine city and monastic centre of Mystrás

WHERE TO SEE BYZANTINE AND CRUSADER GREECE

In Athens the Benáki Museum (see p291) contains icons metalwork sculpture and textiles. On Pátmos, the treasury of the Monastery of St John. founded in 1088 (pp164-5), is the richest outside Mount Athos. The 11thcentury convent of Néa Moní on Chíos (pp150-51) has magnificent goldground mosaics. The medieval architecture of the Palace of the Grand Masters and the Street of the Knights on Rhodes (pp186-9) is particularly fine. Buildings by the Knights on Kos (pp170-73) are also worth seeing. The Venetian castle on Páros (p219) dates from 1260.

Chapel of Agios Athanásios, founder of Great Lávra

> Combined library and treasury

Fortified walls

The katholikón, the main church in Great Lávra, has the most magnificent Byzantine murals on Mount Athos.



1000

Basil the Bulgar Slayer, Byzantine emperor (lived 956–1025) 1204 Crusaders sack Constantinople. Break-up of Byzantine Empire as result of occupation by Franks and Venetians

1081_1149

Normans invade Greek islands

and mainland

Frankish Chlemoútsi

Castle

1200

1261 Start of intellectual and win control over Crete

1354 Ottoman Turks enter Europe, via southern Italy and Greece

1390–1450 Turks gain power over much of mainland Greece

1400

1389 Venetians in control of much of Greece and the islands

Venetian and Ottoman Greece



Venetian lion

of St Mark

Following the Ottomans' momentous capture of Constantinople in 1453, and their conquest of almost all the remaining Greek territory by 1460, the Greek state effectively ceased to exist for the next 350 years. Although the city became the capital of the vast Ottoman Empire. it

remained the principal centre of Greek population and the focus of Greek dreams of resurgence. The small Greek population of what today is modern Greece languished in an impoverished and underpopulated backwater, but even there rebellious bands of brigands and private militias were formed. The Ionian Islands, Crete and a few coastal enclaves were seized for long periods by the Venetians – an experience more

intrusive than the inefficient tolerance of the Ottomans, but one which left a rich cultural and architectural



Cretan Painting

This 15th-century icon is typical of the style developed by Greek artists in the School of Crete, active until the Ottomans took Crete in 1669.

Battle of Lepanto (1571) The Christian fleet, under Don John of Austria, decisively defeated the Ottomans off Náfpaktos, balting their advance westwards.

ARRIVAL OF TURKISH PRINCE CEM ON RHODES

Prince Cem, Ottoman rebel and son of Mehmet II, fled to Rhodes in 1481 and was welcomed by the Christian Knights of St John (*see pp188–9*). In 1522, however, Rhodes fell to the Ottomans after a siege.

1550



GREECE IN 1493





TIMELINE

1453 Mehmet II captures Constantinopole which is renamed Istanbul and made capital of the Ottoman Empire

1500

1503 Ottoman Turks win control of the Peloponnese apart from Monemvasía



1571 Venetian and Spanish fleet defeats Ottoman Turks at the Battle of Lepanto

1600

Cretan chain-mail armour from the 16th century

capture Mystrás

occupy Athens

1460 Turks

1522 The Knights of St John forced to cede Rhodes to the Ottomans



Shipping Greek merchants traded througbout the Ottoman Empire. By 1800 there were merchant colonies in Constantinople and as far afield as London and Odessa. This 19th-century embroidery shous the Turkish influence on Greek decorative arts



The massive fortifications eventually succumbed to Turkish artillery.

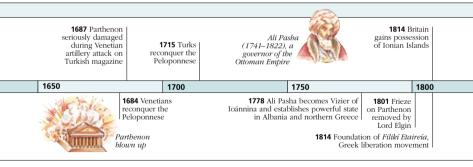
The Knights supported Turkish rebel, Prince Cem.

WHERE TO SEE VENETIAN AND OTTOMAN ARCHITECTURE

The Ionian Islands are particularly rich in buildings dating from the Venetian occupation. The old town of Corfu (see pp 74-7) is dominated by its two Venetian fortresses. The citadel in Zákvnthos (b90) is also Venetian. Crete has a number of Venetian buildings: the old port of Irákleio (pp268-9) and some of the back streets of Chaniá (bb252-3) convey an overwhelming feeling of Venice. Irákleio's fort withstood the Great Siege of 1648-69. Some Ottoman-era houses survive on Thásos (b131). Several mosques and other Ottoman buildings, including a library and hammam (baths), can be seen in Rhodes old town (bb182-91).



Dinner at a Greek House in 1801 Nearly four centuries of Ottoman rule profoundly affected Greek culture, ethnic composition and patterns of everyday life. Greek cuisine incorporates Turkish dishes still found thoughout the old Ottoman Empire.



The Making of Modern Greece



Flag with the symbols of the , Filikí Etaireía

The Greek War of Independence marked the overthrow of the Ottomans and the start of the "Great Idea" an ambitious project to bring all Greek people under one flag (Enosis) The plans for expansion were initially successful, and during the 19th century the Greeks succeeded in doubling their national territory and reasserting Greek sovereignty over many of the islands. However,

an attempt to take the city of Constantinople by force after World War I ended in disaster in 1922 millions of Greeks were expelled from Smyrna in Turkish Anatolia, ending thousands of years of Greek presence in Asia

Massacre at Chios

bis detail of Delacroix's shocking painting Scènes de Massacres de Scio shows the events of 1822, when Turks took savage revenge for an earlier killing of Muslims.



Weapons were family heirlooms or donated by philhellenes.



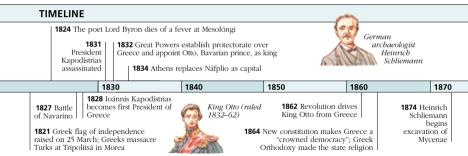
Declaration of the Constitution in Athens Greece's Neo-Classical parliament building in Athens was the site of the Declaration of the Constitution in 1843. It was built as the Royal Palace for Greece's first monarch, King Otto, in the 1830s.

THE EMERGING GREEK STATE

Greece in 1832
Areas gained 1832–1923

Klephts (mountain brigands) were the basis of the Independence movement.





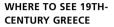


Life in Athens By 1836 urban Greeks still wore a mixture of Greek traditional and Western dress. The Ottoman legacy had not totally disappeared and is visible in the fez worn by men.

FLAG RAISING OF 1821 REVOLUTION

In 1821, the Greek secret society *Filikí Etaireía* was behind a revolt by Greek officers which led to anti-Turk uprisings throughout the Peloponnese. Tradition credits Archbishop Germanós of Pátra with raising the rebel flag near Kalávryta in the Peloponnese on

25 March. The struggle for independence had begun.



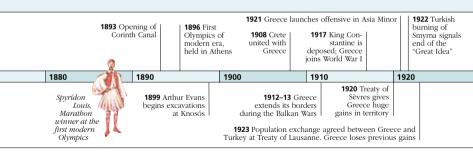
In Crete, Moní Arkadíou (see p260) is the site of mass suicide by freedom fighters in 1866; the tomb of Venizélos is at Akrotíri (p251). The harbour and surrounding buildings at Sýros (p220) are evidence of the importance of Greek seapower in the 19th century.



Corinth Canal This spectacular link between the Aegean and Ionian seas opened in 1893.



Elefthérios Venizélos This great Cretan politician and advocate of liberal democracy doubled Greek territory during the Balkan Wars (1912–13) and joined the Allies in World War I.

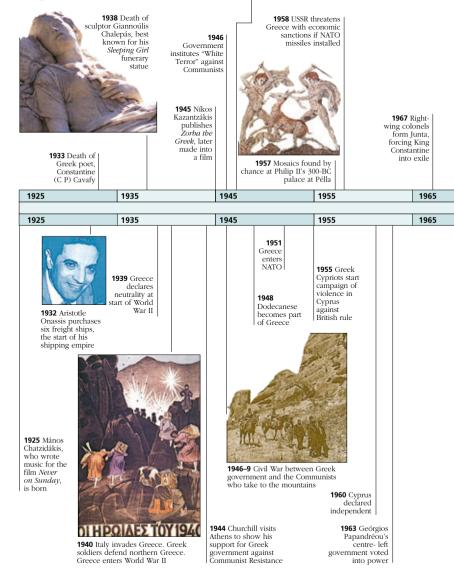


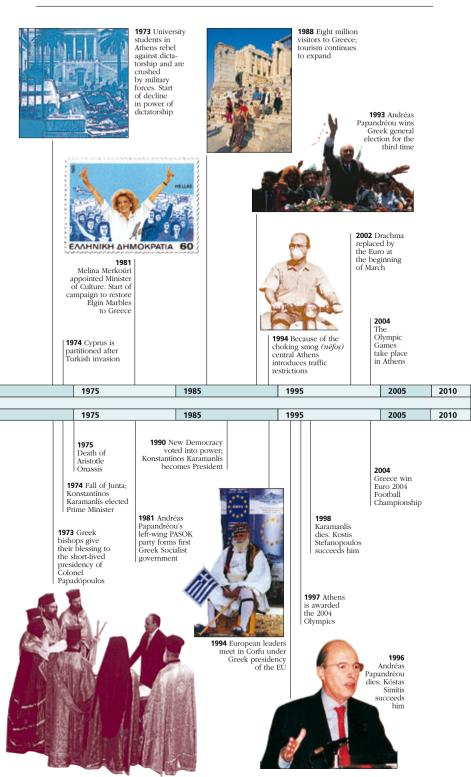
Twentieth-Century Greece

The years after the 1922 defeat by Turkey were terrible ones for Greek people. The influx of refugees contributed to the political instability of the interwar years. The dictatorship of Metaxás was followed by invasion in 1940, then Italian, German and Bulgarian occupation and, finally, the Civil War between 1946 and 1949, with its legacy of division. After experiencing the Cyprus problem of the 1950s and the military dictatorship of 1967 to 1974, Greece is now an established democracy and became a member of the European Economic and Monetary Union in 2000.



1947 Internationally acclaimed Greek artist, Giánnis Tsaroúchis, holds his first exhibition of set designs, in the Romvos Gallery, Athens





THE GREEK ISLANDS THROUGH THE YEAR

reek island life revolves around the seasons, and is punctuated by saints' days and colourful religious festivals, or *panigýria*. Easter is the most important Orthodox festival of the year, but there



May Day wreath

are lively pre-Lenten carnivals on as grapes, olives and corn, or some islands as well. The Greeks mix re-enact various victories for Greece piety and pleasure, with a great in its struggle for Independence.

SPRING

The Greek word for spring is ánoixi (the opening), and it heralds the beginning of the tourist season on the islands. After wintering in Athens or Rhodes hoteliers and

shopkeepers head for the smaller islands to open up. The islands in spring are at their most beautiful, carpeted with red poppies, camomile and wild cyclamen. Fruit trees are in blossom, fishing boats and houses are freshly painted and people are at their most welcoming. Orthodox Easter is the

main spring event, preceded in late February

or March with pre-Lenten carnivals. While northern island groups can be showery, by late April. Crete, the Dodecanese and east Aegean islands are usually warm and sunny.

enthusiasm for their celebrations, from the most important to the smallest village fair. There are also festivals that have ancient roots in pagan revels. Other festivals celebrate

harvests of local produce, such

MARCH

Apókries. or Carnival Sunday (first Sun before Lent). There are carnivals on many islands for three weeks leading up to this date, the culmination of pre-Lenten festivities Celebrations are exuberant at Agiásos on Lésvos and on Kárpathos, while a goat dance is performed on Skýros. Katharí Deftéra, or Clean Monday (seven Sundays before Easter). This marks the start of Lent. Houses are spring-cleaned and the unleavened bread lagána is baked. Clean Monday is also the day for a huge kite-flying contest that takes place in Chalkída on Evvoia.

CELEBRATING EASTER IN GREECE

Children in national dress, 25 March

Greek Orthodox Easter can fall up to three weeks either side of Western Easter. It is the most important religious festival in Greece, and Holy Week is a time for Greek families to reunite. It is also a good time to visit Greece, to see the processions and church services and to sample the Easter food. The ceremony and



Priests in robes at the Faster parade of icons

symbolism is a direct link with Greece's Byzantine past, as well as with earlier more primitive beliefs. The festivities reach a climax at midnight on Easter Saturday when, as priests intone "Christ is risen", fireworks explode to usher in a Sunday of feasting, music and dancing. The Sunday feasting on roast meat marks the end of the Lenten fast. and a belief in the renewal of life in spring. Particularly worthwhile visiting for the Holy Week processions and the Friday and

Saturday night services are Olympos on Kárpathos, Ydra, Pátmos and just about any village on Crete.



Christ's bier, decorated with flowers and containing His effigy, is carried in solemn procession through the streets at dusk on Good Friday.



Candle lighting takes place at the end of the Easter Saturday Mass. In pitch darkness, a single flame is used to light the candles held by worshippers.



workers' rally in Athens on Labour Day, 1 May

Independence Day and Evangelismós (25 Mar). A national holiday, with parades and dances nationwide to celebrate the 1821 revolt against the Ottoman Empire. The religious festival, one of the Orthodox church's most important marks the Archangel Gabriel's announcement to the Virgin Mary that she was to become the Holy Mother. Name day for Evángelos and Evangelía.

APRIL

Megáli Evdomáda.

Holy Week (Apr or May), including Kyriakí ton Vaïón (Palm Sunday), Megáli Pémpti (Maundy Thursday), Megáli Paraskeví (Good Friday),

Megálo Sávvato (Easter Saturday) and the most important date in the Orthodox calendar. Páscha (Easter Sunday). Agios Geórgios, St George's Day (23 Apr). A day for celebrating the patron saint of shepherds. This date traditionally marks the beginning of the grazing season in Greece.



Kite-flying competition in Chalkida, Evyoia

ΜΑΥ

Protomagiá, May Day or Labour Day (1 May), Traditionally, wreaths made with wild flowers and garlic are hung up to ward off evil. In major towns and cities, the day is marked by workers' demonstrations and rallies

> Agios Konstantínos kai Agía Eléni (21 Mav). A nationwide celebration for the saint and his mother the first Orthodox Byzantine rulers. Análipsi. Ascension (40 days after Easter, usually in May). An important Orthodox feast day, celebrated across the nation.



Easter dancing, for young and old alike, continues the outdoor festivities after the midday meal on Sunday.



Egg loaves, made of sweet plaited dough, contain eggs with shells dyed red to symbolize the blood of Christ. Red eggs are also traditionally given as presents on Easter Sunday.



Easter biscuits celebrate the end of Lent. Another Easter dish. mayerítsa soup, is made of lamb's innards and is eaten

Lamb roasting

is traditionally done in the open air on giant spits over charcoal. for lunch on Easter Sunday. The first retsina wine from last year's harvest is opened and for dessert there are sweet cinnamonflavoured pastries.



Harvesting barley in July, on the island of Folégandros

SUMMER

With islands parched and sizzling, the tourist season is now in full swing. Villagers with rooms to let meet backpackers from the ferries, and prices go up. The islands are sometimes cooled by the strong, blustery meltémi, a northerly

wind from the Aegean, which can blow up at any time to disrupt ferry schedules and delight windsurfers.

In June, the corn bread for religious is harvested and cherries, apricots

and peaches are at their best. In July herbs are gathered and dried, and figs begin to ripen. August sees the mass exodus from Athens to the islands, especially for the festival of the Assumption on 15 August. By late summer the first of the grapes have ripened, while temperatures soar.

ILINE

Pentikostí Pentecost or Whit Sunday (seven weeks after Orthodox Easter) An important Orthodox feast day. celebrated throughout Greece. Agíou Pnévmatos. Feast of the Holy Spirit, or Whit Monday (the following day). A national holiday Athens Festival (mid-lun to

mid-Sep). Athens, A cultural festival with modern and ancient theatre and music Klídonas (24 Jun) Chaniá. Crete (see bb244-5). A festival celebrating the custom of water-divining for a husband. An amusing song is sung while locals dance. Agios Ioánnis, St John's Day (24 Jun). On some islands bonfires are lit on the evening before. May wreaths are consigned to the flames and youngsters

jump over the fires. Agioi Apóstoloi Pétros kai Pávlos. Apostles Peter and Paul (29 Iun). There are festivals at dedicated churches, such as St Paul's Bay, Líndos, Rhodes (see p197).

festivals Agioi Apóstoloi. Holv Apostles (30 Jun). This time the celebrations are for anyone named after one of the 12 apostles.

JULY

Consecrated

Agios Nikódimos (14 Jul), Náxos town. A small folk festival and procession for the town's patron saint.



One of the many local church celebrations during summer, Pátmos



Festivities on Tinos for Koimisis tis Theotókou, 15 August

Agía Marína (17 Jul). This day is widely celebrated in rural areas, with feasts to honour this saint. She is revered as an important protector of crops and healer of snakebites. There are festivals throughout Crete and at the town of Agía Marína. Léros. Profitis Ilías, the Prophet Elijah (18-20 Jul). There are high-altitude celebrations in the Cyclades. Rhodes and on Evvoia at the mountain-top chapels dedicated to him. The chapels were built on former sites of Apollo temples.

Agíou Panteleïmonos

Festival (25–28 Iul). Tílos (see p177). Three days of song and dance at Moní Agíou Panteleïmonos, culminating in "Dance of the Koupa", or Cup, at Taxiárchis, Megálo Chorió. There are also celebrations at Moní Panachrántou, Andros (see p209). Simonídeia Festival (1-19 Aug), Kea. A celebration of the work of the island's famous lyric poet, Simonides (556-468 BC), with drama, exhibitions and dance. Réthymno Festival (Jul

and Aug), Réthymno, Crete. The event includes a wine festival and Renaissance fair.

AUGUST

lppokráteja. Hippocrates Cultural Festival (throughout Aug), Kos (see p170). Art exhibitions are combined with concerts and films, plus the ceremony of the Hippocratic Oath at the Asklepieion.

Dionysía Festival (first

week of Aug). Náxos town. A festival of folk dancing in traditional costume, with free food and plenty of wine. Metamórfosi, Transfiguration of Christ (6 Aug). An important day in the Orthodox calendar, celebrated throughout Greece. It is a fun dav in the Dodecanese. and particularly on the island of Chálki, where you may get pelted with eggs, flour. voghurt and souid ink. Koímisis tis Theotókou Assumption of the Virgin Mary (15 Aug). A national holiday, and the most impor-

tant festival in the Orthodox calendar after Easter. Following the long liturgy on the

AUTUMN

The wine-making months of September and October are still very warm in the Dodecanese. Crete and the Cyclades, although they can be showery further north. and the sea can be rough.



a pleasant heatwave when the first wine is ready to drink. The shooting season begins and hunters take to the hills in search of pigeon, partridge and other game. The main fishing season begins, with fish such as bream and red mullet appear-

The year's ing on restaurant first wine menus. By the end

of October many islanders are heading for Athens, packing the ferries and wishing each other

night of the 14th, the icon of the Madonna is paraded and kissed Then the celebrations proceed, and continue for days, providing an excellent opportunity to experience traditional music and spontaneous dance. There are spectacular celebrations at Ólympos on Kárpathos (see p203), with women wearing dazzling costumes and at Panagía Evangelístria on Tínos (see pp212-3).



Women in ceremonial costume, Kárpathos

Kaló Chimóna (good winter). But traditional island life goes on olives are harvested and strings of garlic, onions and tomatoes are hung up to dry for the winter: flocks of sheep are brought down from the mountains; and fishing nets are mended.

SEPTEMBER

Génnisis tis Theotókou birth of the Virgin Mary (8 Sep). An important feast day in the Orthodox church calendar. Also on this day. there is a re-enactment of the Battle of Spétses (1822) in the town's harbour (see p101), followed by a fireworks display and feast. Ypsosis tou Timíou Stavroú, Exaltation of the True Cross (14 Sep). Though in autumn. this is regarded as the last of Greece's summer festivals. The festivities are celebrated with fervour on Chálki.

Strings of tomatoes hanging out to dry in the autumn sunshine

OCTOBER

Agios Dimítrios (26 Oct) A popular and widely celebrated name day. It is also traditionally the day when the first wine of the year is ready to drink

Ochi Dav (28 Oct). A national holiday, with patriotic parades in the cities, and plenty of dancing. The day commemorates the famous reply by Greece's prime minister of the time. Metaxás. to Mussolini's 1940 call for Greek surrender: an emphatic no (óchi).


Greek veterans

on Ochi Dav

NOVEMBER

Ton Taxiarchón Michaíl kai Gavriíl, (8 Nov). Ceremonies at many monasteries named after Archangels Gabriel and Michael, such as at Panormítis, on Sýymi (see p179). This is an important name day throughout Greece. Eisódia tis Theotókou.

Presentation of the Virgin in the Temple (21 Nov). A religious feast day, and one of the most important for the Orthodox church. Name day for María, Máry.



Diving for the cross at Epiphany, 6 Jan

WINTER

Lashed by wild winds and high seas, the islands can be bleak in winter. Kafeneía are steamed up and full of men playing cards or backgammon. Women often embroider or crochet and cook warming stews and soups. Fishermen celebrate Agios Nikólaos, their patron saint. Almond biscuits eaten at and then Christmas and Faster preparations

get underway for Christmas. The 12-day holiday begins on Christmas Eve, when the wicked goblins. kallikántzaroi, are about causing mischief, until the Epiphany in the new year, when they are banished. Pigs are slaughtered for Christmas pork, and cakes representing the swaddling clothes of the infant Christ are made. The Greek Father Christmas comes on New Year's Day and special cakes, called vasilópita, are baked with coins inside to bring good luck to the finder.

DECEMBER

Agios Nikólaos (6 Dec). This is a celebration for the patron saint of sailors. Pani*gýyria* (religious ceremonies) are held at harbourside churches and decorated boats and icons are paraded on beaches


Agios Spyrídon

(12 Dec). Corfu (see pp74-9). A celebration for the patron saint of the island. with a parade of his relics

Christoúgenna Christmas (25 Dec) A national holiday Though less significant than Easter in Greece Christmas is still an important feast day. Sýnaxis tis Theotókou. meeting of the Virgin's entourage (26 Dec). A religious celebration nationwide and a national holiday. The next day (27 Dec) is a popular name day for Stéfanos and Stefanía commemorating the saint

JANUARY

Agios Stéfanos.



known as Protochroniá (1 Ian) A national holiday to celebrate this saint. The day combines with festivities for the arrival of

the new year. Gifts are exchanged and the new year greeting is Kalí Chroniá. Theofánia, or Epiphany (6 Jan). A national holiday and an important feast day throughout Greece. There

MAIN PUBLIC

These are the dates when museums and public sites are closed nationwide

Agios Vasíleios (1 Jan). Evangelismós (25 Mar). Protomagiá (1 May). Megáli Paraskeví (Good Friday). Páscha (Easter Sunday). Christoúgenna (25 Dec). Sýnaxis tis Theotókou (26 Dec)

are special ceremonies to bless the waters at coastal locations throughout many of the islands. A priest at the harbourside throws a crucifix into the water Young men then dive into the sea for the honour of retrieving the cross

FEBRUARY

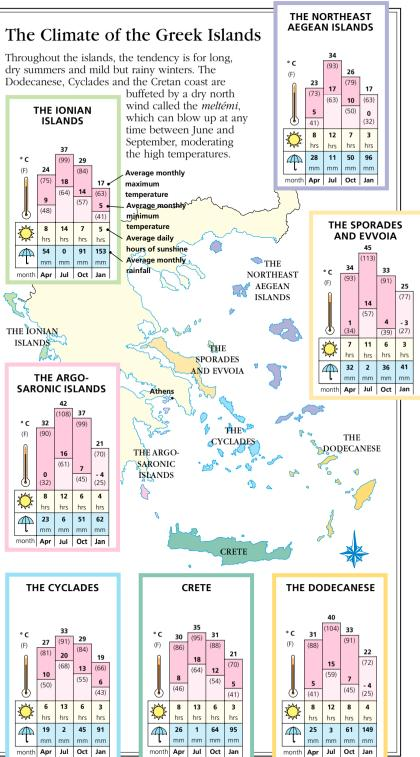
Ypapantí, Candlemas (2) Feb). An important Orthodox feast day throughout Greece. This festival celebrates the presentation of the infant Christ at the temple.



Priests in ceremonial robes at Ypapantí, 2 February

NAME DAYS

In the past, most Greeks did not celebrate their birthdays past the age of about 12. Instead they celebrated their name days, or *giortí*, the day of the saint after whom they were named at their baptism. Choice of names is very important in Greece, and children are usually named after their grandparents - though in recent years it has become fashionable to give children names from Greece's history and mythology. On St George's day or St Helen's day (21 May) the whole nation seems to celebrate, with visitors dropping in, bearing small gifts, and being given cakes and liqueurs in return. On a friend's name day you may be told Giortázo símera (I'm celebrating today) - the traditional reply is Chrónia pollá (many years). Today, most people also celebrate their birthdays, regardless of their age.





ANCIENT Greece



GODS, GODDESSES AND HEROES 54–55 The trojan war 56–57 Greek writers and philosophers 58–59 Temple architecture 60–61 Vases and vase painting 62–63

DIST HOUSE HOUSE

Gods, Goddesses and Heroes

The Greek myths that tell the stories of the gods. goddesses and heroes date back to the Bronze Age when they were told aloud by poets. They were first written down in the early 6th century BC and have lived on in Western literature. Myths were closely bound up with Greek religion and gave meaning to the unpredictable workings of the natural world. They tell the story of the creation and the "golden age" of gods and mortals, as well as the age of semimythical heroes, such as Theseus and Herakles, whose exploits were an inspiration to ordinary men. The gods and goddesses were affected by human desires and failings and were part of a divine family presided over by Zeus. He had many offspring, both legitimate and illegitimate, each with a mythical role.



Poseidon, one of Zeus's brothers, was given control of the seas. The trident is bis symbol of power, and be married the sea-goddess Amphitrite, to whom be was not entirely faithful. This statue is from the National Archaeological Museum in Atbens (see p286). father of the gods and ruled over them and all mortals from Mount Olympos.

Zous was the

Clymene, a nymph and daughter of Helios, was mother of Prometheus, creator of mankind.

Hera, sister and wife of Zeus, was famous for her jealousy.

Athena was born from Zeus's head in full armour.

Paris was asked to award the golden apple to the most beautiful goddess.

Paris's dog helped him herd cattle on Mount Ida where the prince grew up.

Dionysos, god of revelry and wine, was born from Zeus's thigb. In this 6th-century BC cup, painted by Exekias, be reclines in a sbip whose mast bas become a vine.

A DIVINE DISPUTE

This vase painting shows the gods on Mount Ida, near Troy. Hera, Athena and Aphrodite, quarrelling over who was the most beautiful, were brought by Hermes to hear the judgment of a young herdsman, the Trojan prince, Paris. In choosing Aphrodite, he was rewarded with the love of Helen, the most beautiful woman in the world. Paris abducted her from her husband Menelaos, King of Sparta, and thus the Trojan War began (*see pp56–7*).



Hades and Persephone were king and queen of the Underworld (land of the dead). Persephone was abducted from her mother Demeter, goddess of the harvest, by Hades. She was then only permitted to return to her mother for three months each year.

Eris was the goddess

Artemis, the chaste goddess of the bunt, was the daughter of Zeus and sister of Apollo. She can be identified by her bow and arrows, bounds and group of nymphs with whom she lived in the forests. Artemis was also the goddess of childbirth.

Happiness, here personified by two goddesses, waits with gold laurel leaves to garland the winner. Wreaths were the prizes in Greek athletic and musical contests.

> Helios, the sun god, drove his four-horse chariot (the sun) daily across the sky.

THE LABOURS OF HERAKLES

Herakles (Hercules to the Romans) was the greatest of the Greek heroes, and the son of Zeus and Alkmene, a mortal woman. With superhuman strength he achieved success, and immortality, against seemingly impossible odds in the "Twelve Labours" set by Eurystheus, King of Mycenae. For his first task he killed the Nemean lion, and wore its hide ever after.



Killing the Lernaean hydra was the second labour of Herakles. The many beads of this venomous monster, raised by Hera, grew back as soon as they were chopped off. As in all bis tasks, Herakles was belped by Athena.

The huge boar that ravaged Mount Erymantbus was captured next. Herakles brought it back alive to King Eurystheus who was so terrified that be bid in a storage jar.





Aphrodite, the goddess of love, was born from the sea. Here she has her son Eros (Cupid) with her.

Apollo, son of Zeus and brother of Artemis, was god of bealing, plague and also music. Here be is depicted bolding a lyre. He was also famous for bis dazzling beauty.

Destroying the Stymfalían birds was the sixth labour. Herakles rid Lake Stymfalía of these man-eating birds, which had brass beaks, by stoning them with a sling, having first frightened them off with a pair of bronze castanets.

The Trojan War



Ajax carrying the body of the dead Achilles

The story of the Trojan War, first narrated in the *Iliad*, Homer's 8thcentury BC epic poem, tells how the Greeks sought to avenge the capture of Helen, wife of Menelaos, King of Sparta, by the Trojan prince, Paris. The Roman writer Virgil takes up the story in the *Aeneid*, where he tells of the sack of Troy and

the founding of Rome. Recent archaeological evidence of the remains of a city identified with ancient Troy in modern Turkey suggests that the myth may have a basis in fact. Many of the ancient sites in the Peloponnese, such as Mycenae and Pylos, are thought to be the cities of some of the heroes of the Trojan War.

GATHERING OF THE HEROES

When Paris (see p54) carries Helen back to Troy, her husband King Menelaos summons an army of Greek kings and heroes to avenge this crime. His brother, King Agamemnon of Mycenae, leads the force; its ranks include young Achilles, destined to die at Troy.

At Aulis their departure is delayed by a contrary wind. Only the sacrifice to Artemis of Iphigeneia, the youngest of Agamemnon's daughters, allows the fleet to depart.

FIGHTING AT TROY

The Iliad opens with the Greek army outside Troy, maintaining a siege that has already been in progress for nine years. Tired of fighting, yet still hoping for a decisive victory, the Greek camp is torn apart by the fury of Achilles over Agamemnon's removal of his slave girl Briseis. The hero takes to his tent and refuses adamantly to fight.

Deprived of their greatest warrior, the Greeks are driven back by the Trojans. In desperation, Patroklos persuades his friend Achilles to let him

borrow his armour. Achilles agrees and Patroklos leads the Myrmidons, Achilles' troops, into battle. The tide is turned, but Patroklos is killed in the fighting by Hector, son of King Priam of

Troy, who mistakes him for Achilles. Filled with remorse at the news of his friend's death, Achilles returns to battle, finds Hector, and kills him in revenge.



King Priam begging Achilles for the body of his son



Achilles binding up the battle wounds of his friend Patroklos

PATROKLOS AVENGED


Refusing Hector's dying wish to allow his body to be ransomed, Achilles instead hitches it up to his chariot by the ankles and drags it round the walls of Troy, then takes it back to the Greek camp. In contrast, Patroklos is given the most elaborate funeral possible with a huge pyre, sacrifices of animals and Trojan prisoners and funeral games. Still unsatisfied, for 12 days

Achilles drags the corpse of Hector around Patroklos's funeral mound until the gods are forced to intervene over his callous behaviour.

PRIAM VISITS ACHILLES

On the instructions of Zeus, Priam sets off for the Greek camp holding a ransom for the body of his dead son. With the help of the god Hermes he reaches Achilles' tent undetected. Entering, he pleads with Achilles to think of his own father and to show mercy. Achilles relents and allows Hector to be taken back to Trov for a funeral and burial.

Although the Greek heroes were greater than mortals, they were portrayed as fallible beings with human emotions who had to face universal moral dilemmas.



Greeks and Trojans, in bronze armour, locked in combat

ACHILLES KILLS THE AMAZON QUEEN

Penthesileia was the Queen of the Amazons, a tribe of warlike women reputed to cut off their right breasts to make it easier to wield their weapons. They come to the support of the Trojans. In the battle. Achilles finds himself face to face with Penthesileia and deals her a fatal blow One version of the story has it that as their eves meet at the moment of her death. they fall in love. The Greek idea of love and death would be explored 2.000 vears later by the psvchologists Jung and Freud.



Achilles killing the Amazon Queen Penthesileia in battle

THE WOODEN HORSE OF TROY

As was foretold, Achilles (*see p83*) is killed at Troy by an arrow in his heel from Paris's bow. With this weakening of their military strength, the Greeks resort to guile.

Before sailing away they build a great wooden horse, in which they conceal some of their best fighters. The rumour is put out that this is a gift to the goddess Athena and that if the horse enters Troy, the city can never be taken. After some doubts, but swayed by supernatural omens, the Trojans drag the horse inside the walls. That night, the Greeks sail back, the soldiers creep out of the horse and Troy is put to the torch. Priam, with many others, is murdered. Among



An early image of the Horse of Troy, from a 7th-century BC clay vase

the Trojan survivors is Aeneas who escapes to Italy and founds the race of Romans: a second Troy. The next part of the story (the *Odyssey*) tells of the heroes' adventures on their way home (*see b*87).

DEATH OF AGAMEMNON

Klytemnestra, the wife of Agamemnon, had ruled Mycenae in the ten years that he had been away fighting in Troy. She was accompanied by Aigisthos, her lover. Intent on vengeance for the death of her daughter Iphigeneia, Klytemnestra receives her husband with a triumphal welcome and then brutally murders him, with the help of Aigisthos. Agamemnon's fate was a result of a curse laid on his father. Atreus. which was finally explated by the murder of both Klytemnestra and Aigisthos by her son Orestes and daughter Elektra. In these myths, the will of the gods both shapes and overrides that of heroes and mortals.

GREEK MYTHS IN WESTERN ART

From the Renaissance onwards, the Greek myths have been a powerful inspiration for artists and sculptors. Kings and queens have had themselves portraved as gods and goddesses with their symbolic attributes of love or war. Myths have also been an inspiration for artists to paint the nude or Classically draped figure. This was true of the 19th-century artist Lord Leighton, whose depiction of the human body reflects the Classical ideals of beauty. His tragic figure of Elektra is shown here.

Elektra mourning the death of her father Agamemnon at his tomb



Greek Writers and Philosophers



The literature of Greece began with long epic poems, accounts of war and adventure, which established the relationship of the ancient Greeks to their gods. The tragedy and comedy, history and philosophical dialogues of the 5th

Playwrights Aristophanes and Sophocles and 4th centuries BC became the basis of Western literary culture. Much of our knowledge of the Greek world is

derived from Greek literature. Pausanias's *Guide to Greece*, written in the Roman period and used by Roman tourists, is a key to the physical remains.



Hesiod with the nine Muses who inspired his poetry

EPIC POETRY

As far back as the 2nd millennium BC, before even the building of the Mycenaean palaces, poets were reciting the stories of the Greek heroes and gods. Passed on from generation to generation, these poems, called *rhapsodes*, were never written down but were changed and embellished by successive poets. The oral tradition culminated in the Iliad and Odyssey (see p87), composed around 700 BC. Both works are

traditionally ascribed to the same poet, Homer, of whose life nothing reliable is known. Hesiod, whose most famous poems include the *Theogony*, a history of the gods, and the *Works and Days*, on how to live an honest life, also lived around 700 BC. Unlike Homer, Hesiod is thought to have written down his poems, although there is no firm evidence available to support this theory.

PASSIONATE POETRY

For private occasions, and particularly to entertain guests at the cultivated drinking parties known as symposia, shorter poetic forms were developed. These poems were often full of passion, whether love or hatred, and could be personal or, often, highly political. Much of this poetry, by writers such as Archilochus. Alcaeus, Alcman. Hipponax and Sappho, survives Herodotus the historian only in quotations of the Persian Wars by later writers or on scraps of papyrus that have been preserved by chance from private libraries in Hellenistic and Roman Egypt. Through these fragments we can gain glimpses

of the life of a very competitive elite. Since symposia were an almost exclusively male domain there is a strong element of misogyny in much of this poetry. In contrast, the fragments of poems discovered by the poet Sappho, who lived on the island of Lésvos, are exceptional for showing a woman competing in a literary area in the maledominated society of ancient Greece, and for describing with great intensity her passions for other women.

HISTORY

Until the 5th century BC little Greek literature was composed in prose – even early philosophy was in verse. In the latter part of the 5th century, a new tradition of lengthy prose histories, looking at recent or current events, was established with Herodotus's account of the great war between Greece and Persia (490–479 BC). Herodotus put the clash between Greeks and Persians into a context, and included

an ethnographic account of the vast Persian Empire. He attempted to record objectively what people said about the past.

Thucydides took a narrower view in his account of the long years of the Peloponnesian war

between Athens and Sparta (431–404 BC). He concentrated on the political history, and his aim was to work out the "truth" that lay behind the events of the war. The methods of Thucydides were adopted by

later writers of Greek history, though few could match his acute insight into human nature.

An unusual vase painting of a symposion for women only



The orator Demosthenes in a Staffordshire figurine of 1790

ORATORY

Public argument was basic to Greek political life even in the Archaic period. In the later part of the 5th century BC, the techniques of persuasive speech began to be studied in their own right. From that time on some orators began to publish their speeches. In particular. this included those wishing to advertise their skills in composing speeches for the law courts, such as Lysias and Demosthenes. The texts that survive give insights into both Athenian politics and the seamier side of Athenian private life. The verbal attacks on Philip of Macedon by Demosthenes, the 4thcentury BC Athenian politician, became models for Roman politicians seeking to defeat their opponents. With the 18th-century European revival of interest in Classical times. Demosthenes again became a political role model.

DRAMA

Almost all the surviving tragedies come from the hands of the three great 5thcentury BC Athenians: Aeschylus, Sophocles and Euripides. The latter two playwrights developed an interest in individual psychology (as in Euripides' *Medea*). While 5th-century comedy is full of direct references to contemporary life and dirty jokes, the "new" comedy developed in the 4th century BC is essentially situation comedy employing character types.



Vase painting of two costumed actors from around 370 BC

GREEK PHILOSOPHERS

Plato saw "the

seat of ideas"

of pleasure.

in heaven

The Athenian Socrates was recognized in the late 5th century BC as a moral arbiter. He wrote nothing himself but we know of his views through the "Socratic dialogues", written by his pupil, Plato, examining the concepts of justice, virtue and courage. Plato set up his academy in the suburbs of Athens. His pupil, Aristotle, founded the Lyceum, to teach subjects from biology to ethics, and helped to turn Athens into one of the first university cities. In 1508–11 Raphael painted this vision of Athens in the Vatican.

Aristotle, author of the Ethics, had a genius for scientific observation.

Euclid laid

geometry

in around

the rules of

Epicurus advocate dit

Socrates taught by debating his ideas.

Diogenes, the Cynic, lived like a beggar.

59

Temple Architecture

Temples were the most important public buildings in ancient Greece, largely because religion was a central part of everyday life. Often placed in prominent positions, temples were also statements about political and divine power. The earliest temples, in the 8th century BC, were built of wood and sun-dried bricks. Many of their features were copied in marble buildings from the 6th century BC onwards.



The cella, or inner sanctum, housed the cult statue.

This drawing is of an idealized Doric temple, showing how it was built and used.

The pediment, triangular in shape, often held sculpture.

Pheidias, sculptor of the Parthenon, at work

The cult statue was of the god or goddess to whom the temple was dedicated.

A ramp led up to the temple entrance.

The stepped platform was

built on a stone foundation

Fluting on the columns was carved in situ, guided by that on the top and bottom drums.

14444444A

The column drums were initially carved with bosses for lifting them into place.

TIMELINE OF TE	477-390 Athenii Apollo, Delos (st 522 Temple of Hera, Sámos (Ionic; <i>see p15</i> 6)	an Temple of	Acropolis Nike (Ion (Doric), F	Temples of the , Athens: Athena ic), Parthenon trechtheion we pp288–90) Detail of the Parthenon	pediment
700 BC	600 BC 90 Temple of Aphaia, Aígir (Doric; <i>see pp</i> 98-9	Tem A Acro	th century BC ple of Lindian Ithena, Líndos polis, Rhodes see pp196–7)	Great Gods, Samothráki (Doric; see pp132-3)	300 BC

The gable ends of the roof

were surmounted by statues, known as *akroteria*, in this case of a Nike or "Winged Victory". Almost no upper portions of Greek temples survive.

> The roof was supported on wooden beams and covered in rows of terracotta tiles, each ending in an upright antefix.

anne

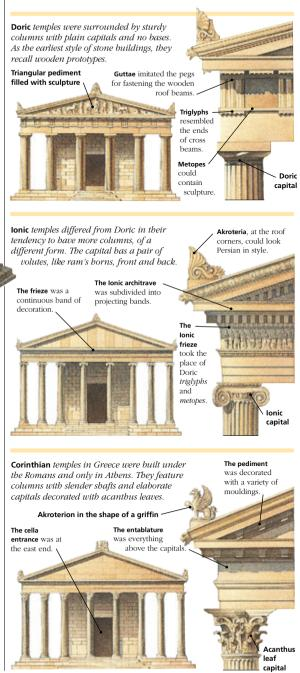
Stone blocks were smoothly fitted together and held by metal clamps and dowels: no mortar was used in the temple's construction.

The ground plan was derived from the megaron of the Mycenaean house: a rectangular hall with a front porch supported by columns.

Caryatids, or figures of women, were used instead of columns in the Erechtheion at Athens' Acropolis. In Athens' Agora (see p287). tritons (halffish, halfhuman creatures) were used.

THE DEVELOPMENT OF TEMPLE ARCHITECTURE

Greek temple architecture is divided into three styles, which evolved chronologically, and are most easily distinguished by the column capitals.



Vases and Vase Painting



Donkey

cun

The history of Greek vase painting continued without a break from 1000 BC to Hellenistic times. The main centre of production was Athens, which was so successful that by the early 6th century BC it was sending its high-quality blackand red-figure wares to every part of the Greek world. The Athenian potters' quarter

of Kerameikós, in the west of the city, can still be visited today. Beautiful works of art in their own right, the painted vases are the closest we can get to the vanished wall paintings with which ancient Greeks

decorated their houses. Although vases could break during everyday use (for which they were intended), a huge number still survive intact or in reassembled pieces.

The naked woman holding a *kylix* is probably a flute girl or prostitute.

The white-ground lekythos was



This 6th-century BC blackfigure vase shows pots being used in an everyday situation. The vases depicted are hydriai. It was the women's task to fill them with water from springs or public fountains.



developed in the 5th century BC as an oil flask for grave offerings. They were usually decorated with funeral scenes, and this one, by the Achilles Painter, shows a woman placing flowers at a grave.

THE SYMPOSION

These episodes of mostly male feasting and drinking were also occasions for playing the game of *kottabos*. On the exterior of this 5th-century BC *kylix* are depictions of men holding cups, ready to flick out the dregs at a target.

THE DEVELOPMENT OF PAINTING STYLES

Vase painting reached its peak in 6th- and 5th-century BC Athens. In the potter's workshop, a fired vase would be passed to a painter to be decorated. Archaeologists have been able to identify the varying styles of many individual painters of both black-figure and red-figure ware.

The body of the dead man is carried on a bier by mourners. The geometric design is a prototype of the later "Greek key" pattern.

Chariots and warriors form the funeral procession.

Geometric style characterizes the earliest Greek vases, from around 1000 to 700 BC, in which the decoration is in bands of figures and geometric patterns. This 8th-century BC vase, placed on a grave as a marker, is over 1 m (3 ft) bigh and depicts the bier and fineral rites of a dead man. Eye cups were given an almost magical power by the painted eyes. The pointed base suggests that they were passed around during feasting.

This kylix is being held by one handle by another woman feaster, ready to flick out the dregs at a *kottabos* target. The rhyton, such as this one in the shape of a ram's bead, was a drinking vessel for watereddown wine. The scene of the symposion around the rim indicates when it would have been used.

This drinker holds aloft a branch of a vine, symbolic of Dionysos's presence at the party.

Striped cushions made reclining more comfortable.

 The drinking horn shape was copied in the pottery *rbyton*.

Black-figure style was first used in Atbens around 630 BC. The figures were painted in black liquid clay on to the iron-rich clay of the vase which turned orange when fired. This vase is signed by the potter and painter Exekias.

Red-figure style was introduced in c.530 BC. The figures were left in the colour of the clay, silhouetted against a black glaze. Here a woman pours from an oinochoe (wine-jug).

VASE SHAPES

Almost all Greek vases were made to be used; their shapes are closely related to their intended uses. Athenian potters had about 20 different forms to choose from. Below are some of the most commonly made shapes and their uses.

The amphora was a twobandled vessel used to store wine, olive oil and foods preserved in liquid such as olives. It also beld dried foods.

This krater with curled bandles or "volutes" is a wide-mouthed vase in which the Greeks mixed water with their wine before drinking it.

The hydria was used to carry water from the fountain. Of the three bandles, one was vertical for bolding and pouring, two borizontal for lifting.

The lekythos could vary in beight from 3 cm (1 in) to nearly 1 m (3 ft). It was used to bold oil both in the bome and as a funerary gift to the dead.



The oinochoe, the standard wine jug, had a round or trefoil mouth

for pouring, and just one handle.

The kylix, a two-bandled drinking cup, was one shape that could take interior decoration. 63





THE GREEK Islands Area by Area



THE GREEK ISLANDS AT A GLANCE 66-67 The Ionian Islands 68-91 The Argo-Saronic Islands 92-103 The Sporades and Evvoia 104-123 The Northeast Aegean Islands 124-157 The Dodecanese 158-203 The Cyclades 204-243 Crete 244-281 A Short Stay in Athens 282-295

The Greek Islands at a Glance

The Greek islands range in size from tiny uninhabited rocks to the substantial islands of Crete and Evvoia. Over the centuries, the sea has brought settlers and invaders and provided the inhabitants with their way of life; it now attracts millions of visitors. Each island has developed its own character through a mix of landscape, climate and cultural heritage. As well as the scattered historical sites, there is enough remote, rugged terrain to satisfy the most



discerning walker and, of course, the variety of beaches is extraordinary.

Corfu

The most visited of the Ionians, Corfu (see pp72–83) is a green, fertile island. Corfu town, its capital, contains a maze of narrow streets overlooked by two Venetian fortresses.



Skópelos

The capital of this rugged island (see pp112–13), Skópelos town, spills down from the billtop kástro to the sea.

Athons

KEY

The Ionian Islands pp68–91
The Argo-Saronic Islands pp92–103
The Sporades and Evvoia pp104–23
The Northeast Aegean Islands pp124–157
The Dodecanese pp158–203
The Cyclades pp204–43
Crete pp244–81



Aígina

Home to the spectacular and well-preserved ancient Temple of Aphaia, Aígina (see pp96–9) has a rich history due to its proximity to Athens.

Crete

The largest Greek island, Crete (see pp244–81) encompasses bistoric cities, ancient Minoan palaces, such as Knosós, and dramatic landscapes, including the Samaria Gorge (rigbt).





Delos

This tiny island (see pp218–19) is scattered with the ruins of an important ancient city. From its beginnings as a centre for the worship of Apollo in 1000 BC until its sacking in the 1st century AD, Delos was a thriving cultural and religious centre.

Chíos

The Byzantine monastery of Néa Moni in the centre of the island (see pp146–53) contains beautiful mosaics, which survived a severe earthquake in 1881. The mastic villages in the south of the island prospered from the wealth generated by the medieval trade in mastic gum.

Pátmos

The "boly island" of Pátmos (see pp162–5) is where St John the Divine wrote the book of Revelation. Pilgrims still visit the Monastery of St John, a fortified complex of churches and courtyards.




cilometres

0 miles

100

50

Rhodes Rbodes town is dominated by its walled medieval citadel founded by the crusading Knights of St John. The island bas many fine beaches and, inland, some unspoilt villages and remote monasteries (see pp180–97).





THE IONIAN ISLANDS

CORFU · PAXOS · LEFKADA · ITHACA · KEFALLONIA · ZAKYNTHOS

be Ionian Islands are the greenest and most fertile of all the island groups, characterized by olive groves and cypresses. Lying off the west coast of mainland Greece, these islands have been greatly influenced by Western Europe, in part because the Turks never managed to gain control here, except on the island of Lefkáda.

Famous as the homeland of Homer's Odvsseus, these islands were colonized by the Corinthians in the 8th century BC and flourished as a wealthy trading post. In the 5th century BC Corfu defeated Corinth and joined the Athenians, instigating the Peloponnesian War. The Archaeological Museum Ionians first became a holiday destination during the Roman era.

The islands were not politically

grouped together until Byzantine

times. They were later occupied by the

Venetians whose rule began in 1363

and lasted until 1797. After a brief

period of French rule the British took

over in 1814. The islands were finally

occupation can be seen throughout

the islands, especially in Corfu town

which contains a mixture of Italian,

Evidence of the various periods of

ceded to the Greek state in 1864.

French and British architecture.



Gorgon pediment in Corfu town's

Each island has its own distinct character. from tiny Paxós covered in olive groves, to rocky Ithaca, the rugged beauty of Kefallonia and mountainous Corfu. The group historically includes Kýthira, but in this guide it is included under the Argo-Saronic Islands due to easier transport connections.

The islands lie on a fault line, which runs south down Greece's west coast. and have been subjected to much earthquake damage. Kefalloniá and Zákynthos in particular suffered massive destruction in the summer of 1953.

Summers are hot and dry but for the rest of the year the islands have a mild climate; the above-average rainfall supports the lush greenery. There is a huge variety of beaches throughout the Ionians, from resorts providing lively nightlife to quieter stretches, virtually untouched by tourism.



Watching from the shade as a ship comes into Sámi town, Kefalloniá

 \lhd The islet of Vlachérna with its small convent, reached by a short causeway from Corfu island

Exploring the Ionian Islands

The widely scattered Ionian islands are Othonoi not particularly well connected with each Samothráki other, though most are easily reached from the mainland. Corfu is the best base for the northern islands and Kefalloniá for the Palaiolastrítsa southern islands. There are few archaeological remains and museums tend to concentrate on folklore, culture and historical European links. Today's Europeans come mostly for beach holidays. The main islands are large enough to cater for those who like bars and discos, as well as those who prefer a quieter stay, in a family resort or simply in a small fishing village. Traditional Greek life does exist here, inland on the larger islands and on islands such as Meganísi off Lefkáda, or Mathráki, Othonoí and Erikoúsa off northern Corfu.

Vátos Pélekas Corfu Agios Matthaios Lefkimmi Kávos

Ereikoussa

Sidári

Pantobrátor

Kassiópi

Gáio

Antíbaxos

Kalámi

Ypsos

Gouviá

ISLANDS AT A GLANCE

*Corfu pp*72–83 Ithaca *pp*86–7 Kefalloniá *pp*88–9 Lefkáda *p*85 Paxós *p*84 Zákynthos *pp*90–91



SEE ALSO

- Where to Stay pp302-4
- Where to Eat pp330-1
- Travel Information pp366–9

Looking down on Plateía Dimarcheíou in Corfu town with the Town Hall on the left



A typical house by the roadside in Stavrós village on Ithaca

KEY

- Motorway
— Main road
— Minor road
Scenic route
High-season, direct ferry route
▲ Summit

0 kilometres	25	
0 miles		25





LOCATOR MAP

GETTING AROUND

Aside from Paxós, all the main Ionians can be reached by air, Préveza airport serving Lefkáda which is also connected to the mainland by a road bridge. A sea plane service runs between Corfu and Pátra and there are plans to introduce flights to Kefallonia and Ithaca by 2007. Larger ferries often travel via the mainland but smaller boats offer direct connections between the islands. Islands often have several ports so check specific destinations. Buses in the capitals provide services radiating out round the islands. Car and bike hire is widespread but road standards vary considerably, as do local road maps.



An islander working on his boat in Gáïos harbour on Paxós



Holiday apartments at Fiskárdo on Kefalloniá

Corfu Κέοκυοα



Corfu is a green island offering the diverse attractions of secluded coves, stretches of wild coast, bands of coast given over totally to resorts and traditional hill-villages. In 229 BC it became a colonv of the Roman Empire, remaining so until AD 337. Byzantine rule then began, intermittently broken by the Goths, the Normans and Angevin rule. Situated Detail from between Italy and the Greek mainland, its strategic

Corfu Town importance continued under Hall

Venetian rule (1386–1797). French rule (1807-14) saw the Greek language restored and the founding of the Ionian Academy, set up for the development of the arts. A period of British rule (1814-64)



was followed by unification with Greece.

Sidári

Unusual rock formations, produced by the effect of sea on sandstone, give the resort of Sidári its appeal. Legend has it that any couple swimming through the Canal d'Amour will stay together forever 6



Vátos

This traditional Greek hill-village is set above the fertile Ropa plain 🕖



Palaiokastrítsa

Three main coves cluster around a thickly wooded headland at Palaiokastrítsa. It is now one of the most popular spots on the island and is an ideal base for families, with watersports available and a friendly atmosphere 6

For hotels and restaurants in this region see pp302–4 and pp330–31

Korisíon Lagoon

This lake is a haven for wildlife and is separated from the Ionian Sea only by some beautiful beaches 8

Glvfáda

Ŧ

KEY

For key to map see back flap

0 kilometres	5
	-
0 miles	3

STAR SIGHTS

★ Corfu Town

Kassiópi The unspoilt bay at Kassiópi is overlooked by an attractive auavside lined with tavernas. shops and bars

• Kassiópi

4

Perítheia

Mount

:= Pantokráto

Potamós

Nisáki

8

Petália

Spartýlas

Pyraí

Ypsos

Dasiá

Gouviá

Avláki 🕋

Kouloúra

Kalámi

5

PTICHIA

CORFU TOWN

0 🔤 🗄 🚍



Mount Pantokrátor This is the highest

boint on Corfu and offers excellent views over the island and on a clear day, as far as Italy

Kalámi Made famous by the author Lawrence Durrell. this remains an attractive coastal village 2



🚯 100.000. 🏊 3 km (2 miles) S of Corfu town. 📥 Xenofóntos Stratigoú, Corfu town. Corfu town (26610 37637/8. eotcorfu@otenet.gr). 🐼 Cultural festival at Ano Korakiána: 1–15 Aug: festival at Benítses: 17 July



★ Corfu Town Corfu town is a delightful blend of European influences. The Liston, focus of café life, was built during the brief French rule. It overlooks the Esplanade that dates to Venetian rule in the town

Achilleion Palace The Empress Elizabeth of Austria built this palace





Street-by-Street: Corfu Old Town O

Πόλη της Κέρκυρας

The 21st century has not spoiled Corfu town, and it continues to be a delightful blend of European influences. The Venetians ruled here for over four centuries, and elegant Italianate buildings, with balconies and shutters, can be seen above French-style colonnades. British

rule left a wealth of monuments, public buildings, and also the cricket pitch, which is part of the Esplanade, or Spianáda (see pp 76-7). This large park, still a venue for cricket matches, is a focus for both locals and tourists, with park games and good walks. On its eastern side is the Old Fortress (see p78) standing guard over the town, a reminder that Corfu was never conquered by the Turks.

The Mitrópoli was built in 1577, ¹ and became Corfu's Orthodox cathedral in 1841. It is dedicated to St Theodora, whose remains are housed here along with some impressive gold icons.

STAR SIGHTS

- ★ Palace of St Michael and St George
- ★ The Liston
- ★ Agios Spyrídon



New Fortress (see p78)



View of the Old Fortress from Corfu old town

Town Hall (see p76)

The Paper / Money Museum

has a collection of Greek notes and tells Corfu's history through its changes of currency. There is also a display on modern bank-note production (*see* p77)

★ Agios Spyrídon

The red-domed belfry of this church is the tallest on Corfu. It was built in 1589 and dedicated to the island's patron saint, whose sarcophagus is just to the right of the altar (see p76).

For hotels and restaurants in this region see pp302-4 and pp330-31

Archaeological Museum (see pp78–9) The Corfu Reading Society

and was modelled on the Reading Society of Geneva. It

in modern Greece

Bvzantine

museum

(see p77)

is housed in this building. The

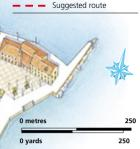
is the oldest cultural institution

society was founded in 1836

VISITORS' CHECKLIST

 30,000. 2 2 km (1 mile)
 SW. 2 Aramiou (around Corfu town), Platela Theotóki (suburbs of Corfu town & nearby towns).
 26610 37637/8.
 daily: New Fortress.
 Mon Repos 1.5 km (1 mile) S, Myrtiótissa 10 km (6 miles) W,
 Yosos 11 km (7 miles) NW.







The Cricket Ground was once a Venetian firing range. It was developed by the British, and local teams play here regularly. ★ Palace of St Michael and St George Built by the British between 1819 and 1824, the palace later became the residence of the Greek royal family. Today

it houses the Museum of

Asiatic Art (see p77).

Old Fortress (see p78)

★ The Liston This elegant parade of cafés was built as a copy of the Rue de Rivoli in Paris. It is the place to sit and relax while sipping Corfu's most expensive coffee (see p76).



in the maze of alleys. On Nikifórou

the old town there are several

elegant arcaded sections. Built by

the French, they are now home to

Theotóki, the southern boundary of

Exploring Corfu Town

In midsummer the narrow streets of Corfu's old town may be packed with visitors, but there are always quiet places to be found down alleyways and shady cobbled squares. The Corfiot housewives string washing across the streets from their balconies and, below, silversmiths and



Corfu town by horse and tran

Agios Spyrídon

Agiou Spyridonos. Tel 26610 33059. , dailv

The distinctive red-domed tower of Agios Spyrídon guides the visitor to this church, the holiest place on the island. Inside, in a silver casket, is the mummified body of the revered saint, after whom many Corfiot men are named.

Spyridon himself was not from Corfu but from Cyprus. where he was raised as a shepherd. Later he entered the church and rose to the rank of bishop. He is believed to have performed many miracles before his death in AD 350. and others since - not least in

date back to French and British rule 1716 when he is said to have helped drive the Turks from the island after a six-week siege. His body was smuggled from Constantinople just before the Turkish occupation of 1453. It was only by chance that it came to Corfu. where the present church was built in 1589 to house his coffin.

The church is also worth seeing for the immense amount of silverware brought by the constant stream of pilgrims. On four occasions each year (Palm Sunday, Easter Saturday, 11 August and the first Sunday in November) the saint's remains are carried aloft through the streets.

🔹 Esplanade

This mixture of park and town square is one of the reasons Corfu town remains such an attractive place Known as the Esplanade, or Spianáda, it offers relief from the packed streets in summer. either on a park bench or in one of the elegant cafés lining the square on The Liston. overlooking the cricket pitch.

The Liston was designed by a Frenchman. Mathieu de Lesseps who built it in 1807 The name Liston comes from the Venetian practice of having a "List" of noble families in the Libro d'Oro or Golden Book only those on this list were allowed to promenade here.

There are a number of monuments in and around the Esplanade. Near the fountain is the Enosis Monument: the word énosis means unification and this celebrates the 1864 union of the Ionian Islands with the rest of Greece, when British rule came to an end. The marble monument has carvings of the symbols of each of the Ionian Islands. A statue of loánnis

Kapodístrias, modern Greece's first president in 1827 and a native of Corfu. stands at the end of the street that flanks the Esplanade and bears



Agios Spyrídon, seen down one of the many small shopping alleyways

For hotels and restaurants in this region see pp302–4 and pp330–31



A game of cricket on the pitch by the Esplanade

his name. He was assassinated in Náfplio in the Peloponnese in 1831 by two Cretans whose uncle he had imprisoned.

Facing this is the Maitland Rotunda (1816), a memorial to Sir Thomas Maitland, who became Britain's first Lord High Commissioner to Corfu after the island became a British Protectorate in 1814, though neither he nor his policies were much liked.

Palace of St Michael and St George

Plateía Spianáda, Tel 26610 30443. Tue-Sun. main public hols. The Palace of St Michael and St George was built by the British between 1819 and 1824 from Maltese limestone. It served as the residence of Sir Thomas Maitland, the High Commissioner, and as such is the oldest official building in Greece. When the British left Corfu in 1864 the palace was used for a short time by the Greek royal family but it was later abandoned and left to fall into disrepair.

The palace was carefully renovated in the 1950s by Sir Charles Peake, British Ambassador to Greece, and now houses the traffic police, a library and some government offices. Conferences and exhibitions are also held in the palace from time to time.

The Palace of St Michael and St George also houses the **Museum of Asiatic Art**. The core of the museum's collection is the 10,000 items that were collected by a Corfiot diplomat, Grigórios Mános (1850–1929), during his travels overseas. He

offered his vast collection to the state on condition that he could retire and become curator of the museum. Unfortunately he died before he could realize his ambition. The exhibits include statues, screens, armour, silk and ceramics from China, Japan, India and other Asiatic countries.

In front of the building is a statue of **Sir Frederick Adam**, the British High Commissioner to Corfu from 1824– 31. He built the Mon Repos Villa (*see p79*), to the south of town

and was also respon-

sible for popularizing the west coast resort of Palaiokastrítsa *(see p81)*, one of his favourite spots on the island.

Statue of Sir Frederick Adam

🗃 Byzantine Museum

Prosfórou 30 & Arseníou. Tel 26610 38313. 📉 8:30am–2:30pm Tue–Sun. 🖱 main public hols. 🐻 The Byzantine Museum opened in 1984 and is housed in the renovated church of Panagía Antivouniótissa, which provided some of the exhibits. The museum contains about 90 icons dating back to the 15th century. It also has work by artists from the Cretan School. Many of these artists worked and lived on Corfu as it was a convenient stopping-off point on the journey between Crete and Venice from the 13th to the 17th centuries during the period of Venetian rule.

🗃 Paper Money Museum

lonikí Trápeza. Plateía Iróon Kypriakoú Agóna, **Tel** 26610 41552. 🚺 Tue, Thu. 💽 main nublic hols This complete collection of Greek bank notes traces the wav in which the island's currency has altered as Corfu's society and rulers changed. The first bank note on the island was issued in British pounds, while later notes show the German and Italian currency of the war years. Another intriguing display shows

the process of producing a note from the artistic design to engraving and printing.



Maitland Rotunda situated in the Esplanade



The Old Fortress towering above the sea on the eastern side of Corfu town

Old Fortress

-Tel 26610 48310. Apr-Oct: 8am-7pm daily. main public hols. except Sun. 👢 limited. The ruined Old Fortress, or Palaió Froúrio, stands on a promontory believed to have been fortified since at least the 7th or 8th century AD; archaeological digs are still underway The Old Fortress itself was constructed by the Venetians between 1550 and 1559. The very top of the fortress gives magnificent views of the town and along the island's east coast. Lower down is the church of St George, a British garrison church built in 1840. The fortress is also a venue for summer sound and light shows, preceded by a truly Terpsichorean delight of Ionian folk dancing displays.

A New Fortress

Plateia Solomoú. **Tel** 26610 27370. Apr-Oct: daily. The Venetians began building the New Fortress, or Néo Froúrio, in 1576 to further strengthen the town's defences. It was not completed until 1589, 30 years after the Old Fortress, hence their respective names. The fortress is used by the Greek navy as a training base, while the surrounding moat is the setting for the town's market.

Mitrópoli

Mitropóleos. **Tel** 26610 39409.

The Greek Orthodox church of the Panagía Spiliótissa, or Virgin Mary of the Cave, was built in 1577. It became Corfu's cathedral in 1841, when the nave was extended. It is



The 17th-century Catholic cathedral Agios lákovos in Plateía Dimarcheíou

For hotels and restaurants in this region see pp302–4 and pp320–31

dedicated to St Theodora, a former Byzantine empress whose remains were brought to Corfu at the same time as those of St Spyrídon. Her body is in a silver coffin near the altar.

🐨 Plateía Dimarcheíou

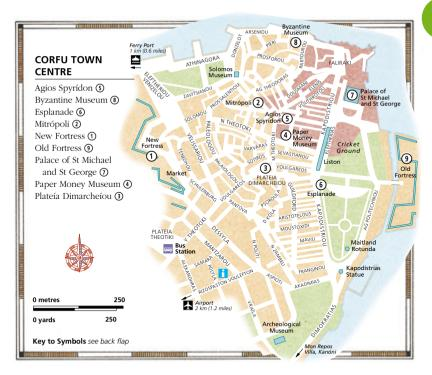
Town Hall Tel 26610 40402. 🔵 daily. 💽 main public hols. 💋 長 Agios lákovos 门 daily. Within this elegant square stands the Town Hall. It is a grand Venetian building. which began life in 1663 as a single-storey loggia or meeting place for the nobility. It was then converted into the San Giacomo Theatre in 1720 which made it the first modern theatre in Greece. The British added the second floor in 1903 when it became the Town Hall

Adjacent to it is the Catholic cathedral **Agios lákovos**, also known by its Italian name of San Giacomo. Built in 1588 and consecrated in 1633, it was badly damaged by bombing in 1943 with only the bell tower surviving intact. Services are held every day, with three Masses on Sundays.

👔 Archaeological Museum

Vraila 1. **Tel** 26610 30680. Juni main public hols. The Archaeological Museum is situated a pleasant stroll south from the centre of town, along the seafront. The museum's collection is not large but a visit is worthwhile to see the centrepiece, the stunning Gorgon frieze.

The frieze, dating from the 6th century BC, originally formed part of the west pediment of the Temple of Artemis near Mon Repos Villa. The layout ensures that the





The Gorgon frieze in Corfu town's Archaeological Museum

frieze, a massive 17 m (56 ft) long, is not seen until the final room. The museum also displays other finds from the Temple of Artemis and the excavations at Mon Repos Villa.

Environs

Garítsa Bay sweeps south of Corfu town, with the suburb of Anemómilos visible on the promontory. Here, in the street named after it, is the 11th-century church of **Agion lásonos kai Sosipátrou** (saints Jason and Sossipater). These disciples of St Paul brought Christianity to Corfu in the 1st century AD. Inside are faded wall paintings, including an 11th-century fresco.

South of Anemómilos is **Mon Repos Villa**. It was built in 1824 by Sir Frederick Adam, the second High Commissioner of the Ionian state, as a present for his wife, and was later passed to the Greek royal family. The remains of the **Temple of Artemis** lie nearby. Opposite the villa are the 5thcentury ruins of **Agia Kerkýra**, the church of the old city.


An hour's walk or a short bus ride south of Corfu town is **Kanóni**, with the islands of

Vlachérna and Pontikonísi

just off the coast. Vlachérna, with its tiny white convent, is a famous landmark and can be reached by a causeway. In summer boats go to Pontikonísi, or Mouse Island, said to be Odysseus's ship turned to stone by Poseidon. This caused Odysseus to be shipwrecked on Phaeacia, the island often identified with Corfu in Homer's *Odyssey*.

🎛 Mon Repos Villa

Tel 26610 20980. O April–Oct: Tue–Sun (gardens open daily). 🖉 🎸



The church of Agion lásonos kai Sosipátrou

Around Northern Corfu

Northern Corfu, in particular the northeast coast, is emphatically holiday Corfu, with a string of resorts along the main coastal road. These include popular spots such as Kassiópi and Sidári, though there are also quieter villages like Kalámi. In the northwest is one of Corfu's prettiest areas, Palaiokastrítsa, a jigsaw of bays and beaches. Inland stands Mount Pantokrátor, a reminder that there is also a rugged interior to explore.



View looking southwards over the beach at Kalámi Bay

Kalámi 🛛

26 km (16 miles) NE of Corfu town.

Kalámi village has retained its charm despite its popularity with visitors. A handful of tavernas line its sand and shingle beach, while behind them cypress trees and olive groves climb up to the lower slopes of Mount Pantokrátor. The hills of Albania are a little over 2 km (1 mile) across Kalámi Bay.

Kalámi's obvious appeal attracted the author Lawrence Durrell to the village in 1939. Only during the day in high season, when visitors from holiday resorts throng his "peaceful fishing village", might Durrell fail to recognize the place. In the evenings and outside the months of July and August, normality returns.

Mount Pantokrátor **3** μρος Παντοκράτωρ

29 km (18 miles) N of Corfu town.

Mount Pantokrátor, whose name means "the Almighty", dominates the northeast bulge of Corfu. It rises so steeply that its peak, at 906 m (2.972 ft). is less than 3 km (2 miles) from the beach resorts of Nisáki and Mparmpáti. The easiest approach is from the north, where a rough road goes all the way to the small monastery at the top. The mountain has great appeal to naturalists as well as walkers. but exploring its slopes is not something to be undertaken lightly as Corfu's weather can change suddenly. However, the reward is a view to Albania and Epirus in the east, of Corfu town to the south, and even west to Italy when weather conditions are clear.

Kassiópi 4 Κασσιόπη

37 km (23 miles) N of Corfu town. 🚯 600. 🚃 😭 Avláki 2 km (1 mile) S.


Kassiópi has developed into one of Corfu's busiest holiday centres without losing either its charm or character. It is set around a harbour that lies between two wooded headlands. Although there is plenty of nightlife to attract younger holiday-makers, there are no high-rise hotels to spoil the setting. The heart of the town is at its harbour, with tavernas and souvenir shops overlooking fishing boats moored alongside motor boats from the many watersports schools.

In the 1st century AD the Emperor Nero is said to have visited a Temple of Jupiter, which was situated on the western side of the harbour, where the church of **Kassio**pitissa now stands. The ruins of a 13th-century castle are a short walk further west.



Fishing boats moored in Kassiópi harbour, east of the castle ruins

For hotels and restaurants in this region see pp302–4 and pp330–31



Caretaker monk at Moní Theotókou, Palaiokastrítsa

Sidári
Sidári

One of Corfu's first settlements, the village of Sidári has pre-Neolithic remains dating back to about 7000 BC. Today it is a bustling holiday centre with the twin attractions of sandy beaches and unusual rock formations. Erosion of the sandstone has created a number of caves and tunnels, the most famous being a channel between two rocks known as the Canal d'Amour (see p72).

Palaiokastrítsa 6 Παλαιοκαστρίτσα

26 km (16 miles) NW of Corfu town.

Palaiokastrítsa is one of Corfu's most popular spots. Three main coves cluster around a wooded headland, dividing into numerous other beaches which are popular with families because swimming is safe. Watersports are available as well as boat trips out to see the nearby grottoes. Until the early 19th century the place was noted for its beauty but access was difficult. The British High Commissioner, Sir Frederick Adam (see p77), loved to picnic here but did not like the awkward journey from Corfu town, so he had a road built between the two.

On the main headland stands **Moní Theotókou**, which dates from the 17th century, although the first monastery stood here in 1228. The church's ceiling features a fine carving of the *Tree of Life*.

Views from the monastery include **Angelókastro**, the ruined 13th-century fortress of Michail Angelos Komninós II, the Byzantine despot of Epirus. Situated above the cliffs west of Palaiokastrítsa, the fortress was never taken and in 1571 it sheltered locals from another failed Turkish attempt to conquer Corfu. The remains include a hilltop chapel and some hermit cells and caves.

Outlying Islands

Corfu has three offshore islands. **Mathráki** offers the simplest Greek island life, with two villages and only a few rooms to rent. **Ereikoússa** is the most popular island, largely because of its glorious sandy beaches. **Othonoí** is the largest island and has the best facilities but lacks the finer beaches.

WRITERS AND ARTISTS IN CORFU

The poet Dionýsios Solomós lived on Corfu from 1828 until his death in 1857. He is best known for his poem Hymn to Freedom, part of which was adopted as the national anthem after Independence. Other writers have also found inspiration on Corfu, including the British poet and artist Edward Lear, who visited the island in the 19th century, and the Durrell brothers, who both wrote about Corfu. Gerald described his idyllic 1930s childhood in *My Family and Other Animals*, while Lawrence produced *Prospero's Cell* in 1945. He wrote this while staying in Kalámi, where he was visited by Henry Miller, whose 1941 book *The Colossus of Maroussi* is one of the most accurate and endearing books about Greece.



A view from the Benítses road near Gastoúri, by Edward Lear

Around Southern Corfu

Less mountainous but more varied than the north, southern Corfu encompasses Benítses' wild nightlife and the shy wildlife of the Korisíon Lagoon. Much of Corfu's produce grows in the fertile Rópa Plain north of Vátos. To the south lies Myrtiótissa, once described as the world's most beautiful beach. Bus services are good but to explore off the beaten track you will need your own car.



View inland over the freshwater Korisíon Lagoon

Vátos 🖸 Βάτος

24 km (15 miles) W of Corfu town. 480.
24 km (1 mile) S, Ermones 2 km (1 mile) W.

In the hillside village of Vátos, the whitewashed houses with flower-bedecked balconies offer a traditional image of Greece. Vátos has two tavernas and a handful of shops and has mostly remained untainted by the impact of tourism. From the village, a steep climb leads up the mountainside to the top of Agios Geórgios (392 m; 1,286 ft). Below lies the fertile Rópa Plain and a beach at Ermones.

Environs

The glorious beach at Myrtiótissa, 2 km (1 mile) south of Vátos, is named after the 14th-century monastery behind it dedicated to Panagía Myrtiótissa (Our Lady of the Myrtles). The beach is a long golden sweep of sand backed with cypress and olive trees. Lawrence Durrell was fond of the area and, in his book *Prospero's Cell*, referred to Myrtiótissa as "perhaps the loveliest beach in the world".

South of Vátos lies **Pélekas**, another picturesque and unspoilt hillside village. Its traditional houses tumble down wooded slopes to the small and secluded beach below. Above this is the **Kaiser's Throne**, the hilltop from which Kaiser Wilhelm II of Germany loved to watch the sunset while staying at the Achílleion Palace.

Korisíon Lagoon **8** Λίμνη Κορισσίων

42 km (26 miles) S of Corfu town. Gardíki 1 km (0.5 mile) N.

The Korision Lagoon is a 5-km (3-mile) stretch of water, separated from the sea by some of the most beautiful dunes and beaches on Corfu. The lake remains a haven for wildlife, despite the Greek love of hunting. At the water's edge are a variety of waders such as sandpipers and avocets, egrets and ibis. Flowers include sea daffodils and Jersey orchids.

Almost 2 km (1 mile) north lies **Gardíki Castle**, built in the 13th century by Michaíl Angelos Komninós II (*see p81*), with the ruined towers and outer castle walls still standing. The site is also known for a find of Paleolithic remains, now removed.

Benítses **9** Μπενίτσες

14 km (9 miles) S of Corfu town.

Benítses has become the archetypal package holiday resort. Its appeal is to young people, and not to those seeking peace and quiet or a real flavour of Greece.

The beaches offer every conceivable watersport, and at the height of the season are extremely busy. The nightlife is also very lively: the bars and discos close about the same time as the local fishermen return from their night at sea.

There are few sights of interest in Benítses other than the remains of a Roman bathhouse near the harbour square.



A whitewashed house in the attractive village of Vátos

8 2

Achilleion Palace **Φ** Αχίλλειον

19 km (12 miles) SW of Corfu town. Tel 26610 56210. Palace & gardens C daily.

A popular day trip from any of Corfu's resorts is to the Achilleion Palace. It was built in 1890–91 by the Italian architect Raphael Carita for the Empress Elizabeth of Austria (1837–98), formerly Elizabeth of Bavaria. She used it as a personal retreat from the problems she was enduring at the Hapsburg court. Her health was poor and her husband. Emperor Franz Josef, notoriously unfaithful. After the assassination of the Empress Elizabeth by an Italian anarchist in 1898, the palace lay empty for nearly a decade until it was bought by Kaiser Wilhelm II in 1907 The Achilleion is famous as the set used for the casino in the James Bond film For Your Eyes Only.

The Gardens

The lush green gardens below the palace are terraced on a slope which drops 150 m

(490 ft) to the coast road. The views along the rugged coast both north and south are spectacular. In the grounds

THE LEGEND OF ACHILLES

Shortly after his birth, Achilles was immersed in the River Styx by his mother Thetis. This left him invulnerable apart from the heel where she had held him. Achilles' destiny lay at Troy (*see pp56–7*), Helen, the wife of King Menelaos of Sparta, was held by Paris at Troy where Menelaos and his allies laid siege. As the Greeks' mightiest warrior, it was Achilles who killed the Trojan hero Hector. However, he did not live to see Troy fall, since he was struck in the heel by a fatal arrow from Paris's bow.



Achilles victoriously dragging the body of Hector around the walls of Troy



The outer entrance to the Achilleion's gardens

the walls are draped with colourful bougainvillea and a profusion of palm trees. The gardens are also dotted with numerous statues, especially of Achilles, who was the empress's hero, after whom the palace is named. One moving

A 19th-century painting of Elizabeth of Bavaria by Franz Xavier

y painting of Bavaria Xavier biological constraints of the second tragic suicide of her second

bronze of the

Dving Achilles is

son, the Archduke Rudolph, at Mayerling. Another impressive statue of the hero Achilles is the massive 15-m (49-ft) high, cast-iron figure, which was commissioned by Kaiser Wilhelm II.

The Palace

There have been numerous attempts to describe the Achilleion's architectural style, ranging from Neo-Classical to Teutonic, although Lawrence Durrell was more forthright, and declared it "a monstrous building". The empress was not particularly pleased with the finished building, but her fondness for Corfu made her decide to stav.

The palace does however contain a number of interesting artifacts. Inside, some original furniture is on display and on

> the walls there are some fine paintings of Achilles, echoing the bronze and stone gardens. Another exhibit is the strange saddle-seat that was used by Kaiser Wilhelm II whenever he was writing at his desk.

> Visitors requiring a pick-me-up after touring the palace can try the Vasilákis Tastery, opposite the entrance, and sample this local distiller's many products, which include a number of Corfiot wines, ouzo and the speciality kumquat liqueur.



Local fishing boats moored at the eastern end of the harbour at Gáïos

Paxós Παξοί

A. 2,700. ▲ Gáïos, Lákka. ➡ Gáïos.
 ▲ Gáïos (26620 32222). ▲
 Mogonísi 3 km (2 miles) SE of Gáïos.

Paxos is green and wooded, with a few farming and fishing villages. The thick groves of olive trees are still a major part of the island's economy. In mythology, Poseidon created Paxós for his mistress, and its small size has saved it from the turbulent history of its larger neighbours. Paxós became part of the Greek state along with the other Ionians in 1864.

Gaios

Gáïos is a lively, if small-scale, holiday town with two harbours: the main port where ferries dock and, a short walk away, the small harbour, lined with 19th-century houses with Venetian-style shutters and balconies. At the waterfront stands Pyropolitís, a statue of Constantínos Kanáris, hero in the Greek Revolution (*see pp42–3*). The grandest house was once residence of the British High Commissioner of Corfu. Behind it are narrow old streets, bars and tavernas.

Around the Island

One main road goes from the south to the north of the island. There are few cars and the best way to get about is by bicycle or moped. Many pleasant tracks lead through woods to high cliffs or se-

cluded coves. At the end of a deep, almost circular inlet on Paxós's northern coast lies the town of **Lákka**. This pretty

coastal town is backed by olive groves and pine-covered hills. Lákka is popular with daytrippers from Corfu, but at night it returns to being a quiet fishing village, with a few rooms to rent and only a scattering of restaurants and cafés.

To the east is the small village of **Pórto Longós**, which is the most attractive of the island's settlements. It has a pebble beach, a handful of houses, a few shops, and tavernas whose tables stand at the water's edge. Pórto Longós is a peaceful place where the arrival of the boat bringing fruit and vegetables every few days is a major event. Paths from the village lead through olive groves to several quiet coves, good for swimming.

Outlying Islands

Around 100 people live on **Antipaxos**, south of Paxós, and mostly in Agrapidiá, although there are a few hamlets inland. The island is unusual in that olive trees are easily outnumbered by

vines, which produce Antípaxos's potent and good-quality wine. There is little tourism and no accommodation isos available, although the sandy beaches

do fill up in summer with visitors from Paxós. Offshore from Gáïos lie the two islets of Panagiá and Agios Nikólaos.

Statue of Pyropolitis on

the waterfront in Gáïos



View overlooking Lákka to the south

For hotels and restaurants in this region see pp302-4 and pp330-31



Houses on a hillside near Kalamítsi

Lefkáda Λευκάδα

🚯 25.000. 🔤 Nydrí. Vasilikí. 🔜 Dimitroú Golémi, Lefkáda town. Lefkáda town (26450 29379). I efkáda town: daily.

Lefkada offers variety, from mountain villages to beach resorts. It has had a turbulent history, typical of the Ionian Islands, since the Corinthians took control of the island



0 miles

For key to map see back flap

Lefkada Town

The town has suffered repeated earthquakes, but there are interesting back streets and views of the beautiful ruins of the 14th-century Sánta Mávra fortress Situated on the mainland opposite, the fortress is connected to Lefkáda by a causeway. The main square. Plateía Agíou after the 17th-century church with its rare metal bell towers. Nearby, the Phonograph

Museum houses a private collection of records and old

phonographs. The small Folk Museum has local costumes and old photographs of island life Above the town Moni Faneroménis was founded in the 17th century, though the present buildings date from the 19th century. Its icon of the Panagía is also 19th century.

iai Phonograph Museum

Konstantínou Kalkáni 10 daily. main public hols.

Folk Museum Theódoro Strátou. Tel 26450 33443. Call for opening times. main public hols.

Around the Island

The best way to see the island is to hire a moped or bike. although bus services operate from Lefkáda town. Agios Nikítas is a traditional

A bell at Moní small resort with a har-Faneroménis bour and beach. To the

south. Kalamítsi is a typical Lefkáda mountain village. In the south, the main hill-village is Agios Pétros. still a rural community despite the nearby resort of Vasilikí, a windsurfer's paradise. Nydrí is the main resort on the east coast, with splendid views of the offshore islands.

Outlying Islands

Meganísi has retained its rural lifestyle. Most boats from Nydrí stop at Vathý, the main port, whose harbour has chapels on each side and several tavernas. Uphill, the small village of Katoméri has the island's only hotel.



Sailing boats off the white-sand beach at Vasiliki



The pebble beach of Pólis Bay on the northwest coast of Ithaca

Ithaca Ιθάκη

A,000. Wathý. Wathý. Wathý (26740 33733). Construints Pólis Bay 20 km (12 miles) NW of Vathý.

Small and rugged, Ithaca is famous, according to Homer's epic



For key to map see back flap

the *Odyssey*, as the home of Odysseus. Finds on Ithaca date back as far as 4000–3000 BC, and by Mycenaean times it had developed into the capital of a kingdom that included its larger neighbour, Kefalloniá.

Vathy

The capital, also known as Ithaca town, is an attractive port, its brown-roofed houses huddled around an indented bay. The surrounding hills were the site for the first settlement, but the harbour itself was settled in the medieval period,



and Vathý became the capital in the 17th century. Destroyed by an earthquake in 1953, it was reconstructed and declared a traditional settlement, which requires all new buildings to match existing styles.

The **Archaeological Museum** contains a collection mainly of vases and votives from the Mycenaean period. In the church of **Taxiárchis** is a 17th-century icon of Christ, believed to have been painted by El Greco *(see p268).*

Archaeological Museum
Behind OTE office. Tel 26740
32200. Tue–Sun. main
public hols.

Around the Island

With just one main town, high hills, a few pebble beaches and little development, Ithaca is a pleasant island to explore. A twice-daily bus (four in season) links Vathý to villages in the north and there are some taxis.

Stavrós, the largest village in northern Ithaca, has only 300 inhabitants but is a thriving hill community and market centre. Nearby Pólis Bay is thought to have been the old port of ancient Ithaca, and site of an important cave sanctuary to the Nymphs. Odysseus' Palace may have stood above Stavrós on the hill known as Pilikáta. To find it ask for directions at the one-room Archaeological Museum, whose curator gives guided tours in several languages. Among the varied local finds is a piece of a terracotta mask from Pólis cave bearing the inscription "Dedicated to Odysseus".

Archaeological Museum
 Stavrós. Tel 26740 23955.
 variable.
 Mon, main public hols.



The red-domed roof of a church in Stavrós

For hotels and restaurants in this region see pp302–4 and pp330–31

The Legend of Odysseus' Return to Ithaca

Odysseus, the king of Ithaca, had been unwilling to leave his wife Penelope and infant son Telemachos and join Agamemnon's expedition against Troy (see pp56-7). But once there his skills as warrior and speaker, and his cunning, ensured he played a vital role. However, his journey home was fraught with such perils as the monstrous one-eved Cyclops, the witch Circe, and the seductive Calvoso. His blinding



Odysseus' homecoming is depicted in this 15th-century painting attributed to Coracelli. Odysseus had been washed ashore on Phaeacia (Corfu), where King Alkinoös took pity and ferried him back to Ithaca



Penelope wove a shroud for Odysseus' father Laertes. sbown in this 1920 illustration by A F Gorguet. She refused to remarry until the sbroud was finished: each night she would unpick the day's weaving.

of the Cyclops angered the god Poseidon who ensured that, despite the goddess Athena's support. Odysseus lost all his companions, before the kindly Phaeacians brought him home, ten years after he left Troy. On Ithaca, Odysseus found Penelope besieged by suitors. Disguising himself as a beggar, and aided by his loval swineherd Eumaios and his son, he killed them all and returned to his marriage bed and to power.






Argus, Odysseus' aged dog, recognized his master without prompting, a feat matched only by Odysseus' old nurse, Eurykleia. Immediately after their meeting Argus died.



Telemachos had challenged Penelope's suitors to string Odysseus' bow and thereby to win his mother's hand in marriage. The suitors all failed the test. Odysseus locked them in the palace hall, strung the bow, and revealed his identity before slaughtering them.

Kefalloniá

Archaeological finds date Kefalloniá's first inhabitants to about 50,000 BC. In Mycenaean times the island flourished and remained Greek until the 2nd century BC when it was captured by the Romans. It was squabbled over by many powers but from 1500 to 1700 it shared the Ionians' history of Venetian occupation. Kefalloniá's attractions range from busy beach resorts to Mount Aínos National Park, which surrounds the Ionians' highest peak.



A church tower in the countryside between Argostóli and Kástro

Argostoli

A big, busy town with lush surrounding countryside. Kefalloniá's capital is situated by a bay with narrow streets rising up the headland on which it stands. Its traditional appearance is deceptive as Argostóli was destroyed in the 1953 earthquake and rebuilt with donations from emigrants. The destruction and rebuilding is shown in a photographic collection at the Historical and Folk Museum. Other Agios Dimítrios .

exhibits range from rustic farming implements to traditional folk costumes.



The nearby **Archaeological Museum** includes finds from the Sanctuary of Pan, based at the Melissáni Cave-Lake and an impressive 3rd-century AD bronze head of a man found at Sámi. From the waterfront you can see the **Drápanos Bridge**, built during British rule in 1813.

间 Historical and Folk Museum

Around The Island

It takes time to travel around Kefalloniá, the largest of the Ionian Islands. Despite this, driving is rewarding, with some beautiful spots to discover. The island's liveliest places are **Lássi** and the south-coast resorts; elsewhere there are quiet villages and the scenery is stunning. A bus service links Argostóli with most parts of the island.

Capital of Kefalloniá until 1757, the whitewashed village of **Kástro** still flourishes outside the Byzantine fortress of Agios Geórgios. The Venetians renovated the fortress in 1504 but it was damaged by earthquakes in 1636 and 1637, and the 1953 earthquake finally ruined it. The large and overgrown interior is a haven for swallowtail butterflies.



For hotels and restaurants in this region see pp302-4 and pp330-31

two caves. Drogkaráti Cave, 3.5

km (2 miles) southwest and

the Melissáni Cave-Lake, 2 km

(1 mile) to the north. Drogka-

ráti drips with stalactites. It is

the size of a large



Visitors to the blue waters of the subterranean Melissáni Cave-Lake

damaged in 1953, but has been restored as a museum to house icons and frescoes made homeless by the earthquake. The new church houses the monastery's

holiest relic, supposedly the foot of the apostle Andrew.

There was once a sanctuary to Aenios Zeus at the summit of Mount Aínos. which is 1.630 m (5,350 ft) high. Wild horses live in the Mount Ainos National Park and the slopes of the mountain are covered with the native

fir tree. Abies cephalonica.

A road leads up towards the

mountain's summit, but soon becomes a very rough track.

On the east coast, Sámi has

ferry services to the Pelopon-

nese and Ithaca. Nearby are

Apostle Andrew from the Moní Agíou Andréa

channel leads to the enclosed section, where legend says that the nymph Melissáni drowned herself when she was spurned by Pan.

blue water A

Fiskárdo is Kefalloniá's prettiest village, undamaged by the 1953 earthquake. Its

VISITORS' CHECKLIST

🚯 31.000. 🏊 9 km (5.5 miles) S of Araostóli, 📥 Araostóli. Fiskárdo, Agía Efthimía, Sámi, Póros, Pessáda, 🔤 Ioánnou Metaxá, Argostóli, 🖬 Waterfront. Argostóli (26710 22248). 🖳 daily. Argostóli. 🐼 Panagía or Snake Festival at Markópoulo: 15 Aug: Wine Festival at Fragata: 1st Sat after 15 Aug.

pastel-painted 18th-century Venetian houses cluster by the harbour, which is a popular berth for vachts. It is also busy in the summer with daily ferry services and day trips from elsewhere on Kefalloniá. Despite the crowds and gift shops Fiskárdo retains its charm.

Asos is an unspoilt village on Kefalloniá's west coast. The surrounding hilly terrain is noted for its stone terracing, which once covered the island. On the peninsula across the isthmus from Asos is a ruined Venetian fortress, built in 1595, which has seen occupation by Venetians, and stavs by the French and Russians in the 19th century. Now Asos sees mostly day-trippers, as there is little accommodation in the village. South of Asos is Mýrtou Bay. a lovely cove with the most beautiful beach on the island.

Moni Agíou Andréa Peratáta village. Tel 26710 69700. daily. 🐼 museum only.



A view overlooking Asos in the northwest of the island



Zákynthos

Ζάκυνθος

Zákynthos was inhabited by Achaians until Athens took control in the 5th century BC. They were followed by a succession of rulers, including the Spartans, Macedonians, Romans and Byzantines. The Venetians ruled from 1484 until 1797 and Zákynthos finally joined the rest of Greece in 1864. An attractive and green island, there are mountain villages, monasteries, fertile plains and beautiful views to reward exploration.



Statue of the poet Solomós in the main square, Zákynthos town

Zákvnthos Town

Completely destroyed in the 1953 earthquake that hit the Ionian Islands, Zákvnthos town has now been rebuilt with efforts to recapture its former grace. The traditional arcaded streets run parallel to the waterfront, where fishing

boats arrive each morning to sell their catch. Further down the waterfront the ferry boats dock alongside grand Mediterranean cruise ships.

At the southern end of the harbour is the impressive church of Agios Dionýsios, the island's patron saint (1547-1622). The church. scale model of the pretown, an elegant city built by the Venetians. It also houses a breathtaking collection of icons and frescoes rescued from the island's destroyed churches and monasteries.

North of here is the Solomós Museum, which contains the tomb of the poet Dionýsios Solomós (1798–1857), author of the Greek national anthem The collection details lives of prominent Zákynthiot citizens.

A short walk north from the town centre Stráni hill offers good views, while the Venetian kástro, above the town, has even more impressive views of the mainland. The ruined walls contain remnants of several churches and an abundance of plants and wildlife.

Byzantine Museum Tel 26950 42714. Tue-Sun. main public hols. L
🗃 Solomós Museum
Tel 26950 48982. 🚺 daily.
main public hols.

Around the Island

Outside the main resorts there is little tourist development on Zákynthos. It is possible to drive around the island in a day as most of the roads are in good condition. Hiring a



For hotels and restaurants in this region see pp302–4 and pp330–31

LOGGERHEAD TURTLES

The Mediterranean green loggerhead turtle (*Caretta caretta*) has been migrating from Africa to Laganás Bay, its principal nesting site, for many thousands of years. These giant sea creatures can weigh up to 180 kg (400 lb). They lay their eggs in the sand, said to be the softest in Greece, at night. However, disco and hotel lights disorientate the turtles' navigation and few now nest successfully. Of the eggs that are eventually laid, many are destroyed by vehicles or by



the poles of beach umbrellas. The work of environmentalists has led to some protection for the turtles, with stretches of beach now off-limits, in an attempt to give the turtles a chance to at least stabilize their numbers.

car or a powerful motorbike is the best idea, though buses from Zákynthos town are frequent to resorts such as Alykés, Tsiliví and Laganás.

The growth of tourism on Zákynthos has been heavily concentrated in Laganás and its 14-km (9-mile) sweep of soft sand. This unrestricted development has decimated the population of loggerhead turtles that nests here - only an estimated 800 remain Efforts are now being made to protect the turtles and to ensure their future survival. Visitors may take trips out into the bay in glass-bottomed boats to see the turtles, and all sorts of turtle souvenirs fill the large number of trinket shops. An equally large

number of bars and discos ensure the nightlife here continues till dawn.

Head to the north coast for the busy beach resorts of **Tsiliví** and **Alykés**, the latter being especially good for windsurfing.

The 16th-century Moní tis Panagías tis Anafonítrias in the northwest has special appeal for locals as it was here the island's patron

saint, Dionýsios, spent the last years of his life as an abbot. During his time here, it is said that Dionýsios heard a murderer's confession; the murderer received the saint's **VISITORS' CHECKLIST**

30,000. ♣ 4 km (2 miles) S of Zákynthos town. ▲ Zákynthos town; Agios Nikólaos. ■ Zákynthos town. ▲ Tzouláti 2, Zákynthos town (26950 42064). ℤ Zákynthos town (26950 42064).

forgiveness, never knowing that his victim was the abbot's brother. When questioned by the authorities, Dionýsios denied seeing the man, which was the only lie he ever told. Dionýsios lived in a cell here which still stands and contains many of the saint's revered possessions. The three-aisled church and the tiny chapel alongside are rare in that they survived the 1953 earthquake. At the northernmost tip of the

At the northernmost tip of island are the



Coat of arms at Moní tis Panagías tis Anafonítrias

unusual **Blue Caves**, formed by the relentless action of the sea on the coastline. The principal cave, the Blue Grotto, lies directly underneath the lighthouse on Cape Skinári. It was discovered in 1897 and has become well known for its

stunningly blue and clear water. The caves can be visited by boat from the resort of Agios Nikólaos and the roundthe-island boat trips from the main resorts also stop here.



The Blue Caves of Zákynthos on the northern tip of the island



THE ARGO-SARONIC ISLANDS

SALAMINA · AIGINA · POROS · YDRA · SPETSES · KYTHIRA

Ithough still supporting fishing and farming communities, the Argo-Saronic Islands have succumbed to a degree of tourism. Many Athenians visit the islands at weekends, when the beaches can become very busy. Kýthira, off the tip of the Peloponnese, shares its history of Venetian and British rule with the Ionians, but is today administered with the Argo-Saronics.

Terracotta

ornament

The islands' location close to Athens has given them a rich history. Aígina was very prosperous in the 7th century BC as a maritime state that minted its own coins and built the magnificent temple of Aphaia. Salamína is famed as the site of the Battle of Salamis (480 BC), when the Greek fleet defeated the Persians. Wealth

gained from maritime trading also assured the Argo-Saronics' cultural and social development, seen today in the architectural beauty of Ydra and in the grand houses and public buildings of Aígina. Ydra and Spétses were important in the War of Independence (*see pp42–3*), both islands producing brave fighters, including the notorious Laskarína Bouboulína and Admiral Andréas Miaoúlis. Salamína and Aígina are so easy to reach from the capital that they are often thought of as island suburbs of Athens. Póros hardly seems like an island at all, divided from the Peloponnese by a narrow channel. However, despite modern colonization peaceful spots can still be found. Póros and Spétses are lush and green,

covered with pine forests and olive groves, in contrast to the other more barren and mountainous islands. Scenically, Kýthira's rugged coastline has more in common with the Ionians than the Argo-Saronics. The island's position on ancient shipping routes has led to some major finds, such as the bronze Youth of Antikýthira, now in the National Archaeological Museum (see p286).



The chapel of Agios Nikólaos on Aígina

Exploring the Argo-Saronic Islands

Close proximity to Athens makes the Argo-Saronic Islands suitable for short visits as well as longer stays. The islands have a lush landscape, with pine forests and crystal-clear waters in secluded bays. Aígina is an ideal base and, like the other islands, has picturesque ports with cobbled streets and Neo-Classical buildings. Packed with smart bars and shops, the cosmopolitan atmosphere of the Argo-Saronics is tempered by harbourside caïques selling vegetables and horsedrawn carriages driving along the seafront. Horse power is particularly evident in Póros, Ydra and Spétses where no cars are allowed. Kýthira remains a well-kept secret. This large island has beautiful villages and deserted beaches to explore.



The harbour in Algina town

ISLANDS AT A GLANCE

Aígina *pp96–9* Kýthira *pp102–3* Póros *p100* Salamína *p96* Spétses *p101* Ydra *pp100–101*

SEE ALSO

- Where to Stay pp304-6
- Where to Eat pp331-2
- Travel Information pp366-9

KEY

- Main road
- Scenic route
- --- High season, direct ferry route
- ▲ Summit



The rugged scenery of Palaióchora on Kýthira

0 kilometres

0 miles

10

20

Agia Paraskevi Agioi Anárgyroi

Portochéli

Spétses Town

Kósta 💍

Kranídi

Trikeri

Ermióni





LOCATOR MAP

GETTING AROUND

The Argo-Saronic Islands are well served by frequent ferries and hydrofoils departing from Kentrikó Limáni and Marína Zéas ports in Piraeus, Salamína can also be reached by regular commuter boats. Aígina, Spétses and Póros are all small enough to be explored using public transport, taxis or hired mopeds; Ydra is for walkers and sailors only. There are daily flights to Kýthira from Athens, and ferry and hydrofoil departures from the ports in Piraeus, or from Neápoli and Gýtheio on the Peloponnese.



Salamína Σαλαμίνα

M 23,000. Paloúkia & Selínia.
Salamína town. Thu at Salamína town, Sat at Aiánteio.

Salamína is the largest of the Saronic Gulf islands, and so close to Athens that most Greeks consider it part of the mainland The island is famed as the site of the decisive Battle of Salamis in 480 BC, when the Greeks defeated the Persians. The king of Persia, Xerxes, watched the humiliating sight of his cumbersome ships being destroyed in Salamis Bay, trapped by the faster triremes of a smaller Greek fleet under Themistokles The island today is a cheerful medley of holiday homes, immaculately whitewashed churches and cheap tavernas, although its east coast is lined with a string of marine scrapyards and naval bases.

The west coast capital of **Salamína town** is a charmless place, straddling an isthmus of flat land filled with vineyards. Both the town and the island are known as Koúlouri, nicknamed after a biscuit that resembles the island's shape.

East of Salamína town Agios Nikólaos has far more character, with 19thcentury mansions lining the quayside and small caïques off-loading their catch of fish. A road from Paloúkia meanders across the south of the island to the villages of Selínia, Aiánteio and Peristéria.

In the northwest of the Salamina, the 17th-century **Moní Faneroménis** looks across a narrow gulf to Ancient Eleusis on the Attic coast. The monastery was used during the War of Independence (*see pp42–3*) Fa as a hiding place for Greek freedom fighters. Its Rurantine church was creater

Shrine opposite Moní Faneroménis

as a hiding place for Greek freedom fighters. Its Byzantine church was restored by the Venetians, and has fine 18th-century frescoes vividly depicting the *Last Judgment*. Today nuns welcome visitors, and tend the gardens, home to a number of peacocks.



Fishing boats sailing into Aígina harbour

Aígina Αίγινα

12,400. A igina town.
 Leonárdou Ladá, Aigina town (22970 27777).

Only 20 km (12 miles) southwest of the port of Piraeus, Aígina has been inhabited for over 4,000 years, and has remained an important settlement throughout that time. According to Greek mythology, the island's name was changed from Oinóni to Aípina, who was the dauphter

[⊕] of the river god Asopós,

after Zeus installed her on the island as his mistress. By the 7th century

BC the second-largest Saronic island was the first place in Europe to mint its own silver coins, which became accepted currency throughout the Greekspeaking world. Plving

the Mediterranean and the Black Sea, the people of Afgina controlled most foreign trade in Greece. However, their legendary nautical skills and vast

wealth finally incurred the wrath of neighbouring Athens, who settled the long-term rivalry by conquering

the island in 456 BC. Afgina's most famous site is the wellpreserved **Temple of Aphaia** (see pp98–9), built in about 490 BC, prior to Athenian control. Later, the island declined during the centuries of alternating Turkish and Venetian rule and the constant plague of piracy. However, Aígina enjoyed fame again for a brief period in 1828 when Ioánnis Kapodístrias (1776– 1857) declared it the first capital of modern Greece.



The ruinous Venetian Pýrgos Markéllou in Aígina town

Aigina Town

This picturesque island town is home to many churches, including the pretty 19thcentury Agía Triáda, next to the fish market overlooking the harbour. At the quayside, horse-drawn carriages take visitors through narrow streets of Neo-Classical mansions to the Venetian tower Pýrgos Markéllou near the cathedral. Agios Nektários cathedral, inaugurated in 1994, is said to be the second-biggest Greek Orthodox church after Agía Sofía in Istanbul. Octopuses are hung out to dry at tavernas in the street leading to the fish market. To the north-





Agios Nektários cathedral in Aígina town

west, past shops selling pistachio nuts and earthenware jugs, are the remains of the 6th-century BC **Temple of Apollo**. The 6th-century Sphinx of Aígina, now in the **Aígina Museum**, was discovered here.

Aígina Museum Kolóna 8. Tel 22970 22637. Tue–Sun. main public hols. 🚱 🛃

Environs

North of Aígina town, in Livádi, a plaque marks the house where Níkos Kazantzákis wrote *Zorba the Greek (see p276).*

Around the Island

Aígina, at only 8 km (5 miles) across, is easy to explore by bicycle. Just off the main road east from Aígina town is the 0 kilometres 2

KFY

For key to map see back flap

13th-century Byzantine church, **Omorfi Ekklisiá**, which has some fine frescoes. Pilgrims take this road to pay homage at **Agios Nektários**. Archbishop Nektários (1846–1920) was the first man to be canonized in modern times (1961) by the Orthodox Church. Visitors can see his quarters and the chapel where he rests.

On the opposite hillside are the remains of the deserted town of **Palaiochóra**. Populated since Byzantine times, it



The scattered ruins of Byzantine chapels around the deserted town of Palaiochóra

was destroyed by Barbarossa, the general of Sultan Suleiman I, in 1537. The area around the town was abandoned in 1826.

South from Aígina town, the road hugs the shore, beneath the shadow of **Mourt Oros** at 530 m (1,750 ft). Passing the pistachio orchards and the fishing harbour of Fáros, this scenic route ends at **Pérdika** at the southwestern tip of the island. Overlooking the harbour, this small, picturesque fishing village has some excellent fish tavernas that are packed at weekends with Athenians over for a day trip.

Outlying Islands

Just 15 minutes by caïque from Pérdika is the island of **Moní**, popular for its emerald-

green waters, secluded coves and hidden caves.

Agkístri is easily accessible by caïque from Aígina town or by ferry from Piraeus. Originally settled by Albanians, today this island is colonized by Germans who have bought most of the houses in the village of Metóchi, just above Skála port. Although many hotels, apartments and bars have been built in Skála and Mílos, its other main port, the rest of this hilly, pineclad island remains largely unspoilt. Limenária, in the south of the island, is a more traditional, peaceful community of farmers and fishermen.

Aigina: Temple of Aphaia

Surrounded by pine trees, on a hilltop above the busy resort of Agía Marína, the Temple of Aphaia is one of the bestpreserved Doric temples in Greece (*see pp60–61*). The present temple dates from around 490 BC, but the site is known to have been a place of worship from the 13th century BC. In 1901 the German archaeologist Adolf Furtwängler found an inscription to the goddess Aphaia, disproving theories that the temple was dedicated to Athena. Although smaller, the building is similar to the temple of Zeus at Olympia, built 30 years later.



The east pediment sculptures, with Athena at the centre, were replacements for an earlier set. The west pediment sculptures are Archaic in style.



Inner Walls

RAMANANAN

The inner wall was built with a thickened base and a minimal capital to correspond with the capitals of the colonnade.

Aerial view of the site from the south

Triglyph _____

Architrave



Corner Columns

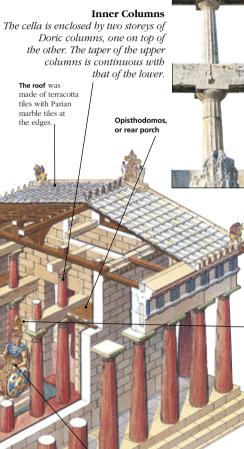
These columns were made thicker for emphasis and to counteract the appearance of thinness in a column that was seen against the sky.

Ramp from / altar to temple

Corner Architraves

Still in good condition, the stonework above the capitals consists of a plain architrave surmounted by a narrow band of plain metopes alternating with ornate triglyphs.

For hotels and restaurants in this region see pp304-6 and pp331-2



VISITORS' CHECKLIST

12 km (7 miles) E of Algina town. Tel 22970 32398. Site Apr-Oct: 8:15am-7pm daily: Nov-Mar: 8:15am-5pm daily. Museum 9am-1pm Tue-Sun (entry at 9am, 11am, noon, 1pm only). 1 Jan, 25 Mar, Good Fri am, Easter Sun, 1 May, 25, 26 Dec. 20 S 0



View of the Cella The cella was the inner room of the temple, and the bome of the cult statue. Some temples bad more than one, the back cella being reserved for the priestess alone.

RECONSTRUCTION OF THE TEMPLE OF APHAIA

Viewed from the northwest, this reconstruction shows the temple as it would have been in c.490 BC. Built of local limestone covered in stucco and painted, it was highly colourful.

Cult statue of the goddess Aphaia

TEMPLE PEDIMENTS

The famous sculptures from the pediments of the temple of Aphaia were discovered by a group of British and German architects and artists, including John Foster, C R Cockerell, and Baron Haller von Hallerstein, in April 1811. They were later sold to the Crown Prince of Bavaria at auction and are now housed in the Glyptothek in Munich. They portray the struggles

of various mythological heroes. The sculptures from the west pediment date from around

490 BC and are in the late Archaic style. Those from the east, with their more fluid movements and serious expressions, date from approximately 480 BC and foreshadow the Classical style.

The pool of

olive oil was a collection of the many libations (offerings) made to the goddess.

Reconstruction of the *Warriors* sculpture from the west pediment

100

Ρόros Πόρος

4,000. 2 Póros town.
 Póros town (22980 22462).
 Fri (am) at Paidikí Chará.

Póros takes its name from the 400-m (1,300-ft) passage (bóros) separating it from the mainland at Galatás Póros is in fact two islands, joined by a causeway: pine-swathed Kalávria to the north, and the smaller volcanic islet of Sfairía in the south over which Póros town is built. In spite of much tourist development. the town is an appealing place, extending along the narrow straits, busy with shipping. Its 19th-century houses climb in tiers to its apex at a clock tower

The National Naval Academy, northwest of the causeway and Póros town, was set up in 1849. An old battleship is usually at anchor there for training naval cadets.

The attractive 18th-century **Moní Zoödóchou Pigís** can be found on Kalávria, built around the island's only spring. There are the ruins of a óthcentury hilltop **Temple of Poseidon** near the centre of Kalávria, next to which the orator Demosthenes poisoned himself in 323 BC rather than surrender to the Macedonians. In antiquity the site was linked to ancient Troezen in the Peloponnese. The temple has unlimited access.



The busy waterfront on Ydra

Ydra Ύδρα

 M. 3,000. ➡ Ydra town.
 Ydra town (22980 52205).
 Mandráki 1.5 km (1 mile) NE of Ydra town; Vlychós 2 km (1 mile)
 W of Ydra town.

Along, narrow mass of barren rock. Ydra had little history before the 16th century when it was settled by Orthodox Albanians, who then turned to the sea for a living. Ydra town was built in a brief period of prosperity in the late 18th and early 19th centuries, boosted by blockade-running during the Napoleonic wars. After Independence, Ydra lapsed into obscurity again, until foreigners



Bell tower of Ydra's Panagía church

rediscovered it after World War II. By the 1960s, the trickle had become a flood of outsiders who set about restoring the old houses, transforming Ydra into one of the most exclusive resorts in Greece. Yet the island has retained its charm, thanks to an architectural preservation order which has

kept the town's appearance as it was in the 1820s, along with a ban on motor vehicles. Donkey caravans perform all haulage on steep stair streets.

Ydra Town

More than a dozen three- or four-storeyed mansions (archontiká) survive around the port, though none are regularly open to the public. Made from local stone, they were



Poros town, its houses clustered on the hillside of Stairia For hotels and restaurants in this region see pp304–6 and pp331–2

built by itinerant craftsmen between 1780 and 1820. On the east side of the harbour the Tsamadoú mansion is now the National Merchant Marine Academy. On the west, the Tompázi mansion is a School of Fine Arts Just behind the centre of the marble-payed quay is the monastic church of the Panagía built between 1760 and 1770 using masonry from Póros's Temple of Poseidon. The marble belfry is thought to have been erected by a master stonemason from Tinos

Around the Island

Visitors must walk virtually everywhere on Ydra, or hire water taxis to go along the coast. Kamíni. 15 minutes' walk southwest along the shore track, has been Ydra's main fishing port since the 16th century. The farm hamlet of Episkopí in the far southwest of the island, used to be a summer refuge and a hunting resort for the upper classes. An hour's steep hike above the town is the convent of Agía Efpraxía which still houses nuns who are keen to sell vou handicrafts. The adjacent 19thcentury Profitis Ilías functions as a monastery. In the island's eastern half, visible from Profitis Ilías are three uninhabited monasteries, dating from the 18th and 19th centuries. They mark the arduous 3-hour-long route to Moní Panagía. situated out near Cape Zoúrvas to the northeast of the island.

Spétses Σπέτσες

 A
 3,700.
 E
 E
 Spétses town.

 I
 Spétses town (22980 73100).
 E
 Wed at Kokinária.

Spétses is a corruption of Pityoússa, or "Piney", the ancient name for this round, green island. Occupied by the Venetians in 1220, by the Turks Spetsiot was Laskarína Bouboulína, the admiral who menaced the Turks from her flagship Agamemnon and reputedly seduced men at gunpoint. She was shot in 1825 by the father of a girl her son had eloped with. During the 1920s and 30s, Spétses was a fashionable resort for British expatriates and anglophile Greeks. The ban on vehicles is not total: mopeds and horsecabs can be hired in town, and there are buses to the beaches.

in 1460, and then by Albanians

power, and supplied a fleet for

the Greek revolutionary effort.

Possibly the most famous

during the 16th century, the

island developed as a naval

Statue of
Bouboulína in
Spétses townSpétses TownSpétses town
along the coast for 2

km (1 mile). Its centre lies at Ntápia quay, fringed by cafés. The *archontiká* of Chatzi-Giánnis Méxis, dating from 1795, is now the **Chatzi-Giánnis Méxis Museum**. Bouboulína's coffin is on display as well as figureheads from her ship. Her former home is now the privately run **Bouboulína Museum**. Southeast from here lies the old harbour at **Báltiza** inlet, where wooden boats are still built using the traditional methods. Above the harbour is the attractive 17th-century church of **Agios Nikólaos**, which has some fine pebble mosaics and a belfry made by craftsmen from Tinos.

间 Chatzi-Giánnis Méxis Museum

300 m (985 ft) from the port. **Tel** 22980 72994. Tue–Sun. main public hols.

Around the Island

A track, only partly concreted, runs all the way round the island, and the best way to get around is by bicycle or moped. East of the town stands the Anargýreios and Korgialéneios College, which is now closed. British novelist John Fowles taught there briefly in the early 1950s. He later used Spétses as the setting for The Magus. The pebble beaches on Spétses are the best in the Argo-Saronic group, including Ligonéri, Vréllas, and Agía Paraskeví. Agioi Anárgyroi is the only sandy one.




Pebble mosaic from the church of Agios Nikólaos, Spétses town



Kýthira Κύθησα

Called Tserigo by the Venetians, Kýthira is one of the legendary birthplaces of Aphrodite. Historically, the island shared Venetian and British rule with the Ionian islands; today it is governed from Piraeus with the other Argo-Saronics. Clumps of eucalyptus seem emblematic of the Island's modern alias of "Kangaroo Island": return visits from 60,000 Australian Kythirans are central to Kythiran life. The island is also popular with Athenians





The houses of Chóra clustered on the hillside at dusk

For hotels and restaurants in this region see pp304–6 and pp331–2



Kapsáli harbour seen from Chóra

Chóra

Chóra has been Kýthira's capital only since the destruction of Palaióchora in 1537. Its magnificent **kástro** was built in two phases during the 13th and 15th centuries. A multidomed cistern lies intact near the bottom of the castle: at the summit old cannons surround the church of

Panagía Myrtidiótissa.

The steepness of the drop to the sea below and Avgó islet, Crete thought to be the birthplace of Aphrodite, is unrivalled throughout the Greek islands. A magnet for wealthy Athenians, the appealing lower town with its solidly built, flat-roofed mansions dates from the 17th to 19th centuries. The Archaeological Museum just outside Chóra has finds from Mycenaean and Minoan sites, plus gravestones dating from the British occupation of 1809-64.

Archaeological Museum

Tel 27360 31739. 🚺 8:45am–2pm Tue-Sat, 9:30am-1pm Sun. main public hols.

Environs

Yachts, hydrofoils and large ferries drop anchor at the harbour of Kapsáli, just east of Chóra. The beach is mediocre, but most foreigners stay here. In the cliff above the pine wood is the 16th-century Moní Agios Ioánnis sto Gkremó, built on to the cliff edge. The nearest good beaches are pebbly Fyrí Ammos, 8 km (5 miles) northeast via Kálamos, with sea caves at its south end; and sandy Chalkós, 7 km (4 miles) south of Kálamos.



Whitewashed house in Mylopótamos

Around the Island

Like many Greek islands, the best way to get around Kýthira is by car, particularly as it is quite mountainous. A bus runs to the main towns once a day during the summer



from Agía Pelagía to Kapsáli. Avlémonas. with its vaulted warehouses and double harbour. forms an attractive fishing port at the east end of a stretch of rocky coast. Just offshore the Mentor. carrying many of the Elgin Marbles, sank in 1802 Excellent beaches extend to either side of Kastrí point. The 6th-century hilltop church of

Roadside shrine on Kýthira

> **Agios Geórgios**, which has a mosaic floor, sits high above Avlémonas.

On the other side of the island is **Mylopótamos**. From here a track leads west to the small Pónissa waterfall, downstream from which is a millhouse, and a tiny stone bridge.

In its blufftop situation with steep drops to the north and west, and a clutch of locked chapels, the Venetian kástro at **Káto Chóra** superficially resembles Palaióchora. It was not a military stronghold but a refuge prepared in 1565 for the peasantry in unsettled times. The Lion of St Mark presides over the entrance; nearby an English-built school of 1825 is being restored.

Agía Sofía Cave, 2.5 km (1.5 miles) from Káto Chóra and 150 m (490 ft) above the

sea, has formed in black limestone strata. At the entrance, a frescoed shrine, painted by a 13th-century hermit, depicts Holv Wisdom and three attendant virtues Palaiochóra the Byzantine "capital" of Kýthira after 1248, was sited so as to be nearly invisible from the sea, but the pirate Barbarossa detected and destroyed it in 1537. The ruins of the town perch on top of a sheer 200-m (655-ft) bluff. Among six churches in Palaióchora, the most striking and best preserved is the 14th-century Agía Varvára.

To the south, **Moní Agíou Theodórou** is the seat of Kýthira's bishop. The church, originally 12th century, has

VISITORS' CHECKLIST

M 3,000. ▲ 22 km (14 miles) NE of Chóra. ▲ Agia Pelagia & Kapsáli. ➡ runs between Agia Pelagia & Kapsáli and between Diakófti & Kapsáli. ▲ 27360 33222. ▲ Sun at Potamós.

been much altered, and the Baroque relief plaque over the door is a rarity in Greece.

To the north, the main port, **Agía Pelagía**, has a handful of hotels. **Karavás**, 5 km (3 miles) northwest is, in contrast, an attractive oasis village, with clusters of houses overhanging the steep banks of a stream valley.

🎇 Agía Sofía Cave

Mylopótamos. **Tel** 27360 33754. Tue–Sun. Nov–Mar. Jul & Aug.

Outlying Islands

Directly north of Kýthira, the barren islet of **Elafonísi** is visited mostly by Greeks for its fantastic desert-island beaches. The better of the two is Símos on the east side of a peninsula 5 km (3 miles) southeast of the port town. The remote island of **Antikýthira**, southeast of Kýthira, has a tiny population and no beaches.



View to the east across a gorge from Palaióchora



THE SPORADES AND EVVOIA

SKIATHOS · SKOPELOS · ALONNISOS SKYROS · EVVOIA

be lush landscape of Evvoia and the Sporades comes as a surprise after barren and arid islands such as the Cyclades. Since ancient times, settlers and pirates alike have been lured by the pine-clad mountains, abundant springs and rivers, endless beaches and hidden coves that are found throughout these islands.

Fyvoia

Being close to the mainland, the Sporades and Evvoia have been easily conquered throughout history. They were colonized in the prehistoric era by nearby Iolkos (Vólos), and also by the Minoans, who introduced vine and olive cultivation. More than any other island, Mariner statue Evvoia reveals its diverse history in the large number of

buildings remaining from the long periods of Venetian and Turkish occupation. Susceptible to pirate raids, the inhabitants of the Sporades lived in the safety of fortified towns until as late as the 19th century. Even in Evvoia, when life proved too difficult in coastal villages such as Límni, the residents simply migrated to Skiáthos for a few generations. The islanders

have a rich heritage of maritime trading around the Aegean and are still noted today as sailors. The islands' patchworked interiors of fertile fields and orchards, watered by ample springs and rivers, also encouraged agricultural self-sufficiency and wealth. Particularly on remote and in Kárystos, rugged Skýros, such insularity has nurtured some unique folk

> art and colourful traditions. Its inaccessible coastline enables it to remain relatively unaffected by the numerous tourist hotel complexes that have sprung up on Skiáthos and Skópelos.

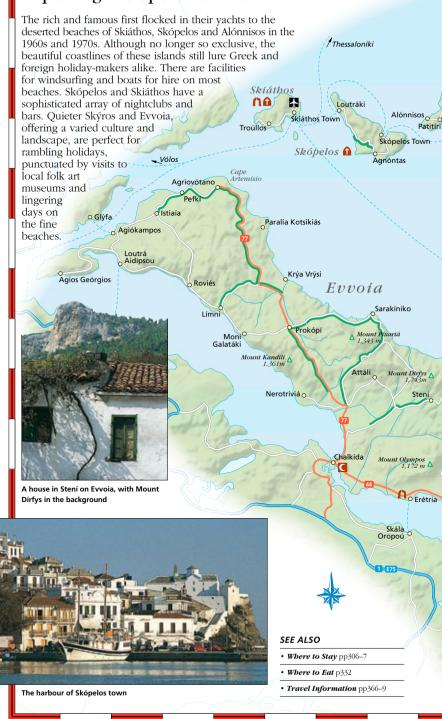
> The size of Evvoia also means it is one of the few places in the Greek islands where life carries on during the summer, undeterred by the annual invasion of holiday-makers.

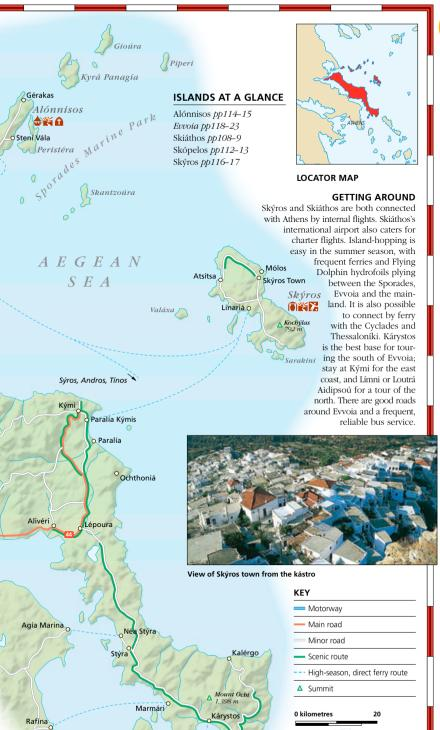


Castel Rosso near Kárvstos on Evvoia

Exploring the Sporades and Evvoia

106





0 miles

10

107

Skiáthos Σκιάθος

108

Skiáthos has always been an unashamedly hedonistic island from its early tourist development in the 1960s, when it attracted the rich and famous with its legendary beaches, to its current role as bucket-and-spade paradise for family package tours. Although the introduction of direct package flights has diminished Skiáthos's exclusive status, the luxury vachts are still in evidence off Koukounariés beach. In spite The sweeping bay of Koukounariés of the tourism, the island retains its scenic beauty and a scattering of atmospheric



causeway. The pine-covered



KFY

For key to map see back flap



Skiáthos Town

Still picturesque, the island town is a charming place with its red-tiled roofs and maze of cobbled back streets. It is built on two small hills. dominated by the large 19thcentury churches of Trión lerarchón and Panagía Limniá, which offer excellent views of the bustling harbour below. The main street winds up between the two hills to the old quarter of Limniá, a quiet neighbourhood of restored sea captains' houses, covered with trailing bougainvillea and trellised vines. The town is excellent

for shopping, full of aromatic bakeries, smart boutiques and antique shops, some of which specialize in genuine folk artifacts, including ceramics, icons, jewellery and embroidery.

The town has twin harbours. separated by Bourtzi islet, which is reached by a narrow

the day there is the spectacle of arriving and departing flotilla vachts, ferries and hydrofoils. The western end of the quay has a good fish market, and an ouzeri frequented by locals. It is also where small boats and caïques depart for day trips to some of the island's famous beaches.



View of Skiáthos town from the church of Profítis Ilías

For hotels and restaurants in this region see pp306–7 and p332



An ornate fresco in the Christós sto Kástro church

such as Koukounariés and Lalária, or to the nearby islands of Tsougkriá and Argos.

Behind the harbour is the **Papadiamántis Museum**, former home of the locally born novelist, whose name it takes. Although tiny, the museum shows the simplicity of local island life prior to the invasion of tourism.

Papadiamántis Museum Tel 24270 23843. May–Oct.



Moní Agíou Charalámpou, set in the hills above Skiáthos town

Around the Island

The interior of the northern side of the island, with its verdant landscape of pine and olive trees, reveals deserted monasteries and churches, springs and plenty of birdlife. This is in contrast to the overdeveloped southern coast. It is still possible to find deserted beaches and coves scattered along the northern coast. Many of these, such as **Kechriá** and **Mandráki**, can only be visited when the excursions stop for a few hours on their day trips around the island.

The main road south from Skiáthos town passes Fteliá and branches to the west just before Troúllos for Asélinos beach and **Moní Panagías Kounístras**. The monk who founded this 17th-century monastery, originally called Panagía Eikonístria, discovered a miraculous icon in a nearby tree. The icon is kept in Trión lerarchón in Skiáthos town.

The path north from here leads to **Agios Ioánnis**, where it is customary to stop and ring the church bell after completing the steep walk through pine trees.

Further north still is the tiny 19th-century chapel of **Panagía Kechriás**, with its blue ceiling covered in stars, which perches high above **Kástro**. Abandoned in 1829, remains of the 300 houses are still visible in this deserted town and three churches have been restored. The 17th-century **Christós** church has a fine iconostasis.

On the road heading northwest out of Skiáthos town lies the barrel-vaulted 20th-century church of **Profitis Ilías**, which has a good taverna nearby with

VISITORS' CHECKLIST

M 5,000. 2 km (1 mile) NE of Skiáthos town. 2 → Harbourfront, Skiáthos town. 24270 23172. Agean Festival of Dance, Skiáthos town: Jul.

stunning views over the town. Continuing north, past rich farms and the 20th-century Agios Apóstolos church, the track descends through sage and bracken to Moní Agíou Charalámpou, built in 1809. Aléxandros Moraïtidis, the writer, spent his last days here as a monk in the early 1920s. Just south of here is Moní Evangelismoú. Founded in 1775 by monks from Mount Athos, it played a crucial role in the War of Independence (see pp42-3), hiding many freedom fighters.

To the south of Moní Agíou Charalámpou, on the way back to Skiáthos town, is the beautiful church of **Taxiárchis**. It is covered in plates in the shape of a cross, and the best mineral spring water on the island flows out of a tap that is by the church.

ALEXANDROS PAPADIAMANTIS

The island's most famous native is one of Greece's outstanding literary figures. Aléxandros Papadiamántis spent his early childhood on the island, with five brothers and sisters, before leaving to study in Athens where he began his career in journalism. He wrote more than 100 novellas and short stories, all set against the back-drop of

island life. Among his best-known works are *The Gypsy, The Murderess,* a compulsive psychological drama, and *The Man Wbo Went* to Another *Country.* In 1908 he returned to Skiáthos where he died a few years later in 1911 at the age of 60.





Skópelos Σκόπελος Surprisingly, given its close proximity to Skiáthos, Skópelos has not totally succumbed to tourism. It is known to have been colonized by the Minoans as far back as 1600 BC and was used as a place of exile by the Byzantines. The Venetians held power for about 300 years after 1204. Famed for its wine in ancient times, Skópelos is still renowned for its fruit today. It offers many good beaches, and has a beautiful pine-covered interior. The way up to Panagía tou Pýrgou above Skónelos town KFY Glóssa the Ghisi family in the 13th For key to map see back flap Skópelos town, Loutráki Loutráki Skiáthos 🖌 Skiáthos. Vólos Mount Délfi is Agios Athanásios. It Glystéri Alónnisos was built in the 11th 680 m 2 230 ft Moní Timíou foundations Prodrómou i 🛲 📩 Moní Metamórfosis SKOPELOS DASIA tou Sotíros Moní f Milia TOWN There are Evangelistrías A 🛲 🕱 Adrína some fine Pánormos Mount Paloúki Moní 🏠 A Taxiarchón 385 m The Folk Art Limnonári . Mucoum is Velóna Stáfylos Agnóntas \mathbf{T} æ 🏗 0 kilometres embroidery are on display. 0 miles


Skópelos Town

This charming town proudly reveals its rich pedigree with 123 churches, many fine mansion houses and myriad shops selling local delicacies such as honey, prunes and various delicious sweets. The cobbled streets wind up from the waterfront, and are covered with intricate designs made from sea pebbles and shells. There are numerous classic examples of the old Sporadhan town house, with its wooden balcony and fishscale, slate-tiled roof.

In the upper town the cruciform church of Panagía Papameletíou is particularly splendid. Built in 1662, it is also known as Koímisis tis Theotókou. It has a well-kept interior, with an interesting display case of ecclesiastical objets d'art and a carved iconostasis by the Cretan

craftsman Antónios Agorastós. Perched on a clifftop above the town, the landmark church of Panagía tou Pýrgou, with its shining fish-scale roof, overlooks the harbour.

The old quarter of Skópelos town, the Kástro, sits above the modern town and is topped by the remains of the Venetian castle. Built by



century, the castle stands on the site of the 5th-century BC acropolis of ancient Skópelos. The church nearest the castle

century, but the date from the 9th century 16th-centurv frescoes inside. situated behind the harbourfront in a 19thcentury mansion. Pieces of furniture and examples of traditional local costumes and

Folk Art Museum

Chatzistamáti. **Tel** 24240 23494. Nov-May: 8:30am-2:30pm daily; Jun-Oct: 10:30am-2:30 pm & 6–10:30pm daily.

Environs

In the hills above Skópelos town there are numerous impressive monas-teries. Reached by the road going east out of the town, they all



The attractive bay of Skópelos town, viewed from the Kástro

For hotels and restaurants in this region see pp306–7 and p332



Fish tavernas around the bay at Agnóntas in the late afternoon

have immaculate churches with carved iconostases and icons. **Moní Evangelistrías** (also known as Evangelismós) was built in 1712 and is one of the largest on the island. The nuns sell their handicrafts, including weavings, embroidery and food. Further up the road is **Metamórfosis tou Sotíros**, one of the oldest monasteries on Skópelos. It was built in the 16th century and is now inhabited by a solitary monk.

Moní Timíou Prodrómou, north of Moní Metamórfosis tou Sotíros, was restored in 1721. It has been inhabited by nuns, who also sell crafts, since the 1920s, and has a commanding view of Skópelos. From here a rough track leads up to Mount Paloúki. The deserted Moní Taxiarchón is reached by a track from Mount Paloúki that hugs the *sares*, the local name for the steep cliffs facing Alónissos.

Around the Island

The island is easy to explore, with its main road traversing the developed southern coast, and continuing as far as Glóssa to the northwest. It has a beautiful interior, full of plum orchards, pine forests and *kalývia* (farmhouses), but beware of the lack of signposts when travelling inland.

A steep road leads down to the popular beaches south of Skópelos town, Stáfylos and Velóna. **Agnóntas**, which serves as a port for ferries in rough weather, is quieter than Skópelos town. It is popular with locals who come for the fish tavernas beside its pebble beach. Nearby **Limnonári**, with its stunning pebble beach and azure-coloured water, is reached by boat or along the narrow clifftop road.



Whitewashed houses in Glóssa with colourful doors and shutters

KALÝVIA

Skópelos's interior is covered with an unusual array of beautiful kalvvia (farmhouses). Some of these traditional stone buildings are still occupied all year round, others are only used during important seasonal harvests or for celebratory feasts on local saints' days. They all have distinctive outdoor prune ovens - a legacy from the days when Skópelos was renowned for its prunes. They provide a rare insight into the rural life that has virtually disappeared on neighbouring islands.

VISITORS' CHECKLIST

5,000.
 Skópelos town.

 Harbourfront (24240 23221).
 Panagía: 15 Aug.

Before reaching the modern village of Elios, there are two thriving resorts at Milá and Pánormos. For a quieter location, the tiny beach of **Adrína** nearby is often deserted. Sitting oposite the beach is wooded Dasiá island, named after a female pirate who drowned there long ago.

Glóssa is the other major settlement on the island, and sits directly opposite Skiáthos. Reminders of the Venetian occupation of Skópelos are evident in the picturesque remains of Venetian towers and houses. The small port of Loutráki below Glóssa is a sleepy place with little charm, but most ferries stop here as well as at Skópelos town.

On the north coast, caïques shuttle every half-hour between the pebbled Glystéri beach and Skópelos town. From Glystéri a winding road leads inland to the wooded region just east of the island's highest peak. Mount Délfi. A short walk through the enchanting pine forest leads to four mysterious niches, signposted as sentoúkia. literally "crates", that are carved in the rocks. Believed to be Neolithic sarcophagal tombs, their position offers fine views over the island.



A traditional *kalivi* among olive and cypress trees



Two of the old houses in Palaiá Alónnisos in the process of restoration

Alónnisos Αλόννησος

M 3,000. ■ Patitíri.
 M Kokkinókastro 6 km (4 miles)
 N of Patitíri.

Sharing a history of attacks by the pirate Barbarossa with the other Sporades and having endured earthquake damage in 1965, Alónnisos has suffered much over the years. However, the island is relatively unspoilt by tourism, and most of the development is centred in the main towns of Patitiri and Palaiá Alónnisos.

Patitiri

The port of Patitiri is a centre of bustling activity. Boats are available for day trips to the neighbouring islands, and there is excellent swimming off the rocks, northeast of the port. The picturesque backstreets display typical Greek pride in the home, evident in the immaculate whitewashed courtyards and pots of flowers.



Fishing vessels and cargo boats moored in Patitíri harbour

Rousoúm Gialós and Vótsi, 3–4 km (1–2 miles) north of Patitíri, are quieter alternatives with their natural cliff-faced harbours and tavernas.

Around the Island


This quiet island has a surfeit of beaches and coves and the interior is crisscrossed by dirt tracks accessible only to intrepid shepherds and motorbikes. The old capital of **Palaiá Alónnisos**, west of Patiúri, perches precariously on a clifftop. There are ruins of a 15th-century Venetian castle and a beautiful small chapel, Tou Christoú, that has a fish-scale roof. The town was seriously damaged by the earthquake in 1965, and the

inhabitants were forced to leave their homes. They were rehoused initially in makeshift concrete homes at Patitíri. Today, the houses of Palaiá Alónnisos have been bought and restored by German and British families, and the town retains all the architectural beauty of a traditional Sporadhan village.

The road across the island, northeast from Patitíri, reveals a surprisingly fertile land of pine, olive and arbutus trees. At **Kokkinókastro**, a popular pebble beach edged by red cliffs and pines, there are scant remains of the site of ancient Ikos – the old name of the island.

Further north lies the seaside village of **Stení Vála**. From here, a road snakes towards **Gérakas**, at the wild northern tip of the island. In summer, the beach here is home to the research centre for the **HSSPMS** (Hellenic Society for the Study and Protection of the Monk Seal). The organisation's main premises are located in the harbour area of Patitíri.

Hellenic Society for the Study and Protection of the Monk Seal (HSSPMS) Patitiri. Tel 24240 66350. Apr-Oct: daily; Nov-Mar: on request.



Taverna at Stení Vála

For hotels and restaurants in this region see pp306-7 and p332



Two endangered Mediterranean monk seals

Sporades Marine Park

Θαλάσσιο Πάρκο

E from Skiáthos, Skópelos, Alónnisos.

Founded in 1992, the National Marine Park of Alónnisos and the Northern Sporades, to give it its full name, is an area of great environmental importance. It is the only such park in the Aegean, and includes not just Alónnisos but also its uninhabited outlying islands of Peristéra, Skantzoúra and Gioúra. Day trips by boat are possible but access is limited.

The park was created to protect an important breeding colony of the endangered Mediterranean monk seal and a fragile marine ecosystem of other rare wildlife, flora and fauna. Thanks to the pioneering efforts of marine biologists from the University of Athens, who first formed the Hellenic Society for the Study and Protection of the Monk Seal in 1988, Greece's largest population of the elusive Mediterranean monk seal is

MARINE WILDLIFE IN THE SPORADES

Visitors can observe a wide range of other wildlife in the Sporades while watching out for monk seals. Grey herons and kingfishers are both birds of the coast here, a surprise for many birdwatchers from northern Europe who usually associate them with freshwater habitats. Spring and autumn in particular are good times for seeing several species of gulls and terns and, when venturing close to sea cliffs, keep an eye out for the Eleonora's falcons which nest on the inaccessible ledges; in the air, they are breathtakingly acrobatic birds.

Further out to sea, look for jellyfish in the water and the occasional group of common dolphins which may accompany the boat for a while. Cory's shearwaters fly with rigid wings close to the waves and head towards the shore in high winds and as dusk approaches. If you are at sea after dark, you are likely to see a glowing bioluminescence on the surface of the waves, caused by microscopic marine animals.



Common dolphins can sometimes be seen in small groups diving in and out of the waves around the boat's wake or swimming alongside.

now scientifically monitored. Fewer than 500 of these seals exist worldwide, making it one of the world's most endangered species. There is an estimated population of 300 seals around the Aegean, with about 50 in the marine park. A recent campaign to promote awareness of the endangered status of the seals and restrictions on fishing in the area seems to be paying off.

Sightings of seals are not always guaranteed and there is no longer access for the public to view the wild goats on Gioúra, Audouin's gull or Eleonora's falcons on the islet of Skantzoúra: only scientists are now permitted.

The marine park is also an important route and staging post for many migrant birds during the spring and autumn. Land birds, ranging in size from tiny warblers through to elegant pallid harriers, pass through the region in large

numbers to and from their breeding grounds in northeast Europe.

Cory's shearwaters glide low over the water. They are a common sight around Alónnisos.

Jellyfish flourish in the seas off the Sporadic islands. This is a Pelagia noctiluca.



Mediterranean gulls are easily recognized by the pure white wings and black hood that characterize their summer plumage.

Skýros Σκύρος

Renowned in myth as the hiding place of Achilles (*see p83*) and the home-inexile of the hero Theseus, Skýros has always played an important role in Greek history. A rich Athenian colony from 476 BC, it later became a place of exile for the wealthy from Byzantine Constantinople. Currently one of the homes of the Greek Navy and Air Force.

Skýrian pony

its unique heritage, landscape and architecture bear more resemblance to the Dodecanese than the Sporades.

Skýros Town

The main town is architecturally unusual in the Aegean; it has a fascinating mixture of cube-shaped houses. Byzantine churches and spacious squares. Although its main street has been spoilt by loud tavernas and bars, many backstreets give glimpses into Skýrian homes. Traditional ceramics, wood carving, copper and embroidery are always proudly on display.

Topping the kástro of the old town with its impressive mansion houses are the remains of the Castle of Lykomedes, site of both an ancient acropolis and later a Venetian fortress. It is reached through a tunnel underneath the whitewashed Moní Aaíou Georaíou. which contains a fine painting of St George killing the dragon. The views from the kástro of the bay below are quite breathtaking. Nearby are the remains of two Byzantine churches, and three tiny chapels, with colourful pastel pink and blue interiors. The town has two good museums. The Archaeological Museum displays some bracelets and pottery that were discovered during excavations of minor Neolithic and Mycenaean sites around the island. The museum also presents a traditional Skýrian town beuse that bas

Immortal Poetry in Plateía Rupert Brooke Skýrian town house that has been accurately recreated with local furnishings. Housed in an old

mansion owned by the Faltáits family, the excellent Faltáits family, the excellent Faltáits Museum was opened in 1964 by one of their descendants, Manos Faltáits. It has a diverse collection of folk art including rare books and manuscripts, photographs and paintings, which reveal much about Skýrian history and culture. It not only shows how craftsmen absorbed influences from the Byzantine, Venetian and Ottoman occupations, but also



The Castle of Lykomedes towering above Skýros town

For hotels and restaurants in this region see pp306–7 and p332



An example of traditional Skýrian embroidery in the Faltáits Museum

how the development of a wealthy aristocracy actively helped transform the island's woodcarving, embroidery, ceramics and copperware into highly sophisticated artforms.

One place to learn some of these crafts is the **Skýros Centre**, a unique holiday centre which also has courses in such wide-ranging subjects as yoga, reflexology, creative writing and windsurfing. The main branch is in Skýros town, with another branch at Atsítsa, on the west coast of the island.

Plateía Rupert Brooke, above the town, is famous for its controversial statue of a naked man by M Tómpros. Erected in 1930 in memory of the British poet Rupert Brooke who died on the island, the statue is known as *Immortal Poetry*.

Archaeological Museum Plateía Brooke. *Tel* 22220 91327.

Tue-Sun. Main public hols.

Palaiópyrgos. **Tel** 22220 91232. daily.

Skýros Centre Tel 020-7267 4424 (contact London office for bookings, www.skyros.co.uk).

Environs

Beneath Skýros town are the resorts of Mólos and Magaziá. Around these two resorts there are plenty of decent hotels, tavernas and rooms to rent. Further along the coast from Magaziá, there is another sandy stretch of beach at Pouriá. which offers excellent spearfishing and snorkelling. At Cape Pouriá itself, the chapel of Agios Nikólaos is built into a cave. Just off the coast are the islets of Vrikolakonísia where the incurably ill were sent during the 17th century.



Around the Island

The island divides into two distinct halves bisected by the road from Skýros town to the port of Linariá. Meroí, the northern part of the island, is where most people live and farm on the fertile plains of Kámpos and Trachý.

Skýros is famous for its indigenous ponies, thought by some to be the same breed as the horses that appear on the Parthenon frieze (*see p290*). It is certainly known that the animals have been bred exclusively on Skýros since ancient times and can still be seen in the wild on the island today, particularly in the south, near the grave of Rupert Brooke.

The road running north from Skýros town leads first to the airport and then west around the island through pine forests to **Kalogriá** and **Kyrá Panagiá**, two leeward beaches sheltered from the *meltémi* (north wind) From here, the road leads to the small village and pinefringed beach of Atsitsa. where there are rooms to rent and a good taverna. As noted above. Atsítsa is also home to the other branch of the Skýros Centre, the island retreat offering alternative holidays. A little way south are the two beaches of Agios Fokás and Péfkos. The road loops back from Péfkos to the port of Linariá. Caïques depart from here to the inaccessible sea caves at Pentekáli and Diatrýpti on

the east coast.

VISITORS' CHECKLIST

 3,000.
 18 km (11 miles)

 NW of Skýros town.
 11 Linariá.

 Skýros town.
 22220 91600.

 K Carnival around island: end
 Feb-early Mar.

Access to Vounó, the mountainous southern part of the island, is through a narrow fertile valley south of **Ormos Achíli** between the island's two halves. The road continues south to **Kalamítsa** bay, and beyond to **Treís Mpoúkes**, a natural deep-water harbour used by pirates in the past

and the Greek Navy today. Reached by dirt-track road, this is also the site of poet Rupert Brooke's simple marble grave, set in an olive grove. Brooke (1887–1915) died on a hospital ship that was about to set sail to fight at Gallipoli.



The azure waters and tree-lined sand of Péfkos beach

THE SKÝROS GOAT DANCE

dishevelled clothes.

This famous goat dance is one of Greece's few rites that have their roots in pagan festivals. It forms the centrepiece of the pre-Lenten festivities in Skýros, celebrated with dancing and feasting. Groups of masquerading men parade noisily around the narrow streets of Skýros town. Each group is led by three central characters, the *géros* (old man), wearing a traditional shepherd's outfit and a goatskin mask and weighed down with noisy bells, the *koréla*, a young man in Skýrian women's clothing, and the *frángos*,

or foreigner, a comic figure wearing

The *géros* in full costume



STAR SIGHTS

- ★ Loutrá Aidipsoú
- ★ Kárystos

Chalkída A modern town, Chalkída is the capital of the island, and has a mixed populace of Muslims, Jews and Orthodox Greeks. By the waterfront is a flourisbing market



English Noel-Baker family, sits just outside

the quiet village of Prokópi 🕤

For hotels and restaurants in this region see pp306–7 and p332

15

Stení

Nestling in the green bills of Mount Dírfvs. Stení's cool climate makes it a bleasant escape from the summer heat and a bobular blace for a dav trib 6



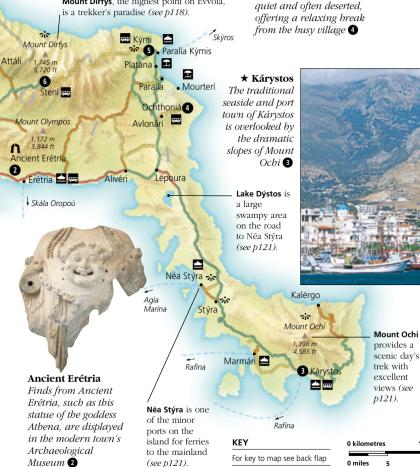


Kými A wealthy port in the 1880s. Kými is auieter today. with a fine Folk Museum displaving traditional crafts such as this embroidered picture frame 5

Ochthoniá

The wild and exposed beaches surrounding Ochthoniá are

Mount Dírfys, the highest point on Evvoia, is a trekker's paradise (see p118).



VISITORS' CHECKLIST

🚯 208.000. 🔛 Agiókampos. Frétria, Kárvstos, Loutrá Aidipsoú. Marmári Néa Stýra Paralía Kýmis. 🗉 🚃 Chalkída. Chalkida (22210 77777) Summer Drama Festival in Chalkida: Mav–Sep.

Chalkída o

Χαλκίδα

Ancient Chalkis was one of the major independent city-states until it was taken by Athens in 506 BC, and it remained an Athenian ally until 411 BC. Briefly Macedonian, the town was under Roman rule by 200 BC. There followed the same history of Byzantine, Frankish and Venetian rule that exists in the Sporades. A bridge has spanned the fast-flo wing Evripos channel since the 6th century BC. According to legend, Aristotle was so frustrated at his inability to understand the everchanging currents that he threw himself into the water.



Chalkída's waterfront market

Exploring Chalkida

Although much of modern Chalkida is dominated by commercial activity, there are two areas of the town that are worth a visit: the waterfront which overlooks the Evripos channel, and the old Kástro quarter, on the slopes overlooking the seafront.

The Waterfront

Lined with old-fashioned hotels, cafés and restaurants, Chalkída's waterfront also has a bustling enclosed market where farmers from the neighbouring villages sell their produce. This often leads to chaotic traffic jams i n the surrounding narrow streets, an area still known by its Turkish name of Pazári, where there are interesting shops devoted to beekeeping (No. 6 Neofýtou) and other rural activities.

Kástro

In the old Kástro quarter, southeast of the Evripos bridge, the deserted streets reveal a fascinating architectural history. Many houses still bear the traces of their Venetian and Turkish ancestry, with timbered façades or marble heraldic carving. Now inhabited by Thracian Muslims who settled here in the 1980s, and the surviving members of the oldest Jewish community in Greece, the Kástro also has an imposing variety of religious buildings. Three examples of these include the 19th-century synagogue on Kótsou, the beautiful 15thcentury mosque. Emir Zade. in the square marking the entrance to the Kástro, and the church of Agía Paraskeví. The mosque is usually closed, but outside is an interesting marble fountain with an Arabic inscription.

Agía Paraskeví, situated near the Folk Museum, reveals the diverse **Ror** history of Evvoia more than any other building in Chalkída. This huge 13th-century basilica is built on the site of a much earlier Byzantine church. Its exterior

VISITORS' CHECKLIST

75,000. 20 Philada Philad

resembles a Gothic cathedral but the interior is a patchwork of different styles, a result of years of modification by invading peoples, including the Franks and the Turks. It has a marble iconostasis, a carved wooden pulpit, brown stone walls and a lofty wooden ceiling. Opposite the church on a house lintel is a carving of St Mark's winged lion, the symbol of Venice.

Housed in the vaults of the old Venetian fortress at the top of the Kástro quarter, the **Folk Museum** presents a jumble of local costumes, engravings and a bizarre set of uniforms from a brass band, suspended with their instruments from the ceiling. The **Archaeological Museum** is a

> more organized collection of finds from ancient Evvoian sites such as Kárystos. Exhibits include some 5thcentury BC gravestones and vases.

Roman horse head in Archaeological Museum

horse rchaeo useum Skalkóta 4. *Tel* 22210 21817. Wed-Sun. &

Venizélou 13. **Tel** 22210 76131. Tue–Sun. main public hols.



The 15th-century mosque in the Kástro, home to some Byzantine relics

For hotels and restaurants in this region see pp306–7 and p332

Around Evvoia

The forests of Pine and Chestnut trees, rivers and deserted beaches in the fertile north contrast dramatically with the dry and scrubby south. Separated by the central mountains, the south becomes rough and dusty with sheep grazing in flinty fields, snaking roads along cliff tops and the scree slopes of Mount Ochi.



Picturesque Kárystos harbour, with Mount Ochi in the background

Ancient Erétria 🛛

Αρχαία Ερέτρια

22 km (14 miles) SE of Chalkída. 🚃

Excavations begun in the 1890s in the town of Néa Psará have revealed the sophistication of the ancient city-state of Erétria, which was destroyed by the Persians in 490 BC and the Romans in AD 198. At the height of its power it had colonies in both Italy and Asia Minor. Although the ancient harbour is silted up, evidence of its maritime wealth can be seen in the ruined agora, temples, gymnasium, theatre and sanctuary, which still remain around the modern town.

Artifacts from the ancient city are housed in the **Archaeological Museum**. The tomb finds include some bronze cauldrons and funerary urns. There are votive offerings from the Temple of Apollo, gold jewellery and a terracotta gorgon's head, which was found in a 4th-century BC Macedonian villa.

Archaeologists have also restored the **House with Mosaics** (ask for the key at the museum). Its floor mosaics are of lions attacking horses, sphinxes and panthers.

Archaeological Museum On the road from Chalkída to Alivéri. Tel 22290 62206. Tue-Sun. 🧭 🛃

Environs

Past **Alivéri**, with its medieval castle and ugly power station, the road divides at the village of **Lépoura**. Venetian towers can be seen on the hill-side here, and also around the Dýstos plain northwards to Kými and south to Kárystos. A road twists through tiny villages such as **Stýra**, with their surr-

ounding wheat fields. Below lie the seaside resorts of Néa Stýra and Marmári, both of which provide ferry services to the mainland port of

DRAGON HOUSES

Off the main road at Stýra, a signpost points the way to the enigmatic dragon houses, known locally as *drakóspita*. Red arrows mark the trail that leads to these low structures. Constructed with huge slabs of stone, they take their name from the only creatures thought capable of carrying the heavy slabs. There are many theories about the *drakóspita*, but the most plausible links them to two other similar sites, on the summits of Mount Ochi and Mount Ymittós in

Gorgon's head.

Archaeological

Museum, Erétria



130 km (80 miles) SE of Chalkída. 4,600. 📥 📼 Kárystos, overlooked by the

Kárystos 3

imposing Castel Rosso and the village of Mýloi where plane trees surround the kafeneia. is a picturesque town. The modern part of the town dates from the 19th century. and was built during the reign of King Otto, Kárvstos has five Neo-Classical municipal buildings, excellent waterfront fish tavernas close to its Venetian Bourtzi fortress and a Folk Museum. Set up as a typical Karystian house, the museum contains examples of rural life - copper pots and pans, oil amphorae and ornate 19th-century furniture and embroidery. Kárystos is also famed for its green and white marble and green slate roof and floor tiles.

👔 Folk Museum

50 m (165 ft) from the town square. **Tel** 22240 22452. 5–8pm Tue & Thu. main public hols.

Environs

Southeast of Kárystos, remote villages, such as Platonistós and Amigdaliá, hug the slopes of Mount Ochi.

Caïques from these villages take passengers on boat trips to visit nearby coves where there are prehistoric archaeological sites.

> Attica. All three are near marble quarries, and it is believed that Carian slaves from Asia Minor (where there are similiar structures) built them as temples in around the 6th century BC.



Scenic road running through olive groves between Ochthoniá and Avlonári

Ochthoniá **Φ** Οχθωνιά

90 km (56 miles) E of Chalkída.

Both Ochthoniá and its neighbouring village of Avlonári, with their Neo-Classical houses clustered around ruined Venetian towers, are reminiscent of protected Umbrian hill-towns.

A Frankish castle overlooks the village of Ochthoniá, and just west of Avlonári is the distinctive 14thcentury basilica of Agios Dimítrios, which is the largest Byzantine church in Evvoia. Beyond the fertile fields that surround these villages, wild beaches, such as those at Agios Merkoúris and Mourterí, stretch out towards the forbidding cliffs of Cape Ochthoniá.

Kými 🖸 Κύμη

90 km (56 miles) NE of Chalkída. 🚯 4,000. 📩 🔜 🍚 Sat. 😭 Platána 7 km (4.5 miles) S.

Four km (2 miles) above Paralía Kýmis, lies the thriving town of Kými. With a commanding view of the sea, this remote settlement had surprisingly rich resources, derived from silk production and maritime trading, in the 19th century. In the 1880s, 45 ships from Kými plied the Aegean sea routes. The narrow streets of elegant Neo-Classical houses testify to its past wealth. It is known today mainly for the medicinal

spring water from nearby Choneftikó, and a statue in the main square of Dr



Dr Papanikoláou (1883–1962)

Geórgios Papanikoláou, Kými's most famous son and inventor of the cervical smear "Pap test". An extensive and well-organized **Folk Museum** contains many exhibits from

Kymian life, such as a fine collection of unique cocoon embroideries and costumes. On the road north of Kými, the 17th-century **Moní Metamórfosis tou Sotíra**, now inhabited by nuns, perches on the cliff edge.

Folk Museum Tel 22220 22011. by appointment only. main public hols. Stení **6**Στενή

31 km (20 miles) NE of Chalkída.

This mountain resort is much loved by Greeks who come for the cool climate and fine scenery. Stení is also popular with hikers setting their sights on Mount Dírfys, the island's highest peak at 1,745 m (5,720 ft), with spectacular views from the summit. A brisk walk followed by a lazy lunch of classic mountain cuisine grilled meats and oven-baked beans - make for a pleasant day. The main square is also good for shops selling local specialities, such as wild herbs and mountain tea.

The road from Stení to the northern coast snakes up the mountain. It passes through spectacular scenery of narrow gorges filled with waterfalls and pine trees, and cornfields that stretch down to the sea.



Moní Sotíra in the mountains near Kými overlooking the sea

For hotels and restaurants in this region see pp306–7 and p332

Prokópi 🕖

52 km (32 miles) NW of Chalkída. 1,200.
Game Game Sun.
Campos Krýa Vrýsi 15 km (9 miles) N.

Sleepy at most hours. Prokópi only wakes when the tourist buses arrive with pilgrims coming to worship the remains of St John the Russian (Agios Ioánnis o Rósos), housed in the modern church of Agiou Ioánnou tou Rósou Souvenir shops and hotels around the village square cater fully for the visiting pilgrims. In reality a Ukranian. John was captured in the 18th century by the Turks and taken to Prokópi (present-day Ürgüp) in central Turkey. After his death, his miracle-working remains were brought over to Evvoia by the Greeks during the exodus from Asia Minor in 1923

Prokópi is also famous for the English Noel-Baker family, who own the nearby Kandíli estate. Although the family have done much for the region, local feeling is mixed about the once-feudal status of this estate. Many locals, however, now accept the important role Kandíli plays in its latest incarnation as a specialist holiday centre, by bringing money into the local economy.

Environs

The road between Prokópi and Mantoúdi runs by the river Kiréa, and a path leads to one of the oldest trees in Greece, said to be over 2,000 years old. This huge plane tree has a circumference of over 4.5 m (15 ft). Sadly, it is sinking into the sludge created by a nearby mine.



Façade of the mansion on the Noel Baker Kandíli estate, Prokópi



View across the beach at Cape Artemísio

Cape Artemísio 8

Ακρωτήριο Αρτεμίσιο

105 km (65 miles) NW of Chalkída. to Agriovótano. Agriovótano (22260 41720) Resaropoúli 15 km (9 miles) SE.

Below the Picturesque village of Agriovótano sits Cape Artemísio, site of the Battle

of Artemisium. Here the Persians, led by King Xerxes, defeated the Greeks in 480 BC. In 1928, local fishermen hauled the famous bronze statue of Poseidon out of the sea at the cape. It is now on show in the National Archaeological

Museum in Athens (see p286).

Environs

About 20 km (12 miles) east lies **Istiaía**, a pleasant market town with sleepy squares, white chapels and ochrecoloured houses.

Loutrá Aidipsoú 🔮

Λουτρά Αιδηψού

Loutrá Aidipsoú is Greece's largest spa town, popular since antiquity for its cure-all sulphurous waters. These waters bubble up all over the town and many hotels are built directly over hot springs to provide a supply to their treatment rooms. In the rock pools of the public baths by the sea, the steam rises in winter scalding the red rocks. The old hotel Thérmai Sýlla has a rickety lift and a marble staircase down to its splendid basement treatment rooms. These luxuries are reminders of the days when the rich and famous came to take the cure. Other faded Neo-Classical hotels along the seafront also recall the town's days of glory in the late 19th century.



Old Mercedes truck delivering produce

The town has a relaxed atmosphere and in summer the beach is popular with Greek families.

Environs

In the summer a ferry service goes across the bay to **Loutrá Giáltron** where warm

spring water mixes with the shallows of a quiet beach edged by tavernas.

Límni ወ

Λίμνη

87 km (54 miles) NW of Chalkída.

Once a wealthy 19th-century seafaring power, the pleasant town of Límni has elegant houses, cobbled streets and a charming seafront. Just south of the town is the magnificent Byzantine Moní Galatáki, the oldest monastery on Evvoia, etched into the cliffs of Mount Kandíli. Inhabited by nuns since the 1940s, its church is covered with beautiful frescoes. The Last Judgment is shown in particularly gory detail, with some souls frantically climbing the ladder to heaven, while others are dragged mercilessly into the leviathan's jaws.



THE NORTHEAST AEGEAN ISLANDS

THASOS · SAMOTHRAKI · LIMNOS · LESVOS CHIOS · IKARIA · SAMOS

ore than any other archipelago in Greece, the seven major islands of the Northeast Aegean defy easy categorization. Though they are neighbours, sharing a common history of rule by the Genoese and lively fishing industries, the islands are culturally distinct, encompassing a range of landscapes and lifestyles.

Although Sámos and Chíos were prominent in ancient times, few traces of that former glory remain. Chíos offers the region's most compelling medieval monuments, including the Byzantine monastery of Néa Moní and the mastic villages,

while Sámos has a fascinating museum of artifacts from the long-venerated Heraion shrine. In Límnos's capital, Mý rina, you encounter evidence of the Genoese and Ottoman occupations, in the form of its castle and domestic architecture.

Lésvos shares the fortifications and volcanic origin of Límnos, though the former's monuments are grander and its topography more dramatic. To the south, the islands of Sámos, Chíos and Ikaría have mountainous profiles and are forested with



Assumption of the Virgin by Theófilos (1873–1934), Mytilíni's Byzantine Museum, Lésvos

pine, olive and cypress trees. Most of the pines of Thásos were devastated by forest fires in the 1980s, though Samothráki remains unspoilt; its numerous hot springs and waterfalls, as well as the brooding summit of Mount Fengári,

are a counterpoint to the long-hallowed Sanctuary of the Great Gods.

Beaches come in all sizes and consistencies, from the finest sand to melon-sized volcanic shingle. Apart from Thásos, Sámos and Lésvos, package tourism is scarce in the north where summers are shorter. Wild Ikaría, historically a backwater, will appeal mostly to spa-plungers and beachcombers, while its tiny dependency, Foúrnoi, is an ideal do-nothing retreat owing to its convenient beaches and abundant seafood.



Mólyvos harbour, Lésvos, overlooked by the town's 14th-century Genoese castle

Exploring the Northeast Aegean Islands

For its beaches and ancient ruins, both composed of white marble, Thásos is hard to fault, while Samothráki has long been a destination for hardy nature lovers. Less energetic visitors will find Límnos ideal, with picturesque villages and beaches close to the main town. Olive-rich Lésvos offers the greatest variety of scenery but requires time and effort to tour. For first-time visitors to the eastern isles, Sámos is the best touring base, though the cooler climate of Chíos is more attractive, and its main town offers good shopping. Connoisseurs of relatively unspoiled islands will want to sample a slower pace of life on Ikaría, Psará or Foúrnoi.

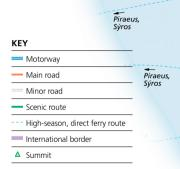





Fishing boat in Mólyvos harbour, Lésvos



Byzantine monastery of Néa Moní, Chíos, seen from the southwest





Volcanic landscape near Kontiás, Límnos



Alexandroúpoli



LOCATOR MAP

GETTING AROUND

Thásos and Samothráki have no airports, but are served by ferries from Alexandroupoli and Kavála on the mainland, while Límnos and Lésvos have air and ferry links with Athens and Thessaloníki. Bus services varv from virtually non-existent on Límnos and Samothráki, or Lésvos's functional schedules. to Thásos's frequent coaches. Chíos. Ikaría and Sámos are served by flights from Athens. and are connected by ferry. Chíos has an adequate bus service but is best explored by car; Sámos has more frequent buses, and is small enough to be toured by motorbike; Ikaría has skeletal public transport and steep roads requiring sturdy vehicles.



Sandy Messaktí beach, Ikaría

вv ADEA

Thásos Θάσος

128

Thásos has been inhabited since the Stone Age, with settlers from Páros colonizing the east coast during the 7th century BC. Spurred by revenues from gold deposits near modern Thásos town, Ancient Thásos became the seat of a seafaring empire, though its autonomy was lost to the Athenians in 462 BC. The town thrived in Roman times, but lapsed into medieval obscurity. Today, the island's last source of mineral wealth is delicate white marble, cut from quarries whose scars are prominent on the hillsides south of Thásos town.



Thásos town harbour, viewed from the agora

Thásos Town 1 Λιμένας 🚯 3,000. 🚞 🚃 👔 25930 23111. Aily. 😭 Pachý s 9 km (6 miles) W.

Modern Liménas, also known as Thásos town, is an undistinguished resort on the coastal plain which has been settled for nearly three millennia. Interest lies in the vestiges

SIGHTS AT A GLANCE

Alykí 🚯 Kástro 6 Megálo Kazavíti 🛽 Moní Archangélou Michaïl 4 Potamiá 🛛 Sotíras 🕢 Thásos Town 1 Theológos 5



of the ancient city and the manner in which they blend into the modern town. Foundations of a Byzantine basilica take up part of the central square, while the road to Panagiá cuts across a vast shrine of Herakles before passing a monumental gateway.

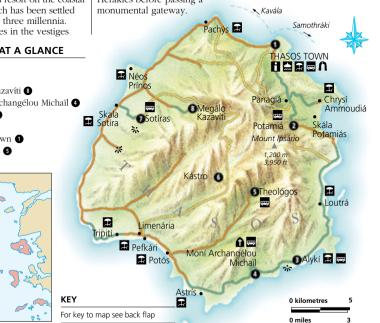


Exterior of the Archaeological Museum, Thásos

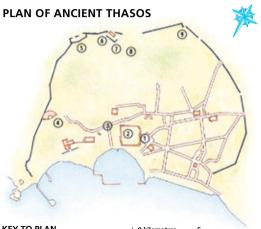
Ancient Thásos

Site & Museum Tel 25930 22180 🗋 Tue–Sun. 🔳 main public hols. Founded in the 7th century BC. Ancient Thásos is a complex series of buildings, only the remains of which can be seen today. French archaeologists have conducted excavations here since 1911; digs were recently resumed at a number of locations in Thásos town The Archaeological Museum. next to the agora, houses treasures from the site.

Well defined by the ruins of four stoas, the Hellenistic and Roman agora covers a vast area behind the ancient military harbour, today the picturesque Limanáki, or fishing port. Though only a few columns have



For hotels and restaurants in this region see pp307–9 and pp333–4



KEY TO PLAN

- 1 Archaeological Museum
- 2 Agora
- 3 Temple of Dionysos
- 4 Theatre
- 5 Citadel
- 6 Walls
- 7 Temple to Athena Poliouchos
- 8 Shrine to Pan
- 9 Gate of Parmenon

been re-erected, it is easy to trace the essentials of ancient civic life, including several temples to gods and deified Roman emperors, foundations of heroes' monuments and the extensive drainage system.

Foundations of a **Temple of Dionysos**, where a 3rd-century BC marble head of the god was found, mark the start of the path up to the acropolis. Partly overgrown by oaks, the Hellenistic **theatre** has spectacular views out to sea. The Romans adapted the stage area for their bloody spectacles; it is now being excavated with the intent of complete restoration.

The ancient **citade**, once the location of an Apollo temple, was rebuilt during the 13th century by the Venetians and Byzantines. It was then ceded by Emperor Manuel II Palaiológos to the Genoese Gatelluzi clan in 1414, who enlarged and occupied it until 1455. Recycled ancient masonry is conspicuous at the south gate-way. By the late 5th century BC, substantial walls of more than 4 km (2 miles) sur-rounded the city, the sections 0 kilometres 5

by the sea having been mostly wrecked on the orders of victorious besiegers in 492 and 462 BC.

Foundations of a **Temple to Athena Poliouchos** (Patroness of the City), dated to the early 5th century BC, are just below the acropolis summit; massive retaining walls support the site terrace. A cavity hewn in the rocky outcrop beyond served

VISITORS' CHECKLIST


👫 16,000. 📩 🚃 Thásos town. 🐼 Panagiá: 15 Aug.



The Gate of Parmenon in the south wall of Ancient Thásos

as a **shrine to Pan** in the 3rd century BC; he is depicted in faint relief playing his pipes.

Behind the summit point, a steep 6th-century BC stairway descends to the **Gate of Parmenon** in the city wall. The gate retains its lintel and takes its name from an inscription "Parmenon Made Me" (denoting its mason), on a nearby wall slab.



Columns of the agora, with the town church in the background

Around Thásos Island



Thásos is just small enough to explore by motorbike, though the bus service along the coastal ring road is good and daily hydrofoils link Thásos town with the western resorts. The best beaches are in the south and east, though the coastal settlements are mostly modern annexes of inland villages.

Sculpture at the Vágis Museum

built after the suppression of piracy in the 19th century.



Boats in the peaceful harbour of Skála Potamiás

Potamiá 2 Ποταμιά

9 km (6 miles) S of Thásos town. 1,000.
Carlo Aily.
Carlo Loutrá 12 km (7 miles) S; Chrysí Ammoudiá 5 km (3 miles) E.

Named after the perennial river in the valley behind, Potamiá is a small village with one of the most popular paths leading to the 1,200-m (3,950-ft) summit of Mount Ipsário. Following bulldozer tracks upstream brings you to the trailhead

for the ascent, which is a 7hour excursion; although the path is waymarked by the Greek Alpine Club, it is in poor condition.

The sculptor and painter Polýgnotos Vágis (1894–1965) was a native of the town, although he emigrated to America at an early age. Before his death, the artist bequeathed most of his works to the Greek state and they are now on display at the small **Vágis Museum**, situated in the village centre. His work has a mythic, dreamlike quality; the most compelling sculptures are representations of birds, fish, turtles and ghostly faces which he carved on to boulders or smaller stones.

间 Vágis Museum Tel 25930 61400. 💟 Tue–Sun.



Blue-washed house in Panagiá **Environs** Many visitors stay and enjoy the traditional Greek food at **Skála Potamiás**, 3 km (2 miles) east of Potamiá, though **Panagiá**, 2 km (1 mile) north, is the most visited of the inland villages. It is superbly situated above a sandy bay,

For hotels and restaurants in this region see pp307–9 and pp333–4


has a lively square and many of its 19th-century houses have been preserved or restored.



29 km (18 miles) S of Thásos town.

Perhaps the most scenic spot on the Thasian shore, the headland at Alvkí is tethered to the body of the island by a slender spit, with beaches to either side. The westerly cove is fringed by the hamlet of Alvkí, which has wellpreserved 19th-century vernacular architecture due to its official classification as an archaeological zone. A Doric temple stands over the eastern bay, while behind it, on the headland, are two fine Christian basilicas, dating from the 5th century, with a few of their columns re-erected.

Local marble was highly prized in ancient times; now all that is left of Alyki's quaries are overgrown depressions on the headland. At sea level, "bathtubs" (trenches scooped out of the rock strata) were once used as evaporators for salt-harvesting.



Moní Archangélou Michaïl, perched on its clifftop

Moní Archangélou Michaïl **4**

Μονή Αρχαγγέλου Μιχαήλ

Overhanging the sea 3 km (2 miles) west of Alykí, Moní Archangélou Michaïl was founded early in the 12th century by a hermit called Luke, on the spot where a spring had appeared at the behest of the Archangel. Now a dependency of Moní Filothéou on Mount Athos in northern Greece, its most treasured relic is a Holy Nail from the Cross. Nuns have occupied the grounds since 1974.

Theológos 6 Θεολόγος

50 km (31 miles) S of Thásos town. 300. E C daily. Potós 10 50 km (6 miles) SW.

Well inland, secure from attack by pirates, Theológos was the Ottoman-era capital of Thásos. Tiered houses still exhibit their typically large chimneys and slate roofs. Generous gardens and courtyards give the village a green and open aspect. A ruined tower and low walls on the hillside opposite are evidence of Theológos's original 16th-century foundation by Greek refugees from Constantinople.



45 km (28 miles) SW of Thásos town. 6. Tripití 13 km (8 miles) W of Limenária.

At the centre of Thásos, 500 m (1,640 ft) up in the mountains, the village of Kástro was even



the grounds since 1974. Slate-roofed house with characteristically large chimney pots, Theologos

more secure than Theológos. Founded in 1403 by Byzantine Emperor Manuel II Palaiológos, it became a stronghold of the Genoese, who fortified the local hill which is now the cemetery. Kástro was slowly abandoned after 1850, when a German minig concession created jobs at Limenária, on the coast below.

This inland hamlet has now been reinhabited on a seasonal basis by sheep farmers. The *kafjeneio*, on the ground floor of the former school, beside the church, shelters the single telephone; there is no mains electricity.




23 km (14 miles) SW of Thásos town. 12 e Skála Sotíra 3 km (2 miles) E.

Facing the sunset, Sotíras has the most alluring site of all the inland villages – a fact not lost on the dozens of foreigners who have made their homes here. Under gigantic plane



Taverna overhung by plane trees in Sotíras village

trees watered by a triple fountain, the tables of a small taverna fill the relaxed balcony-like square. The ruin above the church was a lodge for German miners, whose exploratory shafts still yawn on the ridge opposite.



Traditional stone houses with timber balconies, Megálo Kazavíti

Megálo Kazavíti Μεγάλο Καζαβίτι

22 km (14 miles) SW of Thásos town. 1,650.
Characterization of the second sec

Greenery-shrouded Megálo Kazavíti (officially Ano Prínos) surrounds a central square, which is a rarity on Thásos. There is no better place to find examples of traditional domestic Thasian architecture with its characteristic mainland Macedonian influence: original house features include narrow-arched doorways, balconies and overhanging upper storeys, with traces of the indigo, magenta and ochre plaster pigment that was once commonly used across the Balkans.

132

Samothráki Σαμοθοάκη

A. 2,700. Republication of the second second


With virtually no level terrain. except for the western cape, Samothráki is synonymous with the bulk of Mount Fengári. In the Bronze Age the island was occupied by settlers from Thrace. Their religion of the Great Gods was incorporated into the culture of the Greek colonists in 700 BC, and survived under Roman patronage until the 4th century AD. The rawness of the weather seems to go hand in hand with the brooding landscape, making it easy to see how belief in the Great Gods endured.

Chóra

Lying 5 km (3 miles) east of Kamariótissa, the main port of the island, Chóra is the capital of Samothráki. The town almost fills a pine-flecked hollow which renders it invisible from the sea.

With its labyrinthine bazaar, and cobbled streets threading past sturdy, tile-roofed houses, Chóra is the most handsome village on the island. A broad central square with two tavernas provides an elegant vantage point.

looking out to sea beyond the Genoese **castle**. Adapted from an earlier Byzantine fort, little other than the castle's gate-



The town of Chóra with the remains of its Genoese castle in the background

way remains, though more substantial fortifications can be found downhill at Chóra's predecessor, **Palaiópoli**; here

Sanctuary of the Great Gods Ερείπια του Ιερού των Μεγάλων Θεών

The sanctuary of the Great Gods on Samothráki was, for almost a millennium, the major religious centre of ancient Aeolia, Thrace and Macedonia. There were similar shrines on Límnos and Ténedos, but neither commanded the following or observed the same rites as the one here. Its position in a canyon at the base of savage, plunging crags on the northeast slope of Mount Fengári was perhaps calculated to inspire awe; today, though thickly overgrown, it is scarcely less impressive. The sanctuary was expanded and improved in Hellenistic times by Alexander's descendants, and most of the ruins visible today date from that period.

Nike Fountain

A marble centrepiece, the Winged Victory of Samotbråki, once decorated the fountain. It was discovered by the French in 1863 and is now on display in the Louvre, Paris.

The stoa is 90 m (295 ft) long and dates to the early 3rd century BC.

Hall for votive offerings



The theatre held performances of sacred dramas in July, during the annual festival.

Hieron

The second stage of initiation, epopteia, took place bere. In a foresbadowing of Christianity, this involved confession and absolution followed by baptism in the blood of a sacrificed bull or ram. Rites took place in an old Thracian dialect until 200 BC.

For hotels and restaurants in this region see pp307–9 and pp333–4


three Gatelluzi (*see p138*) towers of 1431 protrude above the extensive walls of the ancient town.

Around the Island

Easy to get around by bike or on foot, Samothráki has several villages worth visiting on its southwest flank, lost in olive groves or poplars. The north coast is moister, with plane, chestnut and oak trees lining the banks of several rivers. Springs are abundant, and waterfalls meet the sea at Kremastá Nerá to the south. Stormy conditions compound the lack of adequate harbours.

Thérma has been the island's premier resort since the Roman era, due to its hot springs and lush greenery. You





Three Gatelluzi towers at ancient Palaiópoli

can choose among two rustic outdoor pools of about 34° C (93° F), under wooden shelters; an extremely hot tub of 48° C (118° F) in a cottage, only for groups; and the rather sterile modern bathhouse at 39° C (102° C). Cold-plunge fans will find rock pools and low waterfalls 1.5 km (1 mile) east at **Krýa Váthra**. These

Arsinoeion

At over 20 m (66 ft) across, this rotunda is the largest circular building known to have been built by the Greeks. It was dedicated to the Great Gods in the 3rd century BC. are not as impressive or cold as the ones only 45 minutes' walk up the Foniás canyon, 5 km (3 miles) east of Thérma.

The highest summit in the Aegean, at 1,600 m (5,250 ft), is the granite mass of **Mount Fengári**. Although often

covered with cloud, it serves year round as a seafaring landmark and the views from the top are superb. In legend, the god Poseidon watched the Trojan War from this mountain. The peak is usually climbed from Thérma as a 6-hour round trip, though there is a longer and easier route up from Profitis Ilías village on its southwest flank.

VISITORS' CHECKLIST

6 km (4 miles) NE of Kamariótissa. to Palaiópoli. Site & Museum Tel 25510 41474. 8:30am-3pm (site till 8:30pm May-Sep) Tue-Sun. main public hols.

Sanctuary of Anaktoron

This building was where myesis, the first stage of initiation into the cult, took place. This involved contact with the kabiri mediated by prior initiates.



The Temenos

is a rectangular space where feasts were probably held.

Small theatre

theatre

The Propylon (monumental gate) was dedicated by Ptolemy II of Egypt in 288 BC.

Museum

DEITIES AND MYSTERIES OF SAMOTHRAKI

When Samothráki was colonized by Greeks in 700 BC, the settlers combined later Olympian deities with those they found here. The principal deity of Thrace was Axieros, the Great Mother, an earth goddess whom the Greeks identified with Demeter, Aphrodite and Hekate. Her consort was the fertility god Kadmilos and their twin offspring were the *kabiri* – a Semitic word meaning "Great Ones" which soon



came to mean the entire divine family. These two deities were later recognized as the *dioskouri* Castor and Pollux, whose emblems were snakes and a star. The cult was open to all comers of any age or gender, free or slave, Greek or barbarian. Details of the mysteries are unknown as adherents

The twin *kabiri*, Castor and Pollux honoured a vow of silence.

Límnos Λήμνος

The mythological landing place of Hephaistos, the god of metalworking cast out of Olympos by Zeus, Límnos is appropriately volcanic; the lava soil crumbles into broad beaches and grows excellent wine and herbal honey. Controlling the approaches to the Dardanelles, the island was an important outpost to both the Byzantines and the Turks, under whom it prospered as a trading station. The Greek military still controls much of the island, but otherwise it is hard to imagine a more peaceful place.





Mýrina

Successor to ancient Mýrina Límnos's second town in antiquity, modern Mýrina sprawls between two sandy bays at the foot of a rocky promontory. Not especially touristed, it is one of the more pleasant island capitals in the North Aegean, with cobbled streets, an unpretentious bazaar and

imposing, late-Ottoman houses. The most ornate of these cluster behind the northerly beach, Romeíkos Gialós, which is also the centre of the town's nightlife. The south beach, Toúrkikos Gialós, extends beyond the compact fishing port with its half-dozen quavside tavernas. The only explicitly Turkish relic is a fountain on Kída, inscribed with Turkish calligraphy, from which delicious potable water can still be drawn.

Housed in an imposing 19th-century mansion behind Romeikos Gialós, the recently redesigned Archaeological Museum

is exemplary in its display of artifacts belonging to the four main ancient cities of Límnos. The most

VISITORS' CHECKLIST

🚯 12.000. 🔀 22 km (14 miles) NE of Mýrina. 🔛 Mýrina. Plateía Kída, Mýrina, 🚹 Town Hall on the waterfront Mýrina (22540 22996). 🐼 15 Aug.

Pláka


prestigious items have been sent to Athens, however, leaving a collection dominated by pottery shards which may only interest a specialist. The most compelling ceramic exhibits are a pair of votive lamps in the form of sirens from the temple at Ifaisteía. while metalwork from Polióchni is represented by bronze tools and a number of decorative articles. Spread across the headland, and overshadowing Mýrina, the kástro boasts the most dramatic position of any North Aegean stronghold. Like others in the region, it was in turn an ancient acropolis and a Byzantine fort, fought over

and refurbished by Venetians and Genoese until the Ottomans took the island in 1478. Though dilapidated, the kástro makes a rewarding evening climb for views over western Límnos.



Mýrina harbour, overlooked by the kástro in the background

For hotels and restaurants in this region see pp307-9 and pp333-4



The volcanic landscape of Límnos, viewed from the village of Kontiás


Around the Island

Though buses run from Mýrina to most villages in summer. the best way to travel around Límnos is by car or motorbike: both can be hired at Mýrina. Southeast from Mýrina, the road leads to Kontiás, the third-largest settlement on Límnos, sited between two volcanic outcrops supporting the only pine woods on the island. Sturdily constructed. red-tiled houses, including some fine belle époque mansions, combine with the landscape to make this the island's most appealing inland village.

The bay of **Moúdros** was Commonwealth headquarters during the ill-fated 1915 Gallipoli campaign. Many casualties were evacuated to hospital here: the unlucky ones were laid to rest a short walk east of Moúdros town on the road to Roussopoúli. With 887 graves, this ranks as the largest Commonwealth cemetery from either world war in the Greek islands; 348 more English-speaking servicemen lie in another graveyard across the bay at Portianoú.

Founded just before 3000 BC, occupying a clifftop site near the village of Kaminia, the fortified town of **Poliochni** predates Troy on the coast of Asia Minor just across the water. Like Troy, which may have been a colony, it was levelled in 2100 BC by an earthquake. It was never resettled. The suddenness of the catastrophe gave many people no time to escape skeletons were unearthed among the ruins. Polióchni was noted for its metalsmiths. who refined and worked raw ore from Black Sea deposits. and shipped the finished objects to the Cyclades and Crete. A hoard of gold jewellery, now displayed in Athens, was found in one of the houses. Italian archaeologists continue the excavations every summer, and have penetrated four distinct lavers since 1930.

The patron deity of Límnos was honoured at Ifaisteía, situated on the shores of Tigáni Bay. This was the largest city on the island until the Byzantine era. Most of the site has yet to be completely revealed. Currently, all that is visible are outlines of the Roman theatre, parts of a necropolis and foundations of Hephaistos's temple.



Looking down on the remains of a Roman theatre, Ifaisteía

Rich grave offerings and pottery found on the site can be seen in the Mýrina Archaeological Museum.

The ancient site of the **Kabeirio** (Kavírio in modern Greek) lies across Tigáni Bay from Ifaisteía and has been more thoroughly excavated. The Kabeirioi, or Great Gods, were worshipped on Límnos in the same manner as on Samothráki (*see pp132–3*), though at this sanctuary little remains of the former shrine and its adjacent stoa other than a number of column stumps and bases.

Below the sanctuary ruins, steps lead down to a sea grotto known as the Cave of Philoctetes. It takes its name from the wounded Homeric warrior who was supposedly abandoned here by his comrades on their way to Troy until his infected leg injuries had healed.

Outlying Islands

Certainly the loneliest outpost of the North Aegean, tiny, oakcovered **Agios Efstrátios** (named after the saint who was exiled and died here) has scarcely a handful of tourists in any summer. The single port town was damaged by an earthquake in 1967, with dozens of islanders killed; some pre-quake buildings survive above the ferry jetty. Deserted beaches can be found an hour's walk to either side of the port.

Lésvos Λέσβος



Once a favoured setting for Roman holidays, Lésvos, with its thick southern forests and idyllic orchards, was known as the "Garden of the



Aegean" to the Ottomans. Following conquest by them, in 1462, much of the Greek population was enslaved or deported to Constantinople, and most physical traces of Genoese or Byzantine rule were obliterated by both the Turks and the earthquakes the island is prone to. Lésvos has been the birthplace of a number of artists, its most famous child being the great 7thcentury BC lyric poet Sappho.

from Plomári

Pétra

This popular resort takes its name from the buge perpendicular rock at its heart. Steps in the rock lead to an 18thcentury church on the summit **7**

Kalloní

Known mainly for the sardines caught off the coast of nearby Skála Kallonís, this is a crossroads for most of the island's bus routes 3



Antissa

Situated just below a pine grove, this is the largest village in the area. It has several excellent kafeneía in its central square, overshadowed by huge blane trees

Moní Ypsiloú

Straddling the summit of an extinct volcano on the edge of a fossilized forest, 12thcentury Ypsiloú has a museum of ecclesiastical treasures **0**

Mesótopos



Mólyvos

Pétra 7 🚟

Anaxos

Ŧ

🛲 Kalloní 8

Skála Kallonís

to skallonis

G

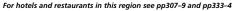
Mor

Leimónos



Sígri

Near the westernmost point of the island, this small chapel stands at the waterfront on the edge of the remote village of Sigri **①** Skála Eresoú One of the largest resorts on the island, the beach at Eresós lies only a short walk from the birthplace of the poet Sappho **Đ**





★ Mólyvos

Kámpos

9

.....

Antissa

Moní Perivolís

Chídira

A

10

12 📟 📰

Moní Ypsiloú

Eresós

11 Síari

The tourist capital of the island, Mólyvos bas a barbour overlooked by a Genoese castle with fine views of Turkey **6**

Skalochóri

/atoússa





Mantamádos This attractive village is famous for both its pottery and the "black" icon at the enormous Moní ton-Taxiarchón

VISITORS' CHECKLIST

 M 90,000.
 8 km (5 miles)

 S of Mytilini.
 Pávlou Kountour

 ióti, Mytilini.
 Mytilini (around island).

 # Mytilini (22510
 42512, eotpytva@otenet.gr).

 # Panigýri at Agiásos: 15 Aug.
 15 Aug.



Sykaminiá The harbour below the hill-town of Sykaminiá, birthplace of modern novelist Strátis Myrivílis, is one of the most picturesque in Greece **3**



f Just outside Mytilíni is a museum Limnos devoted to the work of the painter Theófilos Chatzimichaïl

0 kilometres 10





Sykaminiá Sykaminiá Sykaminiás Sykaminiás Kagiá Lepétymnos 3, 176 ft 4 Mantamádos

Agía Paraskeví

Pigí Thermí

Kólpos Geras

i 🟛 📟

Agios

Charamída

Ermogénis

KEY

MYTILINI 1

/areiá

Ŧ

Ł

Oinoússes 🖌

& Chíos

Widely regarded as

hill-town of the island, Agiásos's main church has an icon supposedly

painted by St Luke 🖲

the most beautiful

Agiásos

3 Agiásos

968 m 3,176 ft

Melínta

100

2 Plomári

Plomári

This large coastal resort, with its Varvagiánnis distillery, is the ouzo capital of Lésvos **2**

æ

Agios Isídoros

STAR SIGHTS

- ★ Mólyvos
- ★ Mytilíni

For key to map see back flap


Mytilíni **1** Μυτιλήνη



Ottoman inscription above the castle gate

Modern Mytilíni has assumed both the name and site of the ancient town. It stands on a slope descending to an isthmus bracketed by a pair of harbours. An examination of Ermoú reveals the heart of a lively bazaar. Its south

end is home to a fish market selling species rarely seen elsewhere, while at the north end the roofless shell of the Gení Tzamí marks the edge of the former Turkish quarter. The Turks ruled from 1462 to 1912 and Ottoman houses still line the narrow lanes between Ermoú and the castle rise. The silhouettes of such *belle époque* churches as Agioi Theódoroi and Agios Therápon pierce the tile-roofed skyline.



The dome of Agios Therápon

📥 Kástro

Tel 22510 27970. 🚺 Tue-Sun. main public hols. 🐻 Surrounded by pine groves, this Byzantine foundation of Emperor Justinian (527-65) still impresses with its huge curtain walls, but it was even larger during the Genoese era. Many ramparts and towers were destroyed during the Ottoman siege of 1462 - an Ottoman Turkish inscription can be seen at the south gate. Over the inner gate the initials of María Palaiologína and her husband Francesco Gatelluzi a Genoan who helped John Palaiológos regain the Byzantine throne - complete the resumé of the castle's various occupants. The ruins include those of the Gatelluzi palace, a Turkish medresse (theological school) and a dervish cell; a Byzantine cistern stands by the north gate.

Argýris Eftaliótis. New wing: Corner of 8 Noemvríou & Melínas Merkoúri. Tel 22510 28032. Tue-Sun. main public hols. [25] & tésvos's archaeological collection occupies a belle époque mansion and a small annexe in its back garden. The most famous exhibits are Roman villa mosaics. Neolithic finds from the 1929–33 British excavations at Thermí, just north of town, can also be seen, while the garden contains grave stelae. A new building nearby dis-

Archaeological Museum

plays additional finds.

Agios Therápon. **Tel** 22510 28916. *mid-May-mid-Oct: Mon-Sat.*
This ecclesiastical museum is

devoted almost entirely to exhibiting icons. The collection ranges from the 13th to the 18th century and also includes a more recent, folk-style icon by Theófilos Chatzimichaïl.

Environs The Theófilos

Museum, 3 km (2 miles) south, in Vareiá village, offers four rooms of canvases by Theófilos Chatzi-michaïl (1873–1934), the Mytilíni-born artist. All were commissioned by his patron Tériade in 1927 and created over


VISITORS' CHECKLIST

30,000. ▲ 8 km (5 miles) S.
 Aristárchou 6 (22510 42512).
 Aristárchou 5 (22510 42512).
 Agios Ermogénis 12 km
 (7 miles) S; Charamida 14 km
 (9 miles) S.

the last seven years of the painter's life. Theófilos detailed the fishermen, bakers and harvesters of rural Lésvos and executed creditable portraits of personalities he met on his travels. For his depictions of historical episodes or landscapes beyond his experience, Theófilos relied on his imagination. The only traces of our age are occasional aeroplanes or steamboats in the background of his landscapes.

Just along the road is the **Tériade Museum**, housing the collection of Stratis Eleftheriádis – a local who emigrated to Paris in the early 20th century, adopting the name Tériade. He became a publisher of avant-garde art and literature. Miró, Chagall, Picasso, Léger and Villon were some of the artists who took part in his projects.

Theófilos Museum
 Mikrás Asías, Vareiá. Tel 22510 41644.
 Tue-Sun. mtextbf{min public hols. mtextbf{min publ



Daphnis and Chloe, by Marc Chagall (1887– 1984), in the Tériade Museum

For hotels and restaurants in this region see pp307-9 and pp333-4

Olive Growing in Greece

The Cretan Minoans are thought to have been the first people to have cultivated the olive tree, around 3800 BC. The magnificent olive groves of modern Greece date back to 700 BC, when olive oil became a valuable export commodity.

According to Greek regend, Branch of Athena, goddess of peace as ripening olives well as war, planted the first

olive tree in the Athenian Acropolis – the olive has thus become a Greek



Olive groves on Lésvos largely date from after a killing frost in 1851. The best olives come from the billside plantations between Plomári and Agiásos, founded in the 18th century by local farmers desiring land relatively inaccessible to Turkish tax collectors.

> Greek olive oil, greenish-yellow after pressing, is believed by the Greeks to be of a higher quality than its Spanish and Italian counterparts, owing to botter, drier summers which promote low acid levels in olive fruit.

TYPES OF OLIVE

From the mild fruits of the Ionians to the small, rich olives of Crete, the Greek islands are a paradise for olive lovers.

Elitses are small, . sweetly flavoured olives from the island of Crete.

Tsakistés are picked young and lightly cracked before curing in brine.

Throúmpes are a true taste of the countryside, very good as a simple *mezés* with olive-oil bread.

symbol for peace. The 11 million or so olive trees on Lésvos are reputed to be the most productive oil-bearing trees in the Greek islands; Crete produces more and better-quality oil, but no other island is so dominated by olive monoculture. The fruits can be cured for eating throughout the year, or pressed to provide a

nutritious and versatile oil; further crushing yields oil for soap and lanterns, and the pulp is a good fertilizer.

In myth, the olive is a virgin tree, sacred to Athena, tended only by virgin males. Its abundant barvest bas been celebrated in verse, song and art since antiquity. This vase shows three men shaking olives from a tree, while a fourth gathers the harvest into a basket



rs eet.

The olive harvest on Lésvos takes place from late November to late December. Each batch is brought to the local elaiotriveío (olive mill), ideally within 24 bours of being picked, pressed separately and tested for quality.

> Kalamáta, the most famous Greek olive, is glossy-black, almondshaped and cured in red-wine vinegar.

Thásos olives are saltcured and have a strong flavour that goes well with cheese.

lonian greens are mild, mellowflavoured olives, lightly brine-cured.

Around Eastern Lésvos



Miraculous icon of Agiásos Eastern Lésvos is dominated by the two peaks of Lepétymnos in the north and Olympos in the south, both reaching the same height of 968 m (3,176 ft). Most of the island's pine forests and olive groves are found here, as well as the two major resort areas and the most populous villages after the port and capital. There are also several thermal spas, the most enjoyable being at Loutrá Eftaloús, near Mólvyos.

With an early start from Mytilini, which

provides bus connections to all main towns and villages, the east of the island can be toured in a single day.

Plomári 2 Πλωμάρι

42 km (26 miles) SW of Mytilíni. 3,600.
→ Mon–Sat. Agios Isídoros, 3 km (2 miles) NE; Melínta, 6 km (4 miles) NW.

Plomári's attractive houses spill off the slope above its harbour and stretch to the banks of the usually dry Sedoúntas river which runs through the central commercial district. The houses date mostly from the 19th century, when Plomári became wealthy through its role as a major shipbuilding centre. Today, Plomári is known as the island's "ouzo capital", with five distilleries in operation, the most famous being Varvagiánnis.

Agiásos 🕑 Αγιάσος

Hidden in a forested ravine beneath Mount Olympos, Agiásos is possibly the most beautiful hill-town on Lésvos. It began life in the 12th century as a dependency of the central monastic church of the **Panagia Vrefokratoússa** which was constructed to enshrine a miraculous icon reputed to have been painted by St Luke

After exemption from taxes by the Sultan during the 18th century. Agiásos swelled rapidly with Greeks fleeing hardship elsewhere on the island. The town's tiled houses and narrow cobbled lanes have changed little in recent years, except for stalls of locally crafted souvenirs which line the way to the church with its belfry and surrounding bazaar. The presence of shops built into the church's foundations. with rents going towards its upkeep, is an ancient arrangement. It echoes the countryfair element of the traditional religious panigýria (festivals), where pilgrims once came to buy and sell as well as perform devotions. Agiásos



Plomári, viewed from the extended jetty

For hotels and restaurants in this region see pp307–9 and pp333–4

ouzo

Ouzo is the Greek version of a spirit found throughout the Mediterranean. The residue of grape skins left over from wine-pressing is boiled in a copper still to make a distillate originally called raki. The term ouzo may derive from the Italian uso Massalia, used to label early shipments leaving the Ottoman Empire for Marseille. Todav it means a base of raki flavoured with star anise or fennel. Ouzo's alcohol content varies from 38-48 per cent, with 44 per cent considered the mini-

mum for a quality product. When water is added, ouzo turns milky white – this results from the binding of anethole, an aromatic compound found in fennel and anise.

musicians are hailed as the best on Lésvos – they are out in force during the 15 August festival of the Assumption of the Virgin, considered one of the liveliest in Greece. The pre-Lenten carnival is also celebrated with verve at Agiásos; there is a special club devoted to organizing it.

Mantamádos ④ Μανταμάδος

36 km (22 miles) NW of Mytilíni. ↑ 1,500. → Mon–Sat. Tsónia, 12 km (7 miles) N.

The attractive village of Mantamádos is famous for its pottery industry and the adjacent Moní Taxiarchón. The existing monastery dates from the 17th century and houses a black icon of the Archangel Michael, reputedly made from mud and the blood of monks slaughtered in an Ottoman raid. A bull is publicly sacrificed here on the third Sunday after Easter and its meat eaten in a communal stew, the first of several such rites on the island's summer festival calendar. Mantamádos ceramics come in a wide



Fishing boats at Mólyvos harbour with the castle in the background

range of sizes and colours, from giant *pythária* (olive oil containers) to smaller *koumária* (ceramic water jugs).

Sykaminiá Suκαμινιά

46 km (29 miles) NW of Mytilíni. 300. Reg Mon–Sat. Rágia 4 km (2 miles) E; Skála Sykaminiás, 2 km (1 mile) N.

Flanked by a deep valley and overlooking the straits to the Asia Minor coast. Sykaminiá has the most spectacular position of any village on Mount Lepétymnos, which stands at a height of 968 m (3,176 ft). Novelist Efstrátios Stamatópoulos (1892-1969). known as Strátis Myrivílis, was born close to the atmospheric central square. The jetty church. which featured in his novel The Mermaid Madonna. can be seen down in Skála Svkaminiás. One of Skála's tavernas is named after the mouriá or mulberry tree in which Myrivílis slept on hot summer nights.

Mólyvos (Míthymna) 6 Μόλυβος (Μήθυμνα)

Situated in a region celebrated in antiquity for its vineyards, Mólyvos is the most popular and picturesque town on Lésvos. It was the birthplace of Arion, the 7th-century BC poet, and the site of the grave of Palamedes, the Achaian warrior buried by Achilles. According to legend, Achilles besieged the city until the king's daughter fell in love with him and opened the gates - though he killed her for her treachery. There is little left of the ancient town apart from the tombs excavated near the tourist office but its ancient name Míthymna, has been revived and is used as an alternative to Mólvvos (a Hellenization of the Turkish "Molova"). Artifacts from Ancient Míthymna are on display in the Archaeological Museum in Mytilíni town (see p138).


Before 1923 over a third of the population was Muslim, forming a landed gentry who built many sumptuous threestorey town houses and graced Mólyvos with a dozen street fountains, some of which retain original ornate inscriptions. The mansions, or archontiká, are clearly influenced by eastern architecture (see p22); the living spaces are arranged on the top floor around a central stairwell, or chagiáti - a design which had symbolic, cosmological meaning in the original Turkish mansions from which it was taken. The picturesque harbour and cobbled lanes of tiered stone houses are all protected by law; any new development must conform architecturally with the rest of the town.

Overlooking the town, and affording splendid views of the Turkish coast stands a sizeable Byzantine kástro The castle was modified by the Genoese adventurer Francesco Gatelluzi (see p138) in 1373, though it fell into Turkish hands during the campaign of Mohammed the Conqueror in 1462 Restored in 1995 the castle still retains its wood and iron medieval door and a Turkish inscription over the lintel. During summer. the interior often serves as a venue for concerts and plays.


A boatyard operates at the fishing harbour, a reminder of the days when Mólyvos was one of the island's major commercial ports.


Kástro

Tel 22530 71803. May–Oct: 8:30am– 3pm Tue–Sun; Jun–Sep: 8am– 7pm Tue–Sun. main public hols.



Colourfully restored Ottoman-style houses in Mólyvos





Around Western Lésvos

Though mostly treeless and craggy, western Lésvos has a severe natural beauty, broken by inland villages, beach resorts and three of Lésvos's most important monasteries. Many of the island's famous horses are bred in this region, and where the streams draining the valleys meet the sea, reedy oases form behind the sand providing a haven for bird-watchers during spring. Bus schedules are too infrequent for touring the area, but cars can be hired at Mólyvos.



Tiered houses of the village of Skalochóri

Pétra 🕖 Πέτρα

The village of Pétra takes its name (meaning "rock") from the volcanic monolith at its centre. By its base is the 16thcentury basilica of **Agios Nikólaos**, still with its original frescoes, while a flight of 103 steps climbs to the 18thcentury church of **Panagía Glykofiloúsa** church. The **Archontikó Vareltzídainas**, one of the last of the Ottoman dwellings once widespread

on Lésvos *(see p141)*, is also 18th century.

Archontikó Vareltzídainas
 Sapphous. Tel 22530 41510.
 Tue-Sun. main public hols.

Kalloní ⑧ Καλλονή

40 km (25 miles) NW of Mytilíni. M 1,600.
→ Mon–Sat. Skála Kallonís 2 km (1 mile) S.

An important crossroads and market town, Kalloní lies 2 km (1 mile) inland from its namesake gulf. Sardines are netted at the beach of **Skála Kallonís**.

Environs

In 1527, the abbot Ignatios founded **Moní Leimónos**, the second most important monastery on Lésvos. You can still view his cell, maintained as a shrine. A carved wood ceiling, interior arcades and a holy spring distinguish the central church. Moní Leimónos also has various homes for the infirm, a mini-zoo and two museums: one ecclesiastical and one of folkloric miscellany.

Antissa 9 Avtioga

76 km (47 miles) NW of Mytilíni. 1,410. 📾 🍚 daily. Kámpos 4 km (2.5 miles) S.

The largest village of this part of Lésvos. Antissa merits a halt for its fine central square alone, in which a number of cafés and tavernas stand overshadowed by three huge plane trees. The ruins of the eponymous ancient city, destroved by the Romans in 168 BC, lie 8 km (5 miles) below by road, near the remains of the Genoese Ovriókastro. This castle stands on the shore, east of the tiny fishing port of Gavathás and the long sandy beach of Kámpos.

Environs

Although, unlike Antissa, there is no view of the sea, **Vatoússa**, 10 km (6 miles) east, is the area's most attractive village. Tiered **Skalochóri**, another 3 km (2 miles) north, does overlook the north coast and – like most local villages – has a ruined mosque dating to the days before the 1923 Treaty of Lausanne (*see p43*).

Hidden in a lush river valley, 3 km (2 miles) east of Antissa, stands the 16th-century **Moní Perivolís**, situated in the middle of a riverside orchard. The narthex features three 16th-century frescoes, restored in the 1960s: the apocalyptic the *Earth and Sea Yield Up Their Dead*, the *Penitent Thief of Calvary* and the *Virgin* (flanked by Abraham). The interior is lit by daylight only, so it is advisable to visit the monastery well before dusk.




Frescoes adorning the narthex of Moní Perivolís

For hotels and restaurants in this region see pp307-9 and pp333-4

Moní Ypsiloú **Φ** Μονή Υψηλού

62 km (39 miles) NW of Mytilíni. **Tel** 22530 56259. Odaily.

Spread across the 511-m (1.676-ft) summit of Mount Ordymnos an extinct volcano Moní Ypsiloú was founded in the 12th century and is now home to just four monks. It has a handsome double gate and a fine wood-lattice ceiling in its katholikón (main church) beside which a rich exhibition of ecclesiastical treasures can be found. In the courtward outside stand a number of fragments of petrified trees. The patron saint of the monastery is John the Divine (author of the book of Revelation), a typical dedication for religious communities located in such wild forbidding scenery.



Triple bell tower of Moní Ypsiloú

Environs

The main entry to Lésvos's **petrified forest** is just west of Ypsiloú. Some 15 to 20 million years ago, Mount Ordymnos erupted, beginning the process whereby huge stands of sequoias, buried in the volcanic ash, were transformed into stone.

Sígri ① Σίγρι

93 km (58 miles) NW of Mytilíni.

An 18th-century Ottoman castle and the church of Agía Triáda dominate this sleepy port, protected from severe weather by long, narrow Nisópi island. Sígri's continuing status as a naval base has discouraged tourist development, though it has a couple of small beaches; emptier ones are only a short drive away.



The peaceful harbour of Sígri

Skála Eresoú 🕑 Σκάλα Ερεσού

89 km (55 miles) W of Mytilíni town.

Extended beneath the acropolis of ancient Eresós, the wonderful, long beach at Skála Eresoú supports the island's third-largest resort. By climbing the acropolis hill, you can spot the ancient jetty submerged in the modern fishing anchorage. Little remains at the summit, but the Byzantine era is represented in the ancient centre by the foundations of the basilica of **Agios Andreás**; its 5th-century mosaics await restoration.

Environs

The village of **Eresós**, 11 km (7 miles) inland, grew up as a refuge from medieval pirate raids; a vast, fertile plain extends between the two settlements. Two of Eresós's most famous natives were the philosopher Theophrastos, a pupil of Aristotle *(see p59)*, and Sappho, one of the greatest poets of the ancient world.

SAPPHO, THE POET OF LESVOS

One of the finest lyric poets of any era, Sappho (c.615–562 BC) was born, probably at Eresós, into an aristocratic family and a society that gave women substantial freedom. In her own day, Sappho's poems were known across the Mediterranean, though Sappho's poetry was to be suppressed by the church in late antiquity and now survives only in short quotations and on papyrus scraps. Many of her poems were also addressed to women, which has prompted speculation about Sappho's sexual orientation. Much of her work was inspired by female companions: discreet homosexuality was unremarkable in her time. Even



less certain is the manner of her death; legend asserts that she fell in love with a younger man whom she pursued as far as the isle of Lefkáda. Assured that unrequited love could be cured by leaping from a cliff, she did so and drowned in the sea: an unlikely, and unfortunate, end for a poet reputed to be the first literary lesbian.

Chíos

Χίος

Although Chíos has been prosperous since antiquity, today's island is largely a product of the Middle Ages. Under the Genoese, who controlled the highly profitable trade in gum mastic (*see pp148–9*), the island became one of the richest in the Mediterranean. It continued to flourish under the Ottomans until March 1822, when the Chians became the victims of one the worst massacres (*see p151*) of the Independence uprising. Chíos had only partly recovered when an earthquake in 1881 caused severe damage, particularly in the south.

Chíos Town **①** Χίος

25,000. Republication of the product o

Chíos town, like the island, was settled in the Bronze Age and was colonized by the Ionians from Asia Minor by the 9th century BC. The site was chosen for its convenient position for travelling to the Turkish mainland opposite, rather than good anchorage: a series of rulers have been obliged to construct long breakwaters as a consequence. Though it is a modernized island capital (few buildings predate the earthquake of 1881), there are a number of museums and other scattered relics from the town's eventful past. Besides the kästro,



For hotels and restaurants in this region see pp307–9 and pp333–4



Shopfront in Chíos town bazaar

the most interesting sights are the lively bazaar at the top of Roïdou, and an ornate Ottoman fountain dating to 1768 at the junction of Martýron and Dimarchías.

📥 Kástro

Maggiora. **Tel** 22710 22819. **d** daily: **b** The most prominent medieval feature of the town is the

kástro, a Byzantine foundation improved by the Genoese

after they acquired Chíos in 1346. Today the kástro lacks the southeasterly sea rampart, which fell prey to developers after the devastating earthouake in

1881. Its most impressive gate is the southwesterly Porta Maggiora; a deep dry moat runs from here around to the northwest side of the walls. Behind the walls, Ottoman-era houses line narrow lanes of what were once the Muslim and Jewish quarters of the town; after the Ottoman conquest, in 1566, Orthodox and Catholics

were required to live outside the walls. Also inside, a disused mosque, ruined Turkish baths and a small

KEY

For key to map see back flap

Sámos

SIGHTS AT A GLANCE

Avgónyma 4 Chíos Town 1 Mastic Villages 2 Moní Moúndon 3 Néa Moní 4 Volissós 5



Chios town waterfront with the dome and minaret of the Mecidiye Mosque

Ottoman cemetery can be found. The latter contains the grave and headstone of Admiral Kara Ali who commanded the massacre of 1822. He was killed aboard his flagship when it was destroyed by the Greek captain Kanáris.



Porta Maggiora, the southwesterly entrance to the kástro

🔊 Justiniani Museum

Kástro. **Tel** 22710 22819. 🚺 Tue–Sun. 🗑 main public hols. 🐼 This collection is devoted to religious art and includes a 5th-century AD floor mosaic rescued from a neglected Chian chapel. The saints featured on the icons and frescoes include Isídoros, who is said to have taught the islanders how to make liqueur from mastic (see pp148-9), and Matrona, a martyr of Roman Ankara whose veneration here was introduced by refugees from Asia Minor after 1923.

Byzantine Museum

Plateía Vounakiou Tel 22710 26866 👅 for renovation until 2007 🌃 Though called the Byzantine Museum, this is little more than an archaeological warehouse and restoration workshop. It is housed within the only mosque to have survived intact in the East Aegean, the former Mecidive Cami, which still retains its minaret A number of Jewish. Turkish and Armenian gravestones stand propped up in the courtvard. attesting to the multiethnic population of the island during the medieval period.

Philip Argéntis Museum

Koraïs 2. Tel 22710 44246. 8am–2pm Mon–Fri, 5–7:30pm Fri. 8am–noon Sat. 🕼 Endowed in 1932 by a member of a leading Chian family and occupying the floor above the Koraïs library, this collection features rural wooden implements, plus examples of traditional embroidery and costumes. Also on view, alongside a number of portraits of the Argéntis family, are rare engravings of islanders and numerous copies of the Massacre at Chíos by Delacroix (1798-1863). This painting, as much as any journalistic dispatch, aroused the sympathy of Western Europe for the Greek revolutionary cause (see pp42-3). The main core of

VISITORS' CHECKLIST

₩ 45,000. X 4 km
 (2 miles) S of Chios town.
 Chios town.
 Chios town.
 Chios town (22710 44389).

the Koraïs library, situated on the ground floor, consists of a number of books and manuscripts bequeathed by the cultural revolutionary and intellectual Adamántios Koraïs (1748–1833); these include works given by Napoleon.

Environs

The fertile plain known as the **Kámpos** extends 6 km (4 miles) south of Chíos town. The land is crisscrossed by a network of unmarked lanes which stretch between high stone walls that betray nothing of what lies behind. However, through an ornately arched gateway left open, you may catch a glimpse of what were once the summer estates of the medieval Chian aristocracy.

Several of the mansions were devastated by the 1881 earthquake, but some have been restored with their blocks of multicoloured sandstone arranged so that the different shades alternate. Many of them still have their own waterwheels, which were once donkey-powered and drew water up from 30-m (98-ft) deep wells into open cisterns shaded by a pergola and stocked with fish. These freshwater pools, which are today filled by electric pumps, still irrigate the vast orange.

lemon and tangerine orchards for which the region is widely known.



Detail of Delacroix's *Massacres de Chios* (1824) in the Philip Argéntis Museum

Mastic Villages @

Μαστιχοχώρια



Armólian pottery

The 20 settlements in southern Chíos known as the *mastichochória*, or "mastic villages", received their name from their most lucrative medieval product. Genoese overlords founded the villages well inland as an antipirate measure during the 14th and 15th centuries. Constructed to a design unique in Greece, they share common defensive features made all the more necessary by the island's proximity to the Turks. Though they

were the only villages to be spared in the 1822 massacres (*see p151*), most have had their architecture compromised by both earthquake damage and ill-advised modernization.



Véssa

This is the one village whose regular street plan can easily be seen from above while descending from Agios Geórgios Sykoúsis or Eláta.



Pyrgí

Pyrgí is renowned for its bright houses, many patterned with xystá ("grating") decoration. Outer walls are plastered using black sand and coated with whitewasb. This is then carefully scraped off in repetitive geometric patterns, revealing the black undercoat. An example of this is the church of Agioi Apóstoloi which also has medieval frescoes.

> Armólia One of the smallest and simplest of the mastichochória, Armólia is renowned for its pottery industry.

For hotels and restaurants in this region see pp307-9 and pp333-4

Narrow passages _____ were overarched by flying buttresses, to limit earthquake damage.

Streets followed an intricate grid plan designed to confuse strangers.







Fortification towers guarded each corner of the village.

Houses reached three storeys, with vaulted ceilings except on the top floor.

> Flat roofs of adjacent buildings were ideally of the same height to facilitate escape.




Olýmpoi

Olýmpoi is almost square in layout. Its central tower bas survived to nearly its original beight, and today two cafés occupy its ground floor. Here local men and women can be seen winnowing mastic.

A square tower in the centre of the village was the last refuge in troubled times.

VISITORS' CHECKLIST

28 km (17 miles) SW of Chíos town. M Pyrgí: 1,200; Mestá: 400; Olýmpoi: 350. Mestá. Mávra Vólia & Kómi 5 km (3 miles) SE of Pyrgí.



Vávyloi Pananía

The 13th-century Byzantine church of Panagía tis Krínis, on the edge of the village, is famed for its frescoes and its alternating courses of stone- and brickwork.

MASTIC PRODUCTION

The mastic bush of southern Chíos secretes a resin or gum that, before the advent of petroleum-based products, formed the basis of paints, cosmetics and medicines. Today it is made into chewing gum, liqueur and even toothpaste. About 300 tonnes of gum are harvested each summer through incisions in the bark, which weep resin "tears"; once solidified a day later, the resin is scraped off and spread to air-cure on large trays.

The outer circuit of houses doubled as a perimeter wall.



Mastic bush bark and crystals



Crystals separated from the bark

MESTA

Viewed here from the southwest, Mestá is considered the best preserved of the mastic villages. It has the most even roof heights and still retains its perimeter corner towers.



Taxiárchis Church Mestá's 19th-

Mesta's 1900century cburch, the largest on Chíos, dominates the central square. The atmospheric interior bas a fine carved altar screen.

Néa Moní 🛛

Νέα Μονή

150



St Anne mosaic, inner narthex

Hidden in a wooded valley 11 km (7 miles) west of Chíos town, the monastery of Néa Moní and its mosaics – some of Greece's finest – both date from the 11th century. It was established by Byzantine Emperor Constantine IX Monomáchos in 1042 on the site where three hermits found an icon of the Virgin. It reached the

height of its power after the fall of the Byzantine Empire, and remained influential until the Ottoman reprisals of 1822. Néa Moní has now been a convent for decades, but when the last nun dies it is to be taken over again by monks.



Néa Moní, viewed from the west

The belfrv is a

modern structure, added after the 1881 earthquake. St Joachim

mosaic



Narthex

Seen here with the main church dome in the background, the narthex contains the most complex mosaics. Twentyeight saints are depicted, including St Anne, the only woman. The Virgin with Child adorns the central dome.

Ornate marble inlays - were highly prized in the Byzantine Empire.

STAR FEATURES

- ★ Anástasis
- ★ Christ Washing the Disciples' Feet

★ Christ Washing the Disciples' Feet Here Christ washes the feet of Peter, who indicates he wishes his bead and hands also

to be bathed.

For hotels and restaurants in this region see pp307–9 and pp333–4



VISITORS' CHECKLIST

11 km (7 miles) W of Chíos town Tel 22710 79391. - Apr-Oct: 7am-noon, 4-7pm daily: Nov-Mar 7am-noon 4-6nm daily. + 🙃 😓 limited.

The dome was repaired after the 1881 earthquake, though its magnificent Pantokrátor was lost

Descent from the Cross mosaic

Altar screen

The main apse has a mosaic of the Virgin. It is positioned above the walls and represents earthly subjects, while the dome depicts Christ

Byzantine Clock Standing beneath the Crucifixion mosaic, this Armenian-made clock came from Smyrna after its destruction in 1922.



THE MASSACRE AT CHÍOS

After 250 years of Ottoman rule, the Chians joined the Independence uprising in March 1822, incited by Samian agitators. Enraged, the Sultan sent an expedition that massacred 30.000 Chians, enslaved almost twice that number and brutally sacked most of the monasteries and houses. Many Chians fled to Néa Moní for safety, but they and most of the 600 monks were also killed. Just inside the main gate of the monastery stands a chapel containing the bones of those who died here. The savagery of the Turks is amply illustrated by the axe-wounds visible on many skulls, including those of children.



Cabinet containing the skulls of the Chian martyrs of 1822

Betraval in the Garden

A detail of this mosaic shows Peter lopping off the ear of Malchus, the High Priest's servant, following the betrayal of Jesus in Gethsemane. Unfortunately, the Kiss of Judas has been damaged.

St Mark the Evangelist mosaic



The floor is covered with

echo the disciplined archi-

marble segments which

tecture of the nave.

Around Chíos Island



Moní Moúndon

With its verdant, semi-mountainous terrain, edged by rocky cliffs in the south and sandy beaches to the northwest, Chíos is one of the Aegean's most beautiful isles. Roads and public transport radiate in all directions from Chíos town and the best bus service is to be found on the densely populated

southeast coast; to explore anywhere else you need to hire a taxi, car or powerful motorbike.

Avgónyma 4

20 km (12 miles) W of Chíos town.

This is the closest settlement to Néa Moní *(see pp150–51)* and the most beautiful of the central Chian villages, built in a distinct style: less labyrinthine and claustrophobic than the mastic villages, and more elegant than the houses of northern Chíos. The town's name means "clutch of eggs", perhaps after its clustered appearance when viewed from the ridge above. Virtually every house has been tastefully restored in recent years by Greek-Americans with roots here. The medieval pýrgos (tower) on the main square, with its interior arcades, is home to the excellent central taverna

Environs

Few Chian villages are as striking glimpsed from a distance as **Anávatos**, 4 km (2 miles) north of Avgónyma, Unlike Avgónyma, Anávatos has scarcely changed in recent decades; shells of houses blend into the palisade on which they perch, overlooking occasionally tended pistachio orchards. The village was the scene of a particularly traumatic incident during the atrocities of 1822 (see *p151*). Some 400 Greeks threw themselves into a ravine from the 300-m (985-ft) bluff above the village, choosing suicide rather than death at the hands of the Turks

Volissós Βολισσός

40 km (25 miles) NW of Chíos town. 500.
Comparison (1 mile) SW.

Volissós was once the primary market town for the 20 smaller villages of northwestern Chíos, but today the only vestige of its former commercial standing is a single saddlery on the western edge of town. The strategic importance of medieval Volissós is borne out by the crumbled hilltop castle, erected by the Byzantines in the 11th century and repaired



One of the many restored stone houses of Avgónyma

by the Genoese in the 14th. The town's stone houses stretch along the south and east flanks of the fortified hill; many have been bought and restored by Volissós's growing expatriate population.

Environs

Close to the village of Agio Gála, 26 km (16 miles) northwest of Volissós, two 15thcentury chapels can be found lodged in a deep cavern near the top of a cliff. The smaller. hindmost chapel is the more interesting of the two; it is built entirely within the grotto and features a sophisticated and mysterious fresco of the Virgin and Child. The larger chapel, at the entrance to the cave, boasts an intricate carved témblon or altar screen. Agio Gála can be reached by bus from Volissós and admission to the churches should be made via the resident warden who holds the kevs.



The largely deserted town of Anávatos with the few inhabited dwellings in the foreground

For hotels and restaurants in this region see pp307–9 and pp333–4

Moní Moúndon 6 Μονή Μούνδων

35 km (22 miles) NW of Chíos town. **Tel** 22740 21230. additional data and the set of the set of

Founded late in the 16th century, this picturesque monastery was once second in importance to Néa Moní (*see pp150–51)*. The *katholikón* (or central church) has a number of interesting late-medieval murals, the most famous being the *Salvation of Souls on the Ladder to Heaven*. Although the church is only open to the public during the monastery's festival (29 August), the romantic setting makes the stop worthwhile.



Moúndon's Salvation of Souls on the Ladder to Heaven mural

Outlying Islands

Domestic architecture on the peaceful islet of **Oinoússes**, a few miles east of Chíos town, is deceptively humble, for it is the wealthiest territory in Greece. Good beaches can be found to either side of the port, and in the northwest of the island is the Evangelismoú convent, endowed by the Pateras family.

Much of **Psará**, 71 km (44 miles) to the west, was ruined in the Greek War of Independence (*see pp42–3*); as a result, the single town, built in a pastiche of island architectural styles, is a product of the last 100 years. The landscape is still desolate and infertile, though there are good beaches to visit east of the harbour, and Moní Koímisis tis Theotókou in the far north.



The remains of a Hellenistic tower near Fanári, Ikaría

Ikaría Ικαρία

M. 9,000. X ➡ ➡ Agios Kýrikos.
 22750 22202. Fanári 16 km
 (10 miles) NE of Agios Kírvkos.

Lying 245 km (150 miles) south of Chíos, Ikaría is named after the Ikaros of legend who flew too near the sun on artificial wings and plunged to his death in the sea when his wax bindings melted.

Agios Kírykos, the capital and main port, is a pleasant town flanked by two spas, one of them dating to Roman times and still popular with an older Greek clientele. A number of hot baths can be visited at Thérma, a short walk to the northeast, while at Thérma Lefkádas, to the southwest, the springs still well up among the boulders in the shallows of the sea.

About 2 km (1.5 miles) west of Evdilos, a village port on the north coast, lies the village of Kámpos. It boasts a broad, sandy beach and, beside the ruins of a 12th-century church, the remains of a Byzantine manor house can be seen. The building recalls a time when the island was considered a humane place of exile for disgraced noblemen; there was a large settlement of such officials in Kámpos. A small museum contains artifacts from the town of Oinoe, Kámpos's ancient predecessor.

Standing above Kosoíki village, 5 km (3 miles) inland, the Byzantine castle of **Nikariás** was built during the 10th century to guard a pass on the road to Oinoe. The only other wellpreserved fortification is a 3rd-century BC **Hellenistic tower (Drakánou)**, once an ancient lighthouse, near Fanári.

Tiny **Armenistis**, with its surrounding forests and fine beaches, such as Livádi and Messaktí to the east, is Ikaría's main resort. The foundations of a temple to the goddess Artemis Tavropólos (Artemis incarnated as the patroness of bulls) lie 4 km (2 miles) west.

Home to the most active fishing fleet in the East Aegean, the island of **Foúrnoi**, due east of Ikaría, is far more populous and lively than its small size suggests. The main street of the port town, lined with mulberry trees, links the quay with a square well inland, where an ancient sarcophagus sits between the two cafés. Within walking distance lie Kampí and Psilí Ammos beaches.



Coastal town of Agios Kírykos, the capital of Ikaría

Sámos Σάμος

Settled early, owing to its natural richness and ease of access from Asia, Sámos was a major maritime power by the 7th century BC and enjoyed a golden age under the rule of Polykrates (538–522 BC). After the collapse of the Byzantine Empire, most of the islanders fled from pirates and Sámos lay deserted until 1562, when Ottoman Admiral Kiliç Ali repopulated it with returned Samians and other Orthodox settlers. The 19th century saw an upsurge in fortunes made in tobacco trading and shipping. Union with Greece occurred in 1912.



Fishermen at Vathý harbour

SIGHTS AT A GLANCE

Efpalíneio Orygma 2 Heraion 5 Karlóvasi 7 Kokkári 6 Moní Megális Panagías 3 Mount Kerketéfs 5 Pythagóreio 3 Vathý 1

Vathý 1

Βαθύ

5,700. 20 Point Information Informatio Information Informatio Informatio Informatio Information Infor

Though the old village of Ano Vathý existed in the 1600s, today's town is recent; the harbour quarter grew up only after 1832, when the town became the capital of the island. Just large enough to provide all amenities in its bazaar, lower Vathý caters to tourists while cobble-laned Ano Vathý carries on oblivious to the commerce in the streets below.

The Sámos **Archaeological Museum** contains ar tifacts from the excavations at the Heraion sanctuary (*see p156*). Because of the far-flung origins of the pilgrims who visited the shrine, the collection of small votive offerings is one of the richest in Greece – among them are a bronze statuette of an Urartian god, Assyrian figurines and an ivory miniature of

VISITORS' CHECKLIST

 32,000.
 ▲ 4 km (2 miles) W

 of Pythagóreio.
 ▲ Vathý,

 Karlóvasi, Pythagóreio.
 ▲

 ▲ Ú Vathý (22730 28582).
 ▲

 ▲ Wine Festival: August;
 Fishermen's Festival. Pythagóreio:

 June or July.
 Pythagóreio:



Assyrian bronaze horse figurine, Vathý Archaeological Museum

Perseus and Medusa. The largest free-standing sculpture to have survived from ancient Greece is the star exhibit: a 5-m (16-ft) tall marble *koúros* dating from 580 BC and dedicated to the god Apollo.

 Archaeological Museum Kapetán Gymnasiárchou Katevéni. Tel 22730 27469. Tue–Sun. main public hols.





For hotels and restaurants in this region see pp307-9 and pp333-4

Around Sámos Island

Sámos has a paved road around the island, but buses are frequent only between Pythagóreio and Karlóvasi, via Vathý. Vehicle-hire is easy, though many points can be reached only by jeep or foot. In the south and west there are many rough dirt roads where caution is necessary.

Efpalíneio Orygma 🛛

Ευπαλίνειο Όρυγμα

15 km (9 miles) SW of Vathý. **Tel** 22730 61400. Tue–Sun. main public hols. K

Efpalíneio Orvgma (Eupalinos's tunnel) is a 1.040-m (3.410-ft) aqueduct, ranking as one of the premier engineering feats of the ancient world. Designed by the engineer Eupalinos and built by hundreds of slaves between 529 and 524 BC, the tunnel guaranteed ancient Sámos a water supply in times of siege, and remained in use until this century. Eupalinos's surveying was so accurate that. when the work crews met. having begun from opposite sides of the mountain, their vertical error was nil

Visitors may walk along the ledge used to remove rubble from the channel far below. Half the total length is open to the public, with grilles to protect you from the worst drops.

Pythagóreio 3 Πυθαγόρειο

Cobble-paved Pythagóreio, named after the philosopher Pythagoras who was born here in 580 BC, has long been the lodestone of Samian tourism. The extensive foundations and walls of ancient Sámos act as a brake on tower-block construction; the only genuine tower is the 19th-century manor of Lykoúrgos Logothétis, the local chieftain who organized a decisive naval victory over the Turks on 6 August 1824, the date of the Feast of the Transfiguration. Next to this stronghold is the church of the Metamórfosis, built to celebrate the victory. At the far western edge of town are the extensive remains of

Public Construction (1989) by Nikoláos Ikaris, Pythagóreio

Roman Baths, still with a few doorways intact. Further west, the Doryssa Bay luxury complex stands above the silted-in area of the Archaic harbour; all that remains is Glyfáda lake, crossed by a causeway.

Roman Baths
 W of Pythagóreio. *Tel* 22730 61400.
 variable.

Environs

Polykrates protected Pythagóreio by constructing a circuit of walls enclosing Kastrí hill, to a circumference of more than 6 km (4 miles), with 12 gates. The walls were damaged by an Athenian siege of 439 BC, and today are most intact just above Glyfáda, where a fortification tower still stands. Enclosed by the walls, just above the ancient theatre, sits **Monf Panagías Spilianís** with its 100-m (330-ft) cave containing a shrine to the Virgin.

Moní Megális Panagías Μονή Μεγάλης Παναγίας


27 km (17 miles) W of Vathý.

Founded in 1586 by Nílos and Dionýsios two hermits from Asia Minor the monastery of Megális Panagías is the second oldest on Sámos and contains the island's best surviving frescoes from that period. The central church is orientated diagonally within the square compound of cells, now restored, probably built directly above a temple of Artemis which it replaced. Sadly, the area was ravaged by fire in 1990, shortly after the last monk died. Visiting hours depend on the whim of the caretaker.



Fresco of Jesus washing the apostles' feet, Moní Megális Panagías





The single remaining column of Polykrates' temple, Heraion

Heraion **5** Ηραίον

21 km (13 miles) SW of Vathý. **Tel** 22730 95277.
[Indiana Providencia] Tue–Sun.
[Indiana Providencia] Tue–Sun.

A fertility goddess was worshipped here from Neolithic times, though the cult only became identified with Hera after the arrival of Mycenaean colonists (*see pp28–9*), who brought their worship of the Olympian deities with them. The sanctuary's site on floodprone ground honoured the legend that Hera was born under a sacred osier (willow tree) on the banks of the Imvrasos and celebrated her nuptials with Zeus among the osiers here, in the dangerous pre-Olympian days when Kronos still ruled.

A 30-m (98-ft) long temple built in the 8th century BC was replaced in the 6th century BC by a stone one of the Ionic order, planned by Rhoikos, a local architect. Owing to earthquakes, or a design fault, this collapsed during the reign of Polykrates, who ordered a grand replacement designed by Rhoikos's son. Theodoros. He began the new temple in 525 BČ, 40 m (130 ft) west of his father's, recycling building materials from its predecessor. Building continued off and on for many centuries, but the vast structure was never completed. The interior full of votive offerings, was described by visitors in its heyday as a veritable art gallery.

Most of the finds on display at the Archaeological Museum

in Vathý (*see p154*) date from the 8th to the 6th centuries BC, when the sanctuary was at the height of its prestige. The precinct was walled and contained several temples to other deities. though only Hera herself had a sacrificial altar. Pilgrims could approach from the ancient capital along a 4,800-m (15,750-ft) Sacred Way.

Despite diligent 20thcentury German excavations, much of the sanctuary is confusing. Byzantine and medieval masons removed readycut stone for reuse in their buildings, leaving only one column untouched. Early in the 5th century, Christian masons built a basilica dedicated to a new mother figure: the Virgin Mary. Its foundations lie east of the Great Temple.

Kokkári 6 Κοκκάρι

10 km (6 miles) W of Vathý. 🌆 1,000. — Agíou Nikoláou (22730) 92333). 📰 Tsamadoú & Lemonákia 2 km (1 mile) W.

Built on and behind twin headlands, this charming little port takes its name from the shallot-like onions once

Plinth from Polykrater
 temple, Heraion

THE CULT OF HERA

Hera was worshipped as the main cult of a number of Greek cities, including Argos on the mainland, and always at out-of-town sanctuaries. Before the 1st millennium BC, she was venerated in the form of a simple wooden board which was later augmented



Hera, led by peacocks, and depicted on Samian coins

with a copper statue. One annual rite, the Tonaia, commemorated a foiled kidnapping of the wooden statue by Argive and Erruscan pirates. During the Tonaia, the idol would be paraded to the river mouth, bound on a litter of osiers (sacred to Hera), bathed in the sea and draped with gifts. The other annual festival, the Heraia, when the copper statue was dressed in

wedding finery, celebrated
Hera's union with Zeus, and
was accompanied by concerts
and athletic contests. Housed
in a special shrine after the
8th century, the statue of
Hera was flanked by a
number of live peacocks and
sprigs from an osier tree.
Both are shown on Samian
coins of the Roman era
stamped with the image of
the richly dressed goddess.



The beach and harbour of Kokkári, flanked by its twin headlands

surf-battered, but the paved quay and its waterside tavernas are the busy focus of nightlife.

Environs

Though many of Sámos's hillvillages are becoming deserted. Vourliótes is an exception. thriving thanks to its orchards and vinevards. The picturesque central square is one of the most beautiful on the island. with outdoor seating at its four tavernas. Vourliótes is situated at a major junction in the area's network of hiking trails; paths come up from Kokkári. descend to Agios Konstantínos. and climb to Manolátes, which is the trailhead for the ascent of Mount Ampelos, a fivehour round trip.

Karlóvasi 🕤 Καρλόβασι

33 km (20 miles) NW of Vathý. 5,000. 🚔 📾 😭 Potámi 2 km (1 mile) W.

Sprawling, domestic Karlóvasi, gateway to western Sámos and the island's second town divides into four separate districts. Néo Karlóvasi served as a major leather production centre between the world wars, and abandoned tanneries and ornate mansions built on shoewealth can still be seen down by the sea. Meséo Karlóvasi, on a hill across the river, is more attractive, but most visitors stay at the harbour of Limín, with its tavernas and lively boatyard. Above the port, Ano, or Palaió Karlóvasi is

tucked into a wooded ravine, overlooked by the landmark hilltop church of **Agía Triáda**, the only structure in Ano visible from the sea.

Environs

An hour's walk from Ano Karlóvasi, inland from Potámi beach, is the site of a medieval settlement. Its most substantial traces include the 11th-century church of **Metamórfosis**, the oldest on the island, and a Byzantine castle immediately above.

Mount Kerketéfs Όρος Κερκετευς

50 km (31 miles) W of Vathý. en to Marathókampos. November Votsalákia, 2 km (1 mile) S of Marathókampos; Limniónas, 5 km (3 miles) SW of Marathókampos.

Dominating the western tip of Sámos, 1,437-m (4,715-ft) Mount Kerketéfs is the second highest peak in the Aegean after Sáos on Samothráki. On an island otherwise composed of smooth sedimentary rock, the partly volcanic mountain is an anomaly, with jagged rocks and bottomless chasms.

Kerketéfs was first recorded in Byzantine times, when religious hermits occupied some of its caves. Nocturnal glowings at the cave-mouths were interpreted by sailors as the spirits of departed saints, or the aura of some holy icon awaiting discovery. Today, two monasteries remain on Kerketéfs: the 16thcentury **Moní Evangelistrías**, perched on the south slope, and **Moní Theotókou**, built in 1887, tucked into a valley on the northeast side.

Despite recent forest fires, and the paving of a road to remote villages west of the summit, Mount Kerketéfs still boasts magnificent scenery, with ample opportunities for hiking. At Seïtáni Bay on the north coast, a marine reserve protects the Mediterranean monk seal (*see p115*).



Mount Kerketéfs, seen from the island of Ikaría



THE DODECANESE

PATMOS · LIPSI · LEROS · KALYMNOS · KOS · ASTYPALAIA · NISYROS TILOS · SYMI · RHODES · CHALKI · KASTELLORIZO · KARPATHOS

cattered along the coast of Turkey, the Dodecanese are the most southerly group of Greek islands, their bot climate and fine beaches attracting many visitors. They are the most cosmobolitan archipelago, with an eastern influence present in their architecture. They were the last territories to be incorporated into modern Greece.

Due to their distance from Athens and mainland Greece, these islands have been subject to a number of invasions, with traces of occupation left behind on every island. The Classical temples built by the Dorians can be seen on Rhodes. The Knights of St John were the most famous invaders. arriving in 1309 and staving until they were defeated by Suleiman

the Magnificent in 1522. Ottoman architecture is most prominent on larger, wealthier islands, such as Kos and Rhodes. After centuries of Turkish rule, the Italians arrived in 1912 and began a regime of persecution. Mussolini built many imposing public buildings, notably in the town of Lakkí on Léros. After years of occupation, the islands were finally united with the Greek state in 1948.


Geographically, the Dodecanese vary dramatically in character: some are dry, stark and barren, such as Chálki and Kásos, while Tílos and volcanic Nísyros are fertile and green. Astypálaia and Pátmos, with their whitewashed houses.

A statue at Mandráki harbour in Rhodes

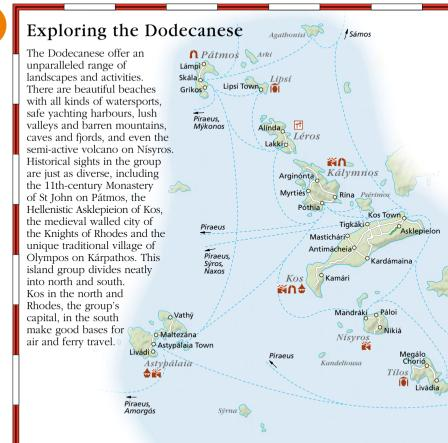
closely resemble Cycladic islands; the pale houses of


Chóra, on Pátmos, are spectacularly overshadowed by the dark monastery of St John. Rhodes is the the capital of the island group, and is one of the most popular holiday destinations due to its endless sandy beaches and many sights.

The climate of these islands stavs hot well into the autumn, providing a long season in which to enjoy the beaches. These vary from black pebbles to silver sands, and deserted bays to shingle strips packed with sunbathers.



One monk's method of travelling around on the holv island of Pátmos





160

The domed entrance to the New Market in Rhodes town

ISLANDS AT A GLANCE

Astypálaia p174 Chálki pp198–9 Kálymnos pp168–9 Kárpathos pp202–3 Kastellórizo p199 Kos pp170–73 Léros pp166–7 Lipsí p166 Nísyros pp174–5 Pátmos pp162–5 Rbodes pp180–97 Sými pp178–9 Tilos p177



GETTING AROUND

hire or taxis available, though the standard of roads can vary.

Sými Towno O Agía Marína

Kos, Rhodes and Kárpathos have international airports; those at Léros, Astypálaia and Kásos are domestic. Travelling by sea, it is wise to plan where you want to go, as some islands do not share direct connections even when quite close. Also journeys can be long – it takes nine hours from Rhodes to Pátmos. If possible allow time for changes in the weather. The cooling *meltémi* wind is welcome in the high summer but, if strong, can mean ferries will not operate and even leave you stranded. Bus services are good, especially on the larger islands, and there are always cars and bikes for





An aerial view of Sými town with its Neo-Classical houses



KEY
Main road
Minor road
Scenic route
---- High season, direct ferry route

▲ Summit





SEE ALSO

- Where to Stay pp309-12
- Where to Eat pp334–6
- Travel Information pp366–9

Pátmos Πάτμος

Known as the Jerusalem of the Aegean, Pátmos's religous significance dates from St John's arrival in AD 95 and the founding of the Monastery of St John (*see pp164–5*) in 1088. Monastic control declined as the islanders grew rich through shipbuilding and trade, and in 1720 the laymen and monks divided the land. Today Pátmos tries to maintain itself as a centre for both pilerims and tourists.

Skála

Ferries, yachts and cruise ships dock at Skála, the island's port and main town, which stretches around a wide sheltered bay. As there are many exclusive gift shops and boutiques, Skála has a smart, up-market feel. There are several travel and shipping agencies along the harbourfront.

Skála's social life centres on the café-bar *Aríon*, a Neo-Classical building that doubles as a meeting place and waiting point for ferries. From the harbourfront caïques and small cruise boats leave daily for the island's main beaches.

Environs

The sandy town beach can get very crowded. To the north, around the bay, lies the shingly, shaded beach at **Melói**. There is an excellent campsite and taverna, and taxi boats also run back to Skála. Above Skála lie the ruins of the ancient acropolis at **Kastélli**.



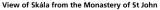
The remains include a Hellenistic wall. The little chapel of **Agios Konstantínos** is perched on the summit where the wonderful views at sunset make the hike up from Mérichas Bay well worthwhile.

Chóra

0 miles

From Skála an old cobbled pathway leads up to the Monastery of St John (*see pp164–5*). The panoramic views to Sámos and Ikaría are ample reward for the long trek. A maze of white narrow lanes with over 40 monasteries and chapels, Chóra is a gem of Byzantine architecture. Many of the buildings have distinctive window mouldings, or *mantómata*, decorated with a Byzantine cross. Along the twisting alleys, some doorways lead into vast sea captains' mansions, or *archontiká*, that were built to keep marauding





For hotels and restaurants in this region see pp309-12 and pp334-6



Stall owners selling souvenirs on the pathway to the Monastery of St John

pirates at bay. Down the path to Skála is the church of **Agía Anna**. Steps decked with flowers lead down from the path to the church (1090)

which is dedicated to the mother of the Virgin Mary. Inside the church is the Holy Cave of the Apocalypse,

where St John saw the vision of fire and brimstone and dictated the book of *Revelation* to his disciple, Próchoros. On view is the rock where the book of *Revelation* was written, and the indentation where

the saint is said to have rested his head. There are 12thcentury wall paintings and icons from 1596 of St John and the Blessed Christodoulos (*see* p164) by the Cretan painter Thomás Vathás. St John is said to have heard the voice of God coming from the cleft in the rock, still visible today. The rock is divided into three, symbolizing the Trinity.

Near Plateía Xánthou is an archontikó, Simantíris House, preserved as a Folk Museum. Built in 1625 by Aglaïnós Mousodákis, a wealthy merchant, it still has the original furnishings and contains objects from Mousodákis's travels, such as Russian samovars.

Nearby, the tranquil convent of **Zoödóchou Pigís**, built in 1607, has some fine frescoes and icons and is set in peaceful gardens. Holy Cave of the Apocalypse
 Between Skála and Chóra.
 Tel 22470 31234. daily.
 Simantíris House

Chóra. 🚺 daily. 🚳

Around the Island

Pátmos has some unspoiled beaches and a rugged interior with fertile valleys. Excursion boats run to most beaches and buses from Skála serve Kámpos, Gríkos and Chóra.

The island's main

resort is Gríkos, set

in a magnificent bay

Votive offerings from pilgrims to Pátmos

east of Chóra. It has a shingly beach with fishing boats, watersports facilities and a handful of tavernas. From here the bay curves past the uninhabited Tragonísi islet south to the bizarre Kallikatsoús rock, perched on a sand spit, which looks like the cormorant

it is named after. The rock has

VISITORS' CHECKLIST

 3,500. Skála. Skála.
 Skála (22470 31666).
 Niptír at the Monastery of St John: Maundy Thu; Panagía at Kámpos: 15 Aug.

been hollowed out to make rooms, possibly by 4thcentury monks, or it could have been the 11th-century hermitage mentioned in the writings of Christodoulos.

On the southwestern coast is the island's best beach **Psilí** Ammos with its stretch of fine sand and sweeping dunes. It is the unofficial nudist beach and is also popular with campers. Across the bay, the Rock of Genoúpas is marked by a red buoy. This is where, according to legend, the evil magician Genoúpas challenged St John to a duel of miracles Genoúpas plunged into the sea to bring back effigies of the dead, but God then turned him to stone. Cape Genoúpas has a grotto that is said to be where the wizard lived

Situated in the more fertile farming region in the north of the island, **Kámpos** beach, reached via the little hill-village of Kámpos, is another popular beach with watersports and a few tavernas. From Kámpos a track leads eastwards to the good pebble beaches at **Vagiá**, **Geranoú** and **Livádí**.

Windy Lámpi on the north coast is famous for its coloured and multipatterned pebbles. There are two garden tavernas and a little chapel set back from the reed-beds. You can walk here from the hamlet of Christós above Kámpos.



Holy Cave of the Apocalypse where St John lived and worked



Pátmos: Monastery of St John Μονή του Αγίου Ιωάννου του Θεολόγου

The 11th-century Monastery of St John is one of the most important places of worship among Orthodox and Western Christian faithful alike. It was founded in 1088 by a monk, the Blessed Christodoulos, in honour of St John the Divine, author of the book of *Revelation*. One of the richest and most influential monasteries in Greece, its towers and buttresses make it look like a fairy-tale castle, but were built to protect its religious treasures, which are now the star attraction for the thousands of

pilgrims and tourists.


Kitchens



Monastery of St John above Chóra

Chapel of John the Baptist

Inner courtyard



The monks' refectory has two tables made of marble taken from the Temple of Artemis, which originally occupied the site.



★ Icon of St John This 12th-century icon is the most revered in the monastery and is housed in the katholikón, the monastery's main church. The Chapel of / Christodoulos contains the tomb and silver reliquary of the Blessed Christodoulos.

STAR FEATURES

★ Main Courtyard

★ Icon of St John

For hotels and restaurants in this region see pp309-12 and pp334-6



Chapel of the Holy Cross

This is one of the monastery's ten chapels built because church law forbade Mass being heard more than once a day in the same chapel.



The treasury houses over 200 icons, 300 pieces of silverware and a dazzling collection of iewels

VISITORS' CHECKLIST

Chrysobull

This scroll of 1088 in the treasury is the monastery's foundation deed, sealed in gold by the Byzantine Emperor Alexios I Comnenos.



★ Main Courtyard Frescoes of St John from the 18th century adorn the outer narthex of the katholikón, whose arcades form an integral part of the courtyard.

The Chapel of the Holy Apostles lies just outside the gate of the monastery.

NIPTIR CEREMONY

The Orthodox Easter celebrations on Pátmos are some of the most important in Greece. Hundreds of people pack Chóra to watch the *Niptir* (washing) ceremony on Maundy Thursday. The abbot of the Monastery of St John publicly washes the feet of 12 monks, re-enacting Christ's washing of His disciples' feet before the Last Supper. The rite was once performed by the Byzantine emperors as an act of humility.

Embroidery of Christ washing the disciples' feet

N N Pá in Cl (w

The main entrance has slits for pouring boiling oil over marauders. This 17thcentury gateway leads up to the cobbled main courtyard.



Agios Ioánnis church in Lipsí village

Lipsí Λειψοί

🔼 650. 🚞 Lipsí town. 🚹 Town hall, Lipsí (22470 41185). 😭 Platýs Gialós 4 km (2.5 miles) N of Lipsí town.

Little Lipsí is a magical island characterized by green hills dotted with blue and white chapels, and village houses painted in a riot of colours. It is one of many islands claiming to be the enchanted place where Calypso beguiled Odysseus. Officially owned by the monastery at Pátmos since Byzantine times, Lipsí has excellent beaches, and is popular for day excursions from Pátmos and Kálymnos.

The island is only 10 so km (4 sq miles) and remains a haven for traditional Greek island life, producing some good local wines and cheeses.

The main settlement, Lipsí town is based around the harbour. Here the blue-domed church of Agios Ioánnis holds a famous icon of the Panagía, Ancient lilies within the frame miraculously spring into bloom on 23 August, the feast of the Yielding of the Annunciation. In the town hall the Nikofóreion Ecclesiastical Museum features an odd collection of finds, from neatly labelled bottles of holy water to traditional costumes.

These sights are all signposted from the harbour, and there are informal taxi services to the more distant bays and beaches of Platýs Gialós, Monodéntri and the string of sandy coves at Katsadiás.

Nikofóreion Ecclesiastical Museum May-Sep: daily.

Léros Λέρος

🚯 8,000. 🔀 Parthéni. 🔜 Lakkí, Agía Marína (hydrofoils). 🔜 Plateía Plátanos, Plátanos. 🚹 Harbourfront, Lakkí (22470 22109)

Once famous as the island of Artemis Léros's more recent history, as the home of

Greece's prison camps and later mental hospitals. has kept tourism low-key. The hospitals still provide the main source of employment for the locals However, life here is traditional, and the people are very welcoming and friendly.

Neo-Classical facade of Maliamate villa, Agía Marína

The island was occupied by the Knights of St John in 1309, by the Turks from 1522 to 1831, and by the Italians in

THE ART DECO ARCHITECTURE OF LAKKI

Mussolini's vision of a new Roman Empire took shape here in 1923 when Italian architects and town planners turned their energies to building the new town. A quite remarkable example of Art Deco architecture, Lakkí was built around wide boulevards by the engineers Sardeli and Caesar Lois, an Austrian. The model town was all curves and featured a saucer-shaped market building with a clocktower,

completed in 1936; a cylindrical Town Hall and Fascist centre, dating to 1933-34; and the vast Albergo Romana, later the Léros Palace Hotel. The Albergo, with the cinema and theatre complex, was completed in 1937 for visiting Italian performers. These days the majority of the buildings are crumbling



Lakki's Art Deco cinema building

full of derelict Art Deco buildings, the remains of Mussolini's vision of a Fascist dream town. Lakkí is a ghost town during the day, but the seafront cafés come to life in the

the bay at Lépida. the former Italian naval base now

evening. Around

houses the State Therapeu-

tical Hospital and within the

complex is a mansion once

used as Mussolini's summer

1912 when they built naval bases in Lakkí bav. Under German rule from 1943 until the Allied liberation. Léros was eventually united with Greece in 1948. When the military Junta took power in 1967 they exiled political dissidents to Léros's prison camps. Today, Léros is keen to emphasise its strong cultural and educational heritage. Famous for its musicians and poets, the island has preserved traditional folk dance and

music through Artemis, the

Lakkí, the main port and for-

mer capital, has one of the

best natural harbours in the

anchorage point in turn for

the Italian. German and then

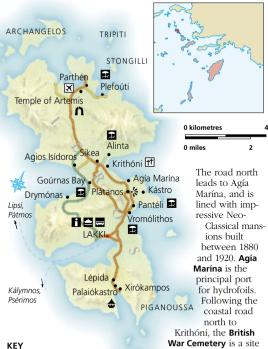
Aegean, and served as an

the British fleets. Today it resembles a disused film set

vouth cultural society.

Lakkí

and neglected.



For key to map see back flap

residence. Also in Lépida is the 11th-century church of Agios Ioánnis Theológos (St John the Divine), built over the remains of a Byzantine church by the monk Christodoulos (see p164).

Around the Island

Léros is a pretty, green island with an indented coastline sweeping into vast gulfs, the "four seas" of Léros. With craggy hills and fertile valleys, it is good walking country.

To defy the Italians, the Lerians abandoned Lakki and made the village of Plátanos the capital. Straddling a hilltop, its houses spill down to the little port of Pantéli and to the fishing village of Agía Marína.

Perched above Plátanos, the Byzantine kástro offers fine views. Renovated by the Venetians and the Knights of St John, it houses the church of Megalóchari or Kyrá tou Kástrou (the Madonna of the Castle) famous for its miraculous icon. Nearby Pantéli is a fishing village with a treefringed beach and harbour.

of pilgrimage for those who lost relatives in the 1943 Battle of Léros

Beaches line the road leading further north to **Álinda**. the island's main resort. which has a long beach with watersports and seafront cafés. Alinta's

Historic and Folk Museum is housed in the twin-towered Belénis Castle, built by an expatriate benefactor. Paríssis Belénis. Little remains of the once-powerful Temple of

Artemis, now overlooking the airport at Parthéni in the north There are a few carved blocks of stone and fragments of pillars. The goddess still has some influence in Léros. however, as property passes down the female family line.

Early Christian basilicas have been found in the area. and south of the airport the 11th-century church of Agios **Geórgios**, built by the monk Christodoulos (see p164) using temple columns has a fresco of the saint.

Agios Isídoros, on the west coast above sandy Goúrnas Bay, has a white chapel on an islet that can be reached by means of a narrow causeway.

At Drymónas, with its coves and oleander gorge, is the church of the Panagía Gourlomáta, which translates as the "goggle-eved Virgin". Reconstructed in 1327 from an 11th-century chapel, the church takes its name from the wide-eved expression of the Madonna seen in one of its frescoes

The resort of Xirókampos. lying in a bay to the south of the island, is overlooked by ancient Palaiókastro, the former site of the 3rd-century castle of Lépida. The huge Cyclopean walls remain, and within them is the church of Panagía, that is home to some fine mosaics.

Historic and Folk Museum Belénis Castle, Alínda May-Sep: daily.



Plátanos village with the kástro in the background

Kálymnos Κάλυμνος

Famous today as the sponge-fishing island, Kálymnos's history can be traced back to a Neolithic settlement in Vothýnoi, near Póthia: it was colonized after the 1450 BC devastation of Crete. The people have been known for

their resilience since the 11th-century massacre by



0 kilometres 0 miles 2

Póthia

The capital and main port of the island is a busy working harbour. Wedged between two mountains, the town's brightly painted houses curve around the bay.

Póthia is home to Greece's last sponge fleet and there is a sponge-diving school on the eastern side of the harbour. The waterfront is lined with cafés and the main landmarks are the pink, domed Italianate buildings, including the old Governor's Palace, which now houses the market, and the silver-domed cathedral of Agios Christós (Holy Christ).

harbour is one of 43 works that were donated to the island by local sculptors Irene and Michális Kókkinos.

The Archaeological Museum, housed in a Neo-Classical mansion, has been lavishly reconstructed and there is a collection of Neolithic and Bronze-Age finds from the island plus local memorabilia. The Sponge Factory, just off Plateía Eleftherías, has a complete history of sponges.

Archaeological Museum Near Plateía Kýprou. Tel 22430 23113.] Tue–Sun. 🗑 main public hols.

Sponge Factory Plateía Eleftherías. Tel 22430 28501 daily. main public hols.

Around the Island

Kálvmnos is easy to get around with a good bus service to the villages and numerous taxis. This rocky island has three mountain ranges, the peaks offset by deep fjord-like inlets.

Northwest of Póthia the suburb of Mýloi, with its three derelict windmills, blends into Chorió, the pretty white town

> and former capital On the way, standing to the left, is the ruined Castle of the Knights, and above, via steps from Chorió. is the citadel of Péra Kástro. Following a Turkish attack, this fortified village was inhabited from the 11th to the 18th century. It has good views and

nine white chapels

stand on the crags.

The Mermaid at Póthia harbour

> The Cave of Seven Virgins (Eptá Parthénon) shows traces of nymph worship. Legend has it that the seven virgins hid here from pirates, but disappeared in the bottomless channel below.

> The main resorts on the island are strung out along the



View of Póthia and harbour

For hotels and restaurants in this region see pp309–12 and pp334–6





The deep Vathý inlet with the settlement of Rína at its head

west coast. The sunset over the islet of Télendos from Mvrtiés is one of Kálvmnos's most famous sights. Although Myrtiés and neighbouring Masoúri have now grown into noisy tourist centres, the Armeós end of Masoúri is less frenetic. To the north is the fortified Kastélli, the refuge of survivors from the 11th-century Turkish massacre. The coast road from here is spectacular, passing fish farms, inlets and the fiord-like beach at Arginónta. A visit to the northernmost fishing hamlet. Emporeiós makes a good dav out and is in craggy walking

country. You can walk to **Kolonóstilo** (the Cyclops Cave), which is named after its massive stalactites.

In the southeast is the most beautiful area of Kálymnos: the lush Vathý valley which has three small villages at the head of a stunning blue inlet. Backed by citrus groves, **Rína**, named after St Irene, is a pretty hamlet with a working boatyard. **Plátanos**, the next village, has a huge plane tree and the remains of Cyclopean walls. There is a 3-hour trail from here via **Metóchi**, the third Vathý village, across the island to Arginónta.

VISITORS' CHECKLIST

 14,000. Póthia.
 behind marketplace, Póthia.
 Plateia Taxi, Póthia (22430 59141). Póthia: Mon–Sat.
 Ester celebrations around island: Easter Sat; Sponge week at Póthia: week following Greek Easter.

Caïques from Rína visit the **Daskalió Cave** in the side of the sheer inlet, and Armiés, Drasónia and Palaiónissos beaches on the east coast.

Outlying Islands

Excursion boats leave Póthia daily for **Psérimos** and the islet of **Nerá** with its Moní Stavroú. Psérimos has an often busy, sandy beach and a popular festival of the Assumption on 15 August.

Télendos, reached from Myrtiés, is perfect for a hideaway holiday, with a few rooms to rent and a handful of tavernas, plus shingly beaches. There are Roman ruins, a derelict fort and the ruined Moní Agíou Vasileíou, dating from the Middle Ages. The Byzantine castle of Agios Konstantínos also stands here.

SPONGE FISHING AROUND KALYMNOS

Kálymnos has been a sponge-fishing centre from ancient times, although fishing restrictions and sponge blight have hit the trade in recent years. Once in great demand, sponges were used for the Sultan's harem, for padding in armour and later for cosmetic and industrial purposes. Divers were weighed

Sea sponge

down with rocks or used crude air apparatus, and many men were drowned or died of the bends. The week before Kálymnos's fleet sets out

> to fish is the *Ipogros* or Sponge Week Festival. Divers are given a celebratory send off with food, drink and dancing in traditional costume.

> > A stone was used to weigh divers to keep them near to the seabed.

Diving equipment varied greatly over the years. Early diving suits were made from rubber and canvas with buge belmets. You can see some on display in the sponge factory at Pótbia and on stalls where divers sell their wares.



This black-figure Greek vase depicts an early sponge-diving scene. The diver, pictured standing at the front of the boat, is preparing to enter the sea to search for sponges. The vase dates back to around 500 BC.





though it declined after the Romans arrived in 130 BC. The Knights of St John ruled from 1315, and the Turks governed from 1522–1912. Italian and German occupation followed until unification with Greece in 1948.



Yachts moored in the harbour at Kos town

KosTown **①** Κως

 15,000.
 Aktí Koudourío

 tou.
 Vasiléos Georgíou 1 (22420)

 28724).
 Adily.

 Aktí Koudourío

Dominated by its Castle of the Knights, old Kos town was destroyed in the 1933 earthquake. This revealed many ancient ruins which the Italians excavated and restored.

The harbour bristles with yachts and excursion boats, and pavement cafés line the street. At night in high season you can almost get swept along by the crowds. There are palm trees, pines and gardens full of jasmine. Ancient and modern sit oddly side by side: Nafklírou, the "street of bars", runs beside the ancient agora, at night lit up by strobes and lasers. Hippocrates' ancient plane tree, in Plateía Platánou, is said to have been planted by him 2,400 years ago. Despite its 14-m (46-ft) diameter the present tree is only about 560 years old and is



The water fountain near Hippocrates' plane tree



KEY For key to map see back flap

probably a descendent of the original. The nearby fountain was built in 1792 by the Turkish governor Hadji Hassan, to serve the Mosque of the Loggia. The water gushed into an ancient marble sarcophagus.

Castle of Knights

Plateía Platánou. Tel 22420 28326. 🔵 Tue–Sun. 💽 main public hols. 🐼 The 16th-century castle gateway is carved with gargoyles and an earlier coat of arms of Fernández de Heredia. the Grand Master from 1376 to 1396. The outer keep and battlements were built between 1450 and 1478 from stone and marble, including blocks from the Asklepieíon (see p168). The fortress was an important defence for the Knights of Rhodes against Ottoman attack and the ramparts still offer great views.

Ancient Agora

South of Plateía Platánou. This site is made up of a series of ruins; from the original Hellenistic city to Byzantine buildings. Built over by the Knights, the ancient remains were revealed in the 1933 earthquake. Highlights include

For hotels and restaurants in this region see pp309–12 and pp334–6



Antimácheia) Asfendíou Villages) Asklepieíon) Kamári) Kardámaina) Kos Town) Palaió Pylí) Tigkáki)

the 3rd-century BC stoa

Kamára tou Fórou (Arcade of the Forum), the 3rd-century BC Temple of Herakles, mosaic floors depicting Orpheus and Herakles, and ruins of the Temple of Pándemos Aphrodite. A 5th-century Christian basilica was also discovered, along with the Roman Agora.

Archaeological Museum

Plateia Eleftherias. **Tel** 22420 28326. **Tue-Sun. ()** main public hols. **(?)** The museum has an excellent collection of the island's Hellenistic and Roman finds, including a 4th-century BC marble statue of Hippocrates. The main hall displays a 3rdcentury AD mosaic of Asklepios surrounded by 2ndcentury statues of Dionysos with Pan and a satyr. The east wing exhibits Roman statues and the north Hellenistic finds, while the west room has later gigantic statuary.

Roman Remains

Grigoríou E. 🚺 Tue-Sun. The most impressive of these ruins is the Casa Romana (closed until 2007), built in the Pompeiian style. It had 26 rooms and three pools surrounded by shady court-yards lined with Ionian and Corinthian columns. There are mosaics of dolphins, lions and leopards. The dining room has decorated marble walls and several rooms are painted. In the grounds are the excavated thermal baths and part of the main Roman road covered with ancient capitals and Hellenistic fragments. Set back off the road down an avenue of cypresses

VISITORS' CHECKLIST

27,000. 27 km (16 miles) W of Kos town. Akti Koudouriótou, Kos town. Kos town. Kos town (2420 28724, kosinfo@ kos.forthnet.gr). Kos the posinfo@ kardámaina: 8 Sep; Agios Geór gios Festival at Palaio Pyli: 23 Apr.



Kos lettuce on a market stall in Plateía Eleftherías

is the ancient odeion or theatre. It has rows of marble benches (first class seats) and limestone blocks for the plebeians.

The western excavations opposite reveal a mix of historical periods. There are Mycenaean remains, a tomb dating from the Geometric period and Roman houses with some fine mosaics. One of the most impressive sights is the gym or *xystó* with its 17 restored Doric pillars.



Rows of marble benches for the Roman audiences that came to the ancient odeion

Around Kos Island



Mainly flat and fertile, Kos is known as the "Floating Garden". It has a wealth of archaeological sites and antiquities, Hellenistic and Roman ruins, and Byzantine and Venetian castles. Most visitors, however, come for Kos's sandy beaches. Those on the southwest shore are some of the finest in the Dodecanese, while

Carving at the Asklepieíon

the northwest bays are ideal for watersports. Much of the coast has been developed, but inland you can still see remnants of Kos's traditional lifestyle.



The seven restored columns of the Temple of Apollo at the Asklepieíon

Asklepieíon 2 Ασκληπιείο

4 km (2.5 miles) NW of Kos town. Tel 22420 28763. D Jul-Oct 8am-6:30pm Tue-Sun; Nov-Jun: 8:30am-3pm Tue-Sun. 100

With its white marble terraces cut into a pine-clad hill, the Asklepieíon site was chosen in the 4th century BC for rest and recuperation and still exudes an air of tranquillity. The views from the sanctuary are breathtaking and it is one of Greece's most important Classical sites.

Temple, school and medical centre combined, it was built after the death of Hippocrates and was the most famous of ancient Greece's 300 asklepieia dedicated to Asklepios, god of healing. The doctors, priests of Asklepiados, became practitioners of Hippocrates' methods. The cult's symbol was the snake, once used to seek healing herbs, and is the emblem of modern western medicine. There are three levels: the lowest has a 3rdcentury BC porch and 1stcentury AD Roman baths; the second has a 4th-century BC Altar of Apollo and a 2nd to 3rdcentury AD Temple of Apollo; on the third level is the Doric Temple of Asklepios from the 2nd century BC.

HIPPOCRATES

The first holistic healer and "father of modern medicine", Hippocrates was born on Kos in 460 BC and died in Thessaly in about 375 BC. He supposedly came from a line of healing demigods and he learned medicine from his father and grandfather: his father was a direct descendant of Asklepios, the god of healing, his mother of Herakles. He was the first physician to classify diseases and introduced new methods of diagnosis and treatment. He taught on Kos before the Asklepiefon was established, and wrote the Hippocratic Oath, to cure rather than harm, still sworn by medical practitioners worldwide.

Asfendíou Villages 3 Χωριά Ασφενδίου

14 km (9 miles) W of Kos town. 🚃

The Asfendíou villages of Zía. Asómatos. Lagoúdi. Evangelístria and Agios Dimítrios are a cluster of picturesque hamlets on the wooded slopes of Mount Dikaíos. These mountain villages have managed to retain their traditional character, with whitewashed houses and attractive Byzantine churches The highest village, Zía, has become the epitome of a traditional Greek village, at least to the organizers of the many coach tours that regularly descend upon it. The more adventurous traveller can take the very rough track from the Asklepieíon via tiny Asómatos to Zía. The lowest village. Lagoúdi is less commercialized and a road leads from here to Palaió Pylí.

Tigkáki 🛛

Τιγκάκι

12 km (7 miles) W of Kos town.

The popular resorts of Tigkáki and neighbouring Marmári have long white sand beaches ideal for windsurfing and other watersports. Boat trips are available from Tigkáki to the island of Psérimos opposite. The nearby **Alykés Saltpans** are a perfect place for birdwatching. The many wetland species here include small waders like the avocet, and the black-winged stilt with its long pink legs.



Palaió Pylí castle perched precariously on a cliff's edge

Palaió Pylí **5** Παλαιό Πυλί

15 km (9 miles) W of Kos town.

The deserted Byzantine town of Palaió Pylí is perched on a crag 4 km (2 miles) above the farming village of Pvlí, with the remains of its castle walls built into the rock. Here the Blessed Christodoulos built the 11th-century church of the Ypapandís (Presentation of Jesus), before he went to Pátmos (see p160). In Pvlí lies the Classical *thólos* tomb of the mythical hero-king Chármylos It has 12 underground crypts. which are now surmounted by the church of Stavrós.

Kardámaina 6 Καοδάμαινα

26 km (16 miles) SW of Kos town. Kardámaina.

Once a quiet fishing village noted for its ceramics, Kardámaina is the island's biggest resort – brash, loud and packed with young British and Scandinavian tourists. It has miles of crowded golden sands and a swinging nightlife. It is quieter further south with some exclusive developments. Sights include a Byzantine church and the remains of a Hellenistic theatre.

Antimácheia 🛛 Αντιμάχεια

25 km (16 miles) W of Kos town.

The village of Antimácheia is dominated by its Venetian castle and windmills. The castle, located near the airport, was built by the Knights of Rhodes (*see pp184–5*) as a prison in the 14th century, and was constantly bombarded by pirates. Its massive crenellated battlements and squat tower now overlook an army base, and there are good views towards Kardámaina. The inner gate-

Kardamaina. 1 way still bears the coat of arms of the Grand Master Pierre d'Aubusson (1476–1503) and there are two small chapels within the walls.



crates' daughter was transformed into a dragon by Artemis, and awaits the kiss of a knight to resume human form. Above Kéfalos is the windmill of Papavasílis, and nearby at

Antimácheia castle battlements

Environs The road north from Antimácheia leads to the charming port of **Mastichári**. There are good fish tavernas here and a long sandy beach that sweeps into dunes at the western end. On the way to the dunes, the ruins of an early Christian basilica, with good mosaics, can be seen.

Palátia are the remains of Astypálaia, the birthplace of Hippocrates. Neighbouring Aspri Pétra cave has yielded remains. The journey to **Moní** Agíou Ioánni, 6 km (4 miles) south of Kéfalos, passes through dramatic scenery, and a track leads to the beach of Agios Ioánnis Theológos.



Music bars and clubs in the resort of Kardámaina


Kamári 8 Καμάρι

15 km (9 miles) SW of Kos town.

Kamári is a good base for exploring the southwest coast, where the island's best beaches can be found. Mostly reached via steep tracks from the main road, the most famous is Paradise beach with fine white sands. Kamári beach leads to the 5th-century AD Christian basilica of Agios Stéfanos which has mosaics and Ionic columns.

Environs

Kéfalos, on the mountainous peninsula inland from Kamári, is known for its thyme, honey and cheeses. Sights include the ruined Castle of the Knights, said to be the lair of a dragon. According to legend, Hippo-



Chóra overlooking Astypálaia's main harbour, Skála

Astypálaia Αστυπάλαια

M. 1,100. X 11 km (7 miles) E of Astypálaia town. A stypálaia town. 1 near Kástro, Astypálaia town (22430 61778).

With its dazzling white fortified town of Chóra and its scenic coastline, the island of Astypálaia retains an exquisite charm. A backwater in Classical times, Astypálaia flourished in the Middle Ages when the Venetian Quirini family ruled from 1207 to 1522.

The most westerly of the Dodecanese, it is a remote island with high cliffs and a hilly interior. There are many coves and sandy bays along the coast, which was once the lair of Maltese pirates.

Astypálaia town incorporates the island's original capital, Chóra, which forms its maze-like upper town. The splendid Venetian kástro of the Quirini family is on the site of the ancient acropolis. Houses were built into the kástro's walls for protection, and the Quirini coat of arms can still be seen on the gateway. Within its walls are two churches: the silver-domed. 14th-century Panagía Portaïtissa (Madonna of the Castle Gates), and the 14th-century Agios Geórgios (St George), built on the site of an ancient temple.

A two-hour hike westwards from the derelict windmills above Chóra leads to **Agios loánnis** and its gushing waterfall. **Livádi**, the main resort, lies south of Chóra in a fertile valley with citrus groves and cornfields. It has a long beach. The nudist haunt of **Tzanáki** lies a short distance to the south. From Livádi a dirt track leads north to **Agios Andréas**, a remote and attractive cove, an hour and a half's trek away.

North of Chóra, on the narrow land bridge between the two sides of the island, lies **Maltezána** (also known as Análipsi), the fastest-growing resort on the island. Named after the marauding pirates who once frequented it, Maltezána was where the French Captain Bigot set fire to his ship in 1827 to prevent it being captured.

On the northeastern peninsula is the "lost lagoon", a deep inlet at the hamlet of **Vathý**. From here you can visit the caves of Drákou and Negrí by boat, or the Italian Kastellano fortress, built in 1912, 3 km (2 miles) to the south.



A typical housefront in Mandráki on Nísvros

Nísyros Νίσυρος

Mandráki harbour. Gialiskári 2 km (1 mile) E of Mandráki; Páloi 4 km (2 miles) E of Mandráki.

Almost circular, Nísyros is on a volcanic line which passes through Aígina, Póros, Mílos and Santoríni. In 1422 there was a violent eruption and its 1,400-m (4,593-ft) high peak exploded, leaving a huge caldera (*see* p176). Everything flourishes in the volcanic soil and there is some unique flora and fauna.

According to mythology, Nisyros was formed when the enraged Poseidon threw a chunk of Kos on the warring giant, Polyvotis, who was submerged beneath it, fiery and fuming. In ancient times, it was famous for its millstones, often known as the "stones of Nisyros". Now the island prospers from pumice mining on the islet of Gyalí to the north.

Mandráki

Boats dock at Mandráki, the capital, with quayside tavernas, ticket agencies and buses shuttling visitors to the volcano. Mandráki's narrow two-storey houses have brightly painted wooden balconies, often hung with strings of drying tomatoes and onions. A maze of lanes congregates at Plateía Iróön, with its war memorial. Other roads weave south, away from the sea, past the *kipos* (public



0 milos

orchard) to the main square. Plateía Ilikioménon, At night, the area is bustling: shops that resemble houses are open. with traditional painted signs depicting their wares. The lanes become narrow and more winding as you approach the medieval Chóra district. In the nearby Langádi area, the balconies on the houses almost touch across the street

The major attractions in Mandráki are the 14th-century kástro and the monastery. The former is the castle of the Knights of St John (see pp188-9), built in 1325 high up the cliff face. The monastery, Moní Panagías Spilianís, lies within the kástro and dates from around 1600. Inside, a finely carved iconostasis holds a Russian-style icon, decked in gold and silver offerings, of the Virgin and Child. The fame of the church grew after Saracens failed to find its treasure of silver, hidden by being worked into the Byzantine icons. The library holds rare editions and a number of ecclesiastical treasures.



The main square in Nikiá with its choklákia mosaic

The Historical and Folk Museum, on the way up to the kástro, has a reconstructed traditional island kitchen embroideries and a small collection of local photographs.

Excursion boats offer trips from Mandráki to Gyalí and the tiny Agios Antónios islet beyond. Both destinations have white sandy beaches.

Historical and Folk Museum Kástro. 🚺 May–Sep: daily.



KFY

For key to map see back flap

Around the Island

Nísvros is lush and green with terraces of olives, figs and almond trees contrasting with the strange grey and vellow moonscape of the craters. No visit would be complete without an excursion to the volcano and by day the island is swamped with visitors from Kos However it is quiet when the excursion boats have left.

Above Mandráki lies the Palaiókastro, the acropolis of ancient Nísvros, dating back 2.600 years. Remains include Cyclopean walls made from massive blocks carved from the volcanic rock and Doric columns.

Nísvros is pleasant for walking. Visits to the volcano must include the pretty village of Nikiá (see p176), with its choklákia mosaic in the round "square", and abandoned **Emporeiós** which clings to the rim of the crater.

To the east of Mandráki. Páloi is a pretty fishing village with good tavernas and a string of dark volcanic sand beaches. Two kilometres (1 mile) west of the village, at Loutrá, an abandoned spa can be found.

The meltémi wind blows fiercely on Nísyros in high season, and the beaches east of Páloi can often be littered with debris.



View of Mandráki, the capital of Nísvros

The Geology of Nísyros



Crystals in a

steam vent

Fuming and smelling of rotten eggs, the centre of Nísyros is a semi-active caldera – a crater formed by an imploded mountain. Its eruption, around 24,000 years ago, was accompanied by an outpouring of pumice, forming a blanket 100 m (328 ft) thick on the upper slopes

of the island. When formed, the caldera was 3 km (2 miles) in diameter. It is now occupied by two craters and five solidified lava domes, forced upwards in the last few thousand years, including Profitis Ilías, the largest in Europe. Further eruptions in 1873 built cones of ash 100 m (328 ft) high.

Paths lead visitors around the caldera.

Profítis llías dome is almost 700 m (2,300 ft) high. Ash cones have been produced in the recent life of the caldera. Original caldera wall

the earth's crust

The Stéfanos crater, which is 300 m / (985 ft) wide and 25 m (82 ft) deep, was created by an explosion of pressurized water and superheated steam.



NISYROS CALDERA

This huge caldera contains several water-filled mini craters. The largest is the still-active Stéfanos crater, which has a number of hot springs, boiling mud pots and gas vents. There is a stench of sulphur and numerous pure sulphur crystals are eagerly snapped up by would-be geologists.

Nikiá is the more appealing of Nisyros's two rim villages with its brightly painted bouses and choklákia pebble mosaics. There are good views from Nikiá of the crater, and a path down to the caldera.

The oldest volcanic minerals found on Nisyros date back 200,000 years. There are vast amounts of pumice around the caldera and rich deposits of sulphur and kaoline.







Kaoline



Pumice



crater floor. where the surface

is hot enough to melt rubbersoled shoes. Gas vents let off

which bubbles away beneath

Lava dome

steam_at 98° C (208° F)

177

Τίlos Τήλος

Ma 300. Chorió (22460 44212). km (6 miles) NW of Livádia.

Remote Tilos is a tranquil island, with good walking and, as a resting stop on migration paths, it offers rich rewards for birdwatchers. Away from the barren beaches, Tilos has a lush heartland, with small farms growing everything from tobacco to almonds. Its hills are scattered with chapels and ruins of Crusader castles, outposts of the Knights of St John, who ruled from 1309 until 1522.

There is a strong tradition of music and poetry on the island – the poet Erinna, famous for the *Distaff*, was born here in the 4th century BC. In the 18th and 19th centuries Tílos was known for weaving cloth for women's costumes, still worn by some islanders today.

Livádia

Livádia, the main settlement, has a tree-fringed pebble beach sweeping round its bay. The blue and white church of **Agios Nikólaos** dominates the waterfront, and has an iconostasis carved in 1953 by Katasáris from Rhodes. On the beach road, the tiny, early Christian basilica of **Agios Panteleïmon kai Polýkarpos** has an attractive mosaic floor.



The pebble beach at Livádia

Around the Island

Buses run from Livádia to Megálo Chorió and Erystos, and mopeds can be hired; otherwise you are on foot.

Built on the site of the ancient city of Telos, **Megálo Chorió** is 8 km (5 miles) uphill from Livádia. The

Irom Livada. The kástro was built by the Venetians who incorporated a Classical gateway and stone from the ancient acropolis. The **Palaeontological Museum** has midget fossilized mastodon (elephant) bones from the Misariá region, and a gold treasure trove, found in a Hellenistic tomb in the Kená region of the island.

The church of Archángelos Michaíl (1827) was built against

the kástro walls. It has silver icons from the original Taxiárchis church, a gilded 19th-century iconostasis and the remains of 16th-century frescoes.

South of Megálo Chorió lies Erystos, a long sandy beach. Agios Antónis beach to the west of Megálo Chorió has the petrified remains of human skeletons. These "beach rocks" are thought to be of sailors caught in the lava when Nísyros erupted in 600 BC.

Perched on a cliff on the west coast, the Byzantine **Moní Agíou Panteleïmonos** is the island's main sight. In a cluster of trees, this fortified monastery with red pantiled roofs is famous for



Detail of the War Memorial at Livádia

its sunset views Built in 1470 it has circular chapels a mosaic courtvard and medieval monks' cells. The dome of the church has a vision of Christ Pantokrátor (1776) by Gregory of Sými. Other important artifacts include 15th-century paintings of Paradise and the apostles, and a carved iconostasis

that dates from 1714.

The fossilized bones of mini mastodons from 7000 BC were discovered in the **Charkadió Grotto**, a ravine in the Misariá area. The ruined fortress of Misariá marks the spot.

Mikró Chorió, below Misariá, has about 220 roofless, abandoned houses. Those residents who had stone roofs took them with them to Livádia when the population abandoned the village in the 1950s. Quiet during the day, at night the ruins are illuminated, and one house has been restored as a bar. There is also the mid-17th-century church of Timía Zóní, which has 18th-century frescoes. and the chapels of Sotiros, Eleoúsas and Prodrómou, with 15th-century paintings.

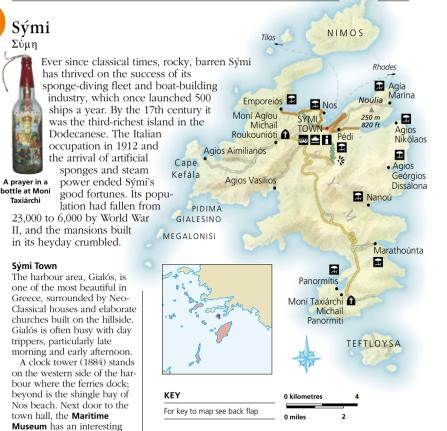
Palaeontological Museum Megálo Chorió. D daily; request key at town hall.



One of many almond orchards on Tílos

For hotels and restaurants in this region see pp309–12 and pp334–6

178



Greek folklore, are responsible for storms that sink ships. The **Sými Museum**, high up in Chorió, has a small but interesting collection of costumes and traditional items. Beyond the museum is the ruined Byzantine **kástro** and medieval walls. Megáli Panagía church, the jewel of the kástro, has an important post-Byzantine icon of the *Last Judgment*, from the late 16th century, by the painter Geórgios Klontzás.

🗃 Maritime Museum

Plateía Ogdóis Maïou. **Tel** 22460 72363. 💽 Apr-Oct: daily. 💽 Nov-Apr. 🚱

Sými Museum Chorió. Tel 22460 72568.

🚺 Tue–Sun. 💽 main public hols.



The pastel-coloured houses of Chorió on the ancient acropolis overlooking Sými's harbour

For hotels and restaurants in this region see pp309–12 and pp334–6

record of Sými's seafaring past.

town, Chorió, by a road and

Chorió comprises a maze of

lanes and distinctive houses.

The late 19th-century church

of Agios Geórgios has an

unusual pebble mosaic of

fierce mermaids who, in

often with traditional interiors.

also by 375 marble steps.

Gialós is linked to the upper



The traditional craft of boat building in Sými town

Environs

The road from Gialós to Chorió passes the hill of **Noúlia**, also known as Pontikókastro. On the hill are the remains of 20 windmills and an ancient tomb monument believed to have been erected by the Spartans in 412–411 BC.

Around the Island

Sými's road network is limited but there are plenty of tracks over its rocky terrain. East of Sými town, an avenue of eucalyptus trees leads down through farmland to **Pédi** bay, a beach popular with local families. From here taxi boats run to **Agios Nikólaos** beach and there are paths to Agios Nikólaos and **Agía Marína**.

The 18th-century church of **Moní Agiou Michaïl Roukounióti**, 3 km (2 miles) west of Sými town, is built like a desert fortress in Gothic and folk architecture. It houses 14th-century frescoes and a rare 15th-century, semicircular icon of the *Hospitality of Abrabam* by Cretan artist Stylianós Génis.

Sými's most popular sight is Moní Taxiárchi Michaïl Panormíti in Panormítis bay, a place of pilgrimage for Greek sailors worldwide. Its white buildings, spanning the 18th to 20th centuries, line the water's edge. The pleasant horseshoeshaped harbour is dominated by the elaborate mock-Baroque bell tower, a 1905 copy of the famous bell tower of Agía Foteiní in Izmir.

The monastery is famous for its icon of the Archangel Michael, Sými's patron saint and guardian of seafarers. Despite being removed to Gialós, it mysteriously kept returning to Panormítis so the monastery was founded here. The single-nave *katholikón* was built in 1783 on the remains of an early Byzantine chapel also dedicated to the saint.

According to tradition, if you ask a favour of St Michael, you must vow to give something in return. As a result, the interior is a dazzling array of



The mock-Baroque belltower of Moní Taxiárchi Michaïl Panormíti

VISITORS' CHECKLIST

1. 2,500. E Gialós, Sými town. Symi town (22460 72100). Orthodox Easter celebrations around the island; Parade for signing of Dodecanese Treaty at Gialós: 8 May.

votive offerings, or *támata*, from pilgrims, including small model ships in silver and gold.

The intricate Baroque iconostasis by Mastrodiákis Taliadoúros is a remarkable piece of woodcarving. The walls and ceiling are covered in smoke-blackened 18thcentury frescoes by the two Sýmiot brothers Nikítas and Michaïl Karakostís.

The sacristy museum is full of treasures, including a post-Byzantine painting of the ten saints, Agioi Déka, by the Cretan Theódoros Poulákis. There are prayers in bottles, which have floated miraculously into Panormítis, containing money for the monastery from faithful sailors. The cloister has a *cboklákia* courtyard of zigzag pebble mosaics (*see p198*) and an arcaded balcony.

West of the monastery, past the taverna, is a memorial to the former abbot, two monks and two teachers executed by the Germans in 1944 for running a spy radio for British commandos. Small Panormítis beach is here and there are woodland walks to **Marathoúnta**.

THE TREATY OF THE DODECANESE

A plaque outside Les Katerinettes Restaurant, on the quayside in Gialós, marks the end of Nazi occupation on 8 May 1945, when the islands were handed over to the Allies at the end

of World War II. The islands officially became part of Greece on 7 March 1948, having been under Italian rule since 1912. Further along the quayside a bas-relief of an ancient trireme commemorates the liberation of the islands. It is a copy of an original at the base of the Acropolis at Líndos, on Rhodes island (*see pp196–7*).



The bas-relief of a trireme on the quayside at Sými town

Rhodes

Ρόδος

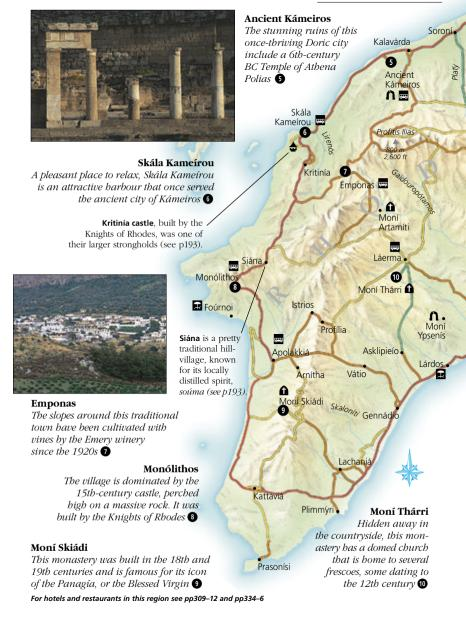
180

Rhodes, the capital of the Dodecanese, was an important centre in the 5th to 3rd centuries BC. It was part of both the Roman and Byzantine empires, before being conquered by the Knights of St John. They occupied Rhodes from 1306 to 1522, and their medieval walled city still dominates Rhodes town. Ottoman and Italian rulers followed. Fringed by sandy beaches, and with good hiking and lively nightlife, Rhodes attracts thousands of tourists each year.



KEY

For key to map see back flap



181

Petaloúdes

Called butterfly valley, this tranauil blace is, in fact, home to thousands of moths during the summer

Paradísi

₩ **

4 Petaloúdes

Moní Filerímou

🚍 🔜 H 🕇

2 Ancient Réni lalyssós Koskinoú

RHODES TOM

📟 Koskinoú 🖪

Thérmes Kalithéas

Bay

Afántou 🗜

Kolvmpia 📟

Chálki Piraeus

n

Astypálaia

Kalythiés

Triánda

â

Moní 3

Filerímou

Psínthos

The monasterv is set on the beautiful hillsides of Mount Filérimos The main church dates back to the 14th century 3

 \mathbb{R}

+ Symi. Kos

Kastellórizo Ancient Ialvssós Set on a blateau with commanding views. this ancient site dates back to 2500 BC The ruins include remains R Kalithéa of a 3rd-centurv Faliráki BC acropolis 2

Faliráki adikó 🔛

E I

This fun-backed resort offers all sorts of nightlife and watersports. and is barticularly bobular with the young 1

Eptá Pigés B Moní Tsampíkas Tsampíka T 12



Faraklós was once used by the Knights of Rhodes as a prison. Today it overlooks Charáki village (see pp194-5).

Archángelos

Péfkoi

A

Lárdos

1

0

índos

A popular place to visit, Archángelos is set in attractive countryside, and maintains a tradition of handicraft production 12



★ Líndos One of the island's most visited sites, the acropolis at Líndos towers over the town from its clifftop position 🕦



Eptá Pigés

This is an enchanting beauty spot that takes its name from the "seven springs" that are the source for the area's central reservoir B

VISITORS' CHECKLIST

🚯 100.000. 🏊 25 km (16 miles) SW of Rhodes town. cial harbour Rhodes town Rhodes town (22410 23655) Rodini Park Wine Festival outskirts of Rhodes town: end Aug



★ Rhodes Town Mandráki harbour is at the centre of Rhodes town, which is one of Greece's most popular tourist destinations 1

Koskinoú

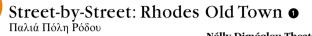
This small village offers visitors the opportunity to see traditional Rhodian bouses and choklákia pebble mosaics (see p198)

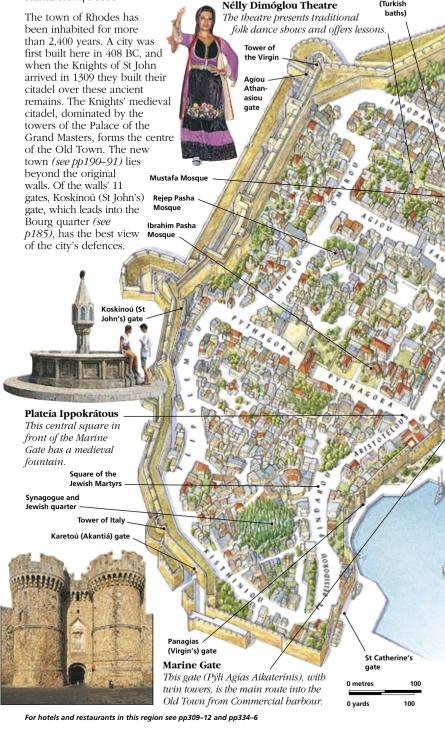
STAR SIGHTS

- ★ Rhodes Town
- ★ Líndos



Hammam (Turkich





Tower of Spain

Ottoman Library

Mosque of Suleiman First built in 1523. it commemorates Suleiman's conquest of Rhodes (see p185).

> Aaíou Georaíou (St George's) tower

VISITORS' CHECKLIST

🚯 42,000. 🔼 Paradísi 25 km (16 miles) SW of Rhodes town Commercial harbour. Mandráki 🔼 Sat at Zéfiros Wed at Vironas. 🐼 Rodini Park Wine Festival Rhodes town end Aug. 📰 Psaropoúla 1 km (0.5 mile) SW.

Tilevólon (St Anthony's) gate

> Ampouáz (d'Amboise) aate



* Street of the Knights Lining this street are the various Inns of the Knights. The austere gateway to the Inn of France is shown bere (see pp188-9).



★ Palace of the Grand Masters This was the final line of defence for the Knights. The palace (see pp186-7) is now home to two permanent exhibitions about ancient and medieval Rhodes.

Archaeological Museum

Housed in the flamboyant Gothic Knights' hospital, completed in 1481, the museum displays a large collection, including this Hellenistic statue of a horse (see p184).

Byzantine Museum (see p180)

(inter

Decorative Arts Museum (see p180)

Arsenal gate

The walls, dating from 1330, are up to 12 m (40 ft) thick and 4 km (2.5 miles) long. Tours start at the Palace of the Grand Masters.

STAR SIGHTS

- ★ Palace of the Grand Masters
- ★ Street of the Knights

tower

St Peter's

Temple of Aphrodite

Fleftherias (Liberty) gate

St Paul's tower

Navarcheiou aate

Exploring Rhodes Old Town

Dominated by the Palace of the Grand Masters, this medieval citadel is surrounded by moats and 4 km (2.5 miles) of walls. Eleven gates give access to the Old Town, which is divided into the Collachium and the Bourg. The Collachium was the Knights' quarter, and dates from 1309. The Bourg housed the rest of the population, which included Jews and Turks as well as Greeks. As one of the finest walled cities in existence, the Old Town is now a World Heritage Site.



The imposing 16th-century d'Amboise gate

The Collachium

This area includes the Street of the Knights (*see pp188–9*) and the Palace of the Grand Masters (*see pp186–7*). The main gates of entry from the new town are d'Amboise gate and the Eleftherías (Liberty) gate. The former was built in 1512 by Grand Master d'Amboise, leading from Dimokratías to the palace. The Eleftherías gate was built by the Italians and leads from Eleftherías to Plateía Sýmis. An archway leads from here into Apelloú. 👔 Archaeological Museum

Plateia Mouseiou. *Tel 22410 25500*. *Tue–Sun. main public hols. The museum is housed in the Gothic Hospital of the Knights, built in 1440–81. Most famous of the exhibits is the 1st-century BC marble <i>Aphrodite of Rhodes.* Other gems include a 2nd-century BC head of Helios the Sun God, discovered at the Temple of Helios on the nearby hill of Monte Smith.

The grave stelae from the necropolis of Kámeiros give a good insight into 5th-century BC life. Exhibits also include *koúroi* (550–525 BC) from Kámeiros and coins, jewellery and ceramics from the Mycenaean graves at nearby Jalyssós.

间 Decorative Arts Museum

Plateía Argyrokástrou. **Tel** 22410 75674. Tue-Sun. main public hols. W & This is an excellent folk museum featuring Lindian plates and tiles, a wide range of island costumes and a reconstructed traditional Rhodian house.



Courtyard at the Knights' Hospital, now the Archaeological Museum For hotels and restaurants in this region see pp309–12 and pp334–6



An arched street in the Old Town

il Medieval Rhodes and Ancient Rhodes Exhibitions

Palace of the Grand Masters. **Tel** 22410 23359. Tue-Sun. main public hols. [25] **E** Both of these permanent exhibitions can be seen as part of a tour of the Palace of the Grand Masters (*see bp186*-7). The Medieval

> Rhodes exhibition is titled: Rhodes from the 4th century AD to the Turkish Conquest (1522). It gives an insight into trade and everyday life in Byzantine and medieval times, with Byzantine icons, Italian and Spanish ceramics, armour and militaria.

> > The Ancient Rhodes

Aphrodite of Rhodes, Archaeological Museum

> Ancient Rhodes: 2,400 years, is situated off the inner court. It details 45 years of archaeological investigations on the island with a marvellous collection of finds.

exhibition, entitled

Byzantine Museum

Apéllou. **Tel** 22410 27657. 🚺 Tue– Sun. 🔵 main public hols. 🐼 🛃 Dating from the 11th century, this Byzantine church became the Knights' cathedral, but was converted under Turkish rule into the Mosque of Enderum, known locally as the Red Mosque. Now a museum, it houses a fine collection of icons and frescoes. Among the exhibits are striking examples of 12th-century paintings in the dynamic Comnenian style from Moní Thárri (see p194) and late 14th-century frescoes from the abandoned church of Agios Zacharías on Chálki.

↑ Medieval City Walls

Tours from the Palace of the Grand Masters. Tue & Fri: 2.45pm. A masterpiece of medieval military architecture, the huge walls run for 4 km (2.5 miles) and display 151 escutcheons of Grand Masters and Knights

The Bourg

Close to d'Amboise gate is the restored clock tower, which has excellent views It was built in 1852 on the site of a Byzantine tower and marks the end of the Collachium. The Bourg's labyrinth of streets begins at Sokrátous, the Golden Mile of bazaarstyle shops, off which lie shady squares with pavement cafés and tavernas. The architecture is a mix of medieval Neo-Classical and Levantine. Between the houses, with ricketv wooden balconies. Ottoman mosques can be found.

Other than the major sights listed below, the Hospice of the Tongue of Italy (1392) on Kisthiníou is worth a visit, as is the Panagía tis Níkis (Our Lady of Victory). It stands near St Catherine's gate, and was built by the Knights in 1480 after the Virgin had appeared to them, inspiring victory over the Turks.

X

The Bourg's clocktower


Mosque of Suleiman the Magnificent

Orféos Sokrátous. under renovation. The pink mosque was constructed in 1522 to commemorate the Sultan's victory over the Knights, Rebuilt in

1808, using material from the original mosque, it remains one of the town's major landmarks. Its superb, but unsafe, minaret had to be removed in 1989, and the once-mighty mosque is now crumbling. It is sadly closed to the public.

🖶 Library of Ahmet Havuz

Orféos Sokrátous. **Tel** 22410 74090. Mar-Oct: 9:30am-4pm Mon-Sat. Nov-Feb; main public hols. The Library of Ahmet Havuz (1793) houses the chronicle of the siege of Rhodes in 1522. This is a collection of very rare Arabic and Persian manuscripts, including beautifully illuminated 15thand 16th-century Korans, which were restored to the library in the early 1990s, having been stolen then rediscovered in London.



The dome of the Mosque of Suleiman the Magnificent

🔄 Nélly Dimóglou Theatre

7 Andrónikou. **Tel** 22410 20157. Mid-May–mid-Oct: Mon, Wed & Fri. 🕼 🛃

The Nélly Dimóglou Theatre offers lessons in authentic Greek folk dancing. Its gardens are open all day for refreshments, and performances begin at 9:20pm every evening from Monday to Friday.

🐨 Hammam

Plateía Aríonos. **Tel** 22410 27739.

The *bammam*, or Turkish baths, were built by Mustapha Pasha in 1765. For decades a famous place of rest and relaxation for Eastern nobility, the *bammam* is now used by Greeks, tourists and the Turkish minority. Your own soap and towels are essential, and sexes are segregated.

Mosque of Ibrahim Pasha

Plátanos. **Tel** 22410 73410. 💽 daily.

Situated off Sofokléous, the Mosque of Ibrahim Pasha was built in 1531 and refurbished in 1928. The mosque has an exquisite interior.

Mosque of Rejep Pasha

Ekatonos. Im under renovation. Built in 1588, Rejep Pasha is one of the most striking of the 14 or so mosques to be found in the Old Town. The mosque, which has a fountain made from Byzantine and medieval church columns, contains the sarcophagus of the Pasha. The tiny Byzantine church of Agios Fanoúrios is situated close by.

The Jewish Quarter

East from Hippocrates Square, the Bourg embraces Ovriakí. This was the Jewish Quarter from the 1st century AD until German occupation in 1944, when the Jewish population was transported to Auschwitz.

East along Aristotélous is Plateía Evraíon Mart'yron (Square of the Jewish Martyrs), named in memory of all those who perished in the concentration camps. There is a bronze sea horse fountain in the centre, and to the north is Admiralty House, an imposing medieval building. The Synagogue is on Simíou.

Rhodes: Palace of the Grand Masters

Παλάτι του Μεγάλου Μαγίστρου



A fortress within a fortress this was the seat of 19 Grand Masters the nerve centre of the Collachium, or Knights' Ouarter, and last refuge for the population in times of danger. Built in the 14th century, it survived earthquake and siege, but was blown up by an accidental explosion in 1856. It was restored by the Italians in the 1930s for Mussolini and King Victor

Gilded angel candleholder

Emmanuel III. The palace has some priceless mosaics from sites in Kos. after which some of the rooms are named. It also

houses two exhibitions: Medieval. and Ancient Rhodes (see p184).

The Second Cross-Vaulted Chamber. once used as the governor's office, is paved with an intricately decorated, early Christian mosaic of the 5th century AD from Kos.



First Cross Vaulted Chambor

★ Medusa Chamber

The mythical Gorgon Medusa, with hair of writhing serpents, forms the centrepiece of this important late Hellenistic mosaic. The chamber also features Chinese and Islamic vases.

Laocoön Chamber

A copy of the sculpture of the death of the Trojan, Laocoön, and his sons dominates the hall. The 1st-century BC original by Rhodian masters Athenodoros, Agesandros and Polydoros is in the Vatican.

Chamber with Colonnades Two elegant colonnades support the roof and there is a 5th-century AD early Christian mosaic. Chamber of the

Thyrsus Chamber

Sea Horse and Nymph

The battlements and heavy fortifications of the palace were to be the last line of defence in the event of the city walls being breached.



★ Central Courtyard

The palace is built around a courtyard paved with geometric marble tiles. The north side is lined with Hellenistic statues taken from the Odeion in Kos (see p171).

> Entrance to Ancient Rhodes exhibition (see p184)

> > Entrance

(see pp188-9)

Street of the Knights

The Chamber of the Nine Muses has a late Hellenistic mosaic featuring busts of the Nine Muses of Greek myth.

VISITORS' CHECKLIST

Ippotón. **Tel** 22410 23359. ▲ Aug–Sep: 8am–7pm Tue– Sun; Oct–Jul: 8:30am–3pm Tue– Sun; 12–3pm Good Fri. ■ 1 Jan, 25 Mar, Easter Sun, 1 May, 25, 26 Dec.
③ 6 ⊾ limited.



★ Main Gate

This imposing entrance, built by the Knights, has twin horseshoe-shaped towers with swallowtail turrets. The coat of arms is that of Grand Master del Villeneuve, who ruled from 1319 to 1346.

THE FIRST GRAND MASTER

The first Grand Master, or Magnus Magister, of the Knights was Foulkes de Villaret (1305–19), a French knight. He negotiated to buy Rhodes from the Lord of the Dodecanese, Admiral Vignolo de Vignoli. This left the Knights with the task of conquering the island's inhabitants. The

Knights of Rhodes (*see pp188–9*), as they became, remained here until their expulsion in 1522. The Villaret name lives on in Villaré, one of the island's white wines.

Foulkes de Villaret

Grand staircase

The Second

Chamber has a late Hellenistic mosaic and carved choir stalls.

STAR FEATURES

The First Chamber, with its

Entrance to Medieval Rhodes exhibition (see p184)

16th-century choir stalls, fea-

tures a late Hellenistic mosaic.

- \star Central Courtyard
- ★ Medusa Chamber

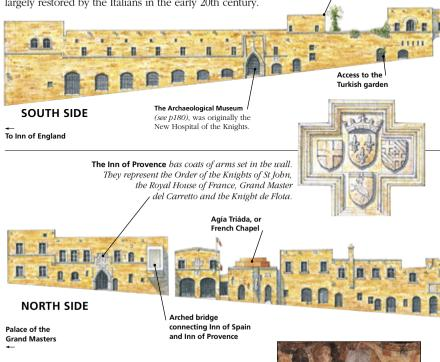
★ Main Gate

Rhodes: Street of the Knights

188

One of the old town's most famous sights, the medieval Street of the Knights (Odos Ippotón) is situated between the harbour and the Palace of the Grand Masters (*see pp188–9*). It is lined by the Inns of the Tongues, or nationalities, of the Order of St John. Begun in the 14th century in Gothic style, the Inns were used as meeting places for the Knights. The site of the German Inn is unknown, but the others were largely restored by the Italians in the early 20th century.

This residence was built for the head of the Tongue of Aragon, Diomede de Vilaragut.



The Knights of Rhodes



Coat of arms of Foulkes de Villaret, first Grand Master

Founded in the 11th century by merchants from Amalfi, the Order of Hospitallers of the Knights of St John guarded the Holy Sepulchre and tended Christian pilgrims in Jerusalem. They became a military order after the First Crusade (1096–9), but had to take refuge in Cyprus when Jerusalem fell in 1291. They then bought Rhodes from the

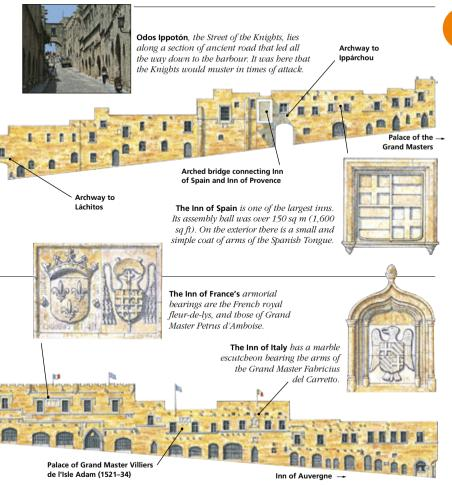
Genoese pirate Admiral Vignoli in 1306, and eventually conquered the Rhodians in 1309. A Grand Master was elected for life to govern the Order, which was divided into seven Tongues, or nationalities:

France, Italy, England, Germany, Provence, Spain and Auvergne. Each Tongue protected an area of city wall known as a Curtain. The Knights fortified the Dodecanese with around 30 castles and their defences are some of the finest examples of medieval military architecture.



The Knights were drawn from noble Roman Catbolic families. Those who entered the Order of the Knights of SI John swore vous of chastity, obedience and poverty. Although knights held all the major offices, there were also lay brothers.

RHODES



The Great Siege of Rhodes in 1522 resulted in the Knights being defeated by the Turks. From a garrison of 650 Knights, only 180 survived. They negotiated a safe departure, although the Rhodians who fought with them were slaughtered. Seven years later, the Knights found sanctuary on the island of Malta. Their final defeat



came in 1798 when Malta was annexed by Napoleon.

Pierre d'Aubusson,

Grand Master from 1476 to 1503, is featured in this market scene. He oversaw a bigbly productive time in terms of building in Rbodes, including completion of the Hospital (now the Archaeological Museum).



Exploring Rhodes New Town

The new town grew steadily over the last century, and became firmly established during the Italian Fascist occupation of the 1920s with the construction of the grandiose public buildings by the harbour. The New Town is made up of a number of areas including Néa Agora and Mandráki harbour in the eastern half of town. The Italian influence remains in these areas with everything from pizzerias to Gucci shops. The town's west coast is a busy tourist centre, with lively streets and a crammed beach.



Mandráki harbour with the two statues of deer at its entrance

Mandráki Harbour

The Harbour is the hub of life, the link between the Old and New towns where locals go for their evening stroll, or volta. It is lined with vachts and excursion boats for which you can book a variety of trips in advance.

A bronze doe and stag guard the harbour entrance, where the Colossus was believed to have stood. The harbour sweeps round to the ruined 15th-century fortress of Agios

Nikólaos, now a lighthouse. on the promontory past the three medieval windmills.

Elegant public buildings, built by the Italians in the 1920s. line Mandráki harbour: the post office, law courts, town hall, police station and the National Theatre all stand in a row. The National Theatre often shows Rhodian character plays based on folk customs.

Nearby, on Plateía Eleftherías, is the splendid church of the Evangelismós

THE COLOSSUS OF RHODES



Painting of the Colossus by Fischer von Erlach, 1700

One of the Seven Wonders of the Ancient World, the Colossus was a huge statue of Helios, the sun god, standing at 32-40 m (105-130 ft). Built in 305 BC to celebrate Rhodian victory over Demetrius, the Macedonian besieger, it was sculpted by Chares of Líndos. It took 12 years to build, using bronze from the battle weapons, and cost 9 tons (10 imperial tons) of silver. Traditionally pictured straddling Mandráki harbour, it probably stood at the Temple of Apollo, now the site of the Palace of the Grand Masters in the Old Town (see pp182-3). An earthquake in 227 BC caused it to topple over.



Government House, previously the Italian Governor's Palace

(Annunciation), a 1925 replica of the Knight's Church of St John which has a lavishly decorated interior. The Archbishop's Palace is next door beside a giant fountain, which is a copy of the Fontana Grande in Viterbo. Italy. Further along, the mock Venetian Gothic Government House (Nomarchía) is ornately decorated and surrounded by fine vaulted arcades. Unfortunately there is no access for tourists or the general public.

At the north end of Plateia Eleftherías is the attractive Mosque of Murad Reis. with its graceful minaret. It was named after a Turkish admiral serving under Suleiman who was killed during the 1522 siege of Rhodes Situated within the grounds is the Villa Kleoboulos, which was the home of the British writer Lawrence Durrell between 1945 and 1947. Also in the grounds is a cemetery reserved for Ottoman notables.

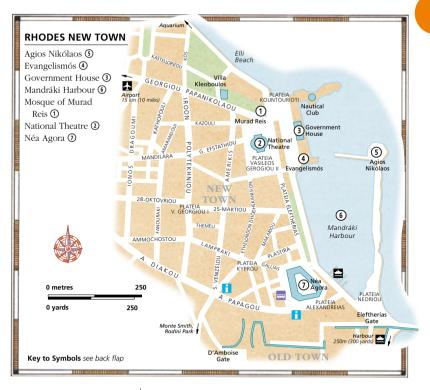
Heading north from the area around Mandráki harbour. a pleasant stroll along the waterfront via the crowded Elli beach leads to the northern tip of the New Town. The Hydrobiological Institute is situated on the coastal tip, housing the Aquarium. Set in a subterranean grotto, this is the only major aquarium in Greece, displaying nearly 40 tanks of fish. Opposite, on the north point of the island is Aquarium Beach, which is particularly good for windsurfing and paragliding.

💥 Aquarium

Hydrobiological Institute, Kássou. Tel 22410 27308. 💟 daily. 🕘 main public hols. 🐻 🛓




the Mosque of Murad Reis



Néa Agora

Mandráki is backed by the New Market or Néa Agora with its Moorish domes and lively cafés. Inside the market are food stalls, gift shops, small *souvláki* bars and cafés. It is popular as a meeting place for people coming from outlying villages and islands. Behind the Néa Agora, in the grounds of the Palace of the Grand Masters, a sound and light show is held. This takes place daily in one of four languages and tells the story of the overthrow of the Knights by Suleiman the Magnificent in 1522.



A view of the domed centrepiece of the New Market from Mandráki Harbour

Monte Smith

Monte Smith, a hill to the west of town, offers panoramic views over Rhodes town and the coast. It is named Monte Smith after the English Admiral Sir Sidney Smith who kept watch from there for Napoleon's fleet in 1802. It is also known as Agios Stéphanos.

The hill is the site of a 3rd-century BC Hellenistic city which was excavated by the Italians. They restored the 3rdcentury BC stadium, the 2nd-century BC acropolis and a small theatre or odeion. This was built in an unusual square shape and is used for performances of ancient drama in the summer. Only three columns remain of the once-mighty Temple of Pythian Apollo, and there are other ruins of the temples of Athena Polias and Zeus. Nearby, on Voreíou Ipeírou, are the remains of the Asklepieíon, a temple dedicated to the god of healing. Asklepios.

Rodíni Park

The beautiful Rodíni Park, 3 km (2 miles) to the south of Rhodes town, is now home to the Rhodian deer sanctuary, and perfect for a break away from the crowded centre. It is the site where the orator Aeschines built the School of Rhetoric in 330 BC, attended by both Julius Caesar and Cassius, although there are no remains to visit. Sights include a 3rd-century BC necropolis with Doric rock tombs and several Ptolemaic, rock-cut tombs. In medieval times the Knights grew their herbs at Rodíni.

Exploring Western Rhodes



An icon at Our Lady of Filérimos

The windswept west coast is a busy strip of hotels, bars and restaurants, along shingly beaches from Rhodes town to the airport at Paradísi. But head south and the landscape becomes green and fertile, with vineyards and wooded mountain slopes, dotted with traditional farming villages. The attractions include Moní Filerímou, Ancient Kámeiros, the wine-making village of Emponas, and the enchanting valley of Petaloúdes, the place that gives Rhodes its

name as the "Island of Butterflies". Further south is a dramatic mix of scenery with castle-topped crags and sea views to the islands of Chálki and Alimiá.

Ancient Ialyssós **2** Αρχαία Ιαλυσός

15 km (9 miles) SW of Rhodes town.

main public hols.

Named after a grandson of the sun god Helios, Ialyssós fused with two other Doric city-states. Líndos and Kámeiros, to create one capital. Rhodes. in 408 BC. As this new centre grew, Ialyssós. Líndos and Kámeiros lost their former importance. However, Ialyssós proved a much fought-over site: the Byzantines were besieged by the Genoese there in 1248; the Knights (see bb188-9) used it as a base before taking Rhodes in 1309: and it was Suleiman's headquarters before his assault on the Knights in 1522. The Italians used it again for gun positions during World War II.

The only remnant of the acropolis is the 3rd-century BC **Temple of Athena Polias and Zeus Poliefs** by the church of Agios Geórgios. The restored lion-head fountain, to the south, is 4th century BC.

Moní Filerímou ³ Μονή Φιλερήμου

15 km (9 miles) SW of Rhodes town. **Tel** 22410 92202.
to Triánda. Tue–Sun.
main public hols.

One of Rhodes' beauty spots, the hillsides of Filérimos are home to cypresses and pines. Among the trees sits Moní Filerímou, its domed chapels decorated with the cross of the Knights and the coat of arms of Grand Master Pierre d'Aubusson. A place of worship for 2,000 years, layers of history and traditions can be seen, from Phoenician to Byzantine, Orthodox and Catholic.

The main attraction is Our Lady of Filérimos, the Italian reconstruction of the Knights' 14th-century church of the Virgin Mary. The church is a complex of four chapels: the main one, built in 1306, leads to three others. The innermost chapel has a Byzantine floor decorated with a red mosaic fish.



Moní Filerímou in its woodland setting

For hotels and restaurants in this region see pp309–12 and pp334–6

The Italians erected a Calvary, from the entrance of the monastery, in the form of an avenue with the Stations of the Cross illustrated on plaques. On the headland stands a giant 18-m (59-ft) cross.

Petaloúdes

26 km (16 miles) SW of Rhodes town.

Petaloúdes, or Butterfly Valley, is a narrow leafy valley with a stream crisscrossed by wooden bridges. It teems, not with butterflies, but with Jersey tiger moths from June to September. Thousands are attracted by the golden resin of the storax trees, which exude vanillascented gum used for incense. Cool and pleasant, Petaloúdes attracts walkers as well as lepidopterists, and is at its most peaceful in the early morning before all the tour buses arrive.

There is a walk along the valley to the **Moní Panagías**

Kalópetras. This rural church, built in 1782, is a tranquil resting place, and the fine views are well worth the climb.


Jersey tiger moth

Ancient Kámeiros Αρχαία Κάμειρος

36 km (22 miles) SW of Rhodes town. Tel 22410 40037.
Tel 22410 4004.
Tel 22410 4004.
Tel 22410 4004.
Tel 22410 4004

Discovered in 1859, this Doric city was a thriving community during the 5th century BC. Founded by Althaemenes of Crete, the city was probably destroyed in a large earthquake in 142 BC. In spite of this, it remains one of the bestpreserved Classical Greek cities.

There are remains of a 3rdcentury BC Doric temple, an altar to Helios, public baths and a 6th-century BC Cistern, which supplied 400 families. The 6thcentury BC Temple of Athena Polias is on the top terrace, below which are remains of the Doric stoa, 206 m (675 ft) long.



Monólithos castle in its precarious position overlooking the sea

Skála Kameírou 6 Σκλα Καμείρου

50 km (30 miles) SW of Rhodes town.

The fishing harbour of Skála Kameírou makes a good place for lunch. It was the Doric city of an ancient port, and the outline of a Lycian tomb remains on the cliff side. Nearby,

Kritinía castle is one of the Knights' more impressive ruins. Its three levels are attributed to different Grand Masters. Clinging to the hillside, a cluster of white houses form the picturesque village of Kritinía.



55 km (34 miles) SW of Rhodes town.


Situated in the wild foothills of Mount Attávyros, the atmospheric village of Emponas has been home to the Cair winery since the 1920s and is also famous for its folk dancing and festivals. Although the village is popular for organized Greek nights, Emponas has maintained its traditional ways.

Monólithos Movóλιθος

80 km (50 miles) SW of Rhodes town. 250. 🚃 😭 Foúrni 5 km (3 miles) SW.

Named after its Monolith, a crag with a dramatic 235-m (770-ft) drop to the sea, Monólithos is the most important village in the southwest.

Situated at the foot of Mount Akramýtis, the village is 2 km (1 mile) from **Monólithos castle**. This impregnable 15thcentury fortress, built by Grand Master d'Aubusson, is perched spectacularly on the vast grey rock. Its massive walls enclose two small 15th-century chapels, Agios Panteleïmon



Sunset over the village of Emponas and Mount Attávyros

and Agios Geórgios, both decorated with frescoes. Views from the top are impressive.

Down a rough road south from the castle is the sheltered sandy beach of **Foúrni**, which has a seasonal taverna.

Environs

Between Emponas and Monólithos, the pretty hill village of **Siána** is famous for its honey and fiery *soúma* – a kind of grape spirit, like the Cretan raki. The villagers were granted a licence by the Italians to make the spirit, and you can sample both the firewater and honey at the roadside cafés. The village houses have traditional clay roofs, and the domed church of **Agios Panteleïmon** has restored 18th-century frescoes.

Moní Skiádi Ø Μονή Σκιάδι

8 km (5 miles) S of Apolakkiá. **Tel** 22440 46006. 🚃 to Apolakkiá. 🖸 daily.

Moní Skiádi is famous for its miraculous icon of the Panagía or the Blessed Virgin. When a 15th-century heretic stabbed the Virgin's cheek it was supposed to have bled, and the brown stains are still visible. The present monastery was built during the 18th and 19th centuries around the 13th-century church of Agios Stavrós, or the Holy Cross. At Easter the holy icon is carried from village to village until finally coming to rest for a month on the island of Chálki.

Exploring Eastern Rhodes

The sheltered east coast has miles of beaches and rocky coves, the crowded holiday playgrounds of Faliráki and Líndos contrasting with the deserted sands in the southeast. For sightseeing purposes the way east divides into two sections: from the southern tip of the island at Prasonísi up to Péfkoi, and then from Líndos up to Rhodes town. The landscape is a rich patchwork, from the oasis of Eptá Pigés and the orange groves in near Archángelos, to the stretches

of rugged coastline and sandy bays.

Fountain in Lárdos village

194

Moní Thárri 🛈 Μονή Θάρρι

40 km (25 miles) S of Rhodes town.

From the inland resort of Lárdos follow signs to Láerma, which is just north of Moní Thárri, famous for its 12th-century frescoes. Reached through a forest, the domed church was hidden from view in order to escape the attention of marauding pirates.

According to legend, it was built in the 9th century by a mortally ill Byzantine princess, who miraculously recovered when it was completed.

The 12th-century north and south walls remain, and there are vestiges of the 9th-century building in the grounds. The nave, apse and dome are covered with frescoes. Some walls have four layers of paintings, the earliest dating as far back as 1100, while there are three layers in the apse dating from the 12th–16th centuries. These



Asklipieío village

are more distinct, and depict a group of prophets and a horse's head. The monastery has been extended and has basic accommodation for visitors.

About 8 km (5 miles) south along a rough track is the pleasant village of **Asklipieío**, with the frescoed church of Kímisis tis Theotókou.

Líndos ① See pp196–7.

Archángelos **D** Αογάγγελος

33 km (20 miles) S of Rhodes town. 3,000.
5 *Stégna 3 km* (2 miles) E.

The island's largest village, Archángelos lies in the Valley of Aíthona, which is renowned for its oranges. The town itself is famous for pottery, handwoven rugs and leather boots. Traditionally worn as protection from snakes while in the fields working, they are made of sturdy cowhide for the feet, with soft goatskin leggings. The townspeople have their own dialect and are fiercely patriotic – some graves are even painted blue and white.

In the centre, the church of **Archángeloi Michaïl and Gavrili**, the village's patron saints, is distinguished by a tiered bell tower and pebblemosaic courtyard.

Above the town are ruins of the **Crusader castle**, built by Grand Master Orsini in 1467 as part of the Knights' defences against the Turks. Inside, the chapel of Agios Geórgios has a modern fresco of the saint in action against the dragon. To the east of the town lies the bay of **Stégna**, a quiet and sheltered stretch of sand.

Environs

South past Malónas is the castle of **Faraklós**. It was a pirate stronghold before the Knights saw them off and turned it into a prison. The fortress overlooks Charáki, a



Charáki village with the castle of Faraklós in the background

For hotels and restaurants in this region see pp309–12 and pp334–6



The sandy beach at Tsampíka

pleasant fishing hamlet, now growing into a holiday resort, with a pebble beach that is lined with fish tavernas.

Eptá Pigés **B** Επτά Πηγές

26 km (16 miles) S of Rhodes town. to Kolýmpia. 😭 Tsampíka 5 km (3 miles) SE.

Eptá Pigés, or Seven Springs, is one of the island's leading woodland beauty spots. Peacocks strut beside streams and waterfalls, where the seven springs feed a central reservoir. The springs were harnessed to irrigate the orange groves of Kolýmpia to the east. The lake can be reached either by a woodland trail, or Peacock at Eptá Pigés you can shuffle ankledeep in water through a 185-m (605-ft) tunnel.

Environs

Further east along the coast, the Byzantine **Moní Tsampíkas** sits on a mountain top at 300 m (985 ft). Legend has it that the 11th-century icon in the chapel was found by an infertile couple, who later conceived a child. The chapel hence became a place of pilgrimage for childless women come to pray to the icon of the Virgin. They also pledge to name their child Tsampíka or Tsampíkos, names unique to the Dodecanese. Below the monastery lies **Tsampika** beach, a superb stretch of sand that becomes very crowded in the tourist season. Various watersports are also available here.

Faliráki

15 km (9 miles) S of Rhodes town.

Faliráki, the island's most popular resort, consists of long sandy beaches surrounded

> by whitewashed hotels, holiday apartments and restaurants. Also a good base for families who like a lively holiday with plenty of activities, it is a brash and loud resort that caters mostly for a

younger crowd. As well as a waterslide complex,

there are all types of watersports to enjoy. There are bars and discos, and numerous places to eat, from fish and chips to Chinese. Other diversions include bungee-jumping or a visit to the Faliráki Snake House.

Faliráki Snake House Faliráki. Tel 22410 85841. Apr-Oct: daily. E.

Environs

Slightly inland, the village of **Kalythiés** offers a more traditional break. Its attractive Byzantine church, **Agía Eleoúsa**, contains some interesting frescoes. Further southeast,

rocky **Ladikó Bay** is worth a visit. It was used as a location for filming *The Guns of Navarone*.

Golfers can visit the 18-hole course at **Afántou** village, with its pebbly coves and beaches, popular for boat trips from Rhodes town. Set in apricot orchards, Afántou means the "hidden village", and it is noted for its hand-woven carpets.

Koskinoú 🚯 Κοσκινού

10 km (6 miles) S of Rhodes town. 1,200. E Réni Koskinoú 2 km (1 mile) NE.

The old village of Koskinoú is characterized by its traditional Rhodian houses featuring the *cboklákia* pebble mosaic floors and courtyards. There is an attractive church of **Eisódia tis Theotókou**, which has a multi-tiered bell tower. Nearby, **Réni Koskinoú** has good hotels, restaurants and beaches.

Environs

South of Koskinoú lies **Thérmes Kalithéas**, Kalithea Spa, once frequented for its healing waters. Now abandoned, the domed pavilions, pinkmarbled pillars and Moorish archways look quite bizarre. Often used in films, the spa is set in lovely gardens, reached through pinewoods. There is now a busy lido here, and the rocky coves are popular for scuba-diving and snorkelling.



A church with a tiered bell tower in Koskinoú village

Líndos 🝙 Δίνδος

196

Líndos was first inhabited around 3000 BC Its twin harbours gave it a head start over Rhodes' other ancient cities of Kámeiros and Ialyssós as a naval power. In the 6th century BC, under the benevolent tyrant Kleoboulos. Lindos thrived and grew rich from its many foreign colonies. With its dazzling white houses, Crusader

Carved stones of stoa

castle and acropolis dramatically overlooking the sea, Líndos is a magnet for tourists. Second only to Rhodes town as a holiday resort, it is now a National Historic Landmark, with development strictly controlled.



A traditional Líndian doorway

Exploring Líndos Village

Líndos is the most popular excursion from Rhodes town. and the best way to arrive is by boat. The narrow cobbled streets can be shoulder to shoulder with tourists in high summer, so spring or autumn are more relaxed times to visit. Líndos is a sun trap, and is known for consistently recording the highest temperatures on the island.

Traffic is banned so the village retains much of its charm and donkeys carry people up to the acropolis. But it is very busy, with a bazaar of gift shops and fastfood outlets. Happily there are also several good tavernas



Lindos lace seller on the steps to the acropolis

and at the other end of the scale there are a number of stylish restaurants offering international cuisine.

The village's winding lanes are fronted by imposing doorways which lead into the flower-filled courtvards of the unique Líndian houses. Mainly built by rich sea-captains between the 15th and 18th centuries, these traditional houses are called archontiká. They have distinctive carvings on the stonework, like ship's cables or chains, and are built round choklákia pebble mosaic courtyards (see p198). The older houses mix Byzantine and Arabic styles and a few have small captain's rooms built over the doorway. Some of the archontiká have been converted into apartments and restaurants.

In the centre of the village lies the Byzantine church of the Panagía, complete with its graceful bell tower and pantiled domes. Originally a 10th-century basilica, it was rebuilt beween 1489 and 1490. The frescoes inside were painted by Gregory of Sými in 1779

The battlements were built in the 13th century by the Knights of Rhodes.

> A trireme warship is carved into the rock

THE ACROPOLIS AT LINDOS

Perched on a sheer precipice 125 m (410 ft) above the village, the acropolis is crowned by the 4th-century BC Temple of Lindian Athena, its remaining columns etched against the skyline. The temple was among the most sacred sites in the ancient world, visited by Alexander the Great and supposedly by Helen of Troy and Herakles. In the 13th century, the Knights Hospitallers of St John fortified the city with battlements much higher than the original walls.

On the road which leads up to the acropolis is the Pántheon, a waxwork museum of characters in mythology, including gods and heroes, such as Perseus and Herakles. There are sound and light shows accompanying each character, and a souvenir shop.

Also on the path leading to the acropolis, are a number of women selling the lace for which Lindos is renowned Lindian stitchwork is sought after by museums throughout the world: it is said that even Alexander the Great wore a cloak stitched by Lindian



Líndos Stoa This colonnade or stoa was built in the Hellenistic period around 200 BC.

For hotels and restaurants in this region see pp309-12 and pp334-6



The acropolis overlooking Líndos town and bay

women. The main beach at Líndos, **Megálos Gialós**, is where the Líndian fleet once anchored, and it sweeps north of the village round Líndos bay. It is a popular beach and it tends to get very crowded in summer, but a wide selection of watersports are available. It is also safe for children, and several tavernas can be found along the beachfront.

Pántheon
 Along the road to the acropolis.
 Apr–Oct: daily.
 G



The Doric stoa was built in the 3rd century BC.

Temple of Lindian Athena, 4th century BC

> Agios Ioánnis, the church of St John, was built in the 13th century.

The palace of the commander of the fortress was added in the period of the Knights. Medieval entrance to the acropolis Doric stoa

Roman temple – of Diocletian, 3rd century AD

VISITORS' CHECKLIST

Environs

Tiny, trendy **Pallás** beach is linked to Líndos's main beach by a walkway. Nudists make for the headland, around which is the more exclusive **St Paul's Bay**, where the Apostle landed in AD 43, bringing Christianity to Rhodes. An idyllic, almost enclosed cove, it has azure waters and a white chapel dedicated to St Paul, with a festival on 28 June.

Although called the **Tomb of Kleoboulos**, the stone monument on the promontory north of the main beach at Líndos bay had nothing to do with the great Rhodian tyrant. The circular mausoleum was constructed around the 1st century BC, several centuries after his death. In early Christian times the tomb was converted into the church of Agios Aimilianós, though who was originally buried here still remains a mystery.

Péfkos, 3 km (2 miles) south of Líndos, has small sandy beaches fringed by pine trees, and is fast developing as a popular resort.

Lárdos is a quiet inland village, 7 km (4 miles) west of Líndos. Lárdos Bay, 1 km (0.5 mile) south of the village, has sand dunes bordered by reeds, and is being developed with upmarket village-style hotels.

RECONSTRUCTION OF THE ACROPOLIS (C.AD 300)

Propylaia Propylaia



Nimporió with Agios Nikólaos church towering above the surrounding buildings

Chálki Χάλκη

280. Nimporió. Piátsa,
 Nimporió (22460 45333). Chorió:
 Panagía 15 Aug. Nimporió.
 www.chalki.gr

Chálki was once a thriving sponge-fishing island, but was virtually abandoned when its sponge divers emigrated to Florida in search of work in the early 1900s. Tourism has grown steadily as the island has been smartened up. Once fertile. Chálki's water table was infiltrated by sea water and the island is now barren with fresh water shipped in by tanker. Sheep and goats roam the rocky hillside, there is little cultivation and produce is imported from Rhodes.

Nimporió

Chálki's harbour and only settlement, Nimporió is a quiet and picturesque village with a Neo-Classical flavour.



A goat farmer in Chálki on his journey home

The main sight in Nimporió is the church of **Agios Nikólaos** with its elegant bell tower, the highest in the Dodecanese, tiered like a wedding cake. The church is also known for its magnificent black and white *choklákia* pebble mosaic courtyard depicting birds and the tree of life. The watchful eye painted over the main door is to ward off evil spirits.

A row of ruined windmills stands above the harbour, which also boasts an Italianate

CHOKLAKIA MOSAICS

A distinctive characteristic of the Dodecanese, these decorative mosaics were used for floors from Byzantine times onwards. An exquisite art form as well as a functional piece of architecture, they were made from small sea pebbles, usually black and white but occasionally reddish, wedged together to form a kaleidoscope of raised patterns. Kept wet, the mosaics also helped to keep houses cool in the heat.

Early examples featured abstract, formal and mainly geometric designs such as circles. Later on the decorations became more flamboyant with floral patterns and symbols depicting the lives of the householders with ships, fish and trees. Aside from Chálki, the houses of Lindos also have fine mosaics (*see pp* 196–7). On Sými the church of Agios Geórgios (*see p* 178) depicts a furious mermaid about to dash a ship beneath the waves.

town hall and post office plus a fine stone clock tower. Nearby is sandy **Póntamos** beach, which is quiet and shallow and suitable for children.

Around the Island

The island is almost trafficfree so it is ideal for walkers. An hour's walk uphill from Nimporió is the abandoned former capital of **Chorió**. Its Grusader castle perches high on a crag, worth a visit for the coat of arms and Byzantine



A *choklákia* mosaic outside Moní Taxiárchi in Sými



Circular choklákia mosaic in Chálki frescoes in the ruined chapel. On a clear day you can see Crete. The Knights of St John (see pp188–9) built it on an ancient acropolis, using much of the earlier stone.

The Byzantine church of the **Panagía** below the castle has some interesting frescoes and is the centre for a giant festival on 15 August. Clinging to the mountainside opposite is the church of **Stavrós** (the Cross).

From Chorió you can follow the road west to the Byzantine **Moní Agíou Ioánnou**

Prodrómou (St John the Baptist). The walk takes about three to five hours, or it is a one hour drive. The monastery has an attractive shaded courtyard. It is best to visit in the early morning or to stay overnight: the caretakers will offer you a cell. You can walk from Nimporió to the pebbly beaches of Kánia and Dyó Gialí or take a taxi boat.



The interior of Moní Agíou Ioánnou Prodrómou

Outlying Islands

Excursions run east from Nimporió to deserted **Alimiá** island, where Italy berthed some submarines in World War II. There are several small chapels and a ruined castle.

Kastellórizo Καστελλόριζο

An and the set of the se

Remote Kastellórizo is the most far-flung Greek island, just 2.5 km (1.5 miles) from Turkey but 120 km (75 miles) from Rhodes. It was very isolated until the airport opened up tourism in 1987. Kastellórizo has no beaches, but clear seas full of marine life, including monk seals, and it is excellent for snorkelling. Known locally as Megísti (the biggest), it is the largest of 14 islets.

The island's population has declined from 15,000 in the 19th century to nearly 300 today. From 1920 it was severely oppressed by the Italians who occupied the Dodecanese, and in World War II it was evacuated and looted.

Despite hardships, the waterside bustles with tavernas and sometimes impromptu music and dancing. It is a strange backwater but the indomitable character of the islanders is famous throughout Greece.

Kastellórizo town is the island's only settlement with reputedly the best natural harbour between Piraeus and Beirut. Above the town is the ruined fort or kástro with spectacular views over the islands and the coast of Turkey. It was named the Red Castle (Kastello Rosso) by the Knights of St John due to its red stone, and this name was adopted by the islanders. The Castle Museum contains costumes, frescoes and photographs. Nearby, cut into the rock, is Greece's only Lycian Tomb. from the ancient Lycian civilization of Asia Minor. It is noted for its Doric columns.

Most of the old Neo-Classical houses stand in ruins, blown up during World War II or destroyed by earthquakes.



A traditional housefront in Kastellórizo town

However, buildings are being restored as tourism develops. The Italian film *Mediterraneo* was set here and since then the island has attracted many Italian tourists.

Highlights worth seeing include the elegant cathedral of **Agioi Konstantinos kai Eléni**, incorporating granite columns from the Temple of Apollo in Patara, Anatolia.

From town a path leads up to four white churches and the **Palaiókastro**. This Doric fortress and acropolis has a 3rd-century BC inscription on the gate referring to Megísti.

A boat trip southeast from Kastellórizo town to the spectacular **Parastá Cave** should not be missed; it is famed for its stalactites and the strange light effects on the vivid blue waters.

Castle Museum

Kastellórizo town. **Tel** 22460 49283. Tue–Sun. main public hols.



Kastellórizo town with Turkey in the background







Wild, rugged Kárpathos is the third-largest island in the Dodecanese. Dramatically beautiful, it has remained largely unspoilt despite the recent increase in tourism. Like most of the Dodecanese, it has had a chequered history including periods of domination by both the Romans and Byzantines. Once known as Porfiris, after

the red dye that is manufactured locally, the island's name today is thought to derive from the word arpaktós ("robbery"), as the

KFY

For key to map see back flap

T.

Folk reliefs on a taverna in Diafáni

Kárpathos Town

Kárpathos town, also known

the southeast of Vróntis bay.

Once an ordinary working

out all around the bay. The

waterfront is bustling with

cafés and restaurants that

serve international fare.

as Pigádia, is the island's main

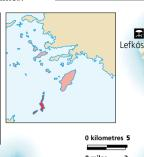
island was a popular pirate lair in medieval times

Crete

helathros

Bav

(Siteía, Irákleio)



Opposite the Italianate town hall. Kárpathos park has an openair display of ancient objects. Exhibits include an early Christian marble font and objects discovered in 5th-century BC Mycenaean tombs on the icland

Environs

South of Kárpathos town there is a pretty walk through olive groves to the main resort of Amoopí, 7 km (4 miles) away, with its string of sandy



beaches. Above Amoopí, the village of Menetés, nestling at 350 m (1,150 ft) on the slopes of Mount Profítis Ilías, has quaint vine-covered streets. The traditional pastel-coloured houses have attractive courtyards and gardens. Inside the village church is a carved wooden iconostasis.

KASOS



The white mansions of Apéri, clustered on the hillside

The historical village of Olympos, sitting high in the hills of northern Kárpathos

Around the Island

A mountainous spine divides the wild north from the softer. fertile south. On the west coast, 8 km (5 miles) from Menetés, the village of Arkása has been transformed into a resort. In 1923, the 4thcentury church of Agía Anastasía was discovered. It contained some fine early Byzantine mosaics, the best of which depicts two deer gazing into a water jug, now in the Rhodes's Archaeological Museum (see p184).

SARIA

Vroukoúnda

Avlóna.

Olympos

Apélla 😨

Kyrá

i 📩 📼

Panagiá

Amoopi

T

Crete

(Siteía)

Kalí Límni

685 m

2.250 ft

Othos .

Arkása 🛛

T.

Apéri .

KARPATHOS TOWN

Profitis Ilias

510 m 1,670 ft

不

Menetés

Chálki

Rhodes 1

Diafáni

Apéri, 8 km (5 miles) north of Kárpathos town, was the island's capital until 1892, and is said to be one of the richest villages in Greece. It sits 300 m (985 ft) up Mount Kalí Límni and has fountains and fine houses with exquisite gardens dating from the 1800s.

Othos, just to the west of Apéri, is the highest village on the island, at 450 m (1,500 ft) above sea level. It is also one

VISITORS' CHECKLIST 🚯 5.000. 🔼 17 km (11 miles) S of Kárpathos town. town, Diáfani, 🔤 corner of 28th Oktovriou & Dimokratias Kárpathos town. 🚼 Kárpathos town (22450 22222) Panagia at Olympos: 15 Aug.

Outlying Islands

North of Avlóna is the island of Sariá site of ancient Nísvros where the ruins of the ancient city can be seen. Excursion boats go there from Diafáni. Barely touched by tourism.

Kásos, off the south coast of Kárpathos, was the site of a

massacre by the Turks in 1824.

commemorated annually on 7

June in the capital, Frý. Near the village of Agía Marína are

two fine caves. Ellinokamára

and stalagmites. Chélathros

and Sellái both with stalactites

Bay is ideal for sun lovers, as

are the quiet beaches of the

tinv offshore islet

of Armáthia.



Windmills in the traditional village of Olympos

of the oldest, with traditional Karpathian houses. One of the houses is a Folk Museum with textiles and pottery on show. There is also a family loom and tools for traditional crafts.

The west coast resort of Lefkós is considered to be the iewel of the island by the Karpathians, with its three horseshoe bays of white sand. On the east coast. Kvrá Panagiá, with its pink-domed church, is another beautiful cove of fine white sand Apélla, the next beach along. is a stunning crescent of sand with azure water

Diafáni, a small, colourful village on the northeast coast, has a handful of tavernas and hotels and both sand and shingle beaches. A 20-minute bus-ride away is the village of Olympos, which spills down from a bleak ridge 600 m (1.950 ft) up. Founded in 1420. and virtually cut off from the rest of the island for centuries by its remote location, this village is now a strange mix of medieval and modern. The painted houses huddle together in a maze of steps and alleys just wide enough for mules. One traditional house, with just a single room containing many embroideries and bric-a-brac, is open to visitors. Customs and village life are carefully preserved and traditional dress is daily wear for the older women who still bake their bread in outdoor ovens.

From Olympos a rough track leads north to Avlóna, inhabited only in the harvest season by local farmers. From here, Vroukoúnda, the site of a 6th-century BC city, is a short walk away. Remains of the protective city walls can be seen as can burial chambers cut into the cliffs

Folk Museum

Othos village. O Apr-Oct: daily. Nov-Mar.

THE TRADITIONS OF OLYMPOS

The costume of the women of Olympos consists of white pantaloons with an embroidered tunic or a dark skirt with a long patterned apron. Fabrics are heavily embroidered in lime green, silver and bright pinks. Daughters wear a collar of gold coins and chains to indicate their status and attract suitors. The society was once strictly matriarchal. Today the mother passes on her property to the first-born daughter and the father to his son, ensuring that the personal fortunes of each parent are preserved through the generations.



Matriarch at the Olympos windmills

Traditional houses in Olympos often have decorative balconies and the initials of the owners sculpted above the entrance. Consisting of one room built around a central pillar with fold-away bedding, they are full of photographs and souvenirs. People flock to Olympos from all over the world for the Festival of the Assumption of the Virgin Mary, from 15 August, one of the most important festivals in the Orthodox church. The village celebrations of music and



Interior of an Olympos house

dance last three days. Traditional instruments are played, including the lýra, which stems from the ancient lyre, the bagpipe-like goatskin tsampourás, and the laoúto. which is similar to a mandolin.

For hotels and restaurants in this region see pp309-12 and pp334-6



THE CYCLADES

ANDROS · TINOS · MYKONOS · DELOS · SYROS · KEA KYTHNOS · SERIFOS · SIFNOS · PAROS · NAXOS · AMORGOS IOS · SIKINOS · FOLEGANDROS · MILOS · SANTORINI

eriving their name from the word "kyklos", meaning circle. because they surround the sacred island of Delos, the Cyclades are the most visited island group. They are everyone's Greek island ideal, with their dazzling white houses, twisting cobbled alleyways, blue-domed churches, billtop windmills and stunning beaches.

The islands were the cradle of the Cvcladic civilization (3000-1000

BC). The early Cycladic culture developed in the Bronze Age and has inspired artists ever since with its white marble figurines. The Minoans from Crete colonized the islands during the middle Cycladic era, making trading centre. During the late

Cycladic period the Mycenaeans dominated, and Delos became their religious capital. The Dorians invaded the islands in the 11th century BC, a calamity that marked the start of the Dark Ages.

Venetian rule (1204–1453) had a strong influence, evident today in the medieval kástra seen on many islands and the Catholic communities on Tínos, Náxos and Sýros.

There are 56 islands in the group, 24 inhabited, some tiny and undisturbed, others famous holiday playgrounds. They are the ultimate islands for sun, sea and sand holidays, with good nightlife on Mýkonos and Ios. Sýros, the regional and commercial capital, is one of the few islands in the Akrotíri on Santoríni a major Traditional mule group where tourism is not the mainstay. Cycladic life is gener-

ally centred on the village, which is typically divided between the harbour and the upper village, or Chóra, often topped with a kástro.

Most of the Cyclades are rocky and arid, with the exceptions of wooded and lush-valleyed Andros, Kéa and Náxos. This variety ensures the islands are popular with artists, walkers and those seeking quiet relaxation.



The sandy cove of Kolympithres beach. Páros



Exploring the Cyclades

The Cyclades are best known for their beaches and whitewashed clifftop villages with stunning views: most famously. Firá on Santoríni. Mýkonos and Ios are well-established beach destinations, while more remote islands such as Mílos and Amorgós also have beautiful stretches of sand. Packed in July and August, these usually arid islands are beautiful in spring when they are carpeted with wild flowers. Varying in character, some of the islands, such as Síkinos, are quiet and traditional whereas others, such as Ios, are more nightlifeorientated. The Cyclades also offer a rich ancient history, evident in the ruins of ancient Delos

GETTING AROUND

Páros and Sýros are the travel hub of the Cyclades. Ferries serve most of the islands from here and link to Crete and the Dodecanese. The islands are buffeted by the strong *meltémi* wind from July to September. It provides relief from the heat but can play havoc with ferry timetables.

Mýkonos and Santoríni have international airports, and islands with domestic airports include Sýros, Mílos, Páros and Náxos.

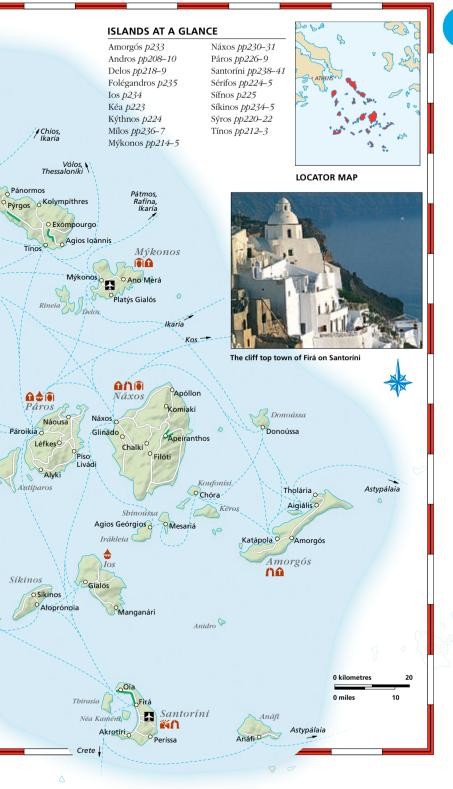
SEE ALSO

- Where to Stay pp313-17
- Where to Eat pp336–8
- Travel Information pp366-9



Boat garages in Mandrákia, Mílos





Andros 'Ανδρος

The northernmost of the Cyclades. Andros is lush and green in the south, scorched and barren in the north. The fields are divided by distinctive dry-stone walls. The island was first colonized by the Ionians in 1000 BC. In the 5th century BC, Andros sided with Sparta during the Peloponnesian War (see p24). After Venetian rule, the Turks took power in 1566 until the War of Independence. Andros has long been the holiday haunt of wealthy Athenian shipping families.

Andros Town Χώοα

🚯 1.680. 🚃 Plateía Agías Olgas. 1 22820 22316.

The capital, Andros town, or Chóra, is located on the east coast of the island 20 km (12 miles) from the island's main port at Gávrio

An elegant town with magnificient Neo-Classical buildings, it is the home of some of Greece's wealthiest shipowners. The pedestrianized main street is paved with marble slabs and lined with old mansions converted into

public offices among the kafeneía and small shops.

Plateía Kaïri

This is the main square in the town's Ríva district and is home to the Archaeological Museum, built in 1981. The museum's most famous exhibit is the 2nd-century BC Hermes of Andros, a fine marble copy of the 4th-century BC bronze original. Other

exhibits include the Matron of Herculaneum. which was found with the Hermes, and finds from the 10thcentury BC city at Zagorá. There are also finds from Ancient Palaiópoli (see p210) near Mpatsí, architectural illustrations and a large collection of ceramics

The Museum of Modern Art, which was endowed by the Goulandrís family, has an excellent collection of paintings by 20th-century artists such as Picasso and

Braque and lead-

The Hermes of Andros. in the Archaeological Museum

> ing Greek artists such as Alékos Fasianós. The sculpture garden has works by Michális Tómpros (1889–1974).

Archaeological Museum Plateía Kaïri. **Tel** 22820 23664. 🚺 Tue–Sun. 💽 Mon, main public hols. 🕼

Museum of Modern Art Plateía Kaïri. **Tel** 22820 22444. 🕽 Wed–Mon. 💽 main public hols. 🔣 except Sun.



Typical white houses and a small church in Káto Kástro For hotels and restaurants in this region see pp313-7 and pp336-8

Káto Kástro and Plateía Ríva

From Plateía Kaïri an archway leads into the maze of streets that form the medieval city Káto Kástro, wedged between Parapórti and Nimporió bays. The narrow lanes lead to windswept Plateía Ríva at the end of the peninsula, jutting into the sea and dominated by the heroic statue of the Unknown Sailor by Michális Tómpros. Just below, a precarious stone bridge leads to the islet opposite, with the Venetian castle. Mésa Kástro, built in 1207-1233 The Maritime Museum has model ships, photographs and a collection of nautical instruments on display, is situated inside the town hall.

On the way back to the centre of the town is the church of Panagía Theosképasti built in 1555 and dedicated to the Virgin Mary. Legend has it that the priest could not afford the wood for the church roof, so the ship delivering the wood set sail again. It ran into a storm and the crew prayed to the Virgin for help, promising to return the cargo to Andros. The seas were miraculously calmed and the church became known as Theosképasti, meaning



Statue of the Unknown Sailor

"sheltered by God". Maritime Museum

Plateía Ríva. **Tel** 22820 22275. Apr-Sep: Wed-Mon; Oct-Mar: Fri–Sun. 🗑 main public hols. 🚳

Fnvirons

Steniés, 6 km (4 miles) northwest of Andros town, is very beautiful and popular with wealthy shipping families. Fifteen minutes' walk southwest of Steniés, the 17thcentury Mpístis-Mouvelás tower is a fine example of an Andriot house.

Below Steniés lies Giália beach where there is a fish taverna and trees for shade. In Apoíkia, 3 km (2 miles) west, mineral water is bottled from the Sáriza spring. You can taste the waters at the spring.

Around Andros Island



Lion's head

fountain in Ménites

Prosperous, neat, and dotted with many white dovecotes first built by the Venetians, Andros retains its traditional charm while playing host to international holiday-makers. There are a number of unspoiled sandy beaches, watersport facilities, wild mountains and a good network of footpaths. However, unless

you are a keen trekker, car or bike hire is essential as the bus service is quite limited.

Mesariá **2** Μεσαριά

8 km (5 miles) SW of Andros town.

From Andros town the road passes through the medieval village of Mesariá with ruined tower-houses and the pantiled Byzantine church of the **Taxiárchis**, built by Emperor Emanuel Comnenus in 1158 and recently restored.

Springs gush from marble lion's head fountains in the leafy village of **Ménites**, just above Mesariá. Ménites is

SIGHTS AT A GLANCE

Andros Town ① Gávrio ③ Mesariá ② Moní Panachrántou ③ Mpatsí ⑤ Palaiókastro ④ known both for its nightingales and for the taverna overlooking a stream. Steps lead up to the pretty restored church of **Panagía** i **Koúmoulos** (the Virgin of the Plentiful) thought to be built on the site of an ancient Temple of Dionysos.



Moní Panachrántou overlooking the valley

VISITORS' CHECKLIST

9,000. Gávrio.
 22820 22275. Agios
 Panteleïmon Festival at Moní
 Panachrántou: 27 Jul.

Moní Panachrántou 3 Μονή Παναγράντου

12 km (7 miles) SW of Andros town. **Tel** 22820 51090. 🚺 daily.

This spectacular monastery is perched 230 m (755 ft) above sea level in the mountains southwest of Andros town. It can be reached either by a two-hour steep walk from Mesariá or a three-hour trek from Andros town.

It was founded in 961 by Nikifóros Fokás, who later became Byzantine Emperor as

reward for his help in the liberation of Crete from Arab occupation. The fortified monastery is built in Byzantine style and todav houses just three monks The church holds many treasures, including the skull of Agios Panteleïmon. believed to have healing powers. Visitors flock here to see the skull on the saint's annual festival day.



Palaiókastro 4

Παλαιόκαστρο

18 km (11 miles) SW of Andros town.

High on a rocky plateau inland is the ruined Venetian Palaiókastro built between 1207 and 1233. Its alternative name, the Castle of the Old Woman is after a woman who betraved the Venetians to the Turks in the 16th century. After tricking her way inside the castle, she opened the gates for the Ottoman Turks. Appalled by the bloody massacre that followed, she hurled herself off the cliffs near Kórthio, 5 km (3 miles) to the southeast, in remorse, The rock from which she iumped is known as Tis Griás to Pídima, or Old Lady's Leap.

Mpatsí **5** Μπατσί

8 km (5 miles) S of Gávrio.

Built around a sweeping sandy bay, Mpatsí is a pretty resort. It has a small fishing harbour and a maze of narrow lanes reached by white steps from the café-lined seafront. Despite the lively nightlife Mpatsí has retained its village atmosphere. The main beach is popular with families while **Delavógias** beach, south along the coastal track, is a favourite with naturists. Agía Marína, further along, has a friendly, family-run taverna.

Environs

South of Mpatsí the original capital of Andros, **Ancient Palaiópoli**, was inhabited until around AD 1000 when the people moved to Mesariá (see p209). It was largely destroyed in the 4th century AD by an earthquake, but part of the acropolis is still visible, as are the remains of some of the temples under the sea.

Inland lies Káto Katákoilos village. known for its island music and dance festivals A rough track leads north from here to remote Aténi a hamlet at the head of a lush vallev. Two beautiful beaches lie further to the windy northeast. in the bay of Aténi. The garden village of Arnás, high on the slopes of the Kouvára mountain

and is one of the island's greenest spots. The area has many dry-stone walls and is spectacular walking country.

Ancient Palaiópoli 9 km (6 miles) S of Mpatsí. Unrestricted access. & limited.

Gávrio 6 Γαύριο

March 450. ★ ★ Fellós 4 km (2.5 miles) NW.

Gávrio is a rather characterless port which, at weekends, becomes packed with Athenians heading for their holiday homes. There is a beach, a good campsite and plenty of tavernas. During the high season it can be the only place with rooms available as



The beach at Mpatsí Bay on Andros

For hotels and restaurants in this region see pp313-7 and pp336-8



Agios Pétros tower near Gávrio

Mpatsí is often pre-booked by package companies.

Environs

From Gávrio, it takes an hour or so to walk up to the tower of Agios Pétros, the island's best-preserved ancient monument. Dating from the Hellenistic era, the tower stands 20 m (66 ft) high in an olive grove below the hamlet of Káto Agios Pétros. The upper storeys of the tower were reached by footholds and an internal ladder, and its inner hall was once crowned by a corbelled dome. The purpose of the tower remains a mystery, although it may have been built to serve as a watchtower to guard the nearby mines from attack by marauding pirates.

North of Gávrio there are good beaches beyond the village of Varsamiá, which has two sandy coves. **Fellós** beach is the best, but is fast being developed with holiday villas.

A turn-off from the coastal road, 8 km (5 miles) south of Gávrio, leads to the 14thcentury convent, **Zoödóchos Pigí**, the Spring of Life. Only a handful of nuns remain where there were 1,000 monks, but they are happy to show visitors their collection of icons and Byzantine tapestries.

Cycladic Art

With their simple geometric shapes and purity of line, Cycladic marble figurines are the legacy of the islands' Bronze-Age civilization (*see pp28–9*) and the first real expression of Greek art. They all come from graves and are thought to represent, or be offerings to, an ancient deity. The earliest figures, from before 3000 BC, are slim and violinshaped. By the time of the Keros-Sýros culture of 2700–2300 BC. the forms are recognizably human and usually female. They range from palmsized up to life-size, the proportions remaining consistent. Obsidian blades, marble bowls prefiguring later Greek art, abstract jewellery and pottery, including the strange "frying pans", also survive. The examples of Cycladic art shown here are from the Museum of Cycladic Art in Athens (*see p291*). Cycladic artefacts are also in many museums throughout the Cyclades.

"Violin" figurines, such as this one, date from the early Cycladic period of 3300–2700 BC. Often no bigger than a band, the purpose of these bighly schematic representations of the buman form is unknown. In some graves up to 14 of these figurines were found; other graves bad none.

"Frying pan" pottery vessels take their name from their shape but their function is unknown. They may have been used in religious rituals. Decorated with spirals or suns, they belong to the mature phase of Cycladic art.

Collared vases, or kandelas, carved from marble, are one of the bigb points of Cycladic art. Probably used for food storage, the four lugs on the sides would bave allowed them to be bung from a support.



This male figurine, found together with a female figurine, is one of the few male figures to have been found. He is also atypical in baving one arm raised and a band shung across bis chest.



This female figurine with folded arms is typical of Cycladic sculpture. The bead is slightly tipped back, with only minimal markings for arms, legs and features.

INFLUENCE ON MODERN ART

Considered crude and ugly when first discovered in the 19th century, the simplicity of both form and decoration of Cycladic art exerted a strong influence on 20th-century artists and sculptors such as Picasso, Modigliani, Henry Moore and

Constantin Brancusi.



Standing Figures



Tínos Τήνος

A craggy vet green island, Tínos was first settled by Ionians in Archaic times. In the 4th century BC it became known for its Sanctuary of Poseidon and Amphitrite. Under Venetian rule from medieval times. Tinos became the Ottoman Empire's last conquest in 1715. Tinos has over 800 chapels, and in the 1960s the military Junta declared it a holy island. Many Greek Orthodox pilgrims come to the church of the Panagía Evangelístria (Annunciation) in Tínos town. The island is also known for its many dovecotes (*peristeriónes*), scattered across the landscape.



Tinos town and the small harbourfront

Tínos Town

A typical island capital. Tínos town has narrow streets, whitewashed houses and a bustling port lined with restaurants and hotels.

Panagía Evangelístria

Church & museums
Church & museums Tel 22830 22256. 👢 Situated at the top of Megalóchari, the main street that runs up from the ferry, Panagía Evangelístria, the church of the Annunciation, dominates Tinos town. The pedestrian-

ized Evangelistrías, which runs parallel to Megalóchari, is packed with stalls full of icons and votive offerings. Built in 1830,

KEY

the church houses the island's miraculous icon. In 1822. during the Greek War of Independence. Sister Pelagía, a nun at Moní Kechrovouníou. had visions of the Virgin Mary showing where an icon had been buried. In 1823, acting on the nun's directions, excavations revealed the icon of the Annunciation of the Archangel Gabriel, unscathed after 850 years underground. Known in Greece as the Megalóchari (the Great Joy) the icon was found to have healing powers, and the church became

a pilgrimage centre for Orthodox \mathbb{R}

Pánormos

Pýrgos

Christians, Tínos becomes verv busv during the festivals of the Annunciation and the Assumption when the icon is paraded through the streets (see bb48-9)

Archaeological Mucoum oxhibit from Exómpourgo

and the devout often crawl to Panagía

Evangelístria. The church is a treasury of offer-

ings, such as an orange tree made of gold and silver, from pilgrims whose pravers have been answered. The icon itself is so smothered in gold and jewels it is hard to see the painting. The crypt where it was found is known as the chapel of Evresis, or Discovery. Where the icon lav is now lined with silver and the holv spring here, Zoödóchos Pigí. is said to have healing powers.

The vestry has gold-threaded ecclesiastical robes, and valuable copies of the gospels.



Pilgrim crawling to the Panagía Evangelístria



 \mathbb{R}

For hotels and restaurants in this region see pp313-7 and pp336-8



The pretty village of Pýrgos in the north of the island

Also within the complex is a museum with items by local sculptors and painters, including works by sculptors Antónios Sóchos, Geórgios Vitális and Ioánnis Voúlgaris. The art gallery has works of the Ionian School, a Rubens, a Rembrandt and 19th-century works by international artists.

👔 Archaeological Museum

Megalóchari Tel 22830 22670. Tue-Sun. Main public hols. On Megalóchari, near the church, is the Archaeological Museum which has displays of sculptures of nereids (seanymphs) and dolphins found at the Sanctuary of Poseidon and Amphitrite. There is also a 1st-century BC sundial by Andronikos Kyrrestes, who designed Athens' Tower of the Winds (see p287), and some huge 8th-century BC storage iars from ancient Tínos on the rock of Exómpourgo.

Environs

East of town, the closest beach is shingly **Agios Fokás**. To the west is the popular beach at **Stavrós**, with a jetty that was built in Classical times. To the north near Kiónia are the foundations of the 4thcentury BC **Sanctuary of Poseidon and Amphitrite**, his sea-nymph bride. The excavations here have yielded many columns, or *kiónia*, after which the surrounding area is named.

Around the Island

Tinos is easy to explore as there are plenty of taxis and a good bus service around the island. North of Tinos town is the 12th-century walled **Mon**í Kechrovouníou, one of the largest convents in Greece. You can visit the cell where Sister Pelagía had her visions and the chest where her embalmed head is kent

At 640 m (2,100 ft) high, the great rock of **Exómpourgo** was the site of the Archaic city of Tínos and later became home to the Venetian fortress



The interior of the 12th-century Moní Kechrovouníou

VISITORS' CHECKLIST

M 9,000. ➡ Tinos town. ➡ Quay, Tinos town. ➡ corner of Kionion & Vlacháki, Tinos town (22830 29146). ➡ Annunciation & Panagia at Panagia Evangelistrias, Tinos town: 25 Mar & 15 Aug.

of St Elena. Built by the Ghisi family after the Doge handed over the island to them in 1207, the fortress was the toughest stronghold in the Cyclades, until it surrendered to the Turks in 1714. You can see remains of a few ancient walls on the crag, medieval houses, a fountain and three churches.

From Kómi, to the north, a valley runs down to the sea at **Kolympíthres**, with two sandy bays: one is deserted; the other has rooms and tavernas.

Overlooking the harbour of Pánormos in the northwest of the island, the pretty village of **Pýrgos** is famous for its sculpture school. The area is known for its green marble, and the stonework here is among the finest in the islands. Distinctive, carved marble fanlights and balconies decorate the island villages. There are examples at the Giannoúlis Chalepás Museum, housed in the former home of the island's renowned sculptor (1851–1938). The old grammar school is now the School of Fine Arts, and a shop in the main square exhibits and sells works by the students.

Giannoúlis Chalepás Museum Pýrgos. daily. Oct-Apr. 188

THE PERISTERIONES (DOVECOTES) OF TINOS

The villages of Tínos are studded with around 1,300 beautiful white dovecotes (*peristeriónes*), all elaborately decorated. They have two storeys: the lower floor is for storage, the upper houses the doves and is usually topped with stylized winged finials or mock doves. The breeding of doves was introduced by the Venetians. Although also found on the islands of Andros and Sífnos, the *peristeriónes* of Tínos are considered the finest.



A dovecote in Kámpos with traditional elaborate patterns

Mýkonos ^{Μύκονος}



Although Mýkonos is dry and barren, its sandy beaches and dynamic nightlife make this island one of the most popular in the Cyclades. Under Venetian rule from 1207, the islanders later set up the Community of Mykonians in 1615 and flourished as a self-sufficient society. Visited by intellectuals in the early days of tourism, today Mýkonos thrives on its reputation as the glitziest

Pétros the Pelican, the island mascot



island in Greece.

Mýkonos harbour in the early morning

Mýkonos Town

Mykonos town (or Chóra) is the supreme example of a Cycladic village – a tangle of dazzling white alleys and cube-shaped houses. Built in a maze of narrow lanes to defy the wind and pirate raids, the bustling port is one of the most photographed in Greece. Many visitors still get lost around the lanes today.

Taxi boats for the island of Delos (*see pp 218–19*) leave from the quayside. The island's mascot, Pétros the Pelican, may be seen near the quay, hunting for fish.

 Adjacent to the harbour is Plateía
 Mavrogénous

 Mavrogénous, overlooked by the bust of revolutionary heroine Mantó
 stuff mass Mavrogénous (1796–1848).

 She was awarded the rank of General for her victorious
 of th beer battle against the Turks on Mýkonos during the War of Independence in 1821.

The **Archaeological Museum**, housed in a Neo-Classical building south of the ferry port, has a large collection of Roman and Hellenistic carvings, 6th- and 7th-century BC ceramics, jewellery and gravestones, as well as many finds from the ancient site on Delos.

Kástro, the oldest part of the town, sits high up above the waterside district. Built on part of the ancient castle wall

is the excellent **Folk Museum**, one of the best in Greece. It is housed in an elegant sea-captain's mansion and has a

fine collection of ceramics, embroidery and ancient and modern Mykonian textiles. Among the more unusual exhibits is the original Pétros

the Pelican, now stuffed, who was the island's mascot for 29 years. The 16thcentury Vonís Windmill is part of the Folk Museum and has been restored to full working order. It was one of the 30 windmills that were used by families all over the island to grind corn. There is also a small threshing floor and a dovecote in the grounds around the windmill. The most famous church on the island, familiar from postcards, is the extraordinary **Panagía Parap**ortianí, in the Kástro. Built on the site of the postern gate (*parapórti*) of the medieval

fortress, it is

made up of



7th-century BC amphora in the Archaeological Museum

four chapels at ground level with another above. Part of it dates from 1425 while the rest was built in the 16th and 17th centuries.

From Kástro, the lanes run down into Venetía, or Little Venice (officially known as Alefkándra), the artists' quarter. The tall houses have painted balconies jutting out over the sea. The main square, Plateía Aléfkandras, is home to the large Orthodox cathedral of Panagía Pigadiótissa (Our Lady of the Wells).

The **Maritime Museum of the Aegean**, at the end of Matogiánni, features a collection of model ships from pre-Minoan times to the 19th century, maritime instruments, paintings and 5th-century BC coins with nautical themes.

Next door, **Lena's House**, a 19th-century mansion, evokes the life of a Mykonian lady, Léna Skrivánou. Everything is preserved, from her needlework to her chamber pot.

Works of Greek and international artists are on show at the **Municipal Art Gallery** on Matogiánni, and include an exhibition of works by local Mykonian painters.



Working 16th-century windmill, part of the Folk Museum

For hotels and restaurants in this region see pp313-7 and pp336-8



The famous Paraportianí church

Archaeological Museum Harbourfront, Tel 22890 22325.

Tue–Sun. Main public hols.

Folk Museum Harbourfront. Tel 22890 22591.

间 Maritime Museum of the

Enóplon Dynámeon. **Tel** 22890 22700. Apr-Oct: daily. main public hols.

Enóplon Dynámeon. Apr–Oct: daily. & limited.

Municipal Art Gallery Matogiánni. *Tel* 22890 22615. Apr-Oct: daily.

Around the Island

Mýkonos is popular primarily for its beaches; it has no lush countryside. The best ones are along the south coast. At stylish Platýs Gialós. 3 km (2 miles) south of the town. regular taxi boats are available to ferry sun-worshippers from bay to bay. Backed by hotels and restaurants, this is the main family beach on the island, with watersports and a long sweep of sand. Serious sun-lovers head southeast to the famous nudist beaches. ŧ First is Parágka, or Agía Anna, a quiet spot with a good taverna. Next is Paradise. with its Rafína, 🛰 neighbouring Sívros. camping site, disco Andros



music and watersports. The lovely cove of **Super Paradise** is gay and nudist. **Eliá**, at the end of the boat line is also nudist and busy in high season.

In contrast to Mýkonos town, the inland village of **Ano Merá**, 7.5 km (4.5 miles)

east, is traditional and largely unspoilt by tourism. The main attraction is the 16th-century **Panagía i Tourlianí**, dedicated to the island's protectress. Founded by two monks from Páros, the red-domed monastery was restored in 1767. The omate marble tower was sculpted by Tíniot craftsmen. The monastery houses some fine 16th-century icons, vestments and embroideries. Northwest

VISITORS' CHECKLIST

A 500. 3 km (1.5 mile) SE of Mýkonos town. Mýkonos town. Polykandrióti, Mýkonos town (for north of island); on road to Ornós, Mýkonos town (for south of island). Harbourfront, Mýkonos town (22890 22201); Platela Karaóli & Dimitriou. Fishermen's Festival, Mýkonos town: 30 Jun. www.mykonos.ar

of the village is Palaiókastro hill, once crowned by a Venetian castle. It is thought to be the site of one of the ancient cities of Mýkonos. Today it is home to the 17th-century working **Moní Palaiokástrou**. To the northwest, in the pretty village of **Maráthi**, is Moní Agíou Panteleïmona, founded in 1665. From here, the road leads to **Pánormos Bay** and **Fteliá**. a windsurfers' paradise.



Platýs Gialós beach, one of the best on Mýkonos







Delos Δήλος

> Tiny, uninhabited Delos is one of the most important archaeological sites in Greece. According to legend, Leto gave birth to Artemis and Apollo here. The Ionians arrived in about 1000 BC, bringing the worship of Apollo and founding the annual Delia Festival, during which games and music were played in his honour. By 700 BC, Delos was a major religious centre. First a place of pilgrimage, it

Artemis of Delos

later became a thriving commercial port particularly in the 3rd and 2nd centuries BC. It is now an open-air archaeological museum with mosaics and marble ruins covered in wild flowers in spring.

Stadium and

The Sanctuary of Dionvsos

has remains of huge phallic monuments dating back to 300 BC.


The Sacred Lake.

now dried up, was so called because it had witnessed Apollo's birth. A wall marks the lake's Hellenistic boundaries.



★ Lion Terrace

The famous lions (now replaced by replicas) were set up to overlook and protect the Sacred Lake. They were carved from Naxian marble at the end of the 7th century BC. Originally there were nine, but now only five remain.



17

Archaeological Museum

This displays most of the finds from the island, includ ing storage bots used for offerings and koúroi dating from the 7th century BC.

The Sanctuary

of Apollo has three temples: one dating from the 6th century BC and two dating from the 5th century BC.

Gymnasium

For hotels and restaurants in this region see pp313–7 and pp336–8



House of the Dolphins

This bouse of the 2nd century BC contains a mosaic of two dolphins with an elaborate Greek key design and waved borders.

> / Mount Kýnthos

VISITORS' CHECKLIST

2.5 km (1 mile) SW of Mýkonos town. **Tel** 22890 22259. ■ 8–10am daily from Mýkonos town returning 12–2pm. ■ 8:30am–3pm Tue–Sun. ■ 1 Jan, 25 Mar, Good Fri am, Easter Sun, Mon, 1 May, 25, 26 Dec. ■ 1



House of the Masks Probably a bostelry for actors, this bouse contains a 2nd-century BC mosaic of Dionysos, god of theatre, riding a panther.



★ Theatre Quarter

In Hellenistic and Roman times the wealthy built bouses near the theatre, many with opulent, colonnaded courtyards.

House of Dioscourides and Cleopatra

Two statues represent the couple Cleopatra and Dioscourides, who lived here in the 2nd century BC.





House of Dionysos

Inside the house is a mosaic depicting Dionysos riding a leopard. Twenty-nine tesserae are used just to make up the animal's eye.

★ Theatre

Built in 300 BC to hold 5,500 spectators, the theatre was sited in a natural amphitheatre. On its west side, a huge, vaulted cistern collected rainwater draining from the theatre and supplied part of the town.

KEY

Theatre quarter

STAR SIGHTS

- ★ Theatre
- ★ Lion Terrace
- ★ Theatre Quarter



Rocky Sýros, or Sýra, is the commercial, administrative and cultural centre of the Cyclades. Archaeological digs have revealed finds of the Cycladic civilization dating from 2800 to 2300 BC. The inhabitants converted to Catholicism under the French Capuchins in the Middle Ages. The 19th century saw Sýros become a wealthy and powerful port in the eastern Mediterranean. Though Sýros does not live off tourism, more visitors arrive each year attracted by its traditional charm.



The twin peaks of Ermoupoli: Ano Sýros and Vrondádo

Ermoúpoli 🛈 Ερμούπολη

🔼 13,000. 🔜 🔜 Akti Ethnikis Antístassis. Thymáton Sperchíon 11 (22810 86725).

Elegant Ermoúpoli, named after Hermes, the god of commerce, is the largest city in the Cyclades. In the 19th century it was Greece's leading port and a major coaling station with a huge natural harbour and thriving shipyard. Crowned by the twin peaks of Catholic Ano Sýros to the north, and the Orthodox Vrontádo to the south, the city is built like an amphitheatre around the harbour.

The Lower Town

The architectural glories of central Plateía Miaoúli have led to the town becoming a National Historical Landmark. Paved with marble and lined with palm-shaded cafés and



pizzerias, the grand square is the city's hub and meeting place, especially for the evening stroll, or volta. There is also a marble bandstand and a statue dedicated to the revolutionary hero Admiral



Town hall, designed by Ernst Ziller

Andréas Miaoúlis. The square is dominated by the vast Neo-Classical town hall (1876). designed by the German architect Ernst Ziller.

The Archaeological Museum, up the steps to the left of the town hall, houses bronze and marble utensils from the 3000 BC Cvcladic settlement of Chalandrianí. Also on display are Cycladic statuettes and Roman finds. Left of the town hall is the Historical Archives

Office

Nearby, on Plateía Vardáka, is the Apollo Theatre designed in 1864 by French architect Chabeau as a copy of La Scala, Milan, The first opera house in Greece, it is noted for its







For hotels and restaurants in this region see pp313–7 and pp336–8

MARKOS VAMVAKARIS

One of the greatest exponents of rembétika. the Greek blues. Márkos Vamvakáris (1905–72) was born in Ano Sýros. Synonymous with hash dens and the low-life. rembétika was the music of the urban underclass With strong Byzantine and Islamic influences, it is often played on the haglama or the bouzouki. Vamvakáris was a master of the bouzouki as well as a noted composer. Over 20 recordings have been made of his music, the earliest of which dates back to the 1930s. A bust of Vamvakáris looks out to sea from the small square named after him in Âno Sýros.



fine wall paintings of Mozart and Verdi and is still used for plays and concerts.

Across the street the 1871 Velissarópoulos Mansion, now housing the Labour Union, has an elaborate marble façade and splendid painted ceilings and murals. Beyond here is the church of Agios Nikólaos (1848) with a marble iconostasis by the 19thcentury sculptor Vitális. Also by Vitális is the world's first monument of the unknown soldier, in front of the church.

The Upper Town

The twin bell towers and distinctive blue and gold dome of Agios Nikólaos mark the start of the **Vapória** district. Here Sýros's shipowners built their Neo-Classical mansions, with some of the finest plasterwork, frescoes and marble carvings in



Marble iconostasis by Vitális, in the church of Agios Nikólaos

Greece. The houses cling to the coastline above the town's quays and moorings at Tálira, Evangelístria and Agios Nikólaos.

The charming district of **Vrontádo**, on the eastern peak, has a number of excellent tavernas spread out on its slopes at night. The Byzantine church of the **Anástasis** on top of the hill has views to Tínos and Mýkonos.

À half-hour's climb along Omiroú, or a brief bus ride, is the fortified medieval quarter of **Ano Sýros**, on the western peak. It is also known as Apáno Chóra or Kástro. On the way is the Orthodox cemetery of

Agios Geórgios with its elaborate marble mausoleums. Ano Sýros is a maze of whitewashed passages, arches and steps forming a huddle of interlinking houses. The architecture is unique, making the most of minimal space with stegádia (slate or straw roofs) and tight corners. The main entrance into Ano Sýros is Kamára, an ancient passageway leading into the main road, or Piatsa. The Vamvakáris Museum, dedicated to the life and work of Márkos Vamvakáris, is situated iust off this road. At the top of Ano

VISITORS' CHECKLIST

23,000. X 1 km (0.5 miles)
 SE of Ermoúpoli. E Ermoúpoli.
 Ermoúpoli (22810
 86725). K Ermoúpoli Maritime
 Festival: Jul; Agios Nikólaos
 processions at Ermoúpoli: 6 Dec.

Sýros, the Baroque **Aï-Giórgis**, known as the cathedral of St George, was built on the site of a 13th-century church. The basilica contains fine icons. The Jesuit cloister was founded in 1744 around the church of Our Lady of Karmilou (1581), and houses 6,000 books and manuscripts in its library. Below it, the Capuchin convent of

Agios loánnis was a meeting place and a refuge from pirates. Its church was founded by Louis XIII of France as a poorhouse.

> **Fi Archaeological** Museum Plateía Miaoúli. **Tel** 22810

88487. Tue–Sun. main public hols.

I Historical Archives


Plateía Miaoúli. **Tel** 22810 86891. 8:30am–2pm Mon–Fri. main public hols.

A ceiling in one

of Ermoúpoli's

mansions

 Vamvakáris Museum Plateía Vamvakári, Ano Sýros. Tel 22810 82934. Jun–Sep: daily. main public hols.



A typical street in the Ano Sýros quarter

Around Sýros Island

Sýros has numerous attractive coves as well as popular resorts like Galissás and Kíni. The landscape is varied with palm trees and terraced fields. In the northern region of Apáno Meriá the traditional farms built to house both families and animals are in total contrast to the Italianate mansions and holiday homes of the south. Sýros has good roads, especially in the south, and is easy to explore by car or bike. There is a regular bus from the harbour to Ano Sýros, the main resorts and outlying villages.



Kíni Bay and the town's harbour

Kíni 2

9 km (6 miles) NW of Ermoúpoli. 300.
Comparison Comparison (2 miles) N.

The fishing village of Kíni is set in a horseshoe-shaped bay with two good sandy beaches. Kíni is a popular meeting place for watching the sunset over an ouzo, and it has some excellent fish tavernas.

North, over the headland, is the award-winning **Delfíni** beach – the largest on Sýros and popular with naturists.

Between Ermoúpoli and Kíni, set in pine-covered hills, is the red-domed convent of **Agía Varvára**. With spectacular views to the west, the



The red-tiles roofs of Agía Varvára convent near Kíni

Orthodox convent was once a girls' orphanage. The nuns run a weaving school and their knitwear and woven goods are on sale at the convent. The frescoes in the church depict the saint's martyrdom.

Environs

Boat services run from Kíni to some of the island's remote northern beaches. **Grámmata Bay** is one of the most spectacular, a deep sheltered inlet with golden sands where sea lilies grow in autumn. Some of the rocks here have a Hellenistic inscription carved on them, seeking protection for ships from sinking.

A boat trip around the tip of the island past Cape Diapóri to the east coast takes you to **Sykamiá** beach. Here there is a cave where the Syriot philosopher Pherekydes is thought to have lived during the summer months. A physicist and astronomer, Pherekydes pioneered philosophical thought in the mid-6th century BC, and was the inventor of the heliotrope, an early sundial. From Sykamiá you can see the remains of the Bronze-Age citadel of **Kastrí** with its six towers perched on a steep rock.

Galissás 🕄 Γαλησσάς

7 km (4 miles) W of Ermoúpoli. 500. 🚃 😭 Armeós beach 1 km (0.5 miles) N.

Lively Galissás has the most sheltered beach on the island, fringed by tamarisk trees and, across the headland to the north, **Armeós** beach is a haven for nudists. Galissás has both the island's campsites, making it popular with backpackers. In high season it can be a noisy place to stay, and is often full of bikers. To the south of the bay lies **Agía Pákou**, which is the site of the Classical city of Galissás.

Huge **Foínikas** bay, 3 km (2 miles) further south, was originally settled by the Phoenicians, and now houses more than 1,000 people. Foínikas is a popular resort with a pier and moorings for yachts and fishing boats.



Sweeping Foínikas bay on the southwest coast of Sýros

Poseidonía 4 Ποσειδωνία

12 km (7 miles) SW of Ermoúpoli. 700. R Agathopés 1 km (0.5 miles) S.

Poseidonía, or Dellagrázia, is one of the largest tourist sites on the island, with cosmopolitan hotels and restaurants. The island's first main road

For hotels and restaurants in this region see pp313-7 and pp336-8



An Italianate mansion in Poseidonía

was built in 1855 from Ermoúpoli through Poseidonía to Foínikas. The affluent village contains some Italianate mansions, which are the country retreats of wealthy islanders. A short walk to the southwest, quieter **Agathopés** is one of the island's best beaches with safe waters protected by an islet opposite. Mégas Gialós, 3 km (2 miles) away on the west coast, is a pretty beach shaded by tamarisk trees.

Vári 🖸

Βάρη

8 km (5 miles) S of Ermoúpoli.

Quaint, sheltered Vári has become a major resort, but it still has traditional houses. On the Chontrá peninsula, east of the beach, is the site of the island's oldest prehistoric settlement (4000–3000 BC).

Κéa Κέα

Kéa was first inhabited in 3000 BC and later settled by Phoenicians and Cretans. In Classical times it had four cities: Ioulís, Korissía, Poiíessa and Karthaía. The remains of Karthaía can be seen on the headland opposite Kýthnos. It is a favourite spot for rich Athenians due to its proximity to Attica. Mountainous, with fertile valleys, Kéa has been known since ancient times for its wine, honey and almonds.

Ioulís

The capital, Ioulís, or Ioulída, with its red terracotta-tiled roofs and winding alleyways. is perched on a hillside 5 km (3 miles) above Korissía Ioulís has 26 windmills situated on the Mountain of the Mills. The town is a maze of tunnel-like allevs, and has a spectacular Neo-Classical town hall (1902) topped with statues of Apollo and Athena. On the west side are ancient bas-relief sculptures and in the entrance a sculpture of a woman and child found at ancient Karthaía

The Kástro quarter is reached through a white archway, which stands on the site of the ancient acropolis. The Venetians, under the leadership of Domenico Micheli, built their castle in 1210 with stones from the ancient walls and original Temple of Apollo. There are panoramic views from here. The **Archaeological Museum** is based in a fine Neo-Classical house. Its displays include an interesting collection of Minoan finds from Agía Eiríni; artifacts from the four ancient cities; Cycladic figurines and ceramics; and a copy of the stunning, marble, 6th-century BC *koúros* of Kéa. The smiling 6th-century BC **Lion of Kéa** is carved into the rock 400 m (1,300 ft) north of the town.

Archaeological Museum
 Tel 22880 22079. Tue–Sun.
 main public hols.

Around the Island

The port of **Korissía** can be packed with Greek families on holiday breaks; as can **Vourkári**, an attractive and popular resort further north on the island that is famous for its fish tavernas.

The archaeological site of Agía Eiríni is topped by the chapel of the same name. The Bronze-Age settlement was destroyed by an earthquake in 1450 BC, and was excavated from 1960 to 1968 First occupied at the end of the Neolithic period, around 3000 BC, the town was fortified twice in the Bronze Age and there are still remains of the great wall with a gate, a tower and traces of streets. Many of the finds are displayed in the Archaeological Museum in Ioulís. The most spectacular monument on Kéa is the Hellenistic tower at Moní Agías Marínas, 5 km (3 miles) southwest of Ioulís.



A Hellenistic tower at Moní Agías Marínas on Kéa

224

Kýthnos Κύθνος

Marchine Mérichas.
1,500. ★ marchine Mérichas.
22810 31201.

Barren Kýthnos attracts more Greek visitors than foreign tourists, although it is a popular anchorage for flotilla holidays. Its dramatic, rugged interior and the sparsity of visitors make it an ideal location for walkers.

The local clay was traditionally used for pottery and ceramics, but is also used to make the red roofning tiles that characterize all the island's villages.

Known locally as Thermiá because of the island's hot springs, Kýthnos attracts visitors to the thermal spa at Loutrá. Since the closure of the iron mines in the 1940s, the islanders have lived off fishing, farming and basketweaving. To celebrate festivals, such as the major pre-Lenten carnival, the islanders often wear traditional costumes.

Chora

Also known as Messariá, the capital is a charming mix of red roofs and Cycladic cubeshaped houses. Also worth visiting is the church of **Agios Sávvas**, founded in 1613 by the Venetian Cozzadini family whose coat of arms it bears. The oldest church is **Agia Triáda** (Holy Trinity), a domed, single-aisle basilica.



Interior of the church of Panagía Kanála in Kanála town on Kýthnos

Around the Island

The road network is limited, but buses connect the port of Mérichas with Kanála in the south and Loutrá in the north. The remaining areas of the

island are mostly within a walkable distance of these points. Mérichas, on the west coast has a small marina and tree-fringed beach lined with small hotels and tavernas. Just to the north, the sandy beach of Martinákia is popular with families. Further along the coast are the lovely beaches at Episkopí and Apókrisi, overlooked by Vrvókastro, the Hellenistic ruins of ancient Kýthnos.



Potter at work in Dryopída

You can walk to **Dryopida**, a good hour south of Chóra, down the ancient cobbled way with dramatic views. The town was named after the ancient Dryopes tribe whose king, Kýthnos, gave the island its name. The charming redroofed village is divided into two districts by the river valley: Péra Roúga is lush with crops, while Galatás was once a centre for ceramics, but only one pottery remains.

At **Kanála**, 5 km (3 miles) to the south, holiday homes have sprung up by the church of Panagía Kanála, dedicated to the Virgin Mary, the island's patron saint. Set in attractive shaded picnic grounds, the church houses Kýthnos's most venerated icon of the Virgin. It is probably by master iconographer, Skordílis, as Kýthnos was a centre for icon-painting in the 17th century. Kanála beach has views to Sérifos

> and Sýros and there are good beaches nearby. **Loutrá** is a straggling resort on the northeast coast with windswept beaches. Its spa waters are saturated with iron, and since ancient times the springs of Kákavos and Agioi Anárgyroi have been used as

a cure for ailments ranging from gout, rheumatism and eczema to gynaecological problems. The Xenía Hotel, situated next door to the excellent Hydrotherapy Centre, has late 19th-century marble baths inside. A Mesolithic settlement to the north, dating from 7500–6000 BC, is the oldest in the Cyclades.

Sérifos Σέριφος

/ 1,100. 📩 🚃 Livádi. ▮ 22810 51210.

In mythology, the infant Perseus and his mother Danae were washed up on the shores of rocky Sérifos, known as "the barren one". Once rich in iron and copper mines,the island has bare hills



The red-roofed village of Dryopída on Kýthnos

For hotels and restaurants in this region see pp313-7 and pp336-8



The whitewashed village of Chóra on Sérifos

with small fertile valleys, and long sandy beaches.

Ferries dock at Livádi on the southeast coast. The town is situated on a sandy, treefringed bay backed by hotels and tavernas. Follow the stone steps up from Livádi, or use the sporadic bus service to reach the dazzling white Chóra high above on the steep hillside. It is topped by the ruins of a 15th-century Venetian kástro. Many of its medieval cube-shaped houses. some incorporating stone from the castle. have been renovated as holiday homes by Greek artists and architects. It is an attractive town with chapels and windmills perched precariously, offering breathtaking views of the island.

Near to the northern inland village of Galaní, the fortified **Moní Taxiarchón** (Archangel), built in 1500, is run by a single monk. The monastery contains fine 18th-century frescoes by Skordílis and some valuable Byzantine manuscripts.

Sífnos Σίφνος

A 1,950. 📥 🔜 Kamáres. 22840 31977. www.sifnos.gr

Famous for its pottery, poets and chefs, Sifnos has become the most popular destination in the western Cyclades. Visitors in their thousands flock to the island in summer lured by its charming villages, terraced countryside dotted with ancient towers, Venetian dovecotes and long sandy

beaches. In ancient times Sífnos was renowned for its gold mines. The islanders paid yearly homage to the Delphic sanctuary of Apollo with a solid gold egg. One vear they cheated and sent a gilded rock instead, incurring Apollo's curse. The gold mines were flooded, the island ruined and from then on was known as sífnos, meaning empty.

Apollonia

The capital is set above Kamáres port and is a Cycladic labyrinth of white houses, flowers and belfries. It is named after the 7th-century BC Temple of Apollo, which overlooked the town, now the site of the 18th-century church of the Panagía Ouranofóra. The Museum of Popular Arts and Folklore in the main square has a good collection of local pottery and embroideries.

Museum of Popular Arts and Folklore

Plateía Iróön. 💽 Apr–Oct: 9am–10pm daily. 🚳

Around the Island

Sífnos is a small, hilly island. popular with walkers. Buses from Kamáres port connect it with Apollonía and Kástro, on the east coast. Artemónas is Apollonía's twin village, the second largest on Sífnos, with impressive Venetian houses sporting distinctive chimneys. The 17th-century church. Agios Geórgios tou Aféndi. contains several fine icons from the period. The church of Panagía Kónchi, with its cluster of domes, was built on the site of a temple of Artemis.

Kástro, 3 km (2 miles) east of Artemónas, overlooks the sea, the backs of its houses forming massive outer walls

> (see pp22–3). Some buildings in the narrow, buttressed alleys bear Venetian coats of arms. There are ruins of a Classical acropolis in the village. The **Archaeological Museum** has a collection of Archaic and Hellenistic sculpture, and Geometric and Byzantine pottery. The port of **Kamáres**

Kástro, Sífnos Byzantine pottery. The port of Kama is a straggling resort, with waterside cafés and tavem

waterside cafés and tavernas. The north of the harbour was once lined with pottery shops making Sifnos's distinctive blue and brown ceramics, but only two remain. Taxi boats go from Kamáres to the pretty pottery hamlet of **Vathý**, in the south. An hour's walk to the east is the busy resort of **Platýs Gialós**, with its long sandy beach. This is also connected by bus to Apollonía and Kamáres.

Archaeological Museum Kástro. Tel 22840 31022. Tue–Sun. main public hols.



A chapel with steps leading down to a small quay at Platýs Gialós, Sífnos





A fountain in

Páros

Πάρος

Fertile, thyme-scented Páros is the third largest Cycladic island. Since antiquity it has been famous for its white marble, which ensured the island's prosperity from the early Cycladic age through to Roman times. In the 13th century Páros was ruled by the Venetian Dukes of Náxos, then by the Turks from 1537 until the Greek War of Independence (see pp 38-9). Páros is the hub of the Cycladic ferry system and is busy in high season. Buffeted by strong winds in July and August, it is a windsurfer's paradise. There are several resorts, but it retains its charm with hill-villages, vinevards and olive groves.



The famous windmill beside Paroikiá's busy port

Paroikiá 🛈

Παροικιά

🕂 3,000. 🔜 🚃 harbour. 22840 21673. 🚺 Apr-Oct. Kriós 3 km (2 miles) N.

The port of Paroikiá, or Chóra, owes its foundations to the marble trade. Standing on the site of a leading early Cycladic city, it became a major Roman marble centre. Traces of Byzantine and Venetian rule remain, although earthquakes have caused much damage.

Today it prospers as a resort town, with its quayside windmill and commercialized waterfront crammed with ticket agencies, cafés and bars. The area behind the harbour is an enchanting Cycladic town, with narrow paved alleys, archways dating from medieval times and white houses overhung with cascading jasmine.

Ekatontapylianí

W Paroikiá. Tel 22840 21243. 🚺 daily. The Ekatontapylianí (Church of a Hundred Doors) in the west of town is the oldest in Greece in continuous use and | Fishing boats, Paroikiá harbour

a major Byzantine monument. Its official name is the Dormition of the Virgin.

According to legend, the church was founded by St Helen, mother of Constantine, the first Christian Byzantine emperor. After having a vision here showing the path to the True Cross, she vowed to build a church on the site but died before fulfilling her promise. In the 6th century AD the Emperor Justinian carried out her wish, commissioning the architect Ignatius to design a cathedral. He was the apprentice of Isidore of Miletus, master builder of Agía Sofía in Constantinople. The result was so impressive that Isidore. consumed with jealously, pushed his pupil off the roof. Theoktísti's Ignatius grabbed his master's foot and they both fell to their deaths. The pair are immortalized in stone in the north of the courtyard in front of the church.



An ornate chandelier in the interior of Ekatontapylianí

Ekatontapylianí is made up of three interlocking buildings. It is meant to have 99 doors and windows. According to legend. when the 100th door is found. Constantinople (Istanbul) will return to the Greeks. Many earthquakes have forced much reconstruction, and the main

church building was restyled in the 10th century in the shape of a Greek cross. The sanctuary columns date from the pre-Christian era and the marble screen, capitals and iconostasis are of Byzantine origin.

On the carved wooden

footprint

iconostasis is an icon of the Virgin, worshipped for its healing virtues. Nearby a footprint, set in stone, is claimed



For hotels and restaurants in this region see pp313–17 and pp336–8



VISITORS' CHECKLIST

🚯 10.300. 🔀 Alvkí. 🚔 🔜 Paroikiá. 📍 Paroikiá (22840 21673), K Fish & Wine Festival at Náousa: 6 Aug: Festival of the Dormition of the Virgin at Paroikiá: 15 Aug: Agía Theoktísti Saint's Day: 9 Nov

Built in 1260 on the site of the ancient acropolis, the Venetian kástro lies on a small hill at the end of the main street of the town The Venetians used the marble remains from the Classical temples of Apollo and Demeter to construct the

surviving eastern fortification of the kástro. The

0 kilometres 5 0 miles 2

SIGHTS AT A GLANCE

Léfkes 🖪 Náousa 🚯 Paroikiá 🚹 Petaloúdes 6 Píso Livádi 6 Trís Ekklisíes 🛛

to be that of Agía Theoktísti, the island's patron saint. The Greeks fit their feet into the print to bring them luck. Also displayed is her severed hand.

From the back of the church a door leads to the chapel of Agios Nikólaos, an adapted 4thcentury BC Roman building. It has a double row of Doric columns, a marble throne and a 17th-century iconostasis. Next door, the 11th-century baptistry has a marble font with a frieze of Greek crosses. Ekatontapylianí has no belltower and instead the bells are hung from a tree outside.

Archaeological Museum

W Paroikiá. Tel 22840 21231. 🔵 Tue–Sun. 💽 main public hols. 💋 The museum can be found behind Ekatontapylianí. One of its main exhibits is part of the priceless Parian Chronicle, a historical record of the artistic achievements of ancient Greece up to 264 BC. It is carved on a marble tablet and was discovered in the kástro walls during the 17th century. Also on display are finds from the Temple of Apollo including a 5th-century BC Winged Victory, a mosaic depicting Herakles hunting and a frieze of Archilochus, the 7th-century BC poet and soldier from Páros.



A Greco-Roman frieze in the Archaeological Museum

Environs

Taxi boats cross the bay from Paroikiá to the popular sands of Kamínia beach and Kriós. both sheltered from the prevailing wind. The ruins of an Archaic sanctuary of Delian Apollo stand on the hill above.

THE LEGEND OF AGIA THEOKTISTI



Páros's patron saint, Theoktísti, was a young woman captured by pirates in the 9th century. She escaped to Páros and lived alone in the woods for 35 years, leading a pious and frugal life. Found by a hunter, she asked him to bring her some Communion bread. When he returned with the bread she lay down and died. Realizing she was a saint, he cut off her hand to take as a relic but found he could not leave Páros until he reunited her hand with her body.

ancient columns have also been partially used to form the walls of neighbouring houses. Next to the site of the Temple of Apollo stands the 300-year-old blue-domed church of Agía Fléni and Agios Konstantínos

Around Páros Island

Páros is an easy island to explore, with an excellent bus service linking the three main towns: the capital Paroikía, the trendy fishing village resort of Náousa in the north and the central mountain town of Léfkes. There are plenty of cars and bikes for hire to get to the beaches and villages off the beaten track, and boat excursions and caïques to tour the remoter shores.



Main door at Moní

Longovárdas

The mountain village of Léfkes, the medieval capital of Páros

Trís Ekklisíes **2** Τρεις Εκκλησίες

3 km (2 miles) NE of Paroikiá.

North of Paroikiá the road to Náousa passes the remains of three 17th-century churches, Tris Ekklisies, adapted from an original 7thcentury basilica. That was in turn built from the marble of a 4thcentury BC *beróon*, or hero's shrine, tomb of the Parian poet Archilochus.

In the mountains further north, the remote, 17thcentury **Moní Longovárdas** is a hive of activity. The monks make wine and books and work in the fields, and the abbot is famous for his icon-painting. Visitors are, however, discouraged and women are banned.

Náousa 🕄

Νάουσα

12 km (7 miles) NE of Paroikiá. 2,100. R Tageri 5 km (3 miles) NE.

With its brightly painted fishing boats and winding white alleyways, Náousa has become a cosmopolitan destination for the jetset, with expensive boutiques and relaxed bars. It is the island's second largest town and the place to sit and watch the rich and the beautiful parade chic designer clothes along the waterfront.

The colourful harbour has a unique breakwater in the halfsubmerged ruin of a Venetian castle which has slowly been sinking with the coastline.

Every year, on the evening of 23 August, 100 torch-lit fishing caïques

assemble to re-enact the battle of 1536 between the islanders and the pirate Barbarossa, ending with celebrations of music and dancing.

Léfkes Φ Λεύκες 10 km (6 miles) SE of Paroikiá.

The mountain road to Léfkes.

the island's highest village, passes the abandoned marble quarries at Maráthi, last worked for Napoleon's tomb. It is possible to explore the ancient tunnels with a torch.

Léfkes, named after the local poplar trees, was the capital under Ottoman rule. It is a charming, unspoiled village with medieval houses, a labyrinth of alleys, *kafeneta* in shaded squares and restaurants with terraces overlooking the green valley below. Shops stock local weaving and ceramic handicrafts and the town has a tiny Folk Museum.

🖲 Folk Museum

Apr–Oct: daily; Nov–Mar: key at town hall.

Environs

From the windmills overlooking Léfkes, a Byzantine marble pathway leads 3 km (2 miles) southeast to **Pródromos**, an old fortified farming village. Walk a further 15 minutes past olive groves to reach **Mármara** village with its marble-paved streets. The pretty hamlet of **Márpissa** lies about 1.5 km (1 mile) south.

On Kéfalos hill, 2 km (1 mile) east of Márpissa, are the ruins of a 15th-century Venetian fortress and the 16th-century **Moní Agíou Antoníou**. The monastery is built from Classical remains and has a 17th-century fresco of the *Second Coming*.



Caïques at the attractive fishing harbour at Náousa

For hotels and restaurants in this region see pp313–17 and pp336–8



The convent of Moní Christoú tou Dásous near Petaloúdes

Píso Livádi

15 km (9 miles) SE of Paroikiá. 50. a to Márpissa. 2 Poúnta 1 km (0.5 mile) S.

Situated below Léfkes on the east coast of the island, the fishing village of Píso Livádi with its sheltered sandy beach, has grown into a lively small resort. It was once the port for Páros's hill-villages and the island's marble guarries: today there are services operated over to nearby Agía Anna (see p230) on Náxos island. The small harbour has a wide range of bars and tavernas with a disco nearby and occasional local activities and entertainments



The beautiful and fashionable beach at Poúnta

Environs

Mólos, 6 km (4 miles) north, has a long sandy beach with dunes, tavernas and a windsurfing centre. Just to the south lies **Pointa** (not to be confused with the village of Poúnta on the west coast), one of the best and most fashionable beaches in the Cyclades with a trendy laid-back beach bar. The island's most famous east-coast beach, 3 km (2 miles) south, is **Chrysí Aktí** (Golden Beach). With 700 m (2,300 ft) of golden sand it is perfect for families. It is also a wellknown centre for watersports and has hosted the world windsurfing championships.

Dryós, 2 km (1 mile) further southwest, is an expanding resort but at its heart is a pretty village with a duckpond, tavernas, a small harbour with a pebbly beach and a string of sandy coves.

Petaloúdes 6 Πεταλούδες

6 km (4 miles) SW of Paroikía. 💽 1 Jun–20 Sep: daily. 🐼

Petaloúdes, or the Valley of the Butterflies, on the slopes of Psychopianá, is easily reached from Paroikiá. This lush green oasis is home to

swarms of Jersev tiger moths, from May to August, which flutter from the foliage when disturbed. There are mule treks along the donkey paths that cross the vallev. About 2 km (1 mile) north of Petaloúdes, the 18thcentury convent of Moní Christoú tou Dásous, Christ of the Woods, is worth the walk, although women only are allowed into the sanctuary. Páros's second patron saint, Agios Arsénios. teacher and abbot. is also buried here.

Outlying Islands

The island of **Antiparos** used to be joined to Páros by a causeway. These days a small ferry links the two from the west-coast resort of Poúnta and there are also caïque trips from Paroikiá. Antíparos town has a relaxed and stylish café society, good for escaping from the Páros crowds Activity centres around the quay and the Venetian kástro area. The kástro is a good example of a 15th-century fortress town. designed with inner courtvards and narrow streets to impede pirate attacks (see pp22-3). The village also has two 17th-century churches. Agios Nikólaos and Evangelismós.

The island has fine beaches. but the star attraction is the massive Cave of Antíparos with a breathtaking array of stalactites and stalagmites. discovered during Alexander the Great's reign. In summer. boats run to the cave from Antíparos town and Poúnta on Páros. From where the boat docks, it is a half-hour walk up the hill of Agios Ioánnis to the cave mouth, then a dramatic 70 m (230 ft) descent into the cavern Lord Byron and other visitors have carved their names on the walls. In 1673 the French ambassador. the Marquis de Nointel, held a Christmas Mass here for 500 friends. The church outside. Agios Ioánnis Spiliótis, was built in 1774.



Bougainvillea on a house in Antíparos town

230

Náxos Náčoc

The largest of the Cyclades, Náxos was first settled in 3000 BC. A major centre of the Cycladic civilization (*see pp28–9*), it was one of the first islands to use marble. Náxos fell to the Venetians in 1207, and the numerous fortified towers (*pýrgoi*) were built, still evident across the island today. Its landscape is rich with citrus orchards and olive groves, and it is famous in myth as the place where Theseus abandoned the Cretan princess Ariadne.



The Portára gateway from the unfinished Temple of Apollo

Náxos Town **①** Χώρα

 Image: Second system
 Image: Se

North of the port and reached by a causeway is the huge marble Portára gateway on the islet of Palátia, which dominates the harbour of Náxos town, or Chóra. Built in 522 BC, it was to be the entrance to the unfinished Temple of Apollo.

The town is made up of four distinct areas. The harbour bustles with its cafés and fishermen at work. To the south is Neá Chóra, or Agios Geórgios, a concrete mass of hotels, apartments and restaurants. Above the harbour, the old town divides into the Venetian Kástro, once home of the Catholic nobility, and the medieval Bourg, where the Greeks lived.

The twisting alleys of the Bourg market area are lined with restaurants and gift shops. The Orthodox cathedral in the Bourg, the fine 18th-century Mitrópoli Zoödóchou Pigís, has an iconostasis, painted by Dimítrios Válvis of the Cretan School in 1786.

Uphill lies the imposing medieval north gate of the fortified Kástro. built in 1207 by Marco Sanudo. Only two of the original seven gatetowers remain. Little is left of the 13th-century outer walls, but the inner walls still stand, protecting 19 impressive houses. These bear the coats of arms of the Venetian nobles who lived there, and many of the present-day residents are descended from these families. Their remains are housed in the 13th-century Catholic

cathedral, in the Kástro, beneath marble slabs dating back to 1619.

During the Turkish occupation. Náxos was famous for its schools. The magnificent Angel from the Roman Catholic Palace of Sanoúdo. cathedral dating from 1627. which incorporates part of the Venetian fortifications, housed the French school. The most famous pupil was Cretan novelist Níkos Kazantzákis (see p276) who wrote Zorba the Greek.



Mosaic from the Archaeological Museum in Náxos town

The building now houses the **Archaeological Museum**, which has one of the best collections of Cycladic marble figurines (*see p211*) in the Greek islands, as well as some beautiful Roman mosaics.

Archaeological Museum
Palace of Sanoúdo. Tel 22850 22725.
Tue–Sun. main public hols.

Environs

A causeway leads to the **Grótta** area, north of Náxos town, named after its numerous sea caves. To the south the lagoonlike bay of **Agios Geórgios** is the main holiday resort, with golden sands and shallow water. The best beaches are

out of town along the west coast. Agia Anna is a pleasant small resort with silver sands and watersports. For more solitude, head south 3 km (2 miles) over the dunes to **Pláka**, the best beach on the island and mainly

nudist. Further south the pure white sands of **Mikrí Vígla**, and **Kastráki**, named after a ruined Mycenaean fortress, are exceptionally good for both swimming and watersports.



The remote and beautiful Pláka beach south of Náxos town

For hotels and restaurants in this region see pp313–17 and pp336–8

Around Náxos Island

Inland, Náxos is a dramatic patchwork of rich gardens, vinevards, orchards and villages. These are backed by wild crags and dotted with Venetian watchtowers and a wealth of historical sites. Although there are organized tours from Náxos town and a good local bus service, a hired car is advisable to explore the island fully. The



Moní village in the Tragaía valley, surrounded by olive groves

Mélanes Valley 2

Κοιλάδα Μελάνων

10 km (6 miles) S of Náxos town. to Kinídaros.

The road south of Náxos town passes through the Livádi valley, the heart of ancient marble country, to the Mélanes villages. In Kournochóri, the first village, is the Venetian Della Rocca tower. At Mýloi, near the ancient marble quarry at Flerió, lie two 6th-century



Koúros in a private garden in Mýloi in the Mélanes valley

KEY

For key to map see back flap



BC koúroi, huge marble statues. One. 8 m (26 ft) long. lies in a private garden, open to visitors. The other, 5.5 m (18 ft) long, lies in a nearby field.

Environs Southeast of Náxos town is Glinádo home to the Venetian

SIGHTS AT A GLANCE Apeíranthos 4 made from field stones. Apóllon 6 Komiakí 🗗 Mélanes Vallev 2 Náxos town 1 Pátmos Tragaía Valley 3 Ikaría Kos Páros, Sívros Amorgós Santoríni Donoússa Irakleion.los ± = i Ormos Apóllon R Abrám NAXOS TOWN Moní Agios 🛱 n Myrsíni Galíni Faneroménis Geórgios 🛚 Komiakí 📟 Agía X Mélanes Valley Anna Kournochóri . 0 Kóronos Kinídaros 📟 Ŧ Glinádo Mýloi Moní Pláka 🕀 Chalkí Mikrí Vígla Apeiranthos 🏠 🛲 Ŧ Ano Filót Sagri o Kastráki Moutsoúna Tragaía Vallev Ŧ T. Mount Zas A 1/2 1,000 m 3 300 ft 0 kilometres 0 miles

VISITORS' CHECKLIST

🜆 20.000. 🔀 2 km (1 mile) S Náxos town. 🚍 Náxos town. 🚃 Náxos town (22850 25201) Agios Nikódimos Folk Festival Náxos town: 14 Jul: Dionysiac Festival. Náxos town: 1st week of Aug: Diorvoia Festival: Jul-Aug

Bellonias tower first of the fortified mansions on Náxos. The chapel of Agios Ioánnis Gýroulas in Ano Sagrí south of Glinádo, is built over the ruins of a temple of Demeter.

Tragaía Valley 3 Κοιλάδα Τραγαίας

15 km (9 miles) SE of Náxos town.

From Ano Sagrí the road twists to the Tragaía valley. The first village in the valley. Chalkí. is the most picturesque with its Venetian architecture and the old Byzantine Fragópoulos tower in its centre.

From Chalkí a road leads up to Moní, home of the most unusual church on Náxos. Panagía Drosianí. Dating from the 6th century, its domes are

Filóti is a traditional village. the largest in the region. It sits on the slopes of Mount Zas. which, at 1,000 m (3,300 ft), is the highest in the Cyclades.



Terraced fields outside the village of Komiakí

Apeíranthos **Φ** Απείρανθος

25 km (16 miles) SE of Náxos town.

Apefranthos was colonised in the 17th and 18th centuries by Cretan refugees fleeing Turkish oppression and coming to work in the nearby emery mine. It is the island's most atmospheric village, with marble-paved streets and 14thcentury towers (*pyrgoi*) built by the Venetian Crispi family. Locals still wear traditional costume, women weave on looms and farmers sell their wares from donkeys.

The small **Archaeological Museum** has a collection of proto-Cycladic marble plaques depicting scenes from daily life as well as Neolithic finds. There is also a small **Geological Museum** on the second floor of the village is the port of **Moutsoúna** where ships were once loaded with emery before the industry's decline. The fine beach is now lined with holiday villas.

i Geological Museum
 Village school. *Tel* 22850 61361.
 ○ daily. ○ main public hols.

Komiakí **⑤** Κωμιακή

42 km (26 miles) E of Náxos town.

Approaching from Kóronos the road becomes a tortuous succession of hairpin bends before finally arriving in pretty Komiakí (also known as Koronída). This is the highest village on Náxos and a former home of the emerv miners. It is covered with vines and is known for being the place where the local kítro liqueur originated. There are wonderful views over the surrounding terraced vineyards. The village is the start of one of the finest walks on Náxos. The walk takes you down into the lush valley and the charming oasis hamlet of Myrsíni.

Apóllon 6

49 km (30 miles) NE of Náxos town.

Originally a fishing village that is slowly turning into a resort. Apóllon gets busy in the summer with coach trips of people coming to visit the fish tavernas and the huge koúros found here. Steps lead up the hillside above the village to ancient marble quarries where the vast unfinished statue has lain abandoned since 600 BC. The bearded marble figure, which is believed to represent the god Apollo, is 10.5 m (35 ft) long and weighs 30 tonnes. There is also a lively festival in the village for St John the Baptist on 28 August.

Environs

At Agiá, 10 km (6 miles) west of Apóllon, stands the **Cocco Pýrgos**, built by the Venetian Cocco clan at the beginning of their rule of northern Náxos in 1770. *Pýrgoi* are fortified watchtowers that were built during the Venetian occupation of Náxos. Further along the north coast road lies the idyllic beach at **Ormos Abrám** with a good family-run taverna.

Dating from 1606, the abandoned **Moní Faneroménis** is 13 km (8 miles) south on the road winding down the west coast from Apóllon. Slightly further south towards Galíni, a road leads up to the most famous *Pýrgos*, the **High Tower** of the Cocco clan. It was built in 1660 in a commanding position overlooking a valley. During the 17th century a family feud between the Orthodox Cocco and the Catholic Barozzi families



The harbour at Moutsoúna, Náxos

232



The huge koúros in Apóllon's ancient quarries

broke out as a result of an insult. The feud led to the bombardment of the High Tower when a Barozzi woman persuaded her husband, who was a Maltese privateer, to besiege it. The Cocco clan managed to hold out but the vendetta continued to rage for another 20 years until a marriage eventually united the two families.



A Venetian fortified watchtower, or pýrgos, west of Apóllon

Outlying Islands

Between Náxos and Amorgós lie Donoússa, Koufoníssi, Irakliá and Schinoússa, the "Back Islands". They all have rooms to rent, a post and tourist office, but no banks.

Irakliá, the largest, boasts impressive stalactites in the Cave of Aï-Giánni as well as Cycladic remains. Koufoníssi consists of two islands, Ano (upper), the most developed of the Back Islands, with good sandy beaches, and the uninhabited Káto (lower). Schinoússa has wild beaches and great walking over cobbled mule tracks. Donoússa. the most northerly of the chain, is more isolated and food can be scarce. A settlement from the Geometric era was excavated on the island, but most of its visitors come for the fine sandy beaches at Kéntros and Livádi.

Amorgós Αμοργός

M. 1,800. Katápola & Aigiáli.
 Katápola & Aigiáli harbours.
 Katápola quay (22850 71278).
 Ormos Aigiális 12 km (7 miles) NE of Amordós town.

Dramatically rugged, the small island of Amorgós is narrow and long with a few beaches. Inhabited from as early as 3300 BC, its peak was during the Cycladic civilization, when there were three cities: Minoa, Arkesini and Egiali. In 1885 a find of ceramics and marble was taken to the Archaeological Museum in Athens (see p286).

Chóra

The capital, Chóra, or Amorgós town, is a dazzling clutch of

whitewashed houses with windmills standing nearby. Above the town is **Apáno Kástro**, a Venetian fortress, which was built by Geremia Ghisi in 1290. Chóra also boasts the smallest church in Greece, the tiny **Agios Fanoúrios**.

Environs

Star attraction on the island is the spectacular Byzantine **Moní Panagías Chozoviótissas**, below Chóra on the east coast. The stark white monastery clings to the 180-m (590-ft)

cliffs. It is a huge

fortress, built into

the rock, housing the miraculous icon of the Virgin Mary. Founded in 1088 by the Byzantine Emperor Alexios I Comnenos, the monastery has a library with a collection of ancient manuscripts.

Around the Island

The best way to get around the island is by boat or walking, although there is a limited bus service. The main port of Katápola in the southwest is set in a horseshoe-shaped bay with tavernas. pensions. fishing boats and a small shingly beach. The harbour area links three villages: Katápola in the middle where the ferries dock. quieter Xvlokeratídi to the north and Rachídi on the hillside above. A track leads from Katápola to the hilltop ruins of the ancient city of **Minoa**. All that remains are the Cyclopean walls, the gymnasium and the foundations of the Temple of Apollo.

The northern port of **Ormos Aigiális** is the island's main resort, popular for its sandy beach. It is worth following the mule paths north to the hill-villages of **Tholária**, which has vaulted Roman *tholos* tombs, and **Lagáda**, one of the prettiest villages on the island, with a stepped main street painted with daisies.



The cliff-top Moní Chozoviótissas



The white walls and blue-domed churches of los town

Ios Ίος

1,654. Gialós. Ios town.
 Ano Chóra, los town (22860)
 91505). Mylopótas 2 km (1 mile)
 E of los town.

In ancient times Ios was covered in oak woods, later used for shipbuilding. The Ionians built cities at the port of Gialós and at Ios town, later to be used as Venetian

strongholds. Ios is also known as the burial place of Homer, and 15 May is the Omíria, or Homer festival. A local speciality is its cheese, *myzîthra*, similar to a soft cream cheese.

Ios is renowned for its nightlife and as a result is a magnet for the young. However, it remains a

beautiful island. Its mountainous coastline has over 400 chapels and some of the finest sands in the Cyclades.

los town, also known as the Village, is a dazzling mix of white houses and bluedomed churches fast being swamped by discos and bars. There are ruins of the Venetian fortress, built in 1400 by Marco Crispi, remains of ancient walls, and 12 windmills above the town.

The port of **Gialós**, or Ormos, has a busy harbour, with yachts and fishing boats, good fish tavernas and quieter accommodation than Ios town. The beach here is windy, although a 20-minute walk west leads to the sandy cove at Koumpará. A bus service runs from here to Ios town and the superb **Mylopótas** beach which has two campsites. Excursion boats run from Gialós to the beach at **Manganári** bay, in the south and **Psáth**i bay in the east.

On the northeast coast the beach at **Agía Theodóti** is overlooked by the medieval ruins of Palaiókastro fortress. A festival is held at nearby **Moní Agías Theodótis** on 8

September to mark the islanders' victory over medieval pirates. You can see the door the pirates broke through only to be scalded to death by boiling oil. Homer's tomb is

Homer's tomb is supposedly in the north at **Plakotós**, an ancient Ionian town which has slipped down the cliffs over the ages.

Homer died on the island after his ship was forced to dock en route to Athens. The tomb entrance, ruined houses and the remains of the Hellenistic **Psarópyrgos tower** can be seen today.

Síkinos Σίκινος

Marching 300. Aloprónoia. Skinos town. Kastro, Sikinos town (22860 51222). Alois Geórgios 7 km (3 miles) NE of Sikinos town.

Sikinos is quiet, very Greek and one of the most ruggedly beautiful islands in the Cyclades. Known in Classical Greece as Oinoe (wine island), it has remained a traditional backwater throughout history. Fishing and farming are the main occupations of the 300 or so islanders and, although there are some holiday homes, there is little mass tourism.

Sikinos town is divided into twin villages: Kástro and the pretty and unspoilt Chóra perched high up on a ridge overlooking the sea. Kástro is a maze of lanes and *kafeneía*. At the entrance to the village is Plateía Kástrou where the walls of 18th-century stone mansions formed a bastion of defence. The church of the Pantánassa forms the focal point and among the ruined houses is a huge marble portico.

The partly ruined Moní Zoödóchou Pigís, fortified against pirate raids, looms down from the crag above Chóra and has icons by the 18th-century master Skordílis.

In medieval Chóra there is a private **Folk Museum**, which is in the family home of an American expatriate. It has an olive press and a wide range of local domestic and agricultural artifacts.

From Chóra a path leads past the ruined ancient Cyclopean walls southwest to **Moní Episkopís**, a good hour's trek. With Doric



The golden sands of Mylopótas beach, los

For hotels and restaurants in this region see pp313–17 and pp336–8

Windmill above

los town

columns and inscriptions it is thought to be a 3rd-century AD mausoleum, converted in the 7th century to the Byzantine church of Koímisis Theotókou. A monastery was added in the 17th century, but is now disused.

On the east coast 3 km (2 miles) southeast of Síkinos town, the port of **Aloprónoia**, also known as Skála, has a few small cafés that double as shops, a modern hotel complex and a wide sandy beach that is safe for children.

🗃 Folk Museum

Ano Chorió, Síkinos town. May–Sep: daily.



The sleepy port of Aloprónoia

Folégandros Φολέγανδρος

650. Karavostásis.
 Chóra (22860 41249).
 Agáli 2 km (1 mile) W of Folégandros town.

Bleak and arid, Folégandros is one of the smallest inhabited islands in the Cyclades. It aptly takes its name from the Phoenician for rocky. Traditionally a place of exile, this remote island passed quietly under the Aegean's various rulers, suffering only from the threat of pirate attack. Popular with photographers and artists for its sheer cliffs, terraced fields and striking Chóra, it can be busy in peak season, but is still a good place for walkers, with a wild



Koímisis tis Theotókou in Folégandros town

beauty and unspoiled beaches. Folégandros town or Chóra. perched 300 m (985 ft) above the sea to avoid pirates, is spectacular. It divides into the fortified Kástro guarter (see p 22) and Chóra, or main village. Kástro, built in the 13th century by Marco Sanudo. Duke of Náxos, is reached through an arcade. The tall stone houses back on to the sea, forming a stronghold along the ridge of the cliff with a sheer drop below. Within its maze of crazypaved allevs full of geraniums are the distinctive two-storev cube houses with brightly painted wooden balconies.

In Chóra village life centres on four squares with craft shops and lively tavernas and bars. The path from the central bus stop leads to the church of Koímisis tis Theotókou, (Assumption of the Virgin Mary). It was built after a silver icon was miraculously saved by an islander from medieval pirates who drowned in a storm. Forming part of

the ancient town walls, it is thought to have once been the site of a Classical temple of Artemis.

Ferries dock at Karavostási on the east coast, a tiny harbour with a tree-fringed pebble beach, restaurants, hotels and rooms. There is a bus to Chóra, and Livádi beach is a short walk from the port. In season there are excursions available to the western beaches at Agáli, Agios

Nikólaos and Latináki, as well as to the island's most popular sight, the **Chrysospiliá** or Golden Cave. Named after the golden shade of its stalactites and stalagmites, the grotto lies just below sea level in the northeast cliffs.

Ano Meriá, 5 km (3 miles) to the west of Folégandros town, is a string of farming hamlets on either side of the road, surrounded by terraced fields. There are wonderful sunset views from here and on a clear day it is possible to see Crete in the distance. There is a good **Ecology and** Folk Museum with a display of farming implements, and reconstructions of traditional peasant life. On 27 July a major local festival is held for Agios Panteleïmon.

From Ano Meriá steep paths weave down to the remote beaches at **Agios Geórgios** bay and **Vígla**.

Ecology and Folk Museum Ano Meriá. Jul-mid-Sep: daily.



Traditional houses in Kástro, Folégandros town

Mílos Μήλος

Volcanic Mílos is the most dramatic of the Cyclades with its extraordinary rock formations, hot springs and white villages perched on multicoloured cliffs. Under the Minoans and Mycenaeans the island became rich from trading obsidian. However, the Athenians brutally captured and colonized Mílos in the 4th century BC. Festooned with pirates, the island was ruled by the Crispi dynasty during the Middle Ages and was claimed by the Turks in 1580. Minerals are now the main source of the island's wealth, although tourism is growing.



View across the houses of Pláka in the mid-morning sun

Pláka

On a clifftop 4 km (2.5 miles) above the port of Adámas, Pláka is a pretty mix of churches and white cube houses. These blend into the suburb of Trypití which is topped by windmills.

It is believed that Pláka is sited on the acropolis of ancient Mílos, built by the Dorians between 1100 and 800 BC. The town was then destroyed by the Athenians and later settled by the Romans.

The principal sight is the **Archaeological Museum**, its entrance hall dominated by a plaster copy of the *Venus de Milo*, found on Mílos. The collection includes Neolithic finds, particularly obsidian, Mycenaean pottery, painted ceramics, and terracotta



animals from 3500 BC, found at the ancient city of Philakopí. The most famous of the ceramics is the *Lady of Phylakopi*, an early Cycladic goddess decorated in Minoan style. However, the Hellenistic 4th-century BC statue of Poseidon and the *koûros* of Mílos (560 BC) are now in the National Archaeological Museum in Athens (*see p.286*). There are also finds from the neighbouring island of Kímolos. The **History** and Folk Museum is

housed in a 19thcentury mansion in the centre of Pláka. It has costumes, fourposter beds and handicrafts.

The *Lady of Phylakopi* in the Archaeological Museum

Steps lead to the ruined **kástro** which was built by the Venetians on a volcanic plug 280 m (920 ft) above sea level. Only the houses that formed the outer walls of the fortress remain.

Above the kástro, the church of Mésa Panagía was bombed during World War II. It was rebuilt and renamed **Panagía Schiniótissa** (Our Lady of the Bushes) after an icon of the Virgin Mary appeared in a bush where the old church used to stand.

Just below, the church of **Panagía Thalassítra** (Our Lady of the Sea), built in 1728, has icons of Christ, the Virgin-Mary and Agios Elefthérios.

The massive stone blocks of the Cyclopean walls that formed the city's East Gate in 450 BC remain, while 15 m (50 ft) west there are marble



For hotels and restaurants in this region see pp313–17 and pp336–8



The twin rocks, known as The Bears, on the approach to Adámas

relics and a Christian baptismal font from a Byzantine basilica. A Roman amphitheatre nearby is still used for performances.

Archaeological Museum

Main square. **Tel** 22870 21620. 🗋 Tue–Sun. 🗑 1 May. 🐼

(i) History and Folk Museum Pláka. Tel 22870 21292. ○ Tue-Sat & Sun am. ○ main public hols.



Inside the Christian Catacombs

Environs

In the nearby town of Trypití are well-preserved 1st-century AD **Christian Catacombs**. Carved into the hillside, the massive complex of galleries has tombs in arched niches, each one containing up to seven bodies. The catacomb network is 184 m (605 ft) long, with 291 tombs. Archaeologists believe that as many as 8,000 bodies were interred here.

From the catacombs, a track leads to the place where the *Venus de Milo* was discovered, now marked by a plaque. It was found on 8 April 1820, by a farmer, Geórgios Kentrótas. He uncovered a cave in the corner of his field with half of the ancient marble statue inside. The other half was found by a visiting French officer and both halves were bought as a gift for Louis XVIII, on 1 March 1821. The statue is now on show in the Louvre, Paris. The missing arms are thought to have been lost in the struggle for possession.

↑ Christian Catacombs Trypití, 2 km (1 mile) SE of Pláka. Tel 22870 21625. ↓ Tue–Sun.

Around the Island

The rugged island is scattered with volcanic relics and long stretches of beach. The vast Bay of Milos, the site of the volcano's central vent, is one of the finest natural harbours in the Mediterranean, and has some of Milos's best sights.

West of Adámas, the small and sandy **Langáda** beach is popular with families. On the way to the beach are the municipal baths with their warm mineral waters.

South of Adámas, the Bay of Mílos has a succession of attractive beaches, including **Chivadolímni**, backed by a turquoise saltwater lake. On the south coast is the lovely beach of Agía Kyriakí, near the village of Provatás.

Situated on the northeast tip of the island is **Apollonía**, a popular resort with a treefringed beach. Water taxis leave here for the island of **Kímolos**, named after the chalk *(kimolía)* mined there.

Once an important centre of civilization, little remains now of **Ancient Phylakopi**, just southwest of Apollonía. You can make out the old Mycenaean city walls, ruined houses and grave sites, but a large part of the city has been submerged beneath the sea.

VISITORS' CHECKLIST

M. 4,500. X 7 km (4 miles) SE of Adámas. Adámas. Adámas. Adámas. Adámas. Adámas (22870 21370 ext 112). Nautical week: end Jun-beg Jul; Panagia at Zefyria: 15 Aug.

GEOLOGY OF MILOS

Due to its volcanic origins. Mílos is rich in minerals and has some spectacular rock formations Boat tours from Adámas go to the eerie pumice moonscape of Sarakíniko, formed two to three million years ago, the lava formations known as the "organ-pipes" of Glaronísia (offshore near Philakopí), and the sulphurous blue water at Papáfragkas, Geothermal action has provided a wealth of hot springs: in some areas, such as off the Mávra Gkrémna cliffs. the sea can reach 100° C (212° F) only 30 cm (12 inches) below the surface.



Mineral mine at Voúdia, still in operation



The white pumice landscape at Sarakíniko



The sulphurous blue water at Papáfragkas

Santoríni

Σαντορίνη

Colonized by the Minoans in 3000 BC, this volcanic island erupted in 1450 BC, forming Santoríni's crescent shape. The island is widely believed to be a candidate for the lost kingdom of Atlantis. Named Thíra by the Dorians when they settled here in the 8th century BC, it was renamed Santoríni, after St Irene, by the Venetians who conquered the island in the 13th century. Despite tourism, Santoríni remains a stunning island with its white villages clinging Early Cycladic to volcanic cliffs above black sand beaches.

figurine

Firá 🛈 Φηρά

Firá 🚯 Oía 🛛

KEY

0 miles

🚯 1.550. 🚍 🔜 50 m (165 ft) S of main square. 🚹 22860 22231. Monólithos 5 km (2.5 miles) E.

Firá, or Thíra, overlooking the caldera and the island of Néa Kaméni, is the island's capital. It was founded in the late 18th century when islanders moved from the Venetian citadel of Skáros, near present dav Imerovígli, to the clifftop plains for easier access to the sea.

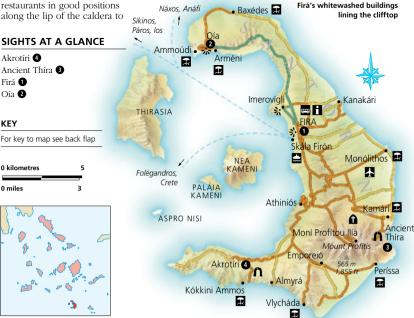
Devastated by an earthquake in 1956. Firá has been rebuilt. terraced into the volcanic cliffs with domed churches and barrel-roofed cave houses (skaftá). The terraces are packed with hotels, bars and restaurants in good positions along the lip of the caldera to enjoy the magnificent views. especially at sunset. The tiny port of Skála Firón is 270 m (885 ft) below Firá, connected by cable car or by mule up the 580 steps. Firá is largely pedestrianized with winding



One of the many cliffside bars in Firá, with views over the caldera

cobbled alleys. The town's main square. Plateía Theotokopoúlou, is the bus terminal and hub of the road network. All the roads running north from here and the harbour eventually merge in Plateía Firostefáni. The most spec-





For hotels and restaurants in this region see pp313-17 and pp336-8

tacular street. Agiou Miná, runs south along the edge of the caldera to the 18th-century church of Agios Minás. With its distinctive blue dome and its white belltower it has become the symbol of Santoríni The Archaeological Museum houses finds from Akrotíri (see the total) and the ancient city of Mésa Vounó (see b240). including early Cycladic figurines found in local

pumice mines. The New Archeological Museum contains the colourful Firá frescoes orginally thought to be from the mythical city of Atlantis.

Housed in a beautiful 17thcentury mansion the Mégaro Ghísi Museum in the northern part of the town, holds manuscripts from the 16th to 19th centuries, maps, paintings, and photographs of Firá before and after the earthquake.

Despite the 1956 earthquake you can still see vestiges of Firá's architectural glory from the 17th and 18th centuries on Nomikoú and Erythroú Stavroú where several mansions have been restored.

The pretty ochre chapel of Agios Stylianós, clinging to the edge of the cliff, is worth a visit on the way to the Frangika, or Frankish quarter, with its maze of arcaded streets. To the south, the Orthodox cathedral is dedicated to the Ypapantí (the Presentation of Christ in the Temple). Built in 1827, it is an imposing ochre building with two



A donkey ride up the steps from Skála Firón to Firá



Detail of bright orange volcanic cliff in Firá

belltowers and murals by the artist Christóforos Asimís. The belltower of the **Dómos** dominates the north of town on Agíou Ioánnou. Though severely damaged in the earth-

VISITORS' CHECKLIST

🚯 12.500. 🔼 5 km (3 miles) SE of Firá. 📥 Skála Firón. Firá (22860 22231). Classical Music Firá: Aug & Sen

quake, much of its Baroque interior has now been restored.

a Archaeological Museum Opposite cable car. **Tel** 22860 22217. 🖸 8:30am–3pm Tue–Sun. main public hols

👔 Mégaro Ghísi Museum Near cable car. Tel 22860 23077. Mav-late Oct: daily, 150

New Archaeological Museum

Near Firá central square. Tel 22860 23217. 📉 8:30am–3pm Tue–Sun. main public hols.

GEOLOGICAL HISTORY OF SANTORINI

Santoríni is one of several ancient volcanoes lying on the southern Aegean volcanic arc. During the Minoan era, around 1450 BC, there was a huge eruption which began Santoríni's transformation to how we see it today.

Santoríni was a circular volcanic island before the massive eruption that blew out its middle.

The volcano was active for centuries, building up to the 1450 BC explosion.

Clouds containing molten rock spread over 30 km (19 miles).

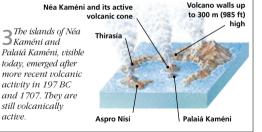
Crater of 22 sq km (8.5 sq miles)

The eruption left La buge crater, or caldera. The rush of water into the void created a tidal wave. or tsunami. which devastated Minoan Crete.

A huge volume of lava was ejected, burying Akrotíri (see p237).

Kaméni and

still volcanically active.



Around Santoríni Island

Santoríni has much to offer apart from the frequently photographed attractions of Firá. There are some charming inland villages, and excellent beaches at Kamári and Períssa with their long stretches of black sand. You can also visit some of Santoríni's wineries, or take a ferry or boat to the smaller islands. There are good bus services but a car or bike will allow you more freedom to explore. Major sites such as Ancient Thíra and Akrotíri have frequent bus or organized tour services.



A blue and ochre painted housefront in Oía

Oía 🛛

Οία

11 km (7 miles) NW of Firá.

At the northern tip of the island, the beautiful town of Oía is famous for its spectacular sunsets. A popular island excursion is to have dinner in one of the many restaurants at the edge of the abyss as the sun sinks behind the caldera. According to legend, the atmospheric town is haunted and home to vampires.

Reached by one of the most tortuous roads in the Cyclades, Oía is the island's third port and was an important and wealthy commercial centre before it was badly damaged in the 1956 earthquake.

Today Ofa is designated a traditional settlement, having been carefully reconstructed after the earthquake. Its white and pastel-coloured houses with red pebble walls cling to the cliff face with the famous *skaftá* cave houses and bluedomed churches. Some of the Neo-Classical mansions built by shipowners can still be seen. A marble-paved pathway skirts the edge of the caldera to Firá. Staircases lead down to

Arméni and the nearby fishing harbour at **Ammoúdi** with its floating pumice stones and red pebble beach. The tradition of boatbuilding continues at Arméni's small ferry dock at the base of the cliff, although the port is now mainly used by tourist boats departing daily for the small island of Thirasía.



Ammoúdi fishing village overlooked by Oía on the clifftop above For hotels and restaurants in this region see pp313–17 and pp336–8



Ancient Thíra, situated at the end of the Mésa Vounó peninsula

Ancient Thíra 3 Αρχαία Θήρα

11 km (7 miles) SW of Firá. to Kamári. Name Bam-2pm Tue-Sun. main public hols. Períssa 200 m (600 ft) below.

Commanding the rocky headland of Mésa Vounó, 370 m

(1,215 ft) up on the southeast coast, the ruins of the Dorian town of Ancient Thira are still visible. Recolonized after the great eruption (*see p239*), the ruins stand on terraces overlooking the sea.

Rock carving in Ancient Thíra Excavated by the German archaeologist Hiller von Gortringen in the 1860s, most of the

ruins date from the Ptolemies, who built temples to the Egyptian gods in the 4th and 3rd centuries BC. There are also Hellenistic and Roman remains. The 7th-century Santoríni vases that were discovered here are now housed in Firá's Archaeological Museum (*see p239*).

A path through the site passes an early Christian basilica, remains of private houses, some with mosaics, the agora (or market) and a theatre, with a sheer view down to the sea. On the far west is a 3rd-century BC sanctuary cut into the rock, founded by Artemídoros of Perge, an admiral of the Ptolemaic fleet. It features relief carvings of an eagle, a lion, a dolphin and a phallus symbolizing the gods Zeus, Apollo, Poseidon and Priapus.

To the east, on the Terrace of Celebrations, you can find



The view from ancient Thíra down to Kamári

graffiti which dates back as far as 800 BC. The messages praise the competitors and dancers of the *gymnopediés* – festivals in which boys danced naked and sang hymns to Apollo, or competed in feats of physical strength.

Environs

The headland of Mésa Vounó which rises to the peak of Mount Profitis, juts out into the sea between the popular beaches of Kamári and Períssa Kamári is situated below Ancient Thíra to the north, and is the island's main resort. The beach is a mix of stone and black volcanic sand, and is backed by bars, tavernas and apartments. Períssa has 8 km (5 miles) of black volcanic sand, a wide range of watersports and a campsite. A modern church stands on the site of the Byzantine chapel of Irene, after whom the island is named.

Akrotíri 🛛

Ακρωτήρι

12 km (7 miles) SW of Firá. 350.
Kókkini Ammos 1 km (0.5 miles) S.

Akrotíri was once a Minoan outpost on the southwest tip of the island and is one of the most inspiring archaeological sites in the Cyclades. After an eruption in 1866, French archaeologists discovered Minoan pots at Akrotíri, though it was Professor Spyridon Marinátos who. digging in 1967 unearthed the complete city: it was wonderfully preserved after some 3 500 years of burial under tonnes of volcanic ash The highlight was the discovery of frescoes which are now displayed at the National Archaeological Museum in Athens (see p286). Marinátos was killed in a fall on the site in 1974 and his grave is beside his life's

work. Covered by a modern roof the excavations include late 16th-century BC houses on the Telchines road, two and three storeys high, many still containing huge *bitboi*, or ceramic storage jars. The lanes were covered in ash and it was here that the wellknown fresco of the two boys boxing was uncovered Further along there is a mill and a pottery. A flyover-style bridge enables you to see the town's layout including a storeroom for pithoi which held grain, flour and oil. The

three-storey House of the Ladies is named after the fresco of two voluptuous dark women. The Triangle Square has large houses that were originally decorated with frescoes of fisherboys and ships, now removed to Firá's New Archaeological Museum.

The city's drainage system demonstrates how sophisticated and advanced the civilization was. No human or animal remains or treasure were ever found, suggesting that the inhabitants were probably warned by tremors before the catastrophe and fled in good time.

Outlying Islands

From Athiniós, 12 km (7 miles) south of Firá excursion boats run to the neighbouring islands. The nearest are Palaiá Kaméni and Néa Kaméni known as the Burnt Islands. You can take a hot mud bath in the springs off Palaiá Kaméni and walk up the volcanic cone and crater of Néa Kaméni Thirasía has a few tavernas and hotels. Its main town, the picturesque Manolás, has fine views across the caldera to Firá. Remote Anáfi is the most southerly of the Cyclades and shares the history of the other islands in the group. It is a peaceful retreat with good beaches. There are a few ancient ruins but nothing remains of the sanctuaries of Apollo and Artemis that once stood here.



Storage jars found at Akrotíri

FRESCOES OF AKROTIRI









CRETE

CHANIA · RETHYMNO · IRAKLEIO · LASITHI

be island of Crete is dominated by barsh, soaring mountains whose uncompromising impregnability is etched deep into the Cretan psyche. For centuries, cut off by these mountains and isolated by sea, the character of the island people has been proudly independent. Many conquerors have come and gone but the Cretan passion for individuality and freedom has never been extinguished.

For nearly 3,000 years the ruins of an ancient Minoan civilization lay buried and forgotten beneath the coastal plains of Crete. It was not until the early 20th century that the remains of great Minoan palaces at Knosós, Phaestos, Mália and Zákros were unearthed. Their magnificence demonstrates the level of sophistication and

artistic imagination of the Minoan civilization, now considered the wellspring of European culture.

Historically, the island and its people have endured occupation by foreign powers and the hardships of religious persecution. The Romans brought their administrative expertise to the island, and the ancient city-state of Górtys became capital of the Roman province of Crete in 65 BC. Byzantine rule was followed by the Venetians (1204–1669), whose formidable fortresses, such as Frangokástello, and elegant buildings in cities such as Réthymno and Chaniá testify to 400 years of foreign rule. Oppression and religious persecution by the Ottoman Turks (1669–1898) encouraged a strong

by Elefthérios Venizélos (1864–1936), Crete had become a province of Greece. The island was again occupied by German forces during World War II despite valiant resistance.

Today, mountains, sparkling seas and ancient history combine with the Cretans' relaxed nature to make the island an idyllic holiday destination.



A local in Réthymno wearing traditional Cretan boots and headdress



Rug detail,

Anógeia


The Flora and Fauna of Crete

Crete's wildlife is as varied as its landscape. In spring, flowers cover the coastal strip and appear inland in the patchwork of olive groves, meadows and orchards. Stony, arid phr gana habitat is widespread and pockets of native evergreen forests still persist in remote gorges. Freshwater marshes act as magnets for waterbirds, while Crete's position between North Africa and the Greek mainland makes it a key staging post for migrant birds in spring and autumn. Its comparative isolation has meant that several unique species of plant have evolved.

The Akrotíri peninsula offers sightings of chameleons

OMALOS LATEAU

Chaniá •



The Samariá Gorge (see pp254-5) has been car ed o b in er orrens ashing do n from he Omalós Plateauy Visitors should look out for peonies, c clamens and Cretan ebon y Watch out as well for wild goats, called kri-kri, whose sure-footed confidence enables them to scale the precipitous slopes and cliffsy

The Omalós Plateau (see p254) is bome to the lammergeier, one of Europe's largest birds of pre yWith narrow wings and distinctive wedgeshaped tail, it can be seen soaring over mountains and ravinesy

0 kilometres 20

10

0 miles



Moní Préveli (see p260) is isi ed b be migran R ppell's arbler be een Ma and A g s y Wi h his bold black and bi e bead markings and bead red e es, he male is a s riking birdy

Kourtaliótiko gorge is a good spot to look for clumps of Jerusalem sage.

Moní Préve

Agía Galíni

Aqía Triáda Mount Ida 2,456 m 8.080 ft



largest fish in the seas around Crete.

The Gulf of Mesará has a rough, grassy shoreline that is home to butterflies like the swallowtail.

Agía Galíni (see p263) is an e cellen spo for spring flo ers, and in par ic lar he s riking gian orchidyI s ands more han 60 cm (24 inches) all and can bloom as earl as Febr ar or earl Marchv

Agía Triáda's wetlands are the haunt of blackwinged stilts.



The colourful yellow bee orchid

The catchfly with

its sticky stems



Cretan ebony, endemic to Crete

WILD FLOWERS ON CRETE

Botanists visit Crete in their thousands each year to enjoy the spectacular display of wild flowers. They are at their best, and in greatest profusion, from February to May. By late June, with the sun at its highest in the sky, many have withered and turned brown. Most of those that undergo this transformation survive the summer as underground bulbs or tubers.



Dolphins can be spotted from northern headlands.

Mália (see p277) is one of the many coastal resorts on Crete that provide a temporary home for migrant waders in spring and autumn. This wood sandpiper will stay and feed for a day or so around the margins of pools and marshes.

> Mount Díkti's slopes are covered in wild flowers in spring, including Cretan bee orchids.

> > Eloúnta has saltpans that are much favoured by avocets.

lerápetra

WILDLIFE TOUR OPERATORS

Honeyguide Wildlife Holidays

36 Thunder Lane, Norwich, Norfolk NR7 OPX. *Tel 01603 300552.* www.honeyguide.co.uk

Naturetrek


Cheriton Mill, Cheriton, Alresford, Hampshire SO24 0NG. *Tel* 01962 733051. www.naturetrek.co.uk

Pure Crete

79 George St, Croydon, Surrey CR0 1LD. *Tel 020-8760 0879*. www.purecrete.com

Wildlife Travel

The Manor House, Broad St, Great Cambourne, Cambridge CB3 6DH. *Tel* 01954 713575. www. wildlife-travel.co.uk



Siteia's precipitous cliffs (see p280) are the babitat for Cretan ebony, a sbrub unique to the island, which produces pinkish-purple spikes of flowers in the spring.

Siteía

Lasíthi's fields are feeding grounds for colourful hoopoes.

Mália

Agios Nikólaos is a / stopping-off place for migrants such as wagtails.

lerápetra (see p279) attracts the migrant woodchat shrike in summer. Woodchats feed on insects and small lizards, which they sometimes impale on thorns to make them easier to eat. **Geckos** can be found on stone walls beside many roads in eastern Crete.

> Zákros (see p281), with its high cliffs, is where you find Eleonora's falcons performing aerobatic displays in summer.




Exploring Crete

Kýthira

The most southerly of the Greek islands. Crete boasts clear blue seas, sandy beaches and glorious sunshine. Its north coast bustles with thriving resorts as well as historic towns such as Réthymno and Chaniá. Its rugged southern coast. in particular the southwest, is less developed. Four great mountain ranges stretch from east to west. forming the spine of the 250-km (155-mile) long island. A hiker's paradise, they offer magnificent scenery and some spectacular gorges. The island's capital. Irákleio, is famous for its Archaeological Museum and is also a good base for exploring the greatest of Crete's Minoan palaces. Knosós.

AKROTIR



Card players in the vine-canopied streets of Réthymno's old town



Moní Gouvernétou

View of the harbour, Sfakiá

GETTING AROUND

The provincial capitals of Chaniá, Réthymno, Irákleio and Agios Nikólaos act as the main transport hub for each region. Crete's bus service is quite well developed, with regular buses running along the north coast road. For touring the island a car is the most convenient mode of transport, though taxi fares are reasonable. Mountain roads between villages are now largely paved.



Large domed mosque inside Réthymno's Venetian Fortétsa

CRETE

249





The magnificent beach of Falásarna with its long stretch of sand and turquoise waters

Kastélli Kissámou **1** Καστέλλι Κισσάμου

Chaniá. 🞊 3,000. 🚃 📩 😭 Kastélli Kissámou.

The small unassuming town of Kastélli Kissámou also known simply as Kastélli, sits at the eastern base of the virtually uninhabited Gramvoúsa Peninsula, once a stronghold of pirates. While not a touristoriented town, it has a scattering of hotels and restaurants along its pebbly shore and is a good base from which to explore the west coast of Crete. Boat trips run to the tip of the Gramvoúsa Peninsula. where there are some isolated and beautiful sandy beaches.

Environs

Some 7 km (4 miles) south of Kastelli, the ruins of the ancient city of **Polyrinia** (City with many flocks) are scattered above the village of Ano Palaiókastro (also known as Polyrinia). Dating from the 6th century BC, the fortified city-state was developed by the Romans and later the Byzantines and Venetians. Post-Roman walls, towers and foundations can still be seen. The present church of **Enerinta ennéa Martýron**

(Ninety-Nine Martyrs), built in 1894, stands on the site of a large Hellenistic building.

On the west coast of the Gramvoúsa Peninsula, 16 km (10 miles) west of Kastélli, a winding road descends to the spectacular and isolated beach at **Falásarna**. Once the site of a Hellenistic city-state of that name, earthquakes have obliterated almost all trace of the once-thriving harbour and town. Today a few small guesthouses and tavernas are scattered along the northern end of the beach. Small roads zigzag south from here, linking some of the isolated fishing villages along the island's spectacular west coast.

About 20 km (12 miles) east of Kastélli, at the base of the massive Rodopós Peninsula. lies the picturesque fishing village of Kolympári. Head 1 km (0.5 miles) north of Kolvmpári for the impressive 17thcentury Moní Panagías Goniás. with a magnificent seaside setting and a fine collection of 17th-century icons. Every year on 29 August (Feast of St John the Baptist), hundreds of pilgrims make the three-hour walk up the peninsula to the church of Agios Ioánnis to witness the mass baptism of boys named John (Ioánnis).


Palaióchora **2** Παλαιόχωρα

Chaniá. 🖍 1,800. 📥 📟 🚺 Venizélou (28230 41507). 😰 Elafónisos 14 km (9 miles) W.

First discovered in the 1960s by the hippie community. Palaióchora has become a haven for backpackers and package holiday-makers. This small port began life as a castle built by the Venetians in 1279. Today the remains of the fort, destroyed by pirate attacks in 1539, stand guard on a little headland dividing the village's two excellent beaches. To the west is a wide sandy beach with a windsurfing school. while to the east is a rocky but sheltered beach.

Environs

Winding up through the Lefká Ori (White Mountains), a network of roads passes through



Moní Chrysoskalítissas near Palaióchora

For hotels and restaurants in this region see pp317–20 and pp338–40

THE BATTLE OF CRETE (1941)

Following the occupation of Greece in World War II German forces invaded Crete. Thousands of German troops were parachuted into the Chaniá district where they seized Maleme airport on 20 May 1941. The Battle of Crete raged



fiercely for ten days, with high casualties on both sides. Allied troops retreated through the Lefká Ori (White Mountains) to the south where, with the help of locals, they were evacuated from the island. Four years of German occupation followed, during which time implacable local resistance kept up the pressure on the invaders. until their final surrender in 1945

German parachutists in Crete, 1941

a stunning landscape of terraced hills and mountain villages, noted for their Byzantine churches. The closest of these is Anýdri 5 km (3 miles) east of Palaióchora with the 14th-century doublenaved church of Agios Geórgios containing frescoes by Ioánnis Pagoménos (John the Frozen) from 1323.

In summer, a daily boat service runs to Flafonísi a lagoonlike beach of golden sand and brilliant blue water. From here, a 5km (3-mile) walk north takes you to Moní Chrvsoskalítissas

(Golden Step), named for the 90 steps leading up to its church, one of which is said to appear golden, at least in the eyes of the virtuous. It can also be reached by road 28 km (17 miles) south of Kastélli Kissámou, From Palaióchora, boat trips make the rough, 64-km (40-mile) crossing to Gávdos island, Europe's southernmost point.

Soúgia 🛛 Σούγια

Chaniá. 🞊 270. 📩 🔜 😭 Soúgia; Lissós 3 km (1.5 miles) W.

Once isolated from the rest of the world at the mouth of the Agía Eiríni Gorge, the hamlet of Soúgia is now linked with Chaniá and the north coast by a good road.

Still growing as a resort, the village has rooms to rent. and a few tavernas and bars. The beach is long and pebbly. It is overlooked by the village church which is built on top of a Byzantine structure. whose mosaic floors have

been largely removed.

Environs



flourishing commercial centre in Hellenistic and Roman times Among the remains Fresco by Ioánnis are two fine 13thcentury Christian

Pagoménos Agios Geórgios

basilicas, a 3rd-century BC Asklepieion (temple of healing) and a sanctuary. The route to Lissós leads up through the Agía Eiríni Gorge. Popular with experienced hikers, plans are under way to develop the gorge along the lines of the Samariá Gorge.

Chaniá 🛛

See pp252-3

Akrotíri Peninsula 6 Χερσόνησος Ακρωτήρίου

6 km (3.5 miles) NW of Chaniá. 🔤 Soúda, 🚃 Chaniá & Soúda. 😭 Stavrós 14 km (9 miles) N of Chaniá Maráthi 10 km (6 miles) E of Chaniá

Flat by Cretan standards, the Akrotíri Peninsula lies between Réthymno (see pp258-9) and Chaniá (see pp252-3). At its base, on top of Profitis Ilías hill, is a shrine to Crete's national hero. Elefthérios Venizélos (see p43). His tomb is a place of pilgrimage, for it was here that Cretan rebels raised the Greek flag in 1897 in defiance of the Great Powers

There are several monasteries in the northeastern hills of the peninsula. Moní Agías Triádas, which has an impressive multidomed church, is 17th century, while Moní Gouvernétou dates back to the early Venetian occupation Monks still inhabit both. Nearby, but accessible only on foot, the abandoned Moní Katholikoú, is partly carved out of the rock. Situated at the neck of the peninsula is a military base and the Commonwealth War Cemetery, burial ground of over 1,500 British, Australian and New Zealand soldiers killed in the Battle of Crete

++ Commonwealth War Cemetery 4 km (2.5 miles) SE of Chaniá

daily.



Goats grazing on the Akrotíri Peninsula

Chaniá 🛛

Χανιά



Olive oil tin, Chaniá covered market

Set against a spectacular backdrop of majestic mountains and aquamarine seas, Chaniá is one of the island's most appealing cities and a good base from which to explore western Crete. Its stately Neo-Classical mansions and massive Venetian fortifications testify to the city's turbulent and diverse past. Once the Minoan settlement of ancient Kydonia, Chaniá has been fought over and controlled by Romans, Byzantines, Venetians, Genoese, Turks and


Egyptians. Following unification with Greece in 1913, the island saw yet another invasion during World War II – this time by the German army in 1941, when the Battle of Crete raged around Chaniá (*see p251*).



The Venetian Fort Firkás overlooking Chaniá's outer harbour

The Harbour

Most of the city's interesting sights are to be found in the old Venetian quarter, around the harbour and surrounding alleyways. At the northwest point of the outer harbour, the **Naval Museum**'s collection of model ships and other maritime artifacts is displayed in the well-restored Venetian Fort Firkás – also the setting for theatre and evenings of traditional dance in summer. On the other side of the outer harbour, the **Mosque of the Janissaries** dates back to the arrival of the Turks in 1645 and is the oldest Ottoman building on the island. It was damaged during World War II and reconstructed soon after. Behind the mosque rises the hilltop quarter of Kastélli, the oldest part of the city, where the Minoan settlement of **Kydonia** is undergoing excavation. The site, closed to the



The Mosque of the Janissaries

public but clearly visible from the road, is approached along Líthinon, a street lined with ornate Venetian doorways. Many of the finds from the site are on display in Chaniá's Archaeological Museum, including a collection of clay tablets inscribed with Minoan Linear A script.

By the inner harbour stand the now derelict 16th-century Venetian arsenals, where ships were once stored and repaired. The Venetian lighthouse, at the end of the sea wall, offers superb views over Chaniá.

Naval Museum

Fort Firkás, Aktí Kountourióti. Tel 28210 91875. O daily. Main public hols.

Around the Covered Market

Connected to the harbour by Chálidon, this turn-of-thecentury covered market has a wide variety of local fruit and vegetables on sale each day, as well as Cretan souvenirs. Alongside the covered market, the bustling Skŕydlot, or Stivanádika, abounds in shops



A tranquil view of Chanía's old harbour at dawn

For hotels and restaurants in this region see pp317–20 and pp338–40



Dionysos and Ariadne

mosaic Chaniá

Archaeological Museum

The atmospheric backstreets of the old Splántzia quarter

selling a miscellany of leather goods, including traditional Cretan boots and made-tomeasure sandals. The nearby **Archaeological Museum** is housed in the Venetian church of San Francesco and displays artifacts from western Crete including pottery, sculpture, mosaics and coins that date

from Neolithic times to the Roman era. Situated next to the museum is a small garden that contains a Turkish fountain. Set back in the square on the opposite side to the museum is the 19th-century cathedral of Aoia Triáda.

Archaeological Museum

Chálidon 21. **Tel** 28210 90334. 8:30am–3pm Tue–Sun. main public hols. **16**

The Splántzia Quarter

Northeast of the market, the Splántzia quarter is a picturesque area of the old town, where houses with wooden balconies overhang the cobbled backstreets. The tree-lined square known as Plateía 1821 commemorates a rebellion against the occupying Turks, during which an Orthodox bishop was hanged on the spot. Overlooking the square stands the Venetian church of Agios Nikólaos with its truncated

minaret, and, nearby, are the 16th-century church of **Agioi Anárgyroi**, with its beautiful icons and paintings, and the church of **San Rocco** which was built in 1630.

Outside the City Walls

South of the covered market along Tzanakáki are the

Public Gardens. They were laid out in the 19th century by a Turkish *pasba* (governor). The gardens include a modest zoo which houses a few animals, including the *kri-kri* (the Cretan wild goat). The gardens also offer a children's play area, a café and an open-air

auditorium, which is often used for local ceremonies and cultural performances. The nearby **Historical Museum and Archives** is housed in a Neo-Classical building, and is devoted to the Cretan pre-

VISITORS' CHECKLIST

Chaniá. 50,000. 16 km (10 miles) E of Chaniá. 20 Soúda bay. 16 Kydonias (long distance), Plateia Agorás (around Chaniá). 17 Kriári 40 (28210 92943). 20 Mon-Thu, Sat (veg & clothes). 26 Nautical Week (end June). 29 Agia Marína 9 km (6 miles) W; Plataniás 11 km (7 miles) W.

occupation with rebellions and invasions. Its exhibits include photographs and letters of the famous statesman Elefthérios Venizélos (1864–1936), as well as many other historical records.

I Historical Museum and Archives

Sfakianáki 20. **Tel** 28210 52606. Mon–Fri. Main public hols.

Environs

A series of sandy beaches stretches west from Chaniá all the way to the agricultural town of Tavronítis, 21 km (13 miles) away. A short walk west of Chaniá, the sandy beach of Agioi Apóstoloi is quieter and less developed than the city beaches.

Further west, the well-tended **German War Cemetery** stands witness to the airborne landing at Máleme of the German army in 1941 (*see p251*). Built into the side of a hill, the peaceful setting is home to over 4,000 graves whose simple stone markers look out over the Mediterranean. A small pavilion by the entrance to the cemetery houses a display commemorating the event.

 Image: Text of the second system
 German War Cemetery

 19 km (12 miles) W of Chaniá.

 Tel 28210 62296.

 Maily.



The sandy beach of Agioi Apóstoloi, a short walk west of Chaniá

Samariá Gorge 🛛

Φαράγγι της Σαμαριάς



The most spectacular landscape in Crete lies along the Samariá Gorge, the longest ravine in Europe. When the gorge was established as a national park in 1962, the inhabitants of pastoral Samariá village moved elsewhere, leaving behind the tiny chapels seen today. Starting from the

Paeonia clusii, Samariá Gorge

Xylóskalo, 44 km (27 miles) south of Chaniá, a well-trodden trail leads down a tortuous 18-km (11-mile) course to the seaside village of Agía Rouméli. The walk takes from five to seven hours. Water fountains can be found en route and sturdy shoes should be worn.



Facing east across the spectacular Samariá Gorge

0

Omalós Plateau



★ Xylóskalo (Wooden Stairs) The Samariá Gorge is reached via the Xylóskalo, a zigzag path with wooden bandrails which drops a staggering 1,000 m (3,280 ft) in the first 2 km (1 mile) of the walk.



Agios Nikólaos This tiny chapel nestles under the shade of pines and cypresses near the bottom of the Xylóskalo.

THE KRI-KRI (CRETAN WILD GOAT)

Found in only a few areas of Crete, notably the Samariá Gorge, the Cretan wild goat is thought to be a truly wild relative of the all-too-numerous feral goats that are found throughout the Mediterranean region, as well as in other parts of the world. A protected species, the Cretan wild goat is nimble and sure-footed on rugged terrain, attributes that help guard against attacks by other predators. Mature adults have attractively marked coats and horns with three rings along their length.

A kri-kri on rocky terrain

0 kilometres 0 miles 1

For hotels and restaurants in this region see pp317-20 and pp338-40

★ Samariá Village Once inhabited, the village was abandoned in 1962 when the gorge was designated as a national park.

Agios Geórgios

0

1

Û



VISITORS' CHECKLIST

44 km (27 miles) S of Chaniá, Chaniá. ➡ to Xylóskalo. ▲ Agia Rouméli to Sfakíá (via Loutró); to Palaiochóra (via Soúgia); last boat back leaves at 5pm. Gorge May-mid-Oct: 6am-4pm daily (10 Apr-31 Oct if weather permits).

Osia María, a tiny church standing at the foot of a steep cliff, contains frescoes dating to the 14th century.

Agios Christós

Metamórphosis



★ Sideróportes (Iron Gates) At 12 km (7 miles) along the gorge, the route squeezes between two towering rock walls, only 3 m (10 ft) apart, forming the famous Iron Gates, the narrowest part of the gorge.



Agía Rouméli (New Village) Now equipped with tavernas and domátia (rooms to let), the seaside village of Agía Rouméli was once the haunt of pirates and the port used to export cypress wood to Egypt.

KEY

Agía Rouméli (Old Village)

Agía Paraskeví Agios Geórgios

i	Tourist information
Ρ	Parking
٢	Natural spring (drinking water)
-	Asphalt road
-	Park boundary
	Path
_	

Newpoint

STAR SIGHTS

- ★ Xylóskalo (Wooden Stairs)
- ★ Samariá Village
- ★ Sideróportes (Iron Gates)





Réthymno o Ρέθυμνο

Once the Greco-Roman town of Rithymna, the site of today's Réthymno has been occupied since Minoan times. The city flourished under Venetian rule during the 16th century, developing into a literary and artistic centre, and becoming a haven for scholars fleeing Constantinople. Despite modern development and tourism, the city today has retained much of its charm and remains the intellectual capital of Crete. The old quarter is rich in elegant, well-preserved Venetian and Ottoman architecture. The huge Venetian Fortétsa, built in the 16th century to defend the island against the increasing attacks by pirates, overlooks the picturesque harbour with its charming 13th-century lighthouse.

Exploring Réthymno

Réthymno's bustling harbourfront serves as one great outdoor cafeteria, catering almost exclusively for tourists. It is skirted along most of its length by a good, sandy beach, but at its western end lies a small inner harbour. A restored 13th-century lighthouse stands on its breakwater.

The Fortétsa dominates the town above the inner harbour. Designed by Pallavicini in the 1570s, it was built to defend the port against pirate attacks (Barbarossa had devastated the town in 1538) and the threat of expansionist Turks. The ramparts are still largely intact. Within them, a mosque, a small church and parts of the governor's quarters can still be seen, though most are now in ruins. During the summer there are open-air concerts.


Directly opposite the main entrance to the Fortétsa, the Archaeological Museum occupies a converted Turkish bastion. Its collection is set out chronologically from Neolithic through Minoan to Roman times and includes artifacts

The old town

from cemeteries, sanctuaries and caves in the region. Highlights include the late Minoan burial caskets (larnakes) and grave goods. clusters behind the Fortétsa characterized by a maze of narrow vine-canopied streets and its Venetian Traditional and Ottoman houses weaving in the with wrought-iron bal-Historical and conies. Off Plateía Folk Art Museum Títou Peocháki is the

Nerantzés Mosque.

This is the best-preserved mosque in the city. Built as a church by the Venetians, it was converted in 1657 into a mosque by the Turks. It now serves as the city's concert hall.



The 17th-century Nerantzés Mosque

On Palaiológou, the 17thcentury Venetian Rimóndi Fountain, with lion-headed spouts, stands alongside busy cafés and shops selling fresh produce. The elegant 16thcentury Venetian Lótzia (Loggia) can also be seen here

The small Historical and Folk Art Museum is housed in a Venetian mansion. On display here are local crafts, including some brilliantly coloured weaving, pottery, lace and jewellery.

Fortétsa

Katecháki, Tel 28310 28101, Mav-Oct: daily. Main public hols.

Archaeological Museum Cheimárras. Tel 28310 54668. Tue–Sun. 🗑 main public hols. 🐻

🛱 Lótzia Palaiológou & Arkadíou. Tel 28310 53270. 📉 Mar–Sep: Mon–Fri. main public hols. 🕼

Historical and Folk Art Museum

Vernárdou 30. Tel 28310 23398. 🖸 May–Oct: Mon–Sat. 🖲 main public hols.



Tavernas and bars along Réthymno's waterfront, the focus of the town's activity

Fishing boats lining the picturesque Venetian harbour of Réthymno

VISITORS' CHECKLIST

Réthymno. Ma 24,000. a off Plateia Karaoli. A Kefalogiánnidon. Elefthériou Venizélou (28310 29148). Mon at Askoútsi. M Wine Festival: mid-Jul; Renaissance festival: mid-ul, Jul.

Environs

East of Réthymno, towards Pánormos, the resort developments flow one into another while west of the city a 20-km (12-mile) stretch of relatively uncrowded beach culminates in the village of Georgioúpoli. Despite wholesale tourist development, this small community still retains some of its traditional atmosphere. Massive eucalyptus trees line the streets and a picturesque, turtleinhabited river flows placidly down to the sea. Lake Kournás. 5 km (3 miles) inland from Georgioúpoli, is set in a hollow among the steeply rising hills. Pedaloes windsurfs and canoes can be hired at the lake and A Sfakiot in a few shady tayernas traditional dress offer refreshments

In Arménoi, on the main Réthymno–Agía Galíni road, there is an extensive late **Minoan cemetery** where a large number of graves have been excavated, some with imposingly long entrances. Among the contents unearthed are bronze weapons, vases and burial caskets (*larnakes)*, now on view in the archaeological museums of Chaniá (*see p253*) and Réthymno.

 Image: Minoan Cemetery

 9 km (6 miles) S of Réthymno.

 Tue-Sun.

 main public hols.

Sfakiá 9 Σφακιά

Chaniá. 👫 400. 🚃 🚹 28250 91205. 😭 Sweetwater 3 km (2 miles) W of Loutró.

Overlooking the Libyan Sea at the mouth of the breathtaking Impros Gorge, Sfakiá (also known as Chóra Sfakión) enjoys a commanding

main L'



The magnificent shell of Frangokástello set against a dramatic backdrop

position as the last coastal community of any size until Palaióchora (*see pp250–51*). Cut off from the outside

t off from the outside world until recently, it is little wonder that historically the local Sfakiot clansmen enjoy their reputation for rugged selfsufficiency and individualism, albeit accom panied by the notorious feuding. The village today is largely devoted to tourism and makes a good stepping-off point for the southwest coast.

Environs

West of Sfakiá, almost impregnable mountains plummet into the Libyan Sea, allowing space for just a couple of tiny settlements accessible only by boat or on foot along the E4 coastal path. The closest of these is **Loutó**, a charming and remote spot whose sheltered cove, curving beach and little white houses with blue shutters



The quiet bay and whitewashed houses of Loutró

fulfil every traveller's fantasy of a "real" Greek village. In summer a dozen tavernas and houses provide rooms and meals for tourists. Small boats are available to take tourists to nearby Gávdos island and the breathtaking bay around Sweetwater beach.

Frangokástello 9 Φραγκοκάστελλο

14 km (9 miles) E of Sfakiá, Chaniá.

Built by the Venetians as a bulwark against pirates and unruly Sfakiots in 1371, little remains of the interior of Frangokástello. However, its curtain walls are well preserved and from above the south entrance, the Venetian Lion of St Mark looks out to sea.

Ioánnis Daskalogiánnis, the Sfakiot leader, surrendered here in 1770 and was flaved alive in Irákleio by his Turkish captors. Fifty years later Chatzimichális Daliánis, a Greek freedom fighter, wrested the fort from the Turks and tried to hold it with an army of just 385 men. Hopelessly outnumbered, he and all his followers were massacred by the pitiless Turks. Legend has it that at the end of May at dawn, their solemn shadows can be seen climbing up to the castle.

Directly below the fortress is a sandy beach whose waters are shallow and warm, an ideal spot for families with young children. A scattering of hotels and tavernas cater for holidaymakers and passing motorists.



Boats lining the small harbour at Plakiás

Plakiás **Φ** Πλακιάς

Réthymno. 🔼 100. 🚃 🚍 Damnóni 3 km (2 miles) E.

Once a simple fishing harbour serving the villages of Mýrthios and Selliá, Plakiás has grown into a full-scale resort with all the usual facilities. Its grey sandy beach is nearly 2 km (1 mile) long. Sited at the mouth of the Kotsyfoú Gorge, and with good road connections, Plakiás makes an excellent base for exploring the region.

Environs

A 5-minute drive, or a scenic walk around the headland, leads east to the beach of **Damóni**. Tiny coves beyond it offer good swimming. Holiday apartments are being built on the adjoining hill. Quiet **Soúda** beach lies 3 km (2 miles) west of Plakiás.

Moní Préveli **1** Μονή Πρέβελη

14 km (9 miles) E of Plakiás, Réthymno. Tel 28320 31246. Ref Calify. Margin Margin Margina States (1997) Margin

Accessible by road through the Kourtaliótiko Gorge, the working monastery of Préveli stands in an isolated but beautiful spot overlooking the sea. It played a prominent role in the evacuation of Allied forces from nearby beaches during World War II (see p251).

The buildings cluster around a large central courtyard dating from 1731. There is a 19thcentury church and a small museum displaying religious artifacts, including silver candlesticks and some highly decorative robes. Further inland, the original 16thcentury Moní Agíou loánnou (now known as Káto Préveli) was founded by Abbot Préveli and abandoned in the 17th century in favour of the more strategic position of the present monastery. About Venetian facade of the 1 km (0.5 mile) east church at Moní Arkadíou of Moní Préveli, a steep path leads to Préveli beach (also known as Kour-

beach (also known as Kourtaliótiko or Palm Beach), a crystal-clear, palm-fringed oasis.

Moní Arkadíou **2** Μονή Αρκαδίου

The 5th-century monastery of Arkadíou stands at the top of a winding gorge, at the edge of a fertile region of fruit trees and cypresses. Largely rebuilt at the end of the 16th century, the most impressive of its buildings is the doublenaved church with an ornate Venetian façade which dates back to 1587.

The monastery provided a safe haven for its followers in times of religious persecution by local Muslims. On 9 November 1866, when its buildings were crowded with hundreds of refugees, it came under attack by the Ottoman army. Choosing death over surrender

the Cretans torched the gunpowder storeroom, killing Christian and Muslim alike. The ensuing

carnage created instant martyrs for freedom whose sacrifice is not forgotten. A sculpture outside the monastery depicts the only surviving girl and the abbot who lit

the gunpowder. Today, a small museum displays sacramental vessels, icons, prayer books, vestments and tributes to the martyrs.

Environs

At Archaía Eléftherna, 10 km (6 miles) northeast of Moní Arkadíou, lie the ruins of the ancient city-state of **Eléftherna**. Founded in 700 BC, all that remains is a tower on a rocky ridge and a derelict Hellenistic bridge in the valley below. Northeast of Eléftherna the village of **Margarites** is well known for its pottery.



The isolated buildings of Moní Préveli, nestled into the rocks

For hotels and restaurants in this region see pp317–20 and pp338–40

Tour of the Amári Valley 🛛

Dominated by the peaks of Mount Idi to its east, the Amári Valley offers staggering views over the region's rock-strewn peaks, broad green valleys and dramatic gorges. Twisting

but well-paved roads link the many small agricultural

communities of the Amári where, even today, moustachioed men in knee-high boots and baggy trousers (*vrákes*) can be seen outside the local tavernas. The area is dotted with shrines, churches and monasteries harbouring Byzantine freescoes and

icons. Traditionally an area

Detail from the church of the Panagía at Méronas

of Cretan resistance, many of the Amári villages were destroyed during World War II.



Olive groves in the Amári Valley Méronas (8)

At the centre of Méronas is the Venetian-style church of the Panagía with its early 14th-century frescoes.

RETHYMNO

Gerakári ⑦ Gerakári is Agía Foteinf famous for its fresh and bottled cherries and cherry brandy

UOX

Thrónos ① The beautifully frescoed

church of the Panagía at Thrónos dates back to the 14th century. It still bears traces of mosaics from an early Christian basilica built in the 4th century.

Moní Asomáton 2

The Venetian buildings of **Moní Asomáton**, now an agricultural college, stand in a lush oasis of palm, plane and eucalyptus trees.

Opsigias

Monastiráki



Amari (3) Sweeping views of Mount Idi can be seen from the Venetian clock tower in the centre of Amári. Just outside the village, the church of Agía Anna shelters the island's oldest frescoes, dated 1225.

Vizári ④

Just west of the village of Vizári are the ruins of an early Christian basilica dating from the 6th century.

Fourfourás

Kardáki 6

SPILI

The 13th-century ruined church of Agios Ioánnis Theológos stands by the roadside north of Kardáki.

TIPS FOR DRIVERS

Length: 92 km (57 miles). Stopping-off points: There are local tavernas in every village en route. The taverna at Ano Méros offers spectacular views over the valley. Opposite the ruined church outside Kardáki is a shaded area and water fountain, an ideal stop in the heat of summer (see also p370).

Ano Méros 🔊

A large marble war memorial just outside Ano Méros depicts a woman hewing out the names of World War II Resistance heroes.

EY		
	Tour route	
-	Other roads	
	Viewpoint	

4

0 kilometres

0 miles

Mount Idi @ Ψηλορείτης

Réthymno. 🧱 to Anógeia & Kamáres.

At 2,456 m (8,080 ft) the soaring peaks of Mount Idi (or Psilorefitis) are the crowning glory of the massive Psilorefitis range. The highest mountain in Crete, it is home to many sanctuaries including the famous Idaian Cave.

From Anógeia, a paved road leads to the Nída Plateau a journey of 23 km (14 miles) through rocky terrain, punctuated by the occasional stone shepherd's hut. Here a lone taverna caters to visitors en route to the Idaian Cave. a further 20-minute hike up the hill. This huge cavern, where Zeus was reared, has yielded artifacts, including some remarkable bronze shields dating from c.700 BC. Some of the artifacts can be seen in the Irákleio Archaeological Museum (see bb270-71). From the plateau, marked trails lead up to the peak of Mount Idi, while a short distance away a tiny ski resort operates at weekends, conditions permitting from December to March

On the mountain's southern face, a 3-hour scramble from Kamáres village leads to the **Kamáres Cave**. Here the famous Minoan pottery known as Kamáres ware was discovered and examples are now on display in the Irákleio Archaeological Museum.

CRETAN CAVES AND THE MYTH OF ZEUS

The island of Crete is home to 4,700 caves and potholes of which some 2,000 have been explored. Since Neolithic times, caves have been used as cult centres by successive religions and have yielded many archaeological treasures. Bound up with ancient Cretan mythology, the Diktian (*see* p277) and Idaian caves are two of the island's most visited. According to legend, Rhea gave birth to the infant god Zeus



in the Diktian Cave where he was protected by *kourítes* (warriors) and nurtured by a goat. He was then concealed and raised in the Idaian Cave to protect him from his father, Kronos, who had swallowed his other offspring after a warning that he would be dethroned by one of his sons. The Idaian Cave was an important pilgrimage centre during Classical times.

Stalagmites in the Diktian Cave (see p273), Lasíthi

Anógeia 🚯

Réthymno. 🔼 2,300. 🚃

High up in the Psiloreítis mountain range, the small village of Anógeia dates back to the 13th century. The village has suffered a turbulent past, having been destroyed by the Turks in 1821 and 1826, and then completely rebuilt after destruction by the German army in 1944.

Modern Anógeia runs along a rocky ridge, with its own square and **war memorial** – a bronze statue of a Cretan hero in traditional dress. Inscribed on the memorial are the most significant dates in Crete's recent past: 1821, Greek Independence; 1866, slaughter of Christian refugees at Moní Arkadíou (*see p260*); 1944, liberation from German occupation. Tavernas, shops and banks are also situated in this part of town.

The old village tumbles down the steep slopes into a warren of narrow stepped alleys, ultimately converging on a little square of stalls and tavernas. Here, a marble bust



The Nída Plateau between Anógeia village and the Idaian Cave, Mount Idi

For hotels and restaurants in this region see pp317-20 and pp338-40



Woman selling locally made rugs and lace in Anógeia

of local politician Vasíleios Skoulás stands next to a less formal woodcarving of his friend Venizélos *(see p43)*, by local artist Manólis Skoulás.

The stalls in the old part of the village abound in locally made embroidery, lace and brightly coloured rugs, forming one of Crete's main centres for woven and embroidered goods. Nearby tavernas serve grilled goats' meat and other Cretan specialities. Music enthusiasts can pay their respects at the shrine of Níkos Xyloúris, a 1970s folk singer who died at an early age and whose little whitewashed house overlooks the main square.

Agía Galíni 🔀 Αγία Γαλήνη

Réthymno. 🔼 1,040. 🚃 😭 Agia Galini.

Formerly a fishing village situated at the southern end of the Amári Valley, Agía Galíni is today a full-blown tourist resort. The original village, now only a handful of old houses and narrow streets, is dwarfed by the mass of holiday apartments stretching up the coast. The harbourfront is alive with busy tavernas snuggled between the water and cliffs. Just beyond the harbour, the small sandy beach is popular with sunbathers.

Environs

Taxi boat trips sail daily from Agía Galíni's harbour to the neighbouring beaches of Agios Geórgios and Agios Pávlos and, further still, to Préveli beach at Moní Préveli (*see p260*). There are also daily excursions to the **Paximádia islands** where there are good sandy beaches.

Agía Triáda 🛈 Αγία Τριάδα

3 km (2 miles) W of Phaestos, Irákleio. ■ to Phaestos. Tel 28920 91564. ■ daily. ■ main public hols. Kómo 10 km (6 miles) SW; Mátala 15 km (9 miles) SW.

The Minoan villa of Agía Triáda was excavated by the Italians from 1902 to 1914. An L-shaped structure, it was built around 1700 BC, the time of the Second Palace period (see p275), over earlier houses. Its private apartments and public reception rooms are located in the angle of the L, overlooking a road that may have led to the sea. Gypsum facing and magnificent frescoes used to adorn the walls of these rooms. Rich Minoan treasures. including the carved stone Harvester Vase, Boxer Rhyton (jug) and Chieftain Cup, were

all found in this area and are on display at the Irákleio Archaeological Museum (*see pp270–71*). Evidence of the villa's importance is provided by a find of clay seals and rare tablets bearing the undeciphered Minoan Linear A script.

Following the villa's destruction by fire in around 1400 BC, a Mycenaean megaron (hall) was built on the site. The ruined settlement to the north, with its unique porticoed row of shops, dates mostly from this period, as does the magnificent painted sarcophagus that was found in the cemetery to the north. The paintwork on the sarcophagus depicts a burial procession; it can be seen in the Irákleio Archaeological Museum.



Agía Triáda archaeological site

Environs

At the village of Vóroi, 6 km (4 miles) north-east of Agía Triáda, is the fascinating

Museum of Cretan Ethnology. Displayed here is a collection of tools and materials used in the everyday life of rural Crete up to the early 20th century.

Museum of Cretan Ethnology

Tel 28920 91394. Apr–Oct: daily; Nov–Mar: Mon–Fri. Main public hols.



Agía Galíni resort, nestled into the rocks at the foot of the Amári Valley



Mátala's town beach flanked by sandstone cliffs

Mátala 🔞 Μάταλα

Irákleio. 🚮 132. 🚃 🚍 Kalamáki 5 km (3 miles) N; Léntas 24 km (15 miles) SE.

Clustered around an idyllic sweeping bay, Mátala remained a small fishing hamlet until the tourist boom of the 1960s, when it was transformed into a pulsating resort. Hotels, bars and restaurants abound in the lively town centre and development here is steadily on the increase.

Despite present appearances, Mátala has not passed untouched by history. Homer described Menelaos, husband of Helen of Troy (*see p54*), being shipwrecked here on his way home from Troy. During Hellenistic times, around 220 BC, Mátala served as the port for the ancient city-state of Górtys. The

resort's pitted sandstone cliffs, looming dramatically over the town beach, were originally carved out for use as tombs in the Roman era. Later they were extended as cave dwellings for early Christians, shepherds and recently hippies.

Environs

The area around Mátala has some beautiful beaches including the bay of **Kaloí Liménes** to the southeast. This was said to have been the landing place of St Paul the Apostle on his way to Egypt. To the north, a sandy track leads to Kommós. one of the best sandy beaches on the south coast. In this magnificent setting lay the Minoan settlement of Kommós, thought to have been a major port serving Phaestos (see pp266-7). The extensive site is currently under excavation

Boat excursions run daily from Mátala to the Paximádia islands in the bay and to palm-fringed Préveli beach *(see*

p260) further west. There are also several bus tours to the important archaeological sites of Phaestos, Agía Triáda (*see* p263) and Górtys.



Section of the Law Code of Górtys, housed in the odeion, Górtys

Phaestos

See pp266-7.

Górtys Φ Γόρτυς

Irákleio. **Tel** 28920 31144. 8am–7pm daily. main public hols.

A settlement from Minoan through to Christian times. the ancient city-state of Górtys began to flourish under Dorian rule during the 6th century BC. Following its defeat of Phaestos in the 2nd century BC. Górtvs became the most important city on Crete. Its pre-eminence was sealed following the Roman invasion of 65 BC, when Górtys was appointed capital of the newly created Roman province of Crete and Cvrene (modern-dav Libva). Górtvs continued to flourish under Byzantine

> rule, strategically sited at the point where a tributary of the ancient river Lethe (today's Mitropolianós) flowed into the fertile Messará Plain, with coastal ports to the west and south. It was not until the late 7th

century AD that the great city was destroyed by Arab invaders. Today, the most visited ruins of this extensive site lie to the north of the main road.

THE LAW CODE OF GORTYS

Statue at the

ancient site

of Górtvs

The most extensive set of early written laws in the Greek world was found at the archaeological site of ancient Górtvs and dates from c.500 BC. Each stone slab of the Górtys Code contains 12 columns of inscriptions in a Doric Cretan dialect. There is a total of 600 lines which read alternately from left to right and from right to left (a style known as boustrophedon, literally "as the oxplough turns"). The laws were on display to the public and related to domestic matters including marriage, divorce, adoption, the obligations and rights of slaves, and the sale and division of property.



The bema (area behind altar) of Agios Títos basilica, Górtys

Exploring the Ruins

A car park, ticket booth and café are located near the entrance to the site. Immediately beyond stand the remains of the 6th-century basilica of Agios Títos, once an impressive, three-aisled edifice whose floorplan is still clearly visible. In its heyday it was the premier Christian church of Crete, traditionally held to be the burial place of St Titus, first bishop and patron saint of Crete, who was sent by St Paul to convert the heathens. Behind the basilica is an area thought to be a Greek agora (market place). Beyond this stand the semicircular tiered benches of the Roman **odeion** originally used for concerts and now home to the famous stone slabs inscribed with the Law Code of Górtvs.

Behind the odeion, a path leads up to the **acropolis** hill above Górtys, where a post-Minoan settlement was built around 1000 BC. Parts of the fortifications still remain. On the east slope of the hill are the foundations of the 7thcentury BC **Temple of Athena**. A statue and other votive objects found at a sacrificial altar lower down are in Irákleio Historical Museum (*see p268*).

To the south of the main road an extensive area of Roman Górtys remains only partially excavated. Standing in a grove of old olive trees is the 7th-century BC Temple of Pythian Apollo, to which a monumental altar was added in Hellenistic times. The temple was converted into a Christian basilica in the 2nd century AD and remained important until AD 600, when it was superseded by the basilica of Agios Titos. At the far end of the site are the ruins of the 1stcentury AD praetorium. the grand palace of the Roman provincial governor.

Environs

East of Górtys, in the nearby village of **Agioi Déka**, is the 13th-century Byzantine church of the same name. It was built on the spot where ten early Christian Cretans were martyred in AD 250 for their opposition to the Roman Emperor Decius. In the nave of the church is an icon portraving the ten marvtrs. 13th-century icon of the ten martyrs, Agioi Déka church

North of Górtvs. a scenic drive heads to the mountain village of **Zarós**, a surprisingly green oasis famous for its clear spring water. From here. a clearly marked trail leads north through the spectacular Zarós Gorge. About 3 km (2 miles) northwest of Zarós lies Moní Vrontisíou The monastery's icons by Michail Damaskinós (c.1530-91), a famous painter of the Cretan School, are now on display in the Museum of Religious Art in Irákleio (see p268).



The ruins of the praetorium, the once-grand palace complex of the governor of the province, Górtys

Phaestos Το Ανάκτορο της Φαιστού

Spectacularly situated on a ridge overlooking the fertile Messará Plain, Phaestos was one of the most important Minoan palaces in Crete. Excavations by the Italian archaeologist Frederico Halbherr, in 1900, unearthed two palaces. Remains of the first palace, constructed around 1900 BC and destroyed by an earthquake in 1700 BC, are still visible. However,

most of the present ruins are of the second palace which was severely damaged around 1450 BC, possibly by a tidal wave. The citystate was finally destroyed by Górtys (*see pp264–5*) in the 2nd century BC. Today, the superimposed ruins of both palaces make interpretation of the site difficult.

North

First Palace shrine complex



View of the Messará Plain from the north court

The archives room consists of a series of mudbrick chests. It was here that the famous Phaestos disc was discovered.

The peristyle hall, a

colonnaded courtyard, bears traces of an earlier structure dating from the Prepalatial period (3500–1900 BC).



★ Grand Staircase This monumental staircase, which leads up to a propylon (porch) and colonnaded lightwell, was the main entrance to the palace.

THE PHAESTOS DISC This round clay disc, 16 cm (6 inches) in diameter, was discovered at Phaestos in 1903. Inscribed on both sides with pictorial symbols that spiral from the circumference into the centre, no one has yet been able to decipher its meaning or identify its origins. though it is possibly a sacred hymn. The disc is one of the most important exhibits at the Irákleio Archaeological Museum (see pp270-71).



West Courtyard and Theatre Area The ruins of the west court date to c.1900 BC, the First Palace period. The seats on its north side were used for viewing rituals and ceremonies.

For hotels and restaurants in this region see pp317-20 and pp338-40





Roval Apartments Now fenced. these rooms were the most elaborate. consisting of the Oueen's Megaron or chamber (left), the King's Megaron a lavatory and a lustral basin (covered bool).

VISITORS' CHECKLIST

65 km (40 miles) SW of Irákleio. Tel 28920 42315. - Mav-Oct: 8am-7pm daily: Nov-Apr: 8am–5pm. 🗑 1 Jan, 25 Mar, Good Fri am Easter Sun 1 May 25, 26 Dec. 🚳 👩



★ Central Court

This baved courtvard with views over the Psiloreítis range was formerly flanked on two sides by covered walkways. Its once grand north facade bas a central doorway and recesses thought to be sentry boxes.

First Palace remains,

dating from c.1900 BC, are concentrated in the southeast of the site. fenced off for protection.

A Classical temple shows that the site was still occupied after Minoan times.

STAR SIGHTS

★ Grand Staircase

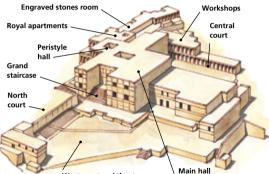
★ Central Court

RECONSTRUCTION OF SECOND PALACE

Storerooms



Storage Pits Dating from around 1900 BC, these circular walled pits were used for storing the palace's grain.



West court and theatre area

Irákleio @

A settlement since the Neolithic era, Irákleio served as the port for Knosós in Roman times. Under Venetian rule in the 13th century, it became known as Candia, the capital of the Aegean territories. Today the sprawl of traffic-jammed streets and concrete apartment buildings detracts from Irákleio's appeal. Yet, despite first impressions, the island's capital harbours a wealth of Venetian architecture, including the city walls and fortress. Its Archaeological Museum houses the world's greatest collection of Minoan art, and the city provides easy access to the Palace of Knosós (*see pp272–5*).



Facade of the Venetian church of Agios Títos

Exploring Irákleio

At the heart of Irákleio is Plateía Eleftheríou Venizélou, a pedestrian zone with cafés and shops grouped around the ornate 17th-century

Morosini fountain. Facing the square, the restored church of **Agios Márkos** was built by the Venetians in 1239

and is now used as a venue for concerts and exhibitions. From here, 25 Avgoústou

(25 August Street) leads north to the Venetian harbour. On this street, the elegantly restored 17thcentury Loggia was a meeting place for the island's nobility and now serves as Irákleio's city hall. Beyond the Loggia, in a small square set back from the road, is the refurbished 16th-century church of Agios Títos, dedicated to the island's patron saint. On the other side of 25 Avgoustou, the tiny El Greco Park is named after Crete's most famous painter.

At the northern end of 25 Avgoustou, the old harbour is dominated by the Venetian **fortress**, whose dauntingly massive structure successfully repulsed prolonged assaults by the invading Turks in the 17th century. Named the *Rocca al Mare* (Fort on the Sea) by *Koulés* by the Turks, it was erected by the Venetians between 1523 and 1540. Opposite the fortress are the arcades of the 16thcentury Venetian **Arsenali** where ships were built and repaired.

the Venetians and

West along the waterfront, the Historical Museum traces the history of Crete since early Christian times. Its displays include Byzantine icons and friezes, sculptures, and

archives of the Battle of Crete (*see p251*). Pride of place is given to the only El Greco painting in Crete, *The Landscape of the Gods-Trodden Mount Sinai* (c.1570).

A short walk two blocks southwest of Plateía Venizélou, on

Plateía Agías Aikaterínis, is the 16th-century Venetian church of Agía Aikateríni of Sinai. Once a monastic foundation famous as a centre of art and learning, it now houses the **Museum of Religious Art**, a magnificent collection of

EL GRECO

Domínikos Theotokópoulos (alias El Greco) was born in Crete in 1545 His art was rooted in the Cretan School of Painting an influence that permeates his highly individualistic use of dramatic colour and elongated human forms In Italy, El Greco became a disciple of Titian before moving to Spain. He died in 1614, and his works can to be seen in major collections around the world. Ironically, only one exists in Crete, at Irákleio's Historical Museum



El Greco's The Landscape of the Gods-Trodden Mount Sinai (c. 1570). Historical Museum

Byzantine icons, frescoes and manuscripts. The most significant exhibits are six icons by Michaíl Damaskinós, a 16th-century Cretan artist who learnt his craft here at Agía Aikateríni and taught El Greco. Next door, the 19th-century cathedral of **Agios Minás** towers over the square.

To the east, the street market in 1866 Street leads south to Plateía Kornárou. Here, coffee is served from a charming converted Turkish pump-house, next to which a headless Roman statue graces the



Irákleio's boat-lined harbour, dominated by the vast Venetian fortress

For hotels and restaurants in this region see pp317–20 and pp338–40



Lion of St Mark

detail. fortress





The Bembo drinking fountain, Plateía Kornárou

16th-century Bembo fountain. East, along Avérof, Plateía Eleftherías (Freedom Square) is dominated by a statue of Elefthérios Venizélos (1864-1936), the politician central to Crete's union with Greece. Off the square, the pedestrianized Daidalou is good for shops and restaurants. Just to the north is the Irákleio Archaeological Museum (see pp270-71) and main tourist office. The east side of the square abuts the Venetian ramparts, from which there are good views.

South of the town, beyond the old city walls, the small **Museum of Natural History** deals with the natural environment of the Aegean. Exhibits include fossils, vegetation, and live and stuffed animals.

🖶 Loggia

25 Avgoústou. **Tel** 2810 245245. Mon–Sat. Main public hols.

➡ Historical Museum
 Lysimáchou Kalokairinoú 7. Tel 2810
 283219. ▲ Apr–Nov: Mon–Sat.
 ➡ main public hols. ४४ ८

 Museum of Religious Art Agía Aikateríni of Sinai, Plateía Agías Aikaterínis. *Tel* 2810 288825. Mon–Sat. main public hols. (28)

VISITORS' CHECKLIST

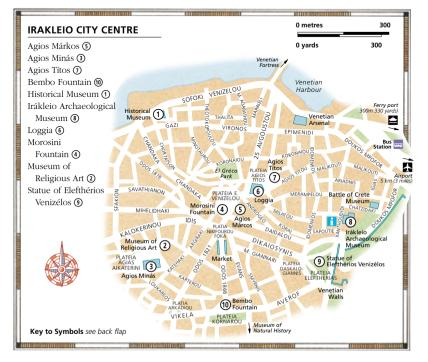
Irákleio. M 116,000. ↓ 5 km (3 miles) E. ○ E of Venetian harbour. ○ Leoforos Papadimitriou (for Réthymno, Chaniá, Agios Nikólaos and lerápetra); Plateia Kóraka (for Mátala). Xanthoudidou 1 (2810 246299, dtkritis@otenet.gr). ○ Sat. Summer Festival: Jul-Sep. Summer Festival: Jul-Sep. W.

Museum of Natural History

Neória. **Tel** 2810 324711. Tue-Sun.

Environs

Travelling west by the main Irákleio–Réthymno road, a turn-off to Anógeia (*see pp262–3*) climbs to the village of **Tylissos**, where the remains of three Minoan villas were found in 1902. West of Irákleio, the road passes above the small resort of **Agia Pelagia**. Further along, the picturesque village of **Fódele** claims to be the birthplace of El Greco. His house lies above the Byzantine church to the northwest.



Irákleio Archaeological Museum Αργαιολογικό Μουσείο Ηρακλείου

The Irakleio Archaeological Museum houses the world's most important collection of Minoan artifacts, giving a unique insight into a highly sophisticated civilization that existed on Crete over 3,000 years ago. On display are exhibits from all over Crete amassed since 1883, including the famous Minoan frescoes from Knosós (*see pp272–5*) and the Phaestos Disc (*see p266*). Finely carved stone vessels, exquisite jewellery, Minoan double axes, and other artifacts make up only part of the museum's vast collection. The museum is closed for renovation until 2008.

Gold Bee Pendant

Found in the Chrysólakkos cemetery at Mália (see p277), this exquisite gold pendant of two bees joined together dates from the 17th century BC.

Ground

★ Bull's Head Rhyton

This 16th-century BC vessel (see p63) was used for the pouring of ritual wines. Found at Knosós, it is carved from steatite, a black stone, with inset rock crystal eyes and a mother-of-pearl snout.

★ Phaestos Disc

Made of clay, the disc was found at the Palace of Phaestos in 1903.

STAR SIGHTS

- ★ The Hall of the Frescoes
- ★ Phaestos Disc
- ★ Bull's Head Rhyton
- ★ Snake Goddesses

Octopus Vase

This fine late Minoan vase from Palaíkastro (see p281) is decorated with images from the sea.

Stairs to first floor

THE MINOAN DOUBLE AXE

The Minoan double axe served both as a common tool used by carpenters, masons and shipbuilders, and as an extremely powerful sacred symbol thought to have been a cult object connected with the Mother Goddess. The famous Labyrinth at Knosós (*see pp272–5*) is believed to have been the "dwelling place of the double axe", the word *labrys* being the ancient Greek name for double axe. Evidence of the importance of the axe for the Minoans is clear from the many vases, *larnakes* (clay coffins), seals, frescoes and pillars that were inscribed or painted with the ceremonial double axe, including the walls of the Palace of Knosós. The ceremonial axe is often depicted between sacred horns or in the hands of a priest. Votive axes (ritual offerings) were highly decorated and made of gold, silver, copper or bronze. A stylized version of the double axe also features in early Linear A and B scripts.



double axe motif

270

★ Snake Goddesses

This bare-breasted female with a snake in either band is the smaller of two faïence figurines though to represent the snake goddess or a priestess performing religious rituals. Both date from around 1600 BC, and were found at Knosós.

VISITORS' CHECKLIST

Corner of Xanthoudidi & Mpofór, Plateia Eleftherías, Irákleio. **Tel** 2810 224630. © closed for renovation until end 2008. Ø o s ground floor only.



First floor

★ The Hall of the Frescoes

The famous Minoan frescoes and other supreme examples of Minoan art can be found in this room. The display includes this elaborately frescoed Agía Triáda sarcophagus, dating from around 1400 BC.



KEY TO FLOORPLAN

Neolithic and early Minoan
Middle Minoan
Middle–late Minoan
Late Minoan
Geometric
The Ring of Minos and the Minoan Gold Rings
Archaic and Greco-Roman
Non-exhibition space

The Hall of the Sarcophagi

contains decorated coffins from various archaeological sites around Crete.

GALLERY GUIDE

Gardens

The ground-floor galleries are arranged chronologically from Neolithic through to Roman times. Gallery 5 contains clay tablets inscribed in Linear A and B. Stairs from gallery 13 lead to the first floor where the Minoan frescoes are exhibited in galleries 14, 15 and 16. Gallery 14, known as the Hall of the Frescoes, bouses a model of the Palace of Knosós.

Entrance

п

The Palace of Knosós @

Ανάκτορο της Κνωσού

Built around 1900 BC, the first palace of Knosós was destroyed by an earthquake in about 1700 BC and was soon completely rebuilt. The restored ruins visible today are almost entirely from this second palace. The focal point of the site is its vast north–south aligned Central Court, off which lie many of the palace's most important areas (*see pp274–5*). The original frescoes are in the Archaeological Museum of Irákleio (*see pp270–71*).

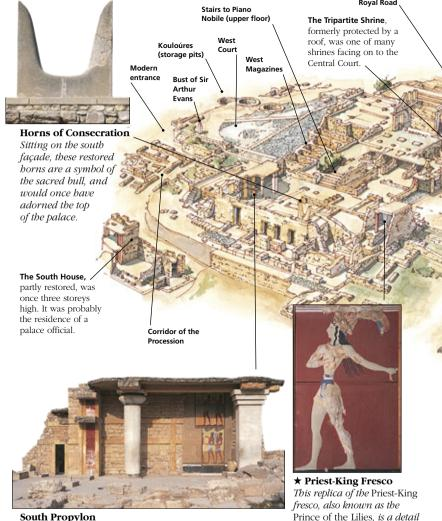


View across the Central Court towards the northeast

To Theatre and Royal Road

from the Procession fresco

and depicts a figure wearing a crown of lilies and feathers.



Entrance to the palace was through this monumental, pillared gateway, decorated with a replica of the Cup-Bearer figure, a detail from the Procession fresco.

For hotels and restaurants in this region see pp317-20 and pp338-40



★ Throne Room

With its adjoining antechamber and lustral basin, the Throne Room is believed to have served as a shrine. The original stone throne, thought to be that of a priestess, is guarded by a restored fresco of griffins, sacred symbols in Minoan times.

North



Charging Bull fresco

l fresco entrance

North Pillar Hall (Customs House)

> **The magazines of the giant pithoi** contain jars dating from the First Palace period (c.1800 BC).

Hall of the Royal Guard

VISITORS' CHECKLIST

5 km (3 miles) S of Irákleio, Irákleio. **Tel** 2810 231940. ■ May–Oct: 8am–7pm daily; Nov–Apr: 8am–6pm daily. 1 Jan, 25 Mar, Good Fri am, Easter Sun, 1 May, 25, 26 Dec. © ■



★ Giant Pithoi Over 100 giant pithoi (storage jars) were uneartbed at Knosós. The jars were used to store palace supplies.

King's Megaron (Hall of the Double Axes)

Central Court

Grand Staircase

STAR SIGHTS

- ★ Priest-King Fresco
- ★ Throne Room
- ★ Giant Pithoi
- ★ Royal Apartments

Queen's Megaron

→★ Royal Apartments

These rooms include the King's Megaron, also known as the Hall of the Double Axes; the Queen's Megaron, which is decorated with a copy of the famous dolphin fresco and has an en suite bathroom; and the Grand Staircase.



Exploring the Palace of Knosós

Unlike other Minoan sites, the Palace of Knosós was imaginatively restored by Sir Arthur Evans between 1900 and 1929. While his interpretations are the subject of academic controversy, his reconstructions of the second palace do give the visitor an impression of life in Minoan Crete that cannot so easily be gained from the other palaces on the island.

AROUND THE SOUTH PROPYLON

The palace complex is entered via the **West Court**, the original ceremonial entrance now marked by a bust of Sir Arthur Evans. To the left are three circular pits known as *kouloúres*, which probably served as granaries. Ahead, along the length of the west façade, are the **West Magazines**.

These contained numerous large storage jars (*pithoi*), and, along with the granaries, give an impression of how important the control of resources and storage was as a basis for the power of the palace.

At the far right-hand corner of the West Court the west entrance leads to the **Corridor of the Procession**. Now cut short by erosion of the hillside, the corridor's frescoes, depicting a series of gift-bearers, seem to reflect the ceremony that accompanied state and religious events at the palace. This is further revealed in the frescoes of the **South Propylon**, to which one branch of the corridor led. From the South Propylon, steps lead up to the reconstructed **Piano Nobile**, the name given by Sir Arthur Evans to the probable location of the grand state apartments and reception halls. Stone vases found in this part of the palace were used for ritual purposes and indicate the centrality of religion to palace life. The close link between secular

and sacred power is

also reinforced by the **Throne Room**, where ritual bathing in a lustral basin (sunken bath) is thought to have taken place. Steps lead from the Throne Room to the

Shield motif, Knosós

once paved **Central Court**. Now open to the elements, this would have once been flanked by high buildings on all four sides.

THE ROYAL APARTMENTS

On the east side of the Central Court lie rooms of such size and elegance that they have been identified as the Royal Apartments. The apartments are built into the side of the hill and accessed by the **Grand Staircase**, one of the most impressive surviving architectural features of the





For hotels and restaurants in this region see pp317–20 and pp338–40



Restored clay bath tub adjacent to the Queen's Megaron

palace. The flights of gypsum stairs descend to a colonnaded courtyard, providing a source of light to the lower storeys. These light-wells were a typical feature of Minoan architecture.

A drainage system was provided for the toilet beside the Queen's Megaron, which enjoyed the luxury of an en suite bathroom complete with clay bathtub. Corridors and rooms alike in this area were decorated with frescoes of floral and animal motifs. The walls of the Hall of the Roval Guard, a heavily guarded landing leading to the Royal Apartments, were decorated with a shield motif. The King's Megaron, also known as the Hall of the Double Axes, takes its name from the fine double-axe symbols incised into its stone walls. The largest of the rooms in the Royal Apartments, the King's Megaron could be divided by multiple doors, giving it great flexibility of space. Remains of what may have been a plaster throne were found here, suggesting that the room was also used for some state functions.

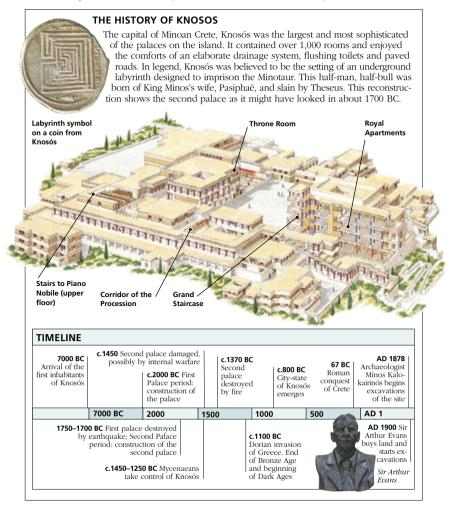
NORTH AND WEST OF THE CENTRAL COURT


The north entrance of the Central Court was adorned with remarkable figurative decoration. Today, a replica of the *Charging Bull* fresco can be seen on site. The north entrance leads to the North Pillar Hall named as the Customs House by Sir Arthur Evans who believed merchandise was inspected here. The hall is an addition of the Second Palace period (c.1700 BC). Immediately to the west is a room with restored steps leading into a pool, known as the North Lustral Basin Traces of burning and finds of oil jars suggest that those coming to the palace were purified and annointed here before entering. Further west is the Theatre. a stepped court whose position at the end of the Royal Road suggests that rituals connected with the reception of visitors



The stepped court of the theatre

may have occurred here. The **Royal Road**, which leads away from the Palace to the Minoan town of Knosós, was lined with houses. Just off the Royal Road lies the so-called Little Palace. This building has been excavated, but is not open to the public. It is architecturally very similar to the main palace and was destroyed at the same time.





The modern seafront of Chersónisos, the busiest of Crete's package-holiday resorts

Archánes @ Αργάνες

Irákleio. 🔼 4,000. 🚃 🚹 2810 246296 (Irákleio office).

A way from Crete's coastal holiday resorts, Archánes is a down-to-earth farming centre, where olive groves and small vinevards chequer the rolling landscape. Lying at the foot of the sacred Mount Gioúchtas (burial place of Zeus according to local tradition). Archánes was a thriving and important settlement in Minoan times.

In 1964, the remains of a Minoan palace were found in the town of Tourkogeitoniá. A short walk out of town, on Fourní hill to the north, lies an extensive Minoan cemeterv. Among the treasures unearthed here was the tomb of a princess with mirror and gold diadem in place, as well as exquisitely engraved signet rings. Some of these are now on display at the Archaeological Museum of Archánes.

HT Minoan cemetery

Fourní hill. 🔽 Mon, Wed–Sun. main public hols.

a Archaeological Museum Kalochristianáki. 🗋 Mon. Wed-Sun. 🖱 main public hols. 👢

Fnvirons

On the north slope of Mount Gioúchtas is the site of a Minoan sanctuary at Anemospiliá. Excavations unearthed a shocking scene of human sacrifice here, seemingly interrupted by Hard Rock an earthquake around 1700 BC which killed all four participants. Though little remains to be seen today, sensational views of Mount Idi (see p262) can be enioved from the sanctuary.

The Kazantzákis Museum at Myrtiá displays memorabilia of the author of Zorba the Greek.

🔊 Kazantzákis Museum Myrtiá, 14 km (9 miles) E of Archánes, Tel 2810 742451. Mar-Oct: daily; Nov-Feb: Sun. main public hols. 🐼

NIKOS KAZANTZAKIS

From the village of Myrtiá, Níkos Kazantzákis (1883-1957) was Crete's greatest writer. Dedicated to the Cretan struggle for freedom from Turkish rule, he wrote poems, philosophical essays, plays and novels including Zorba the Greek and



The Last Temptation of Christ (both made into films). Excommunicated by the Orthodox church, the epitaph on his grave in Irákleio consists of his own words: "I hope for nothing. I fear nothing. I am free."

Poster of the 1960s film version of Zorba the Greek

Chersónisos @ Χερσόνησος

Irákleio. 🔼 4,050. 🚃 🚹 28970 22764. 🔜 Chersónisos.

A flourishing and busy port from Classical to early Byzantine times, Chersónisos (strictly Liménas Chersonisou) is today the centre of the package-holiday business. Amid the plethora of tavernas.

souvenir shops and discos the harbour still retains faint intimations of the old Chersónisos. Along the waterfront a pyramid-shaped Roman fountain with fish mosaics dates from Café sign at the 2nd-3rd century

Hard Rock Chersónisos AD. Some remains of

CRETE

the Roman harbour. now mostly submerged, can also be seen here. Traditional Cretan life is recreated at the Cretan Open-Air Museum or "Lychnostátis", where exhibits include a windmill, a stone house and a gallery. The Museum of Rural Life. housed in a 19th-century olive oil mill, displays a range of traditional farming tools used before the introduction of modern technology. To cool off, the Aqua Splash Water Park is a playground of pools, water-

slides and waterfalls.

👔 Cretan Open-Air Museum Lychnostátis. Tel 28970 23660. Apr–Oct: Mon–Fri & Sun. main public hols. 🚳 占

B Museum of Rural Life Piskopianá. Tel 28970 23303. 🔵 Apr– Oct: daily. 🚳 と

Aqua Splash Water Park km (3 miles) S of National Highway. Tel 28970 24950. May–Oct: daily. 💋 と

For hotels and restaurants in this region see pp317-20 and pp338-40

Mália 🕹 Μάλια

36 km (22 miles) E of Irákleio. 2,700.
5 talída 3 km (2 miles) NW.

The Mália of package-holiday fame bustles noisily with sunseekers hellbent on enjoying the crowded beaches by day and the cacophony of competing discos by night.

In marked contrast, the less visited Minoan **Palace of Mália** lies in quiet ruins along the coastal plain to the east. The first palace was built in 1900 BC but, like all the other major palaces, it suffered destruction in 1700 BC and again in 1450



BC (see p275). The site incorporates many features characteristic of other Minoan palaces – the great central court with its sacrificial altar, royal apartments, lustral basins (water pools) and light-wells (court-

vards). In a small

sanctuary in the

Giant *pithos* at the Palace of Mália

west wing of the palace, the Minoan religious symbol of the double axe (*labrys*) can be seen inscribed on twin pillars.

Beyond the palace, remains thought to be of a town are currently under excavation while further north lies the burial site of **Chrysólakkos** (pit of gold). Important treasures were recovered here, including the famous gold bee pendant displayed in the Irákleio Archaeological Museum (*see pp270–71*).



The chequered landscape of the agricultural plateau of Lasíthi

Palace of Mália

3 km (2 miles) E of Mália. **Tel** 28970 31597.
Tue–Sun; Jul–Oct: daily. 28 Oct, main public hols.
K


Environs

The fast developing village of Sisi is situated 6.5 km (4 miles) east of Mália. Continuing eastwards, stunning views mark the descent to Mílatos. From here a well-signposted trail leads to the Mílatos Cave where a shrine and glass-fronted casket of bones are a memorial to those massacred here by the Turks in 1823 during the Greek War of Independence.

Lasíthi Plateau **3** Ώροπέδιο Λασιθίου

Díkti mountains, Irákleio. 🚃 to Tzermiádo.

High up in the formidable Díkti mountains, the bowlshaped plain of Lasíthi was for centuries shut off from the outside world. A row of stone



A small shrine in the multichambered Mílatos Cave

windmills at the Séli Ampélou Pass marks the main entry to the plateau, a flat agricultural area lying 800 m (2,600 ft) above sea level and encircled by mountains. Fruit, potatoes, and cereals are the main crops here, thanks to the fertile alluvial soil washed down from the mountains. A few clothsailed windmills are still used today to pump irrigation water.

Along the perimeter of the plain are several villages, the largest of which is **Tzermiádo** with good tourist facilities. A path from Tzermiádo to the Trápeza Cave (also known as Króneion Cave) is signposted from the village centre. At the west end of the village a rough road (just over an hour's walk) leads up to the archaeological site of Karfí, the last retreat of Minoan civilization. On the southern edge of the plain. the village of Agios Geórgios has a small Folk Museum set in two old village houses and displaying a collection of embroidery, paintings and Kazantzákis memorabilia.

The highlight of a visit to Lasíthi is the climb to the **Diktian Cave** at Psychró, birthplace of Zeus (*see p262*). A wealth of artifacts have been unearthed here including votive offerings, double axes and bronze statuettes, now in the Irákleio Archaeological Museum (*see pp270–71*).

Folk Museum

Agios Geórgios. 💽 Mar–Oct: daily. 🖉 हि

Diktian Cave
 Psychró. Tel 28440 31316. daily.
 27 Sep, 28 Oct, public hols. daily.



The fortified islet of Spinalónga off the coast of Eloúnta

Eloúnta 🛛

Lasíthi. 👫 1,500. 🚃 👔 28410 42464. 🚔 Tue. 😭 Eloúnta.

Once the site of the ancient city-state of Oloús, the town of Eloúnta was developed by the Venetians in 1579 as a fortified port. Today, the town is a well-established holiday resort idyllically situated on the Mirabéllou Bay. The town is blessed with attractive sandy coves and offers a good range of accommodation.

East of the village an isthmus joins the mainland to the long strip of land forming the Spinalónga peninsula. Here, remains of the Greco-Roman city-state of Oloús. with its temples of Zeus and Artemis. can be discerned just below the water's surface. To the north of the peninsula is the small island of Spinalónga where a forbidding 16thcentury Venetian fortress now stands deserted. Having withstood assault from the Turks for many years, its last function was as a leper colony until the mid-1950s. Today, boats regularly ferry tourists to the island from Eloúnta and elsewhere.

Environs

The small hamlet of **Pláka**, 5 km (3 miles) north of Eloúnta, makes for a pleasant retreat from the bustle of Eloúnta. Dine on fresh fish at the waterfront, where boat trips are available to Spinalónga island.



Skull and wreath, Archaeological Museum, Agios Nikólaos

Agios Nikólaos 🕹 Αγιος Νικόλαος

Lasíthi. 🚮 10,000. 🔛 📼 Koundoúrou 21 (28410 22357). Wed. 😭 Almyrós 2 km (1.5 miles) E; Chavánia 3 km (2 miles) W.

One of the most delightful holiday centres in Crete, Agios Nikólaos boasts a superb setting on the Mirabéllou Bay. In Hellenistic times, according to inscriptions dating back to 193 BC, this was one of two flourishing cities called Lató: Lató pros Kamára (towards the arch) and Lató Etéra (Other Lato). Having declined in importance under Venetian rule, it was not until the 19th century that modern Agios Nikólaos began to develop.

Now a thriving resort, its centre is the harbour and, with a depth of 64 m (210 ft), the Almyrí Lake or Voulisméni. Overlooking the lake, the **Folk Museum** houses a colourful display of traditional Cretan crafts and domestic items. Just north of town, in the grounds of the Mínos Palace Hotel, is the tiny 10th–11th-century church of **Agios Nikólaos** after which the town is named.

Close to several important Minoan sites, the Archaeological Museum at Agios Nikólaos possesses a treasuretrove of artifacts from Lasíthi Province Pieces housed here include carved stone vases. gold jewellery from the Minoan site of Móchlos near Gourniá and pottery, including the drinking vessel known as the Goddess of Mýrtos. One unique exhibit is the skull of a man thought to be an athlete, complete with a wreath made of gold laurel leaves and a silver coin for his fare across the mythical River Styx.

In summer, boat trips run to Spinalónga island and Agioi Pántes, an island refuge for the Cretan wild goat, the *kri-kri (see p254)*.

🗃 Folk Museum

Koúndourou 23. **Tel** 28410 25093. May–Oct: Sun–Fri. main public hols. 🚳 🛃

Archaeological Museum
 Palaiológou 68. Tel 28410 24943.
 Tue–Sun. main public hols.



The attractive inner harbour of Agios Nikólaos, with Lake Voulisméni in the foreground

For hotels and restaurants in this region see pp317–20 and pp338–40



Section of the *Paradise* fresco at Panagía Kerá in Kritsá

Kritsá Ø Κριτσά

Lasíthi. 🚮 2,500. 📼 🖨 Mon. T Ammoudára 11 km (7 miles) E; Istro 15 km (9 miles) SE.

Set at the foot of the Lasíthi mountains. Kritsá is a small village known throughout Crete for its famous Byzantine church. Also a popular centre for Cretan crafts its main street is awash with lace, elaborately woven rugs and embroidered tablecloths during the summer months. From the cafés and tavernas along the main street, fine views of the valley leading down to the coast can be enjoyed. By November, Kritsá reverts back to life as a workaday Greek village.

East of Kritsá, situated just off the road among olive groves, the hallowed 13thcentury church of **Panagia Kerá** contains some of the finest frescoes in Crete, dating from the 13th to mid-14th century. The building is tripleaisled with the central aisle being the oldest. Beautiful representations of the life of Christ and the Virgin Mary cover the interior.

Environs

North of Kritsá lie the ruins of a fortified city founded by the Dorians in the 7th century BC. Lató Etéra flourished until Classical times when its fortunes declined under Roman rule: it was superseded by the

more easily reached port of Lató pros Kamára (today's Agios Nikólaos) Sitting perched on a saddle between two peaks the site offers fine views of the Mirabéllou Bay A paved road. with workshops and houses clustered on the right climbs up to a central agora, or marketplace, with a cistern to collect

rainwater and a shrine. On the north side

shifte. On the form sid of the agora, a staircase flanked by two towers leads to the place where the city's archives would once have been stored. To the south of the agora a temple and a theatre can be seen.

Λ Lató

4 km (2 miles) N of Kritsá. Tue–Sun. main public hols.



Lace shop on Kritsá's main street

Ierápetra 🛛 Ιεράπετρα

Lasíthi. 🔼 15,000. 🚃 🚹 Adrianoú (28420 22246). 🎮 Sat. 😭 Agiá Fotiá 17 km (11 miles) E; Makrys Gialós 30 km (19 miles) F. Situated on the southeast coast of Crete. Ierápetra boasts of its position as the most southerly city in Europe. A settlement since pre-Minoan times, trade and cultural connections with North Africa and the Middle East were an important basis of the city's existence. Sir Arthur Evans (see p274) declared it the "crossroads of Minoan and Achaian civilizations". Once a flourishing city with villas,

temples, amphitheatres, and imposing buildings, the town today has an air of decline. Gone are all signs of its ancient history, thanks partly to past pillage and, more recently, to modern "development".

The entrance to the old harbour is guarded by an early 13th-century Venetian **fortress**. West of the fortress is the attractive Turkish quarter where a restored **mosque** and elegant Ottoman fountain can be seen. Also in this area, on Kougioumtzáki, is the 14thcentury church of **Aféntis Christós** and, off Samouíl, **Napoleon's House**, where he is said to have spent a night en route to Egypt in 1798. Today it is not open to the public.

The small **Archaeological Museum** in the centre of town displays a collection of local artifacts that managed to survive marauders and various archaeological predators. The exhibits date from Minoan to Roman times and include *larnakes* (burial caskets), *pithoi* (storage jars), statues, bronze axes and stone carvings.

An almost unbroken line of sandy beaches stretches eastwards from Ierápetra, overlooked by the inevitable plethora of hotels and restaurants. From Ierápetra's harbour, a daily boat service runs to the idyllic white sands and cedar forests of the uninhabited **Chrysi** island.

N Fortress

Old port. Old aily. main public hols.

Adrianoú Koustoúla. Tel 28420 28721. Tue–Sun. main public hols.



Mosque and Ottoman fountain in Ierápetra's old Turkish quarter



Gourniá archaeological site

Gourniá 🗿 Γουρνιά

The Minoan site of Gourniá stands on a low hill overlooking the tranquil Mirabéllou Bay. Excavated by the American archaeologist Harriet Boyd-Hawes between 1901 and 1904. Gourniá is the bestpreserved Minoan town in Crete. A mini-palace (one-tenth the size of Knosós) marks its centre. surrounded by a labyrinth of narrow, stepped streets and one-room dwellings. The site was inhabited as early as the 3rd millennium BC, though what remains dates from the Second Palace period, around 1700 BC (see p275). A fire, caused by seismic activity in around 1450 BC, destroyed the settlement at Gourniá.

Environs

Along the National Highway, 2 km (1.5 miles) west of Gourniá, an old concrete road turns left up a spectacular 6-km (4-mile) climb to **Moní Faneroménis.** Here, the 15th-century chapel of the **Panagía** has been built into a deep cave and is the repository for sacred (and some say miraculous) icons.

East along the National Highway, a left turning from Sfåka leads down to the delightful fishing village of **Móchlos**. The small island of Móchlos, once joined to the mainland by a narrow isthmus, is the site of a Minoan settlement and cemetery.

Siteía 🛛

Σητεία

Lasíthi. 🔼 7,500. 🔀 🚞 📾 🎒 Tue. 😭 Siteía.

Snaking its way through the mountains between Gourniá and Siteía, the National Highway traverses some of the most magnificent scenery in Crete. Towards Siteía, the landscape gives way to barren hills and vineyards.

Although there is evidence of a large Greco-Roman city in the region, modern Siteía dates from the 4th century AD. It flourished under Byzantine and early Venetian rule but its fortunes took a downturn in the 16th century as a result of earthquakes and pirate attacks. When rebuilding took place in the 1870s Siteía began to prosper once again.

Today, the production of wine and olive oil is important to the town's economy and the mid-August Sultana Festival celebrates its success as a sultana exporter.

At the centre of Siteía's old quarter lies a picturesque


harbour, with tavernas and cafés clustering around its edges. Above the north end of the harbour the restored Venetian **fort** (now used as an open-air theatre) is all that remains of the once extensive fortifications of the town. Occupying a renovated old house near the harbourfront, the **Folk Museum** displays an interesting collection of local costumes and weaving.

On the southern outskirts of town, the **Archaeological Museum** displays artifacts from the Siteía district. Exhibits range from Neolithic to Roman times and include an exquisite Minoan ivory statuette known as the *Palaíkastro Koúros*. There are pottery finds from all over the region including a large collection of material from Zákros Palace.

👔 Folk Museum

Kapetán Sífi 33. **Tel** 28430 22861. May–Sep: Mon–Fri. main public hols. **M** ground floor.

Archaeological Museum
 Piskokefálou 3. *Tel* 28430 23917.
 Tue–Sun.
 Tue–Sun.
 main public hols.



Siteía's old quarter on the hillside overlooking the tree-lined harbour

Moní Toploú 🕹 Μονή Τοπλού

16 km (10 miles) W of Siteía, Lasíthi. *Tel* 28430 61226. et to Váï. Site & Museum (daily.) Itanos 7.5 km (4.5 miles) NE.

Founded in the 14th century. Moní Toploú is now one of the wealthiest and most influential monasteries in Crete The present buildings date from Venetian times, when the monastery was fortified against pirate attacks. The Turkish name "Toplou" refers to the cannon installed here. During World War II. Resistance radio broadcasts were transmitted from the monastery, an act for which Abbot Siligknákis was executed by German forces near Chaniá

Three levels of cells overlook the inner courtyard, where a small 14th-century church contains frescoes and icons. The most famous of these

is the *Lord*, *Thou Art Great* icon, completed in 1770 by the artist Ioánnis Kornáros. On the façade of the church, an inscription records the *Arbitration*

of Magnesia in 132 BC. This was an order that settled a

dispute between the rival citystates of Ierapytna (today's Ierápetra) and Itanos, over the control of the Temple of Zeus Diktaios at Palaikastro. The inscription stone was used originally as a tombstone. The monastery's small museum houses etchings and 15th- to 18th-century icons.

Váï Beach 🕹 Παραλία Βάι

28 km (17 miles) NE of Siteía, Lasíthi.

The exotic Váï Beach is a tropical paradise of dense palm trees known to have existed in Classical times and reputedly unique in Europe. This inviting sandy cove is tremendously popular with



Zákros archaeological site, situated behind the hamlet of Káto Zákros

holiday-makers. Although thoroughly commercialized, with overpriced tavernas and the constant arrival of tour buses, great care is taken to protect the palm trees.

Environs

Lord, Thou Art Great icon by Ioánnis Kornáros.

> . Moní Toploú

In the desolate landscape 2 km (1 mile) north of Váï, the ruins of the ancient city-state of

Itanos stand on a hill between two sandy coves. Minoan, Greco-Roman and Byzantine remains have been excavated

(the scant traces of which can be seen today), including a

Byzantine basilica and the ruins of some Classical temples.

The agricultural town of Palaíkastro, 10 km (6 miles) south of Väï, is the centre of an expanding olive business. At the south end of Chióna beach, 2 km (1 mile) to the east, the Minoan site of Palaíkastro is presently under excavation.

Zákros Σάκρος

Káto Zákros, Lasíthi. **Tel** 28430 93338. Diagonal Constanting Co

In 1961, Cretan archaeologist Nikólaos Pláton discovered the unplundered Minoan palace of Zákros. The fourth largest of the palaces, it was built around 1700 BC and destroyed in the island-wide disaster of 1450 BC. Its ideal location made it a centre of trade with the Middle East.

The two-storied palace was arranged around a central courtvard, the east side of which contained the royal apartments. Remains of a colonnaded cistern hall can still be seen, and a stone-lined well in which some perfectly preserved 3.000-year-old olives were found in 1964. The main hall, workshops and storerooms are in the west wing. Finds from the palace include an exquisite rock crystal jug and numerous vases, now in the Irákleio Archaeological Museum (see p270-71).



Váï Beach with its calm waters and native palms



A SHORT STAY IN ATHENS

vast, sprawling metropolis surrounded by rocky mountains, Athens covers 457 sq km (176 sq miles) and has a population of four million people. The city prides itself on being home to the 2,500-year-old temple of Athena – the Parthenon – as well as some superb museums. A stopover in Athens en route to the islands offers the ideal opportunity to visit the best sights in the city.

The birthplace of European civilization, Athens has been inhabited for 7,000 years, since the Neolithic era. Ancient Athens reached its high point in the 5th century BC, when Perikles commissioned many fine new buildings, including some of the temples on the Acropolis. Other relics from the Classical period can be seen in the Ancient Agora, a complex of public buildings dominated

by the reconstructed Stoa of Attalos, a long, covered colonnade.

There is little architectural evidence of the city's more recent history of occupation. With the exception of some fine Byzantine churches, particularly those in historic Pláka, one of the oldest areas of Athens, nothing of importance has survived from the years of Frankish, Venetian and Ottoman rule. In 1834, inspired by the Classical buildings of the Acropolis, King Otto declared Athens the new capital of Greece, and his Greek, German and Danish townplanners and architects created a modern city of Neo-Classical municipal buildings, wide boulevards and elegant squares around the ancient "Sacred Rock".

Evzone in Plateia Syntágmatos Ilos, of Art includes well-known works by both Greek and European artists.

> The nightlife in Athens is excellent, with tavernas, clubs and bars open until the early hours. Open-air cinemas and theatres, such as the Theatre of Herodes Atticus at the foot of the Acropolis, are popular in summer. There is music for every taste, from traditional Greek to pop, jazz and classical concerts. Shopping ranges from the flea market and antique and brica-brac shops in Monastiráki, to designer boutiques in Kolonáki. Pedestrianization of the city centre makes Athens a pleasant place to explore on foot.



View of the Acropolis from Filopáppos Hill

 $[\]lhd$ Lykavittós Hill rising above the spread of concrete apartment blocks and Byzantine churches, in Athens

WRATOROS

'n

9

RAVIEIO

Exploring Athens

Even with only an afternoon to spend in Athens, it is possible to visit a few of the main sights. The Acropolis is the most popular attraction, along with the Ancient Agora. The National Archaeological Museum houses many finds from these sites in its fine collection of ancient Greek art. The renovated

STOURNARA Benáki Museum houses a glittering array of jewellery, costumes and ceramics from SOLOMOU Greece and the Middle East, as well as many KAPODISTRIOU temporary exhibitions. Shopping provides an alternative to sightseeing, from the bric-a-brac in Pláka to the designer stores in Kolonáki. NZEROU For information on getting around Athens, see pp292-5. ADCT. The Central Market 🖂 🕅 Omónoia Ì. has a fine array of foods, herbs O M 0 SNOUS and spices. LYKOURGOU O EVPOLIDOS 0 0 V Р 2 ~ Z Avvssinías in Monastiráki SOFOKLEOUS à Ī οP (see p286) INou 0 2 0 ARMODIO EVRIPIDOU u, SOFOKLEOUS University of Athens FETHER Courter PO C KORAL c Market ŝ 0 ο٥ 7 EVRIPIDOU AGIOI THEODOROI Panepistimio 1 NG 00 ĸ City of Atbens Museu P National П KO RONIMUSE OKO ERMOU 🚱 🚔 ATHINAIDOS Monastiráki M PERIKLEOUS ERMO 6 Kabnikaréa Tor ERMOU RA K Ρ 4 DEV. ONOS П OL APOSTOLOU NIKIS RIOTHEIS VOGU -Nil 6 DIONYSIOU 7 Hadrian's AREOPAGITOU Arch Mitrópoli is Figure from Temple of Olympian Zeus the Museum of Athens' cathedral. It towers over the 250 0 metres Cycladic Art tiny Byzantine Panagía Gorgoepíkoös (see p291) (or Little Cathedral) next to it. 0 yards 250 DIAKOU 4

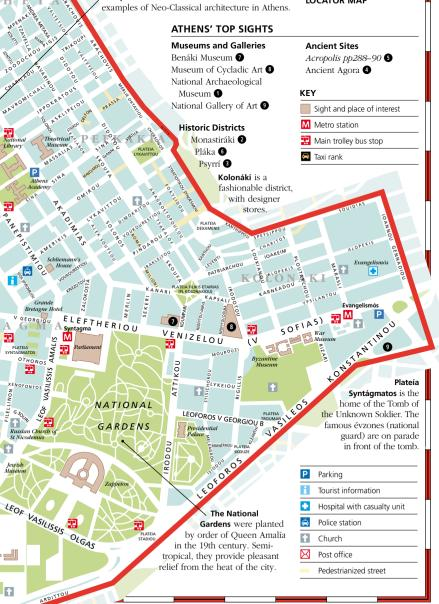
Panepistimíou is lined with some of the best

TOSIT RIDONOS

.....



LOCATOR MAP





Patissíon 44, Exárcheia. **Tel** 210 821 7717. M Omónoia, Viktória. 10:30am–5pm Mon, 8:30am–3pm Tue–Sun. M Di M M

When it was opened in 1891 this museum brought together a collection that had previously been stored all over the city. New wings were added in 1939. but during World War II this priceless collection was dispersed and buried underground to protect it from any possible damage. The museum reopened in 1946. but it has taken another 50 vears of renovation and reorganization to finally do justice to its formidable collection. With its comprehensive assembly of pottery. sculpture and jewellery. it definitely deserves ranking as one of the finest museums in the world. It is a good idea to plan ahead and be selective when visiting the museum and not attempt to cover everything in one visit.

The museum's exhibits can be divided into five main collections: Neolithic and Cycladic, Mycenaean, Geometric and Archaic, Classical sculpture, Roman and Hellenistic sculpture and the pottery collections. There are also other smaller collections that are well worth seeing. These include the stunning Eléni Stathátou jewellery collection and the recently opened Egyptian rooms.

High points of the museum include the unique finds from the grave circle at Mycenae, in particular the gold *Mask of Agamemnon*. Also not to be missed are the Archaic *koûroi* statues and the unrivalled collection of Classical and Hellenistic statues. Two of the most important and finest of the bronzes are the *Horse with the Little*



Shoppers browsing in Athens' lively Monastiráki market

Jockey and the *Poseidon*. Also housed here is one of the world's largest collections of ancient ceramics comprising elegant figure vases from the 6th and 5th centuries BC *(see pp62–3)* and some Geometric funerary vases that date back to 1000 BC. The collection is currently closed due to earthquake damage.

The Mask of Agamemnon in the National Archaeological Museum

Monastiráki 2 Μοναστηράκι

Monastiráki. Market 🔘 daily.

This area, named after the little monastery church in Plateía Monastirakíou, is synonymous with Athens' famous fleamarket. Located next to the Ancient Agora, it is bounded by Sari in the west and Aiólou in the east. The streets of Pandrósou, Ifaístou and Areos leading off Plateía Monastirakíou are full of shops, selling a range of goods from antiques, leather and silver to tourist trinkets.

The heart of the flea market is in Plateía Avyssinías, west of Plateía Monastirakíou, where every morning junk dealers arrive with pieces of furniture and various odds and ends. During the week and on Sunday mornings the shops and stalls are filled with antiques, second-hand books, rugs, leatherware, taverna chairs, army surplus gear and tools.

The market flourishes particularly along Adrianoú and in Plateía Agíou Filíppou. There are always numerous bargains to be had. Items particularly worth investing in include some of the colourful woven and embroidered cloths and

an abundance of good silver jewellery.

Psyrrí ③ Ψυρρί

M Monastiráki.

For a taste of Athens as it was through most of its modern history, wander the warren of streets comprising the Psyrrí district. Bordered by the Central Market, Athinas and Ermou Streets, this neighbourhood is becoming the city's trendiest area. Many of the handsome Neo-Classical buildings have been renovated for art galleries and restaurants while theatres, wine bars and boutiques pop up daily. Tiny stores specialize in unique, handmade items like copper kitchenware, belt buckles, wickerwork and icons. At night the district's transformed. commercial buzz is replaced by the gentle pleasures of cafés, restaurants and wine bars. The food here is some of the most interesting in the city and prices are reasonable. This is very much an Athenian part of town.

Ancient Agora

The American School of Archaeology commenced excavations of the Ancient Agora in the 1930s, and since then a complex array of public buildings and temples has been revealed. The democratically governed Agora was the political and religious heart of Ancient Athens. Also the centre of commercial and daily life, it abounded with schools and elegant stoas filled with shops. The state prison was here as was the mint which was used to make the city's coins inscribed with the famous owl symbol. Even the remains of an olive oil mill have been found here.

The main building standing today is the impressive twostorey stoa of Attalos. This was rebuilt between 1953 and 1956 on the original foundations and using ancient building materials. Founded by King Attalos of Pergamon (ruled 159-138 BC), it dominated the eastern quarter of the Agora until it was destroyed in AD 267. It is used today as a museum, exhibiting the finds from the Agora. These include legal finds, such as a klepsydra (a water clock that was used for timing plaintiffs' speeches),



The rooftop of the church of Agios Nikólaos Ragavás, Pláka

bronze ballots and items from everyday life such as some terracotta toys and leather sandals. The bestpreserved ruins on the site are the Odeion of Agrippa, a covered theatre, and the Hephaisteion, a temple to Hephaistos, which is also known as the Theseion.


Acropolis 6

See pp288–9.

Pláka 6 Πλάκα

Monastiráki. 📰 1, 2, 4, 5, 9, 10, 11, 12, 15, 18.

The area of Pláka is the historic heart of Athens. Even though only a few buildings date back further than the Ottoman period, it remains the oldest continuously inhabited area in the city.



The façade of the Hephaisteion in the Ancient Agora

One probable explanation of its name comes from the word used by Albanian soldiers in the service of the Turks who settled here in the 16th century - pliaka (old) was how they used to describe the area. Despite the constant swarm of tourists and Athenians, who come to eat in old-fashioned tavernas or browse in the antique and icon shops. Pláka still retains the atmosphere of a traditional neighbourhood The only choregic monument still intact in Athens is the Lysikrates Monument in

Plateía Lysikrátous. Built to commemorate the victors at the annual choral Detail from a terracotta roof, Pláka

the annual choral and dramatic festival at the Theatre of Dionysos, these monuments take their name from the sponsor *(choregos)* of the winning team.

Many churches are worth a visit: the 11th-century **Agios Nikólaos Ragavás** has ancient columns built into the walls.

The **Tower of the Winds**, in the far west of Pláka, lies in the grounds of the Roman Agora. It was built by the Syrian astronomer Andronikos Kyrrestes around 100 BC as a weather vane and waterclock. On each of its marble sides one of the eight mythological winds is depicted.

↑ Tower of the Winds Plateía Aéridon. Tel 210 324 5220.
↑ daily. main public hols. An olive tree now

grows where Athena

first planted her tree

in a competition

against Poseidon.

Acropolis **9** Ακρόπολη

In the mid-5th century BC, Perikles persuaded the Athenians to begin a grand programme of new building work in Athens that has come to represent the political and cultural achievements of Greece. The work transformed the Acropolis with three contrasting temples and a monumental gateway. The Theatre of Dionysos on the south slope was developed further in the 4th century BC, and the Theatre of Herodes Atticus was added in the 2nd century AD.



The Acropolis with the Temple of Olympian Zeus in the foreground



★ Porch of the _ Caryatids

These statues of women were used in place of columns on the south porch of the Erechtheion. The originals, four of which can be seen in the Acropolis Museum, have been replaced by casts.

The Propylaia was built in 437–432 BC to form a new entrance to the Acropolis.



★ Temple of Athena Nike This temple to Athena of Victory is on the west side of the Propylaia. It was built in 427–424 BC.

STAR SIGHTS

- ★ Parthenon
- ★ Porch of the Caryatids
- ★ Temple of Athena Nike

The Belué Gate was the first entrance to the Acropolis.

Pathway to Acropolis from ticket office

Theatre of Herodes Atticus

Also known as the Odeion of Herodes Atticus, this superb theatre was originally built in AD 161. It was restored in 1955 and is used today for outdoor concerts.





★ Parthenon

Although few sculptures are left on this famous temple to Athena, some can still be admired, such as this one from the east pediment (see p. 290).

> Acropolis Museum (b290)

VISITORS' CHECKLIST

Dionysiou Areopagitou (main entrance), Pláka. Map 6 D2. Site *Tel* 210 321 0219. Museum *Tel* 210 323 6665. M Acropolis. 230, 231. Site & Museum Apr-Oct: 8am-6:30pm daily. Nov-Mar: 8am-2:30pm daily. 1 Jan, 25 Mar, Easter Sun, 1 May, 25, 26 Dec.

www.culture.gr

Two Corinthian columns are the remains of *choregic* monuments erected by sponsors of successful dramatic performances.

Panagía Spiliótissa is a chapel cut into the Acropolis rock itself.

Shrine of Asklepios

Stoa of Eumenes


The Acropolis rock

was an easily defended site. It has been in use for nearly 5,000 years.



Theatre of Dionysos

This figure of the comic satyr, Silenus, can be seen here. The theatre visible today was built by Lykourgos in 333–330 BC.



Exploring the Acropolis

Once through the Propylaia, the grand entrance to the site, the Parthenon exerts an overwhelming fascination. The other fine temples on "the Rock" include the Erechtheion and the Temple of Athena Nike. Since 1975, access to all the temple precincts has been banned. However, it is a miracle that anything remains at all. The ravages of war, the removal of treasures and pollution have all taken their irrevocable toll on the Acropolis.



A section from the north frieze of the Parthenon

The Parthenon

One of the world's most famous buildings, the Parthenon was commissioned by Perikles as part of his rebuilding plan. Work began in 447 BC when the sculptor Pheidias was entrusted with supervising the building of a magnificent new Doric temple to Athena, the patron goddess of the city. It was built on the site of earlier Archaic temples, and was designed primarily to house the Parthenos, Pheidias's impressive 12-m (39-ft) high cult statue of Athena covered in ivory and gold.

Taking nine years to complete, the temple was dedicated to the goddess during the Great Panathenaia festival of 438 BC. Designed and constructed in Pentelic marble by the architects Kallikrates and Iktinos, the complex architecture of the Parthenon replaces straight lines with slight curves. This

is generally thought to have been done to prevent visual distortion or perhaps to increase the impression of grandeur. All the columns swell in the middle and all lean slightly inwards, while the foundation platform rises towards the centre.

For the pediments and the friezes which ran all the way round the temple, an army of sculptors and painters was employed. Agorakritos and Alkamenes, both pupils of Pheidias, are two of the sculptors who worked on the frieze, which represented the people and horses in the Panathenaic procession.

Despite much damage and alterations made to adapt to its various uses, which include a church, a mosque, and even an arsenal, the Parthenon remains a powerful symbol of the glories of ancient Greece. It is currently being restored.



View of the Parthenon from the southwest at sunrise For hotels and restaurants in this region see pp320-21 and pp340-41



The *Moschophoros* (or Calf-Bearer) in the Acropolis Museum

Acropolis Museum

Among the treasures on display at this museum are some beautiful statues dating from the 5th century BC and segments of the Parthenon frieze.

The collection begins chronologically with 6th-century BC works in **Rooms I**, **II** and **III** where the *Moschophoros* or Calf-Bearer (c.570 BC) is displayed along with fragments of pedimental statues of mythological scenes. In **Room V** there is a pediment from the old Temple of Athena. **Rooms IV** and **VI** display a unique collection of *korai* (550–500 BC), votive statues of maidens offered to the goddess Athena.

Rooms VII and **VIII** contain, among other exhibits, fragments from the Erechtheion frieze and a well-preserved *metope* from the south side of the Parthenon. The collection ends in **Room IX** with the four remaining caryatids from the Erechtheion, carefully kept behind glass in a temperaturecontrolled environment.

In 2007 all exhibits will move to the New Acropolis Museum under construction at the southern base of the Acropolis. This stunning glass structure has been designed by Swiss architect Bernard Tshchumi.

Benáki Museum 📭 Μουσείο Μπενάκη

Corner of Koumpári & Vasilíssis Sofías Kolonáki **Tel** 210 367 1000 **1** 3. 7. 8. 13. **1** ring for opening hours. 🔳 main public hols. 🐼 (free Thu), to & limited.

This outstanding museumcontains a diverse collection of Greek art and crafts jewellery, regional costumes and political memorabilia from the 3rd century BC to the 20th century. It was founded by Antónios Benákis (1873–1954) the son of Emmanouíl Benákis a wealthy Greek who made his fortune in Egypt. Antónios Benákis was interested in Greek. Persian, Egyptian and Ottoman art from an early age and started collecting while living in Alexandria. When he moved to Athens in 1926 he donated his collection to the Greek State, using the family house as a museum which was opened to the public in 1931. The elegant Neo-Classical mansion was built towards the end of the 19th century by Anastásios Metaxás, who was also the architect of the Kallimármaro stadium

The Benáki collection is made up of gold jewellery. some dating from as far back as 3000 BC, as well as icons, pieces of liturgical silverware, Egyptian artifacts. Greek embroideries and the work of the late artist Chatzikvriákos-Gkíkas. The museum also houses temporary exhibitions of cultural interest.

Museum of Cycladic Art Μουσείο Κυκλαδικής και Αρχαίας Ελληνικής Τέχνης

Neof'ytou Doúka 4 (new wing at Irodótou 1), Kolonáki, Tel 210 722 8321. 📰 3, 7, 8, 13. 🦳 10am–4pm Mon & Wed-Fri, 10am-3pm Sun 🔵 main public hols. *6* 🙆 🛃 🖃

Opened in 1986, this modern museum offers the visitor the world's finest collection of Cycladic art. Assembled by Nikólaos and Dolly Goulandrís and helped by the donations of other Greek collectors, it

has brought together a fine selection of ancient Greek art. spanning 5,000 years of history.

The museum is clearly laid out and provides a relaxed atmosphere in which to view the exhibits. Spread over five floors, the displays start on the first floor, which is home to the Cycladic collection. Dating back to the 3rd millennium BC, the Cycladic figurines were found mostly in graves, although their exact usage remains a mystery. One of the finest examples is the Harb Plaver. Ancient Greek art is exhibited on the second floor and the Charles Polítis collection of Classical and Prehistoric art on the fourth floor high-lights of which include some terracotta figurines of women from Tanágra. Cvcladic figure centralGreece. The third floor of the museum is used for temporary, visiting exhibitions.

A new wing was opened in the adjoining Stathatos Mansion in 1992, named after its original inhabitants. Otto and Athiná Stathátos. It houses the Greek Art Collection of the Athens Academy, Temporary exhibitions are also on display on the first floor of the Stathátos Mansion

National Gallery of Art Ø Εθνική Πινακοθήκη

Vasiléos Konstantínou 50 Ilísia **Tel** 210 723 5937. 13. 13. 9am-3pm, Mon, Wed-Sat (also 6–9pm Mon & Wed), 10am–2pm Sun. main public hols. 🚳 🛃

> This modern. low-rise building holds a permanent collection of European and Greek art. The first floor is devoted mainly to European art and includes works by Van Dyck. Cézanne. Dürer and Rembrandt, as well as Picasso's Woman in a White Dress (1939) and Caravaggio's Singer (1620) Most of the collection is made up of Greek art from the 18th to 20th centuries.

The 1800s feature paintings of the War of Independence (see bb42-3). There are also some excellent portraits including The Loser of the Bet (1878) by Nikólaos Gýzis (1842–1901), Waiting (1900) by Nikifóros Lýtras (1832-1904) and The Straw Hat (1925) by Nikólaos

Seated

Lýtras 1883- 1927). Temporary exhibitions are on the ground floor

Icon of the Adoration of the Magi from the Benáki Museum

Getting Around Athens



Trolleybus stop sign

The sights of Athens' city centre are closely packed, and almost everything of interest can be reached on foot. This is the best way of sightseeing, especially in view of the appalling traffic congestion, which can make both public and private transport slow and inefficient. The expansion of the metro system, though not yet complete, already

provides a good alternative to the roads for some journeys. However, the bus and trolleybus network still provides the majority of public transport in the capital for Athenians and visitors alike. Taxis are a useful alternative and, with the lowest tariffs of any EU capital, are worth considering even for longer journeys.



One of the fleet of yellow, blue and white buses

BUS SERVICES IN ATHENS

Athens is served by an extensive bus network. Bus journeys are inexpensive, but can be slow and uncomfortably crowded, particularly in the city centre and during rush hours; the worst times are from 7am to 8:30am, 2pm to 3:30pm and 7:30pm to 9pm. Tickets can be bought individually or in a book of ten,

but either way, they must be purchased in advance from a *períptero* (street kiosk), a transport booth, or certain other designated places. The brown, red and white logo, with the words *eisitíria edó*, indicates where you can buy bus tickets. The



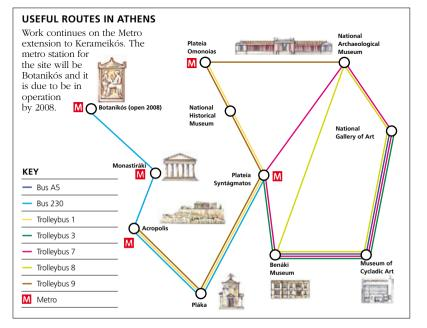
Orange and white regional bus for the Attica area

same ticket can be used on any bus or trolleybus, and must be stamped in a ticket machine to validate it when you board. There is a penalty fine for not stamping your ticket and tourists who are unfamiliar with this

system are often caught out when inspectors board buses to carry out random checks. Tickets are valid for one ride only, regardless of the distance and, within the central area, are not transferable from one vehicle to another.



Athens bus ticket booth





Monastiráki metro sign

ATHENS BUS NETWORKS

There are three principal bus networks serving greater Athens and the Attica region. They are colour coded blue vellow and white: orange and white: and green. Blue. vellow and white buses cover an extensive network of over 300 routes in greater Athens, connecting districts to each other and to central Athens. In order to reduce Athens' smog some of these are being replaced with green and white "ecological" buses running on natural gas.

Orange and white buses serve the Attica area (*see pp146–7*). On these you pay the conductor and, as distances are greater, fares are also more expensive. The two terminals for orange and white buses are both situated on

Mavrommataión, by Pedío tou Areos (Areos Park). Though you can board at any designated orange stop, usually you cannot get off until you are outside the city area. These buses are less frequent than the blue, yellow and white service, and on some routes stop running in the early evening.

Green express buses, the third category, travel between central Athens and Piraeus. Numbers 040 and 049 are very frequent – about every 6 minutes – running from Athinas, by Plateía Omonoías, to various stops in Piraeus, including Plateía Karaïskáki, at the main harbour.

TROLLEYBUSES IN ATHENS

Athens has a good network of trolleybuses, which are purple and yellow in colour. There are over 20 routes that criss-cross the city. They provide a good way of getting around the central sights. All routes pass the Pláka area. Route 3 is useful for visiting the National Archaeological Museum from Plateía Syntágmatos, and route 1 links Lárissis railway station with Plateía Omonoías and Plateía Syntágmatos.



An Athens trolleybus

ATHENS' METRO

The metro, which has three lines, is a fast and reliable means of transport in Athens.

Line 1 runs from Kifissiá in the north to Piraeus in the south, with central stations at Thiseío, Monastiráki, Omónoia and Victoria. The majority of the line is overland and only runs underground between Attikí and Monastiráki stations through the city centre. The line is used mainly by commuters, but offers visitors a useful alternative means of reaching Piraeus.

Lines 2 and 3 form part of a huge expansion of the system, most of which was completed in time for the 2004 Olympic Games. The new lines have been built 20 m (66 ft) underground in order to avoid material of archaeological interest. Sýntagma and Acropolis stations have displays of archaeological finds.

Line 2 runs from Agios Antónios in northwest Athens to Agios Dimitrios in the southeast. Line 3 runs from Monastiráki to Ethniki Amyna in the northeast with some trains continuing to Eleftheríos Venizélos airport. Two extensions – westbound to Egaleo and northbound to Agia Paraskeví – are scheduled for completion by 2008.

One ticket allows travel on any of the three lines and is valid for 90 minutes in one direction. You cannot exit a station, then go back to continue your journey with the same ticket. A cheaper ticket is sold for single journeys on Line 1. Tickets can be bought at any metro station and must be validated before entering the train use the machines at the entrances to all platforms. Trains run every five minutes from 5am to 12:30am on Line 1, and from 5:30am to 12:30am on Lines 2 and 3.



Archaeological remains on display at Sýntagma metro station

DRIVING IN ATHENS

Driving in Athens can be a nerve-racking experience. especially if you are not accustomed to Greek road habits. Many streets in the centre are pedestrianized and there are also plenty of oneway streets, so you need to plan routes carefully. Finding a parking space can also be very difficult. Despite appearances to the contrary, parking in front of a no-parking sign or on a single vellow line is illegal. There are small car parks at street level for legal parking, as well as underground car parks, though these usually fill up quickly.

In an attempt to reduce dangerously high air pollution levels, there is an "odd-even" driving system in force. Cars that have an odd number at the end of their licence plates. can enter the central grid. also called the daktvlios, only on dates with an odd number. and cars with an even number at the end of their plates are only allowed on dates with an even number. To avoid this, some people have two cars - with an odd and even plate. The rule does not apply to foreign cars but, if possible. it is better to avoid taking your car into the city centre.



No parking on odd-numbered days of the month



No parking on even-numbered days of the month



Yellow Athens taxi

ATHENIAN TAXIS

Swarms of yellow taxis can be seen cruising around Athens at most times of the day or night. However, trying to persuade one to stop for you can be difficult, especially between 2pm and 3pm when taxi drivers usually change shifts. Then, they will only pick you up if you happen to be going in a direction that is convenient for them.

To hail a taxi, stand on the edge of the pavement and shout out your destination to any cab that slows down. If a cab's "TAXI" sign is lit up. then it is definitely for hire. (but often a taxi is also for hire when the sign is not lit) It is also common practice for drivers to pick up extra passengers along the way, so do not ignore the occupied cabs. If you are not the first passenger, take note of the meter reading immediately: there is no fare-sharing, so you should be charged for your portion of the journey only, (or the minimum fare of 2.7 euros, whichever is greater).

Athenian taxis are extremely cheap by European standards - depending on traffic, you should not have to pay more than 2.7 euros to go anywhere in the downtown area, and between 5 and 8 euros from the centre to Piraeus. Double tariffs come into effect between midnight and 5am, and for journeys that exceed certain distances from the city centre. Fares to the airport, which is out of town at Spáta, are about 25 euros. There are also small surcharges for extra pieces of luggage weighing over 10 kg (22 lbs), and for journeys from the ferry or railway terminals. Taxi fares

are increased during holiday periods, such as Christmas and Easter.

> For an extra charge, (1.5 euros), you can make a phone call to a radio taxi company and arrange for a car to pick you up at an appointed place and time. Radio taxis are plentiful in the Athens area. Listed below are the telephone numbers

of a few companies:


Express Tel 01 993 4812.

Kosmos Tel 18300.

Hermes Tel 210 411 5200.

WALKING

The centre of Athens is very compact and almost all major sights and museums are to be found within a 20- or 25minute walk of Plateía Svntágmatos, which is generally regarded as the city's centre. This Sign for a is worth bearing pedestrianized area in mind, particularly when traffic is congested, all buses are full, and no taxi will stop. Athens is still one of the safest European cities in which to walk around, though, as in any sizeable metropolis, it pays to



Visitors to Athens, walking up Areopagos Hill

ATHENS TRANSPORT LINKS

The hub of Athens' city transport is the area around Plateía Syntágmatos and Plateía Omonoías. From this central area trolleybuses or buses can be taken to the airport, the sea port at Piraeus, Athens' two train stations, and its domestic and international coach terminals. In addition, three new tram lines connect the city centre with the Attic coast.

Bus E95 runs between the airport and Syntágma and bus E96 between the airport and Piraeus. Buses 040 and 049 link Piraeus harbour with Syntágma and Omonoías in the city centre. The metro also extends to Piraeus harbour and the journey from the city centre to the harbour takes about half an hour.

Trolleybus route 1 goes past Lárissis metro station, as well as Lárissis train station, with the Peloponnísou station a short walk away from them. Bus 024 goes to coach terminal B, on Liosíon, and bus 051 to coach terminal A, on Kifisoú.

Tram line 1 (T1) runs from Syntágma to Néo Fáliro on the coast; T2 runs from Néo Fáliro to the Athens suburb of Glyfáda; T3 runs from Glyfáda to Syntágma.

Though more expensive than public transport, the most convenient way of getting to and from any of these destinations is by taxi. The journey times vary greatly but, if traffic is freeflowing, from the city centre to the airport takes about 40 minutes: the journey from the city centre to the port of Piraeus takes around 40 minutes, and the journey from Piraeus to the airport takes about 60 minutes. Taxis are abundant in Athens and are relatively inexpensive compared with most other European cities.





TRAVELLERS' NEEDS



WHERE TO STAY 298–321 Where to eat 322–341 Shopping in greece 342–343 Specialist Holidays and Outdoor Activities 344–347 Beaches and Watersports 348–349

WHERE TO STAY

ccommodation in the -Greek islands has improved enormously in recent years. Prices. however, have increased steeply and while luxury hotels are still among the cheapest in Holiday apartment sign, Europe, at the lower end of the market. Greece no longer enjoys



Ionian Islands

a price advantage over other Mediterranean destinations. Despite the effects of mass tourism, hospitality off the

HOTELS

In the most popular resorts on islands such as Corfu, Crete, Kos, Rhodes and Zákynthos, large, purposebuilt hotels, erected to serve the needs of package holiday companies, prevail. These are usually located on or near the best beaches and are block-booked by tour operators. In high season such hotels do not offer rooms to individual visitors. However, they may have rooms available - often at bargain prices - during the off-peak spring and autumn

weeks. These resort hotels have a wide range of facilities including outdoor pools (usually unheated), buffet restaurant and bar and rooms with en-suite shower and bathroom, but their architecture is usually bland and unimaginative

Large hotels at the top end of the market - in destinations such as Rhodes. Eloúnta on Crete. Kos and Skiáthos offer luxurious facilities such as health spas, beauty centres, floodlit tennis courts, indoor and outdoor pools, a choice of gourmet restaurants and bars. The service in such



Hotel Alvkí (see p312), with boats at the waterfront, on Sými Stení Valá Taverna on the island of Alónnisos

beaten track can still be warm and heartfelt. Various types of accommodation are described over the next four pages. Information is also given for camping and hostelling. The listings section on pages 302-321 includes over 230 places to stay. ranging from informal domátia

(rooms) and mountain refuges, to luxurious spa resorts, boutique hotels and accommodation in restored buildings


> hotels tends to be more attentive than that offered by the package holiday hotels.

BOUTIOUE AND STYLE HOTELS

Boutique hotels in restored traditional buildings are a recent phenomenon and have added a much-needed dash of character to Greece's accommodation portfolio. These hotels put a premium on style, design and location and are usually found in the heart of historic towns and villages (rather than on the beach). They are most numerous in the Cyclades. Crete and Rhodes, but at least one can be found on most islands. Few have more than a dozen rooms, and booking ahead is essential. More than a dozen stylish hotels in the Greek islands are members of the Small Luxury Hotels consortium which has its own website, www.slh.com. where hotels can be viewed and booked online.

CHAIN HOTELS

Major international hotel brands have made few inroads into Greek island territory. However, several major Greek and Cypriot hotel chains have luxury properties on the most popular islands. These include Louis Hotels, with properties on Corfu, Kefalloniá, Żákynthos, Kos, Rhodes and Crete; Grecotel, with hotels on Kos and Corfu; Aldemar Hotels, which has luxury hotels on Crete and Rhodes; Astir Hotels; and Capsis Hotels.



Skiáthos Palace Hotel (see p307)

RESTORED SETTLEMENTS AND BUILDINGS

A programme initiated by the EOT (the Greek National Tourist Office) during the 1970s encouraged the restoration of many derelict examples of traditional architecture for use as guesthouses. More recently grants and tax breaks have encouraged the owners of many fine old buildings to convert more of these into accommodation. Standards. room sizes and facilities vary widely, depending on the constraints of preserving the original building. Some offer en-suite accommodation others have only shared bathrooms Such developments are found on Ydra. Crete, Sými, Mýkonos, Sýros, Lésvos, Folégandros, Kálymnos and Rhodes.

VILLAGE ROOMS

Rooms to rent by the night or week, with or without a reservation, are easy to find on all the islands – owners with vacant rooms meet every arriving ferry, even in the small hours, and most island tourist offices can also help find rooms. Look out for signs saying "rent rooms", *domátia* (bedrooms) or, where there is a regular German clientele, *zimmer frei*.

In the early days of tourism, islanders often rented their spare bedrooms, or even offered cots on the flat roof of their homes or in their gardens. Nowadays they are almost always in small, purpose-built blocks with solar-heated hot water, en-suite shower and WC, marble floors and pine furniture, but do not usually have air-conditioning or heating. Most also have a balcony or veranda. Those in the centre of harbour towns can be noisv at night.

GRADING

Hotels, village rooms and apartments are graded by the EOT. Hotels are graded from A-class to Eclass, though in practice there are very few D-class hotels and no E-class hotels in the islands. There is also an L category for the most luxurious hotels. Rooms and apartments are graded A to C. The grading system places more emphasis on services fixtures and fittings than on style and quality. A room with carpet, phone and a small TV will score more highly than a room with marble or pine floors and no phone or TV. This means gradings for many smaller hotels, boutique hotels and restored guesthouses can be misleading.

C-class hotels must have en-suite bathrooms and at least one bar and basic restaurant. B-class hotels must have a full service restaurant, pool and other sports facilities. A-class and deluxe hotels offer the full range of in-room services and facilities and an array of luxury extras such as gournet dining, satellite TV, several pools, tennis courts and water sports, conference and business centres.

PRICES

EOT sets guideline prices each year for all classes of accommodation except deluxe hotels. However, market forces mean rates in practice vary widely. A stay of more than three nights in a village room usually entitles you to a 10 per cent discount and rates in all types of accommodation are up to 50 per cent lower in the

> "shoulder" seasons (April–early June, except Easter, and mid-September to late October).

OPENING SEASONS

Dodecanese window Almost all hotels, guesthouses and village rooms close from the end of October until the

Orthodox Easter (which may fall any time from early to late April). Some larger hotels in Mýkonos, Rhodes and some other islands do stay open throughout the winter, but if you plan a visit to any of the smaller islands between the months of November and March you should book accommodation in advance. The listings in this guide indicate when hotels are closed.



Volissos Traditional Apartments (see p307) at Volissós, Chíos

BOOKING

Most visitors to Greece choose to travel with a package holiday company, reserving their flights and accommodation in advance. The easiest way for independent travellers to reserve all kinds of accommodation is via the internet Almost all accommodation providers, except for the smallest, family-run village rooms can be contacted via email and there are numerous booking websites. Small Luxury Hotels of the World (www.slh.com) is one such site specialising in independentlyowned hotels in Greece and elsewhere. A credit card deposit is normally required when booking and is forfeited if you fail to arrive.

SELF CATERING APARTMENTS

Self-catering studios and apartments are the best-value accommodation in Greece. Most are in small complexes of 20–30 apartments, built by local owners to meet the demands of the big package holiday companies. You can expect your own balcony or terrace, a simple kitchenette with a two-ring electric cooker and a small fridge, en-suite shower and WC.

Many apartment complexes also have shared pools. Studios sleep two, usually in twin beds. Apartments sleep up to four, with a separate double bedroom as well as a twin-bedded or sofa-bed room. Most islands are over-



Monastery of Agios Geórgios on Skýros (see pp116–17)

supplied with apartments, and individual travellers can usually negotiate bargain rates.

Beware signs advertising *garsonieres* – these are old-fashioned, cramped and often dirty studios, usually above a noisy restaurant or shop.

VILLAS

Luxury villas are often booked several years in advance, by specialist holiday companies. The widest range of villa accommodation is to be found on Corfu Paxós Kefalloniá, Skiáthos, Skópelos, and Rhodes. The largest and most expensive villas sleep up to ten, offering facilities such as a private pool, hire car. satellite TV. DVD player. fully-equipped kitchen and maid service. Some even come complete with cook and household staff. Simpler and smaller villas usually have similar fittings and facilities, but without luxury



Self-catering apartment on Santoríni

extras such as a pool. Specialist villa companies include Abercrombie & Kent (www. abercrombiekent.co.uk) and the Greek Islands Club (www.greekislandsclub.com).

YOUTH HOSTELS

Only two youth hostels, on Corfu and Santoríni, are recognised by the **International Youth Hostel Federation** and can be booked on its website (www.hihostels.com). Unofficial "youth hostels" offering dormitory rooms can be found on some islands but are generally poorly equipped and often dirty and overcrowded.

MOUNTAIN REFUGES

There are three mountain refuges on Mount Psiloreftis and in the White Mountains on Crete. Only one, at Kallergi, is open year round. Keys can be obtained from **EOS** (Greek Mountaineering Club) branches in Irákleio and Chaniá.

RURAL TOURISM

Conceived during the 1980s to give women in the Greek provinces a measure of financial independence, rural tourism allows foreigners to stav on a bed-and-breakfast basis in a village house, and also provides the opportunity to participate, if desired, in the daily life of a farming community. Information on agrotourism can be obtained from the Greek National Tourist Organisation website (see p353) or from visiting www.agrotour.gr

MONASTERIES

Some monasteries in the remoter parts of Crete, Rhodes and other large islands operate *xenones* (hostels) intended primarily for Orthodox pilgrims. Accommodation is rarely available at short notice and is in spartan dormitories with a frugal evening meal and morning coffee. It is customary when staying at a monastery to leave a donation.

CAMPING

The Panhellenic Camping Union lists officially recognised campsites on Amorgós, Andros, Astypálaia, Evyoia, Corfu. Crete, Folégandros, Jos, Kéa, Kefalloniá, Kos, Lefkáda, Léros, Mílos, Mýkonos, Náxos, Páros, Santoríni, Sérifos, Sífnos, Sýros, Tinos Pátmos and Rhodes on its website. www.panhelleniccamping-union.gr. Some of these are very basic, offering little more than cold-water showers and toilets and space to pitch a tent. Others are quite sophisticated, with swimming pools, restaurants, tennis and volleyball courts. laundry and mini-market. Most have space for motor caravans as well as tents



Lakka Paxi Camping, on the Ionian Islands



Green Hotel (see p320) in Spíli, Crete

DISABLED TRAVELLERS

The organisation Tourism For All produces an information sheet on travel around Greece for disabled people. Other organizations providing useful information about access to hotels and places of interest in Greece include SATH (Society for the Advancement of Travel for the Handicapped) and Door to Door. an online travel guide. Only the largest and most modern hotels in Greece have even the most basic facilities (such as lifts and wheelchair accessible toilets) for people with disabilities. In the hotel listings of this guide we have indicated which

DIRECTORY

establishments have facilities, such as lifts and wheelchair ramps.

FURTHER INFORMATION

The most useful source of information on accommodation in the Greek islands is the *Greek Travel Pages* which lists details of all kinds of accommodation with links to individual properties and booking sites. The **Hellenic Chamber of Hotels** publishes a yearly *Guide to Hotels* listing all officially registered hotels.

À list of registered guesthouses and hotels is also available from the Greek National Tourist Organisation.

CHAIN HOTELS

Aldemar Hotels

262 Kifissiás Avenue, Kifissiá, 14562 Athens. *Tel 210 623 6150.* www.aldermarhotels.com

Astir Hotels www.astir-palace.com

Capsis Hotels 10 Parnonos St, Marousi, 15125 Athens. *Tel* 210 614 2083. www.capsis.gr

Grecotel

Emanoúil Portalioú 23, 74100 Réthymno, Crete. **Tel** 28310 71002 (Crete). **Tel** 210 725 0920 (Athens).

Louis Hotels Louis House, 20 Amphipoleos St, 2025 Strovolos, Nicosia, Cyprus. **Tel** 357 225 88007. **www**.louishotels.com

Mamidakis Hotels of Greece Panepistimíou 56.

10678 Athens. **Tel** 210 381 9781-6.

YOUTH HOSTELS

IYHF (UK) 1st Floor, Fountain House, Parkway, Welwyn Garden City, Herts AL8 6JH. Tel 01707 324170.

IYHF (Greece)

Víktoros Ougó 16, 10438 Athens. *Tel 210 523 2049.* Øy-hostels@otenet.gr

MOUNTAIN REFUGES

EOS (Ellinikós Orivatikós Sýndesmos) (Greek Alpine Club) Filadelfías 126, 13671 Acharnés, Attica. **Tel** 210 246 1528.

CAMPING

Greek Camping Association Sólonos 102.

10680 Athens. Tel 210 362 1560. www.panhelleniccamping-union.gr

DISABLED TRAVELLERS

Door to Door www.dptac.gov.uk/ door-to-door/

SATH 347 Fifth Avenue, Suite 610, New York, NY 10016. *Tel 212 447 7284.* www.sath.org

Tourism For All

c/o Vitalise, Sharp Road Industrial Estate, Kendal, Cumbria LA9 6NZ. *Tel 08451 249971.* www.tourismforall. org.uk

FURTHER INFORMATION

Greek Travel Pages Psýlla 6, 10557 Athens. Tel 210 324 7511. www.gtp.gr

Hellenic Chamber of Hotels

Stadiou 24, 10564 Athens. *Tel 210 331 2535.* @ grhotels@otenet.gr

Choosing a Hotel

The hotels in this guide have been selected across a wide price range for their facilities, good value, and location. The entries are listed by region, starting with the Ionian Islands, then alphabetically by island name or area. Wheelchair access is minimal in all but the more deluxe hotels in the Greek islands – phone ahead for details.

PRICE CATEGORIES

Price categories are for a standard double room for one night in peak season, including tax, service charges and breakfast:

€ under 50 euros €€ 50-80 euros €€€ 80-120 euros €€€€ 120-180 euros €€€€€ over 180 euros

THE IONIAN ISLANDS		
CORFU Pink Palace		€
Agios Gordios, Sinaradhes, 49084 Tel 26610 53103 Fax 26610 53025 Roo		Ū
A legend among fun-seeking budget travellers for more than 20 years, the Pir uninhibited. On one of Corfu's best sandy beaches, it has comfortable single, rooms and rates include breakfast and three course dinner. Closed Oct–Apr. v	double, multi-occupancy	/ ánd dormitory
CORFU Casa Lucia	😂 📩 🗏 🍸 🕴	©©
Sgombou, 49083 Tel 26610 91419 Fax 26610 91732 Rooms 10		
Located 3 km (2 miles) from the busy resort of Gouviá, English-owned Casa Lu set in well-kept gardens. Each cottage is simply furnished and has its own sec umbrellas. Car recommended. www.casa-lucia-corfu.com		
CORFU Cavalieri	N 🗏 Y 🕸 😤	€€
Kapodistriou 4, 49100 Tel 26610 39336 Fax 26610 39238 Rooms 50		
Striking 17th-century Venetian townhouse overlooking Corfu town's main pur rooms are decorated in Venetian style and furnished with antique and reprodu- ceilings, some with balconies, but are a little on the small side. www.cavalie	uction furniture. Guest ro	
CORFU Fundana Villas	≝ ¥ ≣ Y ♦ 😤	€€
Palaiokastrítsa, 49083 Tel 26630 22532 Fax 26630 22453 Rooms 21		
The old farm buildings of this complex have been converted into cottages and complex boasts a peaceful setting with fine views over woods and vineyards. toddlers. Access to Palaiokastritsa beach, restaurants and shops is by car. ww	Two pools, one large and	
CORFU Akrotiri Beach		€€€
T Desylla 155, Palaiokastrítsa, 49100 Tel 26630 41237 Fax 26630 41277 R	ooms 127	
Largest and best of the hotels around popular Palaiokastritsa. The hotel offers pools, restaurant, 3 bars, live entertainment, and watersports including scuba equipped rooms with balconies and some of Corfu's best views. Closed Oct-4	diving nearby. Comforta	ble, well-
CORFU Bella Venezia		©©©
N. Zambeli 4, Corfu Town, 49100 Tel 26610 46500 Fax 26610 20707 Room	ms 32	
Close to the centre of Corfu town, this dignified Neo-Classical mansion has be pleasant boutique hotel. High-ceilinged rooms are comfortable and tasteful with friendly staff. Public areas and some rooms are wheelchair-accessible. www.b	hout being extravagant. I	
CORFU Louis Corcyra Beach	🖸 😂 📩 🗏 Y 🛛 🏹	€€€
Gouviá, 49100 Tel 26610 90196 Fax 26610 91591 Rooms 260		
Large, luxury resort complex near the lively resort of Gouviá. Accommodation bungalows in vast wooded grounds 8 km (5 miles) from Corfu town. The resort three pools and live entertainment. All-inclusive packages available. Closed Oc	ort boasts five semi-privat	e beaches,
CORFU San Stefano	🖸 😂 📩 🗏 Y 🛛 🏹	€€€
Seafront, Benítses, 49084 Tel 26610 71118 Fax 26610 71124 Rooms 250		
Large, first class hotel at a bargain price. The low rates reflect the hotel's local rooms have balconies with views and there is a good choice of activities includ suites and bungalows as well as double or twin rooms. Closed Oct–Apr.		
CORFU Corfu Palace	R 📾 📩 🗏 Y 🛛 🏹	©©©©
Dimoktratias 2, Corfu Town, 49100 Tel 26610 39485 Fax 26610 31749 Ro	oms 115	
The "grande dame" of Corfu hotels, built in 1954 and still the best place to s bathrooms, cheerfully decorated rooms and suites, and grand public areas len at the front have fine sea views. Large pool with shaded terrace. www.corfu	d a touch of class. The r	

Kommeno 49100 Tel 26610 88400 Fax 26610 91881 Rooms 320

One of the most luxurious resort hotel complexes on Corfu, offering bungalows, villas and suites as well as standard double rooms. The rooms here are more imaginatively furnished than most big resorts. Good choice of watersports and other activities and several bars and restaurants. Closed Oct–Apr. www.grecotel.gr

CORFU Pelecas Country Club

Pelekas 49100 Tel 26610 52239 Fax 26610 52919 Rooms 10

Formal gardens surround this fabulous 19th-century manor, with luxurious suites and studios, all furnished with Venetian and Corfiot antiques. The club is favoured by some of the wealthiest people in Greece for its seclusion and attentive personal service. Excellent pool. Closed Nov–Apr. www.country-club.gr

CORFU Villa Regency

Between Perama and Gastouni, 8km from Corfu Town, 49084 Tel 26610 71212 Fax 26610 71219 Rooms 6

Six double rooms in three self-contained floors of this luxury villa – each apartment can be rented separately, or the house can be rented as a whole. The villa is set in extensive grounds, and facilities include a jacuzzi and daily maid service. Self-catering, but catering staff available on request. Internet access, www.louishotels.com

CORFU Divani Palace

Nafsiká 20. Corfu Town, 49100 Tel 26610 38996 Fax 26610 35929 Rooms 162

Probably the most expensive hotel in Corfu, but with a range of facilities and services that justify the high price, including a choice of restaurants, health and beauty facilities, and attentive staff. Standing on a wooded hillside overlooking the Jagoon of Kanóni, 3km (2 miles) outside Corfu Town, Closed Oct-Apr, www.divanis.gr

ITHAKI Mentor

Paralía, Vathý, 28300 Tel 26740 33033 Fax 26740 32293 Rooms 36

Small, family run hotel with fine harbour views from some rooms. Services include a café-bar with a terrace overlooking the harbour, and an internet corner. Rooms are clean and comfortable and the service good. No restaurant, but there are plenty to choose from in nearby Vathý. There is a sandy beach 800 metres (2,600 ft) away. www.hotelmentor.gr

ITHAKI Perantzada 1811

Odissea Androutsou, Vathý, 28300 Tel 26740 23914 Fax 26740 33493 Rooms 12

Neo-Classical with a 21st century twist, this stylish small hotel is located on the harbour front. The 19th-century facade disquises a pop-art interior, with rooms painted white and brightened by vivid striped fabrics in bright greens, blues, pink and orange. Renowned for its designer chic. Great food and service. www.arthotel.gr

KEFALLONIA Linardos

Asos, 28085 Tel 26740 51563 Fax 26740 51563 Rooms 12

Located in the centre of the pretty village of Asos, Linardos offers rooms with fine views across the bay to the ruins of the Venetian castle. A choice of doubles, triples, twins and family rooms, each with a well-equipped mini-kitchen. Hire a motor boat at the harbour to explore the nearby coast. Closed Oct-May. www.linardosapartments.gr

KEFALLONIA Olga

Antoni Tritsi 82, Argostóli, 28100 Tel 26710 24981 Fax 26710 24985 Rooms 43

A small, modern hotel in the centre of Argostóli with a mix of double, twin and family rooms, each with its own balcony. All have fridges, phones and en-suite shower and WC. Well priced for those who want to stay in the centre of Argostóli. The beach, however, is 3 km (2 miles) from the hotel. www.olgahotel.gr

KEFALLONIA Louis Apostolata

Skála, 28082 Tel 26710 83581 Fax 26710 83583 Rooms 73

Set on a hillside 3 km (2 miles) from Skála village, this is the first luxury all-inclusive resort hotel on Kefallonia. Rooms are stylish and comfortable with panoramic sea or mountain views. Buffet meals, snacks, local drinks and entertainment are all included in the rate. Excellent facilities. Closed Oct-Apr. www.louishotels.com

KEFALLONIA Emelisse Art Hotel

Eblisi, Fiskárdo, 28084 Tel 26740 41200 Fax 26740 41026 Rooms 65

Fourteen traditional-style stone houses with stylish rooms boasting four-poster beds and private terraces. Facilities include a poolside bar and restaurant, breakfast terrace, tennis court, gym and billiards. Mountain bikes are also available for quests to use. Good views over bay area. Closed Oct–Apr. www.arthotel.gr

LEFKADA Ostria

Agios Nikítas, 31100 Tel 26450 97483 Fax 26450 97300 Rooms 12

This small hotel, 12 km (7 miles) from Lefkáda town, is well priced and attractively located. Rooms are decorated with traditional-style furniture. The beach is in nearby Agios Nikítas where you will also find a good choice of restaurants and cafés.

LEFKADA Agios Nikitas

Agios Nikítas, 31100 Tel 26450 97460 Fax 26450 97462 Rooms 36

This attractive small hotel comprises 28 twin and double rooms and eight suites, all with large balconies. The rooms occupy three traditional-style buildings that overlook the beach and harbour at Agios Nikítas, just 150 metres (490 ft) away. Pleasant gardens and sea views from most rooms. Closed Nov-Apr. www.hotelagiosnikitas.gr

CORFU Grecotel Corfu Imperial







∇	ê	EE

€€€

€€€€€

(E)

eee

eee

€€€€€



a ; E a *

N # t = T • *

N ≈ ; = 7 0 ¥

N # t = T • *

EYOK

LEEKADA Porto Eico

Vasiliki. 31100 Tel 26450 31402 Fax 26450 31467 Rooms 20

This is the best hotel in the pretty, peaceful village of Vasiliki, 38 km (24 miles) from Lefkáda town. All rooms have balconies with sea or mountain views. Pondi beach, a long sweep of sand and white pebbles, is only 60 metres (1.968 ft) from the hotel. Two pools including separate children's pool. Closed Oct-Apr. www.portoficohotel.com

MEGANISI Porto Vathi Studios

Vathý, Meganísi, 31083 Tel 26450 51622 Rooms 15

Located on the tiny island of Meganisi, a few minutes across the water from Lefkáda. Vathý Studios offers basic self-catering accommodation decorated in typical island style – white walls, blue woodwork, pine ceilings. Pretty views, plenty of peace and quiet, Closed Oct-May, panosmeg@otenet.gr

PAXOS Paxos Beach Hotel

Gáïos, 49082 Tel 26620 32211 Fax 26620 32695 Rooms 42

Popular, family-run hotel offering well-appointed, simply decorated, comfortable rooms with sea and mountain views. Facilities include a private beach, tennis court and wind-surfing equipment. There is also a jetty where you can rent a motor boat to explore the island. Closed Nov–Apr. www.paxosbeachhotel.gr

PAXOS Paxos Club *EEE* Gáïos, 49082 Tel 26620 32451 Fax 26620 32097 Rooms 26

This comfortable, family-run hotel comprises 26 purpose-built studios and two-room apartments sleeping up to five people. Each has its own veranda or balcony overlooking the gardens or large pool. Rooms are clean with well-equipped mini-kitchens. Closed Oct-Apr. www.paxosclub.gr

7AKYNTHOS Tsivouli Park

Lithákia 29100 Tel 26950 55018 Rooms 7

Surrounded by unspoilt farmland, Tsivouli Park offers whitewashed rooms with iron beds and balconies in traditionalstyle stone cottages. The owners keep their own livestock here and grow fruit and vegetables. Full board is reasonably priced and is by prior arrangement. Pretty beach within easy walking distance.

ZAKYNTHOS Leedas Village

Lithákia, Agios Sóstis, 29092 Tel 26950 51305 Fax 26950 53491 Rooms 20

Self-catering apartments for 2–9 people in 5 attractive stone villas, all with terraces. Apartments are plain and cool, with terracotta paved floors and fully equipped kitchens. The villas are set in pretty, flower-filled gardens and are a short walk from the beach. Children's playground. Closed Nov–Apr. www.leedas-village.com

ZAKYNTHOS Villa Tzogia

Kambi, 29100 Tel 26950 92275 Fax 26950 94060 Rooms 4

Located on the outskirts of a small village, on the unspoilt west side of the island, Villa Tzogia comprises a villa and apartments sleeping 2-4 people. Set in lush gardens with views over rolling hills and vineyards. Shared pool and a couple of tavernas nearby. Closed Oct-Apr. www.tzogia.gr

ZAKYNTHOS Paliokaliva Village

Tragaki, 29100 Tel 26950 63770 Fax 26950 65144 Rooms 10

Rooms in ten stone cottages set around a pool and among olive trees. Each villa has its own terrace and is furnished with wrought-iron beds and simple wooden furniture. All have basic self-catering facilities, but there is also a good bar-restaurant that serves lunch and dinner. Sandy beach less than 2 km (1 mile) away. www.paliokaliva.gr

THE ARGO-SARONIC ISLANDS

AIGINA Pension Rena

Agía Iríni, Aígina Town, 18910 Tel 22970 24760 Fax 22970 24244 Rooms 8

Quirky, friendly and affordable, Pension Rena has a loyal following. The rooms are plain but attractive, light and airy – book early for those on the second floor which have balconies and views over the Gulf. There are also several restaurants and a beach nearby. www.pensionrena.gr

AIGINA Aeginitikou Archontiko

Ag. Nikólaou and Thomaidou 1, 18910 Tel 22970 24968 Fax 22970 26716 Rooms 10

Built in the early 19th century, this delightful island mansion has played host to Orthodox saints, sea-captains, poets and musicians. Superbly restored, it boasts marvelous painted ceilings, stained-glass windows, flagstoned floors and two tranquil interior courtyards. Closed Nov-Mar.

AIGINA Nafsiká

N Kazantzaki 55, Aígina Town, 18910 Tel 22970 22333 Fax 22970 22477 Rooms 36

The Nafsiká is a village-style resort with comfortable rooms, some with views of the Gulf and the ruins of the Temple of Apollo. The hotel boasts lushly-filled courtyards and a large pool. It is only 50m (164 ft) from the island's best beach. Closed Nov-Mar. www.hotelnafsika.com

304

÷B **E** a 🕅 🎽 *EE*

Ø 0 😤 €



(F)(F)

E Y 0 😤

Ø 0 12

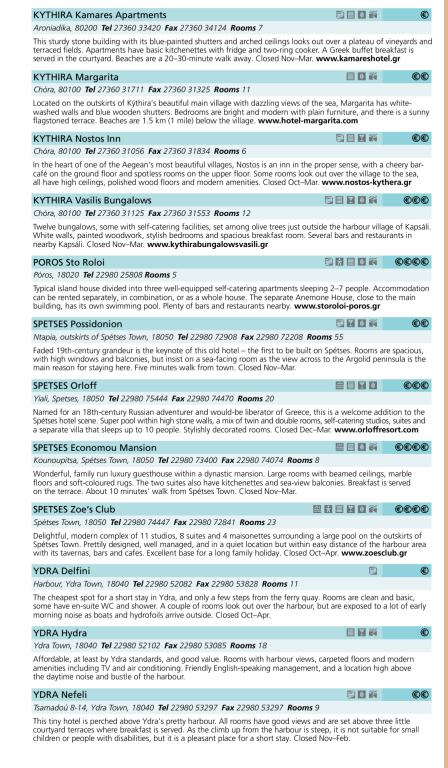
* **=** 7 0 %



E

e)e

Y 0 14 €€€



Key to Price Guide see p302 Key to Symbols see back cover flap

Chóra Ydra 18040 Tel 22980 53385 Fax 22980 53806 Rooms 27

<u>ee</u>

Argo-Saronic grandeur is the keynote of this boutique hotel housed in an old Ydriot mansion. Antiques grace public areas and bedrooms, the best of which look out onto the paved courtvard. One of very few island hotels to offer dedicated accommodation for wheelchair users and their partners. Closed Nov–Mar. www.letohvdra.or YDRA Orloff €€€ Ydra Town, 18040 Tel 22980 52564 Fax 22980 53532 Rooms 9 One of the very first comfortable hotels on Ydra, the Orloff is named after an 18th-century Russian adventurer and combines style with authenticity - rooms and public areas have antique furniture, lamps and mirrors as well as modern amenities. Located on a quiet square, with its own pretty courtyard. Closed Nov-Mar. www.orloff.gr eee YDRA Angelica Ydra town 18040 Tel 22980 53202 Fax 22980 53264 Rooms 14 Traditional Ydriot house which has been sensitively transformed into a stylish small hotel. The rooms have stone walls, beamed ceilings, wood or marble floors and some have balconies that look out over Ydra Town and the harbour. Well managed, guiet and with plenty of places to eat and drink nearby, www.angelica.gr €€€€ YDRA Bratsera Chóra Ydra 18040 Tel 22980 53971 Fax 22980 53626 Rooms 28 Compared with boutique hotels elsewhere, the Bratsera is amazingly affordable and boasts a big pool, breezy public areas and excellent restaurant. The individually decorated rooms have polished wood floors, tall windows and antique furnishings. It is worth visiting Ydra just to stay here. Closed Nov-Mar. www.bratserahotel.com YDRA Xelidonia **∃0¥** €€€€€ Chóra, Ydra, 18040 Tel 00 32 234 75814 Fax 00 32 234 36880 Rooms 3 Superb self-catering apartment-mansion sleeping up to six people in three bedrooms, high above Ydra's scenic harbour. Rooms have iron four-poster beds, white linen and wood or tiled floors. The terrace boasts unbeatable views over Ydra Town and harbour. Closed Nov-Feb. www.xelidonia.com THE SPORADES AND EVVOIA a 🌾 ALONISSOS Haravqi ¢) Patitíri, 37005 Tel 24240 65090 Fax 24240 65189 Rooms 18 Alónnisos has a limited range of accommodation and the Haravgi is a no-frills hotel offering simple but clean rooms, all with balconies. Acceptable for a short stay for those planning on island hopping around the Sporades, but not the best choice for a stay of more than a few days. Closed Nov-Mar. **ALONISSOS Konstantintas Studios** (F) 2 km from Patitiri, 37005 Tel 24240 66165 Fax 24240 66165 Rooms 9 Traditionally-designed studios and rooms in the old village of Alónissos, but with modern facilities including en-suite shower and WC, fridge and basic kitchen amenities. Good value for money and an excellent base for exploring the island or for a short island-hopping stopover. Closed Nov–Mar. www.konstantinasstudios.gr 國目ぞ €€ EVVOIA Béis Kými Beach, 34003 Tel 22220 22604 Fax 22220 29113 Rooms 38 This comfortable hotel has rooms with good views of the port. All rooms have en-suite shower and WC and there is an excellent restaurant serving freshly-caught fish. The hotel is located close to the beach and offers watersports facilities. Wheelchair accessible. **EVVOIA Apollon** €€€ Kárystos Bay, 34001 Tel 22240 22045 Fax 22240 22049 Rooms 36 Situated on the edge of a lush bay, this modern hotel offers suites sleeping up to five people. Rooms have en-suite shower and WC and overlook the sea. There is also a terrace with views and a lovely garden. Facilities include a restaurant and watersports. Close to beach. Closed Nov-Mar. # O 😤 €€€ EVVOIA Candíli 1 km (0.5 miles) from seafront, Prokópi, 34004 Tel 69740 62100 Rooms 12

Set in a splendid estate, Candíli is a hotel and seminar centre offering creative courses in mosaics and painting. The estate comprises a manor house (suitable for families), two cottages and charming bedrooms in converted granaries and stables. Well-equipped art studio, dining and games room. A landrover is available for use. **www.candili.co.uk**

🔃 😂 📩 🗏 Y 🛛 🏹

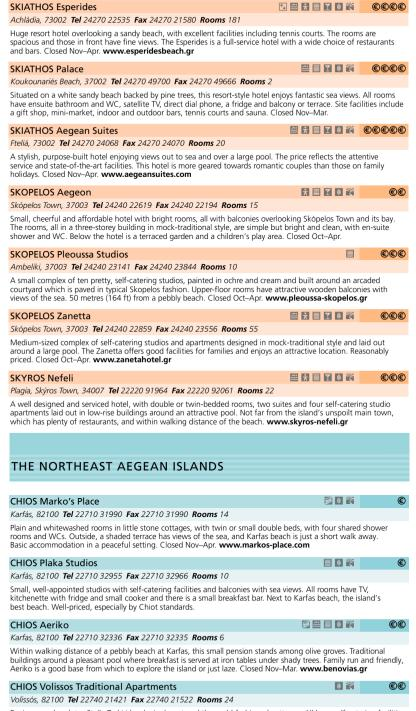
€€€€

SKIATHOS Atrium

Paralía Platanias, Agía Paraskeví, 73002 Tel 24270 49345 Fax 24270 49444 Rooms 75

Large, well-appointed modern hotel on a pine-covered hillside, 150 metres (492 ft) above the sandy beach at Paralias. Built with a package-tour clientele in mind, it has a large pool and excellent choice of watersports. Some distance from the restaurants and nightlife of Skidthos Town. Closed Nov-Apr. www.atriumhotel.gr

306



Designer and sculptor Stella Tsakiri has lovingly restored these old-fashioned cottages. All have self-catering facilities, larger cottages have two bedrooms, some with views of the sea or surrounding countryside. Inside are exposed beams and stonework, whitewashed walls, platform beds and traditional fabrics. Closed Nov-Mar. www.volissostravel.gr

CHIOS Perleas Mansion

Large rooms with iron beds, polished wood floors and spotless linen in the stone buildings of a former farm. hidden away in the Chioto countryside among olive trees. There are lovely, pine-shaded terraces and a like pond which was formerly the farmhouse reservoir www.perleas.gr

CHIOS Argentikon

308

Odos Argenti, Kámbos, 82100 Tel 22710 33111 Fax 22710 31645 Rooms 8

Odos Vitiadou, Kámbos, 82100, Tel 22710, 32217, Fax 22710, 32364, Rooms 7

One of the most lavishly luxurious places to stay in the Greek islands. No expense has been spared in this former mansion of a dynasty of Chiot-Genoese aristocrats. Fine dining, a pool in a stone-walled courtward, and opulent surroundings make a stay here an experience to sayour, www.argentikon.gr

CHIOS To Potrino

Volissós, 82103 Tel 22740 21128 Fax 22740 21013 Rooms 18

This collection of stone houses stands above the hillside village of Volissós in the midst of island farmland, olive groves and vineyards. Family run, with rooms in a mini-village of six cottages available separately, in combination or as a whole. A charming mix of old and new, with modern kitchen facilities. Closed Dec–Mar. www.tapetrina.or

IKARIA Cavos Bay

Armenistís, 83301 Tel 22750 71381 Fax 22750 71380 Rooms 63

A good value hotel with modern facilities, a large pool and world class views. Rooms have satellite TV and balconies with views; only the studios have air conditioning. Located on the outskirts of the village and about 10 minutes' walk from an excellent sandy beach. Closed Nov-Apr. www.cavosbav.com.gr

IKARIA Erofili Beach

Armenistis 83301 Tel 22750 71058 Fax 22750 71483 Rooms 31

Unpretentious small hotel with a great location above a huge sweep of white sandy beach. All rooms have balconies with good views. The hotel sits on the outskirts of the village where there are plenty of cafés, bars and restaurants. Can be a little noisy at night in high season. Closed Oct–Apr.

IKARIA Messakti Village

Gialiskari, 83301 Tel 22750 71331 Fax 22750 71330 Rooms 60

This is a modern hotel next to a fabulous sandy beach. The interior boasts exposed stonework, flagstoned floors, wooden beams and sleeping galleries. A mix of large studio rooms and apartments, with two suites built into an old stone tower. Shared WC and bathrooms. Closed Nov–Apr. www.mesakti-village.com

LESVOS Nassos Guest House

Mólyvos, 81108 Tel 22530 71432 Rooms 7

This guesthouse is located in the centre of Mólyvos, one of the nicest villages on Lésvos. The simple pretty rooms are decorated in pastel colours. The best rooms are those with views over the village roofs to the sea. One large double has en-suite WC and shower. www.nassosguesthouse.com

LESVOS Olive Press

Mólvvos Beach, 81108 Tel 22530 71205 Fax 22530 71647 Rooms 41

Charming hotel converted from an old olive press with rooms and self-catering studios around a grassy, shady courtvard. Located next to a clean, pebbly beach and close to the many restaurants and bars of Mólyvos. Some rooms have balconies overhanging the beach. Closed Nov-Mar. www.olivepress-hotel.com

LESVOS Vaterá Beach

Vaterá Beach, 81300 Tel 22520 61212 Fax 22520 61164 Rooms 24

A modern, medium sized family-run establishment located on an excellent beach. The comfortable rooms are light and breezy with tall windows and pine furniture. There are some family rooms and some with self-catering facilities. Good restaurant. Internet access. Closed Nov-Apr.

LESVOS Clara

Avláki, Pétra, 81109 Tel 22530 41532 Fax 22530 41535 Rooms 42

Not far from Pétra's long sweep of beach and lively village, the Clara is a medium-sized resort with a wide range of facilities including tennis courts and pool. Rooms are plain but well-equipped and all have balconies with views of the sea and of Mólyvos. A comfortable place for a longer stay. Closed Oct-Mar.

LESVOS Loriet

Vareiá Beach. 81100 Tel 22510 43111 Fax 22510 41629 Rooms 35

A luxurious, stylish hotel located 2 kms (1 mile) from Mytilini Town. The hotel is housed in a restored 19th-century mansion where there are seven luxury suites. Additional rooms and studio apartments occupy recently added wings. 24-hour room service, two restaurants and a poolside cocktail bar. www.loriet-hotel.com

LIMNOS Villa Afroditi

Platí Beach, Platí, 81400 Tel 22540 23141 Fax 22540 25031 Rooms 12

A small, well-run hotel offering clean, simple rooms at affordable prices. There are two suites and three apartments as well as twin rooms available but booking well ahead is essential. The attached restaurant is popular and facilities are good. Close to beach. Closed Nov-Apr.

Ø 0 **

i = I • 🕅









€€€

ഭഭ

ഭഭ

Ð

FFF

€£)

📾 📩 🗏 Y 🛛 🏹

🖉 😂 🗏 🛛 🛯 🎽





LIMNOS Akti Myrina Venta Club

Akti Myrina 81400 Tel 22540 22681 Fax 22540 22947 Rooms 125

Formerly owned by a Greek shipping magnate, this luxury village-style resort is now part of a group of Italian-owned all-inclusive resorts. On offer is a wide range of land and water sports including tennis, waterskiing and parascending. There is also live entertainment daily and activities for children. Closed Nov–Apr. www.ventaglio.com

ĒĒ SAMOS Kalidon Kokkári, 83100 Tel 22730 92605 Fax 22730 92608 Rooms 28 An attractive, small hotel offering well-designed rooms and friendly service. The owners also run the slightly larger and pricier Kalidon Palace nearby and the facilities there are open to guests of the Kalidon. Good value and a good

SAMOS Kerkis Bay

Ormos Marathokampos, 83102 Tel 22730 37202 Fax 22730 37372 Rooms 29

base for exploring the rest of Sámos, Closed Nov-Apr. www.kalidon.gr

Located in the heart of a pleasantly relaxed harbour village and housed in an attractive, traditional-style building. The well-appointed rooms offer all modern comforts and there is an attractive leafy courtyard. Sun loungers and umbrellas on the pebbly beach a few steps away and excellent watersports nearby. Closed Nov-Mar

SAMOS Olympia Beach

Kokkári Beach, 83100 Tel 22730 92420 Fax 22730 92457 Rooms 12

This charming, small hotel is built in traditional style and offers light and airy rooms, some with sea views. Located right on Kokkari's clean, pebbly beach. An excellent base for a range of activities including climbing, mountain biking, sea kavaking, diving and windsurfing, Closed Oct-Apr. www.olympia-hotels.gr

SAMOS Arion

Kokkári, 83100 Tel 22730 92020 Fax 22730 92006 Rooms 108

Large but well-designed, low-rise resort hotel located on a tree-covered hillside on the outskirts of one of the island's prettiest resort villages. Buffet restaurant, bars and good facilities for families. There are white pebble beaches nearby and plenty of restaurants and nightlife to choose from. Free shuttle service. Closed Oct-Apr. www.arion-hotel.gr

SAMOTHRAKI Kastro

Palaiópolis, 68002 Tel 25510 89400 Fax 25510 41000 Rooms 50

This modern, well-managed hotel is designed to fit in with the local architecture. It has a large pool and good range of facilities and is one of the few international-standard hotels on Samothraki, which suffers from a shortage of fullservice accommodation. Closed Oct-Apr. www.kastrohotel.gr

THASOS Arsinoe Cottages

Limenaria 64002 Tel 25930 52796 Fax 25930 52295 Rooms 7

Beautiful stone cottages surrounded by lush greenery on a slope above a sandy beach. Accommodation is in five cottages - the smaller ones sleep two, the larger houses up to four. Inside are whitewashed walls, stone fireplaces, cast-iron beds, tiled floors and simple pine furniture. Shared kitchen. Closed Oct-Apr.

THASOS Alexandra Beach

Potós beach, 64004 Tel 25930 52391 Fax 25930 51185 Rooms 124

Large resort hotel on the beach at Potos, near Limenária, with accommodation in bungalows and twin and double rooms. Among the facilities are a restaurant, three bars and an array of sports, health and fitness activities including tennis, volleyball, windsurfing and waterskiing. Closed Nov-Apr.

THASOS Miramare

Skála Potamiás. 64004 Tel 25930 61040 Fax 25930 61043 Rooms 30

A modern, well-equipped hotel with a great location among pine woods at the southern end of Chryssí Ammoudiá, the most spectacular sandy beach on the island. Comfortable, reasonably-priced rooms, and a good place for a family holiday. Closed Oct-Apr. www.hotelmiramare.gr

THE DODECANESE

ASTYPALAIA Australia Studios

Péra Gialós, 85900 Tel 22430 61275 Fax 22430 61067 Rooms 15

Modern, open-plan hotel with a choice of rooms sleeping 2-3, and self-catering studios sleeping up to 4. Balconies have sea views and there is a tree-shaded garden. Below the hotel is a restaurant offering fresh fish and meat grills. The beach is 50 metres (164 ft) away. Closed Nov-Apr.

CHALKI Argyrenia

Nimporió, 85101 Tel 22460 45205 Fax Rooms 8

Located midway between Nimporió and Potamós beach is this small, unassuming, pension-style questhouse with simply furnished chalet-style rooms. Most rooms have terraces and there is a lovely, leafy garden. Numerous bars and restaurants within easy walking distance. Good value. Closed Oct-Apr.

309

; E 7 0 % €€€

E

EYOY ഭഭ

eee

ŧ



2 . I I I I I I I

N 😂 🕇 🗏 Y 🛛 🏹

2 . I I I I I I

EE

🖸 🔐 📩 🗏 Y 🛛 🏹 **FFF**



€€€

(F)

€)

Ø

Nimporió 85110 Tel 22460 45201 Fax 22460 45201 Rooms 3 This tiny questhouse has just one double and two twin-bedded rooms and is much in demand. Housed in an old-fashioned villa with red-tiled roof and large, simple rooms surrounding a shaded terrace-garden. There is a small sunbathing terrace. Rooms have fridges. Closed Oct-Apr. eee CHALKI Villa Praxithea Nimporió. 85110 Tel 22410 70172 Fax 22410 70175 Rooms 6 terrace for sunbathing. The upper rooms have harbour views. Closed Oct-Apr. www.villapraxithea.com KALYMNOS Galini Ð Póthia 85200 Tel 22430 31241 Fax 22430 31100 Rooms 14 This family-run pension has better than average facilities and overlooks Vathý Bay and the boatyard. Rooms are simple but comfortable and are good value for money. There is a pleasant terrace where breakfast is served and a restaurant for snacks and light meals. Closed Oct-Apr KALYMNOS Panorama Ð Póthia 85200 Tel 22430 23138 Fax 22430 23138 Rooms 13 Set back from the bustling seafront at Póthia, the Panorama lives up to its name with great views of the bay. Bedfast restaurant and there are many tavernas and cafés nearby. Closed Oct-Apr. Y O Y **KARPATHOS Amoopi Bay** (F) Amoopi, 85700 Tel 22450 81184 Fax 22450 81105 Rooms 65 A well-appointed but unassuming small hotel offering reasonably-priced accommodation. All rooms have a balcony 300 metres (984 ft) from sandy Amoopí beach. Closed Nov-Apr. www.alpatravel.com/karpathos/amoopi **KASTELLORIZO** Karnavo a 🏁 (F) Kastellórizo Town, 85111 Tel 22460 70626 Fax 22460 49266 Rooms 8 The most stylish and attractive place to stay on Kastellórizo, this lovingly-restored traditional building has four rooms, some with wooden balconies, and four self-catering apartments. Set on a cobbled square with palm trees and bougainvillea. A bathing ladder gives access to the harbour. 0 14 €€ **KASTELLORIZO** Mediterraneo 25 Martiou, Megísti, 85111 Tel 22460 49007 Fax 22460 49007 Rooms 9 huge suite on the ground floor. A bathing ladder gives access to clear blue water literally on the doorstep. Rooftop KOS Afendoulis (F) Evripidou 1, Kos Town, 85300 Tel 22420 25321 Fax 22420 25797 Rooms 23 rooms, Fairly guiet (by Kos Town standards) and a short walk from the good town beach. Breakfast and drinks are served in a lovely garden filled with jasmine and bougainvillea. Closed Nov-Apr. N 🔐 🕇 🗏 Y 0 🈤 KOS Karavia Beach €€€ Aginaropi, Marmári, 85300 Tel 22420 41291 Fax 22420 41215 Rooms 295 This vast, all-inclusive resort is favoured by Italian, German, Dutch and Belgian clientele. The resort offers a wide range of activities including boat trips and picnics on nearby islands such as Psérimos. Rate includes buffet breakfast, lunch and dinner, alcoholic and soft drinks, and watersports. Closed Nov-Apr. KOS Porto Bello Beach N 🕮 🕇 🗏 Y 🛛 🏹 €€€€ Kardámaina, 85302 Tel 22420 91217 Fax 22420 91168 Rooms 340

Billed as an 'ultra all-inclusive' resort, the luxury Porto Bello is located on a 5 km (3 miles) long beach, 2 km (1 mile) from Kardámaina. Rate includes buffet breakfast, lunch and dinner, snacks, drinks, non-motorised water sports, a wide range of land sports and live entertainment. Closed Nov-Apr.

KOS Grecotel Kos Imperial

Psalídi. 85300 Tel 22420 58000 Fax 22420 25192 Rooms 310

This hotel, 4 km (2.4 miles) from Kos town, is lavishly landscaped with free-form pools linked by flowing streams. Accommodation includes luxury villas, family suites, and double or twin rooms. All have a balcony or terrace and a choice of garden or sea views. There is a Thalassotherapy spa. Closed Nov-Apr. www.grecotel.gr

KOS Grecotel Kos Royal Park

Agios Geórgios, Marmári, 85300 Tel 22420 41488 Fax 22420 41373 Rooms 236

This well-appointed and well-located luxury resort on sandy Marmári beach, offers all-inclusive packages as well as standard rates. Facilities and activities include pools for adults and children, windsurfing, pedaloes, canoes, beach sports, and live entertainment. Bicycle rental and horse riding are available nearby. Closed Nov-Apr. www.grecotel.gr

CHALKI Captain's House

310

These two self-catering apartments sleep up to eight people and occupy an attractive seaside villa on the outskirts of Chálki's main village. Floors are traditional tile or wood, rooms are painted in pale pastel colours and there is a small

rooms are comfortable, modern and simply furnished and most have balconies. The hotel has a small bar and break-

or terrace, phone and satellite TV, and the hotel has its own garden restaurant (rates including dinner are negotiable).

One of the prettiest hotels in the Dodecanese, with colourful bedrooms in shades of blue and terracotta and a superb. terrace serving breakfast and, on request, dinner. Fine views across the beautiful bay. www.medterraneopension.org

A small, family hotel in the centre of Kos town with friendly, English-speaking management and comfortable, simple



1

Ð





KOS Louis Helios Beach

Kardámaina 85300 Tel 22420 91602 Fax 22420 91390 Rooms 108 Upgraded to 'A' (five star) category in 2001, this luxury resort on a semi-private beach is pleasingly aloof from the hubbub of Kardámaina. Excellent facilities and a wide range of activities for families. All-inclusive packages are available and the hotel offers a choice of sea, pool or mountain view rooms. Closed Nov-Mar, www.louishotels.com a ** ഭെള്ള I FROS The Nest Agia Marina, 85400 Tel 00 39 051 234 974 Fax 00 39 051 239 086 Rooms 1 Probably the most delightful place to stay on Léros, this luxury cottage, on a hillside between the harbour and the castle, has a double bedroom with platform bed, and a sofa bed. Beautifully decorated with silk and soft linen curtains. and fine views from the terrace over the bay. Minimum 7-night stay. Closed Nov-Mar. NISYROS Porfyris 7 0 ¥ R Mandráki 85303 Tel 22420 31376 Fax 22420 31176 Rooms 38 The most sophisticated option on Nísyros – a pleasant, reasonably-priced hotel set among citrus groves at Mandráki, close to the harbour. There are good views from the hotel terrace across to the coast of Kos and the tiny island of Gialíi Rooms are comfortable and simply furnished. Closed Oct-Apr PATMOS Artemis R Grikos 85500 Tel 22470 31555 Fax 22470 34016 Rooms 24 This small, resort-style hotel on the outskirts of the island's second largest seaside village offers rooms in a villagestyle array of whitewashed bungalows. Each room has its own balcony or terrace with views of the sea. Facilities are adequate and include satellite TV, direct dial phones and fridges. Closed Oct-Apr. PATMOS Asteri PP Merichas, Skála, 85500, Tel 22470, 32465, Fax 22470, 31347, Rooms 37 This pleasant, small family-run hotel overlooks Mérichas bay on the outskirts of Skála. Its rooms are comfortable and modern, 11 of them have been recently added to the original building. The hotel is in a quiet location within easy walking distance of the waterfront bars and restaurants, and ferry harbour. Closed Nov-Mar. PATMOS Blue Bav **★目Ⅰ●**♥ €€€ Skála, 85500 Tel 22470 31165 Fax 22470 32303 Rooms 27 A five-minute walk from the Skála ferry dock, the aptly named Blue Bay has a quiet location and is run by a friendly Greek-Australian family. Rooms are modern and comfortable, with twin beds, neutral furnishings and wooden shutters. Breakfast is served on the waterfront terrace. Internet access. Closed Oct-Apr. bluebayhotel@vahoo.com **≈**; = 1 • ₹ €€€€ PATMOS 9 Muses Sapsila, Gríkos, 85500 Tel 22470 34079 Fax 22470 33151 Rooms 9 Bungalow apartments with tiled floors and private balconies or terraces, plus fabulous views, snack bar, restaurant, baby sitting and wheelchair-accessible rooms. Gríkos, the nearest village with tavernas and a beach, is around 2 km (1 mile) away. Scooter rental and car parking available. Booking essential. Closed Nov-Apr. www.9muses-gr.com RHODES Mango Plateía Dorieos 3 (Old Town), 85100 Tel 22410 36957 Fax 22410 24877 Rooms 14 Situated on one of the Old Town's guieter squares. Mango is clean, cheap and cheerful with basic en-suite rooms with fridges. There is a roof terrace with views of the Old Town, broadband internet access and cheap drinks. A favourite with scuba divers and vachties. Five-minute walk from ferry quay. Closed Nov-Mar. www.mango.gr **RHODES** Paris Agíou Fanouriou 88 (Old Town), 85100 Tel 22410 26356 Fax 22410 21095 Rooms 20 Basic, affordable rooms surrounding a small courtyard in the heart of the Old Town. Single, twin and three-bed rooms, some en-suite, some with shared shower and WC. Within walking distance of the ferry harbour, and (after the bar closes) quiet at night. Plenty of places to eat and drink nearby. Closed Nov-Mar. **RHODES** Apollo 國口從 €€ Omirou 82, 85100 Tel 22410 32003 Rooms 6 This restored old house has bright, breezy rooms with four-poster beds – spend a bit extra for the more expensive top-floor rooms at the front which have wonderful Old Town views. Set in a guieter part of the Old Town with a pretty inner courtyard. Short walk to sights and shopping. Closed Nov–Apr. www.apollo-touristhouse.com **RHODES** Archontiko Angelou EEE Waterfront, Alínda, 85400 Tel 22470 22749 Fax 22470 24403 Rooms 8 Built in 1895, this lovely pink and white mansion has been prettily restored and is now a well-kept, family-run guesthouse with traditionally-furnished rooms. The questhouse is set in an attractive garden full of jasmine and geraniums. No restaurant but picnic lunches can be arranged. Short walk to beach. Closed Nov-Mar. www.hotel-angelou-leros.com **RHODES** Camelot **F** 0 PPP Themistokléous 18, 85100 Tel 22410 26649 Fax 22410 26549 Rooms 3

Small pension in a medieval building a short walk from the Old Town's busy main squares. Choice of simple double or triple rooms with en-suite WC and shower or twin rooms with separate toilet and shower. Pretty pebbled inner courtyard, lavish breakfasts and attractive surroundings. Closed Nov–Apr. www.camelothotel.gr

目 RHODES Domus Rodos <u>eee</u> Plateía Plátonos, Rhodes Old Town, 85100 Tel 2410 25965 Fax 2410 24766 Rooms 24 Good, quiet location on a square close to the centre of the Old Town. The building has antique features such as wooden ceilings and staircases, and rooms are simply furnished. No restaurant but several places to eat and drink just a few steps from the front door. Closed Nov–Apr. www.domusrodoshotel.gr **RHODES San Nikolis Hotel** ഭഭ Ipodamou, Rhodes Old Town, 85100 Tel 22410 34561 Fax 22410 32034 Rooms 18 Nestling under the walls of the Old Town is this charming, small hotel housed in an old Rhodian townhouse with stone walls covered with ivy and bougainvillea. Rooms are very comfortable, with antique furnishings, and some with balconies. Excellent views from the rooftop terrace. Closed Nov-Apr. www.s-nikolis.gr RHODES Aldemar Paradise Royal Mare and Paradise Village 🛛 🔃 🔛 📰 🚺 📰 🖉 eee Koskinoú 85100 Tel 22420 Fax 22420 Rooms 1270

This huge. all-inclusive resort. 6 km (3.5 miles) from Rhodes Town, combines two hotels, the five-storey Royal and the low-rise Paradise Village. There are nine pools, including two toddler pools, and a semi-private beach. Wheelchair access to all public areas plus five wheelchair-friendly poolside bungalows. Closed Nov-Mar. www.aldemarhotels.com

RHODES Annapolis Inn

28 Oktobriou and Jonos Dragoumi, Rhodes New Town, 85100 Tel 22410 24538 Fax 22410 31910 Rooms 44

This comfortable hotel in Rhodes New Town comprises 44 studios, suites and apartments with well-equipped mini-kitchens. All rooms have balconies and most have luxury bathrooms. Suites with wheelchair access are also available. Mini-market, 24-hour reception, www.annapolisinn.gr

RHODES Marco Polo Mansion

Agíou Fanouriou 40-42, Rhodes Old Town, 85100 Tel 22410 25562 Fax 22410 29115 Rooms 7

Gorgeously evocative of medieval Rhodes, with double and twin rooms in a superbly restored 16th-century Ottoman townhouse. Wooden floors, painted ceilings, gorgeous fabrics and a leafy inner courtyard where à la carte meals can be ordered. Closed Nov–Apr. www.marcopolomansion.web.com

RHODES Fashion Hotel Nikos Takis

Panetiou 26. Rhodes Old Town. 85100 Tel 22410 70773 Fax 22410 24643 Rooms 4

Colourful and stylish new hotel in the Old Town, owned by two of Greece's best known fashion designers. Great location next to the Palace of the Grand Masters. Suites have four-poster beds, carved wooden furniture, embroidered silk soft furnishings and luxury bathrooms. Views over the Old Town. www.nikostakishotel.com

RHODES Melenos Lindos

Líndos, 85107 Tel 22440 32222 Fax 22440 31720 Rooms 12

Located in the village centre, Melenos is a haven of style and luxury. Its white, village-style rooms, with wooden furniture and comfortable platform beds, are in true Lindian style. There are flower-filled terraces and a fine rooftop restaurant. Closed Nov-Apr. www.melenoslindos.com

RHODES Rodos Palace

Leofóros Triádon, Ixia, 85100 Tel 22410 25222 Fax 22410 25350 Rooms 470

Built in the 1960s and completely renovated in 2001, the Rodos Palace is the island's flagship luxury hotel. Rooms and suites surround a central 20-storey tower with world-class views from the upper floor rooms. Choice of bars and restaurants, indoor and outdoor pools, excellent leisure and business facilities. www.rodos-palace.gr

RHODES Rodos Park Suites

Riga Fereou 12, 85100 Tel 22410 24612 Fax 22410 24613 Rooms 60

The most luxurious hotel in Rhodes New Town, the Rodos Park Suites was opened in 1962 and was completely rebuilt in 2002. Excellent facilities including a fine pool and courtyard, a good restaurant, stylish bar, and rooms with modern facilities including satellite TV and internet access. 24-hour room service. www.rodospark.gr

SYMI Les Catherinettes & Marina Studios

Harani, Sými town, 85600 Tel 22460 71671 Fax 22460 72698 Rooms 12

A lovely old mansion overlooking the harbour (with a traditional taverna at street level). All twin rooms have fridges. high coffered and painted ceilings, tall windows and small balconies with views. Across the narrow alley, the studios and apartments sleep 2-4 and have fully-equipped kitchens and verandas. Closed Oct-Apr. marina-epe@rho.fortnet.gr

SYMI Alvki

Waterfront, Sými town, 85600 Tel 22460 71665 Fax 22460 71655 Rooms 15

A delightful converted ship-owners' mansion right on the waterfront. The bedrooms do not live up to the grandeur of the lobby, but the best have balconies and lovely harbour views. Café-terrace on the water's edge, and a bathing ladder gives access to the clean water of the harbour. Quiet location. Closed Oct-Apr.

TELENDOS On the Rocks

Chochlakas, Télendos, 85200 Tel 22430 48260 Fax 22430 48261 Rooms 3

Three comfortable rooms with balconies overlooking the neighbouring island of Kálymnos. On the Rocks is situated right on the beach and has an excellent fish restaurant and small friendly bar. Only for those seeking real island peace and quiet. Closed Oct-Apr.

Key to Price Guide see p302 Key to Symbols see back cover flap

EY 🛛 🏹

☆ ★ ■ Y Ø

YB







€€

YOK



EEE

EEE

EEEE

THE CYCLADES

AMORGOS Aegialis

On hillside above Aigiáli Village, 84008 Tel 22850 73393 Fax 22850 73395 Rooms 48

This is the smartest hotel in Aigiáli and boasts fine views of the sea and nearby islands from its hillside location. Ideal setting for a peaceful holiday with sandy beaches and village tavernas within walking distance. A good base for exploring Amorgós, www.amorgos-aegialis.com

AMORGOS Lakkí Village

Lakkí Beach, Aigiáli, 84008, Tel 22850, 73506, Fax 22850, 73244, Rooms 67

Delightful village of double rooms, suites, bungalows and family apartments in blue and white split-level buildings surrounding a garden of flowers and organic vegetables (served in the hotel's own taverna). Children's playground and shallow, clean sandy beach nearby. Shuttle bus to barbour, Closed Nov-Apr. www.lakkivillage.gr

ANDROS Eleni Mansion

Empirikou 9, Chóra, 84500 Tel 22820 22270 Fax 22820 22294 Rooms 8

A fine example of an Andros sea-captain's mansion, converted into a cosy hotel with single, twin and triple rooms. Rooms have tall ceilings and windows, wood floors, dark furniture and pink soft furnishings. Only the upstairs rooms have views, one room has its own roof terrace, and all have a small fridge. Closed Oct-Apr. www.elenimansion.gr

ANDROS Paradise Andros

Chóra, Andros, 84500 Tel 22820 22187 Fax 22820 22340 Rooms 44

This elegantly appointed hotel is set in a gracious Neo-Classical building with an ornate interior of antigues. chandeliers and mirrors. The hotel is favoured by well-off Athenians and is situated on the outskirts of Andros town. 700 metres (2,300 ft) from the beach. Good restaurant and attentive service. Closed Nov-Mar. www.paradiseandros.gr

ANTIPAROS Lilly's

Chóra, Antíparos, 8400	7 Tel 22840 61411	Fax 22840 28328	Rooms 15
------------------------	--------------------------	-----------------	----------

Tiny Antíparos is where you go to escape the summer bustle of neighbouring Páros and Lilly's is the perfect retreat. Twin and double rooms, self-catering apartments, and two cottages sleeping up to four people are set around a small pool and garden with palm trees. The Cycladic-style rooms are bright and breezy. Closed Oct-Apr. www.lillvisland.com

FOLEGANDROS Kifines tou Aegaiou

Chóra 84011 Tel 22860 41274 Fax 22860 41274 Rooms 8

Three studios sleeping up to four people and one split-level apartment sleeping up to five, amid fields just outside Chóra. All have basic kitchenettes and are prettily decorated in blues and yellows. Breakfast is served on the terrace and Chóra, 500 metres (1,640 ft) away, has plenty of restaurants, bars and cafés. Closed Nov–Apr. www.kifines.gr

FOLEGANDROS Anenomylos

Chóra, 84111 Tel 22860 41309 Fax 22860 41407 Rooms 17

This immaculate, clifftop complex of cottage apartments has views to match any in the Aegean. Each studio has a traditional stone platform bed and separate sitting area. The views from each balcony are stupendous. There is a small bar beside a circular pool. Closed Nov-Apr. www.anenomilosapartments.com

IOS Liostasi los

Germanoli, Chóra, 84001 Tel 22860 92140 Fax 22860 92680 Rooms 27

This stylish but affordable little resort is a good choice on budget-conscious los. There is a great pool with deck and bar, and all the rooms have balconies or verandas with harbour views. The nightlife of Chóra is just 1 km (0.5 miles) away. No extra charge for children under four sharing with parents. Closed Nov–Apr. www.liostasi.gr

KEA Brillante Zoi

Korissía, 84002 Tel 22880 22685 Fax 22880 22687 Rooms 22

An attractive small hotel on the way to one of Kéa's better beaches and favoured by a clientele of Athenian weekenders. Rooms are large with colourful tiled bathrooms and a choice of sea and mountain views. Joulis Village, 5 km (3 miles) away, has bars and tavernas. www.hotelbrillante.gr

KEA Keos Katikies

Korissía, 84002 Tel 22880 21661 Fax 22880 21659 Rooms 15

Beautiful sunset views from the west-facing rooms of this tiny, friendly hotel. Rooms with verandas or balconies overlook the bay and natural harbour below. The small café-bar, where breakfast and snacks are served, also has a fine panoramic outlook. Closed Oct-Apr. www.keos.gr

KYTHNOS Kalypso

Loutrá, 84006 Tel 22810 31418 Fax 22810 31163 Rooms 12

Set above the village of Loutrá, with its beach and hot springs, the Kalypso offers twin and double-bedded rooms, some with basic self-catering facilities including two-ring cooker and fridge. The building is in traditional Cycladic style, with stone, white plaster and blue woodwork. Tavernas and cafés nearby in Loutrá. Closed Oct–Apr.

€€



PP

E

E

€£

€)

€€€

€€€€

€€€

€)

; = 7 0 ¥

; E 7 0 ¥

e : :

🚔 Y 0 🏋

2 . T T T T T T T



Ø 🗏 🕴

Loutrá Beach 84006 Tel 22810 31276 Fax 22810 31600 Rooms 20

Well-appointed, small apartment complex near the beach and Kýthnos's natural hot springs. The springs attract a steady flow of Greek sufferers from arthritis, rheumatism and other ailments, so the rooms have better than usual wheelchair access Family suites, twins and doubles with sea views. Closed Nov-Apr. www.porto-klaras.gr

MILOS Seagull Apartments

Provatas, 84801 Tel 22870 23183 Fax 22870 22294 Rooms 12

Newly-built collection of apartments in Cycladic village-style cottages with wooden balconies. whitewashed terraces. and views of the village and the sea. Single, double and family apartments available, each with a fully-equipped kitchenette, Lagada beach is 100 metres (328 ft) away. Closed Oct-Apr.

MILOS Alba

314

Adámas 84801 Tel 22870 23239 Fax 22870 23239 Rooms 5

Tiny, affordable and friendly, with stylish studios. Rooms have tiled floors, gueen-sized beds, good bathrooms and a fully equipped mini-kitchen. Each has its own terrace with white sun umbrellas and wide views of the bay. Very good value for money. Closed Oct-Apr

MILOS Popi's Windmill

Off main square. Trypití. 84801 Tel 22870 22286 Fax 22870 22396 Rooms 8

Popi's Windmill is a luxuriously converted windmill sleeping up to five people on three levels, with veranda and views towards Adamas port. There is a separate living room, dining room and kitchen, shared WC and shower room (but no bath) and twice-weekly maid service. Closed Sep-Jan.

MYKONOS Pension Matina

Chóra, 84600 Tel 22890 23049 Fax 22890 26423 Rooms 40

Situated on the outskirts of Mýkonos town, this small hotel complex has all modern conveniences including a goodsized swimming pool and rooms with air conditioning and balconies. Built in typical mock-Cycladic style, it is within walking distance of the restaurants and shops of Chora. Closed Oct-Apr. www.pension-matina.gr

MYKONOS Rohari

Rohari, Chóra, 84600 Tel 22890 23107 Fax 22890 24307 Rooms 60

This mid-sized hotel on the outskirts of Mýkonos Town has light and breezy rooms, and views overlooking the white roofs of the village and the harbour. Relatively quiet, though some noise from the main road, and just under 1 km (0.6 miles) from the ferry port. Closed Nov-Mar.

MYKONOS Belvedere

Skoli Kalon Technon, Rohari, Chóra, 84801 Tel 22890 25122 Fax 22890 25126 Rooms 50

A pleasant boutique hotel with friendly, professional service. Rooms are in whitewashed buildings with green-painted shutters, those at the front look out over the roofs of Mýkonos Town to the sea. Good restaurant and bar, modern facilities including satellite TV. Quiet at night, but some traffic noise from main road at rear. www.belvedere.com

MYKONOS Cavo Tagoo

Thesi Tagkou, Mýkonos, 84600 Tel 22890 23692 Fax 22890 24923 Rooms 72

Located on a hillside about 2 km (1 mile) from the centre of Mýkonos Town. Cavo Tagoo stands in splendid isolation away from the bustle of the island capital, but within a short drive of its shops, restaurants and nightlife. Built in village style, with white walls and blue woodwork. Shady eucalyptus trees and fine views. Closed Nov-Mar. www.cavotagoo.gr

MYKONOS Villa Konstantin €€€ Agios Vassílios, Chóra, 84600 Tel 22890 26204 Fax 22890 26205 Rooms 14 Fine hillside location overlooking Mýkonos Town, with flagstoned paths and a courtyard filled with geraniums and

jasmine. A mix of apartments, double and triple rooms, all self-catering with fridge and small cooker. Each room has its own balcony or miniature terrace. Closed Oct-Mar. www.villakonstantin.com

MYKONOS Zorzis

Kalogeras, Chóra, 84600 Tel 22890 22167 Fax 22890 24169 Rooms 10

A charming small hotel with lots of individual style, located in the centre of Mýkonos town but on a quiet pedestrian street. The rooms have luxury en-suite shower and WC with power shower, Louis XV antique beds, beamed ceilings and roof fans. Small terrace on the street and another, more secluded, at rear, Closed Nov–Mar, www.zorzishotel.com

MYKONOS Mykonos Theoxenia

Chóra, 84600 Tel 22890 22230 Fax 22890 23800 Rooms 52

Stylish and colourful hotel operated by the Louis group. Designer rooms with luxury bathrooms and balconies overlooking the bay or the huge pool. Located beside the town's famous row of windmills, five minutes walk from the centre. Excellent service, good food and pleasant atmosphere. Closed Nov-Mar. www.mykonostheoxenia.com

MYKONOS Princess of Mýkonos

Agios Stéfanos, 84600 Tel 22890 24713 Fax 22890 23031 Rooms 38

Situated on one of the island's most exclusive beaches, 4 km (2.5 miles) from Mýkonos town, this hotel is chic and stylish. Its small size allows for personal, attentive service and, like most Mýkonos hotels, it is designed in mock-Cycladic style. The pool is on the small side, but the beach is nearby. Closed Nov-Mar. www.princessofmykonos.gr

KYTHNOS Porto Klaras

† † †

Ø 0 😤

Ð

Ð

€€

€€€

€)

€€€

€€€

€€€€







I Y 🛛 🏹



Ð

MYKONOS Mýkonos Grand Agios Ioánnis, 84600 Tel 22890 25555 Fax 22890 25111 Rooms 107 One of the very best hotels on Mýkonos, the Mýkonos Grand overlooks Agios Ioánnis Bav. Two-storev. village-style building with whitewashed walls, arches and terracotta pots full of flowering shrubs. Rooms are light and airy and very well-furnished. Excellent service and equally good food. Closed Nov-Mar. www.mykonosgrand.gr NAXOS Castro 0 19 E Kástro, Chóra, 84300, Tel 22850, 25201, Fax 22850, 25200, Rooms 2 Book well in advance to stay in one of the two apartments in this old whitewashed building inside the ramparts of the old Venetian town. Each has basic self-catering facilities and is furnished with antiques. Shared sun terrace and views over the roofs of the old town. Closed Nov-Apr NAXOS Chateau Zevgoli 0 뚵 eee Bourgos, Chóra, 84300 Tel 22850 25201 Fax 22850 25200 Rooms 9 Wonderfully atmospheric with whitewashed rooms in an old island home that overlooks a tiny flower-filled courtyard. The rooms are small but cosy and furnished with island antiques - stripy rugs and old wooden beds. Rooftop terrace with super views across the harbour. Closed Nov–Mar. €€€ NAXOS Grotta Náxos town, 84300 Tel 22850 22101 Fax 22850 22000 Rooms 40 Beautifully situated on a headland north of the Venetian Kástro, this hotel is built in the same style as the medieval castle and enjoys good views of the whitewashed town and the sea. Rooms are neutrally decorated, with traditional striped rugs and bedspreads, and have satellite TV and fridge. www.hotelgrotta.gr NAXOS Kavos €€€€ Agios Prokopios, 84300 Tel 22850 23355 Fax 22850 26031 Rooms 19 Located on one of the best beaches in the Aegean, Kavos offers a collection of excellent value studios, apartments and suites with self catering facilities. Rooms are in simple white cottages, surrounded by greenery, and each has painted furniture and galleried bed spaces. Closed Nov-Mar. www.kavos-naxos.com 図目 PAROS Dina Main shopping street, Paroikia, 84400 Tel 22840 21325 Fax 22840 23525 Rooms 8 A small and friendly establishment, centrally placed on a bustling street in the heart of Paroikiá. Rooms have wrought iron balconies and fridges and some look out over the village rooftops or across to the old church of Agia Triada. Affordable comfort, plain clean rooms. Closed Nov-Apr. www.hoteldina.com PAROS Anthippi **E** Paroikiá, 84400 Tel 22840 21601 Fax 22840 21601 Rooms 9 This pretty guesthouse is a bargain, with rooms decorated in beachcomber style - shells, model boats, driftwood and other finds from the sea – with mural paintings and beamed ceilings. Lots of greenery on the garden terrace and a small bar by the pool. Closed Oct–Apr. **www.anthippi.com** PAROS Heaven Naoussa **☆ ★ ■ Y 0** €€€ Náousa, 84401 Tel 22840 51549 Fax 22840 51575 Rooms 9 Not far from the centre of Náousa, this complex of rooms in traditional-style stone cottages surrounds a walled pool. Rooms are light, airy, prettily decorated and furnished. Two self-catering apartments are also available by the week. Harbour-side shops and restaurants are just a couple of minutes' walk away. Closed Sep-May. www.heaven-naoussa.gr PAROS Lefkes Village # I Y 0 😤 €€€ Léfkes, 84400 Tel 22840 41827 Fax 22840 42398 Rooms 20 Great location in the hills of Páros – some way from the beach but with a gorgeous pool and magnificent views to compensate. Neo-Classical style villas with spacious rooms, each with balcony, and four-poster beds. Set in lush gardens and with its own guirky museum of island life. Closed Oct-Apr. www.lefkesvillage.gr **PAROS Petres** # I Y 🛛 🏹 €€€ Agios Andréas, Náousa, 84401 Tel 22840 52467 Fax 22840 52759 Rooms 17 The rooms here have high, beamed ceilings, whitewashed walls, big brass beds and antique wardrobes. Those at the front look out over the bay, others over lush gardens or a large pool surrounded by greenery. Snack bar, tennis court and gym. The beach is only a few steps away. Closed Oct-Apr. www.petres.gr 🔐 🕇 🗏 Y 🛛 🏹 €€€€€ PAROS Astir of Páros Kolympithres, 84400 Tel 22840 51976 Fax 22840 51985 Rooms 57 Luxury is the hallmark of this village-style resort next to one of Paros's best beaches. The resort is set in lush tropical grounds full of bougainvillea and palm trees. There is a children's pool, sauna, putting green, tennis courts, choice of bars and restaurants, art gallery, shuttle bus to Paroikia and even a heli-pad. Closed Nov-Apr. www.astirofparos.gr

MYKONOS Semeli

Robari Chóra 84600 Tel 22890 27466 Fax 22890 27467 Rooms 62

A very attractive hotel with the atmosphere of a private manor house. Rooms and public areas are beautifully light and breezy, decorated in off-white and pale green shades. Four-poster beds in some rooms, Large pool in a walled courtery full of shrubs and notted flowers 500 metres (1 640 ft) from the beach. Closed Oct-Apr

SANTORINI Keti

Thíra, 84700 Tel 22860 22324 Fax 22860 22380 Rooms 7

Just off the steep steps that lead from Thira Town to the harbour below, Hotel Keti shares the same stunning crater view as the much more costly boutique hotels elsewhere on the island. The whitewashed rooms have arched ceilings, marble floors and are simply furnished and decorated. Closed Oct–Apr. www.hotelketi.gr

SANTORINI Chelidonia

Oía, 84702 Tel 22860 71287 Fax 22860 71649 Rooms 16

Collection of nine traditional "cave-houses" restored by the owners since the early 1980s and now comprising a choice of two studios and seven houses sleeping up to four. Each has a private balcony and all are decorated in dazzling white, blue woodwork and splashes of yellow. Views to match any in Oia. www.chelidonia.com

SANTORINI Chromata

Imerovígli, 84700 Tel 22860 24850 Fax 22860 23728 Rooms 22

Dazzlingly colourful, with rooms decorated in hot pink or cool turquoise, and mock-leopard and zebra prints. A clear plexiglass platform spans the pool, and a table can be set on it for a floodlit dinner. Rooms are set in tiers, with small terraces. Under the same management as Katikies in Oia. Closed Nov-Mar. www.chromata-santorini.com

SANTORINI Artemis Villas

Imerovígli, 84700 Tel 22860 22712 Fax 22860 23638 Rooms 10

Friendly, affordable complex of Santorinian skaftes (cave houses), on the lip of the famous caldera and with the requisite soaring views over the crater and its islands. Rooms are whitewashed and have private balconies, furnishings are a mix of antique and modern. The sunset views are as good as any on Santorini. www.artemisvillas.gr

SANTORINI Esperas

Oía, 84702 Tel 22860 71088 Fax 22860 71613 Rooms 20

Superb sunset views and bedrooms tunneled into the cliffside are features of this wonderful collection of studios, suites and villas. All en-suite, but shower rooms are small; each unit has a fridge and kitchenette. Apartments have gallery beds, villas have two bedrooms. An excellent pool with shady grottoes. Closed Nov–Mar. **www.esperas.gr**

SANTORINI Katikies

Oía, Santoríni, 84700 Tel 22860 71401 Fax 22860 71129 Rooms 22

Stunning views from the horizon pool make this the best hotel on Santoríni. The elegantly-appointed, traditional cave-rooms are whitewashed, each has a private terrace, some terraces also have whirlpools. Fine restaurant and attentive service. Closed Nov–Apr. www.slh.com

SANTORINI Notos Therme & Spa

Vlycháda, 84703 Tel 22860 81115 Fax 22860 81266 Rooms 28

Marvellous hillside location with views over the vineyards of Santorini and its spectacular crater. Rooms are luxuriously but simply appointed in a mix of double or twin, superior double, junior and senior suites. Lovely poolside bar and outstanding programme of health and beauty therapeutic treatments. Closed Oct-May. www.snotos.com

SANTORINI Perivolas

Oía, 84702 Tel 22860 71308 Fax 22860 71309 Rooms 19

This is one of the boutique hotels which put Oia on the style map and it is immaculately designed and decorated with service and facilities to match. Some rooms have private whirlpool or plunge pool and there is a superb infinity pool overlooking the caldera. Gournet restaurant. Closed Nov–Mar. www.perivolas.gr

SANTORINI Sun Rocks

Firostefani, 84700 Tel 22860 23241 Fax 22860 23991 Rooms 25

Strictly for romantic couples, Sun Rocks is one of the classiest operations on Santorini, with four-poster beds in whitevaulted rooms, a pretty pool with breathtaking views, a pleasant bar from which to relish the scenery, and two excellent restaurants. Service to match, but it is a steep 150-step climb to the car park. Closed Nov-Mar. **www.sunrocks.gr**

SANTORINI Zannos Melathron

Pýrgos, 84700 Tel 22860 28220 Fax 22860 28229 Rooms 9

Superbly opulent hotel housed in a 19th-century mansion and retaining original features such as fine murals and painted ceilings. Located in the quiet village of Pýrgos, the hotel enjoys views of the surrounding vineyards from its terraces. Large rooms and suites. Caviar on the menu and fine cigars and vintages in the bar. Closed Oct–Apr. www.zannos.gr

SIFNOS Noble Apartments

Kástro, Sífnos, 84003 Tel 62589 6953 Fax 13105 455140 Rooms 1

An authentic Sifniot village home, sleeping up to 3 people. Whitewashed stone walls, olive wood furniture, striped island fabrics and small but well-equipped kitchen. Available only by the week, but a unique island experience and good value for money. Must be booked well in advance. **www.nobleapartments.com**

SIFNOS Aperanto

Fáros, Sífnos, 84003 Tel 22840 71473 Fax 22840 71473 Rooms 9

Fabulous and affordable guesthouse with a great location in a charming village. Rooms are attractively furnished with iron or platform beds and decorated with island ceramics and some antique furniture. Peaceful village with a handful of tavernas. The guesthouse is a short walk away from Apokoftos beach. Closed Oct–Apr.

ay. www.snotos.com



Y 0 12







€€



€

€€



CHANIA Amfora

This 13th-century Venetian mansion has tastefully appointed rooms and a charming roof terrace overlooking Chania's picturesque harbour. Situated in the heart of Chania's old guarter, on a mostly traffic free street just a few steps from the waterfront with its numerous restaurants, shops and bars

CHANIA Villa Andromeda

Venizelou 150, 73133 Tel 28210 28300 Fax 28210 28303 Rooms 8

Parodos Theotokopoulou 20, 73131 Tel 28210 93224 Fax 28210 93226 Rooms 21

Oozing period dignity, this 19th-century building was once the German consulate. There are eight plainlyfurnished suites. The grand sitting rooms, by contrast, glow with yellow stucco. Large pool and terrace outside. I ocated 2 km (1 mile) from the harbour front. Closed Nov–Mar, www.villandromeda.gr

CHANIA Casa Delfino

Theofanou 9 73100 Tel 28210 87400 Fax 28210 96500 Rooms 22

One of the most stylish and luxurious boutique hotels in Crete, with beautifully designed and furnished rooms and suites surrounding a fountain courtyard. Originally an aristocrat's mansion, Casa Delfino has gleaming marble floors and serves truly splendid buffet breakfasts. The penthouse suite has barbour views www.casadelfino.com

CHANIA Metohi Kindelis

Perivólia. Chaniá. 73100 Tel 28210 41321 Fax 28210 43930 Rooms 2 apartments

Inside are cool marble floors, wood-burning fireplaces for cooler evenings, fully equipped kitchens and luxurious bathrooms. Extras include satellite TV and DVD players. www.metohi-kindelis.gr

CHANIA Perle Roi Hotel and Health Spa

Stavrós, Akoritíri, 73100 Tel 28210 39400 Fax 28210 39650 Rooms 126

comfortable rooms and suites, bars, a good restaurant, and an indoor heated pool as well as an outdoor pool. The nearest beach is at Stavros, 4 km (2.5 miles) from the hotel. Closed mid-Oct–Mar. www.perle-spa.com

CHERSONISOS Creta Maris

Chersónisos, 70014 Tel 28970 27000 Fax 28970 22130 Rooms 180

This is one of the area's longest established luxury resort complexes, with comfortably appointed bungalows in wellmaintained grounds. Facilities and service are excellent, with a choice of bars, restaurants and activities. The resort even has its own outdoor theatre and open-air cinema. Good facilities for children. Closed Nov-Mar. www.maris.gr

CHERSONISOS Galaxy Villas

Agiou Konstantínou, Koutouloufari, 70014 Tel 28970 22910 Fax 28970 21074 Rooms 53

palm trees and is only 1 km (0.6 miles) from Chersónisos. Each villa has a private veranda or patio with sea or mountain views. Facilities include children's playground, billiards and TV room. Closed Nov-Mar. www.galaxy-villas.com.gr

ELOUNTA Eloúnda Island Villas

Kolokytha, 72053 Tel 28410 41274 Fax 28410 41276 Rooms 30 in 10 apartments

Modern split-level apartments with basic self-catering facilities on their own island, connected with mainland Eloúnta by a bridge. Attractive terraces with beautiful views out to sea and a tiny, virtually private beach, as well as a tennis court. The bars and tavernas of Elounta are a 5–10 minute walk away. Closed Nov-Mar. www.eloundaisland.gr

ELOUNTA Eloúnda Beach Hotel

Eloúnta, 72053 Tel 28410 63000 Fax 28410 41373 Rooms 258

scattered around a picturesque headland and a private beach. Excellent water sports, fine dining, very attentive service. Closed Nov-Mar. www.eloundabeach.gr

ELOUNTA Eloúnda Mare Hotel

One of Greece's most luxurious resort hotels, with a mix of suites and villas set in lush grounds. Facilities include a choice of bars and restaurants, watersports and in-room extras such as satellite TV and DVD players. There is also

IERAPETRA Eden Rock

Very comfortable, mid-range hotel on a quiet beach, close to Galíni village and 15km (9 miles) west of lerápetra Town. Accommodation is a mix of rooms with balconies, self-catering studios and apartments, and one grand villa.

IRAKLEIO Lato Hotel

Epimenidou 15, 71202 Tel 28102 28103 Fax 28103 34955 Rooms 58

Formerly comfortable but undistinguished, the Lato – in the centre of the old town – has been reborn as Irákleio's first boutique hotel. Its rooms are stylish with balconies, terraces or glassed-in mini-conservatories, satellite TV and internet access. There is also a roof garden, mini-gym and sauna. www.lato.gr

7 () ***** EEEE Each of these superb villa apartments within a large Venetian farmhouse has its own pool, set in huge, lush gardens. Opened in 2002, the Perle Roj offers a range of health and beauty programmes, good facilities for children. 📾 📩 🗏 Y 🛛 🦉 PPP 2 . I I O 😤 €€€€ A low-rise resort of apartments, built in traditional style using natural materials. The resort is surrounded by lawns and 0 12 (E)(E) The "grande dame" of Greek resorts, the Eloúnda Beach offers luxurious villas – some with private pools – €€€€€ Eloúnta, 72053 Tel 28410 41102 Fax 28410 41307 Rooms 215 suites and villas a golf course and other activities nearby. Excellent service. Closed Nov-Mar. www.eloundabeach.gr N 🗮 🕇 🗏 Y 0 🎽 €€€ Agia Fotiá, 72200 Tel 28420 61723 Fax 28420 61734 Rooms 100 Rooms have satellite TV and the hotel is just a short walk from the beach. www.edenrock.gr €€€€

***** 0 * €€€€



€€€€





RETHYMNO Palazzo Vecchio

New meets old in this 15th-century townhouse which has been converted into a stylishly grand modern hotel with inroom facilities including satellite TV, mini-kitchen and full-sized bathrooms (a rarity in most historic hotels in Réthymno). Pleasant courtvard bar with fountain, attentive service, central location, Closed Nov–Mar, www.palazzovecchio.gr

RETHYMNO Avli Suites Hotel

Xanthoudidou 22, 74100 Tel 28250 32690 Fax 28250 32693 Rooms 7

Iroon Polytechniqu/Melissingu, 74100 Tel 28310 35351 Fax 28310 25479 Rooms 23

Seven colour-themed suites in an old Venetian mansion, above a good restaurant. The hotel opened in 2005 and the rooms have modern facilities including satellite TV and internet access. There are great views from the roof terrace, which also has a whirlpool big enough for ten people. Closed Nov-Mar.

SPILL Green Hotel

Spili 74100 Tel 28320 22225 Fax 28320 22225 Rooms 11

This small, simple hotel, in the centre of Spili, offers basic twin-bedded rooms with en-suite shower and WC, and balconies that overlook the main square of the village. In summer, the hotel is made colourful by huge tubs of geraniums. Services include sauna massage and aromatherapy. Closed Nov–Mar maravelh@otenet.gr

SPILI Villa Panorama

Agia Paraskeví, Kerames, 74053 Tel 21080 49602 Fax 21080 49602 Rooms 5 in 2 apartments

This sturdy stone house has sweeping views over the Libyan Sea from its perch high above the south coast of Crete. Each apartment has a large living room, fully-equipped kitchen (with washing machine), and simply decorated bedrooms. There are shops and tavernas nearby at Spíli. Agia Fotiá or Kerames, www.villapanorama-crete.gr

STALIDA Villa Anna

PO Box 29. Stalida, 70014 Tel 28970 31506 Fax 28970 31985 Rooms 16

This small apartment complex offers excellent value for money, with a large pool and in-room facilities including mini-bar, safe and refrigerator. There is a snack bar, pool bar and breakfast room, and some rooms have sea or mountain views while others overlook the pool and garden. Closed mid-Oct-Apr. www.villamary-anna.gr

VLATOS Milia Traditional Settlement

Vlátos, 73012 Tel 28220 46774 Fax 28220 51569 Rooms 14

Perched high in the mountains of Crete's wild west, this village of traditional stone cottages is a comfortable place to stay, with simple rooms featuring stone floors and old wood furniture. The restaurant serves great traditional food and local wine. The surrounding scenery is stunning. www.milia.gr

ATHENS

AIRPORT Sofitel Athens Airport

Eleftheríos Venizélos International Airport, 19019 Tel 21035 44000 Fax 20135 Rooms 350

The most convenient overnight stop for those flying in late or leaving early, and used mainly by business travellers. Facilities include indoor pool, gym, restaurants, a bar, and business centre. All rooms have internet connection. Good value for money for leisure travellers too. Three non-smoking floors. www.sofitel.com

EKALI Life Gallerv

Thisseos 103, 14565 Tel 21062 60400 Fax 21062 29353 Rooms 30

This ultra-stylish boutique hotel in Ekali, northwest of the centre, is a member of the Small Luxury Hotels consortium. Its rooms and suites have been individually designed and all have state of the art facilities. The hotel also has two pools and boasts a very good restaurant. Book well in advance. www.slh.com

KIFISSIA Kefalari Suites

Pendelis 1, 14562 Tel 21062 33333 Fax 21062 33330 Rooms 13

Quirky, colourful and luxurious, with themed suites in an eccentric 19th-century mansion. Suites have mini-kitchens, luxury bathrooms, and modern facilities including wireless internet connection. Most have their own balcony or veranda. The shared rooftop terrace features a whirlpool tub. www.kefalarisuites.gr

KIFISSIA Pentelikon

Deligiannis 66, 14562 Tel 21062 30650 Fax 21080 10314 Rooms 44

An opulent hotel in a grand Neo-Classical palace in fashionable Kefalari, on the outskirts of Kifissiá. Room facilities include PC and fax modem, internet access, satellite TV and mini-bar. The hotel is set in luxurious gardens and boasts one of Greece's few Michelin-starred restaurants, Vardis. www.pentelikon.gr

KOLONAKI Saint George Lycabettus

Kleomenous 2, 10675 Tel 21072 90711 Fax 21072 90439 Rooms 162

This excellent hotel is a well-kept secret and can be good value for money in off-peak season. Located beneath Lykavittós Hill at the top end of Kolonáki, its rooftop pool terrace has super views, as does Le Grand Balcon restaurant. The service here is old-fashioned and attentive. The main sights are within walking distance.

Key to Price Guide see p302 Key to Symbols see back cover flap









E

€€€€

€€€

LAGONISSI Grand Resort Lagonissi

Kilometre 40 Athens-Solunio Highway 19010 **Tel** 22910 76000 **Fax** 22910 24514 **Rooms** 230 The grounds of this luxurious resort cover more than 120 acres of beach and gardens and offer a choice of rooms, suites with private beach decks and villas with heated pools. Facilities include whirloool spas. DVD players and nine restaurants and bars. Limousine, vacht and executive jet charter service available, Closed Nov-Mar, www.grandresort.gr **OMONIA** AmarvIlis Ð Veranzerou 45/Septembríou 3, 10432 Tel 21052 38783 Fax 21052 25954 Rooms 57 This C-class city hotel is a real bargain for those on a short stay in Athens. Rooms have modern facilities including TV and direct dial phone, and all have a balcony. Luggage storage facilities also available. There is a small bar and breakfast room. Close to metro stations for connections to Piraeus. www.holidavcity.europe.com/amaryllis-athens **PLAKA Acropolis View** Ð Webster 10 11742 Tel 21092 17303 Fax 21092 30705 Rooms 32 Comfortable hotel conveniently close to the Acropolis and Pláka, but far enough away to escape most of the late night noise. Some rooms have a view of the Acrophis, most have balconies and there is a roof garden. Affordable and competently managed PLAKA Parthenon Nill Ð Makri 6 11742 Tel 21092 34594 Fax 21092 35797 Rooms 79 Close to the Acropolis metro station, this is one of the best-value and most convenient hotels in the heart of Athens, Rooms have satellite TV, minibar, trouser press, internet connection and tea and coffee-making facilities, There is a bar and restaurant, but is also close to many cafés, bars and tavernas in the area. €€ **PLAKA Acropolis House** Kodrou 6-8, 10558 Tel 21032 227237 Fax 21032 44143 Rooms 19 This venerable pension has painted ceilings and lots of atmosphere to make up for its slightly old-fashioned facilities. It also has an excellent location for those who want to be in the heart of Pláka with its many bars and tavernas. Good value and very popular – booking essential. PLAKA Art Gallerv **E** Erechthiou 5, 11742 Tel 21092 38376 Fax 21092 33025 Rooms 22 Affordable, friendly, family-run pension on a guiet street within easy walking distance of the Acropolis and Pláka. Some rooms have balconies from which you can see the Parthenon and public areas are decorated with original paintings. Single, twin and triple rooms available. Helpful, Greek-Canadian management. 🔃 📩 🗏 Y 🛛 🏹 <u>e</u>e PLAKA Magna Grecia Mitropoleos 54, 10563 Tel 21032 40314 Fax 21032 40317 Rooms 10 Remarkably good value for a four-star boutique hotel, and in an excellent location for a few days exploring the sights of Athens. Simply furnished and attractively decorated in neutral colours. Wooden floors add a homely touch, as do the original paintings that adorn each room. 24-hour reception and room service. www.magnagreciahotel.com PLAKA Central Hotel 🖸 🗏 Y 🛛 🏹 €€€ Apóllonos 21, 10557 Tel 21032 34537 Fax 21032 25244 Rooms 80 One of the capital's more affordable yet stylish places to stay with glass and marble interior and designer touches. There is a roof terrace with whirloool and bar and great views of the Acropolis. The rooms at the back of the hotel also have Acropolis views. Upper-floor rooms are guieter. www.centralhotel.gr €€€ **PSYRRI** Arion Agíou Dimitríou 18, 10554 Tel 21032 22707 Fax 21032 22412 Rooms 50 Stylish, friendly and affordable hotel in fashionable Psyrrí, with cleanly-designed rooms, en-suite bathrooms and roof terrace. The front-facing rooms on the upper floors have Acropolis views and are the most sought-after. There are also good views of the Acropolis from the rooftop bar. www.arionhotel.gr SYNTAGMA Athens Hilton 🔁 🚟 🕇 🗏 Y 🛛 🎇 🛛 😂 🕄 Vas. Sofías 46, 11528 Tel 21072 81000 Fax 21072 81111 Rooms 527 Renovated in time for the 2004 Olympics, the Hilton has two large swimming pools, several restaurants and a location opposite the National Art Gallery. Full 24-hour service and stunning views of the Acropolis or Lykavittós from the upper floor rooms and from the rooftop Galaxy bar. www.hilton.co.uk SYNTAGMA Grande Bretagne Plateía Syntágma, 10563 Tel 21033 30000 Fax 21033 28034 Rooms 322 This grand, old hotel is located opposite the Parliament building on Syntágma and boasts a Neo-Classical façade, public areas and rooms furnished with fine antiques, and lots of marble, gilt and polished wood. There are indoor and outdoor pools, a spa and fine dining. Rooftop garden with magnificent views. www.grandebretagne.gr VOULIAGMENI The Margi Litous 11, 16671 Tel 21089 29000 Fax 21089 Rooms 88 Perfectly poised between the sights of central Athens and the stylish Vouliagméni seaside, this hotel exudes style and character. The bedrooms are light and airy, with opulent marble bathrooms, the best have lovely views of the Saronic

Gulf. All have internet access, satellite TV, and mini-bar. Excellent restaurant. **www.themargi.gr**

WHERE TO EAT

o eat out in Greece is to experience the democratic tradition at work Rich and poor young and old all enjoy their favourite local restaurant, taverna or café. Greeks consider the best places to be where the food is fresh, plentiful and well Tsikoudiá, a strong

cooked, not necessarily where the setting or cuisine is the

oil, voghurt, vegetables, a little meat or that can stretch well into the night.

TYPES OF RESTALIRANT

Often difficult to find in more developed tourist resorts, the estiatorion, or traditional Greek restaurant is one of Europe's most enjoyable places to eat. Friendly, noisy. and sometimes in lovely surroundings. estiatória are reliable purveyors of local recipes and wines, particularly if they have been owned by the same family for decades. Foreigners unfamiliar with Greek dishes may be invited into the kitchen to choose their fare. In Greece, the entire family dines together and takes plenty of time over the meal, especially at the weekends.

Many traditional restaurants specialize in either a regional

cuisine, a method of cooking. or a certain type of food. In some Northeast Agean islands such as Lésvos, where a small minority of Greeks from Asia Minor have settled food may be spicier than the Greek norm, with lots of red peppers and such dishes as giogurtlú (kebabs drenched in voghurt and served on pitta bread).

The menu in a traditional restaurant tends to be short. comprising at most a dozen mezédes (appetizers or snacks), eight main dishes, four or five vegetable dishes and salads. plus a dessert of fresh or cooked fruit, and a selection of local and national wines.

Restaurants vary from very expensive in the main island towns to the magnificently

inexpensive. The cheapest of the traditional restaurants is known as a *mageirió*. though they are becoming increasingly rare. Here there is little choice in either wines or dishes all of which will be mageireftá (ready-cooked). but the food is home-made and tasty and the barrel wine is at the very least drinkable and is often good if it comes from the owner's village.

Many hotels have restaurants

fish and some wine always shared with friends. The traditional three-hour lunch and siesta is still the daily rhythm of the islands and only in the main tourist areas will you find the Western European routine of a substantial

breakfast, a larger and briefer lunch (1pm-2:30pm) and an earlier dinner (7:30–11pm).

fanciest. Visitors too have come to Greeks prefer a quick breakfast coffee. appreciate the simplicity and health of heavy lunch, and an evening *mezédes* the traditional Greek kitchen – olive selection, before a long, late dinner



Traditional restaurant on Pátmos

open to non-residents. Large island hotels generally offer more expensive, international cuisine. Some will also offer a Greek menu, which tends to be a more elaborate presentation of traditional dishes. Smaller country hotels, however, occasionally have excellent kitchens, and serve good local wines; it is worth checking on any close by.

In the last few years a new breed of young Greek chefs has emerged in "kultúra" restaurants, developing a style of cooking that encompasses the country's magnificent raw materials, flavours and colours. These dishes are served with exciting new Greek wines such as Erodios (a rosé). Mackedon (a sauvignon/roditis blend) or a Chardonnay.

TAVERNAS

One of the great pleasures for the traveller in Greece is the tradition of the taverna, a place to eat and drink, even if you simply snack on some mezédes. Traditional tavernas open mid-evening and stay open late; occasionally they are also open for lunch.



Windmill restaurant (see p332), Skiáthos town



spirit from Crete



Outside diners at a taverna in Plakiás. Crete

Menus are short and seasonal perhaps six or eight mezédes and four main courses comprising casseroles and dishes cooked tis óras (to order). along with the usual accompaniments of vegetables. salads, fruit and wine.

Some tavernas specialize in the foods and wines of the owner's home region, some in a particular cooking style and others in certain foods.

A *psarotavérna* is the place to find good fish dishes. In small fishing villages you may find the rickety tables of a bsarotavérna literally on the beach. Close to the lapping waves the owner may serve

fish, such as red mullet. bass and octopus, that he himself caught that morning. The large

> fish restaurants in the tourist areas mav serve frozen or imported fish. although the that menus

Accordian player in a taverna on Sými

law stipulates must state whether fish is fresh or frozen.

For delicious grills try a psistariá, a taverna that specializes in spit-roasts and chargrilling (sta kárvouna). In the countryside, you may find lamb, kid, pork, chicken, game, offal, lambs' heads and even testicles char-grilled, and whole lamb is roasted on the spit. At the harbourside, fish and shellfish are grilled (broiled) and served with fresh lemon juice and olive oil. Family-run country tavernas and cafés provide simple meals, such as omelettes and

salads at any time of day, but many close quite early in the evening. After your meal in the taverna, follow the Greeks and enjoy a visit to the local zacharoblasteio (see p324) for a range of desserts.

CAFES AND BARS

Cafes, known as kafeneia. are the pulse of Greek life and even the tiniest hamlet has a place to drink coffee and wine. Equally important is its function as the centre of communication - mail is collected here, telephone calls made, and newspapers read, dissected and discussed.

All kafeneía serve Greek coffee, sometimes frabbé (instant coffee served cold, in a tall glass), soft drinks. beer, ouzo and local wine. Most also serve some kind of snack to order. All open early in the morning and remain open until late at night. As the social hub of their communities, country kafeneía, as well as many in island towns, open seven days a week.

A galaktopoleío, or "milk shop". has a seating area where you can enjoy fine voghurt and honey. A kapileió (wine shop with a café-bar attached) is the place to try local wines from the cask, and you may find a few bottled wines as well. The owner is invariably from a wine village or family and will often cook some simple regional specialities to accompany the wine.

In a *mezedopoleío*, or *mezés* shop, the owner will not only serve the local wine and the mezédes that go with it, but also ouzo and the infamous spirit raki both distilled from the remnants of the grape harvest. Their accompanying mezédes are less salty than those served with wine.

No holidav in Greece is complete without a visit to an ouzerí. You can order a dozen or more little plates of savoury meats, fish and vegetables and try the many varieties of ouzo, served in small jugs, with a glass of water to wash the ouzo down. It is a noisy and fun place to eat and drink.



Artemónas restaurant (see p338) on the island of Sífnos



A waterside restaurant at Skála Sykaminiás, Lésvos

FAST FOOD AND SNACKS

Visitors can be forgiven for thinking Greeks never stop eating, for there seem to be snack bars on every street and vendors selling sweets, nuts, rolls, seasonal corn and chestnuts at every turn.

Although Americanstyle fast-food outlets dominate tourist centres, it is easy to avoid them by trying the traditional Greek eateries. Try the food Baklavás, a sweet cake of wheat. of the extremely honey and nuts cheap souvlatzídiko. which offers a mostly take-away service of souvláki – chunks of meat. fish or vegetables, grilled (broiled) or roasted on a skewer - with fresh bread. The ovelistírio serves gýros – meat from a revolving spit in a pitta bread pocket. The food is sold "sto chérí" (in the hand, or to take away).

Many bakeries sell savoury pies and an array of flavourful bread rolls, and in busy areas you will always be able to find a café serving substantial snacks and salads.

If you have a sweet tooth you will love the *zacharoplasteio* (literally, "shop of the sugar sculptor"). The baker prepares traditional sweet breads, tiny sweet pastries and a whole variety of fragrant honey cakes.

BREAKFAST

For Greeks, this is the least important meal of the day. In traditional homes and *kafeneia* a small cup of Greek coffee accompanies *paximádia* (slices of bread rusks) or koulourákia (firm, sesamecovered, or slightly sweet, rolls in rings or s-shapes) or pound cakes, filled with traditional home-made jam.

Elsewhere, and in many tourist cafés, this has been replaced by a large cup of brewed coffee and French-

style croissants or delicious brioche-style rolls. During summer.

rolls. During summer, some *kafeneía* will still serve fresh figs, thick voghurt, pungent honev

and slightly sweet currant bread, as well as a variety of English and continental break-

fasts to cater for visitors' tastes.

RESERVATIONS

Although island restaurants generally have a casual atmosphere, they can, of course, be very popular; if it is possible to make a reservation, it is probably best to do so. Also, it is local practice to visit the restaurant or taverna earlier in the day to check on the dishes to be served. The proprietor will then take your order and reserve any special dish that you request.

WINE

The grape varieties that abound in Greece today produce wines that are quite distinct from those of Western Europe. However, restaurateurs are only now learning to look after bottled wines. If the wine list contains the better wines, such as Ktima Merkoúri, Seméli or Strofiliá, the proprietor probably knows how to look after them and it will be safe to order a more expensive bottle. For a little

less, good-value bottles include the nationally known Cambás and Boutári wines.

Traditional restaurants and tavernas may only stock carafe wine, which is served straight from the barrel and is always inexpensive. Carafe wines are often of the region, and the Greek rosé in par-



Wine from Límnos

Greek rose in particular is noted for having an unusual but pleasing flavour.

HOW TO PAY

Greece is very much a cash society. If you need to pay by credit card, check first that the restaurant takes your credit card – many proprietors do not accept the whole range. *Kafeneia* almost never take credit cards, and café-bars very rarely do, although many will be happy to take travellers' cheques. Country restaurants, tavernas, *kafeneia* and bars will only accept cash.

The restaurant listings in this guide on pages 330–41 indicate whether or not credit cards are accepted at each establishment.



Kástro's bar (see p337) in the town of Mýkonos



Views of the Acropolis from the marble roof terrace of Pil Poul (see p341)

SERVICE AND TIPPING

Greeks take plenty of time when they eat out and expect a high level of attention. This means a great deal of running around on the part of the waiter, but in return they receive good tips – 15 per cent if the service has been

especially attentive, though more often a tip is about 10 per cent. Prices in traditional establishments do include service, but the waiters still expect a tip so always have coins ready to hand. Tap water is offered free with the meal.

Western-style restaurants and tourist tavernas sometimes add a service charge to the bill; their prices can be considerably higher because of additional trimmings, such as air-conditioning and phones.

DRESS CODE

The Greeks dress quite formally when dining out. Visitors should wear whatever is comfortable, but skimpy tops and shorts, and active sportswear are usually only acceptable near the beach – though most tourist establishments rarely turn away custom. Some hotel restaurants have policies requesting formal dress; in the listings we indicate which restaurants fall into this category.

In summer, if you dine outside, take a jacket or sweater for later in the evening.

CHILDREN

Children become restaurant and taverna habitués at a very early age in Greece – it is an essential part of their education. Consequently, children are welcome everywhere in Greece except the drinking bars. In formal restaurants

children are expected to be well behaved, but in summer, when the Greeks enjoy long hours eating outside, it is perfectly acceptable for the children to play and enjoy themselves

Basket of local bread from Rhodes

too. Special facilities, such as high chairs, are unknown in all but the most considerate hotel dining rooms, but generally, casual restaurants and tavernas are perfect for dining with children of any age.

SMOKING

Smoking is commonplace in Greece and until recently establishments maintaining a no-smoking policy have been difficult to find. However, new EU regulations make it obligatory for all restaurants to have no-smoking areas. In practice, of course, change is slow but for at least half the year you can always dine outdoors.

WHEELCHAIR ACCESS

In country areas, where room is plentiful, there are few problems for wheelchair users. But in crowded tourist restaurants access is often restricted. The streets themselves can have uneven pavements (sidewalks) on the islands, and many restaurants have narrow doorways and steps. There are several organizations for assisting disabled vacationers, and those listed on pages 301 and 353 provide specific information for visitors travelling to the Greek islands.

VEGETARIAN FOOD

Greek cuisine provides plenty of choice for vegetarians. Greeks enjoy a variety of dishes for each course, so it is easy to order just vegetable dishes in any traditional restaurants, tavernas or *kafeneta*. Greek vegetable dishes are substantial, inexpensive and very satisfying. Usually they are prepared in imaginative ways to complement or enhance their flavour.

Vegans may have a little more difficulty but, as Greek cooking relies very little on dairy products, it is possible to follow a vegan diet on any of the Greek islands.

PICNICS

The best time to picnic in Greece is in spring, when the countryside is at its most beautiful and temperatures are not too hot. Traditional seasonal foods, such as Lenten olive oil breads, sweet Easter breads, pies filled with wild greens, fresh cheese and young retsina wine, make perfect picnic fare. In summer, peaches and figs, yoghurt, hard cheese, tomatoes, bread and olives are the ideal beach snacks.



People drinking coffee at the Liston in Corfu town



The Flavours of Greece

The ancient Greeks regarded cooking as both a science and an art – even a topic for philosophy. In out-of-the-way places on the mainland and on the more far-flung islands, you will still find dishes, ingredients and culinary styles untouched by time. Elsewhere, Greek cookery has been much influenced by the Ottoman Empire, with its spiced meat dishes, and filled pastries and vegetables. In the recent past, Greek cuisine was often thought of as peasant food. Today, it is that very simplicity, and its reliance on seasonal, local produce, that makes Greek food so popular with visitors.



Island fisherman returning to harbour with the day's catch

ATHENS AND THE PELOPONNESE

The capital is essentially a city of immigrants from the countryside, the islands and the shores of the eastern Mediterranean. That diversity is reflected in its markets and its cuisine. Street food is a quintessential part of Athens life. In the Peloponnese ingredients are as

Olives

varied as the terrain: fish from the sea and, from the mountains, sheep, goat and game. From the hills come several varieties of cheese, olives and honev.

CENTRAL AND NORTHERN GREECE

Mainland Greece, with its long and chequered history, is a place where regional food boundaries are blurred and a variety of cooking traditions coexist. The meat Oregano and thyme

and fruit dishes of Thessaloníki show a Jewish influence: the spices, sausages and oven cooking of Ioánnina stem from Ottoman times. while a love of sheep's cheese, pies and offal came to Métsovo and the Epirus mountains with the Vlach shepherds. The spicy food of the North is the legacy of the 1922 Greek immigrants from Asia Minor, while the Balkan influence is obvious in the use of pickles, walnuts and vogurt.



REGIONAL DISHES AND SPECIALITIES

Sweets such as nougat, *pastéli* (honey-sesame candy), *loukoúmia* (yeast doughnuts in syrup) and *chalvás* (halva, or sweetmeats) have been a part of Greek street life since the days of Aristotle. They are sold in small shops or stalls. *Pittes*, or pies, are a speciality of the western Epirus region. Fillings range from game or offal to cheese and vegetables, often combined with rice or pasta. Reflecting Middle-Eastern Outzouk*dir*, a speciality of northern Thrace

influences, *Soutzoukákia*, a speciality of northern Thrace and Macedonia, are meat patties flavoured with coriander, pepper and cumin. *Choirinó kritikó*, the classic dish of inland Crete villages, is thick pork cutlets baked until tender, while *Sýka me tyri* is a summer *mezés*, dessert or snack, of fresh figs with *miztbýra* cheese, made from whey.



Fakés is a sour Peloponnese soup of green lentils, lemon juice or wine vinegar, tomatoes, berbs and olive oil.



Produce on sale in a typical Greek market

THE ISLANDS

Each group of islands has a distinct culinary identity reflecting its geographical location and history. Many Ionian dishes are pasta based, a legacy of the era of Venetian occupation. Those of the Cyclades are intensely flavoured. The cooks of the Dodecanese and Northeast Aegean benefit from the rich harvest of the surrounding sea. Crete is unique in its long Turkish occupation and taste for highly spiced dishes, and Cretan cooking has a number of recipes unique to the island. The use of pork. a legacy of antiquity, is more popular here than anywhere else in Greece. Some lovely kitchen utensils and unusual ingredients from Minoan times have been excavated by archaeologists on Crete.

FISH AND SEAFOOD

The warm and sheltered waters of the Aegean are the migratory path for tuna and swordfish, and a feeding ground for tasty anchovies and sardines. Coves and caves around the hundreds of rocky islands shelter



Bread being baked in an outdoor communal oven

highly prized red mullet, dentex and parrot fish, while the long shoreline is home to shellfish and crustaceans. Fish are usually served with their heads on: to Greeks this is the tastiest part, and it helps to identify the variety.

OTHER PRODUCE

Greece is home to the largest variety of olives in the world. They are cured by methods used for thousands of years. The best quality olive oil, extra-virgin, is made by pressing just-ripe olives only. Greece produces sheep's, cow's and goat's cheeses, usually named by taste and texture, not place of origin.

WHAT TO DRINK

Wine has been part of Greek cultural life from the earliest times. Major wine-producing areas include Attica. Macedonia and the Peloponnese. Mavrodaphne is a fortified dessert wine from Pátra. Greek specialities include tstpouro. distilled from the residue of crushed grapes; retsina, a wine flavoured with pine resin (see p147); and the strong, aniseed-flavoured spirit, ouzo (see p140). Coffee in Greece is traditionally made from very finely ground beans boiled up with water in a long handled mpriki (coffee pot) and drunk from a tiny cup. It is served in cafés rather than tavernas.



Spetzofáï, from central Greece, is sautéed slices of spicy country sausage with herbs and vegetables.



Barboúnia, or red mullet, has been the most esteemed fish in Greece since antiquity. It is usually simply fried.



Loukoumádes are a snack of small deep-fried doughnuts soaked in honey-syrup and sprinkled with cinnamon.

The Classic Greek Menu

The traditional first course is a selection of *mezédes*, or snacks; these can also be eaten in *ouzerís*, or bars, throughout the day. Meat or fish dishes follow next, usually served with a salad. The wine list tends to be simple, and coffee and cakes are generally consumed after the meal in a nearby pastry shop. In rural areas traditional dishes can be chosen straight from the kitchen. Bread is considered by Greeks to be the staff of life and is served at every meal. Village bakers vary the bread each day with flavourings of currants, herbs, wild greens or cheese. The many Orthodox festivals are celebrated with special breads.



Greek pitta breads



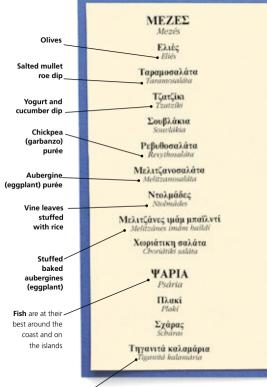
Souvlákia are small chunks of pork, flavoured with lemon, herbs and olive oil, grilled on skewers.



Choriátiki saláta, Greek salad, combines tomatoes, cucumber, onions, herbs, capers and feta cheese.



Psária plakí is a whole fish baked in an open dish with vegetables in a tomato and olive oil sauce.




Fried Squid

Scháras means "from the grill". It can be applied to meat or fisb, or even vegetables. Here, grilled suordfisb has been marinated in lemon juice, olive oil and herbs before being swiftly char-grilled.



MEZEDES

Mezédes are eaten as a first course or as a snack with wine or other drinks. Taramosaláta is a purée of salted mullet roe and bread crumbs or potato. Traditionally a dish for Lent, it is now on every taverna menu. Melitzanosaláta and revitbosaláta are both purées. Melitzanosaláta is grilled aubergines (eggplant) and herbs; revitbosaláta is chickpeas (garbanzos), coriander and garlic. Melitzánes imám baildí are aubergines filled with a purée of onions, tomatoes and herbs. Ntolmádes are vine leaves stuffed with currants, pine nuts and rice.



Typical selection of mezédes

Melitzánes imám baïldí



Sweet pastries filled with nuts and boney, syrup-drenched cakes, pies, doughnuts and glyká (candied fruits) are mainly eaten in cafés. The most famous of all are baklavas, with layers of filo pastry and nuts, and kataïfi, known to tourists as "sbredded wbeat".

Giaoúrti kai méli (yogurt with boney) is served in speciality "milk shops", to be eaten there or taken bome.

Choosing a Restaurant

The restaurants in this guide have been selected across a wide price range for their good value, excellent food and interesting location. The entries below are listed by region, starting with the Ionian Islands, then alphabetically by island name or area. For *Flavours of Greece* and *The Classsic Greek Menu see pages 326–9.*

PRICE CATEGORIES

Price categories are for a threecourse meal for one, including a haff-bottle of house wine, tax and service. (© 1104er 12 euros (© (© 18-24 euros (© (© (24-32 euros (© (© (24-32 euros

THE IONIAN ISLANDS		
CORFU Rouvas		e
St. Desillas 13, Corfu Town Tel 26610 31182		U
One of the most affordable traditional eating places in Corfu Town, with a well-establis of the best Greek, Corfiot and international dishes. Located in the centre of town, near so the ingredients are usually very fresh. Closed dinner; Sun.		
CORFU Nikolas	±.	€€
Agni Tel 26630 91243		
Located on a quiet, pebbly beach at Agni, 2 km (1 mile) west of Kalámi, Nikolas serves such as <i>moussakás</i> , grilled meats, grilled fish and a variety of salads. Catering to a mair pleasant place for a protracted lunch or a leisurely dinner. Closed Oct–Apr.		
CORFU Rex		€€
Kapodistriou 66, Corfu Town Tel 26610 39649		
Housed in a mid-19th-century building, one block behind the arcades and cafés of the Corfu institution – a truly traditional Greek restaurant serving genuine Corfiot food. Spe bourthéto, a spicy fish stew with tomatoes, peppers and potatoes. Good, attentive service and potatoes is the service of the servi	ecialities include	
CORFU Eu-Lounge Café		€€€€
Kapodistriou 32, Corfu Town Tel 26610 80670		
Stylish, modern café-restaurant with tables indoors and out. The menu is Mediterranea good choice of pasta dishes, appetisers and salads, and the wine list is extensive. An ide snacks on a visit to Corfu Town, or for an evening out in smart surroundings.		
ITHACA Kantoúni	a	€
Limáni Tel 26740 32918		
A simple taverna serving a reasonable selection of oven-cooked standard meals, along u grilled meat dishes and the usual salads, <i>tzatziki</i> and other trimmings. Close to the ferry or a snack while you await your boat to Kefalloniá or the mainland. Closed Oct–Apr.		
KEFALLONIA Patsouras	sta	€
Ioannou Metaxas 40, Argostóli Tel 26710 22779		
Surprisingly cheap taverna in the centre of Kefallonia's island capital. Patsouras is family all the traditional taverna favourites plus Kefallonian island specialties such as <i>kreatópit</i> . (pork in wine sauce). Enjoy lunch or dinner in a pleasant garden setting.		
KEFALLONIA Platanos	F a	€€
Asos Tel 26740 51381		
This small taverna is located – as its name suggests – beneath a plane tree in the centre village of Asos. Affordable, simple oven-cooked dishes, grilled meats, and salads. If you probably eat here more than once. Closed Oct–May.		
KEFALLONIA Tassia		€€€€
Limáni Fiskardou Tel 26740 41205		
This internationally-acclaimed restaurant sits right on the harbour and features a good some of Kefallonia's own vintages, recognised as among the best in Greece. The menu but well-prepared, as well as pasta dishes, salads, appetizers, and desserts. Closed Oct-	includes fine se	
LEFKADA Sto Molo		©©

Golemi 12, Lefkáda town Tel 26450 24879

An attractive *mezedopoleio* serving an imaginative array of typical small dishes – fish, meat, sausage, cheese, fruit and vegetables – from which you can construct a light snack or settle down for a few hours of sampling, accompanied by ouzo, beer or wine from the cask.

PAXOS Taka Taka

Gáïos **Tel** 26620 32329

A straightforward grill restaurant serving unpretentious meals – mainly fish, but also chicken, lamb, pork chops and beef rissoles, along with salads and a few oven-cooked vegetable dishes. Taka Taka is a long-standing favourite with the locals who come to dine in the deliabitful. vine-covered ardren. Closed lunch: Oct-Jun.

PAXOS Nassos

Longós **Tel** 26620 31604

Located on the main square, this is one of the best places to eat in Longós. The menu usually features octopus (grilled as an appetizer or stewed with wine and onions) along with other seafood dishes, *souvláki* and other grilled meat dishes. Alternative options include casseroles, salads and pasta dishes. Closed lunch; Oct–Apr.

ZAKYNTHOS Zakanthi

Kalamáki Tel 26950 43586

This lively restaurant and bar is a good place to spend the evening whether you are looking for a light snack with drinks or something more substantial. The menu is eclectic, with a reasonable selection of Greek favourites along with pasta, pizza, burgers and other international dishes. Closed lunch, Oct–May.

THE ARGO-SARONIC ISLANDS

AIGINA Agora

Fish market, Aígina Town Tel 22970 27308

This excellent, old-fashioned fish taverna has been in business for more the 40 years and is undoubtedly the best in town. No fancy dishes, but very fresh seafood – the menu depends on what the boats have brought in that day. Wine is from the barrel. Well worth making an excursion to.

AIGINA Antonis

Pérdikas Tel 22970 61443

Popular with Athenian weekend visitors – and justifiably so – Antonis is the best and the most expensive of several fish restaurants on the waterfront of Aígina's most picturesque village. The fish is always fresh and is beautifully prepared and presented. Anyone staying on Aígina should eat here at least once.

KYTHIRA To Korali

Avlémonas Tel 27360 34173

This little eating place at Avlémonas, 26 km (15 miles) from Chóra, is everything an island fish taverna should be – tiny, welcoming, with rickety outdoor tables, affordable prices and a choice of fresh grilled seafood and oven-baked taverna dishes, as well as salads and wine from the barrel. An ideal spot for lunch or dinner. Closed Oct–Apr.

KYTHIRA Taverna Magos	€€€
Kapsáli Tel 27360 33722	

This traditional taverna, in the pretty harbour village of Kapsáli, is deservedly popular with people from all over the island, as well as summer visitors. Offerings include freshly-caught seafood and a decent choice of vegetable dishes. Get there early in the evening if you want a table in July or August. Closed Nov-Feb.

POROS O Karavolos

Behind the cinema, Póros Town Tel 22980 26158

A traditional, family-run taverna offering typical Greek island cooking and fresh fish at excellent prices. More unusual menu items include snails, for which the restaurant is famous and from which it takes its name. These are much smaller than French escargots, and available only when in season. Closed lunch.

POROS Kathestos

Póros Town Tel 22980 24770

On the esplanade, Kathestos has good views from its outside tables and serves typical taverna dishes from the oven and a selection of seafood, some of it fresh off the boat. Good grills include chicken, lamb and pork chops; other offerings include salad and stuffed vegetable dishes. Prices are very affordable by Poros Town standards.

SPETSES Exedra

Palió Limáni, Spétses Town Tel 22980 73497

Situated on the waterfront, this traditional Greek taverna offers good local dishes such as shrimps *saganáki* and fish *à la spetsiota* (oven-baked with garlic and tomato sauce). Good value for money although the fish dishes do push the price up. Closed Nov–Feb.

YDRA Porphyra

Ydra Town Tel 22980 53660

One of the cheaper places to eat in Ydra, Porphyra has a straightforward Greek menu with all the usual favourites – grilled meat and seafood, oven-cooked *pastitsio* and *moussakás*. Also features a few representative international dishes such as spaghetti. A reasonably-priced choice for lunch or dinner. Closed Oct–Apr.

3

1

1

E

€€€

€€€€

E







€€€

€€

-



3 3 2	T R A V E L L E R S ' N E E D S	
YDRA Kondylenia		©©(
Ydra Town Tel 22980		
Peloponnese. The menu	s biggest selling points is its panoramic view across the Gulf to the mountains of u lives up to the view, with interesting recipes such as spinach, squid and prawn or sh from the grill. A reasonable if not outstanding choice of wines. Closed Oct–M	casserole
THE SPORAD	ES AND EVVOIA	
ALONISSOS Bambi	s 🗟 🖬	€
Patitíri Tel 24240 6618	34	
Alónissos and across to	ne outskirts of Patitíri village has sweeping views of the olive groves and wooded nearby islands. The menu is traditional Greek taverna cooking at its best, with a dishes as well as a daily choice of hearty oven-cooked dishes. Closed lunch; Oct-	leavening
EVVOIA Kavo d'Or	ro 🖉 🖬	
Parodos Sachtouri, Káry	ystos Tel 22240 22326	
very hearty and filling. I	old-fashioned taverna which serves good home cooking – most of the meals on Rich vegetable and meat stews made with local olive oil, stuffed vine leaves and / n cheese, onion and tomato) are all worth sampling. Closed Oct–Feb.	
EVVOIA Gkoúveris		€€
Leofóros Mpoudoúri 20		
Greek cuisine as well as	enjoys a prime location right on the waterfront. The menu features all the mains s fresh fish such as sea bream and mackerel which are cooked on the outdoor gri a good selection of local wines.	
EVVOIA Skýros		€€
fried baby <i>barboúnia</i> (re	friendly service characterize this excellent taverna. Local grilled shrimps, octopus ed mullet) are on offer as well as oven-baked taverna dishes and salads. Choice c air-conditioned interior. Local wines and live entertainment. Closed Nov–May.	
SKIATHOS Windmi		€€
Kotroni Hill, Skiáthos To	own Tel 24270 24550	
and Skiáthos Town. Cu	nt is housed in an old windmill, up on a hill and with wonderful views over the h stomers dine on a lovely stepped terrace with traditional wooden chairs and table y international cuisine. Closed lunch; Oct–Apr	
SKIATHOS Anemos	s	€€€
Old harbour front, Skiá	thos Town Tel 24270 21003	
old-fashioned appearar	ating place with views of the old harbour, the Bourtzi fortress islet, and the bay. nce, the menu is modern and influenced by other Mediterranean cuisines, but mo ish dishes, which are excellent if on the expensive side. Closed lunch; Nov–Apr.	
SKIATHOS Karnagi	io 🖬 🗏 🖪	©€€
Paraliaki, Skiáthos Towi		
includes the occasional	ommended as Skiáthos's most outstanding restaurant, attracting a summer client visiting celebrity. Wide choice of traditional Greek dishes, all very well prepared, od around. Closed lunch; Oct–May.	
SKOPELOS Molos		¢
Limáni Skópelou Tel 24	4240 22551	
	ated beside the pier in Skópelos Town, serves fresh fish and good salads. The mo oked prawns with oregano. Attractive sea views from the outdoor tables and pric sed Nov–Jan.	
SKOPELOS Perivóli		€
Skópelos Town Tel 242	240 23758	
In the centre of town, F combines local and inte	Perivóli is a lively little restaurant-bar serving drinks, light snacks and full meals. C ernational influences, and the wine list is extensive, with some examples of the b No retsina from the barrel here. Closed lunch; Oct–May.	
SKYROS O Liakos		€
Machairas, Skýros Towi	n Tel 22220 93509	
This roof gardon tayorn		boc with

This roof garden taverna, with fantastic views over picturesque Skýros Town, serves traditional Greek dishes with imaginative touches. Specialities include *tomatá keftedes* (tomato fritters) and homemade cheese pies. The best time to go is early evening for sunset views and pre-dinner drinks. THE NORTHEAST AEGEAN ISLANDS

CHIOS Chotsas

Georahiou Kondvis 3, Chíos Town Tel 22710 42787

Venerable family-run taverna with a large garden in the centre of Chios Town. As well as the expected assortment of grilled meats, fish and oven-cooked dishes, the kitchen produces an array of vegetable dishes, dips, fritters and snacks. The proprietor makes his own wine and ouzo, both of which are on tap from the cask. Closed lunch: Sun.

CHIOS Mesaionas

Plateía Meston **Tel** 22710 76050

A highly recommended tayerna, attractively situated in the main square of this picturesque village. Serves an interesting array of local island specialties such as aubergine pilaf as well as the usual gamut of grills and casserole dishes. A pleasant place to dine and popular with locals and visitors alike

CHIOS Pýrgos

Kondari, 2 km (1 mile) north of Karfás Tel 22710 44740

The menu here combines Greek and international dishes, with imaginative seafood appetizers, Live traditional music most evenings in summer makes Pýrgos a good choice for a special night out. It is also conveniently located for those staving at Karfás. Chíos's most popular beach resort area. Not cheap, nevertheless good value for money.

IKARIA Atsachas

Mesaktí Armenistís Tel 22750 71049

Simple, family-run tayerna perched on a headland between two beaches. The menu is uncomplicated, with a good choice of oven-cooked meat and vegetable dishes and a basic choice of grilled seafood (whitebait, squid, octopus, sea bass and the catch of the day). Local wine from the barrel. Closed Oct-May.

IKARIA Anna

Nas Tel 22750 71489

The best of a group of small eating places situated high above the white pebbly cove at Nas (popular with nude sunbathers). The restaurant – which also has rooms to rent – serves fish, grilled meats and oven-cooked dishes, as well as descerts, snacks and local wine. Quiet surroundings and good views. Closed Sep-May

LESVOS Petra Women's Agrotourism Co-operative

Pétra Village Tel 22530 41238

A visit to this sustainable tourism initiative, set up by local women, is an eye-opener for anyone who wants to know more about local food and produce. As well as the more familiar options, the cooks serve up the kind of hearty dishes that tourists rarely encounter. Strong on vegetable dishes, also sticky desserts. Closed Oct-Apr.

LESVOS Vafeios

Oikismos Vafeios, on road to Kaminia Tel 22530 71752

An extensive menu of local island dishes, reasonable prices and a lovely terrace setting with sweeping views make this a firm favourite with islanders and with holidaymakers from nearby Mólyvos. The cuisine is rich, with the emphasis on hearty oven-cooked dishes, so come with a big appetite. Closed Oct-May.

LESVOS I Skamnia

Harbourfront, Skála Sykaminiás Tel 22530 55319

Also known as I Mouria (the Mulberry Tree) this is a favourite with the locals. Sit under the shade of the eponymous tree in summer and dine on a choice of authentic seafood including sardines and anchovies from the Gulf of Plomári, squid, octopus, stuffed courgette flowers and grilled dishes.

LIMNOS O Glaros

Limáni, Mýrina Town Tel 22540 22220

This classic fish tayerna on the harbour front at Mýrina overlooks a flotilla of fishing boats which deliver some of the best and freshest seafood in the Aegean. A wide range of fish from large grouper and skathari (bream) which will feed several people to whitebait, prawns, and langouste, and a good assortment of appetizers. Local wines.

SAMOS | Psarades

Agios Nikólaos, Kontakaiikia Tel 22730 32489

A wide variety of fish dishes, accompanied by a more limited selection of mezedés and salads. Food is served on an attractive terrace with views out to sea. The fish mostly comes from Karlóvasi harbour, 5 km (3 miles) east of the village, and the taverna is at its best in May, when the choice of fish is at its widest. Closed Oct-Apr.

SAMOS Marina

Waterfront, Kokkári Tel 22730 92692

In a village packed with restaurants catering almost entirely to summer tourists, Marina is one of the more authentic options, catering to local diners in low-season. The food is excellent and the menu has a wider choice of local specialities than most of its nearby rivals. Good range of vegetable and oven-cooked meat dishes. Closed Nov-Apr: Mon-Thu.

ee

൭൭൭

€€€€

€€

€€

<u>e</u>e

€€€

1

1

1

111

1



- FFF
- €€€

-

€€€

334

554	IRAVELLERS	NEEDS	
			e
SAMOTHRAKI I Plateía Plateía, Chóra Tel 22510 41224		52 St.	E
Of the two restaurants on Chóra' such as stuffed squid along with	northern Aegean favourites such	er with a menu that includes imagin as mussels (farmed nearby) with sa	
	e wooded slopes around and above	-	
THASOS O Glaros			€
Alykí Bay Tel 25930 31547			
enjoyed on a vine-shaded terrace		the sea. Fish, meat and grills, and iys. A pleasant place for lunch with soms to rent. Closed Oct–May.	
THASOS Steki			€
Skála Potamiás Tel 25930 62312	2		
with grilled chicken, lamb, pork,	fish dishes and simple omelettes a	he palates of visiting northern Eurc and salads. Traditional dishes are al o (macaroni pie). Set in its own gar	so on offer,
THE DODECANESE			
ASTYPALAIA Australia			
Limáni Tel 22430 61275			
grilled fish. Justifiably popular, the		nes, from courgette fritters to the fr ner evenings, when it is best to boo sed Nov–Apr.	
CHALKI Althemenis			e
Nimporió, 85110 Tel 22460 313	03		
	d lamb, <i>moussakás, pastítsio</i> (mac	n with a menu that includes the us coroni pie) and other oven-cooked	
CHALKI Liros		2	€
Nimporió, 85110 Tel 22460 312	64		
dinner in a location where there i		e at Nimporió is an adequate choic cludes the usual Greek favourites w ay.	
KALYMNOS To Limanáki te			
	ou Vathý		
	ou Vathý		
<i>Rína Tel 22430 31333</i> This small restaurant, standing ab taverna samplings including oven	oove the quay at Rína, is a peacefu -cooked casseroles, grilled meat a	ul spot for lunch or dinner, serving and grilled and fried fish. A good o	standard
Rina Tel 22430 31333 This small restaurant, standing ab taverna samplings including oven much for its tranquil location and	oove the quay at Rína, is a peacefu -cooked casseroles, grilled meat a	ul spot for lunch or dinner, serving	standard ption, as
Rina Tel 22430 31333 This small restaurant, standing ab taverna samplings including oven much for its tranquil location and KALYMNOS Drossia	bove the quay at Rína, is a peacefu -cooked casseroles, grilled meat a l views as for its food and drink.	ul spot for lunch or dinner, serving and grilled and fried fish. A good o	standard ption, as
Rina Tel 22430 31333 This small restaurant, standing ab taverna samplings including oven much for its tranquil location and KALYMNOS Drossia <i>Limanáki Melitsacha, Masouri</i> Te Beside a tiny, picturesque harbou octopus and other fishy appetize	bove the quay at Rina, is a peacefu -cooked casseroles, grilled meat a l views as for its food and drink. In 22430 48745 Ir, this fish restaurant serves up a r rs. Main courses include swordfish	ul spot for lunch or dinner, serving and grilled and fried fish. A good o	standard ption, as © squid, prawr (book a coup
Rina Tel 22430 31333 This small restaurant, standing ab taverna samplings including oven much for its tranquil location and KALYMNOS Drossia <i>Limanáki Melitsacha, Masouri Te</i> Beside a tiny, picturesque harbou octopus and other fishy appetize of days ahead). Fish dishes are gr	bove the quay at Rina, is a peacefu -cooked casseroles, grilled meat a l views as for its food and drink. In 22430 48745 Ir, this fish restaurant serves up a r rs. Main courses include swordfish	ul spot for lunch or dinner, serving and grilled and fried fish. A good o menu of freshly caught whitebait, : n, sea bass, red mullet and lobster i	standard ption, as © squid, prawr (book a coup tsina.
Rina Tel 22430 31333 This small restaurant, standing ab taverna samplings including oven much for its tranquil location and KALYMNOS Drossia <i>Limanáki Melitsacha, Masouri Te</i> Beside a tiny, picturesque harbou octopus and other fishy appetize of days ahead). Fish dishes are gr	bove the quay at Rina, is a peacefu -cooked casseroles, grilled meat a l views as for its food and drink. In 22430 48745 Ir, this fish restaurant serves up a r rs. Main courses include swordfish	ul spot for lunch or dinner, serving and grilled and fried fish. A good o menu of freshly caught whitebait, n, sea bass, red mullet and lobster i nt of dips. Local wine, ouzo and re	standard ption, as © squid, prawr (book a coup tsina.
Rina Tel 22430 31333 This small restaurant, standing ab taverna samplings including oven much for its tranquil location and KALYMNOS Drossia <i>Limanáki Melitsacha, Masouri</i> Te Beside a tiny, picturesque harbou octopus and other fishy appetizel of days ahead). Fish dishes are gr KARPATHOS Anoisis <i>Diafáni</i> Tel 22450 51226 A classic summer taverna serving salads and meat grills – lamb, poo	bove the quay at Rina, is a peacefu -cooked casseroles, grilled meat a l views as for its food and drink. In 22430 48745 If this fish restaurant serves up a r rs. Main courses include swordfish illed, and come with an assortmer old-fashioned island cooking succ	ul spot for lunch or dinner, serving and grilled and fried fish. A good o menu of freshly caught whitebait, : n, sea bass, red mullet and lobster i nt of dips. Local wine, ouzo and re i h as oven-cooked meat and vegeta y served are fish, stuffed peppers,	standard ption, as squid, prawr (book a coup tsina.
Rina Tel 22430 31333 This small restaurant, standing ak taverna samplings including oven much for its tranquil location and KALYMNOS Drossia <i>Limanáki Melitsacha, Masouri Te</i> Beside a tiny, picturesque harbou octopus and other fishy appetize of days ahead). Fish dishes are gr KARPATHOS Anoisis <i>Diafáni Tel</i> 22450 51226 A classic summer taverna serving salads and meat grills – lamb, poo kid in red sauce with roast potato	ove the quay at Rina, is a peacefu cooked casseroles, grilled meat a views as for its food and drink. 22430 48745 rr, this fish restaurant serves up a r rs. Main courses include swordfish illed, and come with an assortmen old-fashioned island cooking such rk chops and chicken. Occasional	ul spot for lunch or dinner, serving and grilled and fried fish. A good o menu of freshly caught whitebait, : n, sea bass, red mullet and lobster i nt of dips. Local wine, ouzo and re i h as oven-cooked meat and vegeta y served are fish, stuffed peppers,	standard ption, as squid, prawr (book a coup tsina. able dishes, and
Rina Tel 22430 31333 This small restaurant, standing ak taverna samplings including oven much for its tranquil location and KALYMNOS Drossia <i>Limanáki Melitsacha, Masouri</i> Te Beside a tiny, picturesque harbou octopus and other fishy apetizer of days ahead). Fish dishes are gr KARPATHOS Anoisis <i>Diafáni</i> Tel 22450 51226 A classic summer taverna serving salads and meat grills – lamb, poo kid in red sauce with roast potatot KASTELLORIZO Lazarakis	bove the quay at Rina, is a peacefu -cooked casseroles, grilled meat a views as for its food and drink. <i>I 22430 48745</i> Ir, this fish restaurant serves up a r rs. Main courses include swordfish illed, and come with an assortmen old-fashioned island cooking such rk chops and chicken. Occasionally ses. Nice location by the harbour a	ul spot for lunch or dinner, serving and grilled and fried fish. A good o menu of freshly caught whitebait, a n, sea bass, red mullet and lobster nt of dips. Local wine, ouzo and re bas oven-cooked meat and vegeta y served are fish, stuffed peppers, at Diafáni. Closed Oct–Jul.	standard ption, as squid, prawr (book a coup tsina. able dishes, and
Rina Tel 22430 31333 This small restaurant, standing ab taverna samplings including oven much for its tranquil location and KALYMNOS Drossia <i>Limanáki Melitsacha, Masouri Te</i> Beside a tiny, picturesque harbou octopus and other fishy appetize of days ahead). Fish dishes are gr KARPATHOS Anoisis <i>Diafáni Tel</i> 22450 51226 A classic summer taverna serving salads and meat grills – lamb, poo kid in red sauce with roast potate KASTELLORIZO Lazarakis <i>Harbour, Kastellórizo Tel</i> 22460 A friendly restaurant with tables o perfectly prepared fresh fish, prax	pove the quay at Rína, is a peacefu -cooked casseroles, grilled meat at views as for its food and drink. 22430 48745 r, this fish restaurant serves up a r rs. Main courses include swordfish illed, and come with an assortment old-fashioned island cooking such rk chops and chicken. Occasionall bes. Nice location by the harbour at 49730 either under a vine trellis or on a li	ul spot for lunch or dinner, serving and grilled and fried fish. A good o menu of freshly caught whitebait, : n, sea bass, red mullet and lobster i nt of dips. Local wine, ouzo and re served are fish, stuffed peppers, at Diafáni. Closed Oct–Jul.	standard ption, as squid, prawr (book a coup tsina. able dishes, and
Rina Tel 22430 31333 This small restaurant, standing ab taverna samplings including oven much for its tranquil location and KALYMNOS Drossia Limanáki Melitsacha, Masouri Te Beside a tiny, picturesque harbou octopus and other fishy appetize of days ahead). Fish dishes are gr KARPATHOS Anoisis Diafáni Tel 22450 51226 A classic summer taverna serving salads and meat grills – lamb, poo kid in red sauce with roast potato KASTELLORIZO Lazarakis Harbour, Kastellórizo Tel 22460 A friendly restaurant with tables o perfectly prepared fresh fish, prax	bove the quay at Rina, is a peaceful- cooked casseroles, grilled meat at views as for its food and drink. <i>I 22430 48745</i> Ir, this fish restaurant serves up a r rs. Main courses include swordfish illed, and come with an assortmen old-fashioned island cooking such fx chops and chicken. Occasionall bes. Nice location by the harbour at 49730 either under a vine trellis or on a li wns and lobster, good salads and	ul spot for lunch or dinner, serving and grilled and fried fish. A good o menu of freshly caught whitebait, : n, sea bass, red mullet and lobster i nt of dips. Local wine, ouzo and re served are fish, stuffed peppers, at Diafáni. Closed Oct–Jul.	standard ption, as squid, prawr (book a coup tsina. able dishes, and

Traditional fish restaurant beside a small fishing harbour in Limniónas, 48 km (30 miles) from Kos Town. Fresh fish is delivered daily and simply grilled to perfection. Well worth making the journey for, especially for a leisurely lunch beside the sea. Closed Nov–Apr.

KOS O Makis **1** R Mastichári Tel 22420 59061 One of the best little fish tavernas on the island, O Makis is located next to an attractive little fishing harbour from which comes most of the seafood that it serves. Expect sea-fresh tsipoura and fagri as well as prawns, souid, octopus and – for special occasions, and worth ordering a couple of days in advance – langouste. Closed lunch, <u>eee</u> KOS Plátanos Plateía Platanou Tel 22420 28991 Located on the square beside the Castle of Knights, this café-restaurant overlooks the ancient agora. More peaceful than Kos Town's parade of harbour-side restaurants, it serves light meals, snacks and drinks, and is reasonably priced compared with many eating places in town. Closed Nov-May. LEROS Petrino Ð Lakkí **Tel** 22470 24807 Surprisingly chic taverna with tables inside or outside on the terrace. The menu is traditional, with the emphasis on oven-cooked dishes and grilled meats, but there are imaginative twists to some of the old favourites. Even the chips are more flavoursome than you might expect LEROS Da Guisie e Marcello R Alínda (3 km/2 miles from Agia Marína village) Tel 22470 24888 A classic Italian trattoria that takes pride in creating fine classical cooking using only the best locally-sourced organic ingredients. Good choice of vegetarian dishes and authentic Italian pizzas together with a select few Greek wines and an array of organic Italian imported vintages. Good value, Closed Nov-Feb. **A** LIPSI Kalypso **E** Waterfront, Lipsi Town Tel 22470 41242 Grilled octopus and roast stuffed kid (in season) are among the better offerings at this lively restaurant with tables shaded by a vine covered trellis on the harbour side. Also on offer are most of the usual Greek favourites and a few more cosmopolitan dishes. Basic wine list. Closed Oct-Apr. PATMOS Aspro **E** Paralía Asprís, Skála Tel 22470 32240 This sophisticated seafood restaurant, on the outskirts of Skála, has an extensive menu of fresh fish dishes (according to season and catch) served from the grill. Also on offer is a good array of accompaniments and starters and an excellent dessert trolley. Closed lunch: Oct-May. €€€ **1 PATMOS** Giagia Skála Tel 22470 33226 The menu here is an imaginative fusion of Indonesian and Greek-Mediterranean influences with the emphasis on local seafood and other produce. Dishes are treated in interesting new ways and generally served Southeast Asian-style, with spiced rice or noodles. Closed lunch; Nov-Apr. **A RHODES** Meltemi Akti Koundourioti Newly-renovated, unpretentious family-run restaurant right on the beach. The simple menu has a good choice of hot and cold appetizers, grills and fish dishes – a basket of fresh hot bread is served with every meal. Its terrace with sea views makes it an ideal spot for lunch. Closed Nov–Mar. **RHODES La Casa** €€ 28 Mandilara, New Town Tel 22410 32926 La Casa offers a good, basic pizza and pasta menu that also includes a selection of grilled meat dishes and some Greek favourites. Not for those in search of an authentic Greek culinary experience but the portions and prices are reasonable and the service prompt and professional. Closed Nov-Mar. **RHODES** Alexis €€€€ Sokratous 18, Old Town Tel 22410 29347 This wonderful restaurant in the heart of the picturesque Old Town has been specializing in seafood since it opened in 1957. A host of celebrity guests have come to enjoy the perfectly-grilled fresh fish, good wines and professional but friendly service. Choice of tables on two floors and sunny terrace. Better for dinner than lunch. Closed Nov–Mar. **RHODES** Mavrikos €€€€ Kentriki Plateía, Líndos Tel 22440 31232 Run by two brothers, this award-winning restaurant attracts a host of celebrity diners. Squid in saffron sauce, skate and pine nuts, diced octopus with nutmeg and bulgur wheat are among the offerings, along with home-made ice cream. Located on the main square of Lindos, with sweeping views from the terrace. Closed Nov-Apr. SYMI Mylopetra Sými Tel 22460 72333 A gourmet restaurant with a passion for Mediterranean fusion cuisine and the best of Greek new-wave wines. The menu and wine list here are superb, the restauant housed in a sensitively restored Sými mansion with a lovely courtyard. Expensive, but well worth a visit. Closed lunch; Nov-Apr.

336	T R A V E L L E R S ' N E E D S	
	F	(
TILOS Pavlos Livádia Tel 22460 44011		
Small, friendly, family-run Greek dishes as well as sor	taverna and snack bar overlooking a pebbly beach. On the menu here are tran me international offerings. All meals are made from fresh, locally-sourced ingr laces to eat on Tílos. Closed Oct–Apr.	
THE CYCLADES		
		0
AMORGOS Liotrisi Chóra Tel 22850 71700		¢
This delightful restaurant i	n the island capital serves oven-cooked traditional dishes as well as Amorgós s stuffed with veal and cheese, rabbit <i>stifádo</i> and other typical dishes. Tables ide under umbrellas .	
AMORGOS Ambrosia		€€€
Tholária Tel 22850 73395	5	
visitors to nearby Aigiáli. Fi	tional dishes (mainly pasta and pizza), Ambrosia is very popular with summer resh fish is always available, but if you want lobster let the restaurant know a sonable wine list. Closed Oct–May: lunch.	
ANDROS Nona		۲
Plakoura, old harbour, Cho	óra Tel 22820 23577	
favourites, plus some more	stands beside the old harbour, below Andros's main village. Served up are all t e off-beat seafood choices such as <i>fousta</i> (sea violets) and sea urchin roe. At a an expect the fish here to be very fresh, and it is. Closed Oct–Apr.	
ANDROS Sirocco		€€
Above the harbour, Mpats	if Tel 22820 41023	
dishes as well as the expec	building with a wooden interior, this restaurant offers a surprising array of inte cted Greek favourites. Choices include curry dishes such as chicken biriani, pizz front location and good service. Closed lunch.	
FOLEGANDROS Kritil	kos 🖾 🖾	
Main square, Chóra Tel 2.	2860 41219	
chicken, pork chops, lamb	ouse in the centre of the island's picturesque main town. Offerings include gr and beefburgers, with large salad portions, tsatsíki (yoghurt with cucumber) a the barrel. Simple and affordable enough to suit all budgets. Closed Oct–Ma	and
FOLEGANDROS I Mel	lissa 🖾 🖬	۲
Plateía Kontarini, Chóra T	el 22860 41067	
traditional taverna fare, wi	staurant on the island, I Melissa has been in business for almost half a century ith oven-cooked dishes such as <i>moussakás</i> and <i>pastítsio</i> , kid in lemon sauce, s es. Omelettes and rice pudding served in the mornings. Closed Sep–May.	
OS Lordos Byron		
Chóra Tel 22860 92125		
	uzeri and <i>mezedopoleio</i> with an interesting choice of snacks and small dishes , raki, beer or retsina. The recorded background music is traditional <i>rembétika</i> .	
OS Elpis		€€
Mylopotamós Beach Tel 2	22860 91626	
los summer scene ever sine	-restaurant has a loyal following of guests. Opened in 1970 it has been a fixtu ce, serving traditional meals, snacks and fish dishes. Best during the day, wher oy a long, lazy lunch not far from the beach. Closed Nov–Apr.	re on the n it makes
KYTHNOS To Kantoú	ini 🛛 🖾 🖬	
Mérichas Bay Tel 22810 3	32220	
meat and seafood, the usu	erched at the water's edge with a view across Mérichas Bay. The menu include ual oven-cooked meals, salads, and some local island specialties such as <i>sfoug</i> , uettes). Good value for money. Closed Nov–Mar.	
KYTHNOS Ostria		e
Harbour front, Mérichas 1	Tel 22810 32263	
This is an excellent harbou	rr-side taverna with good fresh seafood, grills and salads and a menu packed v	with

This is an excellent harbour-side taverna with good fresh seafood, grills and salads and a menu packed with traditional dishes, well-prepared to meet the tastes of a demanding, mainly Athenian, clientele. Local specialities include *sfougata* (egg and cheese croquettes) and *loukánika* (spicy sausages). Good service. Closed Nov–Mar.

MILOS Aragosta

Adámantas Tel 22870 22292

This summer off-shoot of the well-known Athens restaurant of the same name is the best on Mílos. Above-average seafood including lobster and crab. grilled fish dishes, and views over the bay of Adámantas from the terrace tables. Attached to the restaurant is an attractive cocktail bar for aperitifs or after-dinner drinks. Closed lunch: Oct-Apr.

MILOS Kapetan-Nikola

Anollonía Tel 22870 41212

Expensive but atmospheric fish taverna with a good seafood menu complemented by oven-cooked dishes (the kléftiko is highly recommended) and grills. There is also a good selection of imaginatively-prepared vegetable dishes. Book ahead, especially on summer weekends when it is very popular with visiting Athenians. Closed Dec.

MYKONOS Kastro

This legendary gay bar, overlooking the Kástro district of Mýkonos Town, is a relaxing place to sip strawberry daiguiris and listen to classical music. Laid-back, popular and a good place in Little Venice from which to watch the spectacular sunsets. Closed lunch: mid-Oct-Apr

MYKONOS Sea Satin Market Caprice

windmills and with views of Little Venice. The restaurant is a delight for seafood lovers and carnivores alike, this is one of the few places you can get a really good steak. Closed lunch: Nov-Apr.

and imported wines. A very good choice of Greek appetizers and more sophisticated main dishes, attentive service and a dressed-up clientele. Booking is advisable. Closed May–Sep: lunch; Nov–Mar.

This garden taverna, in the heart of the old town, serves traditional Greek cuisine in very pleasant surroundings. Dishes on offer include melitzánes (fried aubergines), skordaliá (potato and garlic purée) and other well-known favourites at prices to suit even smaller budgets. Closed lunch: Nov-Mar.

NAXOS The Old Inn

bar-restaurant serving typically German snacks and dishes such as sausage and black bread. Wiener schnitzel, and more sophisticated international cuisine. Smaller portions available for children. Closed lunch.

NAXOS Classico

This restaurant is a little more stylish than most of its rivals on Náxos. The menu emphasizes classical Italian cuisine. as well as a number of Greek favourites. Tables are on the terrace or in an air-conditioned dining room making it a good choice for dinner whatever the weather. Closed lunch; Oct-Apr.

of more familiar fish dishes such as barboúnia (red mullet) and sea bream it also offers up some more unusual

menu changes seasonally to ensure freshness and the emphasis is on light, clean-tasting food. Exotic offerings from around the Mediterranean include North African dishes such as couscous. Closed Oct-Apr.

SANTORINI Iliovasilema

Ammoudí, Oía Tel 22860 71614

menu here mainly depends on the catch of the day which can be enjoyed at rickety wooden tables beside a tiny pebbly beach. Extremely good value. Closed Nov-Apr.

SANTORINI Nikolas

Erithrou Stavrou, Firá Tel 22860 24550

A long-established traditional taverna in the heart of Firá with an authentic Greek menu that makes few concessions to 21st-century influences. Fish, a good choice of local cheeses and salads, and island wines from the barrel. Good views and air-conditioning compensate for the lack of outdoor seating. Closed lunch Sun.



€€€€

eee

ഭഭ

€€€

-

338

SANTORINI 1800 📾 🗐 🔛	€€€€€
Main street, Oía Tel 22860 71485	
Book ahead for an evening at Oía's swankiest restaurant where the sophisticated menu blends Greek a influences. There is an extensive wine list with a good sampling of Santorini's more interesting labels ar Not too formal, but not ideal for children. Closed lunch; Oct–Apr.	
SERIFOS Takis 🖬 🗐 🔛	€€
Waterfront, Livádi Tel 22810 51159	
Takis is a sophisticated eating place with a large menu featuring plenty of excellent seafood dishes and There is also an extensive wine list, with some of the better wines imported from the islands and the G mainland, as well as good local wine from the barrel. Closed Oct–Apr.	
SIFNOS Artemónas 🖬	€€
Agiou Kostantínou 3, Artemónas Tel 22840 31303	
Located in the Artemónas hotel, this restaurant offers good home-made dishes using organic vegetable Dine in the charming traditional interior with wooden furniture and blue and white tablecloths or sit in the hotel's peaceful garden. Closed Oct–May.	
SIFNOS Odos Oneiron 🛛 🖾	€€€€€
Apollonía Tel 22840 33389	
This is Sifnos's classiest and most expensive restaurant, offering a wide choice of Mediterranean fusion- cooking alongside an array of Greek favourites including grilled seafood. The restaurant is housed in a 19th century island mansion and is a delightful place for a romantic evening. Closed lunch; Oct–Apr.	
SYROS Iliovasilema 🖬 🗐	€€
Galissás Tel 22810 43325	
This aptly named fish taverna at Galissás, 9km (6 miles) from Ermoúpoli, has an extensive menu of main On offer are some interesting seafood pasta recipes, and dishes such as stuffed squid, but the menu als reasonable choice of grills and traditional oven-cooked dishes. Closed Oct–Apr.	
SYROS Lilis 🖬 🗐 🗊	€€€€
Piatsa, Ano Sýros, Ermoúpolis Tel 22810 88087	
Famous for its stunning views over the bay, this excellent restaurant features live <i>bouzoúki</i> and <i>rembéti</i> at weekends. A local legend that is popular with islanders and visitors from Athens. Book ahead for a t Saturday and Sunday evenings. Closed lunch; Nov–Feb.	
TINOS Pallada 🛛 🖬 🗐	۲
Kontogiorgi 7, Tínos Town Tel 22830 23526	
Large, old-fashioned taverna with indoor and outdoor tables in the main market square of Tinos Town. traditional taverna cuisine with plenty of oven-cooked dishes, grills, salads and <i>loukánika</i> (sausages). Th from the barrel is better than average, and a strong local clientele lends authenticity. Closed mid-Dec-e	ne local wine
TINOS Metaxi mas 🖬 🗐	€€€
Tínos Town Tel 22830 25945	
A recent addition to Tinos's portfolio of eating places, this classy <i>mezedopoleio</i> offers a good choice of larger meals, an array of classic ouzos to choose from and wine from the barrel or by the glass. Good a dishes for vegetarians as well as meat-eaters, and a very lively atmosphere, especially in the evening.	
larger meals, an array of classic ouzos to choose from and wine from the barrel or by the glass. Good a dishes for vegetarians as well as meat-eaters, and a very lively atmosphere, especially in the evening.	
larger meals, an array of classic ouzos to choose from and wine from the barrel or by the glass. Good a	
larger meals, an array of classic ouzos to choose from and wine from the barrel or by the glass. Good a dishes for vegetarians as well as meat-eaters, and a very lively atmosphere, especially in the evening.	
larger meals, an array of classic ouzos to choose from and wine from the barrel or by the glass. Good a dishes for vegetarians as well as meat-eaters, and a very lively atmosphere, especially in the evening.	
larger meals, an array of classic ouzos to choose from and wine from the barrel or by the glass. Good a dishes for vegetarians as well as meat-eaters, and a very lively atmosphere, especially in the evening.	assortment of
larger meals, an array of classic ouzos to choose from and wine from the barrel or by the glass. Good a dishes for vegetarians as well as meat-eaters, and a very lively atmosphere, especially in the evening. CRETE AGIA ROUMELI To Farangi	essortment of eee
larger meals, an array of classic ouzos to choose from and wine from the barrel or by the glass. Good a dishes for vegetarians as well as meat-eaters, and a very lively atmosphere, especially in the evening. CRETE AGIA ROUMELI To Farangi Main square Tel 28250 91225 This family-run taverna is the best place to satisfy your appetite after a hike in the Samariá gorge. Speci sfakanies pites (pastries topped with honey, a favourite of the Sfakiá region). The menu also includes st vegetables, vine leaves, grilled meat dishes and fresh fish from the nearby Libyan Sea. Closed Oct–May.	essortment of eee
larger meals, an array of classic ouzos to choose from and wine from the barrel or by the glass. Good a dishes for vegetarians as well as meat-eaters, and a very lively atmosphere, especially in the evening. CRETE AGIA ROUMELI TO Farangi Main square Tel 28250 91225 This family-run taverna is the best place to satisfy your appetite after a hike in the Samariá gorge. Speci sfakanies pites (pastries topped with honey, a favourite of the Sfakiá region). The menu also includes st vegetables, vine leaves, grilled meat dishes and fresh fish from the nearby Libyan Sea. Closed Oct–May	ialities include tuffed
larger meals, an array of classic ouzos to choose from and wine from the barrel or by the glass. Good a dishes for vegetarians as well as meat-eaters, and a very lively atmosphere, especially in the evening. CRETE AGIA ROUMELI To Farangi Main square Tel 28250 91225 This family-run taverna is the best place to satisfy your appetite after a hike in the Samariá gorge. Speci sfakanies pites (pastries topped with honey, a favourite of the Sfakiá region). The menu also includes st vegetables, vine leaves, grilled meat dishes and fresh fish from the nearby Libyan Sea. Closed Oct–May. AGIOS NIKOLAOS To Koutouki Image: Speci Statistic Stati	©© ialities include tuffed Staples
larger meals, an array of classic ouzos to choose from and wine from the barrel or by the glass. Good a dishes for vegetarians as well as meat-eaters, and a very lively atmosphere, especially in the evening. CRETE AGIA ROUMELI To Farangi Main square Tel 28250 91225 This family-run taverna is the best place to satisfy your appetite after a hike in the Samariá gorge. Speci sfakanies pites (pastries topped with honey, a favourite of the Sfakiá region). The menu also includes st vegetables, vine leaves, grilled meat dishes and fresh fish from the nearby Libyan Sea. Closed Oct–May. AGIOS NIKOLAOS To Koutouki Image:	eessortment of ialities include tuffed . Staples i, and wine
larger meals, an array of classic ouzos to choose from and wine from the barrel or by the glass. Good a dishes for vegetarians as well as meat-eaters, and a very lively atmosphere, especially in the evening. CRETE AGIA ROUMELI To Farangi Main square Tel 28250 91225 This family-run taverna is the best place to satisfy your appetite after a hike in the Samariá gorge. Speci sfakanies pites (pastries topped with honey, a favourite of the Sfakiá region). The menu also includes st vegetables, vine leaves, grilled meat dishes and fresh fish from the nearby Libyan Sea. Closed Oct–May. AGIOS NIKOLAOS To Koutouki Image I	©© ialities include tuffed Staples

Key to Price Guide see p330 Key to Symbols see back cover flap



Above the beach at Kaló Neró, this is one of the better places to eat in Makrýgialos. Sofia and Vasíli Drakoú serve hearty, traditional grills and oven-cooked casserole dishes, as well as a choice of fish dishes and lighter snacks. Friendly atmosphere, and nice views of the sea and the surrounding hills. Closed Nov–Mar.

540	IKAVELL	ск5	NEEDS			
MARATHI Pandelis				5		€€
Marathi Beach Tel 22470 32609						
A simple beach taverna by a smal of shady greenery, and an imagin fritters. Also has several simple ro	ative menu – try the	octopus with	i caper leaves, s	spit-roasted go	at or th	ne vegetable
PALAICHORA Oriental Bay				l.		e
Anatoliko Paralía Tel 28230 413.	22					
A little family restaurant beneath reasonable choice of Cretan dishe is a good spot for lunch beside th	s, Greek standards a	nd internatio	nal favourites,	all at affordabl		
RETHYMNO Kyria Maria 20 Moschovitou, 74100 Tel 283	10 29078			la l		e
This colourful little taverna on a n cretan dishes. Its busy during the service, good food and very good	evenings (get there e	early to find a				
RETHYMNO Avlí				A		€€€
22 Xanthoudidou, 74100 Tel 28.	310 26213					
This charming restaurant offers di consists mainly of grilled and roas wines. Attentive service and spotl	t meat and there is a					
RETHYMNO Veneto				a		©©©@
Epimenidou 4 Tel 28310 56634						
The fine dining restaurant of one best wines. The elegantly prepare and Byzantine spicy meat balls. Ta	d meals include lamb	o in vine leave	es, cuttlefish-in	k pasta, prawn	s in saf	fron sauce,
SITEIA Zorbas					H	e
Harbour front, Siteía Tel 28430 2						
This traditional-style taverna on the is the usual array of grilled meat a expensive choices such as grilled	nd fish dishes, oven-	baked mous	sakás, beans ar	nd salads. There	e are al:	so more
VAMOS Sterna tou Bloume Vamos Tel 28250 22932	ofisi					e
Perhaps the best place in Crete to wild artichokes, cuttlefish in fenn taverna dating from the 19th cen	el, rooster in wine, ar	nd oven-cook	ked rabbit, goat	t and chicken.		
ATHENS						
EKALI Avenue 103				E		€€€€€
Thisseos 103, 14565 Tel 21062 6	50400					
Modern, French-influenced cooki hotel in the up-and-coming subu excellent choice of Greek and imp	b of Ekali. The menu					
GAZI Brothel Orpheos 33 & Dekeleon, 11853	Tel 21034 70505					€€€€
This happening bar-restaurant in t crowd of young Athenians. The d place for a quiet evening. Imagina	he lively former indu écor, with the empha	asis on red ar				is is no
KIFISSIA Vardis				E		€€€€€
Pendelikón Hotel, Diligiannis 66,	Kifissiá, 14562 Tel 2	1062 30650				
You will probably want to dress u Vardis is one of the elite few Mich cooking with a Greek twist, using	elin-starred eating pl	laces in Gree	ce. Its menu fo	cuses on conte		
KOLONAKI Le Grand Balco						€€€€€
St George Lycabettus Hotel, 1067						
It is worth visiting Le Grand Balco magnificent view of Athens at nig wines that have begun emerging	ht. The food is good	too and the	wine list featur	res some of the		

Key to Price Guide see p330 Key to Symbols see back cover flap



THISEIO Pil Poul

Corner of Apostolou Pavlou & Poulopoulou, 11851 Tel 210 342 3665

Housed in a 1920s Neo-Classical mansion, Pil Poul serves fashionable Mediterranean cooking with a strong French influence. The magnificent views of the Acropolis from its rooftop terrace draw the crowds to this busy and expensive restaurant. Smart dress and reservations essential. Closed lunch.

SHOPPING IN GREECE

Shopping in the Greek islands can be an entertaining pastime, especially when you buy directly from the producer. This is often the case in the smaller villages, where crafts are a major source of income. Embroiderers and lace makers can



Honey from Evvoia often be seen sitting outside their houses, and potters can be found in their workshops. Apart from these industries, and the food and drink produced locally, most other goods are imported to the islands and therefore carry a heavy mark-up.



Olive-wood bowls and other souvenirs from Corfu Old Town

VAT AND TAX FREE SHOPPING

Usually included in the price, FPA (*Fóros Prostitheménis Axías*) – the equivalent of VAT or sales tax – is about 18 per cent in Greece.

Visitors from outside the EU staying less than three months may claim this money back on purchases over 117 euros. A "Tax-Free Cheque" form must be completed in the store, a copy of which is then given to the customs authorities on departure. You may be asked to show your receipt or goods as proof of purchase.

OPENING HOURS

Allowing for plenty of exceptions, shops and boutiques are generally open on Monday, Wednesday and Saturday from 9am to 2:30pm, and on Tuesday, Thursday and Friday from 9am to 2pm and 5pm to 8pm. Supermarkets, found in all but the smallest communities, are often familyrun and tend to stay open longer hours, typically Monday to Saturday from 8 or 9am to 8 or 9pm. Sunday shopping is possible in most tourist resorts. The corner períptero (street kiosk), found in nearly every town, is open

from around 7am to 11pm or midnight, selling everything from aspirins to ice cream.

MARKETS

Most towns in the Greek islands have their weekly street market (*laiki agorá*), a colourful jumble of the freshest and best-value fruit and



Basket of herbs and spices from a market stall in Irákleio, Crete

vegetables, herbs, fish, meat and poultry – often juxtaposed with a miscellany of shoes and underwear, fabrics, household items and sundry electronic equipment.

In larger towns, the street markets are in a different neighbourhood each day, usually opening early and packing up by about 1:30pm, in time for the afternoon siesta. Prices are generally cheaper than in the supermarkets, and a certain amount of bargaining is also acceptable, at least for non-perishable items.

FOOD AND DRINK

Culinary delights to look out for in the shops and markets of the Greek islands include honey, pistachios, olives, herbs and spices. Good cheeses include the salty feta, and the sweet *anthótyro* from Crete; for something sugary, try the numerous pastries and biscuits (cookies) of the *zacharoblasteio*.

Greece is also well known for several of its wines and spirits. These include brandy, ouzo (an aniseed-flavoured spirit), retsina (a resinated wine) and, from Crete, the firewater known as raki.

SIZE CHART								
Women's dresses, coats and skirts								
Greek		44	46	48	50	52	54	(size)
GB/Australiar	1	10	12	14	16	18	20	(size)
US		8	10	12	14	16	18	(size)
Men's suits,	shirts	s and	jumpe	ers				
Greek	44	46	48	50	52	54	56	(size)
GB/US	34	36	38	40	42	44	46	(inches)
Australian	87	92	97	102	107	112	117	(cm)
Women's sho	bes							
Greek		36	37	38	39	40	41	(size)
GB		3	4	5	6	7	8	(size)
US/Australian		5	6	7	8	9	10	(size)
Men's shoes								
Greek		40	41	42	43	44	45	(size)
GB/Australiar	1	7	$7^{1/2}$	8	9	10	11	(size)
US		$7^{1/2}$	8	$8^{1/2}$	9½	$10^{1/2}$	$11^{1/2}$	(size)

What to Buy in Greece

Traditional handicrafts though not particularly cheap, do offer the most genuinely Greek souvenirs. These cover a range of items from finely wrought gold reproductions of ancient Minoan pendants to rustic pots, wooden spoons and handmade sandals. Leatherwork is particularly noted on the island of Crete where the town of Chaniá (see p252) hosts a huge



Rug from Anógeia, Crete

leather market. Among the islands renowned for their ceramics are Crete, Lésvos and Sífnos. Many villages throughout the Greek islands

produce brightly coloured embroidery *(kéntima)* and wallhangings, which are often hung out for sale. You may also see thick *flokáti* rugs. They are handwoven from sheep or goat's wool, but are more often produced in the mountainous regions of mainland Greece than on the islands themselves. In the smaller island communities crafts are often cottage industries which earn the entire family a large chunk

of its annual income during the summer. There is usually room for some bartering when buying from the villagers.



Gold jewellery is sold mainly in larger towns. Modern designs are found in jewellers such as Lalaounis, and reproductions of ancient designs in museum gift shops.

shops. As here, they

from the rich-textured

wood of the native olive tree.

Ornate utensils. such as these wooden

spoons, are found in traditional craft

are often hand-carved into the

shapes of figures and produced

generally sold in sbops and monasteries. They range from very small portraits to substantial pictures. Some of the most beautiful, and expensive, use only age-old traditional techniques and materials.

Icons are



Kombolóï, or worry beads, are a traditional sight in Greece; the beads are counted as a way to relax. They are sold in souvenir shops and jewellers.

Kitchenware is found in most markets and in specialist shops. This copper coffee pot (mpríki) is used for making Greek coffee.

Leather goods are sold throughout Greece. The bags, backpacks and sandals make useful and good-value souvenirs. Ornamental ceramics come in many shapes and finishes. Traditional earthenware, often simple, functional and unglazed, is frequently for sale on the outskirts of Athens and the larger towns of the islands.

SPECIALIST HOLIDAYS AND OUTDOOR ACTIVITIES

If you feel you want more of a focus to your holiday in the Greek islands. there are many organized tours and courses available that cater to special interests. You can visit ancient archaeological sites with a learned academic as your guide, you can improve your writing skills, paint the Greek landscape or learn the Greek language, learn to cook



Moped in Rhodes

Greek food and appreciate Greek wines. or develop your spirituality. All kinds of are covered on pages 348-9.

walking tours, as well as botanical and bird-watching expeditions, are available in the islands. So too are golf, tennis, cycling and horseriding holidays. If you prefer to be pampered or rejuvenated. Greek spas now rival the best in Europe, and there is even a naturist hotel on Crete for help with the all-over tan Information on sailing and watersports, and

advice on choosing the perfect beach.



Visitors at the ancient theatre at Delos (see pp218-19)

ARCHAEOLOGICAL TOURS

For those interested in Greece's glorious ancient past, a tour to some of the famous archaeological sites, accompanied by qualified archaeologists, can make for a fascinating and memorable holiday. In addition to visiting ruins, many tours take in Venetian fortresses. Byzantine churches, caves, archaeological museums and monasteries along the way.

Filoxenia organizes tours with Minoan. Roman and



Tourists visiting caves near Psychró, in Crete

medieval interests. The island of Crete is one of their main destinations, taking in sites at Réthymno (see pp258–9), as well as the Minoan palace at Knosós (see pp272-3). History and archaeology specialists Andante Travels also operate tours of Minoan Crete, with two specialist guest lecturers accompanying the group.

CREATIVE HOLIDAYS

With their vivid landscapes and renowned quality of

light, the Greek islands are an inspirational destination for artistic endeavour. Courses in creative writing, and drawing and painting, are available at all levels.

The Skyros Centre (see p116), on the island of the same name, offers two locations - one at the main town and another at the

remote village of Atsítsa - for self-development and therapeutic holidays, including themes directed towards writing and painting as well as voga Filoxenia also offers various creative holidays on several of the islands. Laskarina Holidays runs painting holidays on Chálki, Nísyros and Sými. Simpson's Greece organises drawing and painting holidays that focus on the landscape of Crete. Their courses cater for beginners through to advanced level. For the flexible, voga holidays on Paxós and Corfu are available through Travel à la Carte.

GREEK LANGUAGE COURSES

Immersing yourself in a language is the best and most enjoyable way to learn. Greek language courses at all levels are available in Límni on the island of Evvoia and on Sýros. The courses can be booked through the Greek company of Omilo in Athens, who offer a variety of courses from two weeks up to eight weeks.

NATURE HOLIDAYS

The Greek islands are rich in natural beauty, and you need not be a fanatical botanist or ornithologist to enjoy the stunning wild flowers and variety of birdlife. Spring is the best time to explore the countryside, when the colourful flowers are in bloom, especially on lush

islands such as Corfu and on mountainous Crete. It is also a good time to see the influx of migrating birds, which rest and feed in Greece on their journeys between Africa and Europe.

The Hellenic Ornithological Society details further information on wild birds and their habitats as well as related activities and events Limosa Holidays is a specialist tour operator offering trips centred around bird-watching and botany. They have established tours to several islands, as has The Travelling Naturalist, Island Holidays offers similarly themed tours on Crete. Simpson's Greece also explore the wildlife of Crete on their specialist walking tours. The tours are adapted to the needs and abilities of



A chameleon, found mainly on Crete

the group but generally operate at a relaxed pace.

More information on the wildlife of Crete and other specialist tour operators is given on pages 246–7. Note that these types of holidays also incorporate into the tours visits to nearby historical and archaeological sites.

WALKING AND TREKKING

The hills of the Greek islands are a walker's paradise, particularly between March and June, when the countryside is verdant, the sun is not too hot and wild flowers abound. Many of the islands provide fine locations and scenery in which to walk, and the lack of too many organised trails gives a greater sense of freedom and discovery.

Trekking Hellas arranges walking holidays in the White Mountains of Crete, and on Andros and Tínos in the Cyclades. Sherpa Expeditions leads tours through the mountainous interior of western Crete, including the Samariá Gorge (see pp254–5), and Ramblers Holidays offers



Walkers climbing Mount Idi in central Crete

walking throughout the Greek islands, including some of the lesser-visited islands such as Nísvros and Ikaría.

Simply Crete arranges walking tours on Crete, while Inntravel features walking tours of Crete Lésvos and Sámos Walking tours of Crete to see the spring flowers are available through Freelance Holidays and from Simpson's Greece. Spring and autumn walking trips from Laskarina Holidays include the islands of Sámos, Ikaría and Tílos. Explore organises walks along the Corfu Trail, a walking holiday in Crete, and another visiting several of the Aegean islands, while Travelsphere has walking in Crete and Wavmark Holidays has walking in both Crete and Lésvos.

For the independent trekker, guides such as *The Mountains* of *Greece: A Walker's Guide* (Cicerone Press), and the various Sunflower Guides dealing with the Greek islands are invaluable sources of information. If you are not one for the hardy mountain hike, there are plenty of less strenuous options too.

¹Trails in Greece are not generally marked as well as in many other countries in Europe, with exceptions such as the excellent Corfu Trail. The Greek way is much simpler than signposts: they put a blob of red paint on rocks and walls, to indicate the path. Needless to say, these do not always work as well as they should.

On the positive side, many of the islands have locally published booklets or leaflets containing walks, which can be bought in shops, though some of them are available for free, supported by local walking groups and organisations. In the Ionian Islands, for example, there is a wide range of excellent walking leaflets published by **Friends of the Ionian**. These leaflets are widely available.

CRUISES AND BOAT TRIPS

Greece's unique combination of natural beauty and fascinating history makes a cruising holiday both relaxing and stimulating. Greek cruises run between April and October, and there are a variety of options available, ranging from a full luxury cruise to short boat trips.

Odyssey Sailing Greece provide information on a wide range of available options,



Daytrip boats in Mandráki Harbour, Rhodes

from economy cabin cruises to fully crewed VIP motor yachts. Operators such as

Swan Hellenic Cruises, Travelsphere and Voyages of Discovery in the UK, Metro Tours and Hellenic Holidays in the US, offer allinclusive holidays onboard large luxury liners, with guest speakers versed on a range of subjects from archaeology to marine biology. Such cruises tend to incorporate the Greek islands into extensive routes from Italy to the Middle East, or to the Black Sea.

A more informal option is to take a trip on one of the graceful tall ships operated by **Star Clippers**, who have various routes linking Athens with Venice or Istanbul, or through the Cycladic islands.

At the other end of the spectrum, there are many less extensive boat trips from tourist centres to nearby islands and places of interest. Organized locally, these trips are best booked on the spot.

CYCLING AND MOPEDS

Freewheeling cyclists can hire bikes at most holiday resorts, including the latest mountain bikes, but more organised options are available on Crete from **Simpson's Greece** and on Kefalloniá with **Explore**. Even the smallest resorts will also have moped, scooter and perhaps motorbike rental agencies.

Mopeds are a cheap and easy way of getting about, but holidavmakers are advised to use them with caution, especially if you do not normally drive one when at home. In fact some tour operators discourage their clients from renting them. Island roads can have many rough patches, with sudden potholes or patches of loose gravel, causing mopeds and scooters to skid and frequently come off the road. Greek car drivers also drive aggressively, some with little regard for vulnerable moped users. Accidents are so commonplace that anyone rents a scooter or moped at their own risk.

HORSE RIDING

Those who prefer horse riding are also well catered for, with **Unicorn Trails** organising trips to Kefallonia, including the chance to swim with your horse in the sea, and to Crete, with its mountainous terrain. Riding in Corfu features in the programme of **Equitour**, based at the Vassilika Stables in the Rópa Plain to the south (*see p82*).

GOLF AND TENNIS

Tucked away on the Rópa Plain on Corfu is one of the best courses in Europe, where vou can play as a guest if you happen to be there on holiday, or you can organise a special tour out there with golfing specialists such as Bill Goff Golf Tours and 3D Golf Golf courses on the islands are not widespread - apart from minigolf and crazy-golf! But Golf Afandou at Afántou on Rhodes has an 18-hole course, and there are two courses on Crete: the Crete Golf Club in Chersónisos and the Porto Elounda Golf Course located within the Porto Flounda Resort. For information on these and other golf courses on the mainland, contact the Hellenic Golf Federation

Tennis players would be advised to book a holiday at one of the bigger hotels, many of which have their own tennis courts. Municipal courts and private clubs do exist but tend not to be as good. The Portomyrina Hotel on Límnos has three courts and two tennis coaches available, with special tennis holidays bookable through **Neilsen Active Holidays**.

NATURISM

Nude sunbathing is only allowed in Greece on designated nudist beaches, but in practice people strip off on quiet beaches all over the islands. As long as the beaches are reasonably private and you do not offend local people, there is seldom a problem.

There is one licensed naturist hotel in the Greek islands: the **Vritomartis Hotel** near Sfakiá on the south coast of Crete. It is a delightful hotel, and also welcomes non-naturist guests as naturism is only practiced around the swimming pool and at the beach, and not in any indoor areas.

SPAS

Greece is well endowed with natural hot springs – a result of volcanic activity – and several islands have developed these as spas, offering such treatments as hydrotherapy, physiotherapy and hydromassage.

The main centres are listed on the EOTs (Greek Tourist Offices) information sheet *Spas in Greece*, and include Kos and Nisyros in the Dodecanese, Ikaría, Lésvos and Límnos in the Northeast Aegean group, Zákynthos in the Ionians and Kýthnos in the Cyclades.

Some of the large resort hotels also have excellent spa facilities, most notably around Eloúnta (*see p278*) on Crete and on upmarket islands such as Mýkonos and Santoríni.

FOOD AND WINE

In medieval times Greece produced the best wine in Europe and after a long lull, when a lot of Greek wine was barely drinkable, today's wine makers are rediscovering their skills. A cruise which visits several of the country's leading vineyards can be booked through UK wine tour specialists,

Arblaster and Clarke

There is a greater interest in Greek cuisine recently too, and cookery holidays on the island of Sými are available with Laskarina Holidays.

Also offering holidays that combine the culture, food and wine of Crete are **Simpson's Greece**. Their specialised tours take you into the homes of ordinary Cretans, where you can savour traditional home-cooked food and local wines. The tours are organised thematically and look at local activities, such as organic olive farming and wine making. DIRFCTORY

ARCHAEOLOGICAL TOURS

Andante Travels

The Old Barn, Old Road, Alderbury, Salisbury, SP5 3AR, UK *Tel* 01722 713800 www.andantetravels.co.uk

Filoxenia

Castle Howard, York, YO60 7JU, UK *Tel* 01653 617755 www.filoxenia.co.uk

CREATIVE HOLIDAYS

Filoxenia (see Archaeological Tours)

Laskarina Holidays Bolney Place, Cowfold Road, Bolney, West Sussex, RH17 SQT, UK Tel 01444 880380 www.laskarina.co.uk

Simpson's Greece 44 Sheen Lane, East Sheen, London, SW14 8LP, UK Tel 0845 811 6502 www.simpsontravel.com

Travel à la Carte The White House, Drove Lane, Thatcham, RG18 9NL, UK Tel 01635 201250.

GREEK LANGUAGE COURSES

Omilo

PO Box 61070, 15101 Maroussi, Athens *Tel* 210 612 2896 www.omilo.com

NATURE HOLIDAYS

Hellenic Ornithological Society

Vasileos Irakleiou 24, 10682 Athens. **Tel** 210 822 7937 www.ornithologiki.gr/en/ enmain.htm

Island Holidays

PO Box 26317, Comrie, Crieff PH6 2YL, UK. **Tel** 01764 670107. www.islandholidays.co.uk

Limosa Holidays Suffield House, Northrepps, Norfolk, NR27 0LZ, UK.

Tel 01263 578143 www.limosaholidays.co.uk Simpson's Greece

(see Creative Holidays) The Travelling Naturalist

PO Box 3141, Dorchester, Dorset, DT1 2XD, UK **Tel** 01305 267994

WALKING AND TREKKING

Explore 55 Victoria Road, Farnborough, Hants, GU14 7PA, UK Tel 0870 333 4001 www.explore.co.uk

Freelance Holidays www.freelanceholidays.co.uk

Friends of the Ionian

www.foi.org.uk

Inntravel Castle Howard, York, YO60 7JU, UK Tel 01653 617906 www.inntravel.co.uk

Ramblers Holidays

Lemsford Mill, Lemsford Village, Welwyn Garden City, Herts, AL8 7TR, UK *Tel* 01707 331133 www.ramblersholidays. co.uk

Sherpa Expeditions

131a Heston Road, Hounslow, Middlesex, TW5 0RF, UK *Tel 0208 577 2717* www.sherpaexpeditions. com

Simply Crete www.simplytravel.co.uk

Travelsphere

Compass House, Rockingham Road, Market Harborough, Leicestershire, LE16 7QD, UK **Tel** 0800 191418 www.travelsphere.co.uk

Trekking Hellas Filellinou 7, 10557 Athens Tel 210 331 0323 www.trekking.gr

Waymark Holidays 44 Windsor Road, Slough, Berkshire, SL1 2EJ Tel 01753 516477 www.waymarkholidays. com

CRUISES AND

BOAT TRIPS

Hellenic Holidays

1501 Broadway, Suite 1512, New York, NY 10036, USA *Tel* 212 944 8288 www.hellenicholidays.com

Metro Tours 484 Lowell St, Peabody, MA 01960, USA. *Tel 800 221 2810* www.metrotours.com

Odyssey Sailing Greece

Antonopoulo 158D, 38221 Volos. *Tel 24210 36676/58116* www.odysseysailing.gr

Star Clippers Crown House, Crown Street, Ipswich IP1 3HS, UK *Tel* 01473 292029 www.starclippers.co.uk

Swan Hellenic Cruises Richmond House, Perminus Terrace, Southampton SO14 3PN, UK Tel 0845 355 5111 www.swanhellenic.com

Travelsphere (see Walking and Trekking)

Voyages of Discovery 1 Victoria Way, Burgess Hill, W. Sussex, RH15 9NF, UK Tel 0845 612 9149 www.voyagesofdiscovery. com

CYCLING AND MOPEDS

Explore 55 Victoria Road, Farnborough, Hants, GU14 7PA, UK Tel 0870 333 4001 www.explore.co.uk

Simpson's Greece (see Creative Holidays)

HORSE RIDING

Equitour Petershold Farm, Minstead, Lyndhurst, Hants, SO43 7GJ, UK *Tel* 0800 043 7942 www.equitour.co.uk

Unicorn Trails

2 Acorn Centre, Chestnut Avenue, Biggleswade, Beds, SG18 0RA, UK *Tel* 01767 600606 www.unicorntrails.com

GOLF AND TENNIS

Bill Goff Golf Tours

175 King Street, South Shields, Tyne and Wear, NE33 1DP, UK **Tel** 0870 4012020 www.billgoff.com

Crete Golf Club

PO Box 106, 70014 Hersonissos, Crete *Tel 28970 2600*

Golf Afandou Afántou Bay, Rhodes *Tel 22410 51451* www.afandougolfcourse.

Hellenic Golf Federation

Neilson Active Holidays

Locksview, Brighton Marina, Brighton BN2 5HA *Tel 0870 333 3356* www.neilson.co.uk

Porto Elounda Resort Elounda, Crete 72053

Tel 28410 41903 www.portoelounda.gr

3D Golf 61 New Road, Ayr, Scotland KA8 8DA, UK *Tel* 01292 263331 www.3dgolf.com

NATURISM

Vitromatis Hotel Chora Sfakion, Crete Tel 282 509 1112

Tel 282 509 1112 www.vritomartis.gr

FOOD AND WINE

Arblaster and Clarke

Farnham Road, West Liss, Hants, GU33 6JQ, UK *Tel* 01730 8933440 www.winetours.co.uk

Laskarina Holidays (see Creative Holidays)

Simpson's Greece (see Creative Holidays)

BEACHES AND WATERSPORTS

With hundreds of islands, crystalclear seas and beaches of every kind, it is not surprising that so many water-lovers are attracted to Greece Although people swim most of the year round, the main season for watersports is from late May to early November. All

enjoyed, especially in the larger and more developed resorts. and rental fees are still quite reasonable compared with other Mediterranean destinations But if you prefer a more leisurely vacation. you can always choose from the many beautiful and tranquil beaches to be found on the islands.



WATERSPORTS

With so much coastline facilities catering for watersports are numerous. windsurfing has become very popular, and waters recommended for this include those around Corfu Lefkáda and Zákynthos in the Ionian islands. Lésvos and Sámos in the Northeast Aegean Kos in the Dodecanese. Náxos in the Cyclades and the coast around Crete The Hellenic Water-ski Federation can offer the best advice. For a little more money you could take up water-skiing or jet-skiing; and at the larger resorts parasailing is also available. If you need instruction, you will find that many of the places that rent equipment also provide tuition.



Holiday-makers learning the skills of windsurfing in coastal waters

kinds of watersports can be Beach parasol



Holiday company flags flying on "Golden Beach", Páros

REACHES

Beaches vary greatly in the Greek islands, offering everything from shingle and volcanic rock to gravel and fine sand. The Cyclades and Ionian Islands are where the sandy beaches tend to be. and of these the best are usually on the south of the islands. Crete's beaches are also mostly sandy, but not exclusively. The Northeast Aegean, Dodecanese and Sporades are a mixture of sandy and pebbly beaches. Some islets, such as Chálki and Kastellórizo have few or no beaches at all. But. in compensation, they often have very clear seas, which can be good for snorkelling.



Swimmers diving off the boards at a pool by the beach on Rhodes

Any beach with a Blue Flag (awarded annually by the Hellenic Society for the Protection of Nature in coniunction with the European Union) is guaranteed to have its water tested every 15 days for cleanliness and purity, as well as meeting over a dozen other environmental criteria. These beaches tend to be among the best, and safest for children, though they can be very crowded

Also worth trying out are beaches recommended in the headings for each entry in this guide. Occasionally the main beach near the port of an island is run by the EOT (Greek Tourist Office). There will be a charge for its use, but it will be kept clean and often have the added benefit of showers. Topless bathing is widespread, though nude bathing is still officially forbidden, except on a few designated beaches: it is never allowed within sight of a church.

The Greek seas are generally safe and delightful to swim in, though lifeguards are almost non-existent in Greece. Every year there are at least a few casualties, especially on



Hire centre for watersports equipment, Rhodes

SCUBA AND SNORKELLING

The amazingly clear waters of the Mediterranean and Aegean reveal a world of submarine life and archaeological remains. Snorkelling (see pp24-5) can be enjoyed almost anywhere along the coasts, though scuba diving is severely restricted. Designated areas for diving are around Crete, Rhodes, Kálymnos and Mykonos and also around most of the Ionian Islands. A complete list of places where it is permissible to dive with oxygen equipment can be obtained from the EOT. or by mail from the **Department** of Underwater Archaeology in Athens. Wherever you go snorkelling or diving, it is strictly forbidden to remove any antiquities you see, or even to photograph them.

SAILING HOLIDAYS

Sailing vacations can be booked through yacht charter companies in Greece or abroad. The season runs from April to the end of October or early November, and itineraries are flexible. Charters fall into four main categories. Bareboat charter is without a skipper or crew and is available to those with previous sailing experience (contact the Hellenic Professional and Bareboat Yacht Owners' Association). Crewed charters range from

the modest services of a skipper, assistant or cook to a yacht with a full crew. Sailing within a flotilla, typically in a group of around 6 to 12 yachts, provides the opportunity of independent sailing with the support of a lead boat, contactable by radio. **Thomas Cook** and **Sunsail**



Learning the techniques of sailing

both offer sailing holidays in a flotilla. They also offer the popular "combined vacation". This type of vacation mixes cruiser sailing with the added interest of coastal pursuits, such as shore-based dinghy sailing and windsurfing.



Sailing aboard a yacht in the Greek seas

DIRECTORY

USEFUL ORGANIZATIONS

Department of Underwater Archaeology Kallispéri 30, 11742 Athens. Tel 210 924 7249.

Greek Yacht Brokers' and Consultants' Association Marina Zeas, 185 36 Piraeus. Tel 210 453 3134.

Hellenic Professional and Bareboat Yacht Owners' Association

Marina Zeas, 185 36 Piraeus. **Tel** 210 452 6335 or 210 428 0465. Hellenic Water-ski Federation Leofóros Possidónos, 16777 Athens. **Tel** 210 994 4334.

Hellenic Yachting Federation Possidónos 51, Piraeus. Tel 210 940 4828.

YACHT CHARTER COMPANIES

Sunsail

Port House, Port Solent, Portsmouth PO6 4TH, England. *Tel 02392 222222.* Sales@sunsail.com

Tenrag Yacht Charters

Tenrag House, Preston, Canterbury, Kent CT3 1EB, England. **Tel** 01227 721874. (i) info@tenraq.com

Zeus Charter and Yacht Brokers Papada 2, 11525 Athens,

Tel 210 691 9191.

Thomas Cook Holidays Tel 08705 666222 (direct booking).

Ulysses Tours Inc. 645 Fifth Ave, New York, NY 10022. *Tel* 1-800-431-1424. www.ulyssestours.com



SURVIVAL Guide



PRACTICAL INFORMATION 352-361 TRAVEL INFORMATION 362-371

PRACTICAL INFORMATION

G hedonistic. Its physical beauty, hot climate and warm seas, together with the easy-going outlook of its people, are all conducive to a relaxed holiday. It does pay, however, to know something about the nuts and bolts of Greek life to avoid unnecessary frustrations– when to visit, what to bring, how to get around and what to do if

WHEN TO VISIT

High season in the Greek islands – from late June to early September – is the hottest (*see p51*) and most expensive time to visit, as well as being very crowded. December to March are the coldest and wettest months everywhere, with reduced public transport, and many hotels and restaurants closed throughout the winter.

Spring (from late April to May) is one of the loveliest times to visit the islands – the weather is sunny but not yet debilitatingly hot, there are relatively few tourists about, and the countryside is ablaze with brightly coloured wild flowers, against a backdrop of fresh, verdant vegetation.

WHAT TO BRING

Most of life's comforts are available in Greece, but a few items that are advisable to take include: a good map of the area in which you intend to stay (*see p370*); an AC adaptor for your electrical gadgetry (*see p355*); sunglasses and a sun hat, mosquito repellent, any medical supplies you might need and a highfactor suntan lotion.

Apart from swimwear, light clothing is all you need for most of the year, although a sweater or light jacket for the evening is also recommended, and is essential either side of high season, in May and October. During winter and spring, rainwear should be taken, as well as warm clothes.

Many religious buildings have dress codes (usually signposted) that should be adhered to *(see p355)*.

EAEFXOX ALABATHPION PASSPORT CONTROL

Passport control sign at a Greek airport

VISA REQUIREMENTS

Visitors from EU countries, the US, Canada, Australia and New Zealand need only a valid passport for entry to Greece (no visa is required), and can stay for a period of up to 90 days. For longer stays a resident's permit must be



Visitors on the beach in high summer

nd things go wrong. Greece is no longer the cheap holiday destination it once was, though public transport, vehicle hire, eating out and hotel accommodation are still relatively inexpensive compared with most other European countries. Tourist information is available through the many EOT offices (*see p354*), which offer plenty of advice on the practical

aspects of your stay.

obtained from the **Aliens' Bureau** in Athens, or the local police in remoter areas.

Non-EU citizens planning to work or study in Greece should contact their local Greek consulate a few months in advance about visa requirements and work permits.

CUSTOMS

Visitors entering Greece from within the EU are no longer subject to any customs controls or other formalities. Limits for duty-paid goods have been similarly relaxed in

> recent years, though anything valuable should be recorded in your passport upon entry if it is to be re-exported. Visitors coming from non-EU countries may be subject

to the occasional spot check on arrival in Greece.

The unauthorized export of antiquities and archaeological artifacts from Greece is treated as a serious offence, and penalties range from hefty fines to prison sentences.

Any prescription drugs that are brought into the country should be accompanied by a copy of the prescription for the purposes of the customs authorities (*see p357*).

Restrictions on the import and export of money are covered on page 359.

On 30 June 1999, the intra-EU Duty and Tax Free Allowances, better known as Duty Free and mainly affecting such luxury items as alcohol, perfumes and tobacco, were abolished. EU residents can now import greater amounts of these goods, as long as they are for personal use.



A family arriving at a Greek airport

TRAVELLING WITH CHILDREN

Children are much loved by the Greeks and welcomed just about everywhere. Babysitting facilities are provided by most hotels on request, though check before you book in (*see p299*).

Concessions of up to 50 per cent are offered on most forms of public transport for children aged 10 and under, but in some cases it is 8 and under.

Swimming in the sea is generally safe for kids, but keep a close eye on them as lifeguards are rare in Greece. Also be aware of the hazards of overexposure to the sun.

WOMEN TRAVELLERS

Greece is a very safe country and foreign women travelling alone are usually treated with respect, especially if dressed modestly (*see p355*). However, in tourist areas lone women may draw unwanted attention from young Greek men. Hitchhiking alone in Greece is not advisable.

STUDENT AND YOUTH TRAVELLERS

Within Greece itself, no con cessions are offered on ferry, bus or train travel, except to students actually studying in Greece. However, there are plenty of deals to be had getting to Greece, especially during low season. There are scores of agencies for student and youth travel. including STA Travel which has 120 offices worldwide IVHF (International Youth Hostel Federation) membership cards are rarely asked for in Greek hostels but to be on the safe side it is worth joining before setting off. Most state-run

museums and archaeological sites are free to EU students holding a valid International Student Identity Card (ISIC); non-EU students with an ISIC

card are usually entitled to a 50 per cent reduction. There are no youth concessions available for these entrance fees, but occasional discounts are possible with a "Go 25" card, which can be obtained from an



International student identity card

obtained from any STA office by travellers who are under 26.

FACILITIES FOR THE DISABLED

There are few facilities in Greece for assisting the disabled – sights with wheelchair access are indicated for entries in this guide. In the UK, organizations such as **Tourism For All** and **Door to Door** (*see p301*) give advice. In the US, **SATH** also has useful information. Agencies such as **The Assisted Travel Service** organize holidays for the disabled. Sailing holidays are offered by **Odyssey Sailing** (*see p345*).



especially during low A sign directing access for wheelchairs at a season. There are Greek airport

DIRECTORY

GREEK TOURIST OFFICES (EOT)

Greek National Tourist Board Internet Site

Athens

Tsocha 24, Ambelokipi, 11521 Athens. *Tel* 210 870 7000. Amalías 26. *Tel* 210 331 0640.

Australia

37-49 Pitt St, Sydney, NSW 2000. *Tel* (612) 9241 1663.

Canada

91 Scollard St, 2nd Floor, Toronto, Ontario M5R 1G4. *Tel* (416) 968-2220.

United Kingdom and Republic of Ireland

4 Conduit St, London W1S 2DJ. Tel 020-7495 9300.

USA

Olympic Tower, 645 Fifth Ave, New York, NY 10022. **Tel** (212) 421-5777.

USEFUL ADDRESSES

Aliens' Bureau

Antigónis 99, Kolonos, Athens. Tel 210 510 2813.

Hosteling International USA

8401 Colesville Road, Suite 600, Silver Spring, MD 20910. **Tel** (301) 495-1240.

Pacific Travel

Níkis 26, 10557 Athens. **Tel** 210 324 1007 or 210 322 3213.

STA Travel

11 Goodge St, London W1T 2PF. *Tel 08701 600599.* www.statravel.co.uk

10 Downing St, New York, NY 10014. **Tel** (212) 627-3111.

SATH (Society for the Advancement of Travel for the Handicapped)

347 Fifth Ave, Suite 610, New York, NY 10016. *Tel* (212) 447-7284. www.sath.org

The Assisted Travel Service

1 Tank Lane, Purfleet, Essex RM19 1TA. Tel 01708 863198. www.assistedholidays.com

Holiday Essentials



For a carefree holiday in Greece, it is best to adopt the philosophy *sigá*, *sigá* (slowly, slowly). Within this principle is the ritual of the afternoon siesta, a practice that should be taken seriously, particularly during the hottest months when it is almost a physiological necessity. Almost everything closes for a few

at reopen their doors, the restaurants start filling up and, at seafront locales, practically everyone partakes in the *volta*, or evening stroll – a delightful Greek institution.

TOURIST INFORMATION

Tourist information is available in many towns and villages in Greece, either in the form of government-run EOT offices (Ellinikós Organismós Tourismoú or the Hellenic Tourism Organization), municipally run tourist offices, the local tourist police (see p.356), or privately owned travel agencies. The EOT publishes an array of tourist literature, including maps, brochures and leaflets on transport and accommodation – be aware though that not all of their information is up to date and reliable. The addresses and phone numbers of the EOT and municipal tourist offices, as well as the tourist police, are listed throughout this guide.

GREEK TIME

Greece is always 2 hours ahead of Britain (GMT), 1 hour ahead of European countries on Central European Time (such as France), 7 hours

ahead of New York, 10 hours ahead of Los Angeles and 8 hours behind Sydney.

As Greece is now part of the EU, it follows the rule that all EU countries must put their clocks forward to summertime, and back again to wintertime on the same days, in order to avoid any confusion when travelling between countries. This should lessen the chance of missing a ferry or flight due to confusion over the time!



Entry ticket to an archaeological site

OPENING HOURS

Opening hours tend to be vague in Greece, varying from day to day, season to season and place to place. It is therefore advisable to use the times given in this book as rough guidelines only and to check with local information centres for accurate times.

State-run museums and archaeological sites generally open from around 8:30am to 2:45pm (the major ones stay open as late as 8 or 9pm in the summer months).

Mondays and main public holidays (*see p50*) are the usual closing days for most tourist attractions. Locally run and private museums may be closed on additional public holidays and also on local festival days.



A períptero, or kiosk, with a wide array of papers and periodicals

Monasteries and convents are open during daylight hours, but will close for a few hours in the afternoon.

Opening times for shops are covered on page 342, pharmacies on page 357, banks on page 358, post offices on page 361 and OTE (telephone) offices on page 360.

Most shops and offices are closed on public holidays and local festival days, with the exception of some shops within tourist resorts.

The dates of major local festivals are included in the Visitors' Checklists in each main town entry in this guide.

ADMISSION CHARGES

Most state-run museums and archaeological sites charge an entrance fee of between 1.5 and 6 euros. Reductions are available, however, ranging from around 25 per cent for EU citizens aged 60 years and over (use your passport as proof of age) to 50 per cent for non-EU students armed with an international student identity card (ISIC) (*see p353*).

Though most museums and sites are closed on public holidays, the ones that do remain open are free of charge.

EVENTS

The english-language paper *Athens News* has a What's On column, gazetting events all over the city and also those of special interest to children. The tourist office in Amerikis Street has a free monthly English-language magazine, *Now in Athens*,

which has details of cultural events and entertainment in Athens, as does the

weekly Time Out and Greeklanguage *Athinorama*.

A list of Greek festivals and cultural events is given on pages 46–50, but it is worth asking your nearest tourist office about what's happening locally. Other forms of entertainment include the outdoor cinema in summer, which is very popular with the Greeks; most films are in English with Greek subtitles. There are also



A typical sign about dress codes at a monastery

bars, discos and nightclubs in the resorts, as well as tavernas and *kafeneía* (coffee shops), found in every village and often the centre of social life.

RELIGION

Greece is almost entirely-Greek Orthodox. The symbols and rituals of the religion are deeply rooted in Greek culture and are visible everywhere. Saints' days are celebrated throughout Greece (*see p50*), both locally and nationally.

The largest religious minorities are the Muslims of Rhodes and Kos, and the Catholics of Sýros and Tínos, though they constitute less than 1 per cent of the country's total population. Most other non-Orthodox places of worship are situated in Athens.

ETIQUETTE

Like anywhere else, common courtesy and respect is appreciated in Greece, so try speaking a few words of the language, even if your vocabulary only extends as far as the basics (*see pp404–8*).

Though formal attire is rarely needed, modest clothing (trousers for men and skirts for women) is *de rigueur* for visits to churches and monasteries.

Topless sunbathing is generally tolerated, but nude bathing is officially restricted to a few designated beaches.

In restaurants, the service charge is always included in the bill, but tips are still appreciated – the custom is to leave between 10 and 15 per cent. Public toilet attendants should also be tipped. Taxi drivers do not expect a tip, but they are not averse to them either; likewise hotel porters and chambermaids.

PHOTOGRAPHY

Photographic film is readily available in Greece, though it is often quite expensive in tourist areas and close to the maior sights.

> Taking photographs inside churches and monasteries is officially forbidden; within museums photography is usually permitted, but flashes and tripods are often not. In most cases where a stills camera is allowed, a video camera will also

riest be fine, but you may

have to pay an extra fee. At sites, museums or religious buildings it is best to gain permission before using a camera, as rules do vary.



Two-pin adaptor, for use with all British appliances when in Greece

Greece, like other European countries, runs on 220 volts/50 Hz AC. Plugs have two round pins, or three round pins for appliances that need to be earthed. The adaptors required for British electrical appliances are difficult to find in Greece so bring one with you. Similarly, transformers are needed for North American equipment.

CONVERSION CHART

Greece uses the metric system, with two small exceptions: sea distances are expressed in nautical miles and land is measured in *strêmmata*, the equivalent of about 0.1 ha (0.25 acre).

Imperial to Metric

- 1 inch = 2.54 centimetres
- 1 foot = 30 centimetres
- 1 mile = 1.6 kilometres
- 1 ounce = 28 grams
- 1 pound = 454 grams 1 pint = 0.6 litres
- 1 gallon = 4.6 litres

Metric to Imperial

- 1 millimetre = 0.04 inches
- 1 centimetre = 0.4 inches
- 1 metre = 3 feet 3 inches
- 1 kilometre = 0.64 miles
- 1 gram = 0.04 ounces
- 1 kilogram = 2.2 pounds 1 litre = 1.8 pints

DIRECTORY

EMBASSIES IN GREECE

Australia

Kifissias and Alexandras, 11523 Athens. **Tel** 210 870 4000.

Canada

Gennadíou 4, 11521 Athens. Tel 210 727 3400.

Republic of Ireland

Vassiléos Konstantínou 7, 10674 Athens. **Tel** 210 723 2771/2.

New Zealand

Kifissias 76, 11232 Athens. *Tel* 210 692 4136.

United Kingdom Ploutárchou 1.

10675 Athens. **Tel** 210 727 2600.

USA

Vasilíssis Sofías 91, 10160 Athens. **Tel** 210 721 2951.



Personal Health and Security

Greece is one of the safest European countries to visit, with a time-honoured tradition of honesty that still survives despite the onslaught of mass tourism. But, like travelling anywhere else, it is still advisable to take out a comprehensive travel insurance policy. One place where danger is ever present, however, is on the road. Driving is a volatile matter in Greece, which now has the highest

accident rate in Europe. Considerable caution is recommended, for drivers and pedestrians.

PERSONAL SECURITY

Fire convice

omblom

The crime rate in Greece is very low compared with other European countries. Nevertheless, a few precautions are worth taking, like keeping cars and hotel rooms locked, watching your handbag in public, and not keeping all your documents together in one place. If you do have anything stolen, contact the police or tourist police.

POLICE

Greece's police are split into three forces: the regular police, the port police and the tourist police. The tourist police are the most useful for vacationers, combining normal police duties with tourist advice. Should you suffer a theft, lose your passport or have cause to complain about shops, restaurants, tour guides or taxi drivers, your case should first be made to them. As every tourist police office claims to have at least one English speaker, they can act as interpreters if the case needs to involve the local police. Their offices also offer maps, brochures, and advice on finding accommodation.

LEGAL ASSISTANCE FOR TOURISTS

European consumers' associations together with the European Commission have created a programme, known as **EKPIZO**, to inform tourists of their rights. Its aim is specifically to help vacationers who experience problems with hotels, campsites, travel



A policeman giving directions to vacationers

agencies and so forth. They will furnish tourists with the relevant information and, if necessary, arrange legal advice from lawyers in English, French or German. Contact the Crete office for their telephone numbers on the other islands.

MEDICAL TREATMENT AND INSURANCE

British and EU citizens are entitled to free emergency medical care in Greece on presentation of a European Health Insurance Card (available from the UK Department of Health and most UK post offices). Be aware, however, that public health facilities are limited on the islands and private clinics are expensive. Visitors are strongly advised to take out comprehensive travel insurance (available from travel agents, banks and insurance brokers) covering both private medical treatment and loss or theft of personal possessions. Be sure, too, to read the small print: not all policies, for instance,

will cover you for activities of a "dangerous" nature, such as motorcycling and trekking; not all policies will pay for doctors' or hospital fees direct, and only some will cover you for ambulances and emergency flights home. Paying for your flight with a credit card such as Visa or American Express will also provide limited travel insurance, including reimbursement of your air fare if the agent happens to go bankrupt.

HEALTH PRECAUTIONS

It costs little or nothing to take a few sensible precautions when travelling abroad. and certain measures are essential if vacationing in the extreme heat of high summer. The most obvious thing to avoid is overexposure to the sun, particularly for the fairskinned wear a hat and goodquality sunglasses, as well as a high-factor suntan lotion. If vou do burn. calamine lotion or aloe gel are soothing. Heat stroke is a real hazard for which medical attention should be sought immediately: heat exhaustion and dehvdration (made worse by alcohol consumption) are also serious.

Be sure to drink plenty of water, even if you don't feel thirsty, and if in any doubt invest in a packet of electrolyte tablets (a mixture of potassium salts and glucose) available at any Greek pharmacy, to avoid dehydration and replace lost minerals.



Port policeman's uniform

City policeman's uniform



An ambulance with the emergency number emblazoned on its side







Police car

Always go prepared with an adequate supply of any medication you may need while away, as well as a copy of the prescription with the generic name of the drug – this is useful not only in case you run out, but also for the purposes of customs when you enter the country. Also be aware that codeine, a painkiller commonly found in

headache tablets, is illegal in Greece.

Tap water in Greece is generally safe to drink, but in remote communities it is a good precaution to check with the locals. Bottled spring water is for sale throughout the

islands, and often has the advantage of being chilled.

However tempting the sea may look, swimming after a meal is not recommended for at least two hours, since stomach cramps out at sea can

be fatal. Underwater hazards to be aware of are weaver fish iellyfish and sea urchins. The latter are not uncommon and are extremely unpleasant if trodden on. If you do tread on one, the spine will need to be extracted using olive oil and a sterilized needle. Jellyfish stings can be relieved by vinegar bicarbonate of soda or by various remedies sold at Greek pharmacies. Though a rare occurrence. the sanddwelling weaver fish has a powerful sting, its poison causing extreme pain. The immediate treatment is to immerse the affected area in verv hot water to dilute the venom's strength.

No inoculations are required for visitors to Greece, though tetanus and typhoid boosters may be recommended.

PHARMACIES

Greek pharmacists are highly qualified and can not only advise on minor ailments, but also dispense medication not usually available over the counter back home. Their

premises, farma-

by a red or green

cross on a white

macies are open

2pm, but are usu-

ally closed in the

afternoon and on

from 8:30am to

background. Phar-

keía, are identified



Pharmacy sign

Saturday mornings. However, in larger towns there is often a rota system to maintain a service throughout the day and also late at night. Details are posted in pharmacy windows, in both Greek and English.

EMERGENCY SERVICES

In case of emergencies the appropriate services to call are listed in the directory below. For accidents or other medical emergencies, a 24hour ambulance service only

operates within Athens. Outside Athens, in rural towns and on the islands, ambulances are rarely on 24-hour call. But,

if necessary, patients can be transferred from island ESY (Greek National Health Service) hospitals or surgeries to a main ESY hospital in Athens by ambulance and ferry, or helicopter.

A complete list of ESY hospitals, private hospitals and clinics is available from the tourist police.

DIRECTORY

NATIONWIDE EMERGENCY NUMBERS

Police Tel 100.

Ambulance

Fire

Tel 199

Road assistance Tel 10400.

Coastguard patrol Tel 108.

ATHENS EMERGENCY NUMBERS

Tourist police Tel 171

Doctors Tel 1016.

Pharmacies

For information on 24-hour pharmacies:

Poison treatment centre Tel 01 779 3777.

EKPIZO BUREAU

Athens branch

Valtetsíou 43–45, 10681 Athens. *Tel 210 330 4444 Fax 210 330 0591.* www.ekpizo.org.gr

Banking and Local Currency

Greece has now converted to the common European currency, the euro, which replaces the former drachma. Changing money from other currencies into euros is straightforward and can be done at banks or post offices. Even in small towns and resorts you can expect to find a car hire firm or travel agency that will change cash and travellers' cheques – albeit with a sizeable commission. Larger towns and tourist centres all have the usual banking facilities, including a growing number of cash machines (ATMs) that make it easy to access funds abroad.

BANKING HOURS

All banks are open from 8am to 2pm Monday to Thursday, and from 8am to 1:30pm on Friday. In the larger cities and tourist resorts there is usually at least one bank that reopens its exchange desk for a few hours in the evening and on Saturday mornings during the summer season.

Cash machines, though seldom found outside the major towns and resorts, are in operation 24 hours a day. All banks are closed on public holidays (*see p50*) and may also be closed on any local festival days.

BANKS AND EXCHANGE FACILITIES

There are banks in all major towns and resorts, as well as exchange facilities at post offices (which tend to charge lower commissions and are found in the more remote areas of Greece), travel agents, hotels, tourist offices and car hire agencies. Always take your passport with you when cashing travellers' cheques, and check exchange rates and commission charges beforehand, as they vary greatly. In major towns and tourist areas you may find a foreign exchange machine



Foreign exchange machine

for changing money at any time of day or night. These operate in several languages, as do the ATMs.

CARDS, CHEQUES AND EUROCHEQUES

Visa, mastercard (Access), American Express and Diners Club are the most widely accepted credit cards in Greece. They are the most convenient way to pay for air tickets, international ferry journeys, car hire, some hotels and larger purchases. Cheaper tavernas, shops and hotels as a rule do not accept credit cards.

You can get a cash advance on a foreign credit card at some banks, though the minimum amount is 44 euros, and you will need to take your passport with you as proof of identity. A credit card can be used for drawing local currency at cash machines. At a bank or ATM, a 1.5 per cent processing charge is usually levied for Visa, but none for other cards.

Cirrus and Plus debit card systems operate in Greece. Cash can be obtained using the Cirrus system at National Bank of Greece ATMs and the Plus system at Commercial Bank ATMs.

Travellers' cheques are the safest way to carry large sums of money. They are refundable if lost or stolen, though the process can be timeconsuming. American Express and Travelex are the bestknown brands of travellers' cheques in Greece. They usually incur two sets of commissions: one when you buy them (1–1.5 per cent) and another when you cash them. Rates for the latter vary considerably, so shop around



Visitors changing money at a foreign exchange bureau

before changing your money. Travellers' cheques can be cashed at large post offices (see p361) – an important consideration if you are travelling to a rural area or remote island.

Eurocheques, available only to holders of a European bank account in the form of a chequebook, are honoured at banks and post offices throughout Greece, as well as many hotels, shops and travel agencies. There is no commission charged when cashing Eurocheques, though there is an annual fee of about £8 for holding a European account and a fee of about 2 per cent for each cheque used. All fees are debited directly from the account.

DIRECTORY

To report a lost or stolen credit card call the following numbers collect from Greece:

American Express Tel 00 44 1273 696933.

Diners Club Tel 00 44 1252 513500.

MasterCard Tel 00 800 11887 0303.

Visa Tel 00 800 11638 0304.

To report lost or stolen travellers' cheques call the following freephone numbers from Greece:

American Express Tel 00 800 44 127569.

Travelex Tel 00 800 44 131409 (toll free).

Visa

THE EURO

Twelve member states of the EU have replaced their traditional currencies with a single European currency, the Euro. These are Austria, Belgium, Finland, France, Germany, Greece, Ireland,

Bank Notes

Italy, Luxembourg, the Netherlands, Portugal and Spain; the UK, Denmark and Sweden stayed out, with an option to review their decision. The euro was introduced in most countries, but only for banking purposes, on 1 January. 1999. Greece adopted it on 1 January 2001. In all countries, a transition period saw euros and local currency used simultaneously.

In Greece, euro notes and coins came into circulation on 1 January 2002 and became the sole legal tender at the end of March 2002.



2 euros and 1 euro (both silver-and-gold); 50 cents, 20 cents, 10 cents (all gold), 5 cents, 2 cents and 1 cent (all bronze). The reverse of each coin is the same in all Eurozone countries; the obverse is different in each country.

2 cents

5 cents

1 cent

Communications



Post office logo

The Greek national telephone company is the OTE (Organismós Tilepikoinonión Elládos) Telecommunications have improved dramatically in recent years, and now there are direct lines to all major countries. These are often

better than local lines but the rates are among the highest in Europe. Greek post is reasonably reliable and efficient, especially from the larger towns and resorts: faxes are also easy to send and receive. The Greeks are avid newspaper readers, and in addition to a vast array of Greek publications, there are also a few good English-language papers and magazines.

TELEPHONES AND FAXES

Public telephones can be found in many locales - hotel fovers, telephone booths. street kiosks, or the local OTE office Long-distance calls are best made in a telephone booth using a phonecard available at any kiosk. Alternatively, calls can be made at a metered phone in an OTE office, where you can also make reverse-charge calls. OTE offices are open daily from 7am to 10pm or midnight in the larger towns: or until around 3pm in smaller communities. Call charges are variable, but in general local calls are inexpensive, out-of-town

domestic calls are surprisingly expensive, and long-distance calls are extortionate. You can

ring the operator first for specific rates, as well as information about peak and cheap times which vary depending on the country you are phoning.

Ship-to-shore and shoreto-ship calls can be made through INMARSAT; for information on this service call the marine operator from Greece on 158

Faxes can be sent from OTE offices. a few city post offices, and some car hire and travel agencies. though expect to pay a heavy surcharge wherever you go.

The easiest way to receive a fax is to become friendly with your nearest car hire or travel agency – both will usually keep faxes aside for you

INTERNET ACCESS

Most large hotels offer Internet access to guests. You will find at least one Internet café in the major towns on almost all islands, where it costs around 3-6 euros per hour. Some travel agencies also offer Internet access for a small charge.

RADIO AND TV

With three state-owned radio channels and a plethora of



local stations, the airwaves are positively iammed in Greece, and reception is not always dependable. There are many Greek music stations to listen to, as well as classical music stations such as ER-3. one of the three staterun channels, which can

be heard on 95.6 FM nhone Daily news summaries are broadcast in English


French and German, and with a shortwave radio vou will be able to pick up the BBC World Service in most parts of Greece. Its frequency varies. but in the Greater Athens area it can be heard on 107.1 FM. Galaxy on 92.1 FM has CNN news summaries in English every two hours.

Greek TV is broadcast by two state-run. and several privately run, channels, plus a host of cable and satellite stations from across Europe. Most Greek stations cater to popular taste, with a mix of dubbed foreign soap operas, game shows, sport and films. Fortunately for visitors, foreign language films tend to be subtitled rather than dubbed.



A Greek telephone card

USING A PHONECARD TELEPHONE IN GREECE





The standard bright yellow post box

Satellite stations CNN and Euronews televise international news in English round the clock. Guides that give details of the coming week's television programmes are published in all the Englishlanguage papers.

NEWSPAPERS AND MAGAZINES

The trusty corner períptera (kiosks), bookshops in larger towns and tourist shops in the resorts often sell dayold foreign newspapers and magazines, though the markup is substantial. Much cheaper, and also widely available, is the Englishlanguage paper published in Athens, Athens News, which is published every day except Monday. The Odyssey, a bimonthly, glossy magazine, is available in most of the resorts as well as the capital. These two publications are excellent sources of information on local entertainment. festivals and cultural goingson, while also providing coverage of domestic and international news. The most popular Greek language newspapers are *Eleftherotypia*, *Eleftheros Týpos* and *Kathemeriní*.

POST

Greek post offices (*tacby-dromeia*) are generally open from 7:30am to 2pm Monday to Friday. Some main branches in the larger towns stay open as late as 8pm (main branches occasionally open for a few hours at the weekend as well).

All post offices are closed on public holidays (*see p50*). Those with an "Exchange" sign will change money in addition to the usual services.

Post boxes are usually bright yellow; those with two slots are marked *esoterikó*, meaning domestic, and *exoterikó*, meaning overseas. Bright red post boxes are reserved for express mail, for both domestic and overseas destinations. Express is a little more expensive, but cuts delivery time by a few days.

Stamps (grammatósima) can be bought over the counter at post offices and also at *períptera*; the latter usually charge a 10 per cent commission.

Airmail letters from the Greek islands to most European countries take between three and six days, and anywhere from five days to a week or more to North America, Australia and New Zealand. Postcards always take a little longer,



Athenians reading newspapers on a clothes line at a street kiosk

so if you are sending them, allow an additional couple of days to reach any destination.

The poste restante system – whereby mail can be sent to, and picked up from a post office – is widely used in Greece. Mail should be clearly marked "Poste Restante", with the recipient's surname underlined so that it gets filed in the right place. A passport, or some other proof of identity, is needed when collecting the post, which is kept for a maximum of 30 days before being returned to the sender.

If you are sending a parcel from Greece to a non-EU country, do not seal it before going to the post office. The contents will need to be inspected by security before it is sent, and if the package is sealed they will not hesitate to unwrap it.

DIRECTORY

Domestic Calls

Tel 129 (domestic operator). **Tel** 11888 (for all calls within Greece).

International Calls

Tel 139 (international operator and directory assistance).

International Calls from Greece

Dial 00, the country code (a list is given below), the local area code (minus the initial 0) and then the number itself.

Australia 61.

Ireland 353. New Zealand 64. UK 44. USA & Canada 1.

International Calls to Greece from Abroad

Dial the international access code (a list is given below), 30 (country code), the area code and then the number itself. Australia 0011. Ireland, UK & New Zealand 00. USA & Canada 011

TRAVEL INFORMATION

Olympic Airways

passenger aeroplane

Reliably hot, sunny weather makes Greece an extremely popular destination for vacationers. During the warmer months (May to October), countless charter flights

bring millions to the Greek islands, although it is also possible to reach

Greece by car, rail or coach, and continue to the islands by

ferry. While many of the larger islands are accessible by plane, the ferry network reaches even the remotest islands. This is matched by the bus service, which has frequent

GETTING TO GREECE BY AIR

The main airlines operating direct scheduled flights from London to Athens and Thessaloníki are **Olympic Airways** (the Greek national airline) and **British Airways**. Athens now has a new airport, Elefthérios Venizélos, which handles all international and domestic flights. The old airport (Hellinikon) is no longer used.

From Europe, there are around 20 international airports in Greece that can be reached directly. Only Crete, Rhodes and Only Crete, Rhodes and Corfu among the islands, and Athens and Thessaloníki on the mainland, handle both charter and scheduled flights. The other international directly by charter flights.

From outside Europe, all scheduled flights to Greece arrive in Athens, although only a few airlines offer direct flights – most will require changing planes, and often airlines, at a connecting European

> city. There are direct flights daily from New York operated by Olympic and **Delta**. From Australia, Olympic Airways operates flights out of Sydney, Brisbane and Melbourne. These necessitate a stop-off in Southeast Asia or Europe. Flights from New

Zealand are also via Melbourne or Sydney. Other carriers with services from Australa-

sian cities to Athens include Qantas, **Singapore Airlines** and **KLM**. At present, none of these airlines operate direct flights between Australia and Greece.



Athens' new international airport

services on all major routes and local buses to the tiniest communities. Travelling around by car or motorcycle offers the most flexibility on larger islands, allowing the traveller to reach

places that are inaccessible by public transport. But the roads in remoter parts can be rough and potentially dangerous (see p370). If,

however, you do not wish to rent a car, taxis provide another inexpensive option, and on many islands, taxi boats sail around coasts, offering pickup and drop-off points along the way.



Check-in desks at Athens' new Elefthérios Venizélos Airport

CHARTERS AND PACKAGE DEALS

Charter flights to Greece are nearly all from within Europe, and mostly operate between May and October. Tickets are sold by travel agencies either as part of an all-inclusive package holiday or as a flight-only deal.

Although they tend to be the cheapest flights available, charters do carry certain restrictions: departure dates cannot be changed once booked and there are usually minimum and maximum limits to one's stay (typically between three days and a month). Another consideration if you plan to visit Turkey from Greece is that charter passengers can only go for a day trip; if you stay any longer you will forfeit the return portion of your air ticket.



Booking agency in Athens

FLIGHT TIMES

Flying to Athens from London or Amsterdam takes about 3.5 hours: the journey time from Paris and Berlin is around 3 hours the trip from Berlin being a little guicker. From Madrid it takes just over 4 hours and from Rome a little under 2 hours. There are direct flights to Athens from New York which take 10 hours although a non-direct flight can take more than 12. From Los Angeles the flight's duration is from 17 to 19 hours, depending on the European connection. From Sydney, via Bangkok, the flight takes around 19 hours.

AIR FARES

Fares to Greece are generally at their highest from June to September, but how much you pay will depend more on the type of ticket you decide to purchase. Charters are usually the cheapest option during peak season, though discounted scheduled flights are also common and worth considering for longer visits or during the low season, when there are few charters available. Reasonable savings can also be made by booking an APEX (Advance Purchase Excursion) ticket well in advance but, like charters, these are subject to minimum and maximum limits to one's stay and other



Departure gat symbol

restrictions. Budget travellers can often pick up bargains through agents advertising in the national press and cheap last-minute deals are also advertised on Teletext and Ceefax in the LIK Whoever vou book through, be sure that the company is a fully bonded and licensed member of ABTA (the Association of British Travel Agents) or ASTA (the American Society of Travel

Agents); this will ensure that you get home should the company go bankrupt during your stay, and should guarantee compensation. Note that domestic flights in Greece are subject to an airport tax (*see p364*).

ATHENS' AIRPORT

Greece's largest and most prestigious infrastructure development project for the new millennium opened to air traffic in 2001. Located at Spáta, 27 km (17 miles) northeast of the city centre, Athens' airport now handles all the city's passenger and cargo flights. It has two runways, designed for simultaneous, round-the-clock operation,

and a Main Terminal Building for all arrivals and departures. Arrivals are located on the ground floor (level 1) and departures on the first floor (level 2). The smaller Satellite Building is accessed along an underground

corridor with moving walkways. The airport has been designed to allow for a 45minute connection time between two scheduled flights. The airport's modern business and service facilities include a shopping mall, restaurants and cafés in the Main Terminal Building and a four-star hotel within the airport complex. Car rental firms, banks, bureaux de change and travel agencies are located in the arrivals area.

TRANSPORT FROM ATHENS AIRPORT

A new six-lane highway links the airport to the Athens City Ring Road. From the airport, the E95 bus runs to and



Ultramodern interior of Athens' new airport

from Plateía Syntágmatos in the city centre every 15 minutes with a journey time of about one hour. Bus E96 runs to and from Piraeus every 20 minutes, taking about 100 minutes. Tickets for both journeys cost around 3 euros. These tickets are in effect one-day travel cards and can also be used to travel around the city (*see p295*). A taxi-ride into town costs about 25 euros.

Athens' metro and rail networks were extended to the airport in time for the 2004 Olympic Games.



One of the smaller planes in Olympic's fleet, for short-haul flights



Athens' new airport, designed in the blue and white national colours

FLIGHT CONNECTIONS IN GREECE

As well as having the largest number of international flights in Greece, Athens also has the most connecting air services to the islands. Both international and domestic flights now arrive at and depart from the main terminal at the city's Elefthérios Venizélos airport. Thessaloníki also handles scheduled flights, but only from within Europe. Greece's other international airports are served by charters only, again mostly from within Europe.

DOMESTIC FLIGHTS

Greece's domestic airline network is extensive. **Olympic Airways** and its affiliate, **Olympic Aviation**, operate most internal flights, though there are also a Number of private companies. such as Aegean Airways and Interjet, providing services between Athens and some of the major island destinations Éares for domestic flights are at least double the equivalent bus journev or deck-class ferry trip. Tickets and timetables for Olympic flights are available from any Olympic Airways office in Greece or abroad. as well as from most major travel agencies Reservations are essential in peak season.

Olympic Airways operates direct flights from Athens to over two dozen islands, and from Thessaloniki, there are direct Olympic flights to nine of the islands. A number of inter-island services operate during the summer, and about a dozen of these fly throughout the year.

A small airport departure tax is charged on domestic flights of between 62 and 466 air miles. For "international" flights (that is, those over 466 air miles) the tax is doubled.



ISLAND	DISTANCE	FLYING TIME	ISLAND	DISTANCE	FLYING TIME
Corfu	381 km (237 miles)	40 minutes	Crete (Chaniá)	318 km (198 miles)	45 minutes
Rhodes	426 km (265 miles)	45 minutes	Santoríni	228 km (142 miles)	40 minutes
Skýros	128 km (80 miles)	40 minutes	Kos	324 km (201 miles)	45 minutes
Skiáthos	135 km (84 miles)	30 minutes	Mýkonos	153 km (95 miles)	30 minutes
Límnos	252 km (157 miles)	45 minutes	Páros	157 km (98 miles)	35 minutes

ATHENS AIRPORT

Elefthérios Venizélos – Athens International Airport

5th km Spáta-Loutsa Ave., 10904 Spáta. *Tel 210 353 0000. Fax 210 369 8883.* www.aia.gr

OLYMPIC AIRWAYS

Arrivals and Departures Tel 210 353 0000. 1440. Tel 801 11 44444 (reservations).

Athens Office Syngroú 96, 11741 Athens. *Tel 210 926 9111*.

Crete Office Plateía Eleftherías, Irákleio. Tel 2810 288073.

Rhodes Office Tel 22410 24555.

Thessaloníki Office Kountouriótou 3, Thessaloníki. *Tel 2310 368 311.* www.olympic airlines.com

OTHER AIRLINES

Aegean Airlines

Leof. Vouliagménis 572, 16451 Athens. *Tel 801 11 20000.* www.aegeanair.com

DIRECTORY

Air Canada Syngroú 5, 11741 Athens. *Tel 210 900 6081*. www.aircanada.ca

Air France Leof. Vouliagménis 18, 16674 Athens. *Tel 210 960 1100.* www.airfrance.com

British Airways Vouliagménis & Themistokleous 1, 16674 Athens.

Tel 801 11 56000. **www**.ba.com

Delta Airlines Elefthérios Venizélos Airport. *Tel 210 331 1678.* www.delta.com

EasyJet Tel 210 353 0300. www.easyjet.com

KLM *Tel 210 911 0000.* www.klm.com

Singapore Airlines Xenofóntos 9, 10557 Athens. Tel 210 372 8000.

www.singapore

PRIVATE AIRLINES (FOR DOMESTIC TRAVEL)

Aviator Syngroú 179, 17564 Athens. *Tel 210 353 3713.* www.aviator.gr Interjet Elefthériou Venizélou 32, 16675 Athens. *Tel 210 961 2050*. www.interjet.gr

Olympic Aviation Syngroú 96, 11741 Athens

Tel 210 356 9111. (reservations), (or via Olympic Airways).

TRAVEL AGENCIES IN ATHENS

American Express Travel Services Mesoghion 318, 15341 Athens. Tel 210 324 4975

Blue Star Ferries Attica Premium, Attica Posidonos, Piraeus. Tel 210 891 9550.

Dolphin Hellas Travel Syngroú 16, 11742 Athens. *Tel 210 922 7772/3.* www.dolphin-hellas.or

Ginis

Vacances 3rd floor, Ermoú 23–25, 10563 Athens. Tel 210 325 0401.

Oxygen Travel

Eslin 4, Athens. **Tel** 210 641 0881. info@oxygentravel.gr

OLYMPIC AIRWAYS OFFICES ABROAD

Australia

37–49 Pitt Street, Suite 303, Level 3, Underwood House, Royal Exchange, Sydney, NSW 2001. Tel (02) 9251 1047

Canada

80 Bloor Street, Suite 502, Toronto, Ontario M5S F2V1. *Tel* (416) 964 2720.

UΚ

11 Conduit Street, London W15 2LP. **Tel** 0870 606 0460 (reservations).

USA

Satellite Airlines Terminal, 125 Park Avenue, New York, NY 10017. **Tel** (212) 867 0970. **Tel** 800 223 1226 (reservations).

Travelling by Sea

Greece has always been a nation of seafarers and, with its hundreds of islands and thousands of miles of coastline, the sea has played an important part in the history of the country and continues to do so today. It is now a major source of revenue for Greece, with millions of vacationers choosing the idyllic Greek islands for their break. The network of ferries is a lifeline for the islanders, and for the tourist an enjoyable and relaxing way of island-hopping or reaching a single destination.

TRAVELLING TO GREECE BY SEA

There are regular year-round ferry crossings from the Italian ports of Ancona, Bari and Brindisi to the Greek ports of Igoumenítsa in Epirus and Pátra in the Peloponnese. During the summer, there are additional sailings from Venice and Trieste. Journey times and fares vary considerably. depending on the time of vear. point of embarkation. ferry company and type of ticket. There are also reductions possible for students travellers under 26 and railcard holders.

Other year-round ferry services include the route from Haifa in Israel, via Cyprus, to Rhodes and Piraeus (with a stop-off at Crete in summer). From Turkey's Aegean coast ferries operate year round between Kusadasi and Sámos, and Çeşme and Chíos, with additional summer sailings between Bodrum and Kos, Marmaris and Rhodes, and Avvalık and Lésvos.

If you are transporting your car into Greece by ferry, you will require a vehicle registration document and, in summer,



Car ferry leaving from Mandráki harbour, on Nísyros

will need to reserve ahead. Addresses and numbers of agents for advance bookings are given on page 369.

GREEK FERRY SERVICE

The reputation of the Greek ferry service suffered as a result of the disaster in September 2000 when more than 80 people were drowned off the coast of Páros after their ferry sank. The government has now implemented stricter



Motorcyclists waiting for a ferry at the port of Piraeus

checks on all ferries, which should result in higher safety standards in future.

The smaller ports have limited services so check the timetable on arrival to see if you can get a ferry on the day and for the destination you want. The larger ports have many more services. Piraeus. the port of Athens. is Greece's busiest port and has many routes emanating from its harbour. The hub of activity is at Plateía Karaïskáki where the majority of ticket agents reside, as well as the port police. A number of competing companies run the ferry services, each with its own agents handling bookings and enquiries. This makes the task of finding out when ferries sail and from which dock a more challenging one. The ferries are approximately grouped by destination, but when the port is busy ferries dock wherever space permits. So, finding your ferry usually involves studying the agency's information board or asking the port police (limenarcheio).

In this guide, we show the direct ferry routes in high season on the individual island maps, pictorial maps for each island group, and the back endpaper for the country-wide network: high season is from June to August. In low season, expect all services to be significantly reduced and some routes to be suspended altogether. The routes on these maps should be taken as guidelines only - check local sources for the latest information.

The Greek Tourist Office's weekly schedules can serve as a useful guideline to departure times. Visit www.gtp. gr for information. Alternatively, ask at a local travel agency. Some of the English-language papers also print summer ferry schedules. Hydrofoils, catamarans, caïques and taxi boats supplement the ferry services (*see pp368–9*).

FERRY TICKETS

Tickets for all ferry journeys can be purchased from the shipping line office, any authorized travel agency,



Cruise ship sailing towards the harbour at Zákynthos

on the quavside, or on the ferry itself. All fares except first class are set by the Ministry of Transport, so a journey should cost the same amount regardless of which shipping line vou choose. Advance booking is essential for a car in high season. For motorbikes

and cars a supplement is also payable. Cars can cost as much as three or four times the passenger fare.

Children under two travel free, those aged from two to nine pay half fare, and once over the age of ten, children must pay the full adult fare.

On major routes, ferries have essentially three classes. ranging from deck class to de luxe – the latter costing almost as much as flying

First class usually entitles you to a two-bunk exterior cabin with bathroom facilities A second-class ticket costs around 25 per cent less and gives you a three- or fourbunk cabin with washing facilities, such as a basin. Second-class cabins are usually within the interior of the vessel. A deck-class ticket gives you access to most of the boat, including a lounge with reclining seats. But during the summer, on a warm, starry night, the deck is often the best place to be.

FERRY COMPANY FUNNELS

The funnels of each company's fleet are bold and brightly coloured, and serve as beacons for travellers searching the harbour for their ferry. In the busiest port, Piraeus, ferries often dock wherever there is space and even in high season each company is unlikely to have more than two

or three boats in dock at a time. Targeting the funnel, therefore, is often the easiest way to find your ferry.





PIRAEUS PORT MAP

This map shows the layout of the main harbour, with a guide to the quay you are likely to need for various destinations.

Piraeus Port Authority Tel 210 422 6000. **Coastal Service Timetables** Tol 1440

KEY TO DEPARTURE POINTS

- Argo-Saronic Islands Northeast Aegean Islands Dodecanese Cyclades Crete International ferries Hydrofoils and catamarans
- For key to symbols see back flap





Hydrofoil, known as a "Flying Dolphin"

HYDROFOILS AND CATAMARANS

Some of the islands can be reached by Greece's 60 or so hydrofoils. The main operators are **Flying Dolphin** (run by Minoan Lines) and **Dodecanese Hydrofoils**, though all hydrofoils are known locally as "Flying

Dolphins". They are twice as fast as a ferry but, as a consequence, are

double the price. The major drawback of hydrofoils is that most vessels only function in the

summer months and are often cancelled if weather conditions are poor. In fact, on seas that are anything other than calm, hydrofoils are quite slow, and can prove a bad idea for those prone to seasickness.

Hydrofoils can accommodate around 140 passengers, but have no room for cars or



Catamaran

coasts, and to island groups close to the mainland – the Argo-Saronic group, Evvoia and the Sporades, and to several islands within the Cyclades. There are also routes between Rhodes, in the Dodeca-

motorcycles. Advance book-

ing is often essential, and it

is as well to book as early as

possible during high season.

agent or on the quavside, but

Tickets are bought from an

rarely on board the vessel

itself. Routes are around the

mainland and Peloponnese

nese, and Sámos, at the southern end of the Northeast Aegean.

Catamarans are a more recent innovation in Greece, offering an airline-type service in terms of seating, bar facilities and on-board television. They are also better designed for handicapped passengers. There are services around the Ionian Islands, and about half a dozen catamarans operating in the Aegean, mostly between the mainland port of Rafína and the islands of Andros, Tínos and Mýkonos. Costs are on a par with hydrofoils, and tickets should be bought from a travel agency a few days prior to sailing searte are available t



Catamaran departure sign

days prior to sailing. But, if seats are available, they can be purchased on board.

TOURIST EXCURSIONS

Many holiday resorts put on small excursion boats that take groups of tourists to out-of-the-way beaches and caves, or on day cruises and picnics. Routes and times are dictated by local conditions.



Passengers on a departing ferry

Up-to-date information and booking arrangements are available on arrival in the islands at any local travel agency or information centre.



An excursion caïque on the Dodecanese island of Sými

IOCAL INTER-ISI AND FERRIES

In addition to the large ferries that cover the main routes, there are smaller ferries making inter-island crossings in the summer Local ferries regardless of size, are subject to government price controls, but boats chartered by tourist agencies can charge what they like, and often prove expensive.

Taxi boat travelling around the coast of Spétses

These boats do, however, provide direct connections, which shortcut circuitous routes via mainland ports.

TAXI BOATS

Taxi boats (or caïques) are even more ad hoc, sailing along coastlines and making short trips between adjacent islands. They are usually only available during high season



and, as the smallest vessels, are most prone to cancellation in adverse sea conditions. They tend to be more expensive than ferries, given the short distances involved, but often provide a route where few or no others are available.

Routes and itineraries are at the discretion of the boat owners, and the only place to determine if one is going your way is at the quayside.

DIRFCTORY

UK & US AGENTS

Hellenic Holidays

1501 Broadway, Suite 1512. New York, NY 10036. Tel (212) 944-8288

Viamare Travel I td

Graphic House, 2 Sumatra Rd. London NW6 1PU Tel 020-7431 4560 www.viamare.com

HYDROFOIL AND CATAMARAN SERVICES

Blue Star Ferries

Attica Premium, Attica Posidonos, Dirpour Tel 210 891 9550 www.bluestarferries.com

Dodecanese Hydrofoils

Australias 3, 85100 Rhodes, Tel 22410 78052

Flying Dolphin

Goúnari 2, Piraeus. Tel 210 422 4775



Travelling by Road and Rail

There has been much upgrading of the roads on the islands but, particularly in remote areas, they can still be rough, and in some cases suitable only for four-wheel drive vehicles. Cars and motorcycles are easily rented though, and the extensive bus network is complemented by many taxis. Maps from local travel agents are less than reliable, however, and visitors are advised to bring their own: GeoCenter and Freytag & Berndt are both good.



TRAVELLING TO GREECE BY CAR

The most direct overland route to Greece from the UK. via the former Yugoslavia, is currently not recommended to motorists. The alternative route is through France, Switzerland and Italy, and from there to Greece by ferry. Motoring organizations, such as the AA, RAC or ELPA (the Automobile and Touring Club of Greece), offer advice on routes and regulations. You need a full, valid national driving licence, and insurance cover (at least third party insurance is compulsory).

RULES OF THE ROAD

Driving is on the right in Greece and, with the exception of some rural backroads, road signs conform to

European norms. The speed limit on national highways is 120 km/h (75 mph) for cars: on country roads it is 90 km/h (55 mph) and in towns 50 km/h (30 mph). Seat belts are required by law and children under ten are not allowed in the front seat

CAR HIRE

Scores of car rental agencies in all main resorts offer a range of vehicles from small cars to minibuses. International companies such as Avis and Budget tend to be considerably more expensive than their local counterparts, though the latter are generally as reliable. Third party is the minimum insurance required by law, but personal accident insurance is strongly recommended. A full licence that has been held for at least one year is needed, and the minimum age requirement ranges from 21 to 25 years.

MOTORCYCLE, MOPED AND BICYCLE RENTAL

Motorcycles and mopeds are readily available to rent on the islands. The latter are ideal for short distances



on flattish terrain. but for anything mountainous a motorcycle is a must Make sure

language road sign that the vehicle is in good condition before vou set out and that the price includes adequate insurance cover-

also check that your own travel insurance covers motorcycle accidents, as many do not.

The speed limit on national highways is 70 km/h (45 mph) for bikes up to 100 cc. and 90 km/h (55 mph) for larger bikes; helmets are compulsory.

Bicvcles can also be rented in some resorts, though the steep mountainous terrain and hot sun can be deterrents to even the toughest enthusiast. Bicycles can, however, be transported free on most Greek ferries and buses

PETROL (GAS) STATIONS

Petrol stations are plentiful in towns, though less so in rural

areas - always set out with a full tank to be on the safe side Fuel is sold by the litre, and there are usually three or four grades available: super (95 octane), unleaded. super unleaded and diesel, which is confusingly called betrélaio. Filling stations set their own working hours, but



Sign for a petrol station

generally they are open seven days a week from 7 or 8am to between 7 and 9pm.



Rack of bikes for hire, at the beach in Kos town



Passengers aboard a taxi truck on the island of Lipsí

TAXIS

Taxis provide a very reasonably priced way of getting around on the islands. All taxis are metered, but for longer journeys a price can usually be negotiated per diem, or per trip. Drivers are generally amenable to dropping you off and picking you up a few hours later. Most rural villages have at least one taxi, and the best place to arrange for one is at the local kafeneio (café). Taxi trucks often take several passengers, each paving for their part of the journey.

TRAVELLING BY BUS AND COACH

International buses connect Greece with the rest of Europe, though fares are not as cheap as charter flights during the vacation season.

Greece's domestic bus system is operated by **KTEL** (Koinó Tameío Eispráxeon Leoforeíon), a syndicate of privately run companies that provides almost every community with services of some sort. In remote rural villages the bus might call once or twice a day, usually at the local taverna or kafeneio, while services between the larger centres are frequent and efficient. You can also usually rely on there being a bus service between the port and main town of any island. if the latter is situated inland.

On many of the larger islands travel agents offer a wide range of excursions on air-conditioned coaches, accompanied by qualified guides. These include trips to major archaeological and historical sites, other towns and resorts, popular beaches, areas for established walks, such as the Samariá Gorge in Crete, and organized events, such as an evening out in a "typical Greek taverna".



Front view of a local bus on the island of Nísyros

TRAVELLING BY TRAIN

Travelling to greece by train from London takes over three days. The journey is via France, Switzerland and Italy, crossing by ferry to Corfu and the mainland port of Pátra.

Within Greece, the network is run by the **OSE** (Organismós Sidirodrómon Elládos). The system is restricted to the mainland, but there are useful routes out of Athens to Pátra, Vólos (for ferries to Skiáthos and Skópelos) and up the Attic coast to



The distinctive front end of an express train

DIRECTORY

MOTORING ORGANIZATIONS

AA Continental Road Service Tel 0870 6000371 (in UK).

RAC *Tel* 08705 722722 (in UK).

ELPA (Ellinikí Léschi Periigíseon kai Aftokinítou)

Ground Floor, Athens Tower, Mesogeíon 2–4, 11527 Athens. *Tel 210 606 8800. Tel 10400* (road assistance).

CAR HIRE AGENCIES

Avis

Leofóros Amalías 48, 10558 Athens. **Tel** 210 322 4951.

Budget Syngroú 8, 11742 Athens. Tel 210 921 4771.

COACHES AND BUSES

Eurolines

c/o National Express Ltd, Ensign Court, 4 Vicarage Rd, Edgbaston, Birmingham B15, England. *Tel 08705 808080* www.nationalexpress.com

Bus terminals in Athens

Terminal A: Kifisoú 100 **Tel** 210 512 4910. Terminal B: Liosíon 260 **Tel** 210 832 9585. **Tel** 1440 (coach timetable). **www.**ktel.org

TRAINS

Rail Europe (InterRail)

178 Piccadilly, London W1, England. *Tel 08705 848848.* www.raileurope.co.uk

OSE (information & reservations)

Karólou 1, Athens. *Tel 210 529 7002*. www.ose.gr

Train stations in Athens Laríssis station Tel 210 823 1514. Peloponnísou station Tel 210 513 1601.

General Index

Page numbers in **bold** type refer to main entries.

Α

AA Continental Road Service 371 Accidents 357 Achilleion Palace (Corfu) 73. 83 Achilles 83 Mólvvos 141 Skyros 116 Trojan War 56-7 Acropolis (Athens) 60, 283. 288-91 Acropolis (Líndos) 60, 196-7 Acropolis Museum (Athens) 290 Actium, Battle of (31 BC) 36 Adam. Sir Frederick Mon Repos Villa (Corfu) 79 Palaiokastrítsa 81 statue of 77 Adámas 237 Admission charges 354 Adoration of the Magi (icon) 291 Adrína 113 Aegean Airlines 365 Aegean Islands see Northeast Aegean Islands Aegina see Aígina Aeneas 57 Aeschines 191 Aeschvlus 32, 59 Afántou 195 Agáli 235 Agamemnon, King of Mycenae 56 death 57 Mask of Agamemnon 286 Mycenae 29 Agathopés 223 Agesandros Laocoön 186 Agía Anna (Náxos) 230 Agía Efpraxía (Ydra) 101 Agía Eiríni (Sýros) 223

Agía Eiríni Gorge (Crete) 251 Agía Galíni (Crete) 263 wildlife 246 Agía Marína (festival) 48 Agía Marína (Léros) 167 Agía Marina (Sými) 179 Agía Pákou (Sýros) 222 Agía Paraskeví (Spétses) 101 Agía Pelagía (Crete) 269 Agía Pelagía (Kýthira) 103 Agía Rouméli (Samariá Gorge) 255 Agía Sofía Cave (Kýthira) 103 Agía Theodóti (Ios) 234 Agía Triáda (Crete) 263 wildlife 246 Agía Varvára (Kíni) 222 Agiásos 137, 140 festivals 46 Agio Gála (Chíos) 152 Agioi Anárgyroi (Spétses) 101 Agioi Apóstoloi (Chaniá) 253 Agioi Apóstoloi (festival) 48 Agioi Apóstoloi Pétros kai Pávlos (festival) 48 Agioi Déka (Crete) 265 Agios Andréas (Astypálaia) 174 Agios Antónios (Nísvros) 175 Agios Antónis (Tílos) 177 Agios Dimítrios (festival) 49 Agios Dimítrios (Kos) 172 Agios Efstrátios 135 Agios Fokás (Skýros) 117 Agios Fokás (Tínos) 213 Agios Geórgios (Crete) 263 Agios Geórgios (Folégandros) 235 Agios Geórgios (Lasíthi Plateau) 277 Agios Geórgios (Náxos) 230 Agios Geórgios (St George's Day) 47

Agios Jákovos (Corfu Town) 78 Agios Ioánnis (Astypálaia) 174 Agios Ioánnis (Ermoúpoli) 221 Agios Ioánnis (St John's Dav) 48 Agios Isídoros (Léros) 167 Agios Kírykos (Ikaría) 153 Agios Konstantínos kai Agía Eléni (festival) 47 Agios Nektários (Aígina) 97 Agios Nikítas (Lefkáda) 10.85 Agios Nikódimos (festival) 48 Agios Nikólaos (Aígina) 93 Agios Nikólaos (Crete) 278 wildlife 247 Agios Nikólaos (festival) 50 Agios Nikólaos (Folégandros) 235 Agios Nikólaos (Salamína) 96 Agios Nikólaos beach (Sými) 179 Agios Pávlos (Crete) 263 Agios Pétros (Andros) 210 Agios Pétros (Lefkáda) 85 Agios Spyrídon (Corfu Old Town) 76 festival 50 Street-by-Street map 74 Agios Vasíleios (festival) 50 Agíou Panteleïmonos Festival (Tílos) 48 Agíou Pnévmatos (festival) 48 Agkístri 97 Agnóntas 105, 113 Agora see Ancient Agora (Athens) Agorakritos 290 Agorastós, Antónios 112 Aígina 10, 66, 96-9 Choosing Your Island 12 - 13

Aígina (cont.) map 97 Temple of Aphaia 96. 98_9 Aígina Museum 97 Aígina Town 94, 96-7 Aigisthos 57 Aínos Mount see Mount Ainos Air Canada 365 Air France 365 Air travel 362-5 flight connections in Greece 364 Airport, Athens 363, 365 Aiax 56 Akarnanians 85 Akrópoli see Acropolis (Athens) Akrotíri 241 frescoes 241 Akrotíri Peninsula 251 wildlife 246 Akrotírio Artemísio see Cape Artemísio Alcaeus 58 Alcman 58 Alcohol ouzo 140 wine 324. 327 Aldemar Hotels 301 Alexander the Great 27, 229 Acropolis (Líndos) 196 death 34, 35 Hellenistic Greece 34-5 succeeds his father 33 Alexandria 34 Alexios I Comnenos. Emperor 165, 233 Ali Pasha 41 Aliens' Bureau (Athens) 353 Alimiá 199 Alimniá see Alimiá Álinda 167 Alivéri 121 Alkamenes 290 Alkinoös, King 87

Alkmene 55

Alónnisos 28 114 Choosing Your Island 12-13 Alónnissos see Alónnisos Aloprónoia 235 Althaemenes of Crete 192 Alvkés 91 Alvkés saltpans 172 Alvkí 130 Amári 261 Amári Vallev. Tour of 261 Amazons 57 Amboise, Petrus d' 184, 189 Ambulances 357 American Embassy 355 American Express 358 American Express Travel Services 365 American School of Archaeology (Athens) 287 Ammon oracle 34 Ammouidi 240 Amoopí 202 Amorgós 11, 233 Choosing Your Island 12 - 13Amphitrite 54 Sanctuary of Poseidon and Amphitrite (Tinos) 213 Anáfi 241 Anáktoro tis Knosoú see Palace of Knosós Análipsi 47 Anaphi see Anáfi Anástasis (mosaic) 151 Anávatos 152 Ancient Agora (Athens) 61 287 Ancient Chalkís 120 Ancient Delphi Sanctuary of Delphi 32-3 Ancient Erétria 119, 121 Ancient Ialyssós 181, 192 Ancient Kámeiros 180. 192 Ancient Palaiópoli 210 Ancient Phylakopi 236, 237 Ancient Thásos 128-9 map 129

Ancient Thíra 240-41 Andante Travels 347 Andhros see Andros Andíparos see Antíparos Andípaxi see Antípaxos Andípaxos see Antípaxos Andrew, St 89 Andros 208-10 Choosing Your Island 12-13 map 209 Andros Town 208 Angelókastro 72 Angístri see Agkístri Ano Merá 215 Ano Meriá 235 Ano Méros Tour of the Amári Vallev 261 Ano Sagrí 231 Anógeia 17. 262-3 Anóvia see Anógeia Antikíthira see Antikýthira Antikýthira 103 Antimácheia 173 Antíparos 22, 229 Antípaxoi see Antípaxos Antípaxos 84 Antissa 136. 144 Antony, Mark 36 Anýdri 251 Apartments, self-catering 300 Apeíranthos 232 Apélla 203 Apéri 202 Aphaia 98 Aphrodite 54-5, 102, 133 Aphrodite of Rhodes 184 Apoíkia 208 Apókries 46 Apókrisi 224 Apollo Apóllon 232 Delos 218 Greek myths 55 Oracle of Apollo 32 Sífnos 225

Apóllon 232-3 Apollonía (Mílos) 237 Apollonía (Sífnos) 225 Aquariums Rhodes New Town 190 Arblaster and Clarke 347 Archaeological Museums Agios Nikólaos (Crete) 278 Ancient Erétria 121 Andros Town 208 Apeíranthos 232 Archánes 276 Argostóli 88 Chalkída 120 Chaniá 253 Chóra 102 Corfu Town 78-9 Delos 218 Ermoúpoli 220, 221 Firá 239 Ierápetra 279 Ioulís 223 Irákleio 269 270-71 Kástro 225 Kos Town 171 Mólyvos 141 Mýkonos Town 214, 215 Mýrina 134 Mytilíni Town 138 National Archaeological Museum (Athens) 286 Náxos Town 230 Paroikiá 227 Pláka 236, 237 Póthia 168 Réthymno 258 Rhodes Old Town 183. 184. 188 Siteía 280 Skýros Town 116 Stavrós 86 Thásos 128 Tínos 213 Vathý (Ithaca) 86 Vathý (Sámos) 154 Archaeological tours 344, 347

Archaía Agorá see Ancient Agora (Athens) Archaía Chalkís see Ancient Chalkís Archaía Erétria see Ancient Frétria Archaía Fylakopí see Ancient Phylakopi Archaía Ialyssós see Ancient Ialvssós Archaía Kámeiros see Ancient Kámeiros Archaía Palaiópoli see Ancient Palaiópoli Archaía Thásos see Ancient Thásos Archaía Thíra see Ancient Thíra Archaic Period 30-31 Archánes 276 Archángelos 181, 194-5 Archilochus 58 227 tomb of 228 Archimedes 35 Architecture Art Deco architecture of Lakkí 166 kalývia (farmhouses) 113 mastic villages 148-9 peristeriónes (dovecotes) of Tinos 213 temples 60-61 vernacular 22-3 Argéntis, Philip 147 Arginónta 169 Argo-Saronic Islands 10, 93-103 Aígina 96-9 Choosing Your Island 12 - 13climate 51 hotels 304-6 Kýthira 102–3 map 94-5 Póros 100 restaurants 331-2 Salamína 96 Spétses 101

Argo-Saronic Islands (cont.) Temple of Aphaia (Aígina) 98-9 Ydra 100–101 Argosaronikós see Argo-Saronic Islands Argostóli 88 Arous 87 Arhánes see Archánes Ariadne 230 Arion 141 Aristophanes 58 Aristotle 32, 59, 145 Chalkída 120 death 34 school of philosophy 38 Arkádi Monasterv see Moní Arkadíou Arkása 202 Armáthia 203 Armenistís 153 Armeós 222 Armólia 148 Arnás 210 Arsénios St 229 Art artists in Corfu 81 Cycladic art 205, 211 Frescoes of Akrotíri 241 Geometric pottery 30 painting holidays 344, 347 vase painting 62-3 Art Deco architecture of Lakkí 166 Artemídoros of Perge 240 Artemis 55, 56, 166, 173 Delos 218 Tavrópolos (Armenistís) 153 Temple of Artemis (Corfu) 79 Artemísio, Cape see Cape Artemísio Artemisium, Battle of (480 BC) 118, 123 Artemónas 225 Ascension Day 47 Asfendíou Villages 172

Asklepieíon 172 Asklepios 172, 191 Asklipieío 194 Asómatos 172 Asos 89 The Assisted Travel Service 353 Assumption of the Virgin (festival) 49 Assumption of the Virgin (Theófilos) 125 Astipálaia see Astypálaia Astipálea see Astypálaja Astir Hotels 301 Astypálaia 22, 173, 174 Choosing Your Island 12-13 Aténi 210 Athena 54 Acropolis (Athens) 288, 290 olive trees 139 Trojan War 57 Athena Lemnia (Pheidias) 33 Athenian League 218 Athenodoros Laocoön 186 Athens 283-95 Acropolis 288-91 buses 292-3, 295, 371 emergency numbers 357 The Flavours of Greece 326 getting around Athens 292-5 Greek Tourist Office 353 hotels 320-21 map 284-5 restaurants 340-41 temples 60 train stations 371 travel agencies 365 Athens Airport 355, 363 Athens Festival 48 Atlantis 238 Atreus 57 Atsítsa 117 Attalos, King of Pergamon 287

Attáviros. Mount see Mount Attávyros Aubusson Pierre d' 189 Antimácheia 173 Moní Filerímou 192 Monólithos castle 193 Australia Australian Embassy 355 Greek Tourist Office 353 Olympic Airways office 365 Autumn in Greece 49 Avars 38 Avgónyma 152 Aviator 365 Avis 371 Avlémonas 103 Avlóna 203 Axes. Minoan double 270 Axieros 133 Avía Galíni see Agía Galíni Ayía Triádha see Agía Triáda Avios Nikólaos (Crete) see Agios Nikólaos Avios Nikólaos (Paxós) see Agios Nikólaos

B

Baby-sitting services, hotels 353 "Back Islands" 233 Balkan Wars 43 Báltiza (Spetses) 101 Bank notes 359 Banks 358 Barbarossa Alónissos 114 Náousa 228 Palaiochóra (Aígina) 97 Palaióchora (Kýthira) 103 Réthymno 258 Barozzi family 232-3 Bars 323 Basil the Bulgar Slaver, Emperor 39 Beaches 348 The Bears (Adámas) 237 Belénis. Paríssis 167

Benáki Museum (Athens) 291 Benákis Antónos 201 Benákis, Emmanouíl 291 Benítses 73 82 Betraval in the Garden (mosaic) 151 Bicycles 346 347 hiring 370 Bigot, Captain 174 Bill Goff Golf Tours 347 Birds see Wildlife Blue Caves (Zákvnthos) 91 Blue Star Ferries 365 369 Boats cruises and boat trips 345-6 347 ferries 366-7 hydrofoils and catamarans 368. 369 local inter-island ferries 369 Maritime Museum of the Aegean (Mýkonos Town) 214, 215 sailing holidays 349 taxi boats 369 tourist excursions 368 Bond, James 83 Bouboulína, Laskarína 93 Bouboulína Museum (Spétses Town) 101 Spétses 101 statue of 101 Bourtzi 108 Boutique hotels 298 Boyd-Hawes, Harriet 280 Brancusi, Constantin The Kiss 211 Braque, Georges 208 Breakfast 324 Briseis 56 British Airways 365 British War Cemetery (Léros) 167 Bronze Age 28 Cycladic art 205, 211 Greek myths 54

Brooke, Rupert 116 grave of 117 Budget (car hire) 371 Building materials 23 Bulgars 38 Burnt Islands 241 Buses 371 Athens 202_3 205 Bvron, Lord Cave of Antíparos 229 death 42 Byzantine Greece 38-9 Byzantine Museum (Chíos Town) 147 Byzantine Museum (Corfu Town) 77 Byzantine Museum (Mytilíni) 138 Byzantine Museum (Rhodes Old Town) 184 Byzantine Museum (Zákynthos) 90

С

Caesar, Julius 36, 191 Cafés 323 Calderas Nísvros 174, 176 Santoríni 239 Calvpso 166 Camping 301 Canada Canadian Embassy 355 Greek Tourist Office 353 Olympic Airways office 365 Canal d'Amour (Sidári) 72, 81 Candlemas 50 Cape Artemísio 118, 123 Cape Pouriá 116 Capsis Hotels 301 Capuchin monks 220 Caravaggio 291 Carita, Raphael 83 Carnival Sunday 46 Carretto, Fabricius del 189 Cars driving in Athens 294

Cars (cont.) driving to Greece 370 hiring 370, 371 motoring organizations 371 petrol stations 370 road assistance 357 road signs 294, 370 rules of the road 370 safety 356 see also Tours by car Carvatids 61 Cash machines 358 Cassius 191 Castel Rosso 105 Castle Museum (Kastellórizo) 199 Castles Antimácheia 173 Castle of the Knights (Chorió, Kálymnos) 168 Castle of Knights (Kos) 170 Castle of Lykomedes (Skýros) 116 Chorió (Chálki) 198-9 Crusader castle (Archángelos) 194 Faraklós (Rhodes) 194-5 Gardíki Castle (Corfu) 73.82 Kástro (Chíos) 146-7 Kástro (Mólyvos) 141 Kástro (Mytilíni) 138 Kástro (Paroikiá) 227 Kritinía Castle (Rhodes) 180, 193 Monólithos (Rhodes) 193 Ovriókastro (Antissa) 144 Palaió Pvlí (Kos) 173 Palaiókastro (Andros) 210 Skópelos 112 Castor and Pollux 133 Catacombs, Christian (Trypití) 237 Catamarans 368, 369 Cathedrals Agía Triáda (Chaniá) 253 Agios Christós (Póthia) 168

Cathedrals (cont.) Agios Jákovos (Corfu T_{OWD}) 78 Agios Konstantínos kai Eléni (Kastellórizo) 199 Agios Minás (Irákleio) 268 Aï-Giórgis (Ermoúpoli) 221 Firá 239 Mitrópoli (Corfu Old Town) 74 78 Mitrópoli Zoödóchou Pigís (Náxos Town) 230 Cavafy Constantine 44 Caves Agía Sofía Cave (Kýthira) 103 Blue Caves (Zákvnthos) 91 Cave of Antíparos 229 Cave of Seven Virgins (Kálymnos) 168 Chrysospiliá (Folégandros) 235 Cretan caves and the myth of Zeus 262 Daskalió Cave (Kálymnos) 169 Diktian Cave (Crete) 262. 277 Drogkaráti Cave (Kefalloniá) 89 Ellinokamára Cave (Kásos) 203 Holy Cave of the Apocalypse (Pátmos) 163 Idaian Cave (Crete) 262 Kamáres Cave (Crete) 262 Kolonóstilo (Kálymnos) 169 Melissáni Cave-Lake (Kefalloniá) 89 Mílatos Cave (Crete) 277 Parastá Cave (Kastellórizo) 199 Sellái Cave (Kásos) 203 Sidári 81 Trápeza Cave (Crete) 277 Cefalù 32

Cem. Prince 40-41 Cemeteries British War Cemetery (Léros) 167 Commonwealth War Cemetery (Akrotíri Peninsula) 251 German War Cemetery (Chaniá) 253 Minoan (Archánes) 276 Minoan (Réthymno) 259 Cephalloniá see Kefalloniá Ceramics Geometric pottery 30 vases and vase painting 62-3 What to Buy in Greece 343 Cézanne, Paul 291 Chabeau 220 Chagall, Marc Daphnis and Chloe 138 Chain hotels 298. 301 Chaironeia Battle of (338 BC) 27. 33 Chalepás, Giannoúlis 168 Giannoúlis Chalepás Museum (Pýrgos) 213 Sleeping Girl 44 Chálki (Dodecanese) 198-9 Choosing Your Island 12-13 festivals 49 Chalkí (Tragaía Valley, Naxos) 231 Chalkída 118. 120 festivals 47 Chalkís see Ancient Chalkís Chalkós 102 Chaniá 252-3 festivals 48 Charáki 194-5 Chares of Líndos 190 Charging Bull (fresco) 274 Charkadió Grotto 177 Chármylos 173 Charter flights 362

Chatzi-Giánnis Méxis Museum (Spétses Town) 101 Chatzidákis Mános 44 Chatzikyriákos-Gkíkas 291 Chatzimichaïl. Theófilos see Theófilos Chatzimichaïl Chersónisos 276 "Chigi" vase 30-31 Children 353 baby-sitting services 353 in restaurants 325 Chíos 11, 67, 146-53 Choosing Your Island 12 - 13map 146 massacre at Chíos (1822) 42. 147. 151 mastic villages 148-9 Néa Moní 150-51 Chios Town 146-7 Chivadolímni 237 Chlemoútsi Castle 39 Choklákia mosaics 198 Choosing Your Island 12-13 Chóra (Amorgós) 233 Chóra (Astypálaia) 22, 174 Chóra (Kýthira) 102 Chóra (Kýthnos) 224 Chóra (Pátmos) 162-3 Chóra (Samothráki) 132-3 Chóra Sfakíon see Sfakiá Chorió (Chálki) 198–9 Chorió (Kálymnos) 168 Chremonidean War (268-261 BC) 34 Christ Washing the Disciples' Feet 150 Christian Catacombs (Trypití) 237 Christmas 50 Christódoulos, Blessed 163 Agios Geórgios (Léros) 167 Agios Ioánnis Theológos (Léros) 167 Monastery of St John (Pátmos) 164

Christódoulos, Blessed (cont.) Palaió Pvlí 173 Christoúgenna 50 Chrysí 279 Chrysí Aktí 229 Chrysólakkos 277 Chrysospiliá 235 Churches dress code 355 photography in 355 see also Cathedrals and individual towns and villages Churchill, Winston 44 Cigarettes, smoking 325 Civil War 44 Classical Greece 32-3 Clean Monday 46 Cleopatra. Oueen of Egypt 36 statue of 219 Climate **51** when to visit Greece 352 Clothes in churches and monasteries 355 in restaurants 325 size chart 342 what to bring 352 Clymene 54 Coach travel 371 Coastguard patrol 357 Cocco clan 232-3 Cocco Pýrgos 232 Cockerell, C R 99 Coffee 327 Coins 359 Colossus of Rhodes 35, 190 Commonwealth War Cemetery (Akrotíri Peninsula) 251 Communications 360-61 Communists 44 Community of Mykonians 214 Constantine I, Emperor 36, 37, 39

Constantine L Emperor (cont) Agios Konstantínos kai Agía Eléni 47 Constantine I. King 43, 44 Constantine IX Monomáchos, Emperor 150 Constantinople 36, 38, 40, 42 Constitution 42 Convents see Monasteries and convents Conversion chart 355 Coracelli Odvsseus's bome-coming 87 Corfu 10, 66, 72-83 air travel 365 Choosing Your Island 12-13 festivals 50 map 72-3 Northern Corfu 80-81 Southern Corfu 82-3 writers and artists 81 Corfu Reading Society (Corfu Old Town) Street-by-Street map 75 Corfu Town 70, 73, 74-9 map 79 Street-by-Street map 74-5 Corinth League of Corinth 33 Roman Corinth 36-7 Corinth Canal 43 Corinthian temples 61 Cozzadini family 224 Crafts What to Buy in Greece 343 Creative holidays 344, 347 Credit cards 358 in restaurants 324 Cretan Open-Air Museum (Chersónisos) 276 Cretan School of Painting 40, 77 Cretan wild goat 254 Crete 11, 66, 245-81

Crete (cont.) air travel 365 Battle of Crete (1941) 251 beaches 348 Choosing Your Island 12-13 climate 51 Cretan caves and the myth of Zeus 262 festivals 46 48 The Flavours of Greece 327 Flora and Fauna of Crete 246_7 hotels 317-20 map 248-9 olive growing 139 prehistoric Greece 28 restaurants 338-40 Samariá Gorge 254-5 vernacular architecture 22 Crete Golf Club 347 Cricket Ground (Corfu Old Town) Street-by-Street map 75 Crime 356 Crispi. Marco 234 Crispi family 232, 236 Cruises 345-6, 347 Crusaders 38-9 Currency 359 Paper Money Museum (Corfu Old Town) 74, 77 Currency exchange 358 Customs and excise 352 Cybele 35 Cyclades 11, 205-43 Amorgós 233 Andros 208-10 beaches 348 Choosing Your Island 12 - 13climate 51 Cycladic art 211 Delos 218-19 festivals 48 The Flavours of Greece 327

Cyclades (cont.) Folégandros 235 hotels 313-17 los 234 Kéa 223 Kýthnos 224 map 206-7 Mílos 236-7 Mýkonos 214-17 Náxos 230-33 Páros 226-9 restaurants 336-8 Santoríni 238-43 Sérifos 224-5 Sífnos 225 Síkinos 234-5 Sýros 220-23 Tinos 212-13 Cycladic art 205, 211 Cvcladic civilization 28 Cycling see Bicycles Cyclopean architecture 29 Cyclops 87 Cvprus 44, 45

D

Daliánis, Chatzimichális 259 Damaskinós, Michaíl 265, 268 Damnóni 260 Danae 224 Dance Skýros goat dance 117 Daphnis and Chloe (Chagall) 138 Darius I, King of Persia 31 Darius III, King of Persia 34 Dark Ages 30 Daskalió Cave 169 Daskalogiánnis, Ioánnis 259 Debit cards 358 Decius, Emperor 265 Decorative Arts Museum (Rhodes Old Town) 184 Delacroix, Eugène Scènes de Massacres de Scio 42, 147 Delavógias 210

379

Délfi. Mount see Mount Délfi Delfini 222 Delian League 32 Delos 11, 67, 218-19 Choosing Your Island 12-13 map 218-19 Delphi see Ancient Delphi Delphic Oracle 289 Delta Airlines 365 Demeter 54 133 Demetrius 190 Demosthenes 59, 100 Department of Underwater Archaeology 349 Dhonoússa see Donoússa Diafáni 203 Dialling codes 361 Díkti see Mount Díkti Diktian Cave 262, 277 Dílos see Delos Diners Club 358 Diogenes the Cynic 34, 59 Dionysía Festival (Náxos town) 49 Dionýsios (hermit) 155 Dionýsios. St 91 tomb of 90 Dionysos 54 House of the Masks (Delos) 219 statue of 171 Dionysos and Ariadne (mosaic) 253 Dioscurides 219 Disabled travellers 353 in hotels 301 in restaurants 325 Discounts, students 353 Diving safety 25 scuba and snorkelling 24.349 Doctors 357 Dodecanese 11, 44, 159-203 Astypálaia 174 beaches 348 Chálki 198-9

Dodecanese (cont.) Choosing Your Island 12-13 climate 51 The Flavours of Greece 327 hotels 309-12 Kálvmnos 168-9 Kárpathos 202-3 Kastellórizo 199 Kos 170-73 Léros 166-7 Lipsí 166 map 160-61 Nísvros 174-5 Pátmos 162-5 restaurants 334-6 Rhodes 180-95 Sými 178-9 Tílos 177 Dodecanese, Treaty of (1945) 179 Dodecanese Hydrofoils 369 Dodekánisa see Dodecanese Dolphin Hellas Travel 365 Domátia (bedrooms) 299 Domestic air flights 364-5 Donoússa 233 Door to Door 301 Doric temples 61 Dragon houses 121 Drama 59 Dress code in restaurants 325 Drinks 327 Drogkaráti Cave 89 Drugs customs requirements 352 prescription drugs 357 Dryopes tribe 224 Dryopída 224 Dryós 229 Dürer, Albrecht 291 Durrell. Gerald 81 Durrell, Lawrence 73, 81 Achilleion Palace (Corfu) 83

Durrell, Lawrence (cont.) Kalámi 80 Myrtiótissa 82 Rhodes New Town 190 Dyó Gialí 199 Dýstos, Lake 119

E

Easter 46-7 Niptír Ceremony 165 Easvlet 365 Ecology and Folk Museum (Folégandros) 235 Efpalíneio Orygma 155 Egina see Aígina Eisódia tis Theotókou 49 Ekatontapylianí (Paroikiá) 226-7 EKPIZO bureau 357 El Greco Park (Irákleio) 268 Elafonísi (Kýthira) 103 Elafonísi (Palaióchora) 251 Electrical appliances 355 Eleftheriádis. Stratís (Tériade) 138 Eleftheríou. Mános 19 Eléftherna 260 Elektra 57 Elgin, Lord 41 Elgin Marbles 45, 103 Eliá 215 Elijah, Prophet 48 Elizabeth. Empress of Austria Achilleion Palace (Corfu) 73. 83 Eloúnda see Eloúnta Eloúnta 278 wildlife 247 ELPA (Ellinikí Léschi Periigíseon kai Aftokinítou) 371 Embassies 355 Emergency services 357 Emmanuel Comnenus. Emperor 209 Emponas 180, 193

Emporeiós (Kálymnos) 169 Emporeiós (Nísvros) 175 Fnosis 42 Enosis Monument (Corfu Town) 76 Entertainment listings magazines 354-5 EOS (Ellinikós Orivatikós Sýndesmos) 301 Ephialtes 32 Epic poetry 58 Epicurus 59 Epiphany 50 Episkopí (Kýthnos) 224 Episkopí (Ydra) 101 Eptá Pigés 181. 195 Eptánisa see Ionian Islands Equitour 347 Ereikoússa 81 Fresós 145 Erétria see Ancient Erétria Erikoúsa *see* Ereikoússa Frinna 177 Eris 54 Ermoúpoli 220–21 Eros 55 Ervmanthus see Mount Ervmanthus Ervstos 177 Esplanade (Corfu Town) 76 Estiatória (restaurants) 322 Ethnikí Pinakothíki see National Gallery of Art (Athens) Ethnikó Archaiologikó Mouseío see National Archaeological Museum (Athens) Etiquette 355 Euboea see Evvoia Euboia see Evvoia Euclid 59 Eumaios 87 Eupalinos 155 Euripides 32, 59 Euro 45, 359 Eurocheques 358

Eurolines 371 European Union (EU) 19-20 45 Eurykleia 87 Eurystheus, King of Mycenae 55 Evangelismós 47 Evangelístria 172 Evans, Sir Arthur 43 Ierápetra 279 Palace of Knosós 274-5 Evvia see Evvoia Evvoia 10. 118-23 Choosing Your Island 12 - 13festivals 48 map 118-19 see also Sporades and Ennoia Exaltation of the True Cross 49 Exekias 54 Exómpourgo 213 Explore 347 Express (taxis) 294 Evina see Aígina

F

Faistós see Phaestos Falásarna 250 Faliráki 181. 195 Faltáïts, Manos 116 Faltáits Museum (Skýros Town) 116 Faraklós 181, 194-5 Farángi Samariás see Samariá Gorge Fasianós, Alékos 208 Fast food 324 Faxes 360 Fellós 210 Fengári, Mount see Mount Fengári Ferries 366-7 local inter-island ferries 369 map see Back Endpaper Festivals 46-50 Festós see Phaestos

Filikí Etaireía 41, 42, 43 Filóti 231 Filoxenia 347 Firá 207. 238-9. 242-3 Fire services 357 Fischer von Erlach, Johann Bernard 190 Fish and seafood 327 Fishing sponge-fishing 169 Fiskárdo 71 89 The Flavours of Greece 326-7 Flight connections in Greece 364 Flora and Fauna of Crete 246-7 Flowers Wild flowers on Crete 247 Flving Dolphin 369 Fódele 269 Foínikas 222 Fokás Nikifóros 209 Folégandhros see Folégandros Folégandros 48, 235 Choosing Your Island 12 - 13Folégandros Town 235 Folk Art Museum (Skópelos) 112 Folk museums Agios Geórgios 277 Agios Nikólaos 278 Chalkída 120 Kárystos 121 Kými 122 Lefkáda Town 85 Léfkes (Paros) 228 Mýkonos Town 214, 215 Othos 203 Síkinos Town 234, 235 Siteía 280 Food and drink at Easter 47 breakfast 324 Classic Greek menu 328-9 fast food and snacks 324

Food and drink (cont.) The Flavours of Greece 326-7 olives 139 01170 140 picnics 325 shops 342 specialist holidays 346, 347 What to drink 327 see also Restaurants Foster, John 99 Foúrni (island) see Foúrnoi Fourni (Rhodes) 193 Foúrnoi 153 Fowles, John 101 Frangokástello 259 Franks 38 Franz Josef, Emperor 83 Freelance Holidays 347 Frescoes Akrotíri 241 Freud, Sigmund 57 Friends of the Ionian 347 Fteliá 215 Funnels, ferry companies 367 Furtwängler, Adolf 98 Fyrí Ammos 102

G

Gabriel, Archangel 47, 49 Gáïos 71. 84 Galaktopoleío ("milk shops") 323 Galerius, Emperor 37 Galissás 222 Gardens see Parks and gardens Gardíki Castle (Corfu) 73, 82 Garítsa Bay 79 Gatelluzi, Francesco 138, 141 Gatelluzi clan 129 Gátsos, Níkos 19 Gávdos 251 Gávrio 210 Génis, Stylianós 179 Génnisis tis Theotókou (birth of the Virgin Mary) 49

Genoúpas, Rock of 163 Geological Museum (Apeíranthos) 232 Geology Mílos 237 Nísvros 176 Santoríni 239 Geometric pottery 30 George, St 47 Georgioúpoli 259 Gerakári Tour of the Amári Valley 261 Gérakas 114 Geranoú 163 German War Cemeterv (Chaniá) 253 Germanós, Archbishop 43 Ghisi. Geremia 233 Ghisi family 213 Giália 208 Gialós 234 Giannoúlis Chalepás Museum (Pýrgos) 213 Ginis Vacances 365 Gioúchtas. Mount see Mount Gioúchtas Glinádo 231 Glóssa 113 Glystéri 113 Goats Cretan wild goats 254 Skýros goat dance 117 Gods, goddesses and heroes 54-5 Golf 346. 347 Golf Afandou 347 Gorguet, A F 87 Gortringen, Hiller von 240 Górtys 264-5 Law Code of Górtys 264, 265 Goths 37 Goulandrís, Nikólaos and Dolly 291 Goulandrís family 208 Gourniá 280 Grámmata Bay 222

Gramvoúsa Peninsula 250 Great Gods 132-3 "Great Idea" 42 43 Great Lávra (Mount Athos) 38_0 Great Powers 42 El Greco 268 birthplace 269 icon of Christ 86 The Landscape of the Gods-Trodden Mount Sinai 268 Grecotel 301 Greek Camping Association 301 Greek language 18-19 Greek National Tourist Board Internet Site 353 Greek Orthodox Church 18 355 Easter 46-7 Niptír ceremony 165 Greek Revolution see War of Independence Greek Travel Pages 301 Greek Yacht Brokers' and Consultants' Association 349 Gregory of Sými 177, 196 Gríkos 163 Grótta 230 Gyalí 175 Gýzis, Nikólaos 291

Н

Hades 54 Hadrian, Emperor 36 Halbherr, Frederico 266 Hálki *see* Chálki Hallerstein, Baron Haller von 99 Haniá *see* Chaniá Hassan, Hadji 170 Health **356–7** Hector 56, 83 Hekate 133 Helen, St 39 Agios Konstantínos kai Agía Eléni 47 Hippocrates (cont.)

Helen, St (cont.) Ekatontapylianí (Paroikiá, Paros) 226 Helen of Trov 29, 264 Acropolis (Líndos) 196 Trojan War 54, 56, 83 Helios 54, 55 Colossus of Rhodes 190 Hellenic Chamber of Hotels 301 Hellenic Golf Federation 347 Hellenic Holidays 347, 369 Hellenic Ornithological Society 347 Hellenic Professional and Bareboat Yacht Owners' Association 349 Hellenic Water-ski Federation 349 Hellenic Yachting Federation 349 Hellenistic Greece 34-5 Hephaistos 134 Hera 54 156 Heraion 156 Herakleia see Irákleio Herakleion see Irákleio Herakles 172, 227 Acropolis (Líndos) 196 Greek myths 54 The Labours of Herakles 55 Hercules see Herakles Heredia, Fernández de 170 Hermes 54-5 Ermoúpoli 220 Trojan War 56 Hermes (taxis) 294 Hermes of Andros 208 Herodotus 32, 58 Heroes 54-5 Hersónisos see Chersónisos Herter, Ernst 83 Hesiod 58 Híos see Chíos Hippocrates 172

Asklepieíon 172

birthplace 173 Ippokráteja (Kos) 48 Kos 170 statue of 171 Hipponax 58 Hiring cars 370, 371 motorbikes, mopeds and bicycles 370 Historic and Folk Museum (Álinda) 167 Historical and Folk Art Museum (Réthymno) 258 Historical and Folk Museum (Argostóli) 88 Historical and Folk Museum (Mandráki) 175 Historical Museum (Irákleio) 268 Historical Museum and Archives (Chaniá) 253 History 27-45 History and Folk Museum (Pláka) 236. 237 Holidays, public 50 Holy Apostles Day 48 Holv Cave of the Apocalypse (Pátmos) 163 Homer 19, 264 Iliad 31, 56, 58 Odyssey 31, 57, 58, 79, 86 tomb 234 Homeric kingdoms 30 Honeyguide Wildlife Holidays 247 Hoplite warriors 30-31 Hóra Sfakíon see Sfakiá Horse riding 346, 347 Horse of Troy 57 Hospitality of Abraham (fresco) 164 Hospitals 357 Hosteling International USA 353 Hostels 297, 300 Hotels 298-321 Argo-Saronic Islands 304-6 Hotels (cont.) Athens 320-21 baby-sitting services 353 booking 300 boutique and style hotels 298 chain hotels 298 301 Crete 317-20 Cyclades 313-17 disabled travellers 301 Dodecanese 309-12 domátia 299 grading 299 Ionian Islands 302-4 monasterv accommodation 300 Northeast Aegean Islands 307-9 opening seasons 299 prices 299 restored settlements and buildings 299 Sporades and Evvoia 306-7 tipping 355 House of Masks (Delos) 37 HSSPMS (Hellenic Society for the Study and Protection of Monk Seals) 114, 115 Hydra see Ydra Hydrofoils 368, 36

I

Ialyssós *see* Ancient Ialyssós *Icon of St John* 164 Icons School of Crete 40 What to Buy in Greece 343 Idaian Cave 262 Idhra *see* Ydra Idi, Mount *see* Mount Idi Idra *see* Ydra Ierápetra **279** wildlife 247 Ifaisteía 135 Ignatios, Abbot 144 Ignatius 226 Ikaría 11. 153 Choosing Your Island 12-13 Ikaris. Nikoláos Pythagóras statue 155 Ikaros 153 Iktinos 290 Iliad 31 56 58 Immortal Poetrv (Tómpros) 116 Immunization 357 Independence Dav 47 Inntravel 347 Inoculations 357 Inoussai see Oinoússes Inoússes see Oinoússes Insurance medical 356 travel 356 Interiet 365 Internet access 360 Ionian Academy 72 Ionian Islands 10, 41. 69-91 beaches 348 Choosing Your Island 12-13 climate 51 Corfu 72-83 hotels 302-4 Ithaca 86-7 Kefalloniá 88–9 Lefkáda 85 map 70-71 Paxós 84 restaurants 330-31 Zákynthos 90-91 Ionic temples 61 los 234 Choosing Your Island 12 - 13Ios Town 234 Ioulís (Ioulída) 223 Iphigeneia 56, 57 Ippokráteia (Kos) 48 Ipsus, Battle of (301 BC) 34 Irákleia see Irákleio

Irákleio 21. 268-71 map 269 Irákleio Archeological Museum 269. 270-71 Irakleion see Irákleio Irakliá 233 Irene, Empress 38, 238 Irish Embassy 355 Iron Gates (Samariá Gorge) 255 Isidore of Miletus 226 Isídoros St 147 Island Holidays 347 Islands, choosing 12-13 Issus 34 Istiaía 118, 123 Itanos 281 Ithaca 10 86-7 Choosing Your Island 12-13 legend of Odysseus's return to Ithaca 87 map 86 Itháki see Ithaca IYHF (Greece) 301 IYHF (UK) 301

J

Jason, St 79 Jellyfish stings 357 Jet-skiing 348 Jewellery What to Buy in Greece 343 John. St 48 John of Austria, Don 40 John the Divine. St Monastery of St John (Pátmos) 164-5 Moní Ypsiloú 145 Pátmos 67, 162, 163 John Palaiológos, Emperor 138 John the Russian. St 123 Jung, C G 57 Junta 20, 44, 45 Justinian, Emperor 138, 226 Justiniani Museum (Chíos Town) 147

Κ

Kabeirio 135 Kadmilos 133 Kafeneia (cafés) 323 Kaiser's Throne (Corfu) 02 Kalamáki 110-11 Kalámi 73 80 Kalamítsa 117 Kalamítsi 85 Kalávria 100 Kalávrvta 43 Kaldáras, Apóstolos 19 Kálimnos see Kálvmnos Kallikrates 290 Kalloní 136. 144 Kalogriá 117 Kaloí Liménes 264 Kalokairinós, Mínos 275 Kálvmnos 168-9 Choosing Your Island 12 - 13map 168 sponge-fishing 169 Kalypso see Calypso Kalvthiés 195 Kalývia (farmhouses) 113 Kamáres 225 Kamáres Cave 262 Kamári (Ancient Thíra) 241 Kamári (Kos) 173 Kámeiros see Ancient Kámeiros Kamíni 101 Kámpos (Ikaría) 125, 153 Kámpos (Pátmos) 163 Kámpos plain (Chíos) 147 Kanála 224 Kanáris, Captain 147 Kanáris, Constantínos 84 Kánia 199 Kanóni 79 Kapileió (wine shop and bar) 323 Kapodístrias, Ioánnis Aígina 96 assassination 42 becomes first President

Kapodístrias, Joánnis (cont.) of Greece 42 statue of 76_7 Kapsáli 102 Kara Ali. Admiral 147 Karakostís Michaïl 179 Karakostís Nikítas 179 Karamanlís Konstantínos 21 45 Karavás 103 Karavostási 235 Kardáki Tour of the Amári Vallev 261 Kardámaina 173 Karfí 277 Karlóvasi 157 Kárpathos 16. 202-3 Choosing Your Island 12-13 festivals 46. 49 map 202 Kárpathos Town 202 Kárystos 119. 121 Kásos 203 Kassiópi 73. 80 Kássos *see* Kásos Kastélli (Crete) see Kastélli Kissámou Kastélli (Kálymnos) 169 Kastélli (Pátmos) 162 Kastélli Kissámou 250 Kastellórizo 199 Choosing Your Island 12 - 13Kastráki 230 Kástro (Kefalloniá) 88 Kástro (Sífnos) 225 Kástro (Thásos) 131 Kástro architecture 22 Katápola 233 Katasáris 177 Katharí Deftéra 46 Káto Chóra 103 Káto Katákoilos 210 Katsadiás (Lipsí) 166 Kazantzákis, Níkos 276 Kazantzákis Museum

Kazantzákis, Níkos (cont.) (Myrtiá) 276 Náxos Town 230 Zorha the Greek 44 97 276 Kéa 223 Choosing Your Island 12-13 festivals 48 Kechriá 109 Kefalloniá 10, 18, 88-9 Choosing Your Island 12-13 map 88 Kefaloniá see Kefalloniá Kéfalos 173 Kéntros 233 Kentrótas, Geórgios 237 Kéos *see* Kéa Kerketéfs. Mount see Mount Kerketéfs Kérkvra see Corfu Kéros-Sýros culture 28, 211 Khálki see Chálki Khaniá see Chaniá Khersónisos see Chersónisos Khíos see Chíos Kilic Ali, Admiral 154 Kímolos 237 Kíni 222 The Kiss (Brancusi) 211 Kitchenware What to Buy in Greece 343 Kíthira see Kýthira Kleoboulos 196 Klídonas 48 KLM 365 Klontzás, Geórgios 178 Klvtemnestra 57 Knights of Rhodes (Knights of St John) 27, 40-41. 188-9 Acropolis (Líndos) 196 Ancient Ialyssós 192 Antimácheia 173 Chorió 199

Knights of Rhodes (cont.) Dodecanese 159 Faráklos 181 Grand Masters 187 Kastellórizo 199 Kos 170 Léros 166 Mandráki 175 Palace of the Grand Masters (Rhodes) 186-7 Rhodes 67, 180 Rhodes Old Town 182. 183 Street of the Knights (Rhodes) 188-9 Tílos 177 Knights of St John see Knights of Rhodes Knosós see Palace of Knosós Knossos see Palace of Knosós Koímisis tis Theotókou (Assumption of the Virgin) 40 Koímisis tis Theotókou (Mount Kerketéfs) 157 Kokkári 156–7 Kokkinókastro 114 Kókkinos. Irene and Michális 168 Kolonóstilo 169 Kolympári 250 Kolympíthres 205, 213 Komiakí 232 Kommós 264 Kontiás 127, 135 Koraïs, Adamántios 147 Korisíon Lagoon 72, 82 Korissía 223 Kornáros, Ioánnis Lord, Thou Art Great icon 281 Kos 11. 170-73 air travel 365 Choosing Your Island 12-13 festivals 48 map 170-71

Kos Town 170–71 Koskinoú 20. 181. 195 Kosmos 294 Koufoníssi 233 Koukounariés 108 Kournás, Lake 259 Kournochóri 231 Kouros 30 Kourtaliótiko gorge wildlife 246 Kri-kri (Cretan wild goat) 254 Kríti see Crete Kritinía (Rhodes) 193 Kritinía Castle (Rhodes) 180 193 Kritsá 279 Kronos 156, 262 Krýa Váthra 133 Kydonia 252 Kykládes see Cyclades Kými 119. 122 Kyrá Panagiá 117, 203 Kyrrestes, Andronikos 213. 287 Kýthera see Kýthira Kýthira 10. 102-3 Choosing Your Island 12 - 13map 102 Kýthnos 224 Choosing Your Island

L

12 - 13

Labour Day 47 Ladikó Bay 195 Lady of Phylakopi 236 Laertes 87 Lagáda (Amorgós) 233 Laganás 91 Lagoúdi 172 Lákka 84 Lakkí **166–7** Art Deco architecture **166** Lámpi 163 *The Landscape of the Gods-Trodden Mount Sinai* (El Greco) 268 Langáda (Mílos) 237 Language 18-19 Greek language courses **344** 347 Laocoön 186 Lárdos 197 Lárdos Bav 197 Lasíthi Plateau 18 **277** wildlife 247 Laskarina Holidavs 347 Lássi 88 Latináki 235 Lató Etéra 279 Lausanne. Treaty of (1923) 43 Law Code of Górtvs 264. 265 League of Corinth 33 Lear. Edward 81 Leather goods What to Buy in Greece 343 Lefkáda 10. 71. 85 Choosing Your Island 12-13 map 85 Lefkas see Lefkáda Léfkes 228 Lefkós 203 Legal assistance for tourists 356 Léger, Fernand 138 Leighton, Lord 57 Leipsoí see Lipsí Lemnos see Límnos Lent 46 Leo III, Pope 38 Leo IX, Pope 39 Lepanto, Battle of (1571) 40 Lépoura 121 Lernaean hydra 55 Léros 166-7 Choosing Your Island 12-13 map 167 Lesbos see Lésvos Lesseps, Mathieu de 76 Lesvian pýrgoi (fortified towers) 22

Lésvos 11. 136-45 Choosing Your Island 12-13 Eastern Lésvos 140-41 festivals 46 map 136-7 olive growing 139 Western Lésvos 144-5 Leto 218 Leuktra, Battle of (371 BC) 33 Ligonéri 101 Liménas 128 Limín Chersonísou see Chersónisos Límni 118. 123 Limnonári 113 Límnos 134-5 air travel 365 Choosing Your Island 12-13 map 134 Limosa Holidavs 347 Linariá 117 Líndos 181 196-7 festivals 48 Lipsí 166 Choosing Your Island 12 - 13Lipsí Town 166 Lipsós see Lipsí Lissós 251 Listings magazines 354-5 The Liston (Corfu Old Town) 76 Street-by-Street map 75 Literature 58-9 Livádi (Aígina) 97 Livádi (Astypálaia) 174 Livádi (Donoússa) 233 Livádi (Folégandros) 235 Livádi (Pátmos) 163 Livádi (Sérifos) 225 Livádia (Tílos) 177 Loggerhead turtles 91 Logothétis, Lykoúrgos 155 Lois, Caesar 166 Lord. Thou Art Great icon (Kornáros) 281

Lost property travellers' cheques 358 Louis XIII King of France 221 Louis XVIII. King of France 237 Louis, Spyrídon 43 Louis Hotels 301 Loutrá (Kýthnos) 224 Loutrá (Nísvros) 175 Loutrá Aidipsoú 118, 123 Loutrá Giáltron 123 Loutráki 113 Loutró (Crete) 259 Luke, St 137, 140 Luke (hermit) 131 Lycian tomb (Kastellórizo) 100 Lykavittós Hill (Athens) 283 Lykourgos 31, 289 Lysias 59 Lýtras, Nikifóros 291 Lýtras, Nikólaos 291

Μ

Magaziá 116 Magazines 361 entertainments listings 354-5 Mageirió (restaurants) 322 Mainland Greece The Flavours of Greece 326 Maitland, Sir Thomas 77 Maitland Rotunda (Corfu Town) 77 Mália 277 wildlife 247 Maltezána 174 Mamidakis Hotels of Greece 301 Mandráki (Nísvros) 174-5 Mandráki (Skíathos) 109 Mandráki Harbour (Rhodes) 190 Mandrákia (Mílos) 206 Manganári 234 Mános, Grigórios 77 Mantamádos 137, 140-41

Manuel II Palaiológos. Emperor 129, 131 Mans Aígina 97 Ancient Thásos 129 Andros 209 Argo-Saronic Islands 94-5 Athens 284-5 Athens: Getting around 292 Athens transport links 295 Byzantine Greece 38 catamaran and hydrofoil routes 369 Chíos 146 Classical Greece 32 Corfu 72-3 Corfu Old Town 74-5 Corfu Town 79 Crete 248-9 Cyclades 206-7 Dark Ages and Archaic Period 30 Delos 218-19 Dodecanese 160-61 Emerging Greek State 42 Europe and North Africa 15 Evvoia 118-19 ferries see Back Endpaper flight connections within Greece 364 Flora and Fauna of Crete 246-7 Greece 14-15 Greece in 1493 40 Greek islands 66-7 Hellenistic Greece 34-5 Ionian Islands 70-71 Irákleio 269 Ithaca 86 Kálymnos 168 Kárpathos 202 Kefalloniá 88 Kos 170-71 Kýthira 102 Lefkáda 85

Maps (cont.) Léros 167 Lésvos 136-7 Límnos 134 mastic villages 148 Mílos 236 Mýkonos 215 Náxos 231 Nísvros 175 Northeast Aegean Islands 126 - 7Páros 227 Pátmos 162 Piraeus port 367 prehistoric Greece 28 Rhodes 180-81 Rhodes New Town 191 Rhodes Old Town 182 - 3Roman Greece 36 Samariá Gorge 254-5 Sámos 154 Santoríni 238 Skiáthos 108 Skópelos 112 Skýros 117 Sporades and Evvoia 106-7 Sými 178 Sýros 220 Thásos 128 Tínos 212 Tour of the Amári Valley 261 Zákynthos 90 Maráthi 215 Marathon, Battle of (490 BC) 31 Marathoúnta 179 Margarítes 260 Marinátos, Professor Spyrídon 241 Marine life 24-5 marine wildlife in the Sporades 115 Maritime Museum (Andros Town) 208 Maritime Museum (Sými Town) 178

Maritime Museum of the Aegean (Mýkonos Town) 214, 215 Markets 342 Mármara 228 Márpissa 228 Martinákia 224 Mask of Agamemnon 286 Mastercard 358 Mastic 149 Mastic villages 148-9 Mastichári 173 Mastichochória see Mastic villages Mátala 264 Mathráki 81 Matrona, St 147 Mausoleum of Halicarnassus 34 Mavrogénous, Mantó 214 May Day 47 Medical insurance 356 Medical treatment 356 Medieval Rhodes and Ancient Rhodes Exhibitions (Rhodes Old Town) 184 Megáli Evdomáda 47 Megálo Chorió 177 Megálo Kazavíti 131 Megálos Gialós 197 Meganísi 85 Meganíssi see Meganísi Mégaro Ghisi Museum (Firá) 239 Megiste see Kastellórizo Megísti see Kastellórizo Mehmet II, Sultan 40 Mélanes Valley 231 Melissáni Cave-Lake 89 Melói 162 Meltémi wind 48 Menelaos, King of Sparta 54 Mátala 264 Trojan War 54, 56, 83 Menetés 202 Ménites 209

Mérichas 224 Merkoúri Melína 45 Méronas Tour of the Amari Valley 261 Mesará Gulf of 246 Mesariá 209 Messakti 127 Mestá 148_0 Metamórfosi 49 Metamórfosis tou Sotíros (Skópelos) 113 Metaxás, Anastásios 44, 49, 291 Metóchi 169 Metro (Athens) 293, 295 Metro Tours 347 Méxis Chatzi-Giánnis 101 Mevísti see Kastellórizo Mezédes (snacks) 329 Mezedopoleío (bars) 323 Miaoúlis, Admiral Andréas 93-220 Michael, Archangel 49, 140. 179 Michaíl Angelos Komninós II 81, 82 Micheli, Domenico 223 Míkonos see Mýkonos Mikrí Vígla 230 Mikró Chorió 177 Mílatos Cave 277 Miller. Henry 81 Mílos 236-7 Choosing Your Island 12 - 13geology 237 map 236 Minoa (Amorgós) 233 Minoan cemetery (Réthymno) 259 Minoan civilization 28-9 Archánes 276 double axes 270 Gourniá 280 Irákleio Archeological Museum 270-71 Palace of Knosós 272-5 Palace of Mália 277

Minoan civilization (cont.) Phaestos 266-7 Zákros 281 Minos, King 275 Minotaur 275 Miró, Joan 138 Mithridates 36, 218 Mitrópoli (Corfu Old Town) 78 Street-by-Street map 74 Móchlos 280 Modern Greece 42-3 Modigliani, Amedeo 211 Mohammed the Conqueror 141 Mólos 116 229 Mólyvos (Míthymna) 125, 126. 136. 141 Mon Repos Villa (Corfu) 79 Monasteries and convents (general) accommodation in 300 dress code 355 opening hours 354 photography in 355 Monasteries and convents (individual) Agía Varvára (Kíni) 222 Agios Ioánnis (Ermoúpoli) 221 Great Lávra (Mount Athos) 38_9 Koímisis tis Theotókou (Mount Kerketéfs) 157 Metamórfosis tou Sotíros (Skópelos) 113 Monastery of St John (Pátmos) 162, 164-5 Moní Agías Marínas (Kéa) 223 Moní Agías Theodótis (Ios) 234 Moní Agías Triádas (Akrotíri Peninsula) 251 Moní Agíos Ioánnis sto Gkremó (Kýthira) 102 Moní Agíou Andréa (Kefalloniá) 88-9

Monasteries and convents (cont.) Moní Agíou Antoníou (Páros) 228 Μοπί Ασίου Charalámpou (Skiáthos) 109 Moní Agíou Georgíou (Skýros) 116 Moní Agíou Ioánni (Kos) 173 Moní Agíou Ioánnou (Crete) 260 Μοπί Ασίου Ισάπηου Prodrómou (Chálki) 199 Moní Agíou Panteleïmonos (Tílos) 177 Moní Agíou Theodórou (Kýthira) 103 Moní Archangélou Michaïl (Thásos) 130-31 Moní Arkadíou (Crete) 260 Moní Asomáton (Crete) 261 Moní Christoú tou Dásous (Páros) 229 Moní Chrysoskalítissas (Palaióchora) 251 Moní Episkopís Síkinos) 234-5 Moní Evangelismoú (Skiáthos) 109 Moní Evangelistrías (Mount Kerketéfs) 157 Moní Evangelistrías (Skópelos) 113 Moní Faneroménis (Apóllon) 232 Moní Faneroménis (Gourniá) 280 Moní Faneroménis (Lefkáda Town) 85 Moní Faneroménis (Salamína) 96 Moní Filerímou (Rhodes) 181, 192

Monasteries and convents (cont.) Moní Galatáki (Límni) 123 Moní Gouvernétou (Akrotíri Peninsula) 251 Moní Katholikoú (Akrotíri Peninsula) 251 Moní Kechrovouníou (Tínos) 213 Moní Leimónos (Kalloní) 144 Moní Longovárdas (Páros) 228 Moní Megális Panagías (Sámos) 155 Moní Metamórfosis tou Sotíra (Kými) 122 Moní Moúndon (Chíos) 153 Moní Palaiokástrou (Mýkonos) 215 Moní Panachrántou (Andros) 209 Moní Panagía (Ydra) 101 Moní Panagías Chozoviótissas (Amorgós) 233 Moní Panagías Goniás (Crete) 250 Moní Panagias Kounístras (Skiáthos) 109 Moní Panagiás Spilianís (Mandráki) 175 Moní Panagías Spilianís (Pythagóreio) 155 Moní Perivolís (Lésvos) 144 Moní Préveli (Crete) 246. 260 Moní Skiádi (Rhodes) 180, 193 Moní Taxiárchi Michaïl Panormíti (Sými) 179 Moní Taxiarchón (Mantamádos) 140 Moní Taxiarchón Sérifos) 225 Moní Taxiarchón

Monasteries and convents (cont.) (Skópelos) 113 Moní Thárri (Rhodes) 180 **194** Moní Theotókou (Palaiokastrítsa) 81 Moní Timíou Prodrómou (Skópelos) 113 Moní tis Panagías tis Anafonítrias (Zákvnthos) 91 Moní Toploú (Crete) 281 Moní Tsampíkas (Rhodes) 195 Moní Vrontisíou (Crete) 265 Moní Ypsiloú (Lésvos) 136. 145 Moní Zoödóchou Pigís (Kalavría) 100 Néa Moní (Chíos) 126 150-51 Panagía i Tourlianí (Mýkonos) 215 Profítis Ilías (Ydra) 101 Zoödóchos Pigís (Andros) 210 Monastiráki (Athens) 286 Money 358-9 Moní see Monasteries and convents Moní (Aígina) 97 Monk seals 115 Monodéntri 166 Monólithos 180. 193 Monte Smith (Rhodes New Town) 191 Moore, Henry Three Standing Figures 211 Mopeds 346, 347 hiring 370 Moraïtidis, Aléxandros 109 Mosaics Choklákia mosaics 198 Néa Moní 150-51 Moschophoros (Calf-bearer) 290

Motorbikes hiring 370 Motoring organizations 371 Moúdros 135 Mount Aínos 89 Mount Attávyros 193 Mount Délfi 113 Mount Díkti wildlife 247 Mount Dírfys 106, 119, 122 Mount Ervmanthus 55 Mount Fengári 133 Mount Gioúchtas 276 Mount Idi 54 262 Mount Kerketéfs 157 Mount Kýnthos 218 Mount Ochi 119 Mount Oros 97 Mount Paloúki 113 Mount Pantokrátor 73. 80 Mountain refuges 300, 301 Mouseío Kykladikís kai Archaías Ellinikís Téchnis see Museum of Cycladic Art (Athens) Mouseío Mpénaki see Benáki Museum (Athens) Mousodákis, Aglaïnós 163 Moutsoúna 232 Mozart, W A 221 Mpatsí 210 Mpenítses see Benítses Mpoumpoulína see Bouboulína Municipal Art Gallery (Mýkonos) 215 Murad Reis 190 Museums and galleries (general) admission charges 354 opening hours 354 photography in 355 Museums and galleries (individual) Acropolis Museum (Athens) 290 Aígina Museum 97 Archaeological Museum

Museums and galleries (cont.) (Agios Nikólaos) 278 Archaeological Museum (Ancient Erétria) 121 Archaeological Museum (Andros Town) 208 Archaeological Museum (Apeíranthos) 232 Archaeological Museum (Archánes) 276 Archaeological Museum (Argostóli) 88 Archaeological Museum (Chalkída) 120 Archaeological Museum (Chaniá) 253 Archaeological Museum (Chóra) 102 Archaeological Museum (Corfu Town) 78-9 Archaeological Museum (Delos) 218 Archaeological Museum (Ermoúpoli) 220, 221 Archaeological Museum (Firá) 239 Archaeological Museum (Ierápetra) 279 Archaeological Museum (Ioulís) 223 Archaeological Museum (Kástro) 225 Archaeological Museum (Kos Town) 171 Archaeological Museum (Mýkonos Town) 214. 215 Archaeological Museum (Mýrina) 134 Archaeological Museum (Mytilíni) 138 Archaeological Museum (Náxos Town) 230 Archaeological Museum (Paroikiá) 227 Archaeological Museum (Pláka) 236, 237

Museums and galleries (cont.) Archaeological Museum (Póthia) 168 Archaeological Museum (Réthymno) 258 Archaeological Museum (Rhodes Town) 183 184 188 Archaeological Museum (Siteía) 280 Archaeological Museum (Skýros Town) 116 Archaeological Museum (Stavrós) 86 Archaeological Museum (Thásos) 128 Archaeological Museum (Tínos) 213 Archaeological Museum (Vathý, Ithaca) 86 Archaeological Museum (Vathý, Sámos) 154 Benáki Museum (Athens) 291 Bouboulína Museum (Spétses Town) 101 Byzantine Museum (Chíos Town) 147 Byzantine Museum (Corfu Town) 77 Byzantine Museum (Mytilíni) 138 Byzantine Museum (Rhodes Old Town) 184 Byzantine Museum (Zákvnthos) 90 Castle Museum (Kastellórizo) 199 Chatzi-Giánnis Méxis Museum (Spétses Town) 101 Cretan Open-Air Museum (Chersónisos) 276 Decorative Arts Museum (Rhodes Old Town) 184

Museums and galleries (cont) Ecology and Folk Museum (Folégandros) 235 Faltáits Museum (Skýros Town) 116 Folk Art Museum (Skópelos) 112 Folk Museum (Agios Geórgios) 277 Folk Museum (Agios Nikólaos) 278 Folk Museum (Chalkida) 120 Folk Museum (Kárvstos) 121 Folk Museum (Kými) 122 Folk Museum (Lefkáda Town) 85 Folk Museum (Léfkes) 228 Folk Museum (Mýkonos Town) 214 215 Folk Museum (Othos) 203 Folk Museum (Síkinos Town) 234, 235 Folk Museum (Siteía) 280 Geological Museum (Apeíranthos) 232 Giannoúlis Chalepás Museum (Pýrgos) 213 Historic and Folk Museum (Álinda) 167 Historical and Folk Art Museum (Réthymno) 258 Historical and Folk Museum (Argostóli) 88 Historical and Folk Museum (Mandráki) 175 Historical Museum (Irákleio) 268 Historical Museum and Archives (Chaniá) 253 History and Folk Museum (Pláka) 236, 237 Irákleio Archeological Museum 269, 270-71 Justiniani Museum (Chíos Town) 147

Museums and galleries (cont.) Kazantzákis Museum (Myrtiá) 276 Maritime Museum (Andros Town) 208 Maritime Museum (Sými Town) 178 Maritime Museum of the Aegean (Mýkonos Town) 214 215 Medieval Rhodes and Ancient Rhodes Exhibitions (Rhodes Old Town) 184 Mégaro Ghisi Museum (Firá) 239 Municipal Art Gallery (Mýkonos) 214. 215 Museum of Asiatic Art (Corfu Town) 77 Museum of Cretan Ethnology (Vóroi) 263 Museum of Cycladic Art (Athens) 291 Museum of Modern Art (Andros Town) 208 Museum of Natural History (Irákleio) 269 Museum of Popular Arts and Folklore (Sífnos) 225 Museum of Religious Art (Irákleio) 268 Museum of Rural Life (Chersónisos) 276 National Archaeological Museum (Athens) 286 National Gallery of Art (Athens) 291 Naval Museum (Chaniá) 252 New Archaeological Museum (Firá) 239 Nikofóreion Ecclesiastical Museum (Lipsí Town) 166 Palaeontological

Museums and galleries (cont.) Museum (Megálo Chorió) 177 Pántheon (Líndos) 196 197 Papadiamántis Museum (Skiáthos Town) 109 Paper Money Museum (Corfu Old Town) 74. 77 Philip Argéntis Museum (Chíos Town) 147 Phonograph Museum (Lefkáda Town) 85 Solomós Museum (Zákvnthos) 90 Sými Museum (Sými Town) 178 Tériade Museum (Mvtilíni) 138 Theófilos Museum (Mytilíni) 138 Vágis Museum (Potamiá) 130 Vamvakáris Museum (Ermoúpoli) 221 Music Markos Vamyakáris 221 Mussolini, Benito 49 Lakkí 159. 166-7 Palace of the Grand Masters (Rhodes) 186 Mustapha Pasha 185 Mycenae Trojan War 56 Mycenaean civilization 28-9 Mýkonos 11. 21. 214-17 air travel 365 Choosing Your Island 12 - 13map 215 Mýkonos Town 214-15 Mýloi 231 Mylopótamos 103 Mylopótas 234 Mýrina 134 Myrivílis, Strátis 137 birthplace 141

Mýronas see Méronas Myrsíni 232 Myrtiá 276 Myrtiótssa 72, 82 Mýrtou Bay 89 Mystrás 39 Myths **54–5** Mytlilíni (island) see Lésvos Mytlilíni (town) 21, 137, **138**

Ν

Náfpaktos. Peace of (217 BC) 35 Name days 50 Naós tis Afaías see Temple of Aphaia Náousa 228 Napoleon I, Emperor 147. 189. 228 Napoleon's House (Ierápetra) 279 Rhodes 191 National Archaeological Museum (Athens) 286 National Gallery of Art (Athens) 291 National Naval Academy (Póros) 100 NATO 44 Nature holidays 344-5, 347 Naturetrek 247 Naturism 346, 347 Naval Museum (Chaniá) 252 Navaríno, Battle of (1827) 42 Náxos 230-33 Choosing Your Island 12 - 13map 231 Náxos, Dukes of 226 Náxos Town 230 festivals 48, 49 Nazis 179 Néa Kaméni 239, 241

Néa Moní 126. 150-51 Nea Stýra 119 Neilson Active Holidays 347 Nektários, Archbishop 97 Nemean lion 55 Neolithic 28 Nerá 169 Nero, Emperor 36, 80 New Archaeological Museum (Firá) 239 New Democracy 45 New Fortress (Corfu Town) 78 New Zealand Embassy 355 Newspapers 361 Nída Plateau 262 Nikariá *see* Ikaría Nikariás 153 Nike 35 Nikiá 175, 176 Nikofóreion Ecclesiastical Museum (Lipsí Town) 166 Nílos (hermit) 155 Nimporió 198 Nio see Ios Niptír Ceremony 165 Nisiá Anatolikoú Aigaíou see Northeast Aegean Islands Níssiros see Nísvros Nísyros 11, 174-5 Choosing Your Island 12 - 13geology 176 map 175 Noel-Baker family 118, 123 Nointel, Marquis de 229 Normans 39 Northeast Aegean Islands 11. 125-57 beaches 348 Chíos 146-53 Choosing Your Island 12 - 13

Northeast Aegean Islands (cont.) climate 51 The Flavours of Greece 327 hotels 307–9 Lésvos **136–45** Límnos **134–5** map 126–7 restaurants 333–4 Sámos **154–7** Samothráki **132–3** Thásos **128–31** Noúlia 179 Nude bathing 348, 355 Nydrí 8

Ο

Ochi, Mount see Mount Ochi Ochi Dav 49 Ochthoniá 119. 122 Odysseus 69 Ithaca 86 legend of Odysseus's return to Ithaca 87 Lipsí 166 Pontikonísi 79 Odysseus's homecoming (Coracelli) 87 Odysseus's Palace (Ithaca) 86 Odyssey 31, 57, 58, 79, 87 Odyssey Sailing Greece 347 Oía 240 Oinoússes 153 Old Fortress (Corfu Town) 78 Olives olive growing in Greece 139 types of olive 139 Oloús 278 Olympic Airways 365 Olympic Aviation 365 Olympic Games 43, 45 Olýmpoi 149

Olympos 20, 203 festivals 49 traditions of 203 Omalós Plateau wildlife 246 Omilo 347 Omorfi Ekklisía (Aígina) 97 Onassis, Aristotle 44, 45 Opening hours 354 banks 358 shops 342 Opening seasons hotels 299 Oracle of Apollo 32 Oratory 59 Order of the Knights of St John see Knights of Rhodes Orestes 57 Ormos Abrám 232 Ormos Achíli 117 Ormos Aigiális 233 Oropédio Lasithíou see Lasíthi Plateau Oros. Mount see Mount Oros. Orsini, Grand Master 194 Ortelius, Abraham 27 Orthodox Church see Greek Orthodox Church OSE 371 Othonoí 81 Othos 202-3 Otto, King 121 Athens 283 portrait of 42 Roval Palace (Athens) 42 Ottoman Greece 39. 40-41 Outdoor activities 345 Ouzerí 323 Ouzo 140. 327 Oxygen Travel 365

Ρ

Pacific Travel 353 Package holidays 362 Pagoménos, Ioánnis 251 Painting *see* Art Painting holidays 344, 347 Palace of the Grand Masters (Rhodes) 186-7 Palace of Knosós 11 249 272_5 excavations 43 history 29, 275 Timeline 275 Visitors' Checklist 273 Palace of Mália 277 Palace of St Michael and St George (Corfu Old Town) 77 Street-by-Street map 75 Palaeolithic civilization 28 Palaeontological Museum (Megálo Chorió) 177 Palaiá Alónnisos 114 Palaiá Kaméni 239, 241 Palaíkastro 281 Palaió Pvlí 173 Palaiochóra (Aígina) 94, 97 Palaióchora (Crete) 250-51 Palaióchora (Kýthira) 103 Palaiokastrítsa 72. 81 Palaiókastro (Andros) 210 Palaiologína, María 138 Palaiópoli (Andros) see Ancient Palaiópoli Palaiópoli (Samothráki) 132 - 3Palamedes 141 Pálaoikastro 175 Paleóhora see Palaióchora (Crete) Paleókhora see Palaióchora (Crete) Pallás 197 Pallavicini 258 Páloi 175 Paloúki. Mount see Mount Paloúki Pan 89, 129 Pan-hellenic Socialist Movement (PASOK) 18, 45 Panagiá 130 Panagía Evangelístria festivals 49 Panagía i Tourlianí 215

Pánormos Bay 215 Panteleïmon, Agios 209 Pántheon (Líndos) 196-197 Pantokrátor Mount see Mount Pantokrátor Papadiamántis. Aléxandros 109 Papadiamántis Museum (Skiáthos Town) 109 statue of 108 Papadópoulos, Colonel 45 Papáfragkas 237 Papandréou, Andréas 21, 45 Papandréou, Geórgios 44 Papanikoláou. Dr Geórgios 122 Paper Money Museum (Corfu Old Town) 77 Street-by-Street map 74 Paradise 215 Paradise (fresco) 279 Paráoka 215 Paralía Váï see Váï Beach Parasailing 348 Parastá Cave 199 Paris 54 Trojan War 56, 57, 83 Parks and gardens Achilleion Palace (Corfu) 83 El Greco Park (Irákleio) 268 Esplanade (Corfu Town) 76 Kárpathos park (Kárpathos) 202 Public Gardens (Chaniá) 253 Rodíni Park (Rhodes Town) 191 Paroikiá 226-7 Páros 11, 17, 226-9 air travel 365 beaches 348 Choosing Your Island 12 - 13map 227 Parthenon (Athens) 289, 290

Parthenon (Athens) (cont.) frieze 32 41 history 32 Venetians damage 41 Pasiphaë 275 PASOK 18, 21, 45 Passports 352 Patitíri 114 Pátmos 11, 67, 159, 162-5 Choosing Your Island 12-13 festivals 46 48 map 162 Patroklos 56 Paul. St 48, 265 Corinth 36 Kaloí Liménes 264 St Paul's Bay (Líndos) 197 sermon on Areopagos hill 289 Pausanias Guide to Greece 37, 58 Paxí see Paxós Paximádia islands 263 Paxoí see Paxós Paxós 10. 84 Choosing Your Island 12-13 Peake, Sir Charles 77 Pédi bay 179 Péfkos 117, 197 Peisistratos 31 Pelagía, Sister 212, 213 Pélekas 82 Pélla 34, 44 Peloponnese The Flavours of Greece 326 Peloponnesian War 32 Penelope 87 Pentecost (Pentikostí) 48 Penthesilea 57 Péra Kástro (Chorió) 168 Pérdika 97 Perikles 32 Acropolis (Athens) 288, 289 Athens 283 Parthenon (Athens) 290

Períssa 241 Peristeriónas (dovecotes) 213 Persephone 54 Perseus 224 Personal security 356 Petaloúdes (Páros) 229 Petaloúdes (Rhodes) 181 192 Peter, St 48 Pétra 136 144 Petrified forest (Lésvos) 145 Petrol stations 370 Pétros the Pelican 214 Phaestos 266-7 Phaestos Disc 266 Pharmacies 357 Pheidias Athena Lemnia 33 Parthenon (Athens) 60, 290 Pherekydes 222 Philip II. King of Macedon 32 Battle of Chaironeia 27 Demosthenes attacks 59 League of Corinth 33 Pélla 44 tomb of 33 Philip V, King of Macedon 35 Philip Argéntis Museum (Chíos Town) 147 Philoctetes 135 Philosophers 59 Pholegandros see Folégandros Phonecards 360 Phonograph Museum (Lefkáda Town) 85 Photography 355 Phylakopi see Ancient Phylakopi Picasso, Pablo 138, 208, 211. 291 Picnics 325 Piraeus port map 367 telephone numbers 367

Píso Livádi 229 Pláka (Athens) 287 Pláka (Floúnta) 278 Pláka (Mílos) 236-7 Pláka (Náxos) 230 Plakiás 19 260 Plakotós 234 Plataiaí Battle of (479 BC) 31 Plátanos (Kálymnos) 169 Plátanos (Léros) 167 Plateía Dimarcheíou (Corfu Town) 78 Plato 32 Academy 33, 38, 59 Pláton, Nikólaos 281 Platýs Gialós (Lipsí) 166 Platýs Gialós (Mýkonos) 215 Platýs Gialós (Sífnos) 225 Plomári 137. 140 Poetrv 58 Poison treatment centre (Athens) 357 Police 356, 357 Polióchni 135 Pólis Bav 86 Polítis, Charles 291 Polydoros Laocoön 186 Polykrates Delos 218 Heraion 156 Pythagóreio 155 Sámos 154 Polyrínia 250 Polyvotis 174 Póntamos 198 Pontikonísi 79 Póros 10, 100 Choosing Your Island 12 - 13Poros, King of India 35 Póros Town 93, 100 Portianoú 135 Porto Elounda Resort 347 Pórto Longós 84 Poseidon 54 Acropolis (Athens) 288 Nísyros 174

Poseidon (cont.) and Odvsseus 87 Paxos 84 Pontikonísi 79 Sanctuary of Poseidon and Amphitrite (Tínos) 213 statue of 123 Poseidonía 222-3 Postal services 361 Poste restante 361 Potamiá 130 Póthia 166 Potterv see Ceramics Poulákis Theódoros 179 Poúnta 229 Pouriá 116 Prehistoric Greece 28-9 Préveli, Abbot 260 Préveli (Crete) 245, 260, 263 Préveli Monastery see Moní Préveli Priam, King of Trov 56, 57 Próchoros 163 Pródromos 228 Profítis Ilías (festival) 48 Profítis Ilías (Ydra) 101 Prokópi 118. 123 Prometheus 54 Protomagiá 47 Psará 153 Psarotavérna (taverna) 323 Psáthi 234 Psérimos 169 Psilí Ammos 163 Psiloreítis see Mount Idi Psistariá (taverna) 323 Psyrrí 286 Ptolemy II, Pharaoh 133 Public holidays 50 Pure Crete 247 Pylos 56 Pyrgí 148 Pýrgos 213 Pyropolitís statue of 84 Pyrros, King of Epirus 34 Pythagoras 155

Pythagóras statue (Ikaris) 155 Pythagóreio 21, **155**

Q Quirini family 174

R

RAC 371 Rachídi 233 Radio 360 Rail Europe (InterRail) 371 Railways 371 Rainfall 51 Ramblers Holidavs 347 Raphael 59 Religion 18, 355 deities and mysteries of Samothráki 133 gods, goddesses and heroes 54-5 Rembrandt 213, 291 Réni Koskinoú 195 Residents' permits 352 Restaurants 322-41 Argo-Saronic Islands 331-2 Athens 340-41 cafés and bars 323 children in 325 Classic Greek menu 328-9 Crete 338-40 Cvclades 336-8 Dodecanese 334-6 dress code 325 The Flavours of Greece 326-7 How to pay 324 Ionian Islands 330-31 Northeast Aegean Islands 333-4 reservations 324 service and tipping 325 smoking 325 Sporades and Evvoia 332 tavernas 322-3 tipping 355 types of 322 vegetarian food 325

Restaurants (cont.) wheelchair access 325 wine 324 Restored settlements and buildings. accommodation in 299 Réthimno see Réthymno Réthymno 245, 248, 258-9 Réthymno Festival 48 Réthymnon see Réthymno Retsina 327 Rhea 262 Rhodes 11, 67, 160, 180-95 air travel 365 Choosing Your Island 12-13 Colossus of Rhodes 35, 190 Eastern Rhodes 194-5 festivals 48 Knights of St John 188-9 Líndos 196-7 map 180-81 Palace of the Grand Masters 186_7 Rhodes New Town 190-91 siege of (1522) 189 Street of the Knights 188-9 Street-by-Street map: Rhodes Old Town 182-3 Venetian and Ottoman Greece 40-41 vernacular architecture 23 Western Rhodes 192-3 Rhodes New Town 181, 190-91 map 191 Rhodes Old Town 182-7 Palace of the Grand Masters (Rhodes) 186-7 Street of the Knights 188-9 Street-by-Street map 182-3 Rhoikos 156 Rína 169 Road assistance 357 Road signs 294, 370 Road travel 370-71

Ródhos *see* Rhodes Rodíni Park (Rhodes Town) 191 Ródos *see* Rhodes Roman Greece 35, **36–7** Kos Town **171** Roxane 35 Rubens, Peter Paul 213 Rudolph, Archduke 83 Rules of the road 370 Rural tourism 300

S

Safety 356 snorkelling 25 Sailing holidays 349 St Paul's Bay 197 Salamína 96 Choosing Your Island 12-13 Salamína Town 96 Salamis see Salamína Salamis Battle of (480 BC) 93, 96 Salvation of Souls on the Ladder to Heaven (mural) 153 Samariá Gorge 11, 66, 254-5 wildlife 246 Samariá Village 255 Samariás see Samariá Gorge Sámi 69, 89 Sámos 11. 154-7 Choosing Your Island 12-13 map 154 Samothrace see Samothráki Samothráki 11. 132-3 Choosing Your Island 12-13 Sanctuary of the Great Gods (Samothráki) 60, 132-3 Sanctuary of Poseidon and Amphitrite (Tínos) 213 Santoríni 11, 19, 29, 238-43 air travel 365

Santoríni (cont.) Choosing Your Island 12 - 13geology 239 map 238 Sanudo, Marco 230, 235 Sappho 31, 58, 145 Lésvos 136 Sarakíniko 237 Sardeli 166 Sariá 203 Saronic Islands see Argo-Saronic Islands SATH (Society for the Advancement of Travel for the Handicapped) 301 353 Scènes de Massacres de Scio (Delacroix) 42, 147 Schinoússa 233 Schliemann, Heinrich 42 Scuba diving 349 Sea urchin stings 357 Seafood and fish 327 Seals monk 115 Seasons 46-50 Self-catering apartments and villas 300 Sérifos 11, 224-5 Choosing Your Island 12 - 13Seriphos see Sérifos Seven Wonders of the Ancient World 34, 190 Sèvres, Treaty of (1920) 43 Sfakiá 248, 259 Sherpa Expeditions 347 Shopping 342-3 food and drink 342 markets 342 opening hours 342, 354 VAT and tax free shopping 342 What to Buy in Greece 343 Siána 180, 193 Sidári 72. 81 Sideróportes (Samariá Gorge) 255

Siestas 354 Sífnos 225 archontiká (town houses) 22 Choosing Your Island 12 - 13Sígri 136. 145 Síkinos 11 234-5 Choosing Your Island 12 - 13Síkinos Town 234 Silenus 289 Siligknákis Abbot 281 Sími see Sými Simítis Kóstas 45 Simonídeia Festival (Kea) 48 Simonides 48 Simply Crete 347 Simpson's Greece 347 Singapore Airlines 365 Siphnos see Sífnos Síros see Sýros Sísi 277 Siteía 249. 280 wildlife 247 Sitía see Siteía Size chart 342 Skála 162 Skála Eresoú 136, 145 Skála Kameírou 180, 193 Skála Potamiás 130 Skalochóri 144 Skhinoússa see Schinoússa Skiáthos 10. 108-9 air travel 365 Choosing Your Island 12-13 map 108 Skiáthos Town 108-9 Skinoússa see Schinoússa Skíros see Skýros Skópelos 10, 66, 112-13 Choosing Your Island 12 - 13map 112 Skópelos Town 106, 112 Skordílis 224, 225, 234

Skoulás, Manólis 263 Skoulás Vasíleios 263 Skrivánou Léna Léna's House (Mýkonos Town) 214, 215 Skýros 10. 116–17 air travel 365 Choosing Your Island 12-13 festivals 46 goat dance 117 map 117 Skýros Town 107. 116 Slavs 38 Sleeping Girl (Chalepás) 44 Smith, Sir Sidney 191 Smoking 325 Smvrna 43 Snacks 324 Snorkelling 24, 349 safety 25 Sóchos, Antónios 213 Socrates 32, 59 trial and execution 33 Solomós, Dionýsios 81 Solomós Museum (Zákvnthos) 90 Solon 30 Sophocles 32, 58, 59 Sossipater, St 79 Sotíras 131 Soúda 260 Soúgia 251 Soúvia see Soúgia Sparta 32 Spas 346 Specialist holidays 344-7 Speed limits 370 Spétsai see Spétses Spétses 101 Choosing Your Island 12 - 13Spétses, Battle of (1822) 49 Spétses Town 101 Spinalónga 278 Sponge-fishing 169 Sporades and Evvoia 10, 105-23

Sporades and Evvoia (cont.) Alónnisos 114 beaches 348 Choosing Your Island 12-13 climate 51 Evvoia 118-23 hotels 306-7 map 106-7 marine wildlife 115 restaurants 332 Skiáthos 108-9 Skópelos 112-13 Skýros 116-17 Sporades Marine Park 115 Sporádhes see Sporades and Evvoia Sports 346, 347, 348-9 Spring in Greece 46-7 Spyrídon, St 50 tomb of 74 76 STA Travel 353 Stamatópoulos, Efstrátios see Myrivílis, Strátis Star Clippers 347 Stathátos. Otto and Athiná 291 Stathátou, Eléni 286 Stavrós (Ithaca) 70, 86 Stavrós (Tínos) 213 Stefanopoulos, Kostis 45 Stéfanos crater 176 Stégna 194 Stení 106, 119, 122 Steni Vála 114 Steniés 208 Stings, marine creatures 357 Street of the Knights (Rhodes) 188-9 Students 353 Stymfalían birds 55 Stýra 121 Styx, River 83 Suleiman the Magnificent, Sultan 97, 191 Ancient Ialyssós 192 conquest of Rhodes

Suleiman the Magnificent. Sultan (cont.) 159 183 Mosque of Suleiman the Magnificent (Rhodes Old Town) 185 Sulla 36 Summer in Greece 48-9 Sunbathing 356 topless 348, 355 Sunsail 349 Sunshine 51 Super Paradise 215 Susa 35 Swan Hellenic Cruises 347 Swimming 348 children's safety 353 safety 357 Sykamiá 222 Svkaminiá 137. 141 Sými 11, 159, 178-9 Choosing Your Island 12 - 13map 178 Sými Museum (Sými Town) 178 Sými Town 161. 178 Sýnaxis tis Theotókou 50 Svra see Sýros Sýros 220-23 Choosing Your Island 12 - 13map 220

Т

Taliadoúros, Mastrodiákis 179 Tavernas **322–3** Taxes, VAT 342 Taxi boats 369 Taxis 371 Athens 294, 295 tipping 355 Telemachos 87 Télendos 169 Telephones **360**, 361 Television 360 Télos see Tílos Thásos Town 128-9

Temperatures 51 Temples Acropolis (Athens) 60 Acropolis (Rhodes) 60 architecture 60-61 Sanctuary of the Great Gods (Samothráki) 60 Temple of Aphaia (Aígina) 60, 66, 96, 98-9 Temple of Apollo (Aígina Town) 97 Temple of Apollo (Delos) 60 Temple of Artemis (Corfu) 70 Temple of Athena (Górtvs) 265 Temple of Athena Nike (Athens) 288 Temple of Athena Polias and Zeus Poliefs (Ancient Ialvssós) 192 Temple of Athena Poliouchos (Ancient Thásos) 129 Temple of Dionysos (Ancient Thásos) 129 Temple of Hera (Olympia) 31 Temple of Hera (Sámos) 60 Temple of Lindian Athena (Líndos) 60 Temple of Poseidon (Kalavría) 100 Temple of Pythian Apollo (Górtys) 265 Tennis 346. 347 Ténos see Tínos Tenrag Yacht Charters 349 Tériade 138 Tériade Museum (Mytilíni) 138 Thásos 11, 128-31 Ancient Thásos 128-9 Choosing Your Island 12 - 13map 128

Thássos see Thásos Theatre 59 Theft 356 Themistokles 96 Theodora, St 74, 78 Theodoros 156 Theodosius I. Emperor 37 Theofánia (Epiphany) 50 Theófilos Chatzimichaïl 137 Alexander the Great 27 Assumption of the Virgin 125 Theófilos Museum (Mytilíni) 138 Theoktísti, St 227 Theológos 131 Theophrastos 145 Thérma (Ikaría) 153 Thermá (Samothráki) 133 Thérma Lefkádas 153 Thérmes Kalithéas 195 Thermiá see Kýthnos Thermopylae, Battle of (480 BC) 31 Theseus Greek myths 54 and the Minotaur 275 Náxos 230 Skýros 116 Thessaloníki 38 Thetis 83 Thíra see Ancient Thíra; Santoríni Thirasía 241 Tholária 233 Thomas Cook Holidays 349 Three Standing Figures (Moore) 211 3D Golf 347 Thrónos Tour of the Amári Valley 261 Thucydides 58 Tigkáki 172 Tílos 11. 177 Choosing Your Island 12 - 13

Tílos (cont.) festivals 48 Time zones 354 Tínos 212-13 Choosing Your Island 12-13 map 212 peristeiónas (dove-cotes) 213 Tínos Town 48 212 Tipping 355 in restaurants 325 Tirvns 29 Titus St 265 Tómpros, Michális 208 Immortal Poetry 116 Unknown Sailor 208 Ton Taxiarchón Michail kai Gavriíl 49 Topless sunbathing 348. 355 Toploú Monastery see Moní Toploú Tourism For All 301 Tourist information 354 Tourist offices 353 Tourist police 356, 357 Tours by car Amári Vallev 261 Tragaía Valley 231 Trains 371 Transfiguration of Christ 49 Trápeza Cave 277 Travel 362-71 air 362-5 Argo-Saronic Islands 95 buses 371 cars 294 coaches 371 Crete 248 Cyclades 206 Dodecanese 161 getting around Athens 292-5 Ionian Islands 71 Northeast Aegean Islands 127 road 370-71

Travel (cont.) sea 366-9 Sporades and Evvoia 107 taxis 294, 295, 371 trains 371 Travel à la Carte 347 Travel agencies Athens 365 Travelex 358 Travellers' cheques 358 in restaurants 324 The Travelling Naturalist 347 Travelsphere 347 Treís Mpoúkes 117 Trekking 345, 347 Trekking Hellas 347 Triandáros 205 Tripolitsá 42 Trís Ekklisiés 228 Trojan Horse 57 Trojan War 54. 56-7 Trollevbuses Athens 293, 295 Trov 29 Trypití 237 Tsampíka 195 Tsaroúchis. Giánnis 44 Tshchumi, Bernard 290 Tsiliví 91 Turtles, loggerhead 91 Twentieth-century Greece 44-5 Týlissos 269 Tzanáki 174 Tzermiádo 277 Tziá see Kéa

U

Ulysses Tours Inc. 349 Unicorn Trails 347 United Kingdom Greek Tourist Office 353 Olympic Airways office 365 United Kingdom Embassy 355 United States of America Embassy 355 Greek Tourist Office 353 United States of America (cont.) Olympic Airways office 365 *Unknown Sailor* (Tómbros) 208

V

Vagiá 163 Vágis, Polýgnotos 130 Vágis Museum (Potamiá) 130 Váï Beach 281 Valtíza see Baltíza Válvis Dimítrios 230 Vamvakáris Márkos 221 Vamvakáris Museum (Ermoúpoli) 221 Van Dyck, Sir Anthony 291 Vapória 221 Vári 223 Varsamiá 210 Vases and vase painting 62-3 Vasilikí 85 VAT 342 Vathás, Thomás 163 Vathý (Astypálaia) 174 Vathý (Ithaca) 86 Vathý (Sámos) 154 Vathý (Sífnos) 225 Vátos 72, 82 Vatoússa 144 Vávvloi 149 Vegetarian food in restaurants 325 Venetian Greece 38, 40-41 Venizélos, Elefthérios 21, 43, 253, 263 Athens airport 365 Crete 245 statue of 269 tomb of 251 Venus de Milo 236, 237 Verdi, Giuseppe 221 Vernacular architecture 22-3 Véssa 148 Viamare Travel Ltd 369

Victor Emmanuel III. King of Italy 186 Víøla 235 Vignoli, Admiral Vignolo de 187 188 Vilaragut. Diomede de 188 Village rooms accommodation in 299 Villaret. Foulkes de 187. 188 Villas, self-catering 300 Villeneuve, Grand Master del 187 Villiers de l'Isle Adam. Grand Master 189 Villon, Jacques 138 Virgil Aeneid 56 Virgin Mary, festivals 47, 49.50 Visa (credit cards) 358 Visas 352 Vitális, Geórgios 213, 221 Vitromatis Hotel 347 Vizári Tour of the Amári Valley 261 Vlachérna 69, 79 Volcanoes Nísvros 176 Santoríni 239 Volissós 152 Vóreies Sporádes see Sporades and Evvoia Voúdia 237 Voúlgaris, Ioánnis 213 Vourkári 223 Vourliótes 157 Voyages of Discovery 347 Vréllas 101 Vrontádo 221 Vroukoúnda 203 Vrvókastro 224

W

Walking **345**, 347 in Athens 294 War of Independence 27, 42-3, 93 massacre at Chíos (1822) 147. 151 Water drinking 357 Water-skiing 348 Watersports 348-9 Waymark Holidays 347 Weather 51 when to visit Greece 352 Weaver fish stings 357 Wheelchair access see Disabled travellers "White Terror" 44 Whitsun 48 Wildlife Alykés Saltpans 172 Aquarium (Rhodes New Town) 190 flora and fauna of Crete 246-7 Korisíon Lagoon 82 kri-kri (Cretan wild goat) 254 loggerhead turtles 91 marine life 24-5 marine wildlife in the Sporades 115 nature holidays 344-5, 347 Sporades Marine Park 115 Wildlife Travel 247 Wilhelm II. Kaiser Achilleion Palace (Corfu) 83 Kaiser's Throne (Corfu) 82 Windmills 23 Windsurfing 348 Wine 327 in restaurants 324 Winter in Greece 50 Women travellers 353 World War I 39, 42 World War II 44 Alimiá 199 Ancient Ialvssós 192 Ano Méros 261

Anógeia 262

World War II (cont.) battle of Crete (1941) **251** Moní Préveli (Crete) 260 Moní Toploú (Crete) 281 Treaty of the Dodecanese **179** Writers **58–9** in Corfu **81** Writing holidays 344

Х

Xálki *see* Chálki Xaniá *see* Chaniá Xerxes, King of Persia 96, 123 Xíos *see* Chíos Xirókampos 167 Xylokeratídi 233 Xylóskalo (Samariá Gorge) 254 Xyloúris, Níkos 263

Y

Ydra 10, **100** Choosing Your Island 12–13 festivals 46 Ydra Town **100–101** Youth hostels **300**, 301 Ypapantí 50 Ypsosis tou Timíou Stavroú 49

Ζ

Zacharoplasteio 323 Zákinthos see Zákynthos Zákros **281** wildlife 247 Zákynthos 10, **90–91** Choosing Your Island 12–13 map 90 Zákynthos Town **90** Zante see Zákynthos Zarós 265 Zarós Gorge 265 Zeus burial place 276 Cretan caves and the myth of Zeus **262** Diktian Cave 277 Greek myths 54, 55 Heraion 156 Trojan War 56 Zeus Charter and Yacht Brokers 349 Ziá 172 Ziller, Ernst 220 Zo, dóchos Pigí 210

Acknowledgments

Dorling Kindersley would like to thank the following people whose contributions and assistance have made the preparation of this book possible.

Main Contributor

Marc Dubin is an American expatriate who divides his time between London and Sámos. Since 1978 he has travelled in every province of Greece. He has written or contributed to numerous guides to Greece, covering such diverse topics as trekking and contemporary Greek music.

Stephanie Ferguson, a freelance journalist and travel writer, has hopped around almost 50 Greek islands. She became bewitched by Greece after a holiday 20 years ago and since then has contributed to eight guide books and written travel features on Greece for several national publications.

Mike Gerrard is a travel writer and broadcaster who has written several guides to various parts of Greece, which he has been visiting annually since 1964.

Andy Harris is a travel and food journalist based in Athens. He is the author of *A Taste of the Aegean.*

Tanya Tsikas is a Canadian writer and travel guide editor. Married to a Greek, she has spent time in Crete and currently lives in Oxford.

Deputy Editorial Director Douglas Amrine

Deputy Art Director Gillian Allan

Managing Editor Georgina Matthews

Managing Art Editor Annette Jacobs

Additional Illustrations

Richard Bonson, Louise Boulton, Gary Cross, Kevin Goold, Roger Hutchins, Claire Littlejohn.

Design and Editorial Assistance

Sonal Bhatt, Hilary Bird, Elspeth Collier, Michelle Crane, Michele Crawford, Catherine Day, Jim Evoy, Robin Gauldie, Emily Green, Emily Hatchwell, Leanne Hogbin, Kim Inglis, Lorien Kite, Esther Labi, Felicity Laughton, Andreas Michael, Ella Milroy, Lisa Minsky, Robert Mitchell, Adam Moore, Jennifer Mussett, Tamsin Pender, Eva Petrou, Marianne Petrou, Pollyanna Poulter, Jake Reimann, Ellen Root, Simon Ryder, Collette Sadler, Rita Selvaggio, Ellie Smith, Claire Stewart, Claire Tennant-Scull, Amanda Tomeh, Dora Whitaker, Andy Wilkinson.

Dorling Kindersley would also like to thank the following for their assistance: The Greek Wine Bureau, Odysea.

Additional Research

Anna Antoniou, Garifalia Boussiopoulou, Anastasia Caramanis, Michele Crawford, Magda Dimouti, Shirley Durant, Panos Gotsi, Zoi Groummouti, Peter Millett, Tasos Schizas, Garifalia Tsiola, Veronica Wood.

Artwork Reference

Ideal Photo S.A., The Image Bank, Melissa Publishing House, Tony Stone Worldwide.

Additional Photography

Jane Burton, Frank Greenaway, Derek Hall, Nigel Hicks, Dave King, Neil Lucas, National History Museum, Ian O'Leary, Stephen Oliver, Roger Philips, Kim Sayer, Clive Steeter, Harry Taylor, Kim Taylor, Mathew Ward, Jerry Young.

Photography Permissions

Dorling Kindersley would like to thank the following for their assistance and kind permission to photograph at their establishments:

Nelly Dimoglou Folk Dance Theatre, Rhodes; Museum of Greek Folk Art, Athens; Karpathos Museum; Markos Vamvakaris Museum, Syros; Kymi Folk Museum, Evvoia; Stavros Kois's House, Syros. Also all other cathedrals, churches, museums, hotels, restaurants, shops, galleries, and sights too numerous to thank individually.

Picture Credits

t = top; tl = top left; tlc = top left centre; tc = top centre; trc = top right centre; tr = top right; cla = centre left above; ca = centre above; cra = centre right above; cl = centre left; c = centre; cr = centre right; clb = centre right below; cb = centre below; crb = centre right below; bl = bottom left; b = bottom; bc = bottom centre; bcl = bottom centre left; br = bottom right; d = detail.

Works of art have been reproduced with the permission of the following copyright holders: © ADAGP, Paris and DACS, London 1997 *The Kiss* Constantin Brancusi 211br. The work of art *Three Standing Figures*, Henry Moore (1947) 211bl is reproduced by permission of the Henry Moore Foundation.

The publisher would like to thank the following individuals, companies and picture libraries for permission to reproduce their photographs:

AISA ARCHIVO ICONGRAFICO, Barcelona: Museo Archeologique, Bari 59tr: Museo Archeologique, Florence 56tl: AKG. London: 190b. 324t: Antiquario Palatino 55bl: British Museum 289b: Erich Lessing Akademie der Bildenden Künste. Vienna 56c: Musée du Louvre 55tl: Naples Archaeological Museum 145b: National Archeological Museum, Athens 28–9(d), 29t: Staatliche Kunstsammlungen. Albertinum, Dresden 33crb, Liebighaus, Frankfurt/Main 35c: Staatliche Antikensammlungen und Glyptotek. München 54b: Mykonos Museum 57t: alamy images: Jan Baks 10tc: Peter Horree 327tl; Imagebroker / Egmont Strigl 10br; IML Image Group Ltd 10cl, 11br: naglestock.com 11cr: Robert Harding World Imagery 327c; Terry Harris just greece photo library 12bl: ANCIENT ART AND ARCHITECTURE: 31ca, 32t, 36t, 36ca, 37cl, 39t, 58cb, 58b(d), 99b; ANTIKENMUSEUM BASEL UND SAMMLUNG LUDWIG: 62-3; APERION: John HIOS 47c: Argyropoulos Photo Press: 47t. 49cr, 50t, 50cb; Athens International Airport: 362cr/b, 363cr, 364: Athens Urban TRANSPORT ORGANIZATION (OASA): 292cla. 293c.

BENAKI MUSEUM: 27b, 38ca, 41t, 41c, 43ca, 291b; PAUL BERNARD: 35t; BIBLIOTHEQUE NATIONAL, Paris: Caoursin folio 175 4c(d), 40-41(d), Caoursin folio 33 189bl, Caoursin folio 79 189br: BODLEIAN LIBRARY, Oxford: MS Canon Misc 378 170v 36cb: BRIDGEMAN ART LIBRARY, LONDON: Birmingham City Museums and Art Galleries Pheidias Completing the Parthenon Frieze, Sir Lawrence Alma-Tadema 60t: Bibliothèque Nationale. Paris The Author Guillaume Caoursin, Vice Chancellor of the Order of St John of Jerusalem Dedicating his Book to Pierre d'Aubusson. Grand Master of the Order of St John of Jerusalem who is Seated Surrounded by High Dignitaries of the Order (1483), illustrated by the Master of Cardinal of Bourbon Lat 6067 f 3v 26(d): British Museum, London Cup, Tondo,

with Scene of Huntsmen Returning Home 31cb, Greek Vase Showing Diver About to Enter the Sea in Search of Sponges (c.500 BC) 169br: Fitzwilliam Museum. University of Cambridge Figurine of Demosthenes Enoch Wood of Burslem (c 1790) (lead glazed earthenware) 59th Attic Red-figured Pelike: Pigs. Swineherd and Odysseus. Pig Painter (470-60BC) 87bl: Freud Museum, London Figure of Artemis from Myrina, Greek, Hellenistic Period (2nd century BC) 218tl: Giraudon/Louvre Paris Alexander the Great. Portrait Head (3rd century BC) Greek (marble) 34tr: House of Masks. Delos Mosaic of Dionysus riding a Leopard (c.AD 180) 37t: Kunsthistorisches Museum, Vienna Elizabeth of Bavaria. Wife of Emperor Franz Joseph I of Austria, Franz Xavier Winterhalter 83c(d): Lauros-Giraudon/Louvre Paris Rhodes Winged Victory of Samothrace (early 2nd century BC) 132c; Louvre, Paris Double Bust of Aristophanes and Sophocles (15th century) 58t: National Archaeological Museum, Athens Bronze Satue of Poseidon (c 460-450 BC) photo Bernard Cox 54c: Private Collection Two-tiered Icon of the Virgin and Child and Two Saints. Cretan School (15th century) 40cl: Victoria and Albert Museum, London Corfu, Edward Lear 81b; © The BRITISH Museum: 28clb, 29cb, 30tl, 32cb, 33clb, 55tr(d), 55br, 57c(d), 62tl, 63tl, 63tr, 139cra.

CAMERA PRESS, London: ANAG 45tl, 45bl; Christopher Simon Sykes 77t; Wim Swaan 219t; BRUCE COLEMAN LTD.: Philip van de Berg 247cl; Luiz Claudio Marigo 91t; Natalio Feneck 115ca; Gordon Langsbury 247bl; Andrew J Purcell 24ca; Kim Taylor 115bl; World Wildlife Fund for Nature 115t; Konrad Wothe 247br; CORBIS: John Heseltine 326cl; Gail Mooney 11tl.

C M DIXON PHOTO RESOURCES: 29ca; Glyptotek, Munich 34tr; Marc Dubin: 22t, 23bla, 23bra, 48tl, 174t, 199t, 199b, 223b, 233c, 235b, 252b.

ECOLE FRANÇAISE D'ATHÈNES: 218tr; ECOLE NATIONALE SUPERIEURE DES BEAUX ARTS, Paris: *Delphes Restauration du Sanctuaire Envoi*, Tournaire (1894) 32–3; EKDOTIKI ATHINON: 3, 28crb, 164b, 187b(d), 188bl(d); ELIA: 109b; JANICE ENGLISH: 192t, 193t, 193b, 194c, 194b; ET ARCHIVE: National Archaeology Museum, Naples 34ca; EUROPEAN COMMISSION: 359; Mary Evans Picture Library: 87cr, 87bc, 87br, 133b, 156b.

FERENS ART GALLERY: Hull City Museums and Art Galleries and Archives Electra at the Tomb of Agamennon (1869). Lord Frederick Leighton 57h GIRAUDON, Paris: Chateau Ecouen Retour d'Ulysse Ecole Siennoise 87cl: Louvre Paris 62c. Scène de Massacres de Scio. Eugene Delacroix 42ca(d), 147b(d); Musée Nationale Gustave Moreau Hesiode et Les Muses, Gustave Moreau 58ca: Musée d'Art Catalan, Barcelona 289cb; Nicholas P GOLIANDRIS FOUNDATION MUSEUM OF CYCLADIC AND ANCIENT GREEK ART 2111 211tc, 211tr, 211cl, 211cr, 284b, 291t; RONALD GRANT ARCHIVE: Zorba the Greek. 20th Century Fox 276b.

GREEK NATIONAL TOURISM ORGANIZATION: 354tl.

ROBERT HARDING PICTURE LIBRARY: David Beatty 46br; Tony Gervis 46ca, 46bl; Adam Woolfitt 48c; Helio Photo: 98ca; Hellenic Post Service: 45cla, 360tl, 361tl; Hellenic War Museum, Athens: 251t; Historical Museum of Crete, Irákleio: *Landscape of the Gods-Trodden Mount Sinai*, El Greco 269tr; michael holford: British Museum 34cb, 54t; Hulton Getty Collection: 43cb(d); Central Press Photo 44clb(d).

IDEAL PHOTO SA: T Dassios 301c; A Pappas 235t; C Vergas 47clb, 47br, 48tr, 83b, 117b, 161t; IMAGES COLOUR LIBRARY: 94t, 270bl; IMPACT PHOTOS: Jeremy Nicholl 344b; Caroline Penn 47bl.

CAROL KANE: 198br; GULIA KLIMI: 49t; KOSTOS KONTOS: 28cr, 44cra, 44cla, 47crb, 50ca, 163b, 164c, 188br, 293b, 357t, 349c.

FRANK LANE PICTURES: Eric and David Hoskings 246bl; Ilias Lalaounis: 343cla.

MAGNUM PHOTOS LTD.: Constantine Manos 46t; MANSELL COLLECTION: 54–5.

NATIONAL GALLERY OF VICTORIA, Melbourne: Greek by the Inscriptions Painter Challidian Felton Bequest (1956) 56b; NATIONAL HISTORICAL MUSEUM: 40t, 42t, 42–3(d), 43t, 44b; NATURAL IMAGE: Bob Gibbons 247tl; Peter Wilson 254tl; NATURE PHOTOGRAPHERS: Brinsley Burbridge 247tr; Robin Bush 247cr; Michael J Hammett 24tr; Paul Sterry 115br, 247tc; ANTONIS NICOLOPOULOS: 348c, 349b.

OLYMPIC AIRWAYS: 362t; ORONOZ ARCHIVO FOTOGRAFICO: Biblioteca National Madrid *Invasions Bulgares Historia Matriksiscronica FIIIV* 38cb(d); Charlottenberg, Berlin 56tr; El Escorial, Madrid *Battle of Lepanto*, Cambiaso Luca 40cr(d); Museo Julia 55c(d); Musée du Louvre 62b; Museo Vaticano 59b, 63bl; OXFORD SCIENTIFIC FILMS: Paul Kay 25tr.

Romylos Parisis: City of Athens Museum 42cb; Pictor International: 48b; Pictures: 46crb, 348br; Planet Earth Pictures: Wendy Dennis 246c; Jim Greenfield 25cb; Ken Lucas 115cb; Marty Snyderman 25tl; Private Collection: 281c; Popperfoto: 44crb, 45cra, 45br.

REX FEATURES: Sipa Press/C Brown 45tr.

Scala, Florence: Gallerie degli Uffizi 30cb; Museo Archeologico, Firenze 31t; Museo Mandralisca Cefalu 32ca; Museo Nationale Tarquinia 63br; Museo de Villa Giulia 30–31, 62tr; Spectrum Colour Library: 254tl; Maria Stefossi: 20bl.

TAP (SERVICE ARCHAEOLOGICAL RECEIPTS FUND) HELLENIC REPUBLIC MINISTRY OF CULTURE: 1st Epharat of Antiquities 44cb, 60br, 288cb, 288b, 289t, 289ca; Acropolis Museum 290tl, 290tr; Andros Archaeological Museum 208cl: Agios Nikolaos Archaeological Museum 278c; 2nd Epharat of Antiquities 66bl, 98t, 98cb, 98b, 99t, 99c; Chalkida Archaeological Museum 120c; Chania Archaeological Museum 253c; Corfu Archaeological Museum 69t, 79c; Eretreia Archaeological Museum 5t, 119b, 121c; 5th Epharat of Byzantine Antiquities 39c; 14th Epharat of Byzantine Antiquities 137t, 140t, 144b; 4th Epharat of Byzantine Antiquities 18c, 165tr, 165c, 165b, 199c; 18th Epharat of Antiquities 128t, 129t, 129b; 19th Epharat of Antiquities 132b, 133ca, 133cb; Ikia Varelizidenas 125c; Irakleio Archaeological Museum 266bl, 270t, 270ca, 270cb, 271t, 271c, 272br; 20th Epharat of Antiquities 135b; 21st Epharat of Antiquities 67t, 156t, 156c, 218b, 219ca, 219bl, 219br, 227c, 230cl, 240cb, 241c, 344ca; 22nd Epharat of Antiquities 171b, 172t, 172c, 180t, 186tl, 186tr, 186c, 186b, 187t, 187c, 196t, 196cr; 23rd Epharat of Antiquities 249t, 263c, 264c, 264b, 265 all, 266t, 266c, 266br, 267 all, 272t, 272c,

272bl. 273tl. 273tr. 273b. 274t. 274c. 274b. 275b, 221t; 24th Epharat of Antiquities 277c: Kos Archaeological Museum 172b: Milos Archaeological Museum 236t: Mykonos Archaeological Museum 214tr: National Archeological Museum, Athens 28t 30tr 241b 286c Naxos Archaeological Museum 230t: Nea Moni Archaeological Museum 67ca: Numismatic Museum of Athens 275c; Rhodes Archaeological Museum 184cb; Vathy Archaeological Museum, Samos 154cr: 2nd Epharat of Byzantine Antiquities 213c, 221t, 224t, 227b, 251c; 7th Epharat of Byzantine Antiquities 109t: 6th Epharat of Byzantine Antiquities 89c: Thessaloniki Archaeological Museum 33t: Thira Archaeological Museum 238tl: 3rd Epharat of Byzantine Antiquities 144b, 152tl, 153c. 155b; 13th Epharat of Byzantine Antiquities 150-51 all, 261cra, 277b, 279t; Tinos Archaeological Museum 212t; 3rd Epharat of Antiquities 287b; TERIADE MUSEUM:

Dafnis and Chloe, Marc Chagall ©ADAGP, Paris and DACS, London 1997 138br; travel ink: Nigel Bowen-Morris 242–3; travel library: Faltaits Museum 116tr; yannis tsarouchis foundation: Private Collection Barber Shop in Marousi, Yannis Tsarouchis (1947) 44tr. WERNER FORMAN ARCHIVE: Thessaloniki Archaeological Musem 38t; LORRAINE WILSON: 66br; PETER WILSON: 20C, 61bl, 67b, 288ca: BRIAN WOODYATT:18b.

JACKET

Front – ALAMY IMAGES: Jon Arnold Images / Gavin Hellier main image; DK IMAGES: clb; Matthew Ward clb. Back – ALAMY IMAGES: Andre Jenny bl; DK IMAGES: Joe Cornish tl; Rupert Horrox cla, Rob Reichenfeld clb. Spine – ALAMY IMAGES: Jon Arnold Images / Gavin Hellier t; DK IMAGES: Linda Whitwam b.

All other images © Dorling Kindersley. For further information see: www.dkimages.com

SPECIAL EDITIONS OF DK TRAVEL GUIDES

DK Travel Guides can be purchased in bulk quantities at discounted prices for use in promotions or as premiums. We are also able to offer special editions and personalized jackets, corporate imprints, and excerpts from all of our books, tailored specifically to meet your own needs. To find out more, please contact: (in the United States) **SpecialSales@dk.com** (in the UK) **Sarah.Burgess@dk.com** (in Canada) DK Special Sales at **general@tourmaline.ca** (in Australia) **business.development@pearson.com.au**

Phrase Book

There is no universally accepted system for representing the modern Greek language in the Roman alphabet. The system of transliteration adopted in this guide is the one used by the Greek Government. Though not yet fully applied throughout Greece, most of the street and place names have been transliterated according to this system. For Classical names this

GUIDELINES FOR PRONUNCIATION

The accent over Greek and transliterated words indicates the stressed syllable. In this guide the accent is not written over capital letters nor over monosyllables, except for question words and the conjunction $\hat{\eta}$ (meaning "or"). In the right-hand "Pronunciation" column below, the syllable to stress is given in bold type.

On the following pages, the English is given in the In the following pages, the English is given in the left-hand column with the Greek and its transliteration in the middle column. The right-hand column provides a literal system of pronounciation and indicates the stressed syllable in bold.

THE GREEK AI PHARET

Αα	A a	arm
Ββ	V v	vote
Γγ	Gg	year (when followed
		by e and i sounds) no
		(when followed by ξ or γ)
Δδ	D d	that
Εε	E e	egg
Ζζ	Zz	Z 00
Ηŋ	Ιi	believe
Θθ	Th th	think
Iι	Ιi	believe
Кκ	K k	kid
Λλ	L1	land
Μμ	M m	man
Νv	N n	no
Ξξ	X x	ta x i
0 0	0 0	fox
Ππ	Рр	port
Ρρ	R r	room
Σσ	S s	sorry (zero when
		followed by µ)
ς	s	(used at end of word)
Ττ	Τt	tea
Υυ	Υу	believe
Φφ	Ff	fish
Χχ	Ch ch	lo ch in most cases, but
		he when followed by
		a, e or i sounds
Ψψ	Ps ps	ma p s
Ωω	0 o	fox

COMBINATIONS OF LETTERS

In Greek there are two-letter vowels that are pronounced as one sound:

Αιαι	Ai ai	egg
Ει ει	Ei ei	bel ie ve
Οι οι	Oi oi	bel ie ve
Ου ου	Ou ou	lute

There are also some two-letter consonants that are pronounced as one sound:

Μπ μπ	Mp mp	b ut, sometimes nu mb er
Ντ ντ	Nt nt	in the middle of a word desk, sometimes under
Γκ γκ	Gk gk	in the middle of a word go, sometimes bingo in
•	c	the middle of a word
Γξ γξ	nx	anxiety
Τζ τζ	Tz tz	han ds
Τσ τσ	Ts ts	it's
Γγ γγ	Gg gg	bi ng o

guide uses the k, os, on and f spelling, in keeping with the modern system of transliteration. In a few cases, such as Socrates, the more familiar Latin form has been used. Classical names do not have accents. Where a wellknown English form of a name exists, such as Athens or Corfu, this has been used. Variations in transliteration are given in the index.

In an Emergency

Help!	Βοήθεια! Voítheia	vo-e e -theea
Stop!	Σταματήστε! Stamatíste	sta-ma-te e -steh
Call a doctor!	Φωνάξτε ένα γιατρό	fo-n a k-steh e -na ya-tr o
	Fonáxte éna giatró	
Call an ambulance/	Καλέστε το	ka-le-steh to as-the-
the police/the fire	ασθενοφόρο/την	no-fo-ro/teen a-sti-
brigade!	αστυνομία/την	no-mia/teen pee-ro-
	πυροσβεστική	zve-stee-ke e
	Kaléste to	
	asthenofóro/tin	
	astynomía/tin	
	pyrosvestikí	
Where is the nearest	Πού είναι το	poo ee-ne to plee-
telephone/hospital/	πλησιέστερο	see-e-ste-ro tee-le-
pharmacy?	τήλεφωνο/νοσοκο-	pho-no/no-so-ko-
	μείο/φαρμακείο;	mee-o/far-ma-kee-o?
	Poú eínai to plisiés-	
	tero tiléfono/ nosok	0-
	meío/farmakeío?	

Communication Essentials

Yes	Nαι Nai
No	Oχι Ochi
Please	Παρακαλώ Parakaló
Thank you	Ευχαριστώ Efcharistó
You are welcome	Παρακαλώ Parakaló
OK/alright	Εντάξει Entáxei
Excuse me	Με συγχωρείτε Me synchoreíte
Hello	Γειά σας Geiá sas
Goodbye	Αντίο Antío
Good morning	Καλημέρα Kaliméra
Good night	Καληνύχτα Kalinýchta
Morning	Πρωί Proí
Afternoon	Απόγευμα Apógevma
Evening	Βράδυ Vrádi
This morning	Σήμερα το πρωί Símera to proí
Yesterday	Xθές Chthés
Today Tomorrow	Σήμερα Símera
Here	Αύριο Avrio Εδώ
There	Edő Εκεί
What?	Ekeí Tí:
Why?	Τι? Γιατί;
Where?	Giatí? Πού:
How?	Ρού? Πώς;
Wait!	Pós? Περίμενε! Perímene!
	i crimene:

neh o-chee pa-ra-ka-lo ef-cha-ree-sto pa-ra-ka-lo en_dak_zee me seen-cho-ree-teh veea sas an-de**e**-o ka-lee-me-ra ka-lee-neech-ta pro-ee a-po-yev-ma vrath-i see-me-ra to pro-ee chthes see-me-ra av-ree-o ed-o e-kee tee? ya-tee? DOO? pos?

pe-ree-me-neh

How are you?Τί κάνεις; Tí káveiç; Tí káveiç;tee ka-neesEffetheriWery well, thank youTí káveiç; Tí káveiç?po-lee ka-la, ef-cha- ree-stofree/no charge $\Delta \omega pe \dot{a} w$ DoreánHow do you do?Tí ge iotre; Pois cistre; Pós cistre; Pós kigeste?po-lee ka-la, ef-cha- ree-stoin/outMésra/Eξω Mésra/Eξωme-sa/ek-so Mésra/EξωHow do you do?Tí ge iotre; Picased to meet youpos est-te? Pós kigeste?pos est-te? pos le-ye-ste?Making a Telephone CallWhat is your name?Tí sé λέγεστε; Pós kigeste?pos ee-ne? Pois kigeste?pos o e-ne? Pois verse-ke-teh θύ λάμιος; tiefonikós thálamos?po ov rees-ke-teh pisiséteros tiefonikós thálamos?How do I get to?Πάς μπορώ vu πάω;po-so a-pe-chee? Pos bo-ro-na pa-o? πάω;I would like to place Θu ήθελα vu κάνω a long-distance cali tivu περαντικύ κο to te-the-la na k to te-the-la na k to te-the-la na k to te-the-la-ne c- τηλ εφώνημα	
Very well, thank youHow that ks you rowpos es-ste?Méso/Eξωme-sa/ek-soHow do you do?Πώς aiors; Pós eiste?pos es-ste?Mésa/ ExoMésa/ ExoPleased to meet youXaipo roôóche-ro po-leeMaking a Telephone Callwhere is the nearest Πού βρίσκεται ο τηλειφανικόςpoo vrees-ke-teh public telephone?moo vrees-ke-teh thee-se-es-terosWhat is your name?Πώς λέγεστε; Pós legeste?poo ee-ne? Pós o archer;pos oe-ne? Pós o as-pe-chee?Where is the nearest Πού βρίσκεται ο τηλειφανικόςpoo vrees-ke-teh public telephone?poo vrees-ke-teh thee-se-es-toros th public telephone?How far is it to?Πόσ απάχει; Πώς μπορώ w πώ;po-so a-pe-chee?poi vriaktai o plisiésteros tilefonikós thálamos?How do I get to?Πώς μπορώ w πώ;no e-na ce-pe-ra- n do;I would like to place Θα ήθελα va κάνω a long-distance call ένα υπεραστικόno e-na ce-pe-ra-	
Pós efste? Making a Telephone Call Pleased to meet you Xαίρω πολύ Chairo polý che-ro po-lee Chairo polý Where is the nearest Πού βρίπκεται ο Pós légeste? poo vrees-ke-teh public telephone? poo vrees-ke-teh public telephone? What is your name? Πός λέγεστε; Pós légeste? poo e-ne? mot situal? poo e-ne? Where is/arc? Πού είναι; Poú eínai? poo e-ne? Poú vrísketai o plisiésteros poi vrees-ke-teh ieleónikós thálamos? How do I get to? Πός μπορώ vu πάρ μπορώ vu πάρ μπορώ vu pos bo-ro-na pa-o? I would like to place Θα ήθελα vu κάνω a long-distance call ένα υπερυστικώ tha e-th-e-la na ka no e-na ee-pe-ra-s	
$\begin{array}{c} \text{Chairo poly} \\ \text{What is your name?} \\ \text{What is your name?} \\ \frac{1}{165} \Delta \hat{\epsilon} \gamma_5 \sigma \tau \hat{\epsilon}; \\ \text{Pois legeste?} \\ \text{Where is/arc?} \\ \text{How far is it to?} \\ \text{How far is it to?} \\ \text{How do I get to?} \\ \text{How do I get to?} \\ \text{How do I get to:} \\ \text{How do I get to?} \\ \text{How do I get to?}$	
What is your name? Hác Lérgeste; Pós légeste? pos le-ye-ste? public telepinole? $\pi \lambda [n 0 to 2 to 2 co-ste] < to 5 co-ste set of to 5 co-ste set set of to 5 co-ste set of to 5 co-ste set $	
Where is/arc? Πού είναι; poo ee-ne? $θ d \alpha \Delta q_0 c_3;$ Ia-mos? Poú eínai? Poú ería; Poú vrísketai o Poú vrísketai o plsiésteros How da I get to? Πός μπορό να pos bo-ro-na pa-o? I would like to place $\Theta \alpha$ ήθελα νι κάνω tha ee-the-la na ka a long-distance call ένα υπεραστικώ no e-na e-e-pe-ra-s no	
How far is it to? Πόσο απέχει; po-so a-pe-chee? plisiésteros Póso apéchei? tilefonikós thálamos? How do I get to? Πώς μπορώ να pos bo-ro-na pa-o? πώω; πώω;	
How do I get to? Πώς μπορώ να pos bo-ro-na pa-o? I would like to place Θα ήθελα να κάνω tha ee-the-la na ka a long-distance call ένα υπεραστικό no e-na ee-pe-ra-	
	-sti-
Do you speak Μιλάτε Αγγλικά; mee-l a -te an-glee-k a ? Tha íthela na káno éna English? Miláte Angliká? yperastikó tilefónima	
I understand Καταλαβαίνω ka-ta-la-ve-no I would like to Αα ήθελα να tha ee-the-la na ch Katalavaíno reverse the charges χρεώσω το o-so to tee-le-fo-m	
I don't understand Δεν καταλαβαίνω then ka-ta-la-ve-no Den katalavaíno παραλήπτη	
Could you speak Mtλάτε λίγο πιο mee-la-te lee-go pyo Tha ithela na slowiły? αργά παρακαλώ; ar-ga pa-ra-ka-lo? chreóso to tilefónima Miláte ligo pio argá ston paralipti	
parakaló? I msorry Mε avygopita me seen-cho-rec teh Me synchoreite I will try again later Θα ζανατηλε tha ksa-na-tee-le-f me sorry Me synchoreite I have a super-ter-a mi-so ar-go-te-ra	-fo-
Does anyone have a Egzi κανένας e-chee ka-ne-nas key? κιδίι; klee-dee? Can I leave a Mπορείτε να του bo-ree-te na too a Echei kanénas message? αφήσετε ένα fee-se-teh e-na m	
kleidi? μήνυμα; nee-ma? Useful Words afisete éna mínyma?	
big Μεγάλο me-ga-lo Could you speak up Μιλάτε δυνατότερα, mee-la-teh dee-na-	
small Μικρό mi-kro Miláte dynatótera,	
hot Ζεστό zes-to Local call Τσπικό τηλεφώνημα to-pi-ko tee-le-fo-) -
Zestó cold Κρύο kree-o Hold on Περιμένετε pe-ri-me-ne-teh	
Krýo Periménete good Καλό ka-lo OTE telephone office O OTE / To o O-TE / To tee-le-	e-fo-
κaló τηλεφωνείο nee-o bad Κακό Ο ΟΤΕ / Το Γ	
Kakó tilefoneio enough Αρκετά ar-ke-ta Phone box/kiosk Ο τηλεφωνικός o tee-le-fo-ni-kos t	th a -
Arketá θάλαμος la-mos well Καλά ka-la O tilefonikós	
Kalá thálamos open Ανοιχτά a-neech-t a Phone card Η τηλεκάρτα ee tee-le-k a r-ta	
Anoichtá I tilekárta closed Κλειστά klee-st a	
Kleistá left Αριστερά a-ree-ste-r a Shopping	
Aristerá How much does this Πόσο κάνει; po-so ka-nee? right Δεξιά dek-see-a cost? Póso kánei?	
Dexiá I would like Aα ήθελα tha ee-the-la straight on Ευθεία ef-thee-a Tha íthela	
Eftheía Do you have? Εχετε; e-che-teh	
Anámesa / Metaxý see I am just looking Απλώς κοιτάω a-plos kee-ta-o on the corner of Στη γωνία του stee go-nee-a too Aplós koitáo	
Sti gonía tou Do you take credit Δέχεστε πιστωτικές the-ches-teh pee-s cards/travellers' near Κοντά kon-da tee-kes kar-tes/	-sto-
far Μακριά ma-kree- a cheques? cheques, travellers' cheques	es?
up Επάνω e-p a -no kártes/travellers'	
down Kάτω ka-to what time do you Ποτέ ανοίγετε/ po-teh a-nee-ye-te	eh/
early Νωρίς no-rees Póte anoigete/	
late $A \rho \gamma \dot{\alpha}$ ar-ga Can you ship this $M \pi o \rho \epsilon \tau e$ -teh na to	¥0
Argá ονεrseas? στείλετε στο stee-le-teh sto e-x entrance Η είσοδος ee ee-so-thos εξοτερικό; te-ree ko?	AO-
I eísodos Mporeite na to exit Η έξοδος ece-kso-dos stellete sto	
I éxodos exoterikó? toilet Οι τουαλέτες/WC ee-too-a-le-tes This one Αυτό εδώ af-to e-do	
Oi totalétes / WC Afró edó occupied/engaged Κατειλημμένη ka-tee-lee-me-nee Exείνο e-kee-no Kateiliméni Ekeino	

PHRASE BOOK

expensive	Ακριβό	a-kree-vo	art gallery	Η γκαλερί	ee ga-le-re e
cheap	Akrivó Φθηνό	fthee-no	beach	I gkalerí Η παραλία	ee pa-ra-le e -a
size	Fthinó Το μέγεθος	to me-ge-thos	Byzantine	Ι paralía βυζαντινός	vee-zan-dee-nos
white	To mégethos	lef-k o	castle	vyzantinós Το κάστρο	to k a -stro
	Λευκό Lefkó		cathedral	Το kástro Η μητρόπολη	ee mee-tr o -po-lee
black	Μαύρο Mávro	m a v-ro		I mitrópoli	
red	Κόκκινο Kókkino	k o -kee-no	cave	Το σπήλαιο Το spílaio	to spe e -le-o
yellow	Κίτρινο Kítrino	ke e -tree-no	church	Η εκκλησία I ekklisía	ee e-klee-se e -a
green	Πράσινο Prásino	pra-see-no	folk art	λαϊκή τέχνη laïkí téchni	la-ee-ke e t e ch-nee
blue	Μπλε	bl e h	fountain	Το συντριβάνι To syntriváni	to seen-dree-va-ne
	Mple		hill	Ο λόφος Ο lófos	o l o -fos
Types of Shop			historical	ιστορικός istorikós	ee-sto-ree-kos
antique shop	Μαγαζί με αντίκες Magazí me antíkes	ma-ga-ze e me an- de e -kes	island	Το νησί	to nee-see
bakery	Ο φούρνος Ο foúrnos	o fo o r-nos	lake	To nisí Η λίμνη	ee le e m-nee
bank	Η τράπεζα I trápeza	ee tr a -pe-za	library	I límni Η βιβλιοθήκη	ee veev-lee-o-the e -k
bazaar	Το παζάρι	to pa-z a -ree	mansion	Ι vivliothíki Η έπαυλις	eee-pav-lees
bookshop	Το pazári Το βιβλιοπωλείο	to vee-vlee-o-po-le e -o	monastery	I épavlis Movή	mo-n i
butcher	Το vivliopoleío Το κρεοπωλείο	to kre-o-po-le e -o	mountain	moní Το βουνό	to voo-n o
cake shop	To kreopoleío Το ζαχαροπλαστείο	to za-cha-ro-pla-ste e -o	municipal	Το vounó δημοτικός	thee-mo-tee-kos
cheese shop	To zacharoplasteío	ma-ga-ze e me a-lan-	museum	dimotikós Το μουσείο	to moo-see-o
department store	Magazí me allantiká Πολυκάταστημα			To mouseío	
	Polykatástima		national	εθνικός ethnikós	eth-nee-kos
fishmarket	Το ιχθυοπωλείο/ ψαράδικο	to eech-thee-o-po-le e - o /psa-rá-dee-ko	park	Το πάρκο Το párko	to p a r-ko
	To ichthyopoleío/ psarádiko		garden	Ο κήπος Ο kípos	o ke e -pos
greengrocer	Το μανάβικο Το manáviko	to ma-n a -vee-ko	gorge	Το φαράγγι To farángi	to fa-r a n-gee
hairdresser	Το κομμωτήριο To kommotírio	to ko-mo-te e -ree-o	grave of	Ο τάφος του Ο táfos tou	o t a -fos too
kiosk	Το περίπτερο Το períptero	to pe-reep-te-ro	river	Το ποτάμι Το potámi	to po-t a -mee
leather shop	Μαγαζί με	ma-ga-zee me ther-	road	Ο δρόμος Ο drómos	o thr o -mos
	δερμάτινα είδη Magazí me dermátina	m a -tee-na e e -thee 1	saint	άγιος/άγιοι/αγία /αγίες	a-yee-os/a-yee-ee
street market	eídi Η λαϊκή αγορά	ee la-e e -ke e a-go-r a		ágios/ágioi/agía/agíe	
newsagent	I laïkí agorá Ο εφημεριδοπώλης	O e-fee-me-ree-tho-	spring	Η πηγή I pigí	ee pee-yee
pharmacy	O efimeridopólis Το φαρμακείο	p o -lees to f a r-ma-ke e -o	square	Η πλατεία I plateía	ee pla-te e -a
post office	Το farmakeío Το ταχυδρομείο	to ta-chee-thro-mee-o	stadium	Το στάδιο To stádio	to sta-thee-o
	To tachydromeio		statue	Το άγαλμα To ágalma	to a -gal-ma
shoe shop	Κατάστημα υποδημάτων	ka-t a -stee-ma ee-po- dee-m a -ton	theatre	Το θέατρο Το théatro	to th e -a-tro
	Katástima ypodimáton		town hall	Το δημαρχείο Το dimarcheío	To thee-mar-chee
souvenir shop	Maγaζí με "souvenir" Magazí me "souvenir"	"souvenir"	closed on public holidays	κλειστό τις αργίες kleistó tis argíes	klee-sto tees arye e
supermarket	Σουπερμάρκετ/ Υπεραγορά	"Supermarket" / ee-per-a-go-r a		kieloto us argies	
	"Supermarket"/ Yperagorá	1 0	Transport	п/ /	. 1.6
tobacconist	Είδη καπνιστού	Ee-thee kap-nees	When does the leave?	Póte févgei to?	po-teh fev-yee to.
travel agent	Eídi kapnistoú Το ταξειδιωτικό	to tak-see-thy-o-tee-	Where is the bus stop?	Πού είναι η στάση του λεωφορείο υ;	poo ee-neh ee sta see too le-o-fo-ree-
	γραφείο To taxeidiotikó	k o gra-fe e -o		Poú eínai i stási tou leoforeíou?	
	grafeío		Is there a bus to?	Υπάρχει λεωφορείο για;	ee-p a r-chee le-o-f re e -o yia?
Sightseeing				Ypárchei leoforeío gia?	,
tourist information	O EOT O EOT	o E-OT	ticket office	Εκδοτήρια	Ek-tho-te e -reea ee see-tee-re e -on
tourist police	Η τουριστική	ee too-rees-tee-kee a-		εισιτηρίων Ekdotíria eisitiríon	
	αστυνομία I touristikí	stee-no-me e -a	return ticket	Εισίτήριο με επιστροφή	ee-see-tee-re e -o m e-pee-stro-fe e
archaeological	astynomía αρχαιολογικός	ar-che-o-lo-yee-kos	single journey	Eisitírio me epistrofí Απλό εισιτήριο	a-plo ee-see-tee-re
-	archaiologikós			Apló eisitírio	

Ke**e**-ree-eh/Gar-

bus station	Ο σταθμός λεωφορείων Ο stathmós	o stath-m o s leo-fo- re e -on	
bus ticket	leoforeíon Εισιτήριο λεωφορείου	ee-see-te e -ree-o leo- fo-re e -oo	
trolley bus	Eisitírio leoforeíou Το τρόλλεϋ Το trólley	to tr o -le-ee	
port	Το λιμάνι	to lee-ma-nee	
train/metro	To limáni Το τρένο Το tréno	to tr e -no	
railway station	σιδηροδρομικός σταθμός sidirodromikós	see-thee-ro-thro-mee- kos stath-mos	
moped	stathmós Το μοτοποδήλατο / το μηχανάκι Το motopodílato / Το michanáki	to/to mee-cha-na-	
bicycle	Το ποδήλατο Το podílato	to po-the e -la-to	
taxi	Το ταξί	to tak-see	
airport	To taxí Το αεροδρόμιο Το aerodrómio	to a-e-ro-thro-mee-o	
ferry	Το φερυμπότ	to fe-ree-bot	
hydrofoil	To "ferry-boat" Το δελφίνι / Το υδροπτέρυγο Το delfíni / Το ydroptérygo	to del-fe e -nee / To ee-throp-t e -ree-go	
catamaran	Το καταμαράν	to catamar a n	
for hire	Το katamarán Ενοικιάζονται Enoikiázontai	e-nee-ky a -zon-deh	
Staying in a Hotel			
Do you have a	Εχετε δωμάτια:	e-che-teh tho-ma-	

. -

Do you have a	Εχετε δωμάτια;	e-che-teh tho-ma-
vacant room?	Echete domátia?	tee-a?
double room with	Δίκλινο με διπλό	thee-klee-no meh
double bed	κρεβάτι	thee-plo kre-va-tee
	Díklino me dipló	1
	kreváti	
twin room	Δίκλινο με μονά	thee-klee-no meh
	κρεβάτια	mo-n a kre-v a t-ya
	Díklino me moná	
	krevátia	
single room	Μονόκλινο	mo-no-klee-no
0	Monóklino	
room with a bath	Δωμάτιο με μπάνιο	tho-ma-tee-o meh
	Domátio me mpánio	b a n-yo
shower	Το ντουζ	To dooz
	To douz	
porter	Ο πορτιέρης	o por-tye-rees
	O portiéris	1 ,
key	Το κλειδί	to klee-de e
	To kleidí	
I have a reservation	Εχω κάνει κράτηση	e-cho ka-nee kra-tee-
	Echo kánei krátisi	see
room with a sea	Δωμάτιο με θέα στη	tho-ma-tee-o meh
view/balcony	θάλασσα/μπαλκόνι	the-a stee tha-la-
	Domátio me théa sti	sa/bal- ko-nee
	thálassa/mpalkóni	
Does the price	Το πρωινό	to pro-ee-no seem-
include breakfast?	συμπεριλαμβάνεται	be-ree-lam-va-ne-teh
	στην τιμή;	steen tee-mee?
	To proïnó symperi-	
	lamvánetai stin timí?	
Eating Out		
Have you got a table?	Εχετε τραπέζι;	e-che-te tra-pe-zee?
	Echete trapézi?	1
I want to reserve a	Θέλω να κρατήσω	th e -lo na kra-te e -so
table	ένα τραπέζι	e-na tra-pe-zee
	Thélo na kratíso éna	

waiter/waitress	Κύριε / Γκαρσόν / Κυρία (female) Kýrie/Garson"/Kyría
menu	Ο κατάλογος Ο katálogos
cover charge	To κουβέρ To "couvert"
wine list	Ο κατάλογος με τα οινοπνευματώδη
	O katálogos me ta
glass	oinopnevmatódi Το ποτήρι Το ποτίτι
bottle	Το potíri Το μπουκάλι Το mnoukáli
knife	To mpoukáli Το μαχαίρι Το machaíri
fork	Το πηρούνι
spoon	Το piroúni Το κουτάλι Το μουτέλι
breakfast	To koutáli Το πρωινό
lunch	Το proïnó Το μεσημεριανό Το mesimerianó
dinner	Το δείπνο
main course	To deípno To κυρίως γεύμα To kyríos gévma
starter/first course	τα ορεκτικά
dessert	Ta orektiká Το γλυκό
dish of the day	To glykό To πιάτο της ημέρας To piáto tis iméras To μπαρ To "bar"
bar	To piáto tis iméras Το μπαρ
taverna	Η ταβέρνα
café	I tavérna Το καφενείο
fish taverna	Το kafeneío Η ψαροταβέρνα
grill house	I psarotavérna Η ψησταριά
wine shop	I psistariá Το οινοπωλείο Το σίσσο ολοίο
dairy shop	To oinopoleío Το γαλακτοπωλείο
restaurant	To galaktopoleío Το εστιατόριο
ouzeri	To estiatório Το ουζερί
meze shop	Το ouzerí Το μεζεδοπωλείο Το mezedopoleío
take away kebabs	Το σουβλατζίδικο Το souvlatzídiko
rare	Ελάχιστα ψημένο
medium	Eláchista psiméno Μέτρια ψημένο Mátria psiméno
well done	Métria psiméno Καλοψημένο Kalopsiméno
Basic Food an	α Drink Ο καφές
	O Kafés
with milk	με γάλα me gála σκότος
black coffee	σκέτος skétos
without sugar	χωρίς ζάχαρη chorís záchari
medium sweet	μέτριος métrios
very sweet	γλυκύς glykýs

ατάλογος atálogos κουβέρ "couvert" ατάλογος με τα οπνευματώδη atálogos me ta opnevmatódi ποτήρι potíri μπουκάλι . mpoukáli μάγαίρι machaíri πηρούνι niroúni Kontál koutáli ποωινό proïnó μεσημεριανό mesimerianó δείπνο deípno κυρίως γεύμα kyríos gévma ορεκτικά orektiká νλυκό glykó piáto tis iméras μπαρ "har ταβέρνα vérna καφενείο kafeneío ψαροταβέρνα arotavérna ψησταοιά sistariá οινοπωλείο oinopoleío γαλακτοπωλείο galaktopoleío εστιατόριο estiatório ουζερί ouzerí μεζεδοπωλείο mezedopoleío σουβλατζίδικο souvlatzídiko άχιστα ψημένο chista psiméno. τρια ψημένο tria psiméno ιλοψημένο lopsiméno rink ταφές Cafés γάλα gála έτος itos ρίς ζάχαρη orís záchari ριος trios κύς kýs τσάι tsái ζεστή σοκολάτα zestí sokoláta κρασί

son/Kee-ree-a o ka-ta-lo-gos to koo-ver o ka-ta-lo-gos meh ta ee-no-pnev-mato-thee to po-tee-ree to bou-ka-lee to ma_che_ree to pee-roo-nee to koo t**a** lee to pro-ee-no to me-see-mer-ya-no to theen-no to kee-ree-os yev-ma ta o-rek-tee-ka to ylee-ko πιάτο της ημέρας to pya-to tees eeme-ras To bar ee to ver no to ka-fe-nee-o ee psa-ro-ta-ver-na ee psee-sta-rya to ee-no-po-lee-o to ga-lak-to-po-lee-o to e-stee-a-to-ree-o to oo-ze-ree To me-ze-do-po-lee-o To soo-vlat-zee-dee-ko e-lach-ees-ta pseeme-no met-ree-a psee-me-no ka-lo-psee-me-no o ka-f**e**s

tea

wine

red

white

rosé

hot chocolate

. krasí κόκκινο kókkino λευκό lefkó ροζέ rozé

sk**e**-tos cho-rees za-cha-ree me-tree-os glee-kees tsa-ee

me g**a**-la

ze-stee so-ko-la-ta

kra-see

ko-kee-no

lef-k**o**

ro-ze

Have you got a table?	Εχετε τραπέζι; Echete trapézi?	e-che-te tra-pe-zee?
I want to reserve a table	Θέλω να κρατήσω ένα τραπέζι Thélo na kratíso éna trapézi	th e -lo na kra-te e -so e -na tra-p e -zee
The bill, please	Tov λογαριασμό, παρακαλώ Ton logariazmó parakaló	ton lo-gar-yas-m o pa- ra-ka-l o
I am a vegetarian	Είμαι χορτοφάγος Eímai chortofágos	ee-meh chor-to-f a -gos
What is fresh today?	Τί φρέσκο έχετε σήμερα; Τί frésko échete símera?	te e fr e s-ko e -che-teh se e -me-ra?

PHRASE BOOK

ονδόντα

ogdónta evevývta

enenínta

og-th**o**n-da

raki	To orazí	to ra-ke e	80
	Το ρακί Το rakí Το ρύζο		90
ouzo	Το ούζο Το ούzο	to o o -zo	100
retsina	Η ρετσίνα I retsína	ee ret-se e -na	
water	Το νερό Το neró	to ne-ro	200
octopus	Το χταπόδι To chtapódi	to chta-po-dee	1,000
fish	To ψάρι To psári	to ps a -ree	2,000
cheese	Το τυρί Το tyrí	to tee-ree	1,000,000
halloumi	Το χαλούμι Το chaloúmi	to cha-lo o -mee	Time, Days a
feta	Η φέτα I féta	ee f e -ta	one minute
bread	Το ψωμί	to pso-mee	one hour
bean soup	Το psomí Η φασολάδα	ee fa-so-l a -da	half an hour
houmous	I fasoláda Το χούμους	to choo-moos	quarter of an hour
halva	Το houmous Ο χαλβάς	o chal-v a s	half past one
meat kebabs	Ο chalvás Ο γύρος	o ye e -ros	quarter past one
Turkish delight	Ο gýros Το λουκούμι	to loo-ko o -mee	ten past one
baklava	To loukoúmi Ο μπακλαβάς	o bak-la-v a s	quarter to two
klephtiko	Ο mpaklavás Το κλέφτικο	to kl e f-tee-ko	ten to two
hiephilito	To kléftiko	to mer tee no	a day
Numbers			a week
1	ένα	e-na	a month
2	éna δύο	the e -o	a year
3	dýo τρία	tre e -a	Monday
4	tría τέσσερα	te-se-ra	Tuesday
5	téssera πέντε	p e n-deh	Wednesday
6	pénte έξι	ek-si	Thursday
7	éxi επτά	ep-t a	Friday
8	eptá οχτώ	och-to	
	ochtó		Saturday
9	εννέα ennéa	e-n e -a	Sunday
10	δέκα déka	th e -ka	January
11	έντεκα énteka	e n-de-ka	February
12	δώδεκα dódeka	th o -the-ka	March
13	δεκατρία dekatría	de-ka-tre e -a	April
14	δεκατέσσερα dekatéssera	the-ka-tes-se-ra	May
15	δεκαπέντε dekapénte	the-ka-p e n-de	June
16	δεκαέξι dekaéxi	the-ka-ek-si	July
17	δεκαεπτά dekaeptá	the-ka-ep-ta	August
18	δεκαοχτώ	the-ka-och-to	September
19	dekaochtó δεκαεννέα	the-ka-e-n e -a	October
20	dekaennéa είκοσι	e e -ko-see	November
21	eíkosi εικοσιένα	ee-ko-see- e -na	December
30	eikosiéna τριάντα	tree- a n-da	
40	triánta σαράντα	sa-r a n-da	
50	saránta πενήντα	pe-ne e n-da	
60	penínta		
00	εξήντα	ek-se e n-da	

exínta

εβδομήντα

evdomínta

ev-tho-meen-da

70

εκατό ekató διακόσια diakósia γίλια che**e**l-va chília δύο χιλιάδες dýo chiliádes ένα εκατοιμύσιο and Dates ένα λεπτό éna leptó μία ώρα mía óra μισή ώρα misí óra ένα τέταρτο éna tétarto μία και μισή mía kai misí μία και τέταρτο mía kai tétarto μία και δέκα mía kai déka δύο παρά τέταρτο dýo pará tétarto δύο παρά δέκα dýo pará déka μία μέρα mía méra μία εβδομάδα mía evdomáda ένας μήναςénas mínas ένας χρόνος énas chrónos Δευτέρα thef-te-ra Deftéra Τρίτη tree-tee Tríti Τετάρτη te-tar-tee Tetárti Πέμπτη pemp-tee Pémpti Παρασκευή Paraskeví Σάαββατο sa-va-to Sávvato Κυριακή Kyriakí Ιάνουάριος Ianouários Φεβρουάριος Fevrouários Μάρτιος Mártios Απρίλιος Aprílios Μάιος ma-ee-os Máios Ιούνιος Ioúnios Ιούλιος Ioúlios Αύγουστος Avgoustos Σεπτέμβριος Septémyrios Οκτώβριος Októvrios Νοέμβριος Noémvrios Δεκέμβριος Dekémvrios

e-ne-ne**e**n-da e-ka-to thya-kos-ya thee-o cheel-ya-thes e-na e-ka-to-mee-ree-o e-na lep-to me**e**-a o-ra mee-see o-ra e-na te-tar-to mee-a keh mee-see mee-a keh te-tar-to mee-a keh the-ka thee-o pa-ra te-tar-to thee-o pa-ra the-ka me**e**-a m**e**-ra mee-a ev-tho-ma-tha e-nas mee-nas e-nas chro-nos pa-ras-ke-vee keer-ee-a-kee ee-a-noo-a-ree-os fev-roo-a-ree-os mar-tee-os a-pree-lee-os ee-oo-nee-os ee-oo-lee-os av-goo-stos sep-tem-vree-os ok-to-vree-os no-em-vree-os the-kem-vree-os

