BLUELIST¹ (blu,list) *v.* to recommend a travel experience. What's your recommendation? www.lonelyplanet.com/bluelist

NEIGHBOURHOODS

top picks

- The Bund (p61) A real blast from the past.
- Shanghai Museum (p68) Get into serious museum mode.
- Jinmao Tower (p89)
 Size up the magnificent tower, but resist temptations to scale it.
- **50 Moganshan Road Art Centre** (p96) Get in the picture.
- Bibliotheca Zi-Ka-Wei (p125) Don't miss the Saturday tour.
- Xīntiāndi (p78) It's getting overrun, but you'll sort out dinner and drinks.
- Taikang Road Art Centre (p79) Pitch yourself into the delightful maze of alleys.
- Qībǎo (p118) Souvenir hunt through history.
- Jade Buddha Temple (p97)
- Join the worshippers making a pilgrimage

NEIGHBOURHOODS

Central Shànghǎi is geographically and existentially cleaved into two hefty chunks by the busy waters of the winding Huangpu River (黄浦江; Huángpǔ Jiāng), with Púxī (浦西; west of the Huangpu River) and Pǔdōng (浦东; east of the Huangpu River) locked in a face-off to define the city. In crossing the river from west to east, you leave the elegant traces of Shànghǎi's lavish and notorious past behind in Pǔxī and step into Pǔdōng, a vertical cityscape carried into the clouds by its own brash self-confidence.

Shànghǎi's cultural centre of gravity, where its heritage, historic architecture, snappy commercial zones, talk-of-the-town restaurants, bars and must-see sights conveniently converge, is Pǔxī, a huge area itself fragmented into a rambling mosaic of districts. Some have unmistakable personalities and persuasions, but others are more anonymous and low-key. For this reason, we have divided the book up into neighbourhoods, some of which reflect an area's historic integrity which may or may not conveniently overlap with Shànghǎi's official district jigsaw.

Without Běijīng's clear-cut focus and archaic core, modern-day Shànghải still owes much to the layout of its original concessions. Shànghải's most iconic zone is the Bund and East Nanjing Rd, where the city's most puffed-up historic architecture shares the limelight with a gaggle of top-league restaurants, bars and exclusive hotels. The last can helpfully be found in abundance, in all budget brackets from shoestring to landmark. The Renmin Square area to the west marks the geographic centre of town and the western terminus of East Nanjing Rd's shopping maelstrom.

The ragged Old Town lies south of the Bund, near the southwestern shore of the Huangpu River, bounded between East Jinling Rd to the north and Zhonghua Rd to the south. Stretching west of the Old Town is the elegant French Concession, with its stylish charm, leafy backstreets and voguish boutiques.

Needing little introduction, Půdông on the east side of the Huangpu River is a dazzling panorama of high-altitude five-star hotels, banks, MagLev trains, megamalls and neon advertising set to the constant roar of construction. The most visible side of Půdông is new-fangled newcomer Lùjiāzuĭ, from where Century Ave thrusts towards Century Park (p94).

North of the French Concession extends the vibrant commercial district of Jing'ān and West Nanjing Rd, an expat-friendly domain focused on the bustling road and the Shanghai Centre, with an abundance of period architecture, malls, top-end hotels and appealing *lòngtáng* architecture (p43).

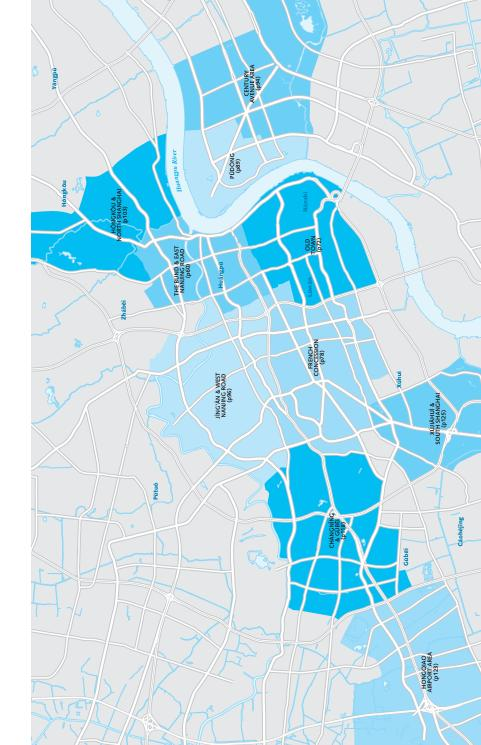
Hóngköu and North Shanghai reaches north of the Bund into a tattier and grittier realm of old lanes and working class textures. Hóngköu was the former American- and later Japanese-controlled concession.

Towards Hongqiao airport, west Shànghǎi is dominated by Chángníng and Gůběi, a hefty expanse of business hotels, conference centres, office towers and the burgeoning Hongqiao Economic and Technology Zone. Gǔběi itself is popular with resident expats and filled with an impressive industry of supermarkets, restaurants and services that cater to them.

În Xújiāhuì and South Shanghai, the vast shopping intersection of Xújiāhuì – overlooked by the eye-catching twin towers of Grand Gateway Plaza – remains at odds with its landmark Jesuit artefacts and the prestigious Jiaotong University.

Six highways and three ring roads do their best to prevent gridlock, but Shànghǎi's escalating car population is untameable. With licence plates alone costing around US\$5500, buying a car in Shànghǎi could hardly be considered an impulse purchase, but the hefty outlay is insufficient to deter drivers. Shànghǎi's roads are consequently a stop-start grinding mass of vehicles, although the honking of horns has been banished within the outer ring road. The city centre has two main overpasses which scoop up thousands of vehicles: Yan'an Rd which runs east-west and Chengdu/Chongqing Rd which runs north-south; they pass each other southwest of Renmin Square.

Most arriving travellers stick to taxis (p232), the metro (p231) or bicycles (p228) to move about town; walking large distances is shattering (boxed text, p67), buses are user-hostile for foreigners and car rental is a no-go for tourists.



lonelyplanet.com

ITINERARY BUILDER

ITINERARY BUILDER

Shànghải conveniently bundles most of its sights and must-do activities into the fashionable parts of Pǔxī. Although sooner or later you'll find yourself east of the river in Pǔdōng, your prime dining, drinking, sightseeing and socialising will be concentrated west of the Huangpu waters. A handful of more further-flung sights gives you the chance to cast your net wider.

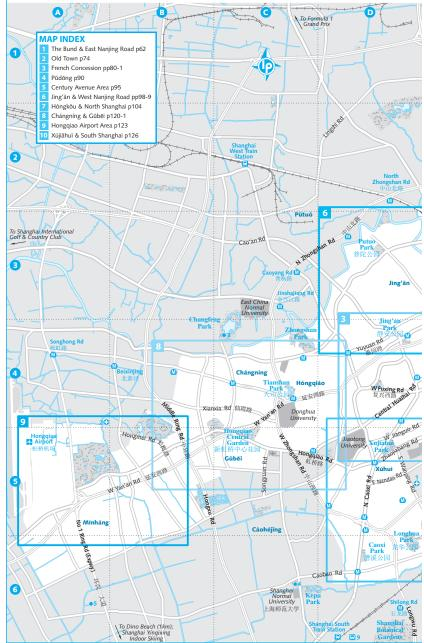
	ACTIVITIES	Sights	Shopping	Eating
AREA	The Bund & East Nanjing Road, Renmin Square Area	The Bund (p61) Shanghai Museum (p68) Shanghai Art Museum (p70)	Suzhou Cobblers (p136) Blue Shanghai White (p134) Shanghai Museum Art Store (p134)	Sens & Bund (p151) M on the Bund (p151) Wúyuè Rénjiā (p153)
	Old Town	Yuyuan Gardens (p72) Chenxiangge Nunnery (p73) Dongjiadu Cathedral (p75)	Old Street (p137) Yuyuan Bazaar (p136) Old Town Gods Temple Antiques Market (p137)	Sõngyuèlóu (p153)
	French Concession	French Concession Backstreets (p87) Taikang Road Art Centre (p79) Xîntiândî (p78)	Taikang Road Art Centre (p140) Propaganda Poster Art Centre (p140) Spin (p138)	Le Garcon Chinois (p158) Băoluó Jiŭlóu (p159)
	Pŭdōng	Jinmao Tower (p89) China Sex Culture Museum (p91) Shanghai History Museum (p92)	Nextage (p141) Superbrand Mall (p141)	Jade on 36 (p162) South Beauty (p162) On 56 (p162)
	Jīng'ān & West Nanjing Road	Jade Buddha Temple (p97) 50 Moganshan Road Art Centre (p96) Jing'an Temple (p97)	Amy Lin's Pearls & Jewellery (p142) Plaza 66 (p142) Zhang's Textiles (p142)	Element Fresh (p164) Lynn (p165) City Diner (p163)
	Hóngkŏu & North Shanghai	Duolun Road Cultural Street (p103) Ohel Moishe Synagogue (p105) Lu Xun Park (p106)	Duolun Road Cultural Street (p142)	Afanti Restaurant (p166)
	Chángníng & Gŭběi	Qibăo (p118) Zhongshan Park (p122)	Henry Antique Warehouse (p143) Hongqiao International Pearl City (p143) Chine Antiques (p142)	1221 (p166) Bellagio Café (p167)
	Xújiāhuì & South Shanghai	Bibliotheca Zi-Ka-Wei (p125) Longhua Temple & Pagoda (p127) St Ignatius Cathedral (p127)	Jim Dandies (p143) Grand Gateway (p144)	Shanghai Uncle (p167) Ye Olde Station Restaurant (p167) Xinjiang Fengwei Restaurant (p168)

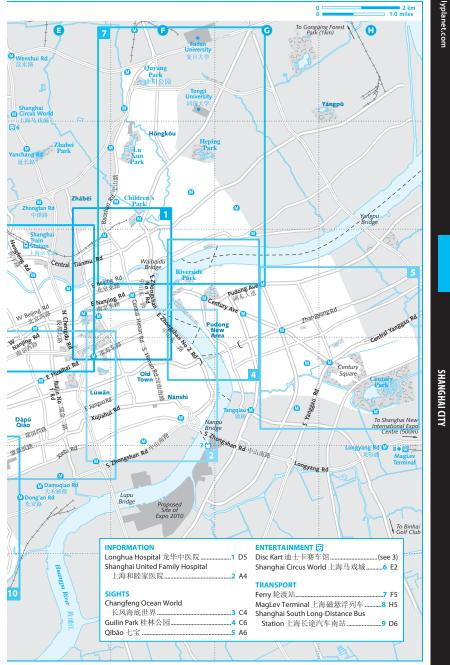
HOW TO USE THIS TABLE

The table below allows you to plan a day's worth of activities in any area of the city. Simply select which area you wish to explore, and then mix and match from the corresponding listings to build your day. The first item in each cell represents a well-known highlight of the area, while the other items are more off-the-beaten-track gems.

	Entertainment	Sleeping
Captain's Bar (p183) Attica (p171)	Astor House Hotel (p193)
New Heights (p183)	····• (p · · ·)	Captain Hostel (p194)
Glamour Bar (p183) Barbarossa (p182)	Shanghai Grand Theatre (p175	Westin Shanghai (p191)
Mid-Pavilion Teaho		
Old Shanghai Teaho	buse (p184)	
Cotton's (p185)	Bonbon (p172)	Old House Inn (p198)
Arch (p187)	House of Blues & Jazz (p174)	Ruijin Guest House (p196)
Face (p185)	Cotton Club (p174)	The Nine (p198)
Time Passage (p186	5)	
Cloud 9 (p187)	Oriental Arts Centre (p175)	Grand Hyatt (p198)
Dublin Exchange (p	188)	St Regis (p200)
Judy's Too Tongren Long Bar (p188) Big Bamboo (p188)	Mint (p173)	
Long Bar (p188)	(p188) Shanghai Centre Theatre (p170 Mint (p173) Paramount (p173)) JW Marriott Tomorrow Square (p20 Portman Ritz-Carlton (p201) Ming Town E-Tour Youth Hostel
Long Bar (p188) Big Bamboo (p188)	(p188) Shanghai Centre Theatre (p170 Mint (p173) Paramount (p173)) JW Marriott Tomorrow Square (p20 Portman Ritz-Carlton (p201) Ming Town E-Tour Youth Hostel (p202)

SHANGHAI CITY





lonelyplanet.com

SHANGHAI CITY

THE BUND & EAST NANJING ROAD 外滩、南京东路

Drinking p182; Eating p150; Shopping p134; Sleeping p191

Exuding a gravitas and pomposity that Pǔdōng across the river could never muster, the iconic stone buildings of the Bund (外滩; Wàitān; pronounced 'bunned' in English) typify historic Shànghǎi. Shànghǎi as a foreign invention began here. More than any other Shànghǎi street-scape, the Bund is a boastful reminder of the city's cosmopolitan and decadent heyday and it's the first port of call for most visitors to Shànghǎi.

Boasting Shànghǎi's landmark hotels, banks and financial houses, the Bund area slipped into a coma during the communist tenure post-1949. It was only in the 1990s, after the pervasive effects of economic reform had begun to penetrate even the grime and soot of its hallmark buildings, that the Bund sensed an uplifting renaissance in the Huangpu breeze. The busy promenade next to the

Huangpu River still conveys a cheap holidaycamp feel – hawkers flogging soft drinks to out-of-town and out-of-place *lǎobǎixing* (the common people), weighing machines squawking – but the Bund itself has become enamoured with its stupendous real-estate value and exclusive pedigree. Some of Shànghǎi's most select shops, bars and restaurants see the Bund as the only place to be, so expect hefty menu prices and eyebrow-raising cocktail bills.

The Bund is pretty much open all hours, whether it's a morning stroll past riverside taichi performers, lunch contemplating Shànghǎi's most sumptuous views or a latenight tequila while gazing into the neon of Pùdōng.

The streets leading west from the Bund form a gritty commercial district housed in the shells of concession-era buildings, mixed in with new

top picks

- Ramble along the grandiose **Bund** (opposite).
- You don't have to check in to survey the Art Deco magnificence of the Peace Hotel (p64).
- Sink a drink with top views from New Heights (p183).
- Drift along the Huangpu River (p64) to size up Shànghǎi, east and west.
- Be bedazzled shopping by the nocturnal neon of East Nanjing Road (p134).

apartment complexes and hotels. Even the most casual of wanders in this area, defined by a tatty grandeur, divulge sudden architectural gems; see the Walking Tour (p66) for pointers. Branching off west from the Bund from the renowned Peace Hotel (boxed text, p192) and stretching all the way to Renmin Square (p68) is East Nanjing Rd, China's most famous shopping street, home to a bonanza of retail stops, busy restaurants, popular hotels and determined English-speaking girls latching onto foreign men (some seeking kick-backs from cafés they drag their victims to).

SUZHOU CREEK 苏州河

Also called the Wusong River (吴淞江; Wúsōng Jiāng), Suzhou Creek – its waters originating in famous Tai Lake in Jiāngsū province before belching into the Huangpu River just north of the Bund – has undergone a massive clean-up in recent years. Years of pollution and untreated sewage had transformed the river into a notoriously squalid Dickensian eyesore. In the 1920s and 1930s, gangsters would fling corpses into the river to rot. Rapid industrialisation brought distinctive hues and off-the-scale pH factors to the murky waters; residents would reel from the stench rising from its fetid surface and shut their windows, but that didn't stop many from falling ill. With the creek draining into the Huangpu River, from where much of Shànghǎi's drinking water is drawn, action was finally taken to cleanse the river in 1998 with a Y1.3 billion decade-long program. Due for completion by 2008, the project aims to prevent pollutants from floding into the creek, and sewage facilities in the vicinity are undergoing full repairs. Further work will involve silt-dredging and restoration of the river floodwall, while the area has also benefited from gradual gentrification and prettifying patches of greenery. Artists have also flocked into the neighbouring warehouse and factory areas such as around M50 (p96), which has become commercially dynamic and is where property prices have rocketed. The acid test could be the fish – long repelled by the foul stream – that have been released into the waters again. If they don't go belly up, fingers are crossed that an ecosystem can flourish once more.

THE BUND 外滩

Mainland China's most iconic concessionera backdrop and a source of intense local pride (tinged with regret for its reverberating echoes of foreign encroachment and subjugation), the Bund is Shànghǎi's standout spectacle. Coming to Shànghǎi and missing the Bund is like visiting Běijīng and bypassing the Forbidden City or the Great Wall.

Originally a towpath for dragging barges of rice, the Bund gets its Anglo-Indian name from the embankments built up to discourage flooding (a *band* is an embankment in Hindi). The Bund became the seat of foreign power in the early 20th century and presented a grand façade of ostentatious buildings to those arriving in Shànghǎi by river.

The Bund was once situated only a few feet from the water, but in the mid-1990s the road was widened and a 771m-long flood barrier was built (the river now lies above the level of Nanjing Rd due to subsidence). At one time jammed with trams and traffic, the Bund is now officially known as Zhongshan Yilu, or 'First Sun Zhongshan Rd', in honour of the father of modern China.

Post-1949, the big banks and merchant houses were closed up as the city underwent economic reprogramming and trenchant disrepair set in. Today many buildings have reopened to a clutch of dazzling tenants (Armani, Aquascutum, Cartier) and the Bund has emerged as an uberexclusive retail and restaurant zone for the moneyed set. Picky gastronomes descend on the Bund for nourishment and to feed on front row views of Pǔdōng and the waterfront.

The Bund offers a horde of things to do. See the Walking Tour (p66) and boxed text (p64) for a rundown of the architecture much of which needs a scrub down. Amble along the elevated riverside promenade beside the Huangpu River for visions of Pudong and China's tireless tourist boom: boisterous hawkers, toy sellers, the endless squawk of 'Huānyíng Guānglín' ('Welcome') and coin-operated telescopes aimed across the river. Otherwise take a boat trip (p64) on the Huangpu River and survey both the aristocratic architecture of the Bund and the brash steel and glass horizon of Pudong, or simply cross the river by ferry (p231). Evening visits are rewarded by electric views of Pudong and the illuminated grandeur of the Bund's majesty. Historic buildings along the Bund and

NO DOGS OR CHINESE

A notorious sign at Huangpu Park (below), then called the Public Gardens, apocryphally declared 'No dogs or Chinese allowed'. Although this widely promoted notice never actually existed, the general gist of the wording hits the mark. A series of regulations was indeed posted outside the gardens listing ten rules governing use of the park. The first regulation noted that 'The Gardens are for the use of the Foreign Community', while the fourth ruled that 'Dogs and bicycles are not admitted'. Chinese were indeed barred from the park (as expressed in the first regulation), an injustice that gave rise to the canard. The bluntly worded sign has however become firmly embedded in the Chinese consciousness. Bruce Lee destroys a Shànghǎi park sign declaring 'No Dogs and Chinese Allowed' with a flying kick in Fist of Fury and Chinese history books cite the insult as further evidence of Chinese humiliation at the hands of foreigners. For a thorough academic examination of the subject, hunt down a copy of Shanghai's 'Dogs and Chinese not Admitted' Sian: Leaend, History and Contemporary Symbol by Robert A Bickers and Jeffrey N Wasserstrom, published in The China Quarterly, No 142 (June 1995).

throughout Shànghǎi are affixed with plaques from the Shanghai Municipal Government proclaiming their historic value in both English and Chinese (although the English translations are generally quite meagre).

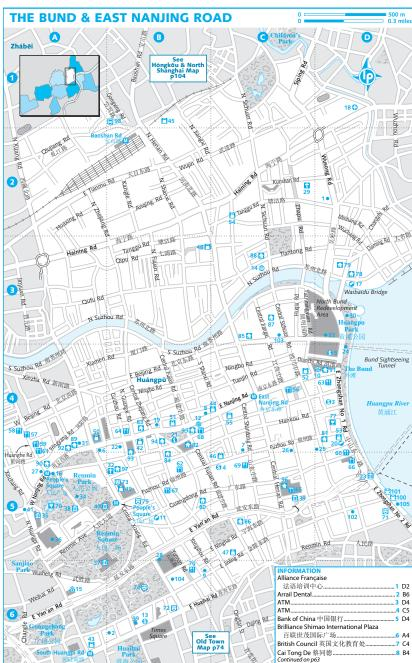
The Bund is a public space so there's no entry charge and you can wander at will, but some buildings are more accessible than others.

For a rundown of some of the buildings north of the Bund in Hóngkǒu close to Suzhou Creek (boxed text, opposite), turn to the Hóngkǒu and North Shanghai Walking Tour (p107). For exhaustive coverage of the Bund and its buildings, look out for Peter Hibbard's *The Bund Shanghai: China Faces West* (Odyssey Guides), available in many bookstores citywide.

HUANGPU PARK Map p62 黄浦公园 Huángpǔ Gōngyuán M East Nanjing Rd

Shànghǎi's – indeed China's – very first public park was laid out in 1886 by a Scottish gardener shipped out to Shànghǎi especially for that purpose. Originally called the Public Gardens, the park today is famously deformed by its anachronistic





THE BUND & EAST NANJING ROAD

Continued from p62

Continuea from p62	2
Cai Tong De 蔡同德9 B	6 [
China Telecom 中国电信10 D	
Citibank ATM 花旗银行(see 91)
French Consulate-General	
法国领事馆11 B	5
Goethe Institute 歌德学院 (see 7	י) S ד
Highland Internet Café 智高点网吧12 B	T
智高点网吧12 B	4 1
HSBC ATM 汇丰银行取款机13 B	6
Main Post Office 国际邮局14 C	3 5
Main Telecommunications Building	E
上海电信大楼15 A	6 E
Post Office 邮局	
Public Toilet 公用厕所16 A	ς Ε
Russian Consulate-General	5
俄罗斯领事馆17 D	з [
Shanghai First People's Hospital	E
上海市第一人民医院18 D	
Change and all New Arrible services and	
Snangnai No T Pharmacy 第一医药商店19 B	4 H
Shanghai Spring International Travel	• •
Service 春秋国际旅行社see 32	2) L
	<u>(</u>)
Thai Consulate-General	
泰王国领事馆	
Tourist Information & Service Centre	. 5
旅游咨询会务中心21 B	
Watson's 屈臣氏22 B	4 5
SIGHTS (pp60-70) 9
Bund Museum 外滩博物馆 23 D	5 5
Bund Sightseeing Tunnel	5
外滩观光隧道24 D	
Contrasts Art Gallery	٦
对比窗艺廊25 D	4
Contrasts Art Gallery 对比窗艺廊26 C	١
对比窗艺廊26 C	4
Grand Theatre 大光明电影院27 A	
Grand Theatre Gallery 大剧院画廊(see 36	
大剧院画廊(see 36	5) [
Great World 大世界	5 C
Hongkew Methodist Church	H
景灵堂29 C	2
Huangpu Park 黄浦公园 30 D	3 J
Huangpu River Cruise (see 100)) ł
Madame Tussauds	. I
上海杜莎夫人蜡像馆31 A	
Meteorological Signal Tower	l
外滩博物馆(see 23	3) N
Moore Memorial Church 沐恩堂32 B	5 N
Park Hotel 国际饭店(see 90	
Peninsula Shanghai (under	
construction) 上海半岛酒店 33 D	, F
Renmin Park 人民公园	
Renmin Park 八尺公四	5 5
顶层画廊(see 68	
坝层画廊(see or	3) <u>s</u> T
Shanghai Art Museum 上海美术馆35 A	_ 1
上海美木馆	5 V
Shanghai Gallery of Art 申画廊(see 66	<u>ا</u>
中回郎(see 66	" \
Shanghai Grand Theatre	5 N 5) N 5 > 5 >
上海大剧院	⁵)
Shanghai Museum	Ń
上海博物馆37 A Shanghai Museum of Contemporary	6
Shanghai Museum of Contemporary	
Art (MOCA Shanghai)	
上海当代艺术馆38 A	5
Shanghai Museum of Natural History	F
上海自然博物馆39 C	5

Shanghai No 1 Department Store(see 50) Shanghai Post Museum 上海邮政博物馆......(see 14) Shanghai Urban Planning Exhibition Studio Rouge红寨......(see 91) Tom's World 汤姆熊......(see 42)

(pp134-6)

Bao Da Xiang 宝大祥42 B4	
Blue Shanghai White 海晨(see 20)	
Cybermart 赛博数码广场43 A6	
D-Mall & Hong Kong Shopping Plaza	
迪美购物中心(see 34)	
Duoyunxuan Art Shop 朵云轩44 C4	
Electronics Market 电子市场45 B1	
Foreign Languages Bookstore	
外文书店	
Hángzhōu Yǎyùn Qínzhēng Gōngsī	
杭州雅韵琴筝公司	
La Vie 生织坊	
Qipu Market 七浦服装市场	
Raffles City 来福士广场	
Shanghai Museum Art Store	
上海博物馆艺术品商店(see 37)	
上海岗街道乙木面间泊	
上海市第一百货商店	
Silk King 真丝商厦	
Silk King 真丝商厦52 C4	
Suzhou Cobblers	
上海起想艺术品	
Tanggu Rd Wet Market	
塘沽路菜市场	
Yunhong Chopsticks Shop	
韵泓筷子店55 C4	
-	
EATING 🚻 (pp150-3)	
Delifrance 德意法兰新(see 49)	
Delifrance 德意法兰新(see 49) Dōnghǎi Kāfēiguǎn 东海咖啡馆56 C4	
Delifrance 德意法兰新(see 49) Dōnghǎi Kāfēiguǎn 东海咖啡馆56 C4 Huanghe Rd Food Street	
Delifrance 德意法兰新(see 49) Dōnghǎi Kāfēiguǎn 东海咖啡馆56 C4 Huanghe Rd Food Street 黄河路美食街	
Delifrance 德意法兰新	
Deliffance 德意法兰新	
Delifrance 德意法兰新	

ENTERTAINMENT (pp170-80) Attica..... Babyface.....72 B6

Banyan Tree 悦榕庄(see 96)
Evian Spa 依云水疗中心(see 66)
Glamour Bar 魅力酒吧(see 60)
Peace Cinema & IMAX
和平影都、巨幕影院
Shanghai Concert Hall
上海音乐厅74 B6
Shanghai Grand Theatre
上海大剧院(see 36)
Yifu Theatre 逸夫舞台75 B5

(pp182-3) DRINKING 🗖 🗖

Atanu 阿塔努	(see 23)
Bar Rouge	(see 63)
Barbarossa 芭芭露莎会所	<mark>76</mark> A5
Bund 12 Café 外滩12号	<mark>77</mark> D4
Captain's Bar 船长青年酒吧	(see 81)
Glamour Bar 魅力酒吧	(see 60)
Lin Bar and Grill 林	(see 60)
New Heights	
dort And Jr.	1

新视角.....(see 66)

SLEEPING (pp191-5)

Astor House Hotel 浦江饭店78 D3
Broadway Mansions 上海大厦 79 D3
Bund Hotel 金外滩宾馆80 B5
Captain Hostel 船长青年酒店 81 D4
Central Hotel 王宝和饭店
East Asia Hotel 东亚饭店
Howard Johnson Plaza Hotel
古象大酒店84 B5
Jingyun Hotel 京云旅馆85 C3
Jinjiang Inn 锦江之星86 C5
Ming Town Hiker Youth Hostel
明堂上海旅行者青年旅馆
New Asia Hotel 新亚大酒店
Pacific Hotel 金门大酒店
Park Hotel 国际饭店
Peace Hotel 和平饭店
Radisson Hotel Shanghai New World
上海新世界丽笙大酒店92 A4
Ramada Plaza

南新雅华美达大酒店......93 B5 Seventh Heaven Hotel 七重天宾馆......94 B4 Sofitel Hyland Hotel 海仑饭店95 B4 Westin Shanghai 威斯汀大饭店...96 C5

TRANSPORT (pp225-34) Buses to Moganshan

buses to mogalisman	
开往莫干山的长途汽车	B1
Dragonair 港龙航空99	B6
Huangpu River Cruise Dock	
黄浦江游览码头100	D5
Jinling Donglu Dukou (ferry to Pŭdō	ng)
金陵东路渡口101	D5
Shanghai Port Wusong Passenger	
Transport Centre Ticket Office	
上海港吴淞客运	
中心售票处102	D5
Train Ticket Office	
火车票预售处103	C3
Train Ticket Office	
火车售票处104	B6
Train Ticket Office	
火车票预售处105	D5
Virgin Atlantic 维珍航空(see	77)

lyplanet.com

lonelyplanet.com

THE BUND'S STANDOUT BUILDINGS

For a leisurely tour past the Bund's signature architectural chunks, take the Walking Tour (p66).

Lording it over the corner of East Nanjing Rd and the Bund, the landmark Peace Hotel at No 20, constructed between 1926 and 1929 (and closed for belated renovations at the time of writing), was built as the Cathay by Victor Sassoon, and originally occupied only the 4th to 7th floors of the Sassoon house. It wasn't for the hoi polloi, with a guest list running to Charlie Chaplin, George Bernard Shaw and Noel Coward, who penned Private Lives here in four days in 1930 when he had the flu. Sassoon himself spent weekdays in his personal suite on the top floor with 360-degree views. Even if you are not a guest, pop into the wonderful lobby (only half its original size) and visit the famous ballroom with its sprung floor. The main east entrance (next to the Citibank sign) is no longer in use, but there are still some nice Art Deco touches around it. The hotel was renamed the Peace Hotel in 1956, and later used by the Gang of Four as a base during the Cultural Revolution.

Known as the 'Old Lady of the Bund', the *North China Daily News* (No 17) ran from 1864 to 1951 as the main Englishlanguage newspaper in China and the mouthpiece of the municipality commission. Glance above the central windows for the paper's motto. Today the building is again home to American Insurance International, the first of the Bund's original tenants (who left en masse in 1949) to return to its former home. The current building was completed in 1923.

Three buildings down, the Customs House (No 13) was erected in 1925 as one of the most important buildings on the Bund. Capping the building is a clock face and 'Big Ching', a bell modelled on London's Big Ben. The bell was dismantled in the Cultural Revolution and replaced by loudspeakers that blasted out revolutionary slogans and songs. The clockworks were restored in 1986 for the visit of Queen Elizabeth II. The previous Customs House was a Tudor mansion built on the remains of a Chinese-style building, which fell victim to the Small Swords Rebellion in 1853. The original customs jetty stood across from the building, on the Huangpu River.

Adjacent to the Customs House, the Hongkong and Shanghai Banking Corporation building was constructed in 1923, when it was the second-largest bank in the world and 'the finest building east of Suez'. One of the pair of bronze lions that once guarded the entrance can now be found in the **Shanghai History Museum** (p92). The bank was first established in Hong Kong in 1864 and in Shànghǎi in 1865 to finance trade, and soon became one of the richest in Shànghǎi, arranging the indemnity paid after the Boxer Rebellion. The building now houses the Pudong Development Bank and several offices. Enter and marvel at the beautiful mosaic ceiling, featuring the 12 zodiac signs and the world's eight great banking centres. If you'd like to take a break, try Bonomi Café on the 2nd floor inside; exit and re-enter using the north entrance.

The city's most famous bastion of British snobbery, the Shanghai Club (No 2) had 20 rooms for residents, but its most famous accoutrement was its bar – at 33m said to be the longest in the world. Foreign businessmen would sit here according to rank (no Chinese or women were allowed in the club), with the taipans (foreign heads of a business) closest to the view of the Bund. The building has long been empty and hosts film crews shooting period movies while awaiting redevelopment.

Monument to the People's Heroes (人民英雄

纪念塔; Rénmín Yīngxióng Jiniàntǎ), underneath which is the **Bund History Museum** (外滩 历史纪念馆; Wàitān Lìshǐ Jiniànguǎn; admission free; ② 9am-4pm), undergoing renovation at the time of writing.

BUND MUSEUM Map p62 外滩博物馆 Wàitān Bówùguǎn 1 East Zhongshan No 2 Rd; 中山东二路1号; M East Nanjing Rd

The modest museum at the Meteorological Signal Tower (外滩信号台; Wàitān Xìnhào Tái; also called the Gutzlaff Signal Tower) only contains a small scattering of ground-floor historical photographs. Originally a wooden tower, this version was built in 1907 as a meteorological relay station set up by the tireless Shànghǎi Jesuits. The tower was moved southeast by 22.4m in the mid 1990s. Head up the staircase to the 2nd floor where a bar (Atanu; p182) has cashed in on the monuments' unique character and spot-on views from its terrace a further floor above.

HUANGPU RIVER CRUISE Map p62 黄浦江游览 Huángpǔ Jiāng Yóulǎn 窗 6374 4461; 219-239 East Zhongshan No 2 Rd;

中山东二路219-239号; M East Nanjing Rd The Huangpu River offers staggering views of the Bund and riverfront activity. Most tour boats depart from the docks on the south end of the Bund, near East Jinling Rd, where tickets can be purchased; popular 30-minute cruises also depart hourly from the Pearl Dock (明珠码头; Mingzhū Mǎtou; Map p90; 1 Century Ave) in Lùjiāzuǐ.

The river trip is big business with a medley of operators offering cruises. Tickets vary in price and can come in as low as Y35/50 for the one-hour day/night cruise

top picks

IT'S FREE

Hard up in Huángpů? Fill your time with these five freebies:

- Marvel at the masonry on the Bund (p61).
- Join the Saturday tour of the outstanding Bibliotheca Zi-Ka-Wei (p125).
- Peruse the Bund Historical Museum (opposite) in Huangpu Park.
- Size up Chinese art at 50 Moganshan Road Art Centre (p96).
- Saunter round the French Concession (p78) or take any one of our comprehensive walking tours (listed after each neighbourhood).

to Yangpu Bridge (杨浦大桥; Yángpǔ Dàqiáo), but many other operators charge Y50/70 for the same cruise. Other boat trips lasso in both Yangpu Bridge and Nanpu Bridge (南 浦大桥; Nánpǔ Dàqiáo). The three-anda-half hour cruise up to the mouth of the Yangtze River at Wúsōngkǒu (吴淞口) costs from Y90 (or Y120 with refreshments).

Depending on your enthusiasm for loading-cranes, the night cruises are more scenic, though the boat traffic during the day is interesting. Departure times vary depending on which trip you take, but there are generally morning, afternoon and evening departures; boats to Wúsōngkǒu generally leave at 2pm.

ROOM WITH A VIEW GALLERY Map p62 顶层画廊 Dingcéng Huàláng 窗 6352 0256; www.topart.cn; 12th fl, 479 East

圖 6552 0256; www.topart.cn; 12th fl, 479 East Nanjing Rd; 南京东路479号12层; admission free; M East Nanjing Rd

Art critic Wu Liang conceived of this trendy space atop a department store for showcasing contemporary artworks and the output of up-and-coming artists. An accessible and successful combination, the gallery doubles as an image-conscious loft-bar where the tried and trusted blend of alcohol and art gets the nod from Bohemians city-wide.

SHANGHAI GALLERY OF ART Map p62 沪申画廊 Hùshēn Huàláng

⑥ 6321 5757; www.threeonthebund.com; 3rd fl, Three on the Bund, 3 East Zhongshan No 1 Rd; 中 山东1路3号外滩三号3层; M East Nanjing Rd Shànghǎi's handiest (and perhaps trendiest) art gallery finds itself sandwiched between two floors at Three on the Bund, and introduces you to Shànghǎi's effortless marriage of contemporary art and *haute couture*. Pop in for glimpses of high-brow and conceptual Chinese art, and a taste of the gallery's rarefied atmosphere and manifestly exclusive inclinations.

SHANGHAI MUSEUM OF NATURAL HISTORY Map p62

上海自然博物馆 Shànghải Žirán Bówùguǎn 窗 63213548;260East Yan'an Rd;延安东路260号; admission Y5; 登 9am-4.30pm (last tickets sold 3.30pm) Tue-Sun; M East Nanjing Rd Located in the former Cotton Exchange Building (built in 1923), the exhibits at this dusty and gloomy museum are based on the former collection of the British Royal Asiatic Society. The most intriguing exhibits are the Ming dynasty mummies excavated from Dapuqiao and Xietu Rds. A traipse through the museum turns up numerous original features, including its tiled floor, cornices, ironwork and the occasional glint of stained glass.

OLD SHÀNGHĂI STREET NAMES

The naming of streets in Shànghǎi once depended on which concession they belonged to, French or English, except for the central area of the city where the streets were given the names of Chinese cities and provinces. While the foreign names have disappeared, streets named after Chinese places have been retained: those named after other Chinese cities are oriented east–west and those named after provinces north–south. Below are some of Shànghǎi's former street names:

Now	Then
East Ya'nan Rd	Edward VII Ave
Fanyu Rd	Columbia Rd
Fenyang Rd	Rue Pichon
Gaolan Rd	Rue Corneille
Guangdong Rd	Canton Rd
Huaihai Rd	Ave Joffre
Jiangsu Rd	Edinburgh Rd
Jinling Rd	Ave Foch
Jinshan Rd	Astor Rd
Tongren Rd	Hardoon Rd
West Nanjing Rd	Bubbling Well Rd
Xiangshan Rd	Rue Moliere
Xinhua Rd	Amherst Rd

The museum's former chairman, the gangster **Du Yuesheng** (p28), built the dramatic red-brick building across East Yan'an Rd as the Chung Wai Bank (with a private bullet-proof elevator).

BUND SIGHTSEEING TUNNEL Map p62 外滩观光隧道 Wàitān Guānguāng Suìdào 窗 5888 6000; 300 East Zhongshan No 1 Rd; 中山东一路300号; one way/return Y35/45; 论 8am-10.30pm summer & 8am-10pm winter; M East Nanjing Rd

A 647m voyage with entertainment from budget effects, garish lighting and dreadful props, the Bund Sightseeing Tunnel is a transport mode that guarantees to get you to Pùdōng in an altered state. Stepping from the trains at the terminus, visitors are visibly nonplussed, their disbelief surpassed only by those with return tickets. A combined ticket includes the excellent **China Sex Culture Museum** (p91) and other attractions Pǔdōng-side.

THE BUND & AROUND Walking Tour

1 Broadway Mansions The brick pile of Broadway Mansions (p193) gauntly rises north of Suzhou Creek, not far from the Russian Consulate-General and the Astor House Hotel (p193). Head south over Waibaidu Bridge (Garden Bridge) – over which trams used to glide – with Huangpu Park (p61) to your east.

2 Bank of China Building South of the former British Consulate at No 33 and standing on the site of the former German Club Concordia, the imposing **Bank of China Building** (No 23) was built in 1937. It's a striking architectural melange of New York/Chicago style later topped with a blue Chinese roof and decorated with Chinese motifs. Check out the modern-style Chinese lions in front.

3 Peace Hotel Shut at the time of writing for long-overdue restoration, the **Peace Hotel** (p192) next door was once the most luxurious hotel in the Far East and remains an Art Deco masterpiece. If the hotel has reopened, explore the lobby and the interior for period effects.

4 Bund 18 A assortment of high-profile tenants has occupied **Bund 18** (外滩十八号; Wàitān Shíbāhào), originally the Chartered Bank of India and Australia, but it's so exclusive it's virtually a ghost town. A boutique café is on the ground floor. Seventh-floor **Bar Rouge** (p182) is only open in the evening, but has excellent views of Pǔdōng and the straining Atlas figures holding up the roof of the adjacent former home of the *North China Daily News*.

5 Hongkong & Shanghai Banking Corporation Next door to the standout **Customs** House (p64) rises the distinctive Hongkong & Shang-

WALK FACTS

Start Broadway Mansions (M East Nanjing Rd) End East Nanjing Rd Distance 3km Duration Two hours Fuel stop Bund 12 Café (p183)



NAVIGATING SHÀNGHĂI ON FOOT

Unlike in other Chinese cities where street signs are in Chinese (sometimes accompanied by Pinyin), all street signs in Shànghǎi display the name of the road in Chinese and its English translation. Throughout this book we have used road names as they appear on street signs, to aid navigation on foot.

Even so, understanding a little Chinese will help make getting around easier. It is also useful to refer to the detailed map section at the back of this book, where many roads are labelled with Chinese characters. We have also frequently added road names in Chinese in the text to assist you in your journey around town.

By far the majority of roads in Shànghǎi are affixed with the word $l\dot{u}$ (路), which means 'road', as in Huashan Lu (Huashan Rd). Occasionally the word *ji*ẽ (街) is used, which means 'street', as in Menghua Jie (Menghua St). The other convention you may see is *dàdào* (大道), which means 'avenue' or 'boulevard', as in Shiji Dadao (Century Ave). Alleys are called *làng* (弄).

Many road names are also compound words that place the road in context with others in the city, by using the points of the compass. These compass points (including central):

north	北
south	南
east	东
west	西
central	中
	south east west

So Nanjing Donglu (南京东路) literally means East Nanjing Rd, while Huaihai Zhonglu (淮海中路) means Central Huaihai Rd. Other words you may see are *huán* (环; ring, as in ring road) and numbers, such as Ruijin Erlu (瑞金二路), or Ruijin No 2 Rd.

hai Banking Corporation (p64) building at No 12, with its fabulous interior mosaics.

6 Shanghai Club Walking further south past Three on the Bund (p150) brings you to the former Shanghai Club (p64) at No 2, where Shànghǎi's exclusive coterie of British tycoons would rub shoulders and compare mind-boggling fortunes over champagne.

7 Meteorological Signal Tower Past the McBain Building at No 1 and just across from the overpass, the 49m-tall Meteorological Signal Tower (p64) was originally built in 1908 opposite the French consulate. A bar can be found on the 2nd floor, with seating on the terrace overlooking choice views.

8 St Joseph's Church Walk west along East Yan'an Rd; 延安中路), before strolling south along South Sichuan Rd to the Gothic spires of St Joseph's Church (若瑟堂; Ruòsè Táng; 36 South Sichuan Rd). The French church was consecrated in 1862 and is now surrounded by a school, through which you can occasionally gain access.

9 Golden Cage Heading north up Central Sichuan Rd, pop in and examine the splendid gold ceiling mosaics and stunning stained glass of the former **Golden Cage** at No 93 on the corner with Guangdong Rd (广东路), once home to

the captive concubines of a colourful Chinese entrepreneur. At Fuzhou Rd (福州路) head east to look at the **Tudor building** at No 44, the former offices of Calbeck Macgregor & Co.

10 Metropole Hotel Backtrack west until you reach the corner of Fuzhou Rd and Central Jiangxi Rd (江西中路), where the complimentary architecture of Hamilton House (福州大 楼; Fúzhōu Dàlóu) and the Metropole Hotel (新城 饭店; Xīnchéng Fàndiàn), both built around 1934 on the orders of Victor Sassoon, create an engaging balance.

11 Trinity Cathedral Turn north onto Central Jiangxi Rd past the Bank of Communications at No 200 – pop in and see the marble interior – to the corner of Hankou Rd (汉口路). The red-brick building on the northwest corner is the Trinity (athedral (1869), known to the Chinese as the Red Temple (红庙; Hóng Miào), due to be surrounded by an open plaza.

12 Guangdong Development Bank

Walk east along Hankou Rd, once a street of publishers and presses. At the corner with Sichuan Rd lies the elegant portico of the Guangdong Development Bank, formerly the Joint Savings Society Bank (1928) and designed by Ladislaus Hudec (p42). Walking north brings you to East Nanjing Rd (南京东路).

lonelyplanet.com

RENMIN SQUARE AREA 人民广场

Every communist metropolis worth its salt has an imposing public square at its heart, and Shànghǎi has Renmin Square (Rénmín Guǎngchǎng; Map p62), aka 'People's Square'. Although Shànghǎi has no clearly defined focal point, the square – especially as Lines 1 & 2 of the metro intersect here at the city's busiest subway junction – serves as an acknowledged geographic and cultural hub and centre of gravity.

Much less austere and regimented than Běijīng's crypto-Stalinist Tiananmen Square, Renmin Square is free of the rigid geometry and paranoia of the capital's more notorious rectangle, but crowds can be intense. By avoiding its monumental symmetry, Renmin Square is also far more relaxed than Tiananmen Square. Shànghǎi's essential shapelessness finds expression in Renmin Square's lack of clear equilibrium, while Tiananmen Square in many ways echoes the shape of the Forbidden City and the concentric ring-roads that radiate from it. Other crucial differences are that Renmin Square is overlooked by stratospheric skyscrapers (Tiananmen Square is not) and the square has emerged as a snazzy platform for culture, entertainment and the arts in Shànghǎi.

Renmin Square is also a fun place to relax and watch people strolling, flying kites and even waltzing in front of the musical fountain. Beneath the square lurk a huge subterranean shopping plaza and a warren of corridors

top picks

RENMIN SQUARE AREA

- Make it a day at the standout Shanghai Museum (right).
- Savour the elegant setting of the Shanghai Art Museum (p70).
- Catch up with current art trends at the zesty Shanghai Museum of Contemporary Art (MOCA Shanghai; p70).
- Whizz around Shànghǎi in the Virtual World at the Shanghai Urban Planning Exhibition Hall (p71).
- Catch a first-class performance at the Shanghai Grand Theatre (p175).

linking the two entrances of People's Square metro station.

The building anchoring the west of the square is the French-designed Shanghai Grand Theatre (p175), Shànghǎi's premier venue for the performing arts. To the northeast end of the square is the equally impressive Shanghai Urban Planning Exhibition Hall (p71). Sandwiched between the two is the austere Shanghai Government Building, while in the south of the square is the distinctive form of the Shanghai Museum (below). Overlooking all of this is the unique form of Tomorrow Square (p71). Housing the JW Marriott hotel (p201), the rocketing tower of Tomorrow Square is one of Shànghǎi's most electrifying edifices, by day or by night. Other lofty buildings on the periphery of the square include the UFO-topped Radisson Hotel Shanghai New World (p192) and the unimaginative Brilliance Shimao International Plaza.

Although its skyline is dominated by newgeneration five-star hotels, the occasional cheap hostel brings the exclusive area within reach of the frugal and budget-minded. See the Sleeping chapter (p191) for suggestions.

SHANGHAI MUSEUM Map p62 上海博物馆 Shànghǎi Bówùguǎn 窗 6372 3500; www.shanghaimuseum.net; 201 Renmin Ave; 人民大道201号; adult/student Y20/5; audio tour Y40 plus deposit Y500; 论 9am-5pm Mon-Fri (last entry 4pm), to 8pm

Sat; M People's Sq

Rocked slightly from its jealously guarded throne by the 2006 unveiling of Běijīng's tip-top Capital Museum, the monarch of China's museum world remains one of Shànghải's highlight sensations. Expect to spend half, if not most of, a day here. A primer of Chinese civilisation recounted via 120,000 exhibits, the intelligently designed museum guides you through the pages of Chinese history.

Before you go in, admire the exterior of the building. Designed to recall an ancient bronze *dĭng* (a three-legged food vessel used for cooking and serving), the building also echoes the shape of a famous bronze mirror from the Han dynasty, exhibited within the museum.

The most famous collection of the museum is the **Ancient Chinese Bronzes Gallery** (see the boxed text, p70). Pick up a museum floor-plan from the help desk prior to navigating the galleries.

TRANSPORT: THE BUND & EAST NANJING ROAD TO RENMIN SQUARE

Metro The Bund is a five-minute walk east from the East Nanjing Rd stop on metro line 2. People's Square is the main intersection between metro lines 1 and 2.

Bus Route 20 runs from the Bund to Renmin Square and on to Jing'an Temple; bus 42 goes from the Bund at Guangdong Rd to the French Concession, along Central Huaihai Rd, to Xujiahui and Shanghai Indoor Stadium; bus 64 goes to Shanghai train station from East Beijing Rd, near Central Sichuan Rd; bus 928 runs from Shanghai train station, past Broadway Mansions, along the Bund (Zhongshan Rd) to Shiliupu Wharf and Nanpu Bridge; bus 936 runs from Renmin Square to Pùdōng's Lùjiāzuǐ.

Ferry Goes to Lùjiāzuǐ in Pǔdōng from the south end of the Bund; see p231.

Bund Sightseeing Tunnel Runs from the Bund to Pǔdông's Lùjiāzuĭ, under the Huangpu River; see p66 for details. Tourist 'Train' Runs the length of East Nanjing Rd's pedestrianised section (tickets Y2) from Central Henan Rd to the Shanghai No 1 Department Store (p135).

Exhibits in the Ancient Chinese Sculpture Gallery range from stonework of the Qin and Han dynasties to Buddhist stucco sculpture, which was influenced by the Central Asian styles that travelled the Silk Road. Note that sculptures displayed were almost all painted, but only scraps of pigment survive. Carvings meditate predominantly on Sakyamuni Buddha, as well as images of his disciples, gentle Bodhisattvas and fiercelooking *lokapalas* (Buddhist protectors).

The Ancient Chinese Ceramics Gallery is one of the largest and most fascinating. Exhibits include 6000-year-old pottery from the Neolithic Songze culture excavated from just outside Shànghǎi, sāncǎi (polychrome) pottery of the Tang, and the enormous variety of porcelain ('china') produced by the Qing. Don't worry if you don't know your 'Ewer with overhead handles in doucai' from your 'Brush-holder with fencai design', it's all part of a luxurious learning curve. Many pieces originated at the Jingdézhèn kilns in Jiāngxī, one of the principal centres of ceramics production in China, where craftspeople perfected the vivid cobalt blues that first appeared in the Yuan dynasty. Look out for the Celadon Vase with Ancient Bronze Design (Qianlong period) and the delightful, white Ming dynasty déhuà statues of Guanyin, the Goddess of Mercy. Angled mirrors beneath each piece reveal the mark on the foot.

The **Chinese Painting Gallery** leads visitors through various styles of traditional Chinese art, with many pieces dwelling on idealised landscapes.

The **Calligraphy Gallery** is unfathomable for those who don't read Chinese, although anyone can enjoy the purely aesthetic balance of Chinese pen-artistry. The display covers everything from inscribed bamboo strips and Shang oracle bones to the various scripts such as seal script, official script, and the more abstract cursive script, a challenge to read even for Chinese, as it dispenses with many of the strokes.

The Ancient Chinese Jade Gallery reveals the transformation of jade use from early mystical symbols (such as the *bi*, or 'jade discs', used to worship heaven), through to ritual weapons and jewellery. Exhibit 414 is a remarkable totem, with an engraved phoenix carrying a human head. Bamboo drills, abrasive sand, and garnets crushed in water were used to shape some of the pieces, which date back over 5000 years.

When it comes to the **Coin Gallery** it's tempting to keep moving. But do look for the earliest coins on display, which are pierced with a hole so they could be carried by string; some older coins are shaped like keys or knives.

The Ming & Qing Furniture Gallery features rose and sandalwood furniture of the elegant Ming dynasty, and heavier, more baroque examples from the Qing dynasty. Several mock offices and reception rooms offer a glimpse of wealthy Chinese home life.

Save something for the Minority Nationalities Art Gallery, introducing you to the diversity of China's 55 non-Han ethnic groups, totalling some 40 million people. Displays vary from the salmon fish-skin suit of the Hezhen in Hëilóngjiāng, and the furs of the Siberian Oroqen, to the embroidery and batik of Guìzhōu's Miao and Dong, the Middle-Eastern satin robes of the Uighurs and the wild hairstyles of the former slave-owning Yi. Handicrafts include Miao silverware, Yi lacquer work, Tibetan *cham* festival masks and Nuo opera masks from Guìzhōu.

THE BUND & EAST NANJING ROAD

THE BUND & EAST NANJING ROAD

The audio guide is well worth the extra Y40 (Y500 deposit, or your passport). It highlights particularly interesting exhibits and has good gallery overviews and general background information. Photos (without a tripod) can be taken in most halls, except those with painting and calligraphy.

The excellent museum shop sells postcards, a rich array of books and faithful replicas of the museum's ceramics and other pieces. There are a few overpriced shops and teahouses inside the museum, as well as an attached snack bar, cloakroom and an ATM. Seats are provided outside galleries on each floor for when museum lethargy strikes.

SHANGHAI ART MUSEUM Map p62

上海美术馆 Shànghǎi Měishùguǎn ☎ 6327 4030; 325 West Nanjing Rd; 南京西路 325号; adult/student Y20/10; 🕅 9am-5pm (last entry 4pm); M People's Sq

Venue of the Shanghai Biennale (p18), this excellent museum is worth a visit for its location within the former British racecourse-club

building next to Renmin Park. Refreshingly cool in summer, the interior galleries arranged over three floors – are perfectly suited to appreciating art, with wellilluminated alcoves and a voluminous sense of space. It's also worth noting the ceiling details and other period features, including the horse-head design on the balustrades and the Art Deco chandeliers, original to the 1933 building. A variety of art exhibitions and retrospectives are held here, ranging from modern oils to traditional art. Despite the number of foreign visitors, English captions are sporadic at best and the audio tour doesn't come in English.

SHANGHAI MUSEUM OF **CONTEMPORARY ART** (MOCA SHANGHAI) Map p62

上海当代艺术馆 Shànghǎi Dāngdài Yìshùguǎn 窗 6327 9900; Renmin Park; 人民公园; adult/ student Y20/10, rates vary depending on exhibition; 🕎 9am-5pm; M People's Sq A recent opening that has grabbed the bull by the horns on steering the world contem-

porary art scene to Shànghǎi, this nonprofit museum collection has an all-glass home

BRONZES IN THE SHANGHAI MUSEUM

The Shanghai Museum is famed worldwide for its collection of bronzes, some of which date from the 21st century BC. China reached the apex of bronze production in the late Shang (1700-1100 BC) and Western Zhou (1100-771 BC) dynasties, though a second flowering blossomed during the Middle Spring and Autumn (722-481 BC) and Warring States (453-221 BC) periods.

When appreciating the bronzes, remember that they would have originally been a dazzling golden colour. Oxidisation has given them their characteristic dull green patina.

Their remarkable range of shapes and versatility is striking, revealing the significance of bronze in ritual ancestor worship and, later, everyday life. Vessels range in shape from hú (wine bottle), jué (wine pourer with spout), qū (goblet), bēi (wine jar), zūn (wine vessel), yān (steamer), quǐ (round food vessel used for rice and grain), pán (water vessel) and assorted wine pots known as zhī, hé and yǒu. The hooks visible on several pots originally supported a cloth bag for filtering hot wine, one reason why hot-water bowls and steamers are so common.

The most important ritual bronzes are ding (three- or four-legged food vessels used for cooking and serving). The number of ding an official was allowed strictly depended on imperial rank. Some ceremonial bronzes are vast, such as the 200kg ding on display.

Decoration is an intrinsic element of their beauty. The most common design is the stylised animal motif, depicting dragons, lions and the phoenix. This was replaced in the 10th century BC by zigzags (representing thunder) and cloud designs, and later, geometric shapes. Subsequently, decoration spread to finlike appendages, studs and relief carvings. As bronzes lost their ritual significance, decorative scenes from daily life made an appearance. Later still, stamped moulds, lost wax techniques and piece moulds enabled designs to become ever more complex.

An especially creative use of bronze is evident in the zhōng (bells), each of which produces two notes. Up until the Han dynasty (206 BC-AD 220), bronze bells were China's chief musical instrument; traditional bell concerts are still held occasionally in Shanghai. Other examples of bronze use include 3000-year-old weapons such as dao (daggers), yuè (axes) and máo (spears and swords) forged from two metals. Also displayed are bronzes collected from minority nationalities such as the Yi from southwest China, with their characteristic ox motifs, the Ba from Sichuān, the Central Asian Xiongnu (Kushan), with their camel and tiger motifs, and bronze drums from Guangxi.

to maximise natural sunlight (when it cuts through the constant clouds), a tip-top location in Renmin Park (below) and a fresh, invigorating approach to exhibiting contemporary international art works. Visitors are guided up a sweeping ramp inside the museum, but the lack of seats could well be a ploy to get visitors into the red-and-black themed café with terrace on the top floor.

RENMIN PARK Map p62 人民公园 Rénmín Göngyuán

admission Y2; (*) 6am-6pm; M People's Sq Occupying the site of the old settlement racecourse (built in 1862), which was a holding camp during WWII, Renmin Park is a green refuge from Shànghǎi's fumeridden roads, with its Shanghai Museum of Contemporary Art (MOCA; opposite) and pond-side bar, Barbarossa (p182), all overlooked by Tomorrow Square, the Shanghai Art Museum and the Park Hotel. If vou're in Shànghǎi in June, join the photographers ringing the gorgeous pink lotuses that flower in the pond.

SHANGHAI URBAN PLANNING **EXHIBITION HALL** Map p62

城市规划展示馆 Chéngshì Guīhuà Zhǎnshìguǎn @ 6318 4477; 100 Renmin Ave; 人民大道100号; admission Y40, audio tour in English Y40; 🕅 9am-5pm Mon-Thu (last entry 4pm), 9am-6pm Fri-Sun (last entry 5pm); M People's Sq

Urban Planning Exhibition Halls - where the creaking cities of yore are redesigned by developers into fabulous metropolitan visions – are all the rage in New China (Běijīng has one). It's pitched as a tourist attraction, but this is really just a massively optimistic self-appraisal. Most Western visitors are in town to see how the city used to be rather than how it may be, but the diorama of the Shànghǎi of the future on the third floor is worth a circuit, while the brilliant (albeit self-congratulating) Virtual World 3-D wraparound tour of Shànghǎi is a dizzying computer-simulated tour. Balancing it all out are photos of 1930s Shànghǎi and historic maps, and topping it off is a café and observation lounge. Exit the building through a basement street of mock 1930s cafés.

TOMORROW SQUARE Map p62 明天广场 Míngtiān Guǎngchǎng

399WestNanjingRd;南京西路399号; M People'sSg This stupendous tower – designed by John Portman & Associates and completed in

October 2003 - seizes the Shànghǎi zeitgeist with dramatic aplomb. Resembling a sci-fi corporation headquarters, the stratospheric building is given further lift by the stylistic awkwardness of nearby rivals: chiefly the Radisson Hotel Shanghai New World, which looks like a gigantic UFO has swivelled down from the sky to screw itself onto its roof. Tomorrow Square houses Shànghǎi's highest serviced apartments while the lobby of the JW Marriott Tomorrow Square (p201) debuts on the 38th floor. Pop up to put Renmin Square in the proper perspective.

PARK HOTEL Map p62 国际饭店 Guójì Fàndiàn

170 West Nanjing Rd; 南京西路170号; M People's Sg Designed by Hungarian architect Ladislaus Hudec and erected as a bank in 1934, the Park Hotel (p193) was Shànghǎi's tallest building until the 1980s, when shoulder-padded architects first started squinting hopefully in the direction of Pùdong. Back in the days of yore when building height had a different meaning, it was rumoured your hat would fall off if you looked at the roof. Peruse the lobby for its Art Deco overture and wander further east along Naniing Rd to the Pacific Hotel (p193), formerly the China United Apartment Building, also equipped with some lovely lobby details.

Other Sights

Opened in 1936, the Shanghai No 1 Department Store (p135) was formerly known as the Sun Company and was one of East Naniing Rd's big department stores (with Wing On, Sun Sun and Sincere) and the first equipped with an escalator.

The Moore Memorial Church (沐恩堂; Mù'ēn Táng; Map p62; 316 Central Xizang Rd), designed by Ladislaus Hudec, is the standout red-brick Christian edifice east of Renmin Square.

West of the Park Hotel (above), the Grand Theatre (大光明电影院; Dàguāngmíng Diànyǐngyuàn; Map p62; 216 West Nanjing Rd) is a further Art Deco veteran, also designed by Hudec and is Shànghǎi's premier 1930s theatre.

The waxworks at Madame Tussauds (上海 杜莎夫人蜡像馆; Shànghǎi Dùshā Fūrén Làxiàngguǎn; Map p62; adult/child Y120/80, 2 adults plus 1 child Y260) are largely aimed at locals and cost a lot, but could make do when one of Shànghǎi's notorious summer downpours inundates town.

70

lonelyplanet.com

OLD TOWN 南市

Drinking p184; Eating p153; Shopping p136

Known to Shànghǎi locals as Nán Shì (Southern City), the Chinese Old Town is the most traditionally Chinese area of Shànghǎi, along with Qībǎo (p118). With most of historic Shànghǎi only dating as far back as the mid-19th century, the Old Town has long been an intriguing catchment area of old-fashioned textures, tatty charm and musty temples, although sifting the genuine from the repro is tricky. Developers are rolling up their sleeves to drag the throwback into the modern age for the World Expo and swathes have been felled (at the time of writing the western part of Daiing Rd resembled Grozny c1995; ie flattened). But for glimpses of old

Shànghǎi – that of balng ku resembled die Shànghǎi – that of the Chinese not the foreigners – the Old Town backstreets with their crowded lanes, dark alleyways and hanging laundry are the places to explore.

Before Shànghǎi fully came of age, the town was just one of many small market towns strung out along the eastern seaboard of China. The circular layout of the Old Town still reflects the footprint of its old 5km-long city walls, flung up to defend against marauding Japanese pirates. The 16th-century city wall was eventually torn down in 1912 but the bastion's outline can be seen in the circular path of Renmin Rd and Zhonghua Rd. Central Fangbang Rd was once a canal running through the centre of the town from a small harbour at the eastern Dongpu Gate (Dongpu Mén). Market streets like Daiing Rd retain a gritty and frayed persona at odds with dandy Huaihai Rd a short stroll away.

top picks

- Explore the traditional Chinese Yuyuan Gardens (below), but avoid the weekend surge.
- Join our Old Town Walking Tour (p77) for a journey through the Old Town's backstreets.
- Discover the exquisite gilded statue of Guanyin at the charming Chenxiangge Nunnery (opposite).
- Cross yourself at Dongjiadu Cathedral (p75) one of Shànghǎi's most eminent Catholic monuments.
- It's always tea time at the fab Old Shanghai Teahouse (p184).

Most visitors come to the Old Town to battle the crowds at the traditional Chinese Yuyuan Gardens (below) before downing a pot of Chinese tea, haggling at the attached bazaar and sifting hopefully through knick-knacks at Dongtai Rd Antiques Market. Temple watchers will make a beeline to the Old Town for its assortment of modest Confucian, Taoist, Buddhist and Muslim places of worship. The Old Town's rickety, narrow streets house few hotels and transport is far from ideal, so few travellers overnight in the district.

YUYUAN GARDENS & BAZAAR Map p74

豫园、豫园商城 Yùyuán & Yùyuán Shāngchéng adult/child Y30/10; 论 8.30am-5.30pm (last tickets sold at 5pm)

With its shaded alcoves, glittering pools churning with carp, pavilions, pines sprouting wistfully from rockeries, whispering bamboo, jasmine clumps, stony recesses and roving bands of Japanese tourists, the Yuvuan Gardens are one of Shànghǎi's topnotch sights. With over 1000 visitors daily, securing an early morning visit, if possible, is advisable. See p218 for further notes on Chinese gardens. The adjacent bazaar is arguably tacky, but great for a browse, if you can ignore the surrounding sales roar. Look out for the *lāvánapiàn* (拉洋片) performer, a fashionable form of entertainment in 1920s Shànghǎi. Weekends at both the gardens and the bazaar can be overpowering.

The Yuyuan Gardens were founded by the Pan family, who were rich Ming dynasty officials. The gardens took 18 years (from 1559 to 1577) to be nurtured into existence, only to be ransacked during the Opium War in 1842, when British officers were barracked here, and again during the Taiping Rebellion, this time by the French in reprisal for attacks on their nearby concession. Today the gardens have been restored and are a fine example of Ming garden design - if you can see through the camera-wielding crowds that blot them out, that is. Though the gardens are small, they seem much bigger due to an ingenious use of rocks and alcoves. The spring and summer blossoms bring a fragrant and floral aspect to the gardens, especially in the heavy petals of its magnolia grandiflora, Shànghǎi's flower. Other

trees include the Luohan pine, bristling with thick needles, willows, gingkos and cherry trees.

The rockeries, resembling outsized pumice stones inexpertly cemented together, can seem wan and washed-out, especially in grey weather. The garden just to the west of the **Chamber of Ten Thousand** Flowers (万花楼; Wànhuā Lóu) is more pleasantly arranged. Also note some of the Old Town's traditional dwellings overlooking the gardens.

A handy map depicting the layout of the gardens can be found just inside the entrance. Keep an eye out for the Exquisite Jade Rock (玉玲珑; Yù Línglóng), which was destined for the imperial court in Běijing until the boat sank outside Shànghǎi, and the Hall of Heralding Spring (点春堂; Diǎnchūn Táng), which in 1853 was the headquarters of the Small Swords Society (which may have been one reason why the gardens were spared revolutionary violence in the 1960s). Note also the beautiful stage, dating from 1888, with its gilded carved ceiling and excellent acoustics. The two shiny pavilions in the eastern corner were only added in 2003. Try to ignore the intrusive costume hire.

Next to the entrance to the Yuyuan Gardens is the Mid-Lake Pavilion Teahouse (湖 心亭; Húxīntíng; 密 8.30am-9.30pm), once part of the gardens and now one of the most famous teahouses in China, visited by Queen Elizabeth II and Bill Clinton among others. The zigzag causeway is designed to thwart spirits (and trap tourists), who can only travel in straight lines. Buy a packet of fish food (Y2) and enjoy the sight of dozens of thrashing koi.

Surrounding all this is the restored bazar area, where scores of speciality shops and restaurants – including the Nanxiang Steamed Bun Restaurant (p154) – jostle over narrow laneways and small squares in a mock 'ye olde Cathay' setting. It's a little bit of a Disneyland version of historical China, but if you can handle the surging crowds it makes a great stop for lunch and a spot of souvenir shopping.

Just outside the bazaar is **Old Street** (老街; Lǎo Jiē), known more prosaically as Central Fangbang Rd, a busy street lined with souvenir and curio shops and teahouses.

TEMPLE OF THE TOWN GODS Map p74 城隍庙 Chénghuáng Miào admission Y10; ⊗ 8.30am-4.30pm

Chinese towns traditionally came with a Taoist Temple of the Town Gods, but many fell victim to periodic upheaval. Originally dating to the early 15th century, this particular temple was badly damaged during the Cultural Revolution and later restored. Note the fine carvings on the roof as you enter to the main hall, dedicated to Huo Guang, a Han dynasty general, flanked by rows of effigies representing both martial and civil virtues. Exit the hall north and peek into the multi-faith hall on your right dedicated to three female deities, Guanyin (Buddhist), Tianhou and Yanmu Niangniang (Taoist). Gazing fiercely over offerings of fruit from the rear hall is the red-faced and bearded Town God himself.

CHENXIANGGE NUNNERY Map p74 沉香阁 Chénxiāng Gé 29 Chenxiangge Rd; 沉香阁路29号; admission Y5; ⑦ 7am-4pm

Sheltering a community of around 40 darkbrown clothed nuns from the chénhǎi (Sea of Dust) - what Buddhists call the mortal world, but which could equally refer to Shànghǎi's murky atmosphere - this gorgeous yellow-walled temple is a tranguil portal to a devout existence far from the city's frantic temporal realm. The Hall of Heavenly Kings (天王殿; Tiānwáng Diàn) envelops an arrangement of four gilded Heavenly Kings and a slightly androgynous form of Maitreya. The sacred aura is completed by the muttering of prayers and chanting of hymns filling the Great Treasure Hall (大雄宝 宝殿; Dàxióng Bǎodiàn), where a statue of Sakyamuni (Buddha) is flanked by two rows of nine luóhàn (arhat). The rear courtyard is lovingly decked out with flowers, pines and

TRANSPORT: OLD TOWN

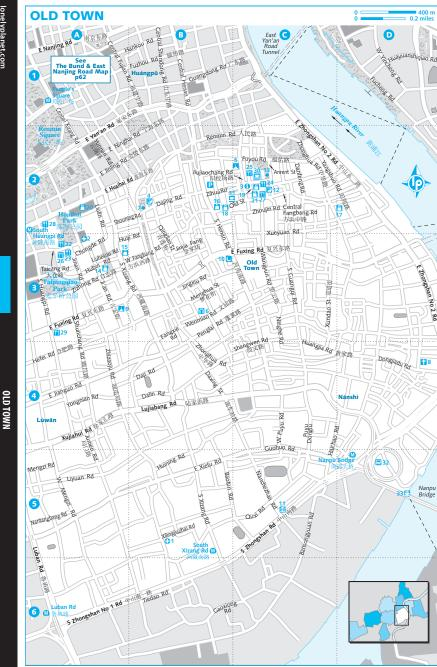
Bus Route 11 circles the Old Town, following Renmin Rd and Zhonghua Rd; bus 66 travels along Henan Rd, connecting the Old Town with East Nanjing Rd; bus 930 runs from Renmin Sq down South Xizang Rd to near Dongtai Market and then along Renmin Rd, around the Old Town.

Metro The nearest metro station to the Old Town is East Nanjing Rd on metro line 2, from where it is a good 15-minute walk to the Yuyuan Gardens. When metro line 8 is completed, its stations west of the Old Town will be closer. At present, taking a taxi (p232) for about Y11 is the most convenient option.

OLD TOWN

73





ornamental trees, while a sign reading 'This way up to the Guanyin Tower'(观音楼; Guānyīn Lóu; admission Y2; (*) 7am-3pm) guides you to the temple's signature sight – a glittering effigy of the compassionate goddess carved from chenxiang wood (Chinese eaglewood) and seated lalitasana.

CONFUCIAN TEMPLE Map p74 文庙 Wén Miào

215 Wenmiao Rd: 文庙路215号; admission Y10; 9am-5pm (last entry 4.30pm)

Most historic Chinese towns worth their salt boast a temple dedicated to Confucius, although the iconoclastic spasms of the Cultural Revolution left many battered and bruised. A modest and pretty retreat, this well-tended temple to the dictum-coining sage is cultivated with acers, pines, magnolias and birdsong. Originally dating to 1294, when the Mongols held sway through China, the temple moved to its current site in 1855, at a time when Christian Taiping rebels were sending much of China skywards in sheets of flame. The layout is typically Confucian, its few worshippers complemented by ancient and venerable trees, including a 300-year-old elm. The towering Kuixing Pavilion (Kuíxīng Gé) in the west is named after the God of the Literati. The main hall for worshipping Confucius is the twin-eaved Dacheng Hall (Dachéng Dian), complete with a statue of the sage outside.

OLD TOWN

INFORMATION Shanghai Dental Medical Centre 上海口腔医疗中心 (第九人民医院) Shuguang Hospital 曙光医院......2 A3 Tourist Information & Service Centre D 旅游咨询会务中心......3 C2 SIGHTS (pp72-7) Baiyun Temple 白云观......**4** B2 Chenxiangge Nunnery 沉香阁.......5 C2 Confucian Temple 文庙.......6 B3 Daiing Pavilion 大境阁..... 7 B2 Dongjiadu Cathedral 董家渡教堂<mark>8</mark> D4 Fazangjiang Temple 法藏讲寺......9 A3 Mid-Lake Pavilion Teahouse 湖心亭.. Peach Garden Mosque 小桃园清真寺10 B3 Shanghai Museum of Folk Collectibles 上海民间收藏品陈列馆......11 C5 Temple of the Town Gods 城隍庙. 12 (2

The magnolia grandiflora on either side of its main door is garlanded with ribbons left by the devout. In line with Confucius championing of learning, a busy secondhand book market of (largely Chinese language) books is held in the temple every Sunday morning.

DONGJIADU CATHEDRAL Map p74 董家渡教堂 Dǒngjiādù Jiàotáng

175 Dongjiadu Rd; 董家渡路175号; admission free Just outside the Old Town, this magnificent and now restored cathedral is Shanghai's oldest church, built by Spanish Jesuits in 1853. A splendid sight, the church was located within a famously Catholic area of Shànghǎi and is generally open if you want to view the interior.

SHANGHAI MUSEUM OF FOLK COLLECTIBLES Map p74

上海民间收藏品陈列馆 Shànghǎi Mínjiān Shōucángpǐn Chénlièguǎn 1551 South Zhongshan Rd; 中山南路1551号; 🖻 6313 5582; admission Y4; 🕑 9am-4pm Housed in the magnificent Sanshan Guildhall, built in 1909, this fascinating museum allows an exploration of Shanghai via the medium of collectibles, from cigarette lighters to ceramics and cruelly exquisitelooking miniature shoes for bound feet. Take time to enjoy the guildhall's contours and traditional layout.

Yuyuan Gardens & Bizarre	Café Transat 香啡阁23 A3
豫园、豫园商城13 C2	City Shop 城市超市(see 20)
	Green Wave Gallery
SHOPPING 💾 (pp136-7)	绿波廊酒楼24 C2
Chaterhouse(see 20)	Nanxiang Steamed Bun Restaurant
Chine Antiques(see 14)	南翔馒头店25 C2
Dongtai Road Antique Market	Spice Market 东南亚餐厅26 A3
东台路古玩市场14 A3	Sōngyuèlóu 松月楼27 C2
Flower, Bird, Fish & Insect Market	Vegetarian Lifestyle 枣子树
万商花鸟鱼虫市场15 A3	Zentral 膳趣健康膳食
Fuyou Antique Market	
福佑工艺品市场16 B2	ENTERTAINMENT 😇 (pp170-80)
Hong Qi Xiang Fabric Market	Green Massage 青专业按摩(see 22)
鸿琦祥17 C2	3 · · · · · · · ·
Old Street 老街18 B2	DRINKING 🖬 🔜 (p184)
Old Town Gods Temple Antique	Mid-Lake Pavilion Teahouse
Market 老城隍庙古玩市场19 C2	湖心亭30 C2
Times Square 时代豪庭20 A2	Old Shanghai Teahouse
Tong Han Chun Traditional Medicine	老上海茶馆31 B2
Store 童涵春堂21 C2	
Yuyuan Bazaar 豫园商城(see 13)	TRANSPORT (pp225-34)
	Bus Terminal 汽车站32 D5
EATING 👔 (pp153-4)	Ferry 轮渡站33 D5
Bellagio Café 鹿港小镇22 A3	

Green Wave Gallery
绿波廊酒楼24 C2
Nanxiang Steamed Bun Restaurant
南翔馒头店25 C2
Spice Market 东南亚餐厅26 A3
Sōngyuèlóu 松月楼27 C2
Vegetarian Lifestyle 枣子树28 A2
Zentral 膳趣健康膳食29 A3
ENTERTAINMENT 😇 (pp170-80)
Green Massage 青专业按摩(see 22)
DRINKING 🖬 🖾 (p184)
Mid-Lake Pavilion Teahouse
湖心亭30 C2
Old Shanghai Teahouse
老上海茶馆31 B2
TRANSPORT (pp225-34)

DAJING PAVILION Map p74 大境阁 Dàjìng Gé

Dajing Rd; 大境路; admission Y5; ⁽¹⁾ 9am-5pm Dating from 1815, this pavilion contains the only preserved section of the 5kmlong city walls that were erected in 1553, to protect the city against pirates, but were felled in 1912. A Chinese-languageonly exhibition on the history of the Old Town is on the ground floor, along with an interesting scale model depicting the walled district during the reign of Qing emperor Tongzhi. You can climb up to the restored battlements and wander through a collection of halls, otherwise there's not much else to see.

BAIYUN TEMPLE Map p74 白云观 Báiyún Guàn

239 Dajing Rd; 大境路239号; admission Y2; ⁽²⁾ 9am-5pm

Relocated from southwest of the Old Town, the port-red Taoist Baiyun (White Cloud)

WALK FACTS

Start Central Fangbang Rd, on the south side of Yuyuan Bazaar (take a taxi)

End Flower, Bird, Fish & Insect Market

Distance 3km

OLD TOWN

Duration Two hours

Fuel stop Old Shanghai Teahouse (p184), Mid-Lake Pavilion Teahouse (p73)

Temple stands separated from **Dajing Pavilion** (left) by Dajing Lane and fronted by a twineaved entrance. Though nowhere near as big as its Běijīng namesake, the temple is worth a peek for its colossal effigy of the Jade Emperor (玉皇大帝; Yùhuáng Dàdi) up the steps in the Xiaobao Hall (霄宝殿; Xiāobǎo Diàn), seated between two walls studded with smaller deities.

FAZANGJIANG TEMPLE Map p74 法藏讲寺 Făzàngjiǎng Sì 271 Ji'an Rd; 吉安路271号; admission Y2; 吟7.30am-4pm

This simple, recently restored but active temple is curiously accessed from the west rather than the south, where the entrance to Buddhist temples usually lies. The main hall, restored with new doors, encloses a large modern statue of Sakyamuni, seated lily-top between two walls glinting with gilded *luóhàn* (arhat). Other lesser halls include a trinity of golden Buddhist effigies and a small shrine to the Buddhist God of the Underworld, Dizang Wang. The temple underwent further laborious renovation in 2007.

PEACH GARDEN MOSQUE Map 74 小桃园清真寺 Xiǎotáoyuán Qīngzhēnsì 52 Xiaotaoyuan Rd; 小桃园路52号; ※ 8am-7pm Originally dating to 1917, this famous mosque is the city's main place of worship for Shànghǎi's Muslims. If you come on a Friday at lunch time you'll see the faithful streaming in to pray.

OLD TOWN Walking Tour

1 Old Street From the southern entrance to the Yuyuan Bazaar, wander east along Central Fangbang Rd (方浜中路) – once a canal and also known as **Old Street** (老街) – to the **old stone gate** (四牌楼; sì páilóu). Stroll north up Danfeng Rd (丹凤路), a narrow, pinched lane frequently dressed with hanging washing.

2 Chengxiangge Nunnery Note the lovely old doorways on Danfeng Rd (such as the carved red brick gateway at No 193) before turning west onto Wutong Rd (梧桐路), then south along Anren St (安仁街), west along Central Fangbang Rd and then north along Jiujiaochang Rd (旧校场路; sometimes called Old Jiujiaochang Rd) to the lovely **Chengxiangge Nunnery** (p73) on Chengxiangge Rd (沉香阁路).

3 Wangyima Alley Exit the temple and weave south down Wangyima Alley (王医马弄), a small and typical Old Town alley immediately facing you. Follow the alley, then turn west along Zhongwangyima Alley (中王医马弄) to follow Zihua Rd (紫华路) to then

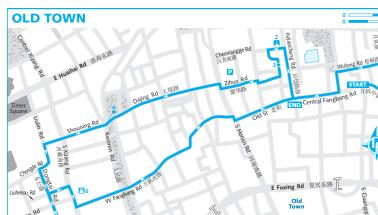
cross South Henan Rd and reach Dajing Rd (大境路).

4 Dajing Rd Once a centre of opium dens and now a busy wet market, much of Dajing Rd has recently been levelled to fling up yángfáng (洋房; new Western-looking houses), and many of its residents have moved on. At the time of writing there were scenes of total destruction to the east of the Baiyun Temple (opposite) and the historic Dajing Pavilion (opposite).

5 Dongtai Rd Antiques Market Cross Renmin Rd (人民路) and follow Shouning Rd (寿宁路) across South Xizang Rd as it winds down to the Dongtai Rd Antiques Market (p136), via Liulin Rd (柳林路) and Chongde Rd (崇德路).

6 Flower, Bird, Fish & Insect Market Exit

the antiques market along Liuhekou Rd (浏 河口路) and explore the Flower, Bird, Fish & Insect Market (万商花鸟鱼虫市场; Wànshāng Huāniǎoyúchóng Shichǎng), a fascinating tangle of bird and cricket cages, aquariums and garden supplies. Wandering south brings you back to West Fangbang Rd (方浜西路), which returns you to the shops of Central Fangbang Rd (方浜中路) and the boisterous Yuyuan Bazaar.



FRENCH CONCESSION 法租界

Drinking p184; Eating p154; Shopping p137; Sleeping p195

If you want to see the city's best profile, the French Concession is Shànghǎi sunny side up, at its coolest, hippest and most elegant.

Once home to the bulk of Shànghǎi's adventurers, revolutionaries, gangsters, prostitutes and writers – though ironically not many of them were French but British, American, White Russian and Chinese – the French Concession (also once called Frenchtown) is the most graceful part of Pǔxī. Shànghǎi's erstwhile reputation as the 'Paris of the East' largely stems from its tree-lined avenues, the 1920s mansions and the French-influenced architecture of this district.

The sky isn't fragmented with skyscrapers, and the identikit Pùdong-style street planning is

a world away from the French Concession's shady, European-styled streets. This is the most desirable area to live in for those who can't exist without period features and genteel low-rise street charms and has seen real estate prices do a spectacular upwards parabola over the past decade; house price tags in the smartest areas here wouldn't look out of place in London's most fashionable districts.

The name captures the colonial-style personality and Old World refinement that characterises the district. It's a foreign construction, so the name 'French Concession' brings blank looks from many Shànghǎi Chinese, who more prosaically refer to this swathe as an amalgam of Lúwān district (卢湾区) and the more elegant chunks of the districts of Xúhui (徐汇区), Chángníng (长宁区) and Jing'ān (静安区).

lonelyplanet.com

The French Concession's chic and tirelessly inventive restaurant and bar scene means you never need to stray far for epicurean require-

ments. The area also hosts the lion's share of Shànghǎi's nightlife and shopping venues, while a generous crop of recommended hotels – across the budget range – can ease a pillow under your head. The district also outclasses the rest of town when it comes to walks and bike rides. Jump on two wheels and be insistently pulled along leafy streets by its infectious charms.

The central traffic artery is Ĥuaihai Rd (淮海路), west of Old Town and named after a decisive battle that ended with the communists routing the Kuomintang during the Civil War.

XĪNTIĀNDÌ Map pp80–1

新天地

www.xintiandi.com; 2 blocks enclosed within Taicang, Zizhong, Madang & South Huangpi Rds; M South Huangpi Rd

It brought a stylish twist to the féted French Concession, and this restaurant, bar, entertainment and cultural complex quickly became an epicentre for fashionable alfresco diners and well-heeled Shànghǎi shoppers – uniformed security was at hand to shoo-shoo the hobos and keep a lid on downwardly mobile behaviour. With Xīntiāndì firmly embedded on the Shànghǎi tour circuit, however, it was only a matter of time before the tourist hordes turned it into a victim of its own success. The layout – divided by alleys (*lòngtáng*) and pedestrianised lanes – is inviting, but Xīntiāndì is self-consciously trendy and cracks have started to appear. The name Xīntiāndì – New Heaven and Earth – is little more than a modern brand name and the locale has been calculatingly prettified, so don't expect any of the creaking, rickety simplicity of the Old Town or the lived-in charm of the **Taikang Road Art Centre** (opposite). Where some see style and substance, others see a phoney overture and high prices.

top picks

Wander or cycle the Concession-era backstreets on

• Delve into the *shíkùmén* (stone-gate house) charms

and trendy boutiques of the Taikang Road Art

• Explore the interior of a shikùmén household at the

See Communist China through the rose-tinted lens

of the Propaganda Poster Art Centre (p84).

Shikumen Open House Museum (opposite).

Get a taste for the renovated flair of Xintiandì

the Walking Tour (p87) in low gear.

Centre (opposite).

(left)

FRENCH CONCESSION

Diners will be tripping over menu stands from some of Shànghǎi's best **restaurants** (p154), however, with aperitifs, cocktails and late night drinks being served at a choice of trendy and unrowdy **bars** (p184). The heart of the complex – which is divided into a north and south block – just off South Huangpi Rd, consists of renovated (largely rebuilt) traditional *shíkùmén* houses, brought bang up-to-date with a stylish modern spin. (For more on *shíkùmén* see p43).

The Shikumen Open House Museum (below) depicts traditional life in a 10-room Shànghải *shíkùmén*. Also hidden among Xīntiāndi's many stylish restaurants and bars is the small Central Academy of Fine Arts Gallery (中央美术学院油画廊; Zhōngyāng Měishù Xuéyuàn Yóuhuàláng; Map p80-1) and the even smaller Postal Museum (上海市邮政博物馆; Shànghǎi Shì Yóuzhèng Bówùguǎn) next door, across from the Site of the 1st National Congress of the CCP (below), a cornerstone of the north block.

Other facilities include the UME International Cineplex (p172) in the south block, a lakeside park (over 3500 families were dislodged to create it) and a residential complex.

SHIKUMEN OPEN HOUSE MUSEUM Map pp80–1

屋里厢石库门民居陈列馆 Wūlīxiāng Shíkùmén Mínjū Chénlièguǎn 窗 3307 0337; No 25, Lane 181, Taicang Rd, North Block; 太仓路181弄25号, 北座; admission Y20; № 10.30am-11pm Sun-Thu & 11am-11pm Fri & Sat; M South Huangpi Rd

Arranged over two floors and entered via Xingye Rd in Xintiandì (opposite), this fascinating exhibition invites you into a typical shíkùmén (p43) household, decked out with period furniture. The ground floor arrangement contains a courtyard, entrance hall, bedroom, study and lounge, small kitchen to the rear and natural illumination spilling down from light wells (tiānjing) above. The small and frequently north-facing wedgeshaped tingzijian room on the landing almost at the top of the stairs between the 1st and 2nd floors was a common feature of shíkùmén houses, and was often rented out. The main bedrooms are all on the 2nd floor, linked together by doors.

SITE OF THE 1ST NATIONAL CONGRESS OF THE CCP Map pp80–1

中共一大会址纪念馆 Zhōnggòng Yīdàhuizhī Jiniànguǎn 窗 5383 2171; 76 Xingye Rd; 兴业路76号; admission Y3; ② 9am-5pm (last entry 4pm); M South Huangpi Rd

On 23 July 1921 the Chinese Communist Party (CCP) was founded in this French Concession building (then 106 Rue Wantz), at one fell swoop converting this unassuming *shíkùmén* block into one of Chinese communism's holiest shrines.

The dizzying Marxist spin of the museum commentary is a salutary reminder that Shànghǎi remains part of the world's largest communist nation. The certainties of that era – whether you sympathise with *Mālièzhǔyì* (Marxist-Leninism) or not – exude a nostalgic appeal in today's Shànghǎi, where ideology of any shade is fervently shunned.

Beyond the communist narcissism, there's little to see, although historians will enjoy ruminating on the site's historic momentousness.

On the ground floor you can be present in the room where the whole Party began, actually the house of one of the delegates Li Hanjun. Up the marble stairs in the 'Exhibition of Historical Relics Showing the Founding of the Communist Party of China' is a highly patriotic hymn to early Chinese communist history with exhibits such as the Chinese translation of Mary E Marcy's *The ABC of Das Kapital by Marx.*

Buy your ticket and enter from the entrance off Xingye Rd and exit onto South Huangpi Rd.

TAIKANG ROAD ART CENTRE Map pp80-1 泰康路艺术中心、田子坊

Tàikāng Lù Yishù Zhōngxīn, Tiánzifáng Lane 210, Taikang Rd; 泰康路210弄; M South Shanxi Rd With Xīntiāndì becomingly increasingly

overrun, the warren of *shíkùmén* architecture composing the Taikang Road Art Centre

TRANSPORT: FRENCH CONCESSION

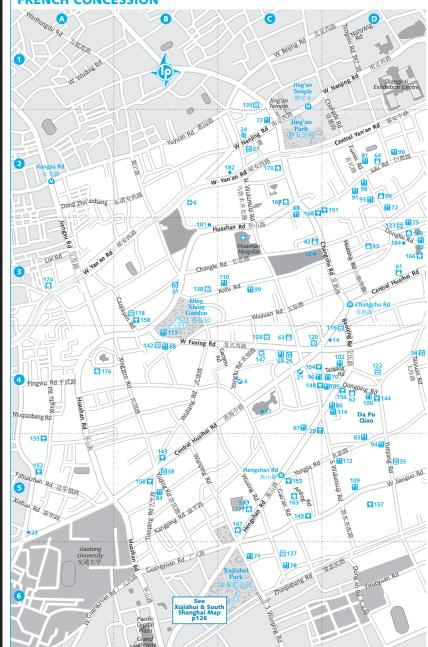
Metro No 1 line shadows Huaihai Rd and Hengshan Rd, stopping at South Huangpi Rd, South Shanxi Rd, Changshu Rd and Hengshan Rd metro stations.

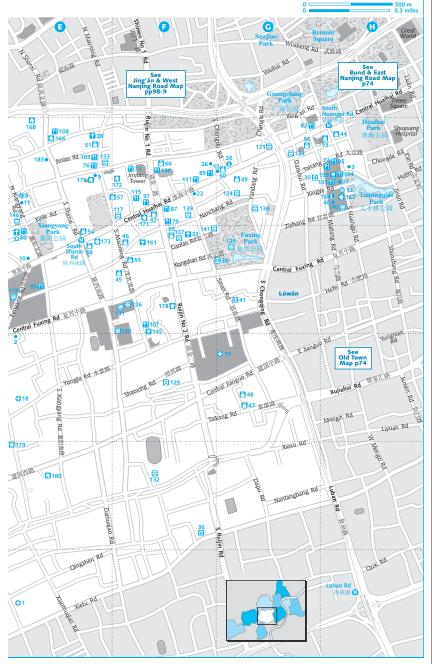
Bus Services along Central Huaihai Rd include: Bus 2 (runs along Central Huaihai Rd and Hengshan Rd to Xujiahui); Bus 911 (Hóngqiáo to the Old Town); Bus 926 (Shanghai Stadium, Xujiahui and Shanghai Library to East Jinling Rd and the Bund); Bus 42 (from the Bund at Guangdong Rd via Xiangyang Rd to Xujiahui and Shanghai Stadium); Bus 920 (from Xujiahui to Shanghai Library, around the Old City then back west along Huaihai Rd). FRENCH CONCESSION



FRENCH CONCESSION

FRENCH CONCESSION





lonelyplanet.com

offers more tranquil doses of genuine

antidote to Shànghǎi's oversized malls

and intimidating skyscrapers. See p140 for

details on the shopping here. With families

still residing in neighbouring buildings and

.....(see 53)

alleys, a community mood survives, while

the area's relative transport isolation has

INFORMATION

University

Berlitz 贝立兹......

Children's Hospital of Fudan

European Union Chamber of

German Consulate-General

Jidu Kongjian Internet Café

Commerce in China

HSBC 24-hr ATM

HSBC 24-hr ATM

Huadong Hospital

极度空间网吧.....

复旦大学附属儿科医院.....1 E6

Chinese Culture Club......2 E4

Eastday B@r 东方网点.....(see 52)

中国欧盟商会......3 H2

德国领事馆......4 C4

汇丰银行取款机......(see 173)

汇丰银行取款机......5 C5

华东医院外宾门诊......6 B2

.....<mark>8</mark> E2

20 G2

(pp78-88)

Huashan Hospital 华山医院......7 C3

Jinjiang Tours 锦江旅行社......9 E2

charm. Also known as Tiánzǐfáng (田子坊),

this community of art galleries, studios, wi-fi

cafés, shops and boutiques is also a perfect

FRENCH CONCESSION

K Wah Center 嘉华中心......10 E3 Kodak Express 柯达......11 E2 Kodak Express 柯达.....12 G2 New Zealand Consulate-General 新西兰领事馆......(see 19) Post Office 13 H2 Qihua Tower 启华大楼......14 D4 Ruijin Hospital 瑞金医院......15 G4 Shanghai Harvest Studio 上海盈稼坊工作室.....(see 39) Shanghai Information Centre for International Visitors 16 H2 Shanghai Library 上海图书馆......17 C4 Shenda Dental Clinic 申大齿科..... 18 E4 The Centre 世纪商贸广场......19 C3 Tourist Information and Service Centre..... UPS(see 56) US Consulate-General 美国领事馆......21 C4 US-China Business Council...... (see 172) Watson's 屈臣氏......(see 171) Watson's 屈臣氏......22 F2 Wuyao Pharmacy 五药大药房......23 A5 Xuandong Internet Café

SIGHTS

Art Scene China 艺术景画廊.......25 C4 Central Academy of Fine Arts Gallery 中央美术学 院油画廊......(see 13)

炫动网吧......24 C2

FRENCH CONCESSION Centre of Jewish Studies Shanghai Children's Palace 少年宫......27 C2 Christ the King Church Community Church 国际礼拜堂 Deke Erh Art International 艺术创作设 Liuligongfand 上海琉璃中 Moller House Postal Museu 上海市邮画 Propaganda 宣传画年画 Russian Ortho 东正教圣母 Huashan Pharmacy 华山药房...... (see 7) St Nicholas Cl 圣尼古拉其 Shanghai Art 上海工艺主 Shanghai Chi 上海中国面 Shanghai Mu 上海公安博 Shikumen Op 屋里厢石度 Site of the 1st Congress o 中共一大会 Song Qinglin 宋庆龄故居 Sun Yatsen's 孙中山故 Taikang Road 泰康路艺7 UME Internat 国际影城.. Xīntiāndì 新 Zhou Enlai's 周恩来故居 SHOPPING 1001 Nights Chinese Print Exhibition I 中国蓝印花

Community Church	New Hualian Commercial building
国际礼拜堂29 C4	新华联大厦52 F2
Deke Erh Art Centre(see 48)	Pacific Department Store
International Artists' Factory	太平洋百货商场53 H2
艺术创作设计中心(see 48)	Parkson Department Store
Liuligongfang Museum	百盛购物中心54 E3
上海琉璃中国博物馆艺廊 30 G2	Peace Qipao 和平旗袍专卖店55 F3
Moller House 马勒别墅(see 168)	Propaganda Poster Art Centre
Postal Museum	宣传画年画艺术中心(see 31)
上海市邮政博物馆(see 13)	
上海市邮政 得初 伯(see 13) Propaganda Poster Art Centre	Shanghai Central Plaza
宣传画年画艺术中心31 B3	中环广场
	Shanghai Tang 上海滩57 F2
Russian Orthodox Mission Church	Shanghai Tang 上海滩(see 159)
东正教圣母大堂32 E3	Shanghai-Hong Kong New World
St Nicholas Church	Department Store58 E3
圣尼古拉斯教堂33 F3	Shirt Flag 衫旗帜
Shanghai Arts & Crafts Museum	Silk King 真丝商厦60 G2
上海工艺美术博物馆34 D4	Silk King 真丝商厦61 D3
Shanghai Chinese Painting Institute	Simply Life 逸居生活(see 40)
上海中国画院35 D5	Simply Life 逸居生活
Shanghai Museum of Public Security	Skylight 天赖63 C4
上海公安博物馆36 F5	Skylight 八禄
Shikumen Open House Museum	Taikang Road Art Centre(see 48)
屋里厢石库门民居陈列馆(see 101)	TOTS 原创玩具
Site of the 1st National	
Congress of the CCP	TOTS 原创玩具(see 53)
中共一大会址纪念馆37 H2	Yě Huǒ Hùwài Yòngpǐn Diàn 照正白星里古
Song Qingling's Former Residence	野火户外用品店66 F2
宋庆龄故居38 B5	
Sun Yatsen's Former Residence	EATING 🚻 (pp154-61)
孙中山故居	1001 Nights 一千一夜餐厅
Taikang Road Art Centre	A Future Perfect 老时光酒店68 C2
泰康路艺术中心(see 48)	Arugula69 C4
UME International Cineplex	Azul/Viva70 D4
国际影城	Bai's Restaurant 白家餐厅71 C6
四标影戏	Bǎoluó Jiǔlóu 保罗酒楼72 D2
Zhou Enlai's Former Residence	Bì Fēng Táng 避风塘
周恩来故居	Cheese & Fizz 奶酪美食店
问 总不旼店	Crystal Jade 翡翠酒家(see 140)
SHOPPING 🗂 (pp137-41)	Crystal Jade 翡翠酒家(see 82)
1001 Nights 一千零一夜42 C3	Delifrance 德意法兰新(see 56)
Chinese Printed Blue Nankeen	Des Lys 德丽滋
Exhibition Hall	Dī Shuǐ Dòng 滴水洞饭店
中国蓝印花布馆43 D3	Dī Shuǐ Dòng 滴水洞饭店
中国监印化印语45 DS City Shop 城市超市(see 58)	
	Dolar Shop 豆捞坊77 C2
Hong Kong Plaza 香港广场 44 H2	Dolar Shop 豆捞坊77 C2 Dōngběi Rén 东北人
Hong Kong Plaza 香港广场	Dolar Shop 豆捞坊77 C2 Dōngběi Rén 东北人
Hong Kong Plaza 香港广场	Dolar Shop 豆捞坊
Hong Kong Plaza 香港广场	Dolar Shop 豆捞坊
Hong Kong Plaza 香港广场44 H2 Huifeng Tea Shop 汇丰茶庄45 F3 Huā Yàng Nián Huá 花样年华46 F3 Insh 玩场	Dolar Shop 豆捞坊
Hong Kong Plaza 香港广场	Dolar Shop 豆捞坊

Isetan 伊势丹 49 G2
La Vie 生织坊(see 39)
Madame Mao's Dowry
毛太设计
Mandarava 曼陀罗51 E2
New Hualian Commercial Building
新华联大厦
Pacific Department Store
太平洋百货商场
ATH口贝间场
Parkson Department Store 百盛购物中心54 E3
日盛购初中心
Peace Qipao 和平旗袍专卖店55 F3
Propaganda Poster Art Centre
宣传画年画艺术中心(see 31)
Shanghai Central Plaza
中环广场
Shanghai Tang 上海滩57 F2
Shanghai Tang 上海滩(see 159)
Shanghai-Hong Kong New World
Department Store
Silk King 真丝商厦60 G2
Silk King 真丝商厦
Simply Life 逸居生活(see 40)
Simply Life 逸居生活
Skylight 天赖63 C4 Spin 旋64 D2
Taikang Road Art Centre(see 48)
Taikang Road Art Centre(see 48) TOTS 原创玩具65 F3
Taikang Road Art Centre
Taikang Road Art Centre (see 48) TOTS 原创玩具
Taikang Road Art Centre
Taikang Road Art Centre (see 48) TOTS 原创玩具
Taikang Road Art Centre
Taikang Road Art Centre (see 48) TOTS 原创玩具
Taikang Road Art Centre (see 48) TOTS 原创玩具 65 F3 TOTS 原创玩具 (see 53) Yế Huô Hùwài Yôngpin Diàn 野火户外用品店 野火户外用品店 66 F2 EATING 1 (pp154-61) 1001 Nights 千一夜餐厅 65 C4 Aruture Perfect 老时光酒店 Azul/Viva 70 D4
Taikang Road Art Centre (see 48) TOTS 原创玩具 65 F3 TOTS 原创玩具 (see 53) Yế Huố Hùwài Yôngpin Diàn 野火户外用品店 野火户外用品店 66 F2 EATING 留 (pp154-61) 1001 Nights 千一夜餐厅 Aruture Perfect 老时光酒店 68 C2 Arugula 69 C4 Bai's Restaurant 白家餐厅 71 C6
Taikang Road Art Centre (see 48) TOTS 原创玩具
Taikang Road Art Centre (see 48) TOTS 原创玩具
Taikang Road Art Centre (see 48) TOTS 原创玩具 65 F3 TOTS 原创玩具 (see 53) Yé Huở Hùwài Yôngpin Diàn 野火户外用品店 野火户外用品店 66 F2 EATING 1 (pp154-61) 1001 Nights 千一夜餐厅 Arugula 69 C4 Azul/Viva 70 D4 Bai's Restaurant 白家餐厅 71 C6 B Féng Táng 避风塘 73 F2 Cheese & Fizz 奶酪美食店 74 H2
Taikang Road Art Centre (see 48) TOTS 原创玩具
Taikang Road Art Centre (see 48) TOTS 原创玩具
Taikang Road Art Centre (see 48) TOTS 原创玩具
Taikang Road Art Centre (see 48) TOTS 原创玩具 65 F3 TOTS 原创玩具 (see 53) Yé Huö Hùwài Yôngpin Dìàn 野火户外用品店 野火户外用品店 66 F2 EATING 1 (pp154-61) 1001 Nights 千一夜餐厅 Arugula 69 C4 Azul/Viva 70 D4 Bai's Restaurant 白家餐厅 71 C6 Bà Feng Táng 避风塘 72 D2 Bì Feng Táng 避风塘 73 F2 Cheses & Fizz 郊船关食店 74 H2 Crystal Jade 翡翠酒家 (see 84) Delifrance 德意法兰新 (see 56) Des Lys 德丽滋 75 D3
Taikang Road Art Centre (see 48) TOTS 原创玩具
Taikang Road Art Centre (see 48) TOTS 原创玩具
Taikang Road Art Centre (see 48) TOTS 原创玩具
Taikang Road Art Centre (see 48) TOTS 原创玩具
Taikang Road Art Centre (see 48) TOTS 原创玩具
Taikang Road Art Centre (see 48) TOTS 原创玩具
Taikang Road Art Centre (see 48) TOTS 原创玩具

prevented it from being utterly swamped by

The mainstay multistorey warehouse, the

International Artists' Factory (p139), is home to a

number of art galleries (some good, some

home-décor boutiques and design studios

the popular Wuyi Chinese Kungfu Centre (武懿国

术馆; 2 1370 168 5893; wuyi_kungfu_centre@yahoo

bad) and studios. Jooi Design and other hip

can be found here. Also within the Factory is

feral tour groups.

.com; studio 311, Bldg 3, Lane 210, Taikang Rd), which offers classes in Chinese wüshü (martial arts) and taichi. The notice board outside the martial-arts school advertises other classes, including Muay Thai (Thai Boxing).

On the main alley is the excellent Deke Erh Art Centre (尔冬强艺术中心: Ěrdōnggiáng Yìshù Zhōngxīn; 🖻 6415 0675; 2 Lane 210, Taikang Rd; 泰康 路210弄2号; 🕅 9am-10pm), a gallery owned by local photographer and author Deke Erh,

Face 兰纳泰......(see 178)

FRENCH CONCESSION Hong Kong New World Tower Itova 伊藤家......(see 56) Jíshì Jiǔlóu 吉士酒楼......84 B5 Kabb 凯博西餐厅......85 H2 Lan Na Thai 兰纳泰餐厅......(see 178) Le Garcon Chinoise Lei Garden Restaurant Nepali Kitchen 尼泊尔餐厅 91 D2 Pamir Restaurant Ruzzi 如滋......(see 82) Shintori Null II 新都里无二店 98 D2 Shủ Dì Làzi Yú Guản 蜀地辣子鱼馆...... **99** C3 Simply Thai 天泰餐厅......100 D4 Simply Thai 天泰餐厅......101 H2 South Beauty 俏江南......102 D4 Southern Barbarian 南蛮子......103 E2 T8.....104 H2 Tairyo 大渔.....105 D4 Tairyo 大渔......106 F2 Tapas Bar 三乐维......107 F3 Uighur Restaurant 维吾尔餐厅......108 E2 Va Bene 华万意......(see 104) Vedas......109 D5 Wine-Link 威令葡萄酒......110 C3 Wúyuè Rénjiā 吴越人家111 F2 Wúyuè Rénjiā 吴越人家112 D5 Xian Yue Hien 申粤轩酒楼......113 B4 Xīnjíshì 新吉士......(see 85) Xiǎo Nán Guó 小南国 (see 178) Yang's Kitchen 杨家厨房......114 D4 Ye Shanghai 夜上海......(see 104) Yīn 音......115 F2 ENTERTAINMENT 😇 (pp170-80) Ark Live House 亚科音乐餐厅......(see 85) California Club 兰桂坊(see 141) Cathay Theatre 国泰电影院......117 F2

who also runs the Old China Hand Reading Room. A fantastic range of books on Shanghǎi (many are collaborations by Deke Erh and Shànghǎi resident Tess Johnston) are displayed and you can sit down at the café.

Elsewhere, a growing band of cool cafés such as Kommune and Ginger - can sort out lunch or drinks, get you online and take the weight off your feet. Mailman is the place to get a propaganda poster from North Korea.

N	
Changning Tennis Club	Goodfellas151 C2
长宁网球俱乐部118 B3	Logo152 A5
Clark Hatch Fitness Centre	Manifesto(see 90)
克拉克海奇健身中心(see 176)	Mural 摩砚酒吧153 C5
Conservatory of Music	O'Malley's
音乐学院119 E3	欧玛莉爱尔兰酒吧 154 C4
Cotton Club 棉花俱乐部120 C4	People 7 人间萤七(see 98)
DKD121 G2	Pirates155 A5
Dragon Club 木易龙122 D4	Sasha's 萨莎156 D4
Dragonfly 悠庭保健会所123 D3	Senses Wine Lounge 龙聚苑 157 D5
Dragonfly 悠庭保健会所(see 92)	Time Passage 昨天今天明天 158 B3
Dragonfly 悠庭保健会所124 G2	TMSK透明思考159 H2
Guandii 官邸125 G3	Velvet Lounge160 C2
Hotel Equatorial (see 170)	YY's 轮回酒吧161 F3
House of Blues & Jazz	Zapata's(see 156)
布鲁斯与爵士之屋 126 F3	
Jin Du Billiards Club	SLEEPING (pp195-8)
锦都桌球俱乐部127 C6	88 Xīntiāndí 88 新天地162 H2
JZ Club128 C4	Anting Villa Hotel 安亭别墅花园酒店163 C5
Kun Opera House	安亭为室花四酒店163 C5 City Hotel 城市酒店
上海昆剧团129 F4	
Longwu International Kung Fu Centre 龙武功夫馆130 F3	Donghu Hotel 东湖宾馆 165 D3 Donghu Hotel (New Block)
龙武功天语	东湖宾馆 (新楼) 166 D3
璐潞盲人按摩中心131 F3	Hengshan Hotel 衡山宾馆
Luwan Stadium 卢湾体育场 132 F5	Hengshan Moller Villa
Lyceum Theatre 兰心大戏院 133 E2	衡山马勒别墅饭店168 E2
Megafit 美格菲健身中心134 G2	Hilton Hotel
Paramount Ballroom 百乐门135 C1	静安希尔顿饭店169 C2
Partyworld 钱柜136 G2	Hotel 101 时尚旅店(see 137)
Pink Home 同心恋	Hotel Equatorial
Shanghai Cultural Information &	国际贵都大酒店 170 C2
Booking Centre	Jinchen Hotel 金辰大酒店 171 F2
Shanghai Dramatic Arts Centre	Jinjiang Hotel 锦江饭店 172 F2
上海话剧艺术中心138 B3	Mason Hotel 美臣大酒店173 E3
Shanghai Qigong Institute	Motel 168 莫泰连锁旅店174 A3
上海气功研究所139 F2	Okura Garden Hotel Shanghai
UME International Cineplex	花园饭店上海 175 E2
国际影城140 H2	Old House Inn 老时光酒店(see 68)
Upstairs at Park 97 兰桂坊 141 F3	Radisson Plaza Xingguo Hotel
Wuyi Chinese Kungfu Centre	兴国宾馆176 A4
武懿国术馆(see 48)	Regal International East Asia Hotel
Y+	富豪东亚酒店177 C5
Y+瑜伽会馆142 B4	Ruijin Guest House 瑞金宾馆 178 F3
	Taiyuan Villa 太原别墅179 E5
DRINKING 🖸 🖾 (pp184-7)	The Nine 180 E5
Arch 玖间酒吧143 B5	
Blarney Stone 上海岩烧144 D4	TRANSPORT (pp225-34)
Blue Frog 蓝蛙145 F3	Air China 中国国际航空
Boonna Café 布那咖啡146 E2	Air Macau 澳门航空(see 170)
Boonna Café 布那咖啡147 C4	China Eastern Airlines 中国东方民航182 C2
British Bulldog 英国斗牛犬俱乐部148 C4	中国东方氏机
	Qantas 澳洲航空公司(see 10) Shanghai Airlines 上海航空 183 E2
Cotton's 棉花酒吧	Shanghai Airlines 上海航空 183 E2 Shanghai Airlines 上海航空 184 D3
Eddy's Bar 嘉浓休闲150 B5	Shanghal Alfilles 上作別で工 184 D3

lonelyplanet.com

NSPORT (pp225-34)

Air China 中国国际航空	181 B3
Air Macau 澳门航空	(see 170)
China Eastern Airlines	
中国东方民航	182 C2
Qantas 澳洲航空公司	(see 10)
Shanghai Airlines 上海航空	183 E2
Shanghai Airlines 上海航空	184 D3
United Airlines	(see 56)

82

FRENCH CONCESSION

lonelyplanet.com

PROPAGANDA POSTER ART CENTRE

Map pp80-1 宣传画年画艺术中心 Xuānchuánhuà Niánhuà Yishù Zhōngxīn 窗 6211 1845; Room B-OC, President Mansion, 868 Huashan Rd; 华山路868号B-OC室; admission Y20; ⓒ 10am-4.30pm; M Jiangsu Rd

If phalanxes of red tractors, bumper harvests, muscled peasants and lanternjawed proletariats fire you up, this small gallery in the bowels of a residential block should intoxicate. With a collection of 3000 original posters from the 1950s, '60s and '70s - the golden age of Maoist poster production - go weak-kneed at the cartoon world of anti-US defiance. The centre (p140) divides into a showroom and a shop featuring posters and postcards for sale. Once you find the main entrance, a guard will pop a small business card with a map on it into your hands and point you the way. Head around the back of the apartment blocks to Building B and take the lift to the basement. It is a good idea to phone ahead (they speak English) before heading out here to make sure they're open.

FUXING PARK Map pp80-1 复兴公园 Fùxīng Göngyuán admission Y2; ⁽²⁾ 6am-6pm; M South Shanxi Rd/ South Huangpi Rd

This leafy park, laid out by the French in 1909 and later used by the Japanese as a parade ground in the late 1930s, remains one of the city's more pleasant. There is

always plenty to see here – the park is a refuge for the elderly and a practising field for itinerant musicians, chess players, people walking backwards and slow-moving taichi types. Heavily shaded by big-leafed wutong trees, it's an excellent place to take a seat and escape the summer sun and there's even a popular kiddies playground. Wreathed in the laughter of children, the huge stony-faced busts of Karl Marx and Friedrich Engels gaze out from a seemingly redundant epoch, and nobody seems to notice.

SHANGHAI ARTS & CRAFTS MUSEUM Map pp80–1

上海工艺美术博物馆 Shànghǎi Gōngyì Měishù Bówùguǎn **6437 2509; 79 Fenyang Rd;** 汾阳路79路; admission Y8; (>) 9am-4pm; (M) Changshu Rd Repositioned as a museum, this arts and crafts institute displays traditional crafts such as embroidery, paper cutting, lacquer work, jade cutting and lantern making. Watch paper cutting and other traditional crafts being performed live by craftspeople and admire the wonderfully wrought exhibits, from jade, through ivory to inkstones and beyond. It's hard not to suspect that the collections were arranged to herd visitors through the overpriced ground-floor shops (foreign exchange assisted). The highlight is guite possibly the building itself, built in 1905, and its ample lawn out back. For more information see p88.

THE SOONG FAMILY

The Soongs probably wielded more influence and power over modern China than any other family. The father of the family, Charlie Soong, grew up in Hǎinán and after an American evangelical education, finally settled in Shànghǎi. He began to print Bibles and money, becoming a wealthy businessman and developing ties with secret societies, during which time he became good friends with Sun Yatsen (Sun Zhongshan). Charlie had three daughters and a son.

Soong Ailing – said to be the first Chinese girl in Shànghǎi to own a bicycle – married HH Kung, the wealthy descendent of Confucius, Bank of China head and later finance minister of the Republic of China. Soong Meiling became the third wife of Chinag Kaishek (Kuomintang leader and future President of the Republic of China) in 1928. She went to the USA during the Japanese occupation of China and fled to Taiwan with Chiang after the communist victory. Much to the disapproval of her father, Soong Qingling (more commonly known as Song Qingling) married Sun Yatsen, 30 years her elder, studied in Moscow and was the only member of the family to live in China after 1949, until her death in 1981. TV Soong, Charlie's only son, served as the Republic of China's finance minister and premier, becoming the richest man of his generation.

Mainland Chinese say that of the three daughters, one loved money (Ailing), one loved power (Meiling) but only Qingling loved China. Among them, the siblings stewed up a heady brew of fascism and communism.

Song Qingling died in Běijīng and is buried at the **Song Qingling Mausoleum** (p119) in Shànghǎi. Her sister Meiling declined the invitation to return to China to attend the funeral; she died in the USA in October 2003, aged 105.

SHÀNGHĂI'S COMMUNIST VESTIGES

In its bid to totally refashion itself as a Brave New World futuropolis, Shànghǎi is deeply at odds with its more mundane communist heritage. The colourless residue of the communist period — still nominally the presiding epoch lest we forget — still lurks among the swell and neon of town like a record at the bottom of the pile that no one plays any more. Nonetheless, nostalgic middle-aged Chinese on the 'Red Tour' (红色旅游; Hóngsè Lûyóu) of town get dewy eyed at several places of note.

China's communist bandwagon first rolled out from the **Site of the 1st National Congress of the CCP** (p79), one of Communist China's holiest places of pilgrimage, possibly on par with Mao Zedong's birthplace at Sháoshān in Húnán province.

A palpable reverence hangs over the Former Residence of Mao Zedong (Map pp98–9; see also p102), which includes his bedroom, study and photos of the ex-Chairman doing his thing, but for foreigners the highlight is the well-tended and very pretty *shikùmén* building itself. Note the sign that says 'Please do not blatancy, frolic, running and smoking'. Others on the Chairman Mao trail can take a look at the building at 168 Anyi Rd (安义路168号) where the Great Helmsman once stayed in 1920.

Visits to Fuxing Park (opposite) turn up anachronistic statues of Karl Marx and Friedrich Engels, godfathers to China's communist dry run. Astonishingly, the effigies were only carved in 1985, when Marxist dogma in Shànghǎi was already irreversibly pear-shaped.

The **Shanghai Exhibition Centre** (p101) is a classic example of Socialist bravado, and for a lavish blast of hardcore Communist spin, pop into the **Propaganda Poster Art Centre** (opposite). Then visit another notable stop on the heritage trail (though the architecture may be concession era), Zhou Enlai's Former Residence (p86).

LIULIGONGFANG MUSEUM Map pp80-1 上海琉璃中国博物馆艺廊 Shànghǎi Liúli Zhôngguó Bówùguǎn Yiláng 158 Madang Rd; 马当路158号; @ 5382 9886; admission Y50; 论 10am-10pm; M South Huanapi Rd

With 12 branches in Shànghǎi, and even more outlets across China from Shěnyáng to Shènzhèn, the iridescent glass creations of Liuligongfang have emerged as highly prized mantelpiece ornaments for the well-to-do Chinese middle classes. The museum air-con is set to super-chill mode, but it's thankfully offset by the warming hues of some of the splendidly wrought pieces on view. The handy branch of Liuligongfang at Xintiandi (p78) across the way can help empty your wallet if you find yourself in gift-buying mode.

ST NICHOLAS CHURCH Map pp80-1

圣尼古拉斯教堂 Shèngnígǔlāsī Jiàotáng 16 Gaolan Rd; 皋兰路16号; M South Huangpi Rd

A short walk west along Gaolan Rd from Fuxing Park (opposite) is rewarded by the distinctive shape of the vacant and now derelict St Nicholas Church, one of Shànghǎi's small band of Russian Orthodox houses of worship, built to service the huge influx of Russians who arrived in Shànghǎi in the 1930s (see boxed text, p26). The church, dating from 1934, has a typically varied CV, ranging from shrine to washing-machine factory and French restaurant (the latter recalled by the inscription 'Ashanti Dome' on the plaque embedded above the door). The church was spared destruction during the Cultural Revolution by a portrait of Mao Zedong, hung strategically from its dome, which was inaccessible at the time of writing.

ART SCENE CHINA Map pp80-1 艺术景画廊 Yishùjǐng Huàláng 會 6437 0631; www.artscenechina.com; No 8, Lane 37, West Fuxing Rd; 复兴西路37弄8号; 登 10.30am-6.30pm Tue-Sun; M Changshu Rd/ Hengshan Rd

Contemporary Chinese art is exhibited over two floors in this lovingly restored 1930s villa. Hidden away in a quiet alley off West Fuxing Rd, the white-painted house's French Concession interior is simple and uncluttered, with a pleasant garden and an absorbing range of contemporary Chinese art work.

SHANGHAI MUSEUM OF PUBLIC SECURITY Map pp80-1

上海公安博物馆 Shànghǎi Gōng'ān Bówùguǎn @ 6472 0256; www.policemuseum.com.cn; 518 South Ruijin Rd; 瑞金南路518号; admission Y8; ※ 9am-4.30pm Mon-Sat seum has some gems among the inevitable displays on traffic control and post-Liberation security milestones. The gold pistols of Sun Yatsen and 1930s gangster Huang Jinrong are worth hunting down amid the fine collection of Al Capone-style machine- and pen-guns, and look out for the collection of hand-painted business cards once dispensed by the city's top jìnů (prostitutes).

It may sound turgid and dull, but this mu-

SONG QINGLING'S FORMER **RESIDENCE** Map pp80–1

宋庆龄故居 Sōngqìnglíng Gùjū 6474 7183; 1843 Central Huaihai Rd; 淮海中路 1843号; adult/local student Y8/4; 🕅 9am-4.30pm; M Hengshan Rd

Built in the 1920s by a Greek shipping magnate, this building became home to the wife of Dr Sun Yatsen from 1948 to 1963 (see boxed text, p84). Size up two of her black limousines (one a gift from Stalin) in the garage and pad about the house, eyeing its period furnishings. It's all a bit neglected, with threadbare carpets and peeling paint, and in need of tender loving care. The highlight is the gorgeous garden out back, with tall magnolias and camphor trees towering over a delightful lawn, where Song entertained her guests with conversation and tea.

86

SUN YATSEN'S FORMER RESIDENCE Map pp80-1

孙中山故居 Sūn Zhōngshān Gùjū ☎ 6437 2954; 7 Xiangshan Rd; 香山路7号; admission Y8; 🕎 9am-4.30pm; M South Shanxi Rd China is awash with Sun Yatsen (Sun Zhongshan) memorabilia and this is one of several former dwellings nationwide. Countless Chinese cities evoke the celebrated Father of Modern China (Guófū) with a Zhongshan Park, a Zhongshan Rd, or both. Sun lived here on Rue Molière for six years from 1918 to 1924, supported by overseas Chinese funds. After Sun's death, his wife, Song Qingling (1893-1981), continued to live here until 1937, constantly watched by Kuomintang plain-clothes officers and the French police. The two-storey house is set back from the street and is furnished as it was back in Sun's days, though it was looted by the Japanese during WWII. The entry price gets you a brief tour of the house in English.

ZHOU ENLAI'S FORMER RESIDENCE Map pp80-1

周恩来故居 Zhōu Ēnlái Gùjū

窗 6473 0420; 73 Sinan Rd; 思南路73号; admission Y2; 🚱 9am-4pm; M South Shanxi Rd In 1946 Zhou Enlai, the urbane and muchloved (although some swear he was even more sly than Mao) first premier of the People's Republic of China, lived in this former French Concession Spanish villa at 107 (now 73) Sinan Rd. Zhou was then head of the Communist Party's Shànghǎi office, and spent much of his time giving press conferences and dodging Kuomintang agents who spied on him from across the road.

There's not much to see these days except Spartan beds and stern-looking desks, but the charming neighbourhood, with its lovely old houses, is a great place to wander around.

MOLLER HOUSE Map pp80-1 马勒别墅 Mǎlè Biéshù 30 South Shanxi Rd;陕西南路30号; M South Shanxi Rd

One of Shànghǎi's most whimsical buildings, the Scandinavian-influenced gothic peaks of the Moller House could double as the Munsters' holiday home. The Swedish owner and horse-racing fan, Eric Moller, owned the Moller Line. Previously home to the Communist Youth League, the building now houses a hotel, the Hengshan Moller Villa (see p197), although at the time of writing it was closed for renovation. Fancifully perhaps, legend attests that a fortune teller warned Moller that tragedy would befall him on the house's completion, so the tycoon dragged out its construction (until 1949). Moller clung on for a few years before dying in a plane crash in 1954.

COMMUNITY CHURCH Map pp80-1 国际礼拜堂 Guójì Lǐbài Táng **6437 6576; 53 Hengshan Rd;** 衡山路53号; M Hengshan Rd

Shànghǎi's largest and most popular church, this non-denominational ivycloaked church was flung up in 1924. There are no cheesy Chinese Catholic frills and the church lawn is a gorgeous expanse of green, while the lush tangle of plant life adds to the sense of pleasant refuge. Services are held regularly (7.30am and 10am on Sundays).

RUSSIAN ORTHODOX MISSION CHURCH

东正教圣母大堂 Dōngzhèngjiào Shèngmǔ Dàtáng

55 Xinle Rd; 新乐路55号; M South Shanxi Rd Built in 1934, the lovely blue-domed church was built for the huge influx of Russian worshippers (p26) to Shànghǎi in the 1930s. The Grape Restaurant (p161) is adjacent to the church which was undergoing restoration at the time of writing.

FRENCH CONCESSION Walking Tour

1 Shíkùmén From South Huangpi Rd metro station, walk south through the rebuilt shíkùmén (p43) of Xintiandi (p78) and visit the Shikumen Open House Museum (p79) and the anachronistic Site of the 1st National Congress of the CCP (p79).

2 St Nicholas Church Follow Xingye Rd west, cross South Chongqing Rd and continue along Nanchang Rd. Meeting café-lined Yandang Rd head south and pass through Fuxing Park (p84) to exit the park at its west. Continue west along Gaolan Rd for a glance at the

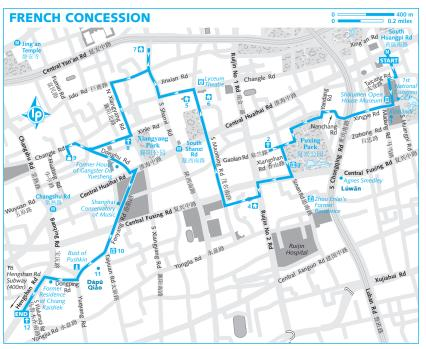
former Russian Orthodox St Nicholas Church (p85), built in 1933 in dedication to the murdered Tsar of Russia.

3 Sun Yatsen & Zhou Enlai's Former **Residences** Walk south down Sinan Rd to Sun Yatsen's Former Residence (opposite), a characteristic old villa. A short walk south is Zhou Enlai's Former Residence (opposite).

4 Ruijin Guest House Head west along Central Fuxing Rd to Ruijin No 2 Rd and south to the Ruijin Guest House (p196), the former Morriss estate and home to the founder of the North China Daily News. Stroll around the complex or sink a drink at the relaxing and stylish bar, Face (p185).

WALK FACTS

Start South Huangpi Rd metro station End Community Church Distance 7km **Duration** Three hours Fuel stop Boonna Café (p187), Face (p185)



FRENCH CONCESSION

are a number of 1930s *lòngtáng* in this area, including one across the street at Lane 764. **10 Shanghai Arts & Crafts Museum** Backtracking, walk south down Donghu Rd past one of the former houses of the gangster Du Yuesheng (杜月笙故居; Dù Yuèshēng Gùjū) bidden behind elegant Art Deco gates at the

hidden behind elegant Art Deco gates at the corner. Cross Central Huaihai Rd and wander south down Fenyang Rd past the Conservatory of Music – being massively redesigned at the time of writing – to the Shanghai Arts & Crafts Museum (p84).

9 Chinese Printed Blue Nankeen Exhibi-

tion Hall Keep walking along Xinle Rd to the

junction with Donghu Rd and turn right onto

Changle Rd. Hidden down Lane 637, is the

Chinese Printed Blue Nankeen Exhibition Hall (p140). There

11 Former Hospital and Residences West on Fenyang Rd is the Ear, Nose & Throat Hospital (耳鼻喉医院; Ěrbíhóu Yīyuàn), once the beautiful Shanghai Jewish Hospital. Continue along Dongping Rd to No 9, once the residence of Chiang Kaishek, and later Jiang Qing (Mao's wife).

12 Community Church You are now at Hengshan Rd. At No 53 you'll find the Englishstyle **Community Church** (p86), built in 1924 as the largest Christian church in Shànghải. To get back on the metro, the Hengshan Rd subway stop is around 400m further south along Hengshan Rd.

PŮDŌNG 浦东

Drinking p187; Eating p162; Shopping p141; Sleeping p198

The opening of art museums and theatres has done little to shift clinging impressions of an artistic and cultural dead zone – it's a bit like Singapore sans attractions – but Púdōng is a Chinese place name that many Westerners know before setting foot in Shànghǎi, while its vertical skyline is one of China's most photographed entities. Charisma – part and parcel of Púxī to the west – has missed the boat across the Huangpu River and panache only exists in frugal pockets, although several good sights and standout

hotels make Pùdōng worth exploring.

More than one-and-a-half times larger than urban Shànghǎi, the Pudong New Area (浦东 新区; Pǔdōng Xīnqū) takes up the eastern bank of the Huangpu River. Before 1990 – when development plans were first trumpeted – Pǔdōng was 350 sq km of boggy farmland that supplied Shànghǎi's markets with veggies. Before that it was home to the *godowns* (warehouses) and compradors (buyers) of Shànghǎi's foreign trading companies. Today the only things sprouting out of the ground are skyscrapers, and Pǔdōng has become Shànghǎi's and China's economic powerhouse.

The sparkling panorama of Pùdōng testifies to the swagger of China Inc. The enclave belongs to a future age where MagLevs glide swiftly into a universe of skyscrapers and multilane highways. History is not strong here. Time – with fins on – goes in one direction only in top picks

PŬDŌNG

- Size up China's erotic dimensions at the China Sex Culture Museum (p91).
- Take in the scenery from the Jinmao Tower (left), a breathtaking building with great views from the 88th floor.
- Tuck into an excellent vista of the Bund from **Riverside Promenade** (p92).
- Splash out in the Grand Café (p162) or Cloud 9 (p187) bar in the Grand Hyatt.
- Journey back through time at the Shanghai Historical Museum (p92) for sensations of old Shànghǎi.

ore om PŬDŌNG

Půdōng and the sumptuousness of Shànghǎi's past can only be perceived by squinting through the haze at the Bund across the water. The hit-and-miss architecture may make Půdōng little more than a tourist curiosity but it serves as a convenient contrast to the cultural highs of Půxī.

The high-rise area directly across from the Bund is the Lujiazui Finance and Trade Zone. From the unmistakable Oriental Pearl TV Tower, the eight-lane-wide Century Ave runs over 4km to Century Park. Here you'll find the Shanghai Science and Technology Museum, Pǔdōng's government building and the Oriental Arts Centre, set around Century Sq. Further out is the huge new International Expo Hall and the MagLev train terminus near the Longyang Rd metro stop.

For the visitor, the main attractions are some fine museums, Pudong's highlight Jinmao Tower, the soon-to-be-finished Shanghai World Financial Center, the views back to the Bund and – unsurprisingly – some of Shànghǎi's premier hotels.

JINMAO TOWER Map p90

金茂大厦 Jīnmào Dàshà 窗 5047 5101; 88 Century Ave; 世纪大道88号; adult/child under 1.4m Y50/25, audio tour Y15; 论 8.30am-10pm; M Lujiazui

In a city of dubious contemporary architecture, the colossal Jinmao Tower stands out for its winning design, especially when viewed against the gawky Oriental Pearl TV Tower. It's essentially an office block (owned by the Ministry of Foreign Trade and Economic Cooperation) with the highaltitude Grand Hyatt renting space from the 53rd to 87th floors. The eye-catching stepped design is loosely inspired by a traditional Chinese subject, the pagoda.

If you want to see Shànghǎi in a splendid nutshell, travel in the elevators (moving at 9.1m/second) to the 88th-floor observation deck, accessed from the separate podium building to the side of the main tower. Time your visit at dusk for both day and night views and while you're there you might as well shoot off a postcard from what is officially the world's highest post office. Alternatively, sample the same view through the carbonated fizz of a gin and tonic at Cloud 9 (p187) – the world's highest bar at the time of writing – on the 87th floor of the Grand Hyatt, and photograph the hotel's astonishing barrel-vaulted atrium, one of the world's tallest.

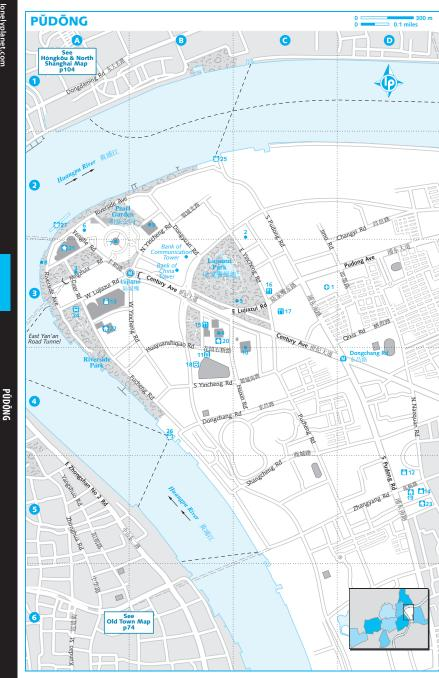
5 Okura Garden Hotel Shanghai From the western exit walk north up South Maoming Rd and cross Central Huaihai Rd to the **Okura Garden Hotel Shanghai** (p195), originally constructed in 1926 as the Cercle Sportif Français. The eastern entrance of the hotel features a gold mosaic statuary niche and the original staircase leading up to the ballroom with its beautiful stained-glass ceiling piece. On the 2nd floor, the columns are capped with nude reliefs.

6 Jinjiang Hotel East of the Garden Hotel rises the historic 1931 Jinjiang Hotel (p195). Shànghǎi's diplomatic community was held under house arrest here in 1941 when the Japanese took control of the city. To the south is the plush 1930s Grosvenor House (贵宾 楼; Guibīnlóu).

7 Moller House At the Lyceum Theatre (p175) head west along Changle Rd before walking north up South Shanxi Rd to the fairytalelike Moller House (p86) at No 30.

8 Russian Orthodox Mission Church Backtrack to Julu Rd, go west one block and then head south down North Xiangyang Rd. On the corner with Xinle Rd is the lovely bluedomed Russian Orthodox Mission Church (东正教圣母 大堂; Dōngzhèngjiào Shèngmǔ Dàtáng), built in 1934 and undergoing renovation at our last visit.

FRENCH CONCESSION



ORIENTAL PEARL TV TOWER Map p90 东方明珠广播电视塔 Döngfäng Míngzhū Guǎngbō Diànshì Tǎ

🖻 5879 1888; 🕅 8am-9.30pm; M Lujiazui Love it or hate it, this preposterous 468mtall poured-concrete shocker of a tripod tower has become a symbol of Půdông and of Shànghǎi's renaissance, even though it has long been literally and stylistically eclipsed by the much superior Jinmao Tower (p89) and other skyscrapers sprouting skywards. Despite having nothing original to say, the huge tower is dazzling when illuminated at night and you can always join the queue for high-altitude views of Shànghǎi. The tower is most notable for its excellent Shanghai History Museum (p92). The tower's crude lines are matched by an excruciating ticket system and recently rocketing prices:

Ticket	Price	Includes
A	Y135	bottom, middle & top bauble plus Municipal History Museum
В	Y100	bottom & middle bauble plus Municipal History Museum
C	Y85	middle bauble plus Municipal History Museum
D	Y200/280	ticket A plus lunch/dinner; lunch 11am-2pm, dinner 5-9pm
E	Y50-70	boat tours from the dock (10am-8pm; Y50-70)
F	Y35	Shanghai History Museum

PŬDŌNG

INFORMATION Dongfang Hospital 东方医院......1 C3 Shanghai International Convention Centre 上海国际会议中心......(see 21) Tourist Information & Service Centre 旅游咨询会务中心(see 13) SIGHTS (pp89-93) Bund Sightseeing Tunnel 外滩观光隧道..... China Sex Culture Museum 中华性文化和性健康教育展.....(see 3) Jinmao Tower 金茂大厦...... .<mark>4</mark> B3 Lujiazui Development Showroom 陆家嘴民俗馆...<mark>5</mark> C3 Natural Wild Insect Kingdom Oriental Pearl TV Tower 东方明珠广播电视塔......7 A3 Riverside Promenade 滨江大道...... Shanghai History Museum

上海城市历史发展陈列馆......(see 7)

price. The boat tours (p64; 25840 5049) on the Huangpu operate from the **Pearl Dock** (明珠 码头: Míngzhū Mǎtoú: 1 Century Ave), next to the Oriental Pearl TV Tower. CHINA SEX CULTURE MUSEUM Map p90 中华性文化和性健康教育展

Shanghai Ocean Aquarium

Food Court Live 食府......15 B3

Jade on 36 翡翠36.....(see 22)

Lùlù Jiǔjiā 鹭鹭酒家......16 C3

On 56 意庐......(see 4)

Shanghai Uncle 上海阿叔......(see 14)

South Beauty 俏江南......(see 13)

Thai Thai 泰泰小厨(see 13)

Xīnjíshì 新吉士......17 C3

Cheese & Fizz 奶酪美食店

14 D5

(p162)

(see 13)

时代广场......

Times Square

EATING

Nextage

Zhōnghuá Xìng Wénhuà Hé Xìng Jiànkāng Jiàovùzhǎn 🖻 5888 6000; Bund Sightseeing Tunnel, 2789 Riverside Ave: 滨江大道2789号外滩观光 隧道; admission Y20; 🕑 8am-10.30pm Mon-Thu, to 10pm Fri-Sun; M Lujiazui

THE ONLY WAY IS UP

The 'No Climbing' signs at the foot of the Jinmao Tower

recall the French 'Spiderman' Alain Robert's 90-minute

scaling of the tower in May 2007. Dressed as his arach-

nid hero, the climber was immediately arrested upon

descent, having failed to gain authorisation (he had

made two previous applications, both refused). Glance

up the side of the building and you're spoiled for choice

for handholds (Robert apparently joked he could climb

it with one arm). A shoe salesman from Anhui province

climbed the tower on impulse in 2001.

Children under 1.2m are charged half

Travellers returning to terra firma after their galactic cruise through the Bund Sightseeing Tunnel should take time to check out this intriguing exhibition, which offers a

ENTERTAINMENT

上海海洋水族馆	9 B2	Lujiazui Golf Club	
Shanghai World Financial	Centre	陆家嘴高尔夫俱乐部	3 18 B4
世界金融中心 (在建中)	10 C4	Stellar Cinema City	
Yibo Gallery 艺博画廊	11 B4	星美正大影城	(see 13)
Shopping 💾	(p141)	DRINKING 🗖 🗖	(pp187-8)
Vextage		Cloud 9 九重天酒廊	(see 20)
新世纪商厦	12 D5	Dublin Exchange 都柏	林 (see 2)
Shanghai Tang	(see 22)		
Superbrand Mall		SLEEPING 🚹	(pp198-9)
正大广场	13 A3	Captain Hostel	

船长青年酒店	19	D5
Grand Hyatt		
金茂凯悦大酒店	20	B3
Oriental Riverside Hotel		
东方滨江大酒店	21	Α3
Pudong Shangri-La		
浦东香格里拉大酒店	22	A3
Zhongdian Hotel 中电大酒店	23	D5

TRANSPORT (pp225-34)

Bus Station 客运站24	Α3
Ferry Dock 轮渡站25	B2
Ferry Dock 轮渡站26	Β4
Pearl Dock 明珠码头27	A2

(pp170-80)

91

lonelyplanet.com

TRANSPORT: PŮDŌNG

Bund Sightseeing Tunnel This train (p66) will literally *transport* you under the Huangpu from the Bund (across from the Peace Hotel) to the Oriental Riverside Hotel in Pùdōng.

Bus Tunnel bus 3 (隧道三线; suìdào sānxiàn) runs from opposite the Shanghai Museum to the Jinmao Tower (fare Y2). Tunnel bus 4 (隧道四线; suìdào sìxiàn) runs from Pu'an Rd, west of the Old Town, to Science & Technology Museum metro station.

Ferry Ferries run regularly between Pǔxī and Pǔdōng for the six-minute trip across the river (Y2). It's a 10-minute walk to the Jinmao Tower on the other side.

MagLev Hover magnetically between Pudong international airport and the Longyang Rd metro station (line 2) at a third the speed of sound. See the boxed text, p230 for more info.

Metro Metro line 2 can whisk you through several stations in Pǔdōng, including Lujiazui, Dongchang Rd, Science & Technology Museum, Century Park and Longyang Rd. Metro lines 4 and 6 also cut through Pǔdōng, but are less useful for travellers.

Taxi A taxi ride will cost you around Y25 as you'll have to pay the Y15 tunnel toll heading eastwards.

Tour bus The green sightseeing bus 3 (fare Y4) from Shanghai Stadium heads to the Oriental Pearl TV Tower and the Jinmao Tower.

fascinating forav into the little-understood realm of Chinese sexuality and erotica. Among the mating tortoises, copulating beasts and graphic jade phalluses, search out the knife that raised eunuchs' voices to the correct register, the horrifying donkey saddle with the wooden penis (used to punish 'licentious' women), and the special coins once used as guid pro guo in China's brothels. The museum doesn't dwell simply on erotica, but extends to educational musings on China's creation myths, marriage customs, the sexual oppression of women (including the old practice of foot binding), sex education, sexual health, video presentations and a token tantric statuette or two.

PUDONG

RIVERSIDE PROMENADE Map p90 滨江大道 Binjiāng Dàdào; № 6.30am-11pm; M Lujiazui

Hands down the best stroll in Pǔdōng, the sections of promenade alongside Riverside Ave on the eastern bank of the river offer splendid views to the Bund across the way and choicely positioned cafés looking out over the water. Sections of the promenade are covered in the Pǔdōng Walking Tour (opposite).

SHANGHAI HISTORY MUSEUM Map p90

上海城市历史发展陈列馆 Shànghǎi Chéngshì Lìshǐ Fāzhǎn Chénlièguǎn 窗 5879 8888; Oriental Pearl TV Tower basement; admission Y35, English audio tour Y30; 🕑 8am-9.30pm; M Lujiazui Kids and adults will enjoy this sophisticated and informative museum with a fun presentation on old Shànghǎi. The city's transport domain is the first for examination, and you can size up an antique bus, an old wheelbarrow taxi and an ornate sedan chair. Learn how the city prospered on the back of the cotton trade and junk transportation, when it was known as 'Little Sūzhōu'. Life-size models of traditional shops are staffed by realistic waxworks, and a wealth of historical detail abounds, including a boundary stone from the International Settlement and one of the bronze lions that originally guarded the entrance to the HSBC bank on the Bund. Some exhibits are hands-on or accompanied by creative video presentations. Hunt down the detailed replica of the Dangui Teahouse and look out for the public phones that you can dial up to listen to old operas.

LUJIAZUI DEVELOPMENT SHOWROOM Map p90

陆家嘴民俗馆 Lùjiāzuǐ Mínsúguǎn ⑥ 5887 9964; 15 East Lujiazui Rd; 陆家嘴东路 15号; admission Y5; ⑧ 8.30am-8pm; M Lujiazui This exhibition of photos, folk life and recent development in Pǔdông, on the edge of Lujiazui Park, is mildly diverting but it's the historic building itself – unique in a forest of skyscrapers – that stands out. Built in 1914–17 as the residence of a rich merchant, Chen Guichun, it has both a main hall and interior courtyard. It's easily viewed from the outside.

SHANGHAI OCEAN AQUARIUM Map p90

上海海洋水族馆 Shànghǎi Hǎiyáng Shuǐzúguǎn 窗 5877 9988; www.aquarium.sh.cn; 158 North Yincheng Rd; 银城北路158号; adult/senior/child Y120/70/80; 🟵 9am-6pm, last tickets sold at 5.30pm; 🗟 M Lujiazui

Education meets entertainment in this slick and intelligently designed aquarium that children will love. Join them on a tour through the aquatic environments from the Yangzi River to Australia, South America, the frigid ecosystems of the Antarctic and to the flourishing marine life of coral reefs. The 155m-long underwater clear viewing tunnel has gobsmacking views.

NATURAL WILD INSECT KINGDOM Map p90

PŬDŌNG Walking Tour

1 Oriental Pearl TV Tower Looming above you like a sci-fi control tower a short walk from the Lujiazui metro station is the **Oriental Pearl TV Tower** (p91), one of Lùjiāzuĭ's most opiniondividing edifices. The absorbing **Shanghai History Museum** (opposite) on the basement level is definitely worth exploration.

2 Riverside Promenade Walk up Fenghe Rd (丰和路) past the Natural Wild Insect Kingdom (above) on your right and turn left onto Riverside Park to reach a section of the Riverside Promenade (opposite) for glorious images of the Bund across the water. Have your camera primed for action.

3 China Sex Culture Museum Detour east along Mingzhuta Rd (明珠塔路) to explore the China Sex Culture Museum (p91) and the Ancient Buddhist Statues exhibition (due to open at the time of writing) before returning to Riverside Ave and continuing south.

4 Pudong Shangri-La Hotel Tower Two

Walk along a further excellent stretch of riverside promenade before cutting through River-

WALK FACTS

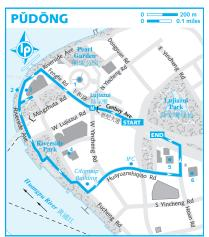
Start Oriental Pearl TV Tower

End Jinmao Tower and Shanghai World Financial Center

Distance 3.5km

Duration Two hours

Fuel stop Paulaner Brauhaus



lonelyplanet.com

side Park and coming out onto Fucheng Rd (富城路) by the Citigroup Building. Note the dramatic form of Tower Two of the Pudong Shangri-La hotel, one of Pǔdōng's most distinctive pieces of architecture.

5 Jinmao Tower Immediately after the Citigroup Building, turn onto Huayuanshiqiao Rd (花园石桥路) to walk past the construction sight of the twin towers of the IFC before reaching the magnificent Jinmao Tower (p89). Ascend to the 88th-floor Observation Deck or take in the mind-boggling atrium of the Grand Hyatt (p198).

6 Shanghai World Financial Center Virtually blotting out the sup part door to the

tually blotting out the sun next door to the east is the dominating form of the Shanghai World Financial Center (boxed text, p41), approaching completion at the time of writing. Once ear-marked to be the world's tallest building, the tower's hesitant construction schedule put it behind other competitors. To return to metro line 2, the Lujiazui metro stop is a short walk west along Century Ave.

CENTURY AVENUE AREA

Sleeping p200

Part of Půdōng and immediately southeast of the frantic, concrete-splattered domain of Lùjīazuǐ, is the area surrounding Century Ave as it blazes its ozone-enriched trail to Century Park. Synthetic, totally modern and thin on style, the area is chiefly notable for its sights, including Century Park (below), the Shanghai Science & Technology Museum (below), the Shanghai Zendai Museum of Modern Art (below), the Qinci Yangdian Temple (below) and a selection of fine hotels.

SHANGHAI SCIENCE & TECHNOLOGY MUSEUM Map p95

上海科技馆 Shànghǎi Kējìguǎn a 6862 2000/6854 2000; 2000 Century Ave; 世纪大道2000号: adult/student Y60/45: 9am-5.15pm, Tue-Sun, last tickets sold 4.30pm; 👶 M Science & Technology Museum This impressive space-age building aims at providing a fun educational experience but ultimately disappoints. Kids will like the Light of Wisdom hall, with its hands-on science experiments, but in general non-Chinese speakers will find the lack of instructions and English text frustrating. The audiovisual rides (including an earthquake simulator) are fun but draw long queues and the rainforest display is full of fake plastic. Surprisingly there is nothing on Chinese science and technology (this is, after all, the land that brought us fireworks and the rudder). The adults' enjoyment will also depend on their threshold for noisy groups of Chinese school kids.

IMAX films (tickets Y30 to Y40; 45 minutes) show six times a day (book tickets in advance). When you need a break there's a good food court for lunch; get your hand stamped with a pass if you want to return to the exhibits.

SHANGHAI ZENDAI MUSEUM OF MODERN ART (SHANGHAI MOMA) Map p95

上海证大现代艺术馆

Shànghǎi Zhèngdà Xiàndài Yishùguǎn ② 5033 9801; www.zendaiart.com; Bldg 28, 199 Fangdian Rd, Zendai Zendai Thumb Plaza; 芳甸路199号; admission Y20, free Sun; ② 10am-6pm Tue-Sun; M Century Park This newish, small-scale museum delivers an invigorating shot to the arm to Shànghǎi's ever-flexing art scene. The emphasis is on contemporary exhibitions in a highly modern art space; the effect is a sophisticated and cool haven for fashionable aesthetes. Tours (in Chinese), lectures, concerts and other activities are part of the overall production. Check the website for details on current and forthcoming exhibitions.

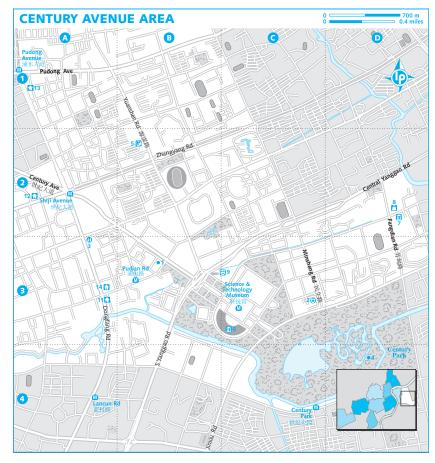
CENTURY PARK Map pp58-9 世纪公园 Shijì Gōngyuán 1001 Jinxiu Rd; 锦绣路1001号; admission Y10; 於7am-6pm; 奇 M Century Park

Shànghải's largest park at the end of Century Ave in the east is strong on hard edges and synthetic lines, but there's a great central lake with boat hire, and bicycle hire for getting around all the paths. Children will enjoy themselves, and the spacious paved area between the Science and Technology Museum and the park is great for flying kites (for sale from hawkers) and rollerblading.

QINCI YANGDIAN TEMPLE

钦赐仰殿 Qīncì Yǎngdiàn 476 Yuanshen Rd; 源深路476号; admission Y5; M Dongfang Rd

Shànghǎi's largest Taoist temple is, perhaps surprisingly, located in Pǔdōng. It's worth a perusal for its massive trinity of Taoist gods in the Hall of the Three Clear Ones (三清殿; Sānqīng Diàn), although the temple architecture is all recent (at the southern end of the temple grounds are what appears to be older, semi-destroyed temple halls). At the rear of the temple is the humungous Hall for the Storing of Scriptures (藏经殿; Cángjīngdiàn) and up the stairs above the side halls is a huge glittering gathering of 61 gilded Taoist generals.



CENTURY AVENUE AREA

INFORMATION Pos Plaza 浦项商务广场1 B3 PSB 公安局2 C3	Shanghai Zendai Museum of Modern Art (Shanghai MOMA) 上海证大现代艺术馆7 D2	Yuanshen Sports Centre 源深体育中心10 B2
Public Toilets 公共厕所3 A3	Shopping 💾	SLEEPING (p200) Holiday Inn Pudong
SIGHTS (p94) Century Park 世纪公园4 D4	Carrefour 家乐福8 D2	浦东假日大酒店11 A3 Hotel InterContinental Pudong
Qinci Yangdian Temple	EATING 🚻 Carrefour 家乐福(See 8)	锦江汤臣洲际大酒店12 A2 Novotel Atlantis
Shanghai Science & Technology	ENTERTAINMENT (C) (pp170-80)	海神诺富特大酒店13 A1
Museum 上海科技馆6 C3	Criental Arts Centre 上海东方艺术中心	St Regis Shanghai 瑞吉红塔大酒店14 A3

JÌNG'ĀN & WEST NANJING ROAD 静安区、南京西路

Drinking p188; Eating p162; Shopping p141; Sleeping p200 In the early days of the International Settlement, West Nanjing Rd was known as Bubbling Well Rd and its far western end marked where the city stopped and the countryside began. By the 1920s, the fields were being swallowed up by the rapidly expanding city and Bubbling Well Rd was one of Shànghǎi's busiest and most exclusive streets. Apart from its name, not much has changed since then. Now, West Nanjing Rd is home to some of the city's priciest malls, high-end shops and five-star hotels.

The heart of all this consumer action is the Shanghai Centre, a focal point both for tourists and the many expats who work in the area. Inside the complex are airline offices, consulates, supermarkets, restaurants, cafés, bars and the Portman Ritz-Carlton. Nearby is Tongren Rd, which has become one of Shànghài's nightlife hotspots.

But head north of West Nanjing Rd and you're plunged into the grittier and more ab-

top picks JÌNG'ĀN & WEST NANJING ROAD

- Check out the latest in Chinese contemporary art and mingle with the artists in the industrial setting of the 50 Moganshan Road Art Centre (below).
- Ignore the tourists and instead focus on the Song Dynasty architecture and superlative jade Buddha on display at the Jade Buddha Temple (opposite).
- Go for a walk in Jing'an Park (p101), an oasis of green sandwiched between the roaring Central Yan'an Rd and West Nanjing Rd.
- Try a tea dance at the Art Deco Paramount Ballroom (p173) for a taste of 1930s Shànghǎi style.
- Experience the hustle and bustle of an authentic, working-class Shànghǎi neighbourhood in the area around Jing'an Temple (opposite).

sorbing Jing an district. The area takes its name from an ancient temple (opposite) and runs north to the main Shanghai Train Station. Walk north along bustling Jiangning or North Shanxi Rd for a taste of an authentic working-class Shànghǎi neighbourhood.

50 MOGANSHAN ROAD ART CENTRE Map pp98–9

春明艺术产业园 Chūnmíng Yìshù Chǎnyèyuán 50 Moganshan Rd; 莫干山路50号; ⑲ Shanghai Train Station

Chinese contemporary art has been the hottest thing in the art world for the last few years and there's no sign of the boom ending, with collectors around the world paying record prices for the work of top artists like Yue Minjun. Traditionally it's Běijīng that dominates the art scene in China. But Shànghài has its own thriving artistic community, centred on this complex of industrial buildings down dusty Moganshan Rd and edging up Suzhou Creek in the north of town.

It is well worth putting aside a day to poke around the many galleries here. There's some challenging, innovative art, as well as work that won't last, and there are places to sip a coffee alongside the gallery owners and the artists themselves. A confusing series of signs directs people to the galleries, some of which have useful maps of the complex. Sharing the increasingly crowded space here are graphic-design firms, while a few machine-tool workshops remain as reminders of the industrial heritage of the place. Most galleries are open 10am to 7pm.

The most established gallery here, the 10-vear old ShanghArt (a 6359 3923; www .shanghartgallery.com; Bldg 16 & 18) has a big, dramatic space to show the work of some of the 30 artists they represent. Nearby Shine Art Space (Shēng Yìshù Kōngjiān; 🖻 6266 0605) is a further large warehouse mostly featuring paintings. Art Scene (🖻 6277 4940; 2nd fl, Bldg 4) always has interesting, guality work on show in its big space. Another cavernous warehouse space, Eastlink Gallery (Dongláng; a 6299 0620; 5th fl, Bldg 6) has a mixed bag of paintings and sculpture. Madame Mao's Dowry (p140) also has a branch here (🖻 6276 9932). Two Cities (🖻 5252 1518; 2nd fl, Bldg 0) specialises in 3D art, including glass sculptures and beautiful ceramics. When your legs finally give way, take a seat at Bandu Cabin (p174), which provides coffee, juices, alcohol, sandwiches, pasta and noodles to a soundtrack of Chinese folk music.

JADE BUDDHA TEMPLE Map pp98-9 玉佛寺 Yùfó Sì

◎ 6266 3668; cm Anyuan Rd & Jiangning Rd; 安远路和江宁路拐角; admission Y20; 论 8am-4.30pm; bus 19 from Broadway Mansions along Tiantong Rd, M West Nanjing Rd, Hanzhong Rd Built between 1911 and 1918 in Song dynasty style, this active place of worship is one of Shànghǎi's few Buddhist temples. But the large numbers of tourists it attracts make contemplation difficult.

Worth exploring, the Hall of Heavenly Kings (天王殿; Tiānwáng Diàn) contains its namesake kings and a splendid statue of the laughing Budda back-to-back with a fabulous effigy of Weituo, the guardian of Buddhism.

Festooned with red lanterns, the first courtyard is paved with slabs etched with lotus flowers and leads to the twineaved Great Treasure Hall (大雄宝殿; Dàxióng Bǎodiàn), where worshippers pray to the past, present and future Buddhas, which are seated on splendidly carved thrones. Also lodged within the hall are the temple's drum and bell that would normally be hung within separate towers, and a copper-coloured statue of Guanyin stands at the rear.

Follow the left-hand corridor beyond the main hall and you will pass a chamber where Buddhist services are held. At the very rear of the temple is the recently built **10,000 Buddhas Hall**, where Buddhist services and lectures are held.

But the absolute centrepiece of the temple is its 1.9m-high pale-green jade Buddha, seated upstairs in his own hall. It is said that Hui Gen (Wei Ken, a Pǔtuóshān monk) travelled to Myanmar (Burma) via Tibet, lugged five jade Buddhas back to China and then went off in search of alms to build a temple for them. Two of the Buddhas ended up in Shànghǎi. The beautiful seated effigy of Sakyamuni, clearly Southeast Asian in style, gazes out from a cabinet. Visitors are not able to approach the statue, but can admire it from a distance. An additional charge of Y10 is levied to see the statue (photographs aren't allowed).

A similarly elegant jade redining Buddha can be found downstairs, opposite a much larger copy in stone. A black-faced statue of Guanyin is ensconced within another hall, and a large vegetarian restaurant (窗 6266 55%; 999 Jiangning Rd; 江宁路999号) is attached to the temple. In February, during the Lunar New Year, the temple is very busy, as some 20,000 Chinese Buddhists throng to pray for prosperity. The surrounding shops and the many hawkers can supply everything you need to generate good luck, including bundles of spirit money to burn in incense pots.

JING'AN TEMPLE Map pp98-9 静安寺 Jing'ān Sì 窗 5213 1586; 1686-1688 West Nanjing Rd;

南京西路1686-1688号; admission Y10; (※7.30am-5pm; ④ Jing'an Temple

The Jing'an Temple (Temple of Tranquillity) was originally built in AD 247 but was largely destroyed in 1851. Khi Vehdu, who ran the Jing'an Temple in the 1930s, was one of the most remarkable figures of the time. The nearly 2m-tall abbot had a large following and each of his seven concubines had a house and a car. The temple was shorn of its Buddhist statues in the Cultural Revolution and turned into a plastics factory.

The temple has been undergoing restoration for some years and it is mostly complete. Sadly, the work hasn't helped a place already left stranded on the corner of a very busy traffic intersection. A pair of magnificent lions keep guard out front and its modern surrounding wall is engraved with eye-catching characters, but cynics and souvenir hunters will also note the Friendship Store branch (🏵 9am-9pm) conveniently embedded in the temple's western wall, flogging jade, pearls and ceramics. The temple's drum and bell towers have been well-restored, but anyone familiar with the

TRANSPORT: JÌNG'ĀN & WEST NANJING ROAD

Metro No 2 line stops at People's Sq, West Nanjing Rd, Jing'an Temple and Jiangsu Rd.

Bus Route 19 links the Bund area to the Jade Buddha Temple area; catch it at the intersection of Tiantong Rd and North Sichuan Rd. Bus 20 runs from Jiujiang Rd, just off the Bund, to Renmin Sq, West Nanjing Rd, Yuyuan Rd and Zhongshan Park; Bus 37 follows a similar route to Jing'an Temple; No 112 zigzags north from the southern end of Renmin Sq to West Nanjing Rd, and up Jiangning Rd to the Jade Buddha Temple.

JING'AN & WEST NANJING ROAD

4 NInc enping Rd 距略 à 2 Changshou Rd 长寿路 Alkang Rd Cransson B Haifang Rd 31 Changde Rd **N** JÌNG'ĀN & WEST NANJING ROAD R 自平路 Jìng'ān changping Rd 4 THE 40480 80 angeling Rd - th 6 NJIS Ø 1A 336 Blath 6 Rd k N^{i yanian Rd} 延安西路 W Nanjing Rd henning Rd....

JÌNG'ĀN & WEST NANJING ROAD

ß

D

Panjiawan Rd

ě

Kangding Rd Ka

11 0

1 HEATTONE

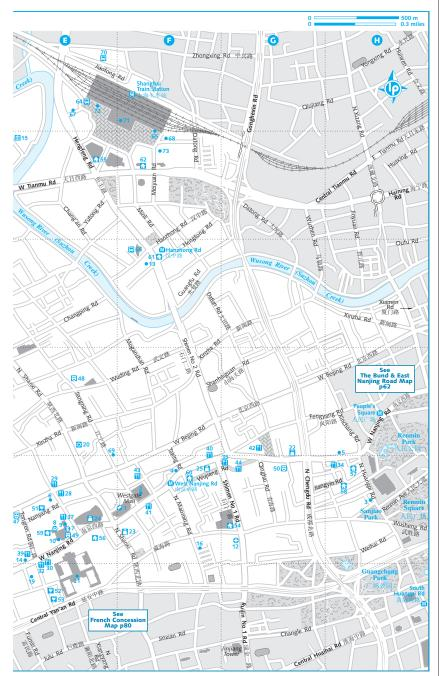
Minth

W Beijng Rd

RQ

usong River

A



lonelyplanet.com

layout of Buddhist temples will be shocked at the flight of concrete steps in the main courtyard. Underneath the steps is what at first sight appears to be a bomb shelter. In fact, it's the main hall in which is seated

a golden statue of the laughing Buddha in a splendid glass cabinet, supported by 18 luóhàn (罗汉; Buddhists who have achieved enlightenment) arranged on the wall to the rear. In the southwest corner is a small

JÌNG'ĀN & WEST NANJING ROAD

......(see 15)

16 F5

INFORMATION

INFORMATION
American Chamber of Commerce
(AmCham) 上海美国商会 (see 9)
American Express
美国运通公司(see 9)
Australian Consulate-General
澳大利亚领事馆1 F5
Bank of China ATM 中国银行(see 9)
Berlitz 贝立兹(see 5)
British Chamber of Commerce
(BritCham) 上海英国商会2 F5
British Consulate-General
英国领事馆(see 9)
Canadian Consulate-General
加拿大领事馆(see 9)
Central Plaza 中区广场3 H5
China Britain Business Council
英中贸易协会(see 2)
央中页笏协会
Ciro's Plaza 仙乐斯广场5 H4
CITS 中国国际旅行社6 E5
HSBC ATM 汇丰银行取款机7 E5
ICBC ATM 工商银行取款机(see 9)
Irish Consulate-General
爱尔兰领事馆(see 9)
Jinjiang Tours 锦江旅行社(see 6)
Mandarin House 美和汉语(see 24)
Mandarin House 美和汉语(see 24) New Zealand Visa Office
新西兰签证部(see 9)
iMandarin(see 9)
Post Office 邮局8 E5
Shanghai Centre 上海商城9 E5
Shanghai Centre Theatre Ticket Office
上海商城剧院售票处10 E5
Shanghai Children's Hospital
上海市儿童医院11 D5
Shanghai Chiropractic & Osteopathic
Clinic 上海脊椎医疗中心
Cliffic 上海有准医疗中心
上海展览中心(see 21)
STA Travel 13 F3
Tourist Information & Service Centre
旅游咨询服务中心(see 71)
Tourist Information & Service
Centre(see 14)
US Citizen Services & Visas(see 2)
US Commercial Center(see 9)
US Consulate Bureau of
Public Affairs(see 9)
United Plaza 中欣大厦14 E5
Watson's 屈臣氏(see 2)
World Link
端新国际医疗中心(see 9)
SIGHTS (pp96-102)
50 Moganshan Road Art Centre
莫干山路50号15 E2
Aut C 1 (1 T)

9)	Kerry Centre 嘉里中心
)	犹太教堂20 E4
9)	Shanghai Exhibition Centre
	上海展览馆21 E6
5	Tomorrow Square 明天广场(see 57)
9)	Two Cities(see 15)
5)	Woo Villa 绿房子(see 47)

Am

SHOPPING 💾 (pp141-2)	
Amy Lin's Pearls & Jewellery	
艾敏林氏珍珠22 G4	
China National Publications	
Import & Export Co	
中国图书进出口公司 (see 1)	
Jingdezhen Porcelain Artware	
景德镇艺术瓷器23 F5	
Plaza 66 恒隆广场24 E5	
Silk King 真丝商厦25 F5	
Westgate Mall (see 2)	
Zhang's Textiles 花张 (see 9)	
EATING 👔 (pp162-6)	
Always Café 奥维斯咖啡馆26 D6	
Bali Laguna 巴厘岛27 D6	
Bella Napoli	
美丽纳波利28 E5	
Bellagio Café 鹿港小镇 29 E5	
Bì Fēng Táng 避风塘	
Carrefour 家乐福31 A4	
Cheese & Fizz 奶酪美食店(see 9)	
City Diner 32 E6	

Carretour 豕示怕
Cheese & Fizz 奶酪美食店 (see 9
City Diner
City Shop 城市超市(see 9
Dolar Shop 豆捞坊33 De
Element Fresh 新元素(see 10
Gōngdélín 功德林34 H
Green Willow Village Restaurant
绿杨村酒家35 G
Itoya 伊藤家(see 19
Jade Buddha Temple Vegetarian
Restaurant 玉佛寺素菜餐厅 36 Di
Lynn 琳怡
Lùlù Jiǔjiā 鹭鹭酒家(see 24
Lùlù Jiǔjiā 鹭鹭酒家
Malone's American Café
马龙美式酒楼
Marco Polo 马可波罗面包40 F4
Méilóngzhèn Jiŭjiā
梅龙镇酒家41 F
Restaurant Street 美食街
Taco Popo 墨西哥快餐厅(see 53
Vegetarian Lifestyle 枣子树43 Ft
Wujiang Rd Food Street
吴江路小吃街
Yuán Yuán Cāntīng 元元餐厅45 De
Zen 采蝶轩酒家(see 24

ENTERTAINMENT

	(PP 0 00)
Bandu Cabin 半度音乐	(see 15)
Fitness First 健乐菲力斯	(see 24)
Jazz du Funk	<mark>46</mark> A5

	Kerry Gym 嘉里健身中心。	(see 19)
	Mandara Spa 蔓达梦	(see 57)
	Mint	<mark>47</mark> E5
÷	Shanghai Arts Theatre	
	上海艺海剧院	<mark>48</mark> E4
	Shanghai Centre Theatre	
	上海商城剧院	
)	Studio City 环艺电影城	(see 2)
)	Wushu Centre 武术中心	

DRINKING 🗖 🗖

Big Bamboo	51 E5
Blue Frog 蓝蛙	52 E6
Judy's Too Tongren	53 E6
Long Bar 长廊酒吧.	(see 9)
Tea Garden 茶园	(see 59)

(p188)

SLEEPING (pp200-2)

Four Seasons 四季酒店 54 G5
Holiday Inn Downtown
上海广场长城假日酒家55 E2
JC Mandarin Shanghai
上海锦沧文华大酒店56 E5
JW Marriott Tomorrow Square
明天广场JW万怡酒店57 H5
Ming Town E-Tour Youth Hostel
明堂青年旅社 58 H5
Portman Ritz-Carlton
波特曼丽嘉酒店 59 E5
Ruitai Jingan Hotel
瑞泰静安大酒店60 F5
Zhao'an Hotel 兆安酒店61 F3
Zhongya Hotel 中亚饭店62 F2

TRANSPORT (pp225-34)	
Air Canada 加拿大航空(see 14)	
Air France 法国航空(see 5)	
Airport City Terminal	
机场城市航站楼63 D6	
British Airways (see 3)	
Bus to Pudong Airport	
至浦东飞机场的公共汽车64 E1	
China Eastern Booking Office	
东方航空售票处65 F1	
Hengfeng Rd Bus Station	
恒丰路客运站66 F3	
Long-distance Bus Ticket Office	
长途汽车售票处67 E1	
Long-distance Bus Ticket Office	
长途汽车售票处68 F2	
Northwest Airlines	
西北航空公司(see 9)	
Shanghai Airlines 上海航空69 E4	
Shanghai Long-Distance Bus Station	
上海长途汽车总站 70 E1	
Shanghai Train Station	
上海火车站71 F1	
Singapore Airlines 新加坡空(see 19)	
Soft Seat/Sleeper Ticket Office	
软座/软卧售票处72 E1	
Train Ticket Booking Offie	
铁路上海站售票处	

wooden model of the hall that will eventually be built in this spot. Further halls have yet to fully mature; for the moment they sport concrete pillars, modern statues and carvings. The overall effect is synthetic.

Good times to visit include the Festival of Bathing Buddha on the 8th day of the 4th lunar month and at the full moon.

Opposite is newly remodelled Jing'an Park, formerly Bubbling Park Cemetery, which is worth a stroll, while just round the corner and up Huashan Rd is the distinctive Art Deco Paramount Ballroom (p173), built in 1932 and visited by Charlie Chaplin in 1936. See the Walking Tour for directions there.

SHANGHAI EXHIBITION CENTRE Map pp98-9

上海展览中心 Shànghǎi Zhǎnlǎn Zhōngxīn 窗 6279 0279: 1000 Central Yan'an Rd: 延安中路 1000号; @ Jing'an Temple

The hulking great monolith of the Shanghai Exhibition Centre can be seen from West Nanjing Rd. It was built as the Palace of Sino-Soviet Friendship, a friendship that

WALK FACTS

Start Corner of Zhenning Rd and Yuyuan Rd
End Méilóngzhèn Jiǔjiā
Distance 4.5km
Duration Two and a half hours
Fuel stop Element Fresh (p164)

soon turned to ideological rivalry and even the brink of war in the 1960s. Architectural buffs will appreciate its monumentality and unsubtle, bold Bolshevik strokes - there was a time when Pùdong was set to look like this.

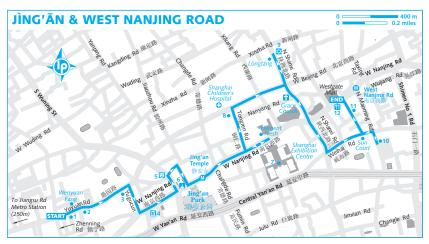
The site of the Exhibition Centre was originally the gardens of the Jewish millionaire Silas Hardoon (see the boxed text, p106).

JÌNG'ĀN & WEST NANJING ROAD **Walking Tour**

1 Lilong Houses Stroll east along leafy lilong-strewn Yuyuan Rd (愚园路) from its junction with Zhenning Rd (镇宁路), a starting point around 500m east of Jiangsu Rd metro station. On the south side of the road at No 611 (611弄) is a gorgeous alleyway of red brick lilong houses overlooking quaint gardens.

2 New Lilong Houses Cross the road to look at the modern-style *lilong* houses at Wenyuan Fang (文元坊), built in 1938, at No 608 (608弄) before continuing east to peruse the new-style lilong houses at Zhongshí Xīncūn (中实新村; 579弄). Lilòng houses with Art Deco detailing can be discovered across the road at No 576 (576弄).

3 Bubbling Well Lane The fabulous brick and carved stone gateway to Bubbling Well Lane (湧泉坊) further east at No 395 (395弄) leads



Art Scene.....

毛泽东故居.....

Former Residence of Mao Zedong

Jade Buddha Temple 玉佛寺......17 D3

Jing'an Temple 静安寺......18 D6

JING'ĀN & WEST NANJING ROAD

JÌNG'ĀN & WEST NANJING ROAD

lonelyplanet.com

to a series of handsome brick houses, at the end of which stands a distinctive old brick building with arched windows and crazily arranged brickwork. Continue east and turn into No 361 (361弄) Yugucun (愚谷村), an alleyway of new-style *lilòng* houses that threads through to West Nanjing Rd.

4 Shanghai Children's Palace Walk east on West Nanjing Rd and you will see the large two-storey building on the south side of the road at No 1799. This is the **Shanghai Children's Pal**ace (少年宫; admission Y20; 登 9am-5pm Wed-Sun), formerly Kadoorie House, named after its wealthy Jewish owner. You can buy a ticket to explore the building, built in 1924, from the ticket office on the eastern side of the building.

5 Paramount Ballroom Continue walking east to Wanhangdu Rd (万航渡路) and head north to one of Shànghǎi's foremost Art Deco structures, the magnificent **Paramount ballroom** (p173), which just a few decades ago was the run down Red Capital cinema. The ballroom continues its tradition of providing paid dancers for the partnerless.

6 Jing'an Temple Cross the road, continue along Yuyuan Rd to take the first right down the pedestrian street running down to Jing'an Temple (p97) with its towering monument topped with four golden lions seated back to back.

7 Shanghai Exhibition Centre After wandering through pleasant Jing'an Park (p101) stroll east along the south side of West Nanjing Rd to the Socialist styling of the Shanghai Exhibition Centre (p101). Cross to the other side of the road and admire the grand residence at 1418 West Nanjing Rd, built in 1926. **8 Woo Villa** Saunter north up Tongren Rd(铜仁 路) to the Art Deco Woo Villa (aka the Green House), a private residence designed by Ladislaus Hudec, equipped with its own lift. Across West Beijing Rd, note the Art Deco gateway to the Shanghai Children's Hospital. On the other side of Tongren Lu are the Avenue Apartments, also designed by Hudec.

9 Ohel Rachel Synagogue Head east along West Beijing Rd and then north along North Shanxi Rd to the ivy-cloaked **Ohel Rachel Synagogue** (boxed text, p119) at No 500. Across the way stand some *lòngtáng* (Lane No 493) and *shíkùmén* houses that were undergoing restoration at the time of writing.

10 Former Residence of Mao Zedong

Walk south past Grace Church (怀恩堂; Huái'ēn Táng), built in 1942, at No 375 North Shanxi Rd and turn east onto Weihai Rd (威 海路). Beyond Sun Court (651 Weihai Rd), a hefty brick apartment block flung up in the 1920s, turn right onto North Maoming Rd and explore the lovingly preserved *shíkùmén* architecture of the Former Residence of Mao Zedong (boxed text, p85).

11 Bubbling Well Road Apartments Return to Sun Court and walk north up **Bubbling** Well Road Apartments (静安別墅; Jing'ān Biéshù) directly opposite, a gorgeous *lòngtáng* alleyway with rows of new-style *lilòng* houses with balconies, built between 1928 and 1932.

12 Méilóngzhèn Jiǔjiā Reaching West Nanjing Rd, head west to the magnificent architecture of the Méilóngzhèn Jiǔjiā (p164). To return to the metro system, the West Nanjing Rd metro station is a short walk to the east.

HÓNGKŎU & NORTH SHANGHAI 虹口区、北上海

Drinking p188; Eating p166; Shopping p142; Sleeping p202

North of Suzhou Creek is this unfashionable part of Shànghǎi. Originally the American Settlement, until it merged with the British Settlement in 1863 to form the International Settlement, it

was a prosperous section of the city. But by the beginning of the 20th Century, it was divided between the slums of Zháběi (now Zhabei) and Hóngkǒu, which was home to 30,000 Japanese and known as 'Little Tokyo'.

The area continued to decline in the following years; it was a popular place for gangsters to go to ground, while Zháběi became infamous for its sweatshops and factories. In 1932 Japanese troops occupied Hóngkǒu and reduced Zháběi to rubble while battling Chinese soldiers from the Red Army. Up to 14,000 people died. During WWII, Hóngkǒu was home to thousands of Jewish refugees, mostly from Germany, who transformed 'Little Tokyo' into 'Little Vienna'.

Today, Zháběi is still working class. Many of its residents have come to Shànghǎi from nearby provinces like Ānhuī and Jiāngsū. There's not much to see in terms of sights, but there's plenty of interesting street life. In Hóngkǒu, there are still run-down terraced

houses and a few art deco structures. One interesting building is the 1923 Hongkew Methodist Church (景灵堂; Jinglíng Táng; Map p62; 135 Kunshan Rd; 昆山路135号), where Chiang Kaishek married Song Meiling. North Sichuan Rd is one of Shànghǎi's most popular shopping strips.

DUOLUN ROAD CULTURAL STREET Map p104

This nicely restored, if a little twee, street of fine old houses, just off North Sichuan Rd, was once home to several of China's most famous writers (as well as several Kuomintang generals), when the road was known as Doulean Rd. Today it is lined with art supply stores, curio shops, galleries, teahouses and cafés, as well as statues of the writers Lu Xun and Guo Moruo. To get there take bus 21 from Suzhou Creek.

Looking like a 1960s university physics block, the Shanghai Duolun Museum of Modern Art (上海多伦现代美术馆; Shànghải Duòlún Xiàndài Měishùguản; @ 6587 6902; www.duolunart.com; 27 Duolun Rd; 多伦路27号; adult/student Y10/5; 🕑 10am-Spm Tue-Sun) has a focus on experimental contemporary art, with a great range of art books and an empty café on the 6th floor. Further along the street, the 1928 brick Hongde Temple (鸿德堂; Hóngdé Táng; @ 5696 1196;

top picks

HÓNGKŎU & NORTH SHANGHAI

- Walk the streets of the old Jewish neighbourhood, once Shànghải's 'Little Vienna', culminating in the Ohel Moishe Synagogue (p105).
- Stroll down Duolun Road Cultural Street (below), the former home of writers and revolutionaries and now a fine place to pick up souvenirs of bygone eras.
- Escape into nature at the **Gongqing Forest Park** (p107).
- Brave the hordes of shoppers at the Qipu Market (p135).
- Hang out with the movie buffs at the Old Film Café (p188).

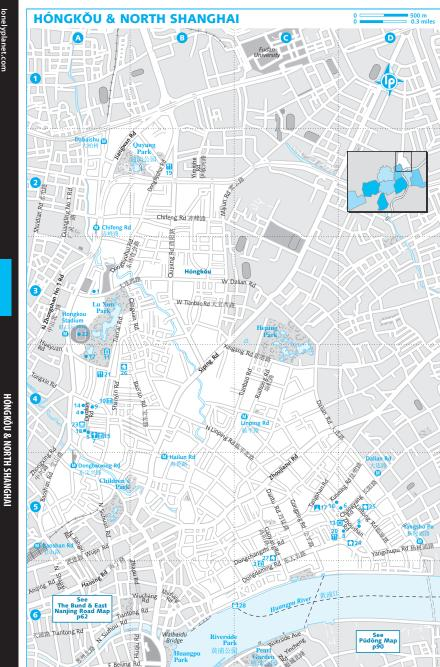
59 Duolun Rd; 多伦路59号) was built in a Chinese style as the Great Virtue Church; note the Chinese-style bell tower. Come Sunday morning, it's worth clambering upstairs to catch a church service (②7.30am & 9.30am Sun).

The main appeal of the street is its galleries and antique shops, including Wang Zaoshi's fabulous collection of 10,000 Mao badges (183 Duolun Rd; 多伦路183号; admission Y2) and Dashanghai (181 Duolun Rd; 多伦路181号), a marvellous deluge of Mao-era badges and posters, old records, photos, books, typewriters and assorted Shànghǎi bric-a-brac from the decadent days. With a bit of exploration you are bound to dig up something.

The League of Left-Wing Writers was established down a side alley on 2 March 1930. Today the building serves as a political museum (2 Lane 201, Duolun Rd; 多伦路201弄 2号; adult/student Y5/3; ② 9.30am-4pm), perhaps worth a look for the architecture alone. Also wander down this alley for some lovely old architecture, pigeons in coops and further small alleyway openings.

JING'ÂN & WEST NANJING ROAD





Down another alley, further along Duolun Rd, is the Jinguan Coin Gallery in an old Kuomintang officer's residence. The street ends in another Kuomintang residence, the Moorish-looking Kong Residence (Kong Gongguan; 250 Duolun Rd: 多伦路250号), built in 1924. Note the Middle Eastern tiles and windows.

If you need a break, try the Old Film Café (p188), next to the 18.2m-high Xishi Bell Tower (Xīshí Zhōnglóu) at the bend in the road.

HÓNGKŎU & NORTH SHANGHAI

INFORMATION

Shanghai International Studies University 上海外国语大学.....**1** A3

SIGHTS	(pp103-17)
Aura Gallery 亦安艺术	2 C6
Broadway Theatre 百老汇剧场	
DDM Warehouse 东大名创库	(see 2)
Dashanghai 大上海	4 A4
Duolun Road Cultural Street 多伦文化名人街.	5 A4
Flower and Bird Market 舟山花鸟市场	<mark>6</mark> C5
Hongde Temple 鸿德堂	7 A4
Huoshan Park 霍山公园	8 D5
Kong Residence 孔公馆	9 A4
Lu Xun Former Residence 鲁迅故居	10 A4
Lu Xun Memorial Hall 鲁迅纪念堂	11 A4
Lu Xun Park 鲁迅公园	12 A4
Mao Badges	(see 4)
Ohel Moishe Synagogue 摩西会堂	13 D5
Old Film Café 老电影咖啡馆	
Reading Room Café	14 A4
Shanghai Duolun Museum of Modern Art	
上海多伦现代美术馆	
Ward Road Jail	
Xiahai Miao Buddhist Monastery 下海庙	
Xishi Bell Tower 夕拾钟楼	18 A4
Shopping 💾	(p142)

SHOPPING P

Duolun Road Cultural Street 多伦文化名人街...........(see 5)

EATING

Afanti Restaurant 阿凡提美食城 19 B2	
Taklamakan Restaurant 新疆塔克里玛干美食	l
Wúyuè Rénjiā 吴越人家21 A4	l

(p166)

(pp170-80)

(p202)

(pp225-34)

ENTERTAINMENT

Hongkou Stadium 虹口足球场	<mark>22</mark> A3
Masterhand Climbing Club 攀岩俱乐部	(see 22)

DRINKING 🖬	(p188)
Old Film Café 去自影咖啡馆	23 A4

Daming Fountain Garden Hotel 大名星苑酒店	<mark>24</mark> D5
Lintong Hotel 临潼宾馆	<mark>25</mark> D5
Nanxinyuan Hotel 南馨园酒店	<mark>26</mark> A4
Shanghai E-Best Hotel 上海一百假日酒店	<mark>27</mark> C5
-	

TRANSPORT Shanghai Port International Ferry Terminal

There's a statue of Charlie Chaplin outside. The Reading Room Café (195 Duolun Rd; 多伦路 195号: 🕥 10.30am-midnight) is another place for a coffee.

OHEL MOISHE SYNAGOGUE Map p104 摩西会堂 Móxī Huìtáng

窗 6541 5008; 62 Changyang Rd; 长阳路62号; admission Y50; Y 9am-4.30pm Mon-Fri

This synagogue (formerly on Ward Rd), was built by the Russian Ashkenazi Jewish community in 1927 and lies in the heart of the 1940s Jewish ghetto (see the boxed text, p119). Take buses 37 and 934 from the Bund.

At the time of writing it was closed for restoration. The restoration is being done in conjunction with the Israeli Consulate, which should guarantee some authenticity. There'll be a small museum as well. If you're interested in learning more about Hóngkǒu's Jewish heritage contact Dvir Bar-Gal, an Israeli Shànghǎi resident who offers informative tours (🖻 130 021 467 02; www .shanghai-jews.com; Y400) of the area.

For a mini walking tour of the surrounding streets, turn right outside the synagogue, then right again past the former Jewish tenements of Zhoushan Rd, once the commercial heart of the district. At Huoshan Rd turn left to visit Huoshan Park and the memorial plaque erected for the visit of Yitzak Rabin in the late 1990s.

Head back southwest along Huoshan Rd (formerly Wayside Rd) past the Art Deco façade of the former Broadway Theatre (at No 57, now the Bailaohui Restaurant), with its rooftop Vienna Café, to the Ocean Hotel. Turn right up Haimen Rd (Muirhead Rd), past Changyang Rd, to what was once a row of Jewish shops and a kosher delicatessen, which still has the faded, original painted sign from the 1940s proclaiming 'Horn's Imbiss Stube' and 'Café Atlantic'.

At the top of the road (crossing with Kunming Rd) you'll see the large, renovated Xiahai Miao Buddhist Monastery (admission Y5; 7am-4pm); take a right turn, then another right, down Zhoushan Rd once again, past a small flower and bird market to complete the circle back to the synagogue.

Zhoushan Rd is also home to the Britishbuilt Ward Road Jail, once Shànghǎi's biggest. Used by the Japanese during WWII, it's still functioning as a prison and is probably as

lonelyplanet.com

close as you'll get, or would want to get, to a Chinese detention facility. The guards in the watchtowers will glare at you the moment you get your camera out, but there's not a lot they can do if you take a few pics of the barred windows. They won't like being photographed themselves though.

LU XUN FORMER RESIDENCE Map p104 鲁迅故居 Lǔxùn Gùjū

窗 5666 2608; No 9, Lane 132, Shanyin Rd; 山阴 路132弄9号; adult/child Y8/4; 🏵 9am-4pm; ⑨ Hongkou Stadium

Lu Xun buffs will adore ferreting around this three-floor domicile on lovely Shanyin Rd, where an English-speaking guide can fill you in on all the bits and bobs, including a clock displaying the exact time of Lu Xun's death, and a painting hanging on the wall of the writer's son, Zhou Haiying, as a baby. His books, though, now reside in Běijīng. Don't overlook wandering along Shanyin Rd and peeking into its lovely alleyways and traditional *lòngtáng* houses (for example at number 41–50, Lane 180, Shanyin Rd).

LU XUN PARK Map p104 鲁迅公园 Lǔ Xùn Gōngyuán 146 East Jiangwan Rd; 江湾东路146号; admis-

sion Y2; Seam-6pm; Hongkou Stadium Especially gorgeous in spring and summer when the trees are in blossom, Lu Xun Park is one of the city's most pleasant parks, with elderly Chinese practising taichi or ballroom dancing, and even the occasional retired opera singer giving a free performance. The English corner on Sunday mornings is one of the largest in all of Shànghãi and a good place to chat to locals in English. You can take boats out onto the small lake.

The park used to be called Hongkou Park but was renamed because it holds Lu Xun's

THE GREAT JEWISH FAMILIES

The Sassoon family consisted of generations of shrewd businesspeople from Baghdad to Bombay, whose achievements brought them wealth, knighthoods and far-reaching influence. Though it was David Sassoon who initiated cotton trading out of Bombay (now Mumbai) to China, and son Elias Sassoon who had the ingenuity to buy and build his own warehouses in Shànghǎi, it was Sir Victor Sassoon (1881–1961) who finally amassed the family fortune and enjoyed his wealth during Shànghǎi's heyday. Victor concentrated his energies on buying up Shànghǎi's land and building offices, apartments and warehouses. At one time Victor Sassoon owned an estimated 1900 buildings in Shànghǎi. Victor left Shànghǎi in 1941, returning only briefly after the war to tidy up the business, and then he and his assets relocated to the Bahamas. He had plenty of affairs but remained a bachelor until he finally married his American nurse when he was 70. Today the Sassoon legacy lives on in the historic Peace Hotel and Sassoon House (known to Sassoon as 'Eve') – now the Cypress Hotel in Hóngqiáo – each building the site of some infamously raucous Sassoon soirées. For one of his celebrated fancy dress parties, he requested guests to come dressed as if shipwrecked.

The company of David Sassoon & Sons gave rise to several other notables in Shànghǎi, among them Silas Hardoon and Elly Kadoorie. Hardoon began his illustrious career as a night guard and later, in 1880, as manager of David Sassoon & Sons. Two years later he set out to do business on his own and promptly went bust. His second independent business venture in 1920 proved successful and Silas Hardoon made a name for himself in real estate. In his father's memory he built the Beth Aharon Synagogue near Suzhou Creek, which later served as a shelter for Polish Jews who had fled Europe. It has since been demolished. Once a well-respected member of both the French and International Councils, Hardoon's reputation turned scandalous when he took a Eurasian wife, Luo Jialing, and adopted a crowd of multicultural children. He then began to study Buddhism. His estate, including the school he had erected (now the grounds of the Shanghai Exhibition Centre) went up in smoke during the Sino-Japanese war. At the time of his death in 1931, he was the richest man in Shànghǎi.

Like Silas Hardoon, Elly Kadoorie began a career with David Sassoon & Sons in 1880 and he too broke away and amassed a fortune – in real estate, banking and rubber production. His famous mansion is the result of too much money left in the hands of an unreliable architect; after returning from three years in England, Kadoorie found a 19.5m-high ballroom aglow with 5.4m chandeliers and enough imported marble to warrant the name Marble Hall. Architecture detectives can still visit the staircases and peek at the ballroom of the former mansion, once the site of Shànghǎi's most extravagant balls and now home to the **Children's Palace** (Map pp80–1; 64 West Yan'an Rd); see also p102. Kadoorie died the year the communists took power; you can visit his mausoleum in the International Cemetery (Map pp120–1; Hongqiao Rd).

With their immense wealth, many Jewish families were pivotal in aiding the thousands of refugees who fled to Shànghǎi. The Kadoorie family resides in Hong Kong and is still involved in charity work.

Tomb, moved here from the International Cemetery in 1956, on the 20th anniversary of his death. Mao himself inscribed the memorial calligraphy.

LU XUN MEMORIAL HALL Map p104

鲁迅纪念馆 Lǚ Xùn Jiniànguǎn 窗 6540 2288; Lu Xun Park, 2288 North Sichuan Rd; 鲁迅公园内,四川北路2288号; adult/child & student Y8/4; ⑦ 9am-5pm; ⑧ Hongkou Stadium An excellent museum, this modern hall charts the life and creative output of Lu Xun (China's most celebrated modernist writer) with photographs, first editions, waxworks and the author's vestments (including his fedora and lamb-skin lined coat) and personal effects. Detailed English captions throughout. The museum bookshop sells Lu Xun's stories in English, French and German.

GONGQING FOREST PARK off Map pp58–9

H Map (pps-> 共青森林公园 Gòngqīng Sēnlín Gōngyuán ⑥ 6574 0586; www.gqsl.com; 2000 Jungong Rd; 军工路2000号; admission Y12; № 6am-5pm (last entrv 4pm)

The miserly lawn space in most of Shànghǎi's synthetic parks can leave one cold, but this vast expanse of forested parkland on the western shore of the Huangpu River is a leafy, wooded and tranguil slice of countryside in town. This is about as wild as you get in Puxi, with acres of willows, luohan pines, magnolias, hibiscus and nary a skyscraper in sight. Aim to spend half if not the whole day picnicking and wandering around this huge area, or hop into one of the buggies (Y10) for express tours around the grounds. Children will whoop at the sight of the roller coaster (Y20), rock climbing wall (Y20), adventure ground and fun fair. There's also a pricey football pitch (per hour Y400), angling, views over the Huangpu River, electric powered boats (per hour Y30) on the lakes and horse-riding. Sizzling in summer, if you want to spend the night in the park, there's the Gongging Forest Resort (共青 森林度假村; Gòngqīng Sēnlín Dùjiàcūn; 🖻 6588 1572; 2300 Jungong Rd; 军工路2300号; d Y180-200) in the park. It gets busy at weekends. The best way to get to the park and back is by sightseeing bus 8 from Shanghai Stadium (which also stops at the Bund and Renmin Square).

TRANSPORT: HÓNGKŎU & North Shanghai

Metro The No 3 (Pearl Light Railway) line offers access to Duolun Rd and Lu Xun Park; from the No 1 metro line change at Shanghai train station. lonelyplanet.com

Bus Route 21 runs up Sichuan Rd from near the Bund to Lu Xun Park past Duolun Rd; buses 22, 37 and 921 run up Dongdaming Rd and back down Changyang and Dongchanghzhi Rd; bus 934 goes down Changyang Rd to the Bund and Renmin Square. Sightseeing bus 8 from the Shanghai Stadium heads to Gongqing Forest Park via the Bund. Sightseeing bus 10 runs to Lu Xun Park from Shanghai Stadium.

AURA GALLERY Map p104

亦安画廊 Yl'ān Huàláng 窗 6595 0901; www.aura-art.com; 5th fl, 713 Dongdaming Rd;东大名路713号5楼; 🏵 10am-6pm Tue-Sun; 圓 Yangshu Pu Rd

This old warehouse space houses changing exhibits by young contemporary Chinese artists and is worth a stop en route to or from the Jewish area. Check magazine listings to see what's on. While you're at it, check to see what's exhibiting at the 3rdfloor DDM Warehouse (东大名仓库; Dôngdàmíng Cāngkù; 窗 3501 3212; www.ddmwarehouse.cn; Yue-Sun).

HÓNGKŎU & NORTH SHANGHAI Walking Tour

1 Hongkew Methodist Church This walk begins at the red brick Hongkew Methodist Church, also called Jingling Church (景灵堂), on Kunshan Rd (昆山路). Pop in and take a look at the interior: the church seats roughly 2000 worshippers during its early morning Sunday service.

2 Young Allen Court West along Kunshan Rd on the corner with Zhapu Rd (乍浦路) stands Young Allen Court (260 Zhapu Rd), a distinctive brick building constructed in 1923. Walk down the side of the alley for views of its three-storey architecture and the rear of the adjacent church towards the end.

3 Shíkùmén Houses Stroll north along Zhapu Rd from Kunshan Rd and pop into

106

HÓNGKŎU & NORTH SHANGHA

LU XUN

lonelyplanet.com

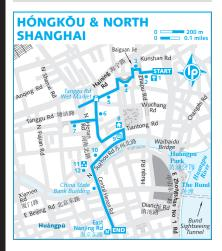
Lu Xun (born Zhou Shuren; 1881–1936) is one of China's most famous writers and is often regarded as the originator of modern Chinese literature. Part of China's May 4 literary movement, his main achievement was to break from the classical literary traditions of the past - unintelligible to most Chinese - to create a modern vernacular literature. He was also a fierce critic of China's social ills, which led to him being canonised by the communist hierarchy even though he was never a member of the Party. Lu Xun's most famous works are A Madman's Diary, The True Story of Ah Q and Kong Yi Ji. These are presented in two collections: Call to Arms and Wandering, both of which still make excellent reading today. Lu Xun was also famed for promoting woodcuts as a form of mass art.

the first pinched alley at No 313 (乍浦路 313弄) on your left. You will pass a line of typical shíkùmén houses, all decorated with distinctively carved lintels. Emerging from the alley, turn right along Baiguan Jie (百官街) for a short walk north to admire a further cluster of shíkùmén houses through the archway on your right.

4 Kunshan Huayuan Rd Walk south along Baiguan Jie and pass the modern Art Deco style apartment block at 227 Kunshan Rd on the corner. Slightly further south, turn west into Kunshan Huayuan Rd (昆山花园路), the first alley on your right, leaving Kunshan Park to your east. Note the lovely four-storey red

WALK FACTS

Start Hongkew Methodist Church End East Nanjing Rd metro station Distance 2km Duration One and a half hours



brick houses on your right as you walk west along the alley.

5 Lǐlòng Alleys Exit the alley onto North Sichuan Rd and walk south to turn west in Tanggu Rd (塘沽路). At the time of writing construction cranes were wheeling above the plot to the north, building a large tower, while the south edge of the road remains typified by low, two-storey ramshackle dwellings and small dishevelled *lilong* alleys such as Guangxing Li (广兴里) at No 597.

6 North Jiangxi Rd The Tanggu Rd Wet Market is worth a wander before heading south down North Jiangxi Rd, passing several lilóng alleyways to your east, including Taihua Li (泰华里) at No 192. North Jiangxi Rd is stuffed with pedestrians, beggars, chefs with steamers, kebab sellers and málàtàng (麻辣烫; spicy soup with meat and vegetables) vendors. Note the distinctive old house at No 174, with the full-form characters 爱 莲坊 above the door.

7 Qipu Market You will soon run into pushy vendors dragging foreigners towards outlets in the vicinity of **Oipu Market** (p135) along Oipu Rd. Keep an eye on your belongings as pickpockets mill about the crowded streets and foreigners are high priority targets.

8 New Asia Hotel When you reach Tiantong Rd (天潼路), stroll east to the New Asia Hotel (p194) at No 422, one of Shànghǎi's rich brood of extant Art Deco wonders.

9 Main Post Office Right across the road is the pompous Main Post Office, a grand building topped with a cupola and clock tower, ornamented with bronze statues coated in a green patina. Directly facing you as you cross the road is the entrance to the Shanghai

(Continued from page 108)

Post Museum (上海邮政博物馆; Shànghǎi Yóuzhèng Bówùguǎn; admission free; 🏵 9am-5pm Wed, Thu, Sat & Sun), an absorbing and detailed exhibition on the history of the postal service in Shánghǎi.

10 Embankment Building Exiting the Post Office, consider wandering across the bridge to the other side of the river where green strips of greenery prettify Suzhou Creek (boxed text, p60) and excellent views reach out to Broadway Mansions (p193) and Lùjiāzuĭ. West along North Suzhou Rd from the Post Office is the Embankment Building (河滨大厦; Hébīn Dàshà) at No 400, designed by architects Palmer & Turner and dating from the 1930s.

11 Former Tianhou Temple The site of the former Tianhou Temple (天后宫; Tiānhòu Gōng) is

on the other side of North Henan Rd, around 20m north of the bridge. It is one of Shànghǎi's principal historic temples and dedicated to the protector of seafarers, Tianhou. Remnant of the temple architecture survived until 2007 when road widening completely levelled the remains.

12 Former Chinese Chamber of Commerce A survivor just to the south is the former Chinese Chamber of Commerce (总商会) building, an overblown white edifice at 470 North Suzhou Rd in a gross state of neglect. Note the outline of where the red star was affixed just beneath the flagpole on the roof during more revolutionary times. Walk south over the bridge to East Nanjing Rd metro station, past the former China State Bank building at No 342 East Beijing Rd, a huge and rather gaunt Art Deco structure dating from 1933.

lonelyplanet.com

HÓNGKŎU & NORTH SHANGHAI

CHÁNGNÍNG & GŬBĚI 长宁、古北

Eating p166; Shopping p142; Sleeping p202

Sometimes confused with the Hóngqiáo airport area, which is a separate neighbourhood, Chángníng is out in the west of Shànghải and begins where the French Concession ends. Guběi lies to the south of it, with the West Yan'an Rd acting as a rough dividing line between the two areas. Both Chángníng and Guběi are dominated by uninspiring office blocks, big roads, various

commercial enterprises and shopping malls, as well as more apartment complexes, which are home to Shànghǎi's new middle class.

It hasn't always been this way. When the foreign powers were running things, the area to the west of Chángníng was still countryside and a playground for the rich to retreat to at weekends. The old Sassoon country estate is now the Cypress Hotel (p203), while the Shanghai Zoo (p123) sits on what was once the British Golf Club.

There are still plenty of foreigners knocking around Chángníng and Gúběi. Gúběi in particular is the most popular place for longterm expat families to live. There are large communities of Koreans, Japanese, Taiwanese and Westerners. One consequence of this is that Gúběi has some of the city's best westernstyle supermarkets, as well as pockets of Korean. Japanese and western restaurants and a selection of international schools.

top picks **CHÁNGNÍNG & GŬBĚI**

- Visit the narrow alleyways of the ancient town of Qībǎo (below) for a glimpse of old China in modern Shànghǎi.
- Enjoy the manicured lawns and the impressive selection of beasts on display at the Shanghai Zoo (p123).
- Take a day to tour the antique warehouses (p142) of Honggiao; you might find that Oing Dynasty piece you were looking for.
- Save yourself a trip into town and spend the night wining and dining at the Hongmei Rd Entertainment Street (p188).

Many visitors just pass through on their way to or from Hongqiao Airport, which handles domestic flights. But there are lots of furniture and antiques warehouses in the area that are worth a visit.

QĪBĂO Map pp58–9

七宝 Oībāo

CHÁNGNÍNG & GŬBĚI

3 6461 5208; 2 Minzhu Rd; Minhang district; 闵行区民主路2号; 'through ticket' to numerous sights Y30; 🕑 8.30am-4.30pm

The guzhen (ancient town) of Qībǎo - literally 'Seven Treasures' - in Shànghǎi's Minhang district dates back to the Northern Song dynasty (AD 960-1127). Easily reached from town, the ancient settlement prospered during the Ming and Qing dynasties. Now, it's run by the guaintly named Shanghai Qibao Ancient Town Tourism Exploitation Co. It's overrun with Chinese visitors, but is also littered with traditional, historic architecture, threaded by small, busy alleyways and cut by a picturesque canal. If you can blot out the crowds, then Qībǎo brings you some of the flavours of old China.

A visit to Qībǎo also gets you out of the centre of Shànghǎi – trading heaving flyovers for arched bridges, and wide streets for pinched alleyways - closer to the real China, where locals still raise eyebrows and

stare at foreigners. Vestiges of traditional village handicrafts survive, including traditional wooden bucket makers, and there are plenty of places to eat.

The best strategy is to just wander the streets, but worth ferreting out is the excellent Catholic Church (天主教堂; Tiānzhǔ Jiàotáng; ☎ 6479 9317: 50 Nan St: dawn-dusk daily, mass 6.30am Mon-Fri, 8am Sun), adjacent to a convent off Nan St, south of the canal. The singlespire edifice dates back to 1867 - pop inside and admire the bright, whitewashed interior, cooled by overhead fans and containing a confessional, small shuttered windows and an attractively painted ceiling. The church isn't on the official map, but it's down an alley off Yutang St. Watch out for the dogs that sit in the courtyard; they don't always take to foreigners.

The Qibao Jiao Temple (七宝教寺; Qībǎo Jiào Sì; admission Y5; (>7am-4.30pm) in the east of town is a modern affair hardly worth the effort. Other sights scattered through town include the Opera House (戏园; Xìyuán), the Cotton

Spinning & Weaving Workshop (棉织坊; Miánzhī Fáng; admission Y5; 😯 8.30am-5pm) and the Qibao Distillery Workshop (老酒坊; Lǎo Jiǔfáng; admission Y5: Ya 8.30am-5pm), all of which can be visited on the 'through ticket' (联票; liánpiào). Half-hour boat rides (per person Y10; 🕥 8.30am-5pm) along the picturesque canal slowly ferry passengers from Number One Bridge to Dongtángtān (东塘滩) and back.

Souvenir hunters and diners will be agog at the choice of shops and eateries simply stuffed along the narrow streets. Wander along Bei Dajie north of the canal for a plethora of small shops selling fans, dolls, tea and wooden handicrafts from traditional two-storey dwellings. A ticket office officially exists at the entrance to the town, but is sometimes shut, so just wander in. In the heat of summer, don't pass on the chǎobīng (炒冰; literally 'stir-fried ice'), platefuls of flavoured ground-up ice (Y2) ideal for slaking a thirst and bringing the mercury shooting down. Bus 92 (B line) departs for Oībǎo from Shanghai Stadium, or

take buses 91 or 803. A taxi from the centre of Shànghǎi costs Y50 to Y60.

SONG QINGLING MAUSOLEUM Map pp120-1

宋庆龄陵园 Songqingling Lingyuan 窗 6474 7183; 21 Songyuan Rd; 宋园路21号; adult/student Y20/10; 🕑 9am-5pm, last entry 4.30pm; 🕑 Honggiao Rd

Despite its hard-edged communist layout, this green park is excellent for a stroll and for escaping the relentless Hónggiáo skyline. Song Qingling (boxed text, p84) herself is interred in a low-key tomb here, but she is memorialised in the Song Qingling Exhibition Hall (宋庆龄陈列馆; Sòng Qìnglíng Chénlièguǎn) straight ahead from the main entrance, which itself looks like a Chinese Imperial tomb. Among the displays of Song memorabilia – including her black gípáo (cheongsam dress) – is a telling photograph of Marxist Westerners reading from Mao's Little Red Book back in the days when it was politically fashionable. The international

SHÀNGHĂI'S JEWS

Shànghǎi has two centuries of strong Jewish connections. Established Middle Eastern Sephardic Jewish families such as the Hardoons, Ezras, Kadoories and Sassoons built their fortunes in Shànghǎi, establishing at least seven synagogues and many Jewish hospitals and schools. It was Victor Sassoon who famously remarked: 'There is only one race greater than the Jews and that's the Derby'.

A second group of Jews, this time Ashkenazi, arrived via Siberia, Hā'erbīn and Tiānjīn from Russia after anti-Jewish programs in 1906. The biggest influx, however, came between 1933 and 1941, when 30,000 mostly Ashkenazi Jews arrived from Nazi Europe by boat from Italy or by train via Siberia. Many had been issued with visas to cross China by Ho Fengshan, Chinese consul-general in Vienna, who was recently honoured as the 'Chinese Schindler'.

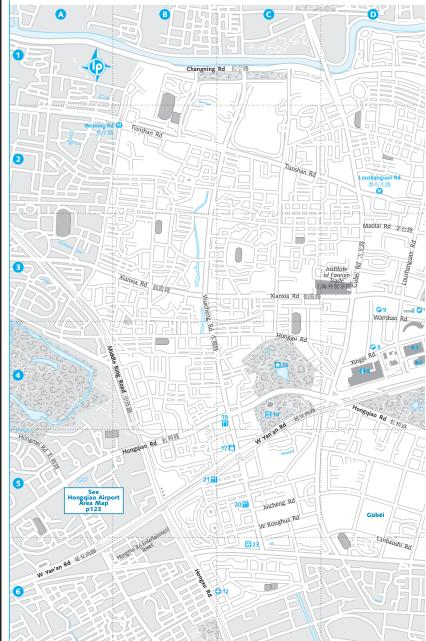
Shànghǎi was one of the few safe havens for Jews fleeing the Holocaust in Europe as it required neither a passport nor visa to stay. Gestapo agents followed the refugees and, in 1942, tried to persuade the Japanese to build death camps on Chongming Island. Instead, in 1943, the Japanese forced Jews to move into a 'Designated Area for Stateless Refugees' in Hóngkǒu.

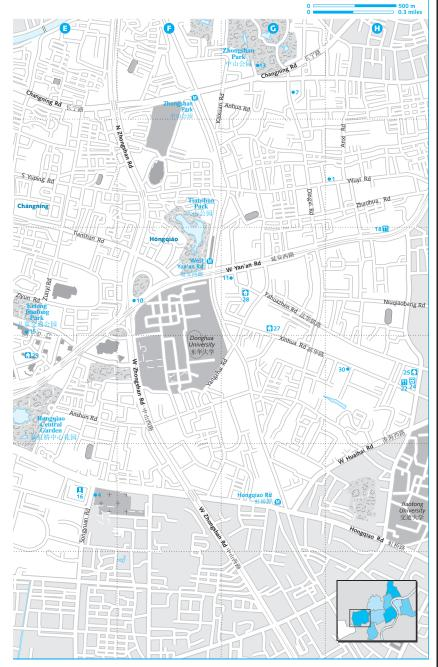
The Jewish ghetto (stateless Russians didn't have to live here) became home to Jews from all walks of life. It grew to shelter a synagogue, schools, a local paper, hospitals and enough cafés, rooftop gardens and restaurants to gain the epithet 'Little Vienna'. Those Jews who held jobs in the French Concession had to secure passes from the Japanese. specifically the notoriously unpredictable and violent Mr Goya. Poorer refugees were forced to bunk down in cramped hostels known as heime, and had to rely on the generosity of others. As the wealthy Anglophile Jewish trading families left in 1941, the situation grew even tighter. Still, the refugees heard of events in distant Europe and realised that they were the lucky ones.

Today there are a few remainders of Jewish life in Shànghǎi, such as the Ohel Moishe Synagogue (p105) and the former Jewish Club (1932) in the grounds of the Conservatory of Music (p174), where concerts are still performed. A new Museum of Jewish Refugees to China is planned for the site of the former Ohel Rachel Synagogue (Map pp98-9; 500 North Shanxi Rd). The synagogue was built by Jacob Elias Sassoon in the late 19th century and was recently restored for Hillary Clinton's visit. Nearby are the remains of the school founded on the grounds by Horace Kadoorie.

For information and pricey tours of Jewish Shànghǎi, contact the Centre of Jewish Studies Shanghai (上海 犹太研究中心; Shànghǎi Yóutài Yánjiū Zhōngxīn; Map pp80-1; 窗 5306 0606 ext 2476; Room 476, No 7, Lane 622, Central Huaihai Rd; tour US\$80; 🏵 9am-4pm). The centre offers one-day tours (for groups only) of Jewish Shànghǎi with English- and Hebrew-speaking guides and also has a fine library of books and periodicals.

CHÁNGNÍNG & GŬBĚI





CHÁNGNÍNG & GŬBĚI

CHÁNGNÍNG & GŬBĚI

SIGHTS

Fundazzle 翻斗乐......

INFORMATION

Alliance Française1 H2
DHL-Sinotrans 敦豪快递(see 6)
Dutch Consulate-General
荷兰领事馆2 D3
Japanese Consulate-General
日本领事馆3 D4
Mandarin Center 文化研习中心4 E5
Post Office 邮局(see 6)
Post Office 邮局(see 22)
Shanghai International Exhibition
Centre (INTEX)
上海国际展览中心5 D4
Shanghai International Trade Centre
上海国际贸易中心6 D4
Shanghai Spring International Travel
Service 春秋国际旅行社7 G1
Shanghaimart 上海世贸展馆8 D4
Singapore Consulate-General
新加坡领事馆9 D3
Snap Printing 时浪印刷10 F3
Tong Ren Tang 同仁堂11 G3
World Link 瑞新国际12 C6

(pp118-22) Vegetarian Lifestyle 枣子树.......(see 21) 13 G1

Tunuuzzie mit-1 /j.			
International Cemetery		ENTERTAINMENT 😇	(pp170-80)
万国公墓	(see 16)	Mandarin City 明都城游	泳池 <mark>23</mark> C6
Liu Haisu Art Gallery		Shanghai Film Art Centre	
刘海粟美术馆	14 C4	上海影城	<mark>24</mark> H4
Maxdo Centre 万都中心	15 E3		
Song Qingling Mausole	um	SLEEPING 🚹	(pp202-3)
宋庆龄陵园	16 E5	Crowne Plaza Shanghai	
		上海银星皇冠酒店	<mark>25</mark> H4
SHOPPING 💾	(pp142-3)	Hongqiao State Guest H	
Chine Antiques	(see 14)	虹桥迎宾馆	<mark>.26</mark> C4
Foreign Languages Bookstore		Manpo Boutique Hotel	
外文书店	17 C5	万宝大酒店	<mark>27</mark> G3
		Shanghai Hui'en Budge	
EATING 🚻	(pp166-7)	上海惠恩旅馆	
1221	18 H3	Sheraton Grand Taiping	yang
Bauernstube 农夫之家.	(see 29)	喜来登豪达太平洋大	饭店29 E4
Bellagio Café 鹿港小镇.	19 C4		
Bì Fēng Táng 避风塘	<mark>20</mark> C5	TRANSPORT	(pp225-34)
Carrefour 家乐福	21 B5	Spring Airlines 春秋航空	≚ (see 7)
Itoya 伊藤家	(see 15)	Train Ticket Office	
Marco Polo 马可波罗面		火车票预售处	30 H4

cemetery here also contains a host of foreign gravestones, including those of Jewish, Vietnamese and Western settlers of Shànghǎi.

CHANGFENG OCEAN WORLD Map pp58-9

长风海底世界 Chángfēng Hǎidǐ Shìjiè a 6233 8888; Gate No 4, Changfeng Park, 451 Daduhe Rd; 大渡河路451号长风公园4号门; adult/child Y110/80; 🕅 9am-5pm

Adults may find this subterranean aquarium dank, dingy and dear, but the little people will adore the clownfish and shark tunnel. Parents with strollers: the lift bypassing the slog down the stairs may or may not work.

ZHONGSHAN PARK Map pp120-1 中山公园 Zhōngshān Gōngyuán 780 Changning Rd; 长宁路780号; park admission

Y2, Fundazzle Y25; 🕅 6am-5pm, Fundazzle 9am-5pm; (2) Zhongshan Park

Known as Jessfield Park to the British, this is a moderately interesting park located in the north east, in the former 'Badlands' area of 1930s Shànghǎi. Kids will like Fundazzle (翻 斗乐; Fāndǒulè), an adventure playground with slides, mazes and tunnels.

LIU HAISU ART GALLERY Map pp120-1 刘海粟美术馆 Liú Hǎisù Měishùguǎn 窗 6270 1018; 1660 Honggiao Rd; 虹桥路 1660号; admission Y5-20; 🕅 9am-4pm Tue-Sun This hulking gallery exhibits works of the eponymous painter, as well as often impressive visiting exhibitions, with the Chine Antiques (p142) store in the lobby. Check the expat magazines for exhibition details.

CHINESE CHRISTIANS

Shànghǎi has at least 140,000 Catholics, largely due to its history of Jesuit communities. St Ignatius Cathedral (p127) is the largest in the city. Relations between the government and the Chinese Catholic Church are uneasy, as the church refuses to disown the Pope as its leader. Nor does China's one-child policy sit well with the Catholic stand on abortion. For this reason, the Vatican maintains diplomatic relations with Taiwan, much to China's consternation. For more on Christianity in China, see p34.

To see or take part in prayer, Catholics can visit the Christ the King Church (君王天主堂; Jūnwáng Tiānzhǔtáng; Map pp80–1; cnr Julu Rd & Maoming Rd), St Ignatius Cathedral (p127) or the splendid Catholic Church in Qībǎo (p118). Protestants can visit the lively Community Church (p86), with Sunday school for children and a small nursery for toddlers. There is also a growing flock of modern, newly built churches throughout Shànghǎi, including in Pǔdōng. There are also other marvellous Catholic churches in Zhujiajiao (p220) and an old Protestant church in Hángzhôu (p213).

HONGQIAO AIRPORT AREA

Drinking p188; Shopping p143; Sleeping p203

Not far from Shanghai Zoo (below), Hongqiao Airport lies northwest of a huge knot of flyovers that results from the convergence of West Yan'an Rd and the outer ring road. The area is thin on sights, but Shanghai Zoo unsurprisingly (it was once the British Golf Club) has some absolutely gorgeous lawns to laze around on in summer. The district has some handy hotels for those who aim to be near the airport .

SHANGHAI ZOO Map p123

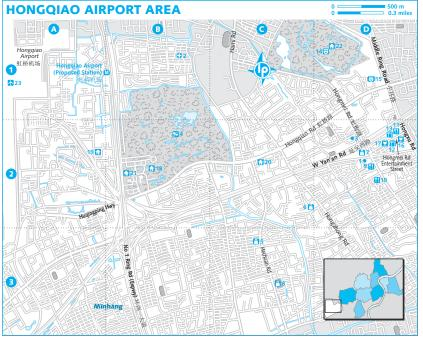
上海动物园 Shànghǎi Dòngwùyuán ☎ 6268 7775: 2381 Honogiao Rd: 虹桥路 2381号; admission (incl elephant show) Y40, children under 1.2 m free; 🕅 6am-5pm Apr-Sep, 6.30am-4.30pm Oct-Mar

As Chinese zoos go, this is just about the best there is, and it makes for a good day out for those who have kids in tow. There's a decent selection of beasts from woolly twin-humped Bactrian camels to spindly legged giraffes, gorillas, lions, lots of different monkeys, giant pandas and polar bears – but some of the enclosures they're housed in are less than ideal. The Shànghǎi folk flock here to eniov one of the city's most picturesque and well-tended acreages of green grass.

TRANSPORT: HONGOIAO AIRPORT AREA

Metro No 2 line is currently being extended. Bus Route 911 along Honggiao Rd to Central Huaihai Rd and the Old Town; the zhōngwěixiàn bus (a bus route without a number) runs along Wuzhong Rd, then north along West Zhongshan Rd to Zhongshan Park metro station; Bus 48 runs from Gubei Rd along Honggiao Rd, Fanyu Rd and on to Pu'an Rd, south of Renmin Square.

Picnic-goers dive onto the lawns for a spot of sun, while electric tour **buggies** (tour Y10: Y10: 8.30am-4.30pm) whirr along shaded paths through old-growth woods every



122

CHÁNGNING & GŪBĚI

HONGQIAO AIRPORT AREA

HONGQIAO AIRPORT AREA

INFORMATION
Active Kidz Shanghai
Shanghai Health & Quarantine B
上海国际旅行保健中心
Shanghai Worldfield Conventior
Centre & Hotel
上海世博会议大酒店
CICUTE (m

虹桥国际珍珠城......

lonelyplanet.com

Active Kidz Shanghai1 D2	中中家缘家具
Shanghai Health & Quarantine Bureau	
上海国际旅行保健中心2 B1	EATING 🚻
Shanghai Worldfield Convention	City Diner9
Centre & Hotel	City Shop 上海时代广场10
上海世博会议大酒店3 D2	Hongmei Rd Entertainment
	Street(see
SIGHTS (pp123-4)	Indian Kitchen11
Shanghai Zoo 上海动物园4 B2	Las Tapas12
	Simply Thai13
SHOPPING 🗂 (pp142-3)	
Guyi Antique Furniture	ENTERTAINMENT 😇 (pp170
古意古典家具有限公司5 C3	Breeze Yoga
Henry Antique Warehouse	双元论瑜伽中心14
亨利古典家具6 C2	Xianxia Tennis Centre
Hongqiao International Pearl City	仙霞网球中心15
町桥国际珍珠城 7 D2	

10 to 15 minutes. There's a lovely Children's Zoo, where the little ones can shower chubby piglets and billy goats with handfuls of grain, go fishing for goldfish or ride the ponies. A big old creaking wheel (Y8) revolves above the whole menagerie, itself navigable on foot with a map (Y1) from the information kiosk at the entrance or by following the signs. The elephant show (10am-3.30pm, every 30 minutes) will have most adults cringing, but kids will surely adore handing out sticks of sugar cane to be scooped up by inquisitive trunks.

You can get there by taking either bus 831 from Jinling Rd near the Bund; bus 505 from Renmin Square; or bus 911 along Huaihai Rd.

Zhōngzhōng Jiāyuán Gōngsī	DRINKING 📮 (p188)
中中家缘家具8 C3	Baby Bamboo(see 17)
	Blue Frog16 D2
EATING 🚻	Hongmei Rd Entertainment
City Diner9 D2	Street 虹梅路休闲街17 D2
City Shop 上海时代广场10 D2	
Hongmei Rd Entertainment	SLEEPING 🚺 (p203)
Street(see 17)	Cypress Hotel 龙柏饭店18 B2
Indian Kitchen11 D2	Huamao Hotel 华贸宾馆19 A2
Las Tapas12 D2	Marriott Hotel Honggiao
Simply Thai 13 D2	万豪虹桥大酒店20 C2
	Shanghai International Airport
ENTERTAINMENT 😨 (pp170-80)	Hotel 上海国际机场宾馆
Breeze Yoga	Xijiao State Guest House
双元论瑜伽中心14 D1	西郊宾馆
Xianxia Tennis Centre	
仙霞网球中心15 D1	TRANSPORT (pp225-34)
	Hongqiao Airport 虹桥机场

Not far from the zoo, in the grounds of the Cypress Hotel (p203), is the former Sassoon Mansion.

SHANGHAI YINQIXING **INDOOR SKIING** off Map pp58-9

银七星市内滑雪场

Yíngīxīng Shìnèi Huáxuěchǎng

回 5485 3248; 1835 Qixing Rd, Xinzhuang; 莘庄 七星路1835号; admission per hr Mon-Thu Y98, per hr Fri & Sat Y118; 🕑 9.30am-10.30pm Mon-Thu, 9.30am-1am Fri & Sat; 🕲 Xinzhuang The slope is aimed at first-timers so don't expect anything overly long or steep, but chil-

dren will love it. The snowboard park is more challenging. To get there take the metro to Xinzhuang and hop in a taxi or catch the free shuttle bus (every 30 minutes).

XÚJIĀHUÌ & SOUTH SHANGHAI 徐家汇、南上海

Eating p167; Shopping p143; Sleeping p203

Bordering the southwestern end of the French Concession, Xújiāhuì was known to 1930s expats as Zicawei or Sicawei. Originally a Jesuit settlement dating back to the 17th Century, there's still a strong Catholic flavour to the neighbourhood, with the magnificent Bibliotheca Zi-Ka-Wei (below) and St Ignatius Cathedral (p127) holding firm against the ever-encroaching office blocks.

Nevertheless, Xújiāhuì is more of a monument to capitalism than Catholicism these days. The area is dominated by giant shopping malls and department stores that circle a five-way intersection that's insanely busy even by Shànghǎi standards. It's one of the most popular shopping strips in the city and packed at weekends.

A short walk northeast is the pleasant Xujiahui Park. To the northwest is Jiaotong University, one of Shànghǎi's best. Head south on North Caoxi Rd past the Shànghǎi Film Studios and you reach the Shanghai Stadium, the city's biggest venue for sporting events and

big-league pop concerts. Just beyond that is one of the world's largest outlets of Ikea. South Shanghai is home to the impressive and ancient Longhua Temple (p127), as well as a couple of amusement parks that are great places to take kids who are rebelling against sightseeing.

BIBLIOTHECA ZI-KA-WEI Map p126

徐家汇藏书楼 Xúiiāhuì Cángshūlóu **6487 4095 ext 208: 80 North Caoxi Rd:** 漕溪 北路80号; admission free; 🕑 9am-5pm Mon-Sat, library tour 2-4pm Sat; 🕲 Xuijahui Among the several Jesuit monuments littering Xújiāhuì is the imposing St Ignatius Catholic Library, the Bibliotheca Zi-Ka-Wei, established in 1847 by the local Jesuit mission. Home to 560,000 volumes in Greek, Latin and other languages, the edifice consists of two buildings, with the library itself housed in the lower, two-storey, eastfacing building that partially arches over the pavement. The reading room upstairs in the adjacent four-storey building (the one with

TRANSPORT: XÚJIĀHUÌ & **SOUTH SHANGHAI**

Metro Lines 1, 3 (Pearl Light Railway) and 4 run through the district. Xiujiahui and Shanghai Indoor Stadium stops are on the line 1. Shanghai Stadium, Shanghai Indoor Stadium and Yishan Rd stops are on line 4. The No 3 line stops at Caoxi Rd, near Shanghai Indoor Stadium.

the verandas) is a blissful oasis of quiet amid the consumer frenzy of the surrounding area. There's a limited collection of mostly English-language tomes, or you can admire the plaster plaque of St Ignatius Loyola on his deathbed or the carving of Jesus with the Virgin Mary. The best time to arrive is on Saturdays, when free quided tours of the highlight main library (Dà Shūfáng) are held. English guides are on hand to take you through a truly magnificent collection of antiquarian tomes, arranged in a beautiful historic library laid out on one floor with a gallery above. Wander past tomes on ecclesiastical history, Philosphica, Res Sinenses (Things Chinese) and other erudite branches of Jesuit learning. This is one of Shànghǎi's top sights and the 15-minute tours are limited to 10 people, so it's best to phone ahead to book your place. No photography is allowed. Taking up residence on the ground floor is the well-lit and spacious Wan Fung Art Gallery (云峰画苑; Yúnfēng Huàyuàn; 🖻 6487 4072; www.wanfung.com.cn), a further zone of period features, polished floorboards, some spectacular paintings, local sculpture and prints.

top picks

Take a tour around the Bibliotheca Zi-Ka-Wei

Explore the Longhua Temple & Pagoda (p127),

Shànghǎi's finest Xinjiang restaurant, Xinjiang

Fengwei Restaurant (p168); one of the liveliest

spots in town, dancing is optional, but the black

Join the crowds of Shanghainese who flock to the

Take the kids to the Jinjiang Amusement Park

Shanghai Botanical Gardens (p128), for wedding

(left), one of the finest libraries in China.

the oldest monastery in Shànghǎi.

beer compulsory.

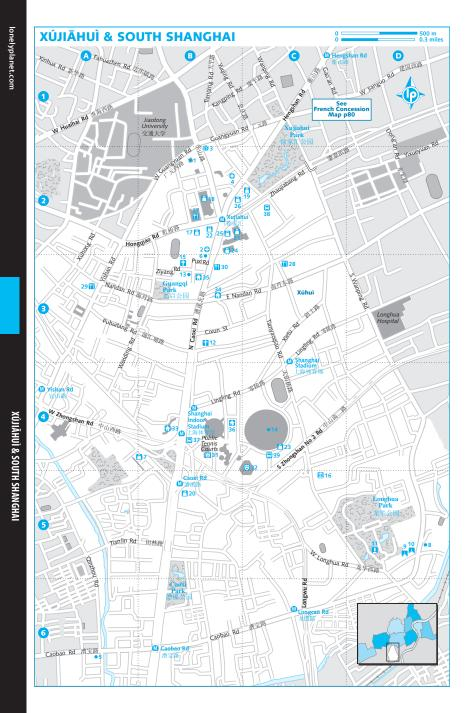
(p128).

Spend a night celebrating Uighur-style at

pictures amidst the flora and fauna.

XÚJIĀHUÌ & SOUTH SHANGHAI

HONGQIAO AIRPORT AREA



LONGHUA TEMPLE & PAGODA Map p126

龙华寺、龙华塔 Lónghuá Si & Lónghuá Tǎ 窗 6457 6327; 2853 Longhua Rd; 龙华路2853号; admission Y10; 🏵 7am-5pm; 🕲 Longcao Rd or bus 44 from Xujiahui

Southwest of central Shànghǎi, close to the river, this is the oldest and largest monastery in Shànghǎi. Said to date from the 10th century, it has been much renovated. *Lónghuá* refers to the pipal tree under which Buddha achieved enlightenment.

There are five main halls, starting with the Laughing Buddha Hall. To either side of the entrance are a bell and a drum tower. The temple is famed for its 6500kg bell, which was cast in 1894. There are several side buildings to explore, including the Thousand Luohan Hall, in which is arrayed a huge legion of glittering arhat. A large effigy of Sakyamuni seated on a lotus flower is contained within the main hall – the Great Treasure Hall. Beyond the main hall are a vegetarian restaurant and a further imposing hall – the Sanshengbao Hall – with a golden trinity of Buddhist statues. Opposite the temple entrance rises the much-restored seven-storey, 44m-high Longhua Pagoda, originally built in AD 977. Sadly, visitors are not allowed to climb the pagoda, but a sprawl of stalls selling snacks and souvenirs fans out in the vicinity. Across the road is a further complex of fast-food outlets.

The best time to visit is during the Longhua Temple Fair, in the third month of the lunar calendar (usually during April or May). A short walk north along Longhua Rd is the Longhua Flower & Bird Market (龙华花鸟市 场; Lónghuá Huāniǎo Shìchǎng), a relaxing stretch of chirping crickets and bird song.

ST IGNATIUS CATHEDRAL Map p126 徐家汇天主堂 Xújiāhuì Tiānzhǔtáng @ 6438 4632; 158 Puxi Rd; 蒲西路158号; ※ 1-4.30pm Sat & Sun; @ Xujiahui

Southwest of the Bibliotheca Zi-Ka-Wei, the dignified twin-spired St Ignatius Cathedral (1904) is a major Xújiāhuì landmark, its ecclesiastical form reflected in much of the local architecture. The church is twin-spired and red brick, with two belfries and a statue of Christ above the door, flanked by the

Changhaillada 上海 Rif Ja

XÚJIĀHUÌ & SOUTH SHANGHAI

(pp125-9

SIGHTS

Bibliotheca Zi-Ka-Wei 徐家汇藏书楼..... ..<mark>6</mark> B3 lkea 官家家居**7** B4 Longhua Flower and Bird Market 龙华花鸟市场......8 D5 Longhua Pagoda 龙华塔......9 D5 Longhua Temple 龙华寺10 D5 Martyrs Memorial 龙华烈士陵园... 11 D5 St Ignatius Cathedral 徐家汇天主教堂 12 B3 Shanghai Film Studios 上海电影制片厂13 B3 Shanghai Meteorological Bureau 上海市气象局14 B3 Shanghai Stadium 上海体育场.....15 C4

Unique Hill Gallery 奇岗草堂.......16 C5 Wan Fung Art Gallery 云峰画苑... (see 6) SHOPPING P (pp143-4) Foreign Languages Bookstore B2 外文书店......17 B2 Giant 捷安特......(see 23) Grand Gateway 港汇广场......18 B2 Hui Jin Department Store 汇金百货......19 C2 Ikea 宜家家居 (see 7) Jim Dandies......20 B5 **Orient Shopping Centre** 东方商厦. Oyama 欧亚马折叠车......23 C4 Pacific Digital Plaza No 1 Store 太平洋数码广场一期...... 24 R2 Pacific Digital Plaza No 2 Store 太平洋数码广场二期.... Shanghai No 6 Department Store 第六百货.....26 B2

EATING 🖬

Grand Gateway 港汇广场(see 18)	
Hongji Free Plaza	
弘基休闲广场	
toya 伊藤家(see 34)	
Longhua Temple Restaurant	
龙华饭店(see 10)	

(pp167-8)

Shanghai Uncle 上海阿叔	
Xinjiang Fengwei Restaurant	
维吾尔餐厅	
(原新疆风味饭店)	
Ye Olde Station Restaurant	
上海老站30 B3	
Zen 采蝶轩酒家(see 18)	
ENTERTAINMENT 😇 (pp170-80)	
Kodak Cinema World	
柯达电影世界(see 21)	
Public Tennis Courts 网球场31 B4	
Shanghai Stadium	
上海体育场(see 15)	
Shanghai Swimming Pool	
上海游泳馆32 C4	
SLEEPING 🚺 (pp203-4)	

SLEEPING 🚹	(pp203-4)
Huating Hotel 华亭宾馆	33 B4
Jianguo Hotel 建国宾馆	34 B3
Qixiang Hotel (Meteorologic	al Hotel)
气象宾馆	35 B3
Regal Shanghai East Asia	
富豪东亚酒店	<mark>36</mark> B4
TRANSPORT	pp225-34)
Bus Station 客运站	37 B4
Bus to Pudong Airport	
至浦东飞机场的公共汽车	<mark>38</mark> C2
Shanghai Sightseeing Bus Ce	entre

上海旅游集散中心.....

39 C4

XÚJIĀHUÌ & SOUTH SHANGHAI

XU GUANGQI

Xújiāhuì ('the Xu family gathering') is named after Xu Guangqi (1562–1633), a Chinese renaissance man. Xu was an early student of astronomy, agronomy, and the calendar and he established a meteorological observatory that relayed its information to the tower on the Bund. He was then converted to Catholicism by Matteo Ricci and baptised with the name Paul. Xu became a high official in the Ming court and bequeathed land to found a Jesuit community, which eventually led to the construction of St Ignatius Cathedral. Xu's tomb can still be visited in nearby **Guangqi Park** (Map p126), next to the modern-day Shanghai Meteorological Bureau, and stands as an inspirational symbol of Shànghǎi's openness to accept foreign ideas.

four apostles. A long span of gothic arches, its nave is ornamented on the outside with rows of menacing gargoyles. Much of the stained glass is missing, but colourful replacements (some with Chinese inscriptions) have been installed. A large copy of the Last Supper hangs over the door, and when the church is open, stalls in the entrance sell Catholic trinkets, including plaster busts of the Virgin Mary.

The cathedral is a short walk south of the Xujiahui metro station (metro exit 3). Mass is held on Sunday at 6am, 7.30am, 10am and 6pm; on weekdays at 7am and on Saturday at 6pm (and the first Friday of the month at 6pm). Across North Caoxi Rd is the former St Ignatius Convent, now the Ye Olde Station Restaurant (p167).

SHANGHAI BOTANICAL GARDENS Map pp58–9

上海植物园 Shànghǎi Zhíwùyuán 窗 5436 3369; 997 Longwu Rd; 龙吴路997号; admission Y20; 🏵 7am-6pm; ③ Shilong Rd light rail

The location just off the busy and polluted Longwu Rd is hardly idyllic, but the Botanical Gardens offer an escape from Shànghǎi's synthetic cityscape. The Tropicarium gives you the chance to get close to tropical flora; take the lift to the 6th floor for an impressive view of the gardens. Some of the flower arrangements are a little twee, but the place is well-maintained and busy. On weekends, it's a popular place for couples to take wedding photos.

The northern side has a dusty memorial temple, originally built in 1728. It's dedicated to Huang Daopo, who supposedly

kick-started Shànghǎi's cotton industry by bringing the knowledge of spinning and weaving to the region from Hǎinán.

JINJIANG AMUSEMENT PARK Map p207 锦江乐园 Jǐnjiāng Lèyuán

② 5493 7999; 201 Hongmei Rd; 虹梅路201号; admission Y70; ♀ 9am-10pm summer, to 5pm winter; ⑨ Jinjiang Park

Roller coasters, rides and a huge Ferris wheel are all here in this amusement park. It's a bit out of town, but easy to get to, as it has its own metro station.

DINO BEACH off Map pp58–9 热带风暴 Rèdài Fēngbào @ 6478 3333; 78 Xinzhen Rd; 新镇路78号; adult Y150, child under 1.5m Y80; ⁽¹⁾ 2-11pm Mon,

10am-midnight Tue-Sun, Jun-Sep only Way down south in Mĭnháng district, this popular summer place has a beach, a wave pool, water slides and tube hire to beat the Shànghǎi summer heat and keeps going late. But it's absolutely heaving at weekends. There are shuttle buses from Shanghai Stadium metro station.

MARTYRS MEMORIAL Map p126 龙华烈士陵园 Lónghuá Lièshì Língyuán Longhua Rd; 龙华路; admission Y1, memorial hall Y5; 论 Gam-5pm, museum 9am-4pm; @ Longcao Rd

Next to the Longhua Temple, this park marks the site of an old Kuomintang prison, where 800 communists, intellectuals and political agitators were executed between 1928 and 1937. You can take a modern underground tunnel to the original jailhouses and the small execution ground. Scattered throughout the manicured lawns are epic sculptures of workers and soldiers, depicted in true socialist-realism art style. During WWII this area was a Japanese internment camp and airfield, as depicted in the JG Ballard novel and Spielberg film *Empire of the Sun*. To get here, you can take bus 44 from Xujiahui.

UNIQUE HILL GALLERY Map p126 奇岗草堂 Qígǎng Cǎotáng 窗 5410 4815; Room 301, Tianlong Apt, 907 Tianyaoqiao Rd; 天钥桥路907号301房间; 窗 Shanghai Indoor Stadium

You'd never guess there was a gallery hidden in this anonymous apartment block east of Shanghai Indoor Stadium. The changing exhibits are strong on Old Shànghǎi memorabilia, such as cigarette posters and period photos. Some items are for sale. Check listings magazines or call (they speak English) to see what's on before heading out here.

GUILIN PARK Map pp58-9

桂林公园 Guilín Göngyuán 窗 6483 0915; Caobao Rd; 漕宝路; admission Y2; 论 6am-6pm; ③ Shanghai South Railway Station This park probably isn't worth a special visit but it's a pleasant enough place. It's famous for its spring blossoms, gardens and because it houses the former residence (1932) of the gangster 'Pockmarked' Huang Jinrong, It's now a teahouse.

XÚJIĀHUÌ & SOUTH SHANGHAI Walking Tour

1 Xuhui Middle School From Xujiahui metro station, take exit 12 to walk around the south of Grand Gateway and cross to the south of Hongqiao Rd (虹桥路) to admire the red brick form of the historic Xuhui Middle School (徐汇中学; Xúhuì Zhōngxué), rising up behind a branch of Shanghai Book Traders.

2 Bibliotheca Zi-Ka-Wei Retracing your steps and walking south onto North Caoxi Rd (曹溪北路) will take you underneath the upper floor of the north building of the Jesuitbuilt Bibliotheca Zi-Ka-Wei (p125), partially built over the pavement. Tours of its magnificent library are held on Saturdays between 2pm and 4pm. Adjacent to the library to the south is the Priest's Residence.

3 St Ignatius Cathedral Across North Caoxi Rd stands a former **convent** which belonged to the Helpers of the Holy Souls, now serving as Ye **Olde Station Restaurant** (p167). Continue walking on the west side of North Caoxi Rd to turn into Puxi Rd and approach **St Ignatius Cathedral** (p127), its cool interior a welcome respite from the relentless Shànghǎi summer heat.

4 Former Major Seminary Just south of the cathedral at 166 Puxi Rd is the Jesuit-built Xujiahui Observatory, now part of the Shanghai Meterological Bureau. Continue along North Caoxi Rd and turn west into East Nandan Rd (南丹东路) where you will see a further Jesuit-constructed building on the far side of the road, the former Major Seminary. **5 Guangqi Park** Escape the stuffy streets by wandering around pleasant **Guangqi Park** (boxed text, opposite), named after the Catholic scholar Xu Guangqi whose tomb lies within the park.

6 C Y Tung Maritime Museum Return to Xujiahui metro station and consider walking up Huashan Rd (华山路) to the **CY Tung Maritime Museum** in the grounds of Jiaotong University, appreciating the splendid university architecture, including the magnificent Library Building, before returning to Xujiahui metro station along Huashan Rd.

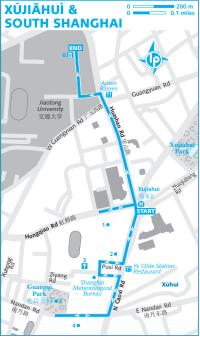
WALK FACTS

Start Xujiahui metro station End Xujiahui metro station Distance 2km (3.5km including C Y Tung Maritime

Museum) Duration One and a half hours (two and a half hours

including C Y Tung Maritime Museum) Fuel stop Ajisen Ramen (cnr Huashan Rd & Guangy-

uan Rd)



XÚJIĂHUÌ & SOUTH SHANGHAI

© Lonely Planet Publications

© Lonely Planet Publications. To make it easier for you to use, access to this chapter is not digitally restricted. In return, we think it's fair to ask you to use it for personal, non-commercial purposes only. In other words, please don't upload this chapter to a peer-to-peer site, mass email it to everyone you know, or resell it. See the terms and conditions on our site for a longer way of saying the above - 'Do the right thing with our content.'