
D 528 D35





### OXFORD UNIVERSITY PRESS

# WAR ATLAS

COMPILED AND DRAWN

BY

B. V. DARBISHIRE, M.A.

Trinity College

8d.

HUMPHREY MILFORD

OXFORD UNIVERSITY PRESS

LONDON EDINBURGH GLASGOW NEW YORK TORONTO
MELBOURNE BOMBAY

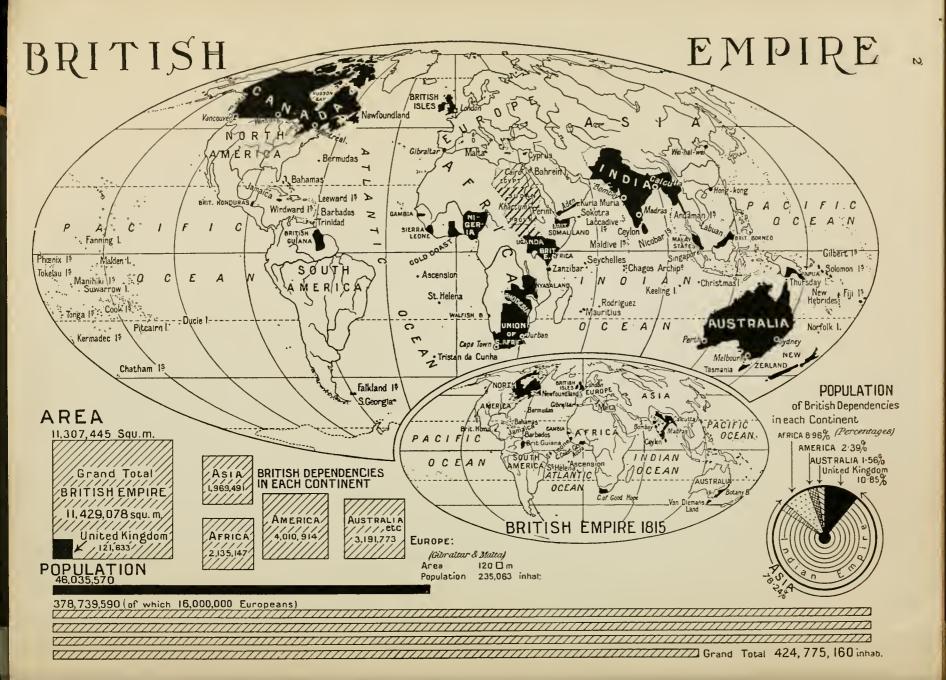
1915

- Page 2. THE BRITISH EMPIRE. The British Empire at the opening of the war. The smaller map shows its extent in 1815.
- Page 3. DEPENDENCIES OF THE EUROPEAN POWERS. In each case motherland and dependencies are shown in black.
  - The Area and Population Diagrams on both pages are drawn to a uniform scale, thus facilitating comparison between the British Empire and other countries. Area is shown by means of the squares, population by the bands. The mother-country in each case is shown in black, while the shaded portions refer to the dependencies, the area and population figures being given in each case. The grand totals are given in the oblongs. The figures as stated are the most recent as given in the Statesmau's Year Book, 1914. They do not all refer to the same year, but this, of course, makes no difference to the illustrative value of the diagrams.
  - In the case of the British Empire, the area of the dependencies in each continent is shown by a separate square, and the population by means of a percentage diagram, which latter brings out the striking fact that 75 per cent. of the inhabitants of the British Empire live in India.
- Pages 4 and 5. CENTRAL EUROPE. A physical map of the main war-area, giving political boundaries and chief railways. In order not to overcrowd the map, the names of countries have been omitted, and only a few district names, which are of special importance in connection with the military operations, inserted. A more detailed political map of the area will be found on page 12.
- Pages 6 and 7. THE COUNTRIES ROUND THE MEDITERRA-NEAN. The six small maps illustrate the historical geography of South-Eastern Europe, with special reference to the Turkish Empire.
  - 1350. The Great Serbia under Stephen Dushan. The Byzantine Emperor still holds both shores of the Bosporus.
  - 1444. The Turks have crossed into Europe, but Constantinople is still held against them.
  - 1512. Constantinople has fallen (1453) and the Turks hold all the peninsula as far north as a line drawn through. Belgrade.
  - 1687. The greatest extent of Turkey in Europe. The kingdom of Hungary has been reduced to a narrow strip, and the Turks have even (unsuccessfully) besieged Vienna, in 1683.
  - 1699. The kingdom of Hungary has been re-established, and the Morea is temporarily in the hands of the Venetian Republic.

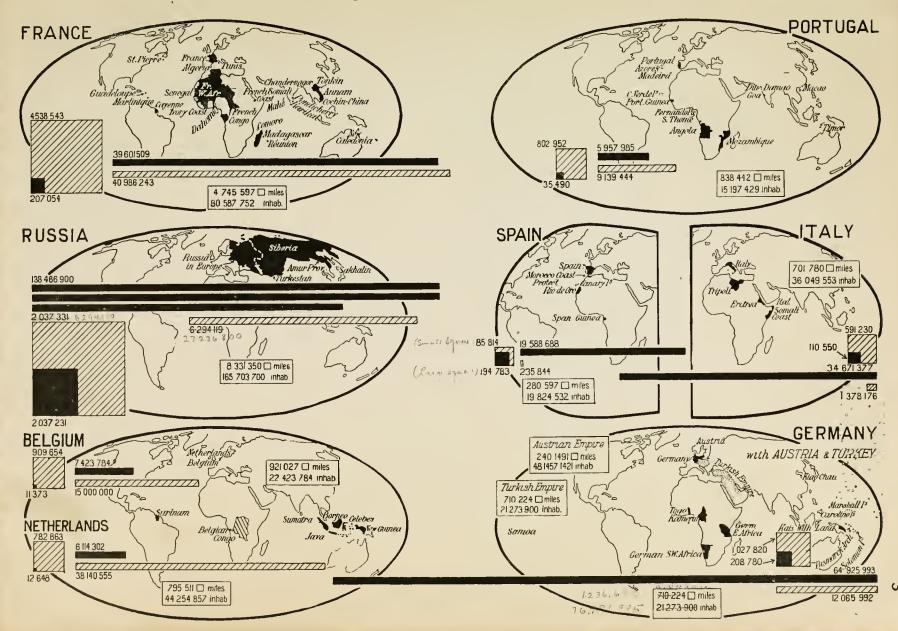
### LIST OF MAPS

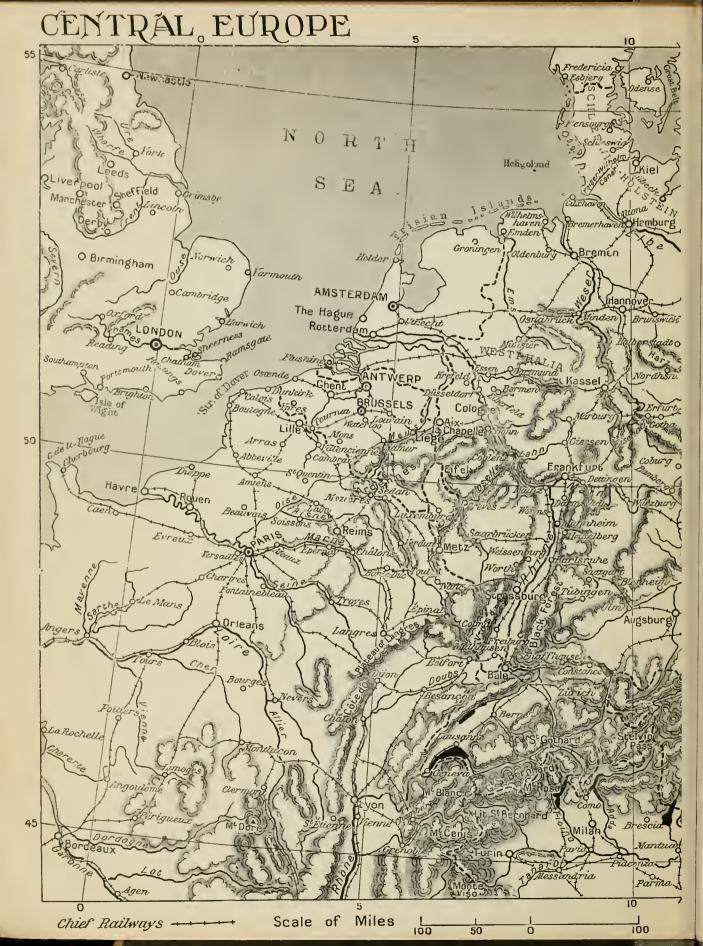
BRIT	TISH EMPIRE	Popui		Diagra:	ms.		•		PAGE 2
DEP	ENDENCIES OF THE EUROPEAN POWER Area and Population Diagrams.	lS (7	Maps)	•	٠	•		•	3
CEN'	TRAL EUROPE (CHIEF WAR AREA) .								4-5
THE	COUNTRIES ROUND THE MEDITERRAN Insets: 6 Maps showing extent of Turkey and 1856.					14, 1512			6-7
BELO	GIUM AND NORTH-EASTERN FRANCE	٠						•	8-9
THE	SEAS OF NORTH-WESTERN EUROPE								10
WES	TERN FRONTIER OF RUSSIA			•					11
GER	MANY AND AUSTRIA-HUNGARY (Political								12
CEN'	TRAL EUROPE (Ethnographical)								13
TERI	RITORIAL GROWTH OF BRANDENBURG-Brandenburg in 1417, 1598, 1640, and 1688		,						14
GER	MANY, 1866-1871	•			•				15
NET	HERLANDS AND BELGIUM (3 Maps) . 1786; 1813 to 1830; since 1830.	•			٠		•		15
THE	THREE PARTITIONS OF POLAND . 1772, 1793, 1795								16
THE	BALKAN STATES FROM 1878 (4 Maps) TREATY OF SAN STEFANO; TREATY OF BERLIN;	. 1915		re Bal	KAN W	ar): 19	. 14.		16

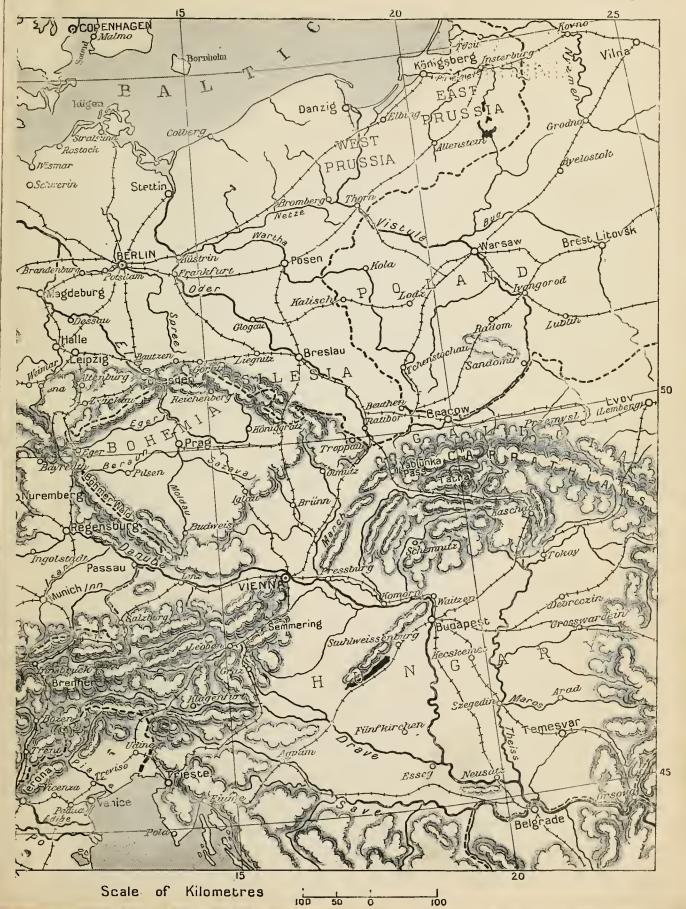


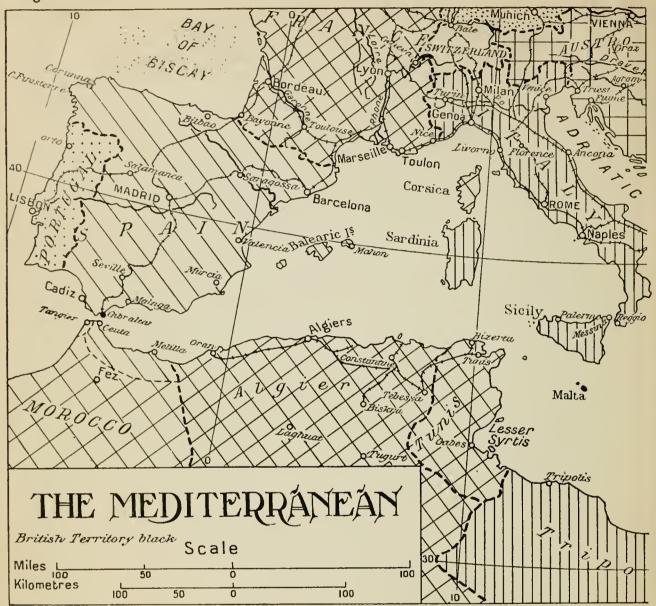


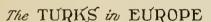
### DEPENDENCIES of the EUROPEAN POWERS











(See also p. 16, The Balkan States since 1878)





Eastern (Byzantine) Empire

Magyars WW

Turkish Empire

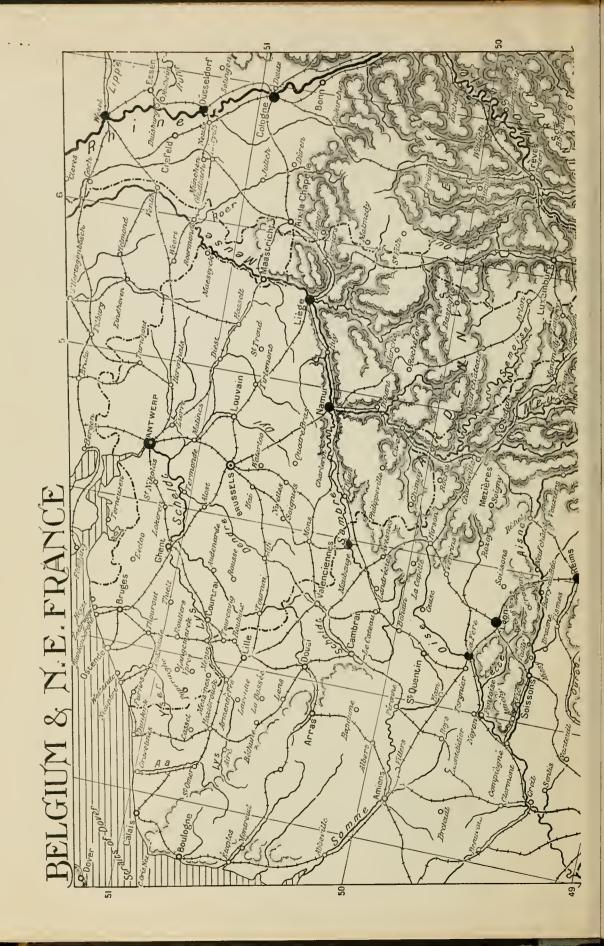
Latin Powers

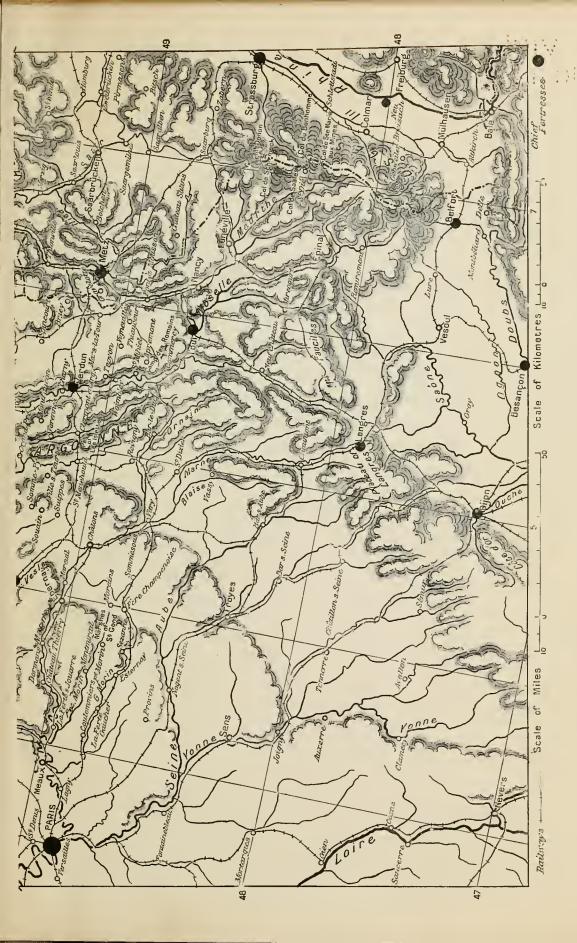
Venice VIII





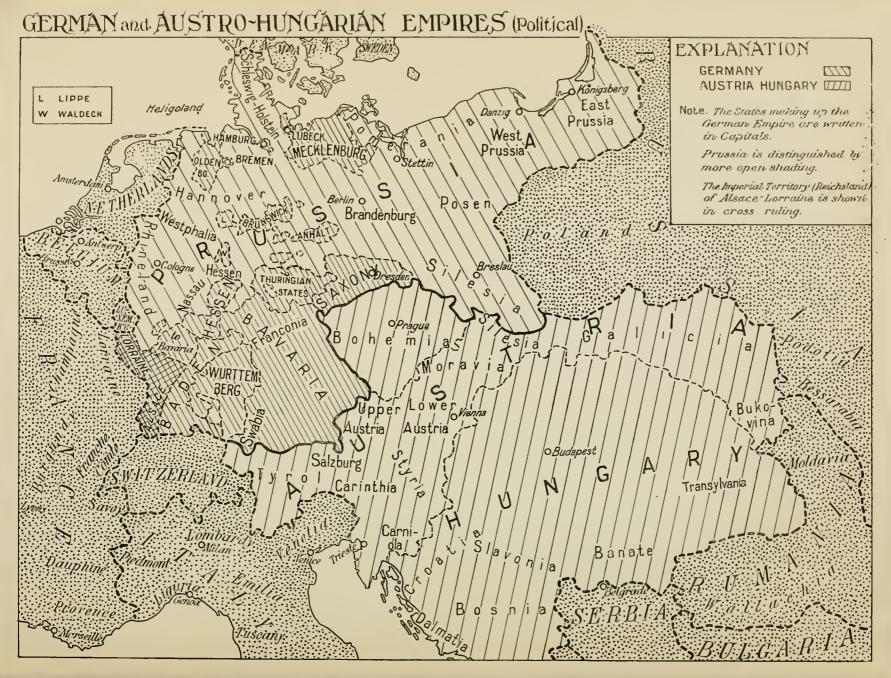






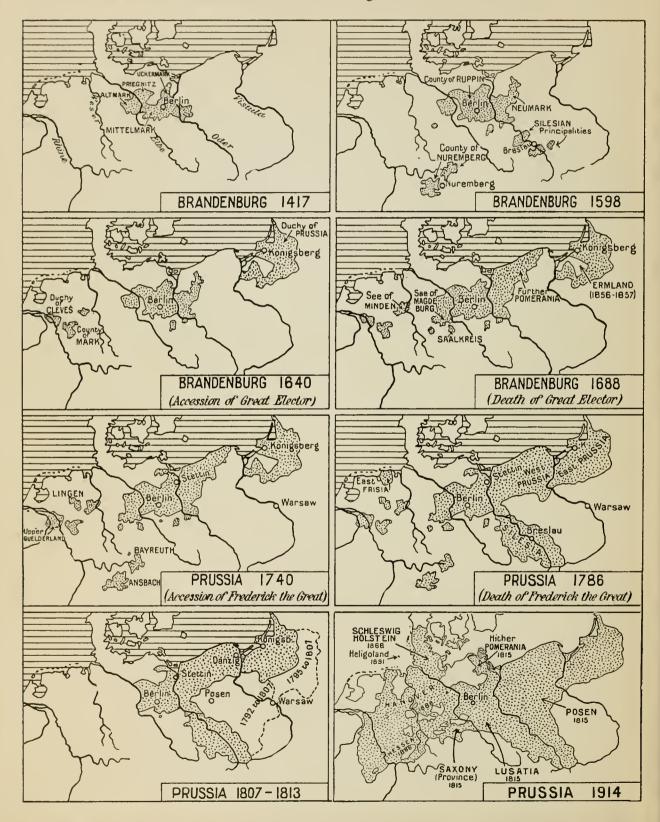
THE SEAS of N.W. EUROPE PJan Mayen Demmark Strait Vestersal IS BLOCKADE OF THE NORTH SEA On November 2<sup>nd</sup> the Admiralty announced: The whole of the North Sea Faroe Is must be considered a military area.---- From the 5th of November onwards --- -- all shins Shetland Is passing a line drawn from the Northern point of the Hebrides through the Faroe Islands to Stockholing Fair I. Iceland do so at their own peril. St Kilda Rockall Stavange MORTH SEA Dogger Bank Heligoland . Ushant Scale of Miles Scale of Kilometres

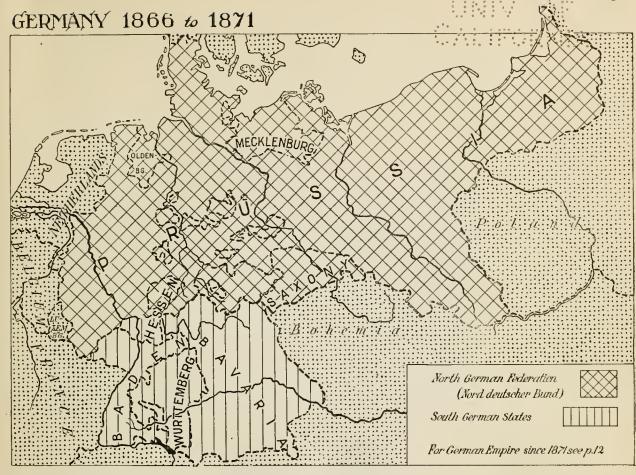






### TERRITORIAL GROWTH of PRUSSIA

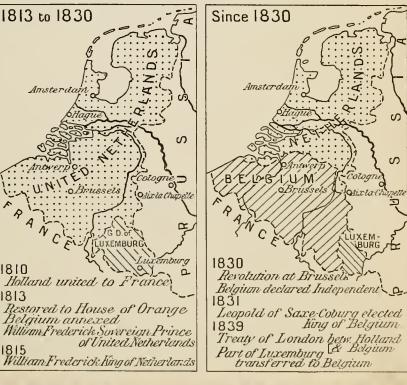


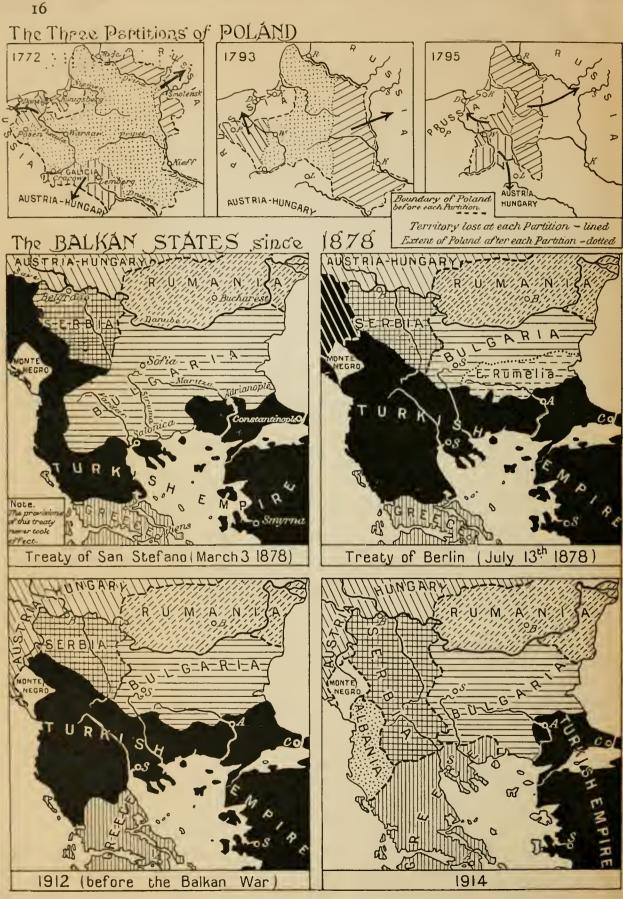


### THE NETHERLANDS and BELGIUM









- 1856. The position after the Treaty of Paris (end of Crimean War). The kingdom of Greece has been established (1831). Serbia has gained her freedom, and the Danubian principalities Wallachia and Moldavia, since united as Rumania, have been formed. See also page 16.
- Pages 8 and 9. BELGIUM AND NORTH=EASTERN FRANCE. This map shows the whole of what is described as the Western War Area, and serves to illustrate the fighting in Belgium and Northern France, and along the French Eastern Frontier, and especially the operations of the British Expeditionary Force.
- Page 10. THE SEAS OF NORTH-WESTERN EUROPE.
- Page 11. WESTERN FRONTIER OF RUSSIA. The "Eastern War Area."
- Page 12. GERMAN AND AUSTRO-HUNGARIAN EMPIRES. (Political.)
- Page 13. CENTRAL EUROPE (ethnographical). The political boundaries are shown by a thick black line. This map illustrates the racial problem of the war, and shows where the political boundaries differ from the ethnographical.
- Page 14. TERRITORIAL GROWTH OF BRANDENBURG = PRUSSIA. The making of Prussia. Development of the Electorate of Brandenburg to the death of the Great Elector. Territorial growth under Frederick the Great. The diminished Prussia after the battle of Jena. Prussia of today, with dates of the various acquisitions since the battle of Waterloo.
- Page 15. GERMANY, 1860-1871. Hannover, Hessen and Schleswig-Holstein have been annexed by Prussia. In 1870 the South German States joined the North German Federation, under the lead of Prussia, for the war against France.

The map on page 12 shows how that war resulted in the formation of the German Empire and the acquisition of Alsace-Lorraine.

- Page 16. THE THREE PARTITIONS OF POLAND. These three maps show the dismemberment of the kingdom of Poland, and its division among Prussia, Austria and Russia.
- THE BALKAN STATES SINCE 1878. The Treaty of San Stefano (which never took effect), by forming a great Bulgaria, and completely dismembering European Turkey, would have given Russia a preponderating voice in Balkan affairs. The Treaty of Berlin, which replaced it, permitted the military occupation by Austria of Bosnia and the Herzegovina, and left Eastern Rumelia under Turkish suzerainty.

1912. (Before the Balkan War.) Austria has annexed Bosnia and the Herzegovina (1908). Bulgaria has annexed Eastern Rumelia (1908). Greece has acquired Thessaly.

1914. The territorial results of the Balkan War.

## Large Scale War Map of Central Europe

(1:1,000,000)

### By B. V. DARBISHIRE

The Map is issued in two parts (sold separately), but they are planned so that they can be hung as one wall map. WESTERN SHEET (60in. x 60 in.) shows Western and Central Europe west of Berlin; EASTERN SHEET (40 in. x 60 in.), Central Europe east of Berlin

WESTERN SHEET 10/6 net (\$3.40)

Mounted on Rollers
Varnished or Unvarnished
in Sections

7/6 net (\$2.50)

EASTERN SHEET 6/6 net (\$2.15) 10/6 net (\$3.40) 5/- net (\$1.75)

TOGETHER - - 15/- net (\$5.00) 21/- net (\$6.75) 10/6 net (\$3.40)

RODS—for WESTERN SHEET, 2'- net (70c.); for EASTERN SHEET, 16 net (50c.); for the TWO MAPS hung as one, 3,6 net (\$1.15)

### War Map of Central Europe (30 in. x 20 in.)

After B. V. Darbishire's large scale Wall Map

(see above) 3d. net (10c.)

Gaylord Bros. Makers Syracuse, N. Y. PAT. JAN. 21, 1908

UNIVERSITY OF CALIFORNIA LIBRARY

#### UNIVERSITY OF CALIFORNIA LIBRARY, BERKELEY

#### THIS BOOK IS DUE ON THE LAST DATE STAMPED BELOW

Books not returned on time are subject to a fine of 50c per volume after the third day overdue, increasing to \$1.00 per volume after the sixth day. Books not in demand may be renewed if application is made before expiration of loan period.

APR 27 1291

U. C. BERKELEY LIBRARIES

CD51118686

