


## SMITHSONIAN




## Children's Illustrated





## Children's Illustrated









Writer and consultant Andrew Brooks
Senior editor Marie Greenwood
Senior designer Jim Green

**US editor** Margaret Parrish Map illustrator Jeongeun Park **Illustrators** Maltings Partnership, Daniel Long Senior editors Gill Pitts, Cécile Landau Project art editor Hoa Luc **Designer** Emma Hobson Design assistant Rhea Gaughan Cartography Ed Merritt, Simon Mumford Index Helen Peters **Pre-production** Dragana Puvacic **Production** Srijana Gurung Managing editor Laura Gilbert Managing art editor Diane Peyton Jones **Art director** Martin Wilson Publisher Sarah Larter Publishing director Sophie Mitchell

> First American Edition, 2016 Published in the United States by DK Publishing 345 Hudson Street, New York, New York 10014

Copyright © 2016 Dorling Kindersley Limited DK, a Division of Penguin Random House LLC 16 17 18 19 20 10 9 8 7 6 5 4 3 2 1 001-196405-Aug/2016

#### All rights reserved.

Without limiting the rights under the copyright reserved above, no part of this publication may be reproduced, stored in or introduced into a retrieval system, or transmitted, in any form, or by any means (electronic, medianical, photocopying, recording, or otherwise), without the prior written permission of the copyright owner. Published in Great Britain by Dorling Kindersley Limited.

A catalog record for this book is available from the Library of Congress. ISBN: 978-1-4654-3555-2

DK books are available at special discounts when purchased in bulk for sales promotions, premiums, fund-raising, or educational use. For details, contact: DK Publishing Special Markets, 345 Hudson Street, New York, New York 10014 SpecialSales@dk.com

Printed and bound in Hong Kong

A WORLD OF IDEAS: SEE ALL THERE IS TO KNOW www.dk.com

## 

- 4 How to Read the Maps
- 6 The World

#### 8 North America

- 10 North America: continent
- 12 Canada and Alaska
- 14 USA
- 16 Mexico
- 18 Central America and the Caribbean
- 20 Climates

#### 22 South America

- 24 South America: continent
- 26 Colombia, Venezuela, and Peru
- 28 Brazil
- 30 Argentina and Chile
- 32 Population

#### 34 Africa

- 36 Africa: continent
- 38 North Africa
- 40 Egypt, Ethiopia, and Kenya
- 42 Nigeria, Ghana, and the Ivory Coast
- 44 Congo, Zambia, and Zimbabwe
- 46 South Africa and Madagascar
- 48 Natural Wonders

















50	Europe	94	India and Sri Lanka
52	Europe: continent	96	Nepal, Bangladesh,
54	Northern Europe		and Myanmar
56	British Isles	98	China and Mongolia
58	France	100	Korea
60	Netherlands, Belgium,		Japan
	Switzerland, and Austria	104	Southeast Asia
62	Germany	106	Great Sites
64	Spain and Portugal	108	Australasia and
66	ltaly		the Polar Regions
68	Central Europe	110	Australasia: continent
70	Hungary, Croatia, and Ukraine	112	Australia
72	Romania and Bulgaria		New Zealand
74	Greece		
76	European Russia	116	Antarctica: continent
78	Rivers, Lakes, and Mountains		The Arctic
80	Asia		
82	Asia: continent	120	Atlas Picture Quiz
84	Asian Russia and Kazakhstan	122	Glossary
86	Turkey	124	Index
88	Syria, Lebanon, Israel, and Jordan	128	Picture Credits
90	Iran, Iraa, and Saudi Arabia		





Afghanistan and Pakistan







A map is a drawing that gives an instant impression of a place. The maps in this book show many of the world's countries plotted with rivers, mountains, forests, and plains.



#### Country borders



#### **Borders**

The borders between countries are shown with a red broken line.



#### Disputed borders

Some countries disagree about where the border between them should be. These borders are shown with a dotted line.

#### Compass

The compass always points north (N) in line with the map and also shows the direction of south (S), east (E), and west (W)



Outdoor markets


Every French village and town has an outdoor market that opens at least one day a week. People can buy fresh fruit and vegetables grown at nearby farms and local produce, such as cheese.







A popular café in Paris





\* Skiing

Cycling

Surfing









#### Independent states

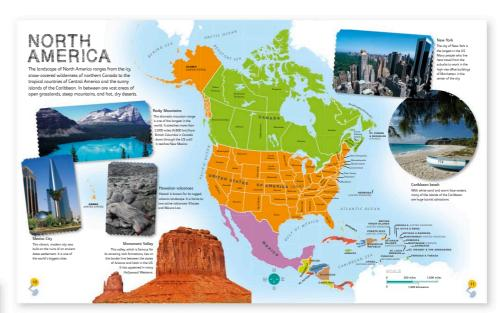
ive in the marsh

Small independent states, such as Monaco, are shown with a red border and a solid red dot, and the name is in capital letters.

Every country map has a key listing major features, such as produce and industry, that relate to the picture symbols on the map

apoleon Bonaparte wo om in Corsica in 1769.

He became Emperor of France in 1804 and died in 1821



#### Continent maps

The continent maps are colored to show every country in each continent. Photographs show the continent's major features.

#### **Habitats**

These colors and symbols show the different habitats, or landscapes, of each country.



#### Hot deserts

Hot deserts are dry and sandy areas and few plants grow here.



#### Cold deserts

Cold deserts, such as the Gobi in Asia, are cold, dry stretches of land.



#### Snow and ice

Frozen areas are found high in the mountains and at the North and South poles.



#### Mountains

High, rugged mountainous areas are often covered with snow.



#### Oceans and seas

Huge stretches of water surround the seven continents.



#### Scrubland

Low-lying plants and grasses grow in scrubland areas, such as in southern Spain.



Wetlands are marshy, swampy areas, such as the Pantanal in Brazil.



#### Grassland

Grasslands are flat, grassy plains with few trees, such as the savanna of Africa



#### **Tropical**

Green rain forests, such as the Amazon, get a lot of rain and so trees grow very tall.



#### **Deciduous forests**

These forests have trees that lose their leaves in the fall and winter.

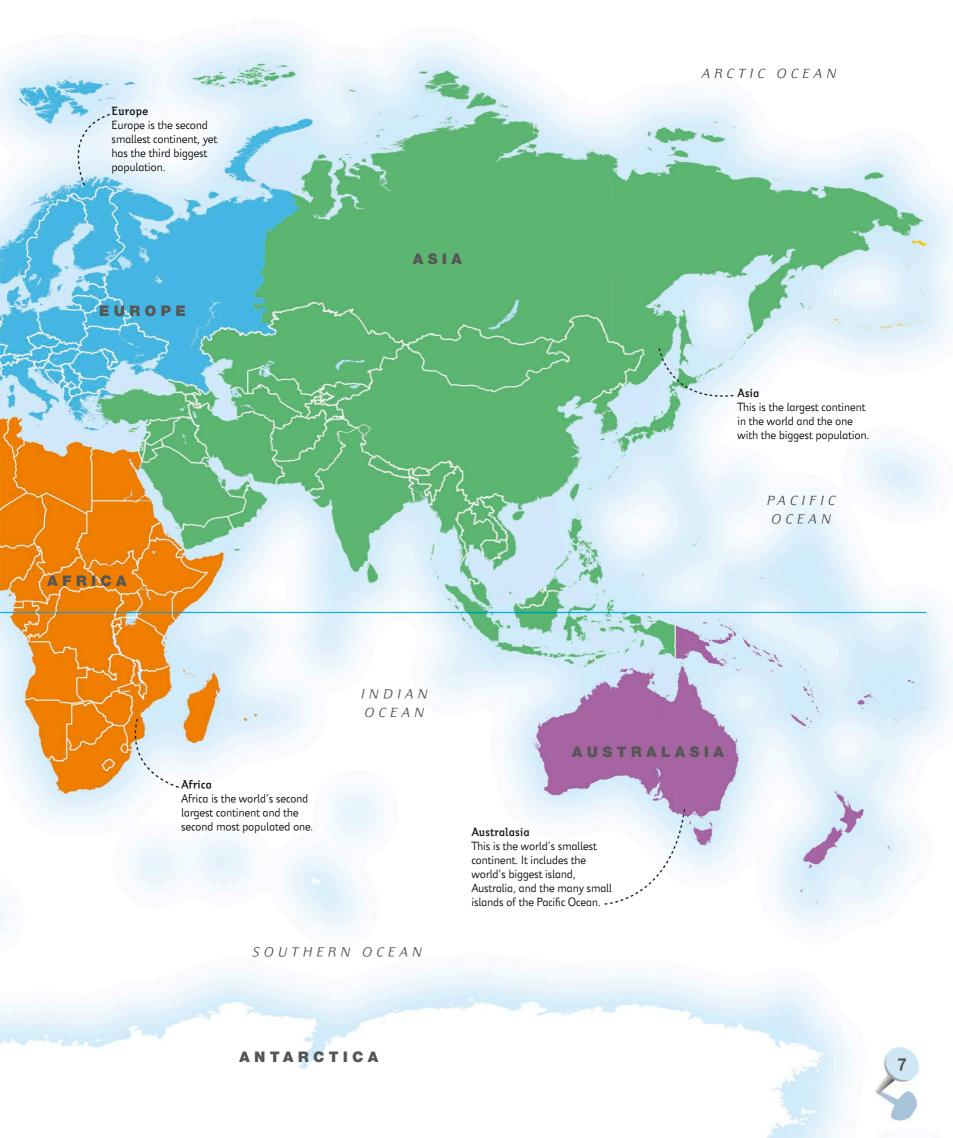


#### **Coniferous forests**

Evergreen trees that do not lose their leaves in winter are found in coniferous forests.











The landscape of North America ranges from the icy, snow-covered wilderness of northern Canada to the tropical countries of Central America and the sunny islands of the Caribbean. In between are vast areas of open grasslands, steep mountains, and hot, dry deserts.

HAWAII (UNITED STATES) BERING SEA

TORT SEA

ARCTIC OCEAN

ALASKA (UNITED STATES)

> Yukon Territory

Northwest

#### **Rocky Mountains**

This dramatic mountain range is one of the longest in the world. It stretches more than 3,000 miles (4,800 km) from British Columbia in Canada down through the US until it reaches New Mexico.

British Columbia

Alberta

Montana

Washington /

~\_\_\_/

Oregon

UNITED STATE

Hawaiian volcanoes

Hawaii is known for its rugged, volcanic landscape. It is home to two active volcanoes: Kilauea and Mauna Loa.

Arizona

Mexico City

This vibrant, modern city was built on the ruins of an ancient Aztec settlement. It is one of the world's biggest cities. Monument Valley

This valley, which is famous for its amazing rock formations, lies on the border line between the states of Arizona and Utah in the US.

It has appeared in many

Hollywood Westerns.







## CALADA ANDALASKA

Canada is the world's second largest country. It has huge mountain ranges, wide and vast forests, and bustling cities. It is also rich in oil and mineral resources, as is Alaska, the biggest state in the US.



Defending the net

BEAUFORT SEA

Prudhoe Bay

Oil is carried across Alaska

from the north coast to

#### Ice hockey

This fast-moving sport is very popular in Canada and can be played on ice rinks or frozen lakes. Both the women's and men's teams have won more Olympic gold medals than any other nation.

ARCTIC OCEAN

#### Grizzly bear

In the rivers of Alaska and western Canada, grizzly bears catch salmon as the fish swim and leap upstream in the fall.



Skiing

Haida portrait

figures made

from wood

zaida figur,

W Hiking



The Inuit were the first people to settle in north Canada; the play drums at special events and celebrations

drummers

Great Bear Lak

Yellowknife

The Mounties police force wear red jackets Great Slave on special occasions

Mountie

More than one million people come to this big rodeo festival every July

Calgary

Curling

Edmonton

Dinosaur

Provincial

Park

#### Vancouver coast

is home to groups

which rest floating on their backs

of sea otters,

Seg otter

Vancouver is an exciting, international city that is surrounded by nature. It is often voted as one of the best places in the world to live.

Victoria

The first people of Canada carved

wooden totem poles to show their cultural beliefs

Vancouver

Totem pol

This sport is played with sliding stones : on a sheet of ice ...

Well-preserved dinosaur fossils have been found in this park

Calgary

#### First people

The Haida were among the first people to live in Canada before the arrival of Europeans. "Haida" means "person," and they live on the Pacific SCALE

250 miles

250 kilometers

Whitehorse

Juneau

Northwest Coast.









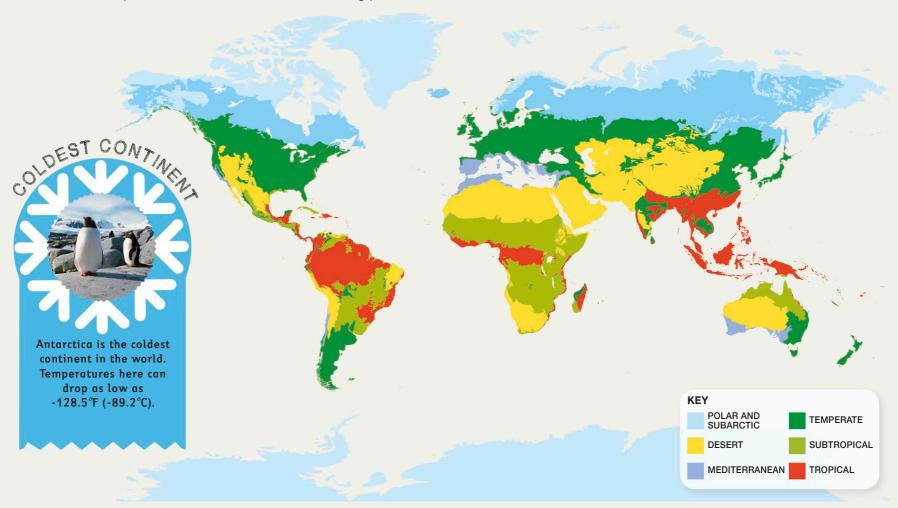






The weather that is typical of an area is called a climate. Climates vary around the world. The polar regions at the top and bottom of the Earth are the coldest places. Moving toward the equator, the climate gets warmer. Different animals and plants are suited to different types of climate.

The world is getting warmer. The average temperature has risen by 1.4°F (0.8°C) since 1880.





#### **POLAR AND SUBARCTIC**

The climate around the North and South Poles is freezing cold and icy. Subarctic regions lie south of the North Pole, where the climate is a little warmer and some plants can survive.



#### **DESERT**

A desert climate is dry, with very little rainfall each year. Many deserts are very hot in the day and cold at night. Only a few plants and animals can survive in this harsh climate.



#### **MEDITERRANEAN**

Regions close to the Mediterranean Sea have hot, dry summers and cool, wet winters. This type of climate also describes places with similar weather patterns, such as California.



#### TEMPERATE

Areas with a temperate climate, such as the British Isles, have warm summers and cool winters. This kind of climate suits deciduous trees, which lose their leaves in winter.



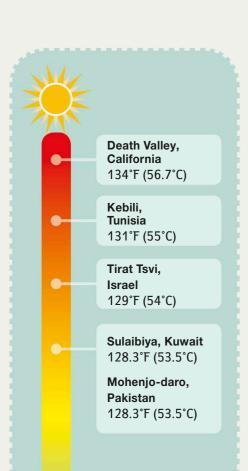
#### **SUBTROPICAL**

Hot regions of the world with dry and rainy seasons have a subtropical climate. African savannas, which are large grasslands with few trees, have this kind of climate.



#### TROPICAL

A tropical climate is hot and rainy. Regions with this kind of climate are near the equator. Dense rain forests grow here. The Amazon rain forest is an example of a tropical region.



Snag, Yukon, Canada -81.4°F (-63°C)

Oymyakon, Russia -90°F (-67.7°C)

Klinck, Greenland -93.3°F (-69.6°C)

South Pole, **Antarctica** -117°F (-82.8°C)


Vostok Station, **Antarctica** -128.5°F (-89.2°C)

#### Hot and cold places

The hottest places on Earth are in desert regions. They are hotter than tropical areas, because there are no clouds to block the Sun. The coldest places are polar regions. They get less sunlight than other places.

#### Five rainiest places

A state called Meghalaya in India has the world's highest rainfall each year. Here, seasonal winds called monsoons bring heavy rains. Other very wet places in the world are in rain forests or lush, hilly countryside.



Meghalaya state, India Tutendo, Mawsynram, 4671/2 in 463½ in (11,872 mm) (11,770 mm)

#### 1. Dry Valleys, Antarctica Five driest places Nothing grows in very dry areas because there is so little rain each year. Antarctica is the driest continent, and it is also the coldest and windiest. 2. Atacama Desert Rich uma Deservi 5. Luxor, Egypt 0.034 in (0.862 mm) Aswan, Egypt 0.0339 in (0.861 mm) Al-Kufrah, Libya

0.0338 in (0.860 mm)





South America stretches from the tropical Caribbean Sea in the north to the icy Southern Ocean in the south. The world's largest forest, the Amazon rain forest, covers most of Brazil and the northern part of the continent.



CARIBBEAN SEA

COLOMBIA

#### Lake Titicaca

This deep lake, high up in the Andes mountains, sits on the border between Bolivia and Peru. There are several inhabited islands on the lake, including some floating, man-made islands, built from reeds. The way of life here has changed little over the centuries.



#### Andes mountains

This mountain range runs like a spine down the west side of South America. It is the world's longest mountain range, stretching from the north of Colombia to the southern tip of Chile.



#### Amazon river

This giant river flows through the Amazon rain forest, out into the Atlantic Ocean. It carries more water than any other river in the world.





BOLIVIA











These two countries stretch across the southern part mountains. Argentina's dramatic landscape includes the rugged hills of Patagonia, while Chile is a long, thin country with both desert and fertile farmland. of South America. Between them lie the Andes



originated in Buenos Aires. Dancers

This Latin American style of dance

Argentine tango

together in time to the music, with

one partner taking the lead.

hold one another close and walk

Tango dancers

# Highest vineyard

world lies at 10,200 ft (3,111 m) The highest vineyard in the in the Calchaquí Valley in northern Argentina.

PIAITOR

largest open-cast (surface) copper mines in the world

> Chiquicamata copper mine

. This mine is one of the



## The Atacama Desert is one of Atacama Desert

is based in the Atacama Desert

Antofagasta

images of objects in outer space, observatories, which captures

One of the world's most powerful

land between the Pacific Ocean and the the driest places on Earth. This strip of Andes mountains receives little rainfall, because the mountains block the rain.

when lakes dried out Salt lakes and other the Atacama Desert deposits formed in

Salta

Maned wolf

different species, unique

to the grasslands of

South America

large red fox, but are a like a small wolf or a

---- Maned wolves look

San Miguel de Tucumán

CHILE

IFIC OCEAN

The snowy slopes of the Andes are perfect for skiing

team has a big rivalry Argentinian soccer with neighboring The successful Brazil ..

PARAGUT

ARGENTINA

grow in the lowland **Howering** grass Tall species of

Pampas

grasslands of the

Kon6ns

grass

Rosario

together to round up cattle

known as "Huasos" work

Santiago

sport—pairs of riders

Rodeo is Chile's national

Córdoba

Mendoza

Skiii

Valparaíso

and fertile. Here, fruits, such as juicy

The land of Central Chile is rich

Fertile land

Huaso rodeo


wine is exported all over the world.

Grapes also Rourish, and Chilean peaches, are grown in orchards.

URUGURT




The number of people living in the world is growing fast. In 1800, the world's population was about 1 billion. Today, there are more than 7.3 billion people worldwide. More than half of these people live in cities, rather than in the countryside. The population is growing because of healthier eating and better health care, which means that people are living longer.



### Most populated countries These five countries have the biggest populations in the world. They are all large countries with plenty of farmland for growing crops to feed people. 3. USA 322 million people 2. INDIA 1. CHINA 1.3 billion people 1.4 billion people 5. BRAZIL 208 million people 4. INDONESIA 258 million people

#### Who lives where?

This chart shows the percentage of the world's population in each continent. Asia is by far the world's most populated continent.






Tokyo, Japan, Asia 38 million people

#### Most populated cities


The biggest city in most countries is usually, but not always, its capital city. A huge, sprawling city is also known as a metropolis. This chart shows the most populated city in each continent.




Mexico City, Mexico, North America 21 million people



São Paulo, Brazil, South America 21 million people



Cairo, Egypt, Africa 19 million people



The Greater Tokyo area has nearly the

same population as

the whole of Canada!

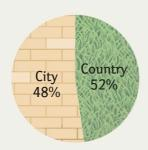
Moscow, Russia, Europe 12 million people



Sydney, Australia, Australasia 5 million people

#### City versus countryside

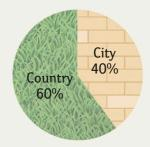
In many parts of the world, cities are growing fast. People are moving, or migrating, from rural areas (the countryside) into towns and cities. Worldwide, about 54 percent of people live in cities and about 46 percent live in the countryside.



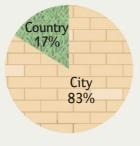
Country 29% City 71%

ASIA

#### **AUSTRALASIA**



**AFRICA** 




**SOUTH AMERICA** 




**NORTH AMERICA** 



**EUROPE** 





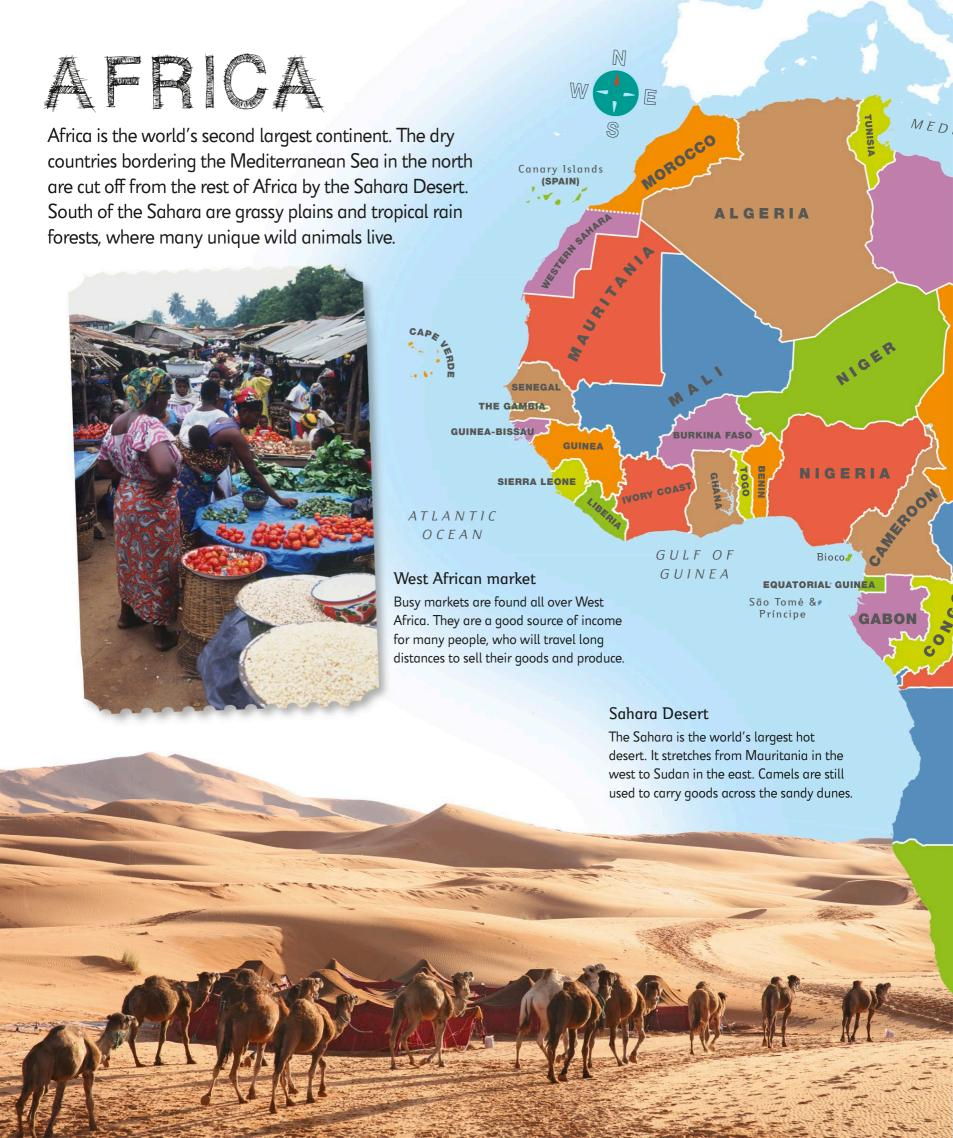
EUROPE 10%

SOUTH AMERICA 5%



















KEY

Yams

Cotton

Cattle

Goats

Hydroelectric

power

Ogbomosho

Lagos

100 miles

200 kilometers

Afrobeat

Sacred Yoruba statues stand among the trees in this area

of thick jungle -

 $\mathbb{N}$ 

Z

Afrobeat music

combines jazz

with chanting

and drumming

SCALE

**PRODUCE** 

Cocoa

Palm oil

**Peanuts** 

**INDUSTRY** 

Oil

About 175 million people live in Nigeria, more than in any other African country. Many different tribal groups live here, each with its own colorful traditions, handicrafts, and music. Nigeria is also Africa's largest producer of oil, and has several oil rigs in the Gulf of Guinea.

NIGER

Sokoto

This huge rock rises

2,379 ft (725 m) above

Kaduna

the countryside to the

Zuma rock

Benin bronzes

Benin City

Osun-Osogbo Sacred Grove

More than 1,000

bronze plaques

once decorated

the Royal Palace of the kingdom

200 miles

of Benin

north of the capital

#### **Tribal traditions** The Yoruba are one of Nigeria's largest tribal groups. Their traditional dress includes brightly patterned fabrics and beautiful, finely carved ivory bracelets. Yoruba cloth Hello! Hadejio Maiduguri Kano NIGERIA Abuja Falling 492 ft (150 m), Farin Ruwa is one of the highest waterfalls in Nigeria Wooden mask Ritual masks Farin Ruwa waterfall Wooden masks are traditionally worn in parts of Nigeria to ward off evil spirits. Street food Nigerian street food includes some spicy dishes. Jollof rice contains chili, and suya is strips of barbequed meat on a stick with different spices in the seasoning. Port Harcourt





# all across the country, and some of Africa's Great

Lakes lie on its eastern border. The Congo rain forest is the second largest in the world.

mined in the Congo area, including cobalt. Cobalt has been used since ancient times to give a rich blue color to paints. It is also used in medicine, batteries, and electronic equipment.

Cobalt mine








of the best vanilla orchids are

grown in Madagascar.

The world is full of wonderful natural features that are part of the landscape around us. Across the world, there are lush green rain forests, colorful coral reefs, jagged mountains, smouldering volcanoes, and rushing waterfalls. While under the surface of the Earth there are dark caves, from tiny grottos to huge caverns.



#### Seven Natural Wonders


The Seven Natural Wonders of the World are a group of spectacular natural features. They are favorite sites for adventurous people to visit and explore.



#### 1. NORTHERN LIGHTS

Near the Arctic Circle, amazing light effects known as the Northern Lights, or Aurora Borealis, can be seen in the night sky.





#### 2. MOUNT EVEREST

The world's highest mountain is on the border of Nepal and China.The peak of Mount Everest is a dark pyramid shape.



#### 4. VICTORIA FALLS

Between Zambia and Zimbabwe are the Victoria Falls. The waters of the Zambezi River thunder over these falls.



#### 6. PARÍCUTIN VOLCANO

This volcano rose up and erupted in a farmer's cornfield in Mexico in 1943. Today, people can climb the dormant (inactive) volcano.



#### 3. RIO DE JANEIRO HARBOR

Here, the Brazilian Highlands meet the Atlantic Ocean. Sugar Loaf Mountain marks the entrance of the bay.



#### 5. GRAND CANYON

In Arizona, the Colorado River has formed the massive and majestic Grand Canyon. This is the largest canyon in the world.



#### 7. GREAT BARRIER REEF

The world's largest coral reef is off the western coast of Australia. Thousands of types of fish and coral live here.

#### Deepest caves


Caves are underground spaces below the surface of the Earth. They form when water wears away some types of rock in the ground. This illustration shows some of the deepest caves in the world.

The longest cave is Mammoth Cave, Kentucky. It is 405 miles (651.8 km) long.



#### Highest waterfalls

Waterfalls are places where streams of water have a steep drop. They are formed when streams or rivers flow over different types of rock and softer rock is worn away. The five shown below are among the highest waterfalls in the world.



#### Five largest deserts

Deserts are areas with very little rainfall. They are found in hot, dry regions of the world and also in cold, dry areas, such as around the North and South poles. This illustration shows the largest deserts in the world.

#### ANTARCTIC DESERT

5.7 million sq miles (14.8 million sq km)

#### **SAHARA DESERT**

3.5 million sq miles (9 million sq km)

#### **ARABIAN DESERT**

0.9 million sq miles (2.3 million sq km)

#### KALAHARI DESERT

0.36 million sq miles (0.9 million sq km)

#### **GOBI DESERT**

0.5 million sq miles (1.3 million sq km)









The landscape of Europe is very varied. It includes dense forests, high mountain ranges, broad plains, remote islands, and sun-soaked beaches. The continent is home to many fine historic buildings. Countries range in size from tiny Liechtenstein to Russia, the biggest country in the world.

#### Northern European forest

The pine forests of Nordic countries such as Norway, Sweden, and Finland are an important source of lumber.



ATLANTIC OCEAN



O

#### **Paris**

Paris, the capital of France, is an elegant city that mixes old and new styles of architecture effortlessly. At its center is the Eiffel Tower, one of the most famous structures on Earth.



#### IRELAND

CINGDOM

#### GERMANY

UXEMBOURG

BAY OF BISCAY

**SPAIN** 

Gibraltar

#### FRANCE

IANGE

#### SAN MARINO

The same

WONACO

#### Mediterranean Sea

The countries that surround the warm waters of the Mediterranean Sea enjoy hot, dry summers and mild winters. Thousands of visitors are drawn to their sunny beaches every year.

1

#### Majorca Minorca biza Balearic Islands

ANDORRA

nds so

#### VATICAN CITY TYRRHENIAN

MEDITERRANEAN SEA

Madeira





countryside. Summers are generally warm, but winters are very cold, with limited daylight in the far north. populations, with most people living in towns and The northern European countries have fairly small cities. There are also large areas of unspoiled

# Eyjafjallajökull

2010, producing a vast ash cloud that covered by an ice cap. It erupted in disrupted air travel across Europe. This huge volcano in Iceland is







- Potatoes

Sheep Cattle

PRODUCE

Pulpit Rock overlooking Lyseflord

Wind power

Sugar be

Barley

ferocious anima can kill prey as big as deer\_ Tromsø This strong, They are plugged in popular in Norway. to be recharged

EV plug-in

electric car

called fjords, with steep cliffs

NATURAL FEATURES

Ice hockey

Volcanoes

Soccer

Cross-country

Electronics

ACTIVITIES

Iron ore

hundreds of narrow inlets,

Norway's coast is lined with

Norway's fjords

Pulpit Rock rise a spectacular

on each side. The cliffs of

1,982 ft (604 m) above the

waters of Lysefjord.

in the far north of Norway,

This large, snowy region

Lapland

ie elk is the largest type

ves in northern forest

Sami in traditional dress

home to the Sami people.

Sweden, and Finland is

Some keep reindeer and

ide around in sleighs.

Frollsjön lake, the Kiruna

clearest lake in Sweden his wild cat lives unts deer and

This fast train tilts when it goes around corners

100 kilometers

Pendolino Oulu

> into a cylinder shape around a pickled herring fish fillets rolled

These snacks are made from

Rollmop

tasty filling, such as olives and

pickled gherkins.



coast of Europe. They consist of the United Kingdom, or The British Isles is a group of islands off the northwest UK (England, Scotland, Wales, and Northern Ireland), it often rains. Ireland is known as the "Emerald Isle," tradition. The weather is influenced by the sea and and Ireland. These islands are rich in history and because the rain makes it so green.



Traditional Scottish dress

# Scottish traditions

Shetland For special occasions, some Scots wear woollen kilts, woven from form a pattern called tartan. different colored threads to Different clans (groups) have their own design bagpipes, a type of Scots also play the wind instrument. of tartan. Some

Fish and say

and drink Fried fish and



chips are a popular meal, especially by the coast. Tea is widely drunk, usually with milk and sometimes sugar.



in the pine forests

of Scotland

red squirrels live

Most of the UK's

190

SITNASTA

Rock climbing

Cattle

Surfing

Cheese

Cricket

**NDUSTRY** 

Cars

Fishing

Hiking Hiking

Vineyards

Soccer

Shellfish

ACTIVITIES

Sheep

Steel

Potatoes

Gas

Fruit

RESOURCES

1iO

Wheat

PRODUCE

William Shakespeare

Aberdeen

Inverness

# English playwright

in Stratford-upon-Avon, England, in

developed in

Scotland

Golf

This unique rock formation is made up of hexagonal

formed after an ancient

100 miles

50 miles

SCALE

volcanic eruption \_

100 kilometers

(six-sided) columns

cotland

Glasgow

- This popular

auirrel

sport was

plays that are still performed today. 1564, he wrote many poems and the world's greatest writers. Born William Shakespeare was one of

on a prominent rock above This ancient fortress is built the city of Edinburgh

Edinburgh Castle

Edinburgh

statue are 177 ft (54 m) across .The wings of this huge steel

> the North Angel of


Belfast

Giant's Causeway

Newcastle-upon-Tyne

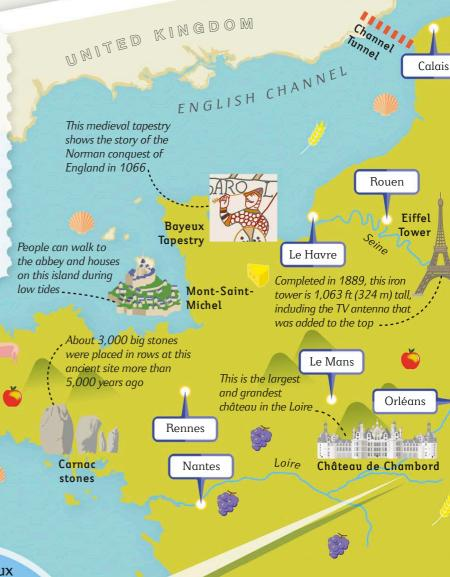


France is known worldwide for its food, wine, and beautiful countryside. Today, most French people live in towns and cities. France is highly industrialized and has one of the fastest train networks, the TGV. The arts, such as painting, and sports, particularly cycling, are very popular.



Art

Millions of people visit France's museums every year to see paintings and sculptures by artists such as Claude Monet and Auguste Rodin.



Loire châteaux

The Loire Valley is famous for its 42 châteaux, or large country houses. Château de Chenonceau sits across the Cher River on a row of arches.

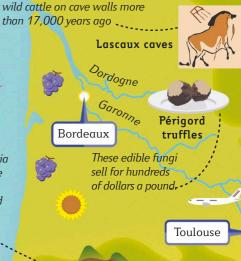


Cheese and wine

More than 400 different cheeses are made in France. Almost every area has its own type, ranging from soft cheeses, such as Camembert, to hard and even blue cheeses. France also produces some of the world's best wines, made from the juice of black or white grapes.

Sunflowers are also grown in the south. Their seeds are pressed to make oil.

Bears from Slovenia were moved to the Pyrenees after the last local bear died in 2006.



Humans painted horses and

Brown

SCALE 50 miles 100 miles

Camembert theese 58

100 kilometers

SPAIN

RENEES







NORTH SEA

The Netherlands is famous for its tulip

# SWITZERLAND AND AUSTRIA

Switzerland and Austria are mountainous countries in Central Europe. The Alps run through both countries, providing snow-covered slopes that are used for winter sports and beautiful alpine valleys, where hiking is popular in the summer.



Lipizzaner and rider

CZECH

REPUBLIC

Linz

#### Spanish Riding School The Spanish Riding School

in Vienna teaches traditional horse-riding techniques and is home to the Lipizzaner, a breed of white horse.

> This cathedral has a multicolored roof

> > Vienna

Stephansdom

#### Le Corbusier

This Swiss-French architect designed stylish modern buildings, often featuring straight lines and bright blocks of colors.



Sachertorte

This rich chocolate cake is served in of Austrian social life, especially in Vienna.

> Liechtenstein is one of the smallest countries in the world and specializes in banking

Salzburg

The great composer Wolfgang Amadeus Mozart was born in Salzburg in 1756

C

 $\mathbb{Z}$ 

**@** 

This Swiss author wrote Heidi, a novel about a young

Basel

girl who lives in the Alps

LIECHTENSTEIN

Hornblower

Zürich

Gentiana

Chamois

This flower grows in the mountains and is used to flavor drinks

Alpine horns are used in the mountains to play music or send signals

Innsbruck

These wild goats are hunted for their meat

SCALE

50 miles 50 kilometers

ITALY

#### KEY

**PRODUCE** 

**INDUSTRY** 

Cheese

Lumber

Cattle

Banking

Vineyards

////// Hydroelectric power

**Apricots** 

**ACTIVITIES** \* Skiing

Hiking

Mountain climbing

Geneva

[UU]

C

2

03

The finest

watches and

clocks are made

in Switzerland .

Lausanne

Geneva is home to the Red Cross, which provides care to people in need around the world

#### Alpine marmot

**Red Cross** 


Marmots live high up in the Alps, eating grass and shrubs. They are sociable little animals, who whistle to each other. In winter, they hibernate in burrows.

#### Matterhorn

On the Swiss-Italian border is the dramatic Matterhorn. It has a pyramid-shaped peak and is one of the highest mountains in Europe.

#### Skiing in the Alps

The snowy Alps are great for winter sports, such as skiing and snowboarding. Competitions, such as downhill racing, are held for both children and adults.



Downhill racer

in southern Germany, while farther north there are Germany is one of the largest and most important mountainous landscape and passes pretty villages larqe industrial cities. Germany is a major exporter countries in Europe. The Rhine River cuts through of many quality goods, including cars.



art school in Germany. It promoted a clean, bold, modern look in art, architecture,

The Bauhaus

throughout

the world.

and craft and had a huge influence





POLAND

was badly damaged

Memorial Church in World War II

Kaiser Wilhelm

Wolfsburg

and now stands as a memorial

Magdeburg

HARZ FOREST

Münster

lined with restaurants and Hundreds of canals, many

cafés, cross the city and there are lots of parks.

GERMANY

Hanover

Osnabrück

of the country is Germany's

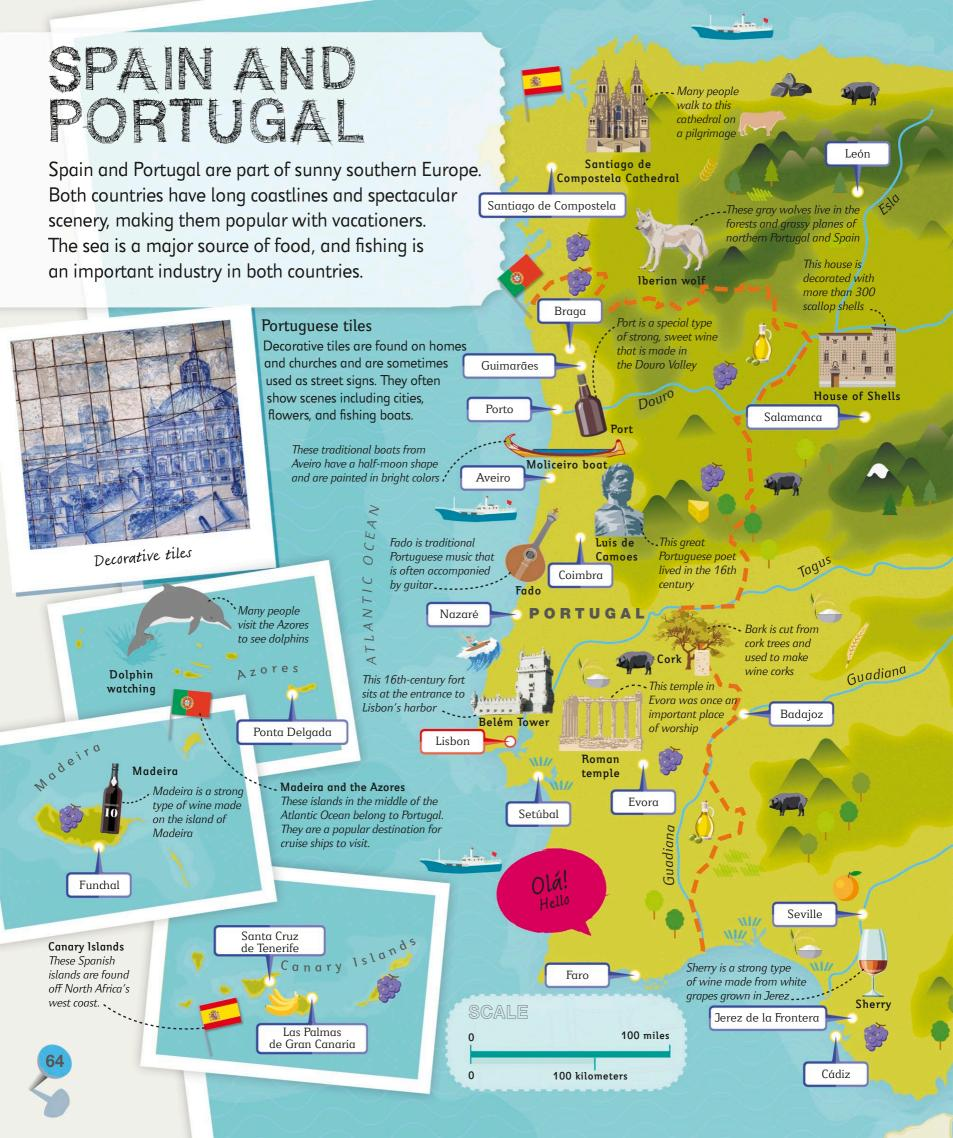
second largest city and a

major cultural center.

.-. This church in Berlin

Berlin










touching Sicily. In ancient times, the Romans built a great empire that was ruled from Rome. Italy is Italy stretches down from the Alps in the north to the Mediterrean island of Sicily in the south. The country is shaped like a boot, with its toe almost also famous for its art and architecture.



# The Last Supper

# Leonardo da Vinci

The play Romeo and Juliet

Juliet's balcony

olins are made in

opera house

La Scala

DONFAR

orthern Italy

Milan

Turin

Genoa

ido

Some of the fines

set in Verona, and "Juliet's

balcony," where Romeo

was said to woo Juliet, attracts many visitors

painting showing Jesus Christ's last he painted The Last Supper, an oil inventors. In the late 15th century Leonardo da Vinci was one of the meal with his apostles (followers). world's greatest artists and

ONEW

## Venice

together by bridges. People travel around built on 118 small islands linked the city on boats called gondolas. canals instead of streets. It is Venice is a city of

and Formula One race

cars in Maranello,

Bologna

White marb

white sculptures . \_ . used to make bright, hard, smooth stone

Italian marble is a

quarry

Leaning

Pisa

of Pisa Tower

. Ferrari make sports

Venice

Verona

Violin

northwest of Bologna

SAN MARINO



(61 sq km)

Michelangelo's culpture

Siena

SEA

ZIGURIAN

Florence

one side because it was built on soft ground ...

This bell tower tilts to



Gelato



Central Europe is a region of historic cities and ancient castles. Farming is important in Poland, as are industries such as coal mining and steel. To the south, people enjoy hiking and skiing in the rugged mountains of the Czech Republic and Slovakia.

Charles Bridge

One of Europe's finest bridges is the statue-lined Charles Bridge, which crosses the Vltava River in Prague.

around sandy speedway circuits Szczecin is a popular sport in Poland Toruń Spicy ginger is added to sweet dough to make this delicious Motorcycle Toruń gingerbread speedway gingerbread Poznań

Racing motorcycles

Halo!

Hello

POLAND

Gdańsk



Astronomical clock

**Astronomical Clock** 

This 600-year-old clock is in the Old Town Square of Prague. Every hour, mechanical statues move and perform.

Czech Republic Brewing beer is a Czech specialty and hops are used in

Hops

Prague

50 miles

50 kilometers

Skoda

Liberec

Cars are made by Skoda in the

Wrodaw

RKONOŠE NATIONAL PARK

Ostrava

CZECH

Koszalin

Ahoj!
Hello

SCALE

the process ---

Bohemian glass

Glassmaking is a traditional craft in Bohemia, the eastern half of the Czech Republic. Hand-cut, colored and gold-plated glasses are made in studios across Bohemia.

Špilberk Castle This hilltop fortress used to include a prison

This medieval fortress stands on a hill overlooking the city of Bratislava ....

Bratislava Castle Bratislava

Brno

AUSTRIA

SLOVAKIA



## IUNGARY AND CROATIA

SCALE

Rijeka

BOK! Hello

ITALY

50 miles

This team ball game is

played in a swimming

pool, and is one of

Croatia's most popular sports.

100 kilometers

Zagreb

CROATIA

Split

This dog breed traces

its roots back

to Dalmatia,

of Croatia --

a coastal region

Dalmatian

Dubrovnik

Pula Amphitheater

This Roman amphitheater,

Croatia's best-preserved ancient monument.

or stadium, once hosted

gladiator fights. It is

Hungary's historic capital, Budapest, lies on the banks of the Danube River, which flows through the country. Many crops are grown on the fertile plains. Croatia's coastline is dotted with hundreds of small islands that are fun to sail around.

This thermal

lake is one of the largest in

the world - -

Water polo

Lake Hévíz

BOSNIA AND

HERZEGOVINA

Lake Balaton

Pécs

#### The waters of these baths in Hungary are heated by two thermal springs. The ornate interior makes it feel as if you are swimming inside a cathedral. Helló! Hello SLOVAKI Budapest Miskolc This suspension bridge lies over the Danube River in Chain Bridge Debrecen Budapest HUNGARY These unique beef cattle graze on the Hungarian plains Hungarian gray cattle Szeged Dobos cake Nonius These muscular, dark horses were once used in farming **Hungarian** food Spicy paprika is made from dried chilis and is used in Hungarian dishes such as goulash, a flavorful beef stew. Sweet Dobos sponge cake is made with chocolate buttercream and caramel. **PRODUCE** Waterfalls Vineyards Corn SERBIA The Skradinski Buk are a group Wheat Sunflowers of high, picturesque waterfalls in Croatia's Krka National Park. There Cheese Pigs are 17 different cascades. **ACTIVITIES** Handball Soccer Sailing Hiking 🚣 Chess **INDUSTRY** Coal Coal MACEDONIA

Széchenyi Baths

# UKRANE

Ukraine is the second largest country in Europe after Russia, and is home to people from a variety of different ethnic groups. Fields of wheat and bright sunflowers cover large areas of the landscape. Industry is also important, with Ukraine being a major producer of hydroelectric power, steel, and coal.

# Children's Day

Children's Day is a special day that honors all children around the world. It is celebrated by a parade on June 1 every year in Kiev, the capital of Ukraine.



Bees are kept throughout Ukraine for their sweet,

sticky honey. Crunchy walnuts are an

important crop.

### Wooden churches

Ukraine is known for its traditional wooden churches. There is a range of styles, with churches in different parts of the country having their own unique shape and look.

Carpathians

dramatic castles and ancient stone churches. Bulgaria is also mountainous and on the sides of the valleys Among the mountains and forests of Romania are are vineyards that produce grapes for wine. In the summer months many tourists visit the Black Sea.



(paintings) on the ceilings and walls of the Horezu Romania include scenes Monastery in southern Details are highlighted from the life of Christ. in golden paint.

Botoșani

MOLOOP

Bran Castle

orn in Onești, Nadia omăneci was the

irst gymnast

nigh stone wall protected by a

Iαși

Carpathian Mountain. nost of them in the

Cluj-Napoca

any gray wolves

Caves in the Carpathian Mountains are home

They come out at

horseshoe bats. to hundreds of

night to feed on

flying insects.

A DE DE

description of the castle where the vampire Dracula's Castle, because it fits the Transylvania is often known as This fairy-talelike castle in

Dracula lived in the novel by Bram Stoker.

Gymnastics

Ascri Fortified THE PARTY

ROMANIA

Timișoara

Church

Onești

Bran

OUTHERN

beautiful waterfall spreads water into This unique and fine streams \_\_\_\_

OF RBIA

Vaterfall Bigar

Pitești

the face of Egypt's Sphinx This rock formation in the





ancient ruins, magnificent mountains, and hundreds Greece is the home of one of the world's first great of islands with glorious beaches to explore, as well civilizations and has a long and fascinating history. Today, it is a major tourist destination. There are as delicious traditional food to enjoy.










stretches across two continents: Europe and Asia. Moscow are proud of their history and culture. Russia is the largest country in the world and European Russia lies to the west of the Ura Mountains. The people of St. Petersburg and









Shipbuilding

INDUSTRY

PRODUCE

Matryoshka doll

M Gas

Watermelons

Strawberries

lio M

Vineyards

Coal

Raspberries

Pulp and

Lumber







gymnastics and ballet, and Russia

Murmansk

several champion female gymnasts

Rhythmic

has produced

























ARCTIC CIRCLE

WHITE SEA

Bolshoi ballet dancers

Archangel

Vorkuta





dravstvuyte.

Hello

IATWUOM

Ukhta



vegetables, such as tomatoes, also includes meat and other This Russian cabbage soup carrots, and even nettles.






The Winter Palace was the home of Russian emperors, who were



called Czars







(European Russia)

RUSSIA

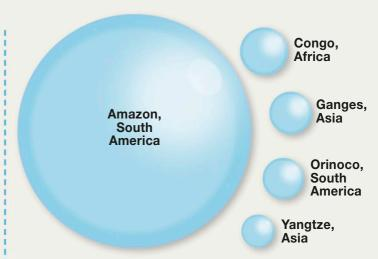






# RIVERS, LAKES,

Earth's surface is crisscrossed with streams and rivers, lakes, and high mountains. Many rivers begin as streams high up in the mountains, flow downhill through valleys to low-lying areas, and then pour out into seas. Lakes are large pools of water surrounded by land. Mountains are formed over millions of years, as huge areas of land push into each other, forcing the ground upward.



### Five rivers with the most water

The Amazon has the most water by far. Its closest rivals each hold less than one-fifth of the water that flows along the Amazon. Rivers with the most water are formed in places with heavy rainfall, such as rain forests. They also have wide surface areas to catch the rain.

# Five longest rivers

The longest rivers in the world flow across large continents. They begin in the mountains and flow all the way to the open sea.

Nile, Africa 4,258 miles (6,853 km)

The Nile flows into the Mediterranean Sea 

RODD DE RODD D

Amazon, South America 3,999 miles (6,437 km)



Yangtze, Asia 3,915 miles (6,300 km)

The Yangtze flows into the Pacific Ocean

Mississippi, North America 2,320 miles (3,734 km)

The Mississippi flows into the Gulf of Mexico

Yenisei, Asia 2,167 miles (3,487 km)

The Yenisei flows into the Arctic Ocean

### Five highest mountains

The highest mountains in the world are all in Asia. They are found in the borderlands between China, India, Nepal, and Pakistan. There is little difference in height between them, but there is no doubt that Mount Everest has the highest peak.

This mountain is close to Everest. Its name means "south peak" K2 lies between China and Pakistan ....

Everest is on the border between Nepal and China

Makalu is one of the hardest mountains in the world to climb.

This mountain lies between Nepal and India

1. Mount **Everest** 29,029 ft (8,848 m)

2. K2 28,251 ft (8,611 m)

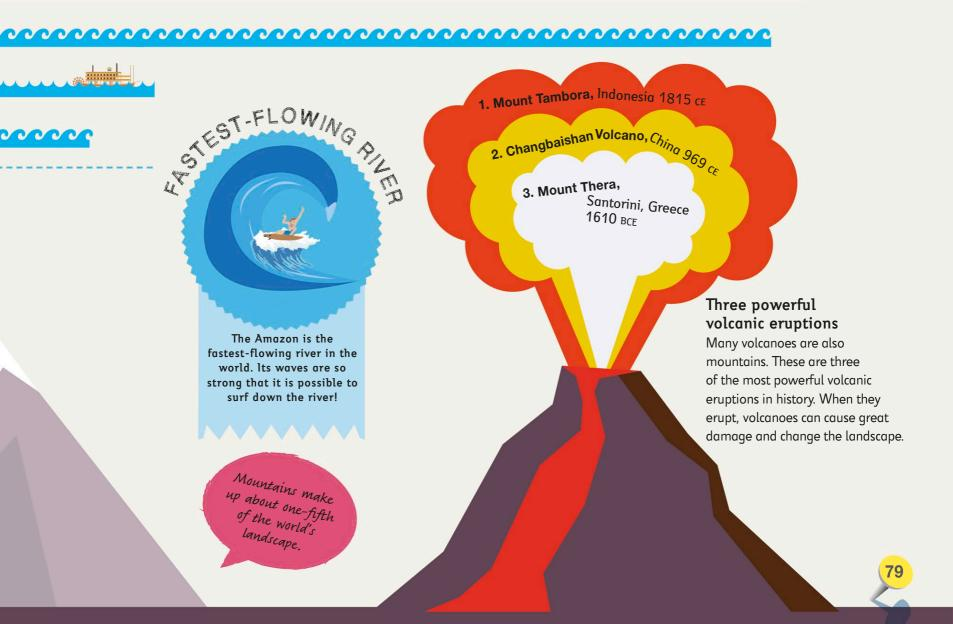
4. Lhotse 27,940 ft (8,516 m)

5. Makalu 27,838 ft (8,485 m)

3. Kangchenjunga 28,169 ft (8,586 m)



The Amazon flows into the Atlantic Ocean







Dead Sea The Dead Sea, on the borders of Israel, Jordan, and the West Bank, is a large salt lake. It gets its name because the Asia is the world's largest continent and home to water is too salty for any over half the world's population. Countries range animal to live there. The salt, however, makes from big, powerful nations, such as China, to the floating in the water easy, tiny state of Qatar. The landscape includes dry and is used in health and skin care products. deserts, green forests, snowy mountains, and vast expanses of wild, open countryside. SCALE 500 miles 1,000 miles 1,000 kilometers **KAZAKHSTAN** LEBANON SYRIA IRAN ED SAUDI BAHRAIN **ARABIA** QATAR UNITED **Khyber Pass** This high pass through the mountains between Afghanistan and Pakistan links central and southern Asia. It was a key part YEMEN of the ancient Silk Road, along which goods INDIA GULF OF ADEN were once traded between Europe and Asia. ARABIAN SEA Socotra BAY OF **Ganges River** This long river flows from the Himalayan mountains into the Bay of Bengal. It is considered sacred by Hindus. SRI LANKA More than four million people live on the fertile farmland that surrounds the Ganges. INDIAN OCEAN





Asian Russia stretches from Europe's border to the Pacific Ocean. Much of the landscape is rugged, with few people living there. Kazakhstan lies to the southwest. This country also has large open spaces, including the vast plains of the Kazakh Steppe.



# Hunting with golden eagles

Kazakhs are skilled horse riders. They hunt on horseback on the wide, open plains, using golden eagles to catch prey, such as foxes and hares.

Yekaterinburg

Aktobe

KAZAKH

Weightlifting is popular in Kazakhstan, with competitions for both men and women

> Weightlifting KAZAKHSTAN

Bayterek This 318-ft (97-m) Monument tower is the symbol

of Astana

Shymkent

This Russian wooden building in the world

Orthodox cathedral is the second tallest

**Volcanoes** Chromium Chromium (C) Earthquakes

Uranium

Natural gas

Diamonds

Aluminum

Gold

Lumber 💮

lron

Oil

Coal

Kazakhs hunting

KEY

CASPIAN SEA

Aktau

**PRODUCE** 

Wheat

Cattle

Salmon

Sheep

camel

lce hockey

Bactrian

Sugar beets

**SPORT** 

**FEATURES** 



Turkey lies partly in Asia and partly in Europe and is influenced by both Eastern and Western culture. Istanbul, the historic city on the Bosphorus River, links the two continents. This huge country has a varied landscape, and its mountains, lakes, beaches, and ancient sites make it attractive to tourists.

> Volleyball is a popular sport with both men and women . .

> > Volleybal

Sophia

Istanbul

Bursa

This ancient Roman building in

Denizli

This stone castle

port of Bodrum

once protected the

Ephesus was partly destroyed

by an earthquake in 262 ce.

Balıkesir

**Bodrum Castle** 

# Sultan Ahmed Mosque

This mosque in Istanbul is also called the Blue Mosque, because the walls of the interior are covered in light blue tiles. It has six tall minarets, or towers.





### Iznik tiles

These beautiful painted tiles are named after the town where they were made. They decorate the walls of the Topkapi Palace in Istanbul.

# Cotton Palace

This unique geological formation is called Pamukkale, or Cotton Palace. It has white limestone terraces, thermal pools, and hot springs, as well as Roman ruins.



Built as a Christian church, the Hagia Sophia became a mosque and is now a museum

Eskişehir

Ankara

Konya

These pine trees

Mustafa

# pine Atatürk was the first president of

Turkey; he set up his government in Ankara, which Kemal Atatürk replaced Istanbul as the capital in

TURKEY

This ancient city was built on hot springs and so had Roman baths as well as an amphitheater

This group of waterfalls flows into **Hierapolis** the Mediterranean

Antalya

MEDITERRANEAN SEA

CYPRUS



Syria is largely hot desert, but most people live in the cooler, fertile coastal areas by the Mediterranean Sea. Lebanon lies to the southwest of Syria and has a varied cultural history. The land covered by Syria and Lebanon was once part of the Roman Empire.

50 kilometers

EDITERRANEAN SEA

Tripoli

Tyre

Cedar of

Lebanon

Mohammed's

Al-Amin Mosque

LEBANON

Woman weaving on a loom

# Carpet weaving

Beautiful, handwoven carpets are produced in Syria. Their highly detailed, traditional patterns come in a mix of colors, with red and black being particularly popular.



Olives

Vineyards

Sheep

Cotton

INDUSTRY

Wheat

Oil

Manbij SYRIA

Aleppo

Hama

Homs

Great Mosque

of Damascus

Damascus

This modern mosque has a

blue dome and four tall

Fattoush salad

Latakia

This salad is made from toasted pieces of bread mixed with lettuce and other vegetables

cats that can live in hot deserts. They hunt by night, when it is cooler

> SYRIAN DESERT

These are the only

Abu Kamal

Sand co

TURKEY

Al Hasakah

This tree is the national symbol of Lebanon and appears on the country's flag

Palmyra

Also known as the Umayyad Mosque, this is one of the oldest and largest mosques in the world Mortuary statue
Syrian artifacts

Archeologists have uncovered many ancient artifacts in Syria. These include gold coins, such as Umayyad dinars, and mortuary statues, used to mark graves.

Roman ruins at Tyre

mayyad dinar

The ruins of the Roman city at Tyre in south Lebanon are some of the best preserved ancient monuments in the world.

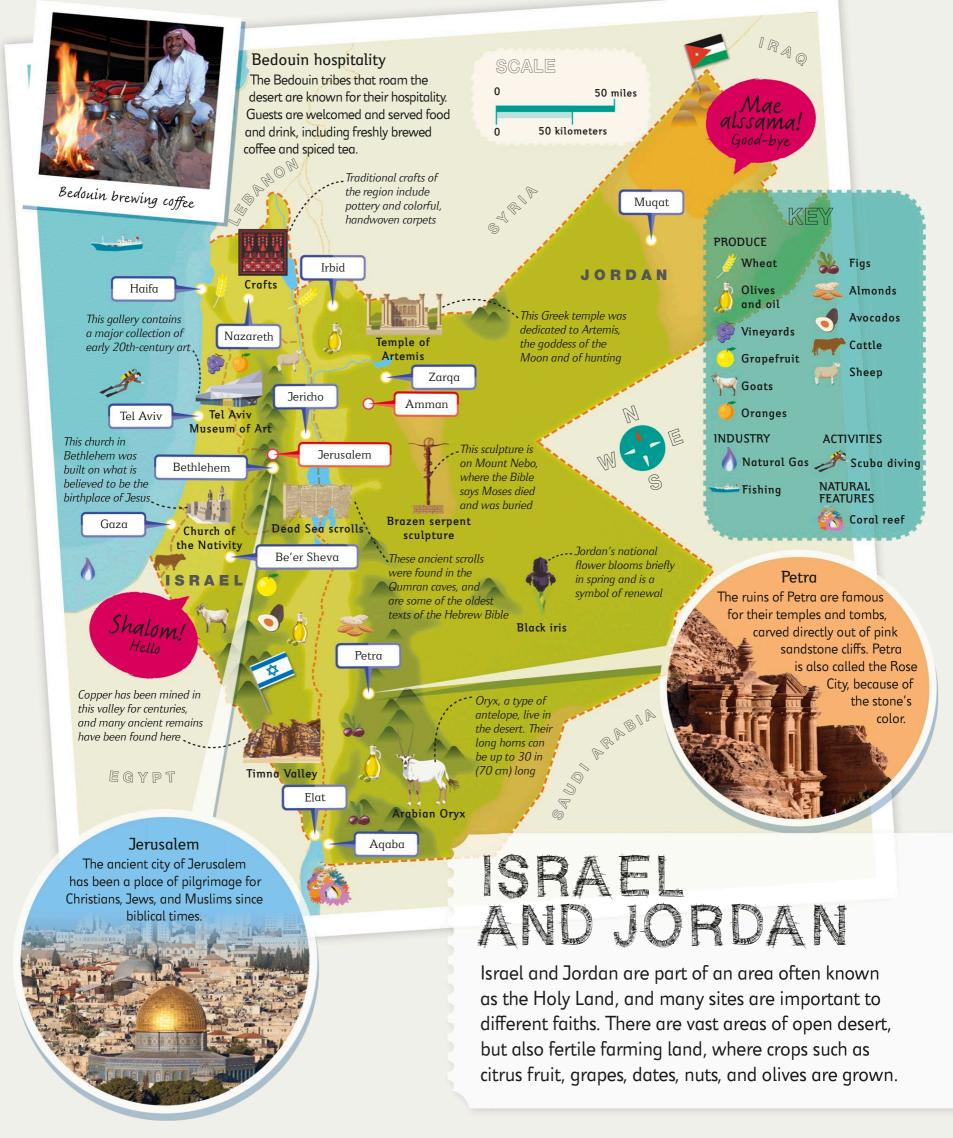
Lebanese food

Lebanese food includes delicious snacks such as fatayer, which is a mini pie filled with meat, spinach, or cheese, and light dishes such as tabbouleh, a salad of bulgur wheat, tomatoes, onions, and herbs.




Triumphal Arch at Tyre













# AND THE PROPERTY OF THE PROPER

Selection of spices

several different spices are used in curries. warmth to sweet and savory dishes and

Lanka. The ginger root adds are grown in India and Sri

Rich and fragrant spices

Land of spices

from the snowy Himalayan mountains to the warm India is a colorful and crowded country. It stretches waters of the Indian Ocean. Sri Lanka is a tropical island that is known for its tea plantations.



CHIMA

(AMAUS)

RAMNAYM







Myanmar (formerly Burma) is a long, thin country that follows the Irrawaddy River and the coast of the Bay of Bengal. In the hills and forests of Myanmar, there are mines containing precious gemstones, such as jade and rubies. Its forests produce some of the world's finest teak wood, which is very strong and is used in shipbuilding and to make furniture.

This blue-legged spider lives in Myanmar's tropical forests. It uses deadly venom to catch its prey, including mice and frogs.

# Shan noodles

This popular dish uses flat rice noodles, which are served in a spicy broth with chicken or pork. It is served topped with mustard greens and chopped peanuts.

More than 1 billion people live in China. Most people live in the industrialized east of this vast and ancient land, which was once the home of a great empire. Mongolia has far fewer people and much of the country is desert or grassland, called steppe.



Baby dinosaur fossils

## Dinosaurs in the Gobi

Dinosaurs lived in Mongolia and China millions of years ago. Many well preserved dinosaur fossils have been found in the Gobi desert.



### MONGOLIA

People use this twohumped camel to carry goods in the Gobi desert



Tibetan monk

# Ni hão!

TAKLAMAKAN DESERT Sain uu!

//// /////



Buddhism is a religion and a philosophy based on the teachings of the Buddha. In Tibet, Buddhist monks wear red robes.



Tai Chi in the park

## Tai Chi

This popular group exercise involves a series of slow, controlled movements. People practice Tai Chi for defensive training and to keep healthy.

Yak are kept for their milk, meat, and wool, and for transportation

LATEAU OF TIE

Lhasa

Potala Palace

BHUTAN

This Tibetan palace was the home of the Dalai Lama, the spiritual head of Tibetan Buddhism

# Giant panda

The giant panda lives in the mountainous forests of south-central China. It feeds on bamboo and is one of the rarest animals in the world.

# Chinese New Year

This is China's most important festival, when people celebrate the coming of spring. People hold parades led by a huge dancing dragon, a symbol of China that is believed to bring good luck.









culture. Most people live in cities on one of the four main islands. Much of the country is mountainous, Japan is a modern, industrial country, but ancient traditions are still an important part of Japanese with many active volcanoes.

o o Pandas made from

where huge paper lantern floats

of Aomori holds a festival

Festivals are held throughout Japan. Every summer, the city

Aomori Nebuta festival

'nebutas), painted with pictures of mythical beasts and warriors,

are carried through the streets.


Lantern float

bird is a symbol of This rare wetland

long life in Japan

rice balls and pieces

of seaweed.



bamboo whisk (chasen).



AISSUA

Kendo is one of the most popular martial arts in Japan. Fighters use bamboo swords and wear protective armor.



Kendo

Comics and cartoons Cartoon drawings are very popular in Japan. Comics in the distinctive hand-drawn style are called manga, while moving cartoons



symbolizes friendship and respect in a traditional ceremony that Matcha green tea is served in between host and guest. Tea chashaku) and stirred with a is placed in a small container a chawan (special tea bowl) 'natsume). It is then added to hot water with a scoop

Sapporo

now sculptures

Tomakomai

Two million people visit Sapporo every winter to see the snow and ice sculptures

with a lunch box, or bento, containing decorated food.

Japanese parents send their children to school

On special occasions,

Bento

Kushiro

Red-crowned crane

Asahikawa

Earthquakes are common earthquake was the in Japan and this

Hakodate

most powerful ever

recorded in Japan

Aomori

Hirosaki

JAPAP

Shibuya Station is one of the The crosswalk near

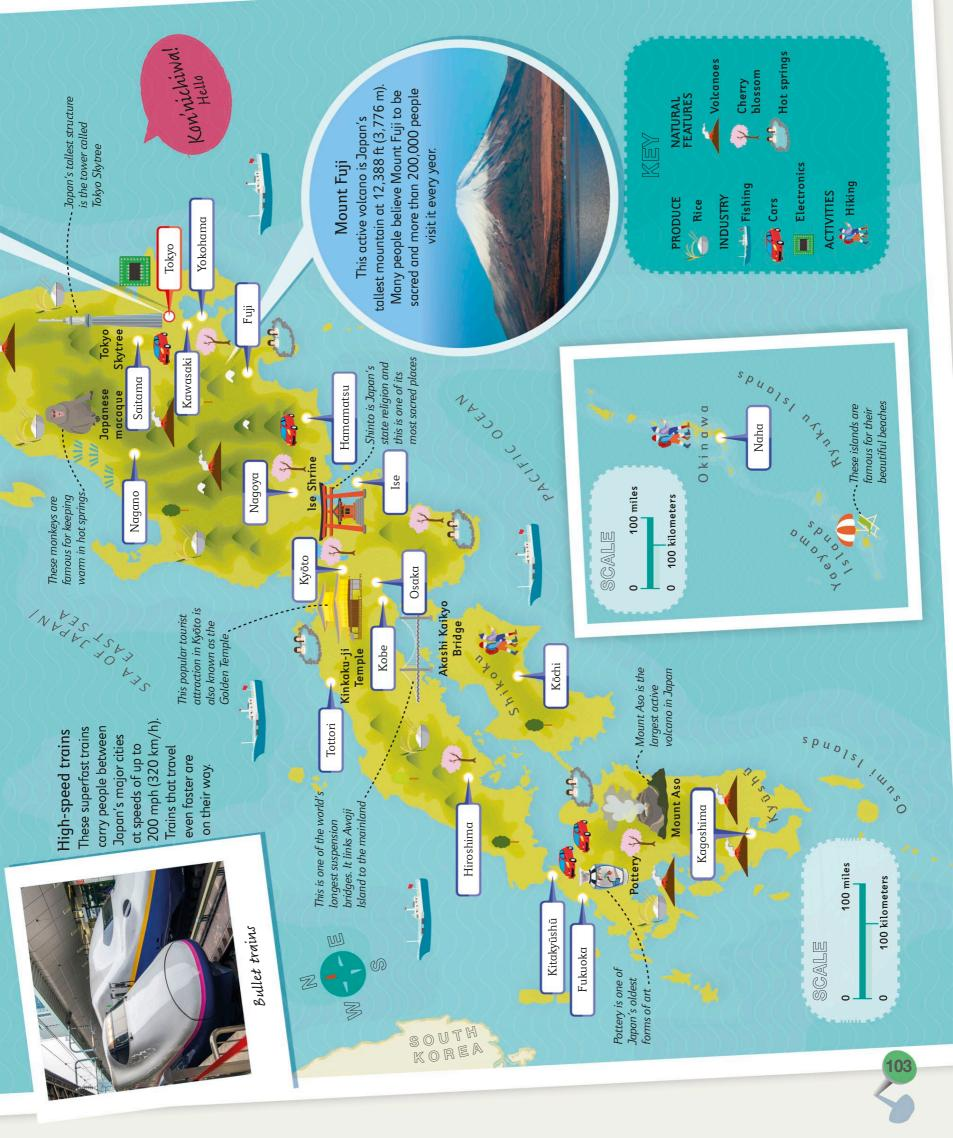


Often over 1,000 people, coming from all directions, will be on it at the same time. busiest places in this crowded city.

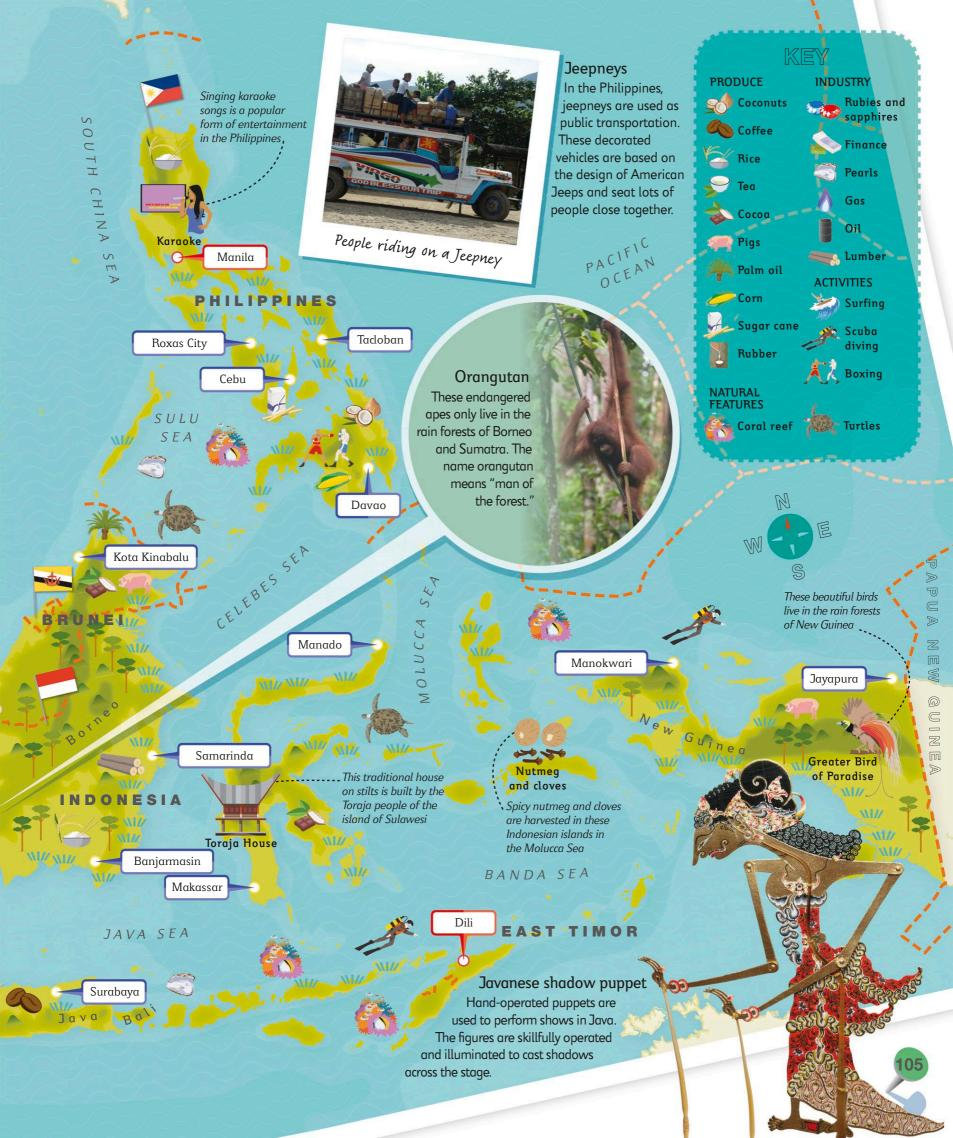


earthquake Tohoku


Sendai







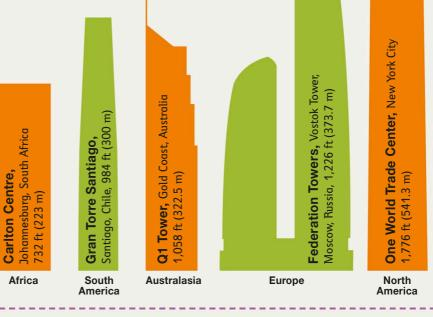
Throughout history, humans have built amazing structures and buildings. These great sites were often built to impress people and as a display of power. In the past, cathedrals and castles were among the largest and most awe-inspiring buildings. Today's spectacular buildings and structures include towering skyscrapers and long bridges.

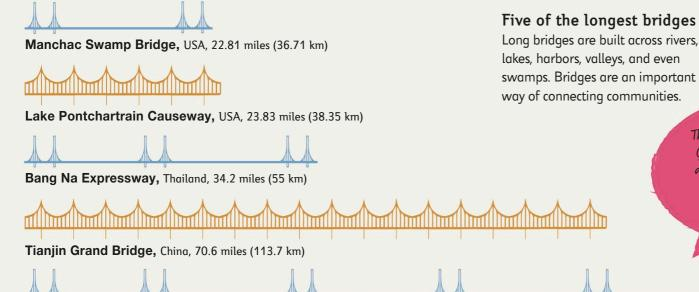


oldest buildings that still stand today. They were used for religious ceremonies.

# Six of the tallest buildings

Tall skyscrapers are built in cities, where land is expensive. Each of these buildings are the tallest on their respective continents. The Burj Khalifa is the tallest building in Asia and the world. It has 163 floors and contains apartments, restaurants, hotel rooms, and offices.





The Danyang-Kunshan Grand Bridge carries a high-speed railroad over rice paddies, rivers, and lakes. **Burj Khalifa,** Dubai, United Arab Emirates 2,717 ft (828 m)

Asia

### Ten popular tourist attractions

These 10 great sites are some of the most popular places for tourists to visit. They include historic buildings, religious sites, and ancient monuments.





















### New Seven Wonders of the World


In 2007, an worldwide survey voted the great sites shown here as being the New Seven Wonders of the World. The original Seven Wonders of the Ancient World included the Great Pyramid at Giza, Egypt.



### 1. CHICHEN ITZA, Mexico

This ancient city was built by the Mayans. It has many great stone buildings, including this pyramid, called El Castillo.





### 2. MACHU PICCHU, Peru

Nestled in the Andes, this stone city built by the Incas is now in ruins. The name Machu Picchu means "old mountain."



### 4. COLOSSEUM, Italy

The Romans built this massive, oval-shaped stadium. It could seat more than 50,000 people. Gladiators fought in it.




### 6. TAJ MAHAL, India

The Taj Mahal means "crown of palaces." It was built as a tomb for Mumtaz Mahal, wife of the Mogul emperor Shah Jahan.



## 3. CHRIST THE REDEEMER, Brazil

This huge statue of Jesus Christ is 100 ft (30 m) tall. It is carved out of soapstone and looms over Rio de Janeiro in Brazil.



### 5. PETRA, Jordan

The ancient city of Petra was carved out of rocky cliffs. It is also known as the "Rose City," because of the rock's pink color.



## 7. GREAT WALL OF CHINA, China

The longest man-made structure, the Great Wall is an amazing sight as it winds its way through the mountains of China.







# AUSTRALASIA

The vast region of Australasia contains a wide variety of different landscapes, ranging from the desert that covers most of Australia to tropical islands dotted around the Pacific Ocean, which are fringed with golden, sandy beaches and coral reefs. There are also large areas of dense rain forest in eastern Australia, Tasmania, Papua New Guinea, and New Zealand.

The dotted lines show where these island groups are, as many are too small to see with the naked eye .----

PHILIPPINE SEA

Northern Mariana Islands (UNITED STATES)

Guam (UNITED STATES)

PALAU

**MICRONESIA** 

oral Sea Islands (AUSTRALIA)

> CORALSEA



Christmas Island (AUSTRALIA)

(AUSTRALIA)

Ashmore and (AUSTRALIA)

Cartier Islands

Western Australia

TIMOR

SEA

Northern Territory

SEA

USTRALI

South Australia

New South

Queensland

Wales

### Perth

This coastal city is the capital of the state of Western Australia. Its center is crammed with modern, high-rise buildings. Although it is one of the world's most isolated cities, Perth is home to people from many different countries and cultures.





### Uluru

This unique, sandstone rock formation rises up majestically from the desert of Australia's Northern Territory and is of great spiritual and cultural importance to Australia's Aboriginal people.





Antipodes Islands

(NEW ZEALAND)

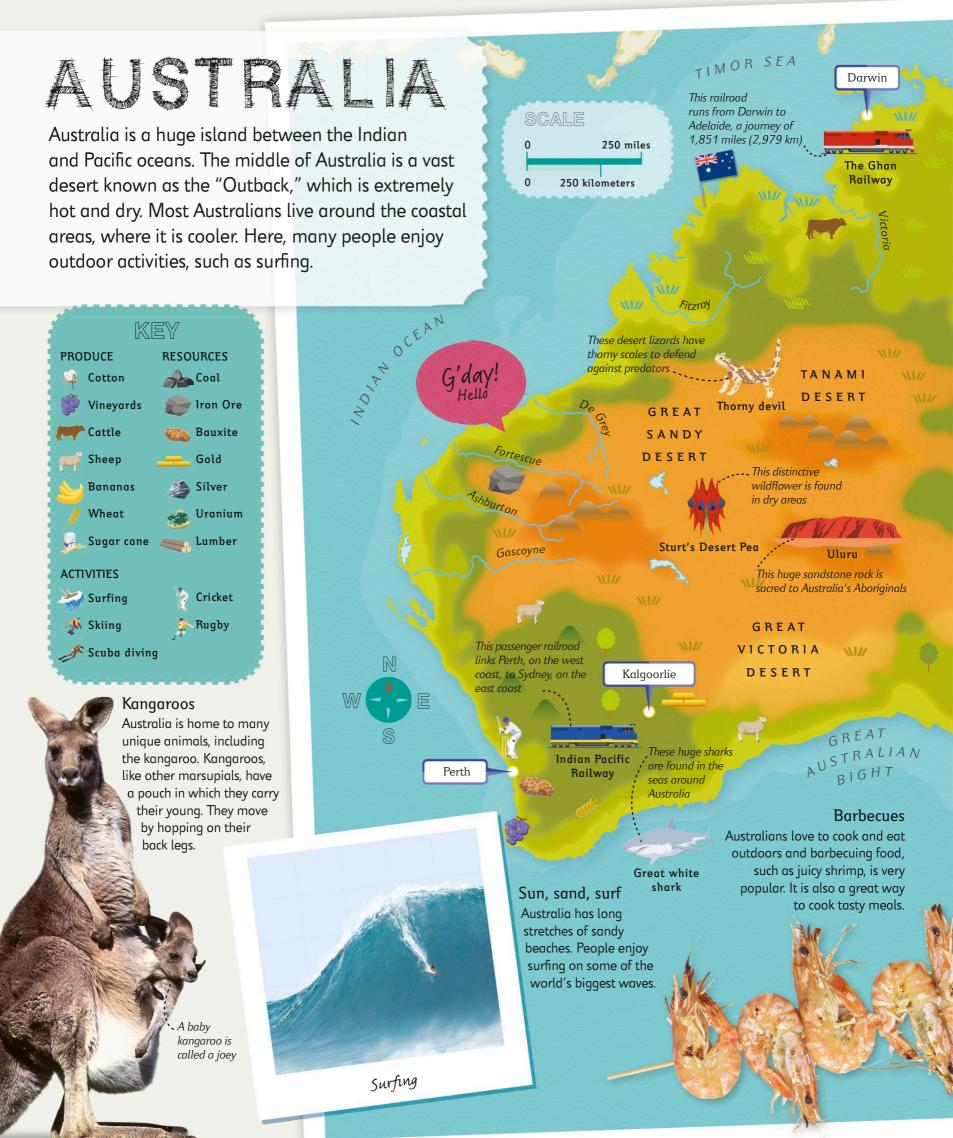
Auckland Islands

Campbell Islands (NEW ZEALAND)

(NEW ZEALAND)

Macquarie Island (AUSTRALIA)

fjord, on the southwest coast of New Zealand's South Island, flow almost 9 miles (15 km) inland from the Tasman Sea. Majestic cliffs sweep up 3,900 ft (1,200 m) on either side. Every year, nearly a million people visit this stunning site.





# All Blacks rugby team

It is one of the best rugby men's rugby union team. teams in the world. The men perform a haka,

war dance, before each nickname of the national



is growing. Children can Māoris were the first New Zealand, nearly interest in their culture less than a quarter of Today, they make up people to arrive in now learn the Māori the population, but 1,000 years ago.

anguage in school.

Māori dancers

First Church

, 000 people -

Dunedin

# of ice is 71/2 miles (12 km) long. New Zealand has many glaciers, mostly the Franz Josef glacier, named after an on South Island. One of the largest is Austrian emperor by a German explorer. This massive block Zealand's most

location, this beautiful fjord is one of New Despite its remote visited sites\_ Green-lipped mussels

RD

Invercargill This very rare

owl parrot, because It is also called the it only comes out parrot cannot fly. at night

and juicy, green-fleshed kiwi fruit. Large, over the world. It is famous for its lamb

New Zealand exports its produce all

Farming and fishing

fini fruit

green-lipped mussels live around the

coast and are also farmed.

# 

slands and several smaller ones. Farmland and forests cover much of the country. Volcanic activity has created nearest neighbor, Australia. It is made up of two large countries, being nearly 930 miles (1,500 km) from its New Zealand is one of the world's most isolated many high mountains and hot springs.



# 

Antarctica is the coldest and driest continent on Earth. More than 99 percent of the land is covered by a huge ice sheet, which is up to  $2^{3}/_{4}$  miles (4.5 km) thick in places. No people live there permanently, but scientists and tourists visit to study this icy world and its unique animals and plants.

### Krill

The cold waters of the Southern Ocean are full of krill. These little shrimplike animals are the main source of food for many birds and whales.



Halley VI dining unit

### **Antarctic stations**

Scientists live and work in Antarctica in research stations. Halley VI is a British station that has eight units, which can be moved independently. Each unit sits above the ice on stilts with skis.



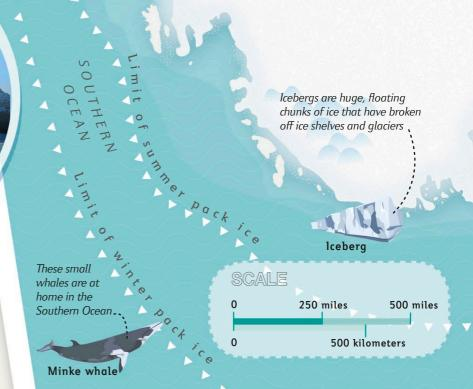
### Larsen B Ice Shelf

This huge area of ice lying over the Weddell Sea is breaking up and melting. Scientists think this is because the Earth is getting warmer.



### **Emperor penguins**

Penguins cannot fly. Instead, they use their wings to swim underwater to search for krill and fish. Emperor penguins breed on the ice during the winter, with each pair raising one chick.



West Antarctica






ZEALAND

Leopard seal

Adélie penguin



### Meteorites

Rocks from space that land on the Earth's surface are called meteorites. Thousands of meteorites have been collected from Antarctica, including ones from the Moon and the planet Mars.



Roald Amundsen

### Race to the South Pole

Explorers competed to be the first people to reach the South Pole, the southernmost point on Earth. The Norwegian Roald Amundsen led the first successful team there in 1911.



# 

The extreme northern edges of the countries of Europe, Asia, and North America lie within the Arctic region. At its center lies the North Pole. Most of the Arctic is ice, floating above the Arctic Ocean. In summer, the ice shrinks and chunks break off into the ocean. In winter, the ice expands.



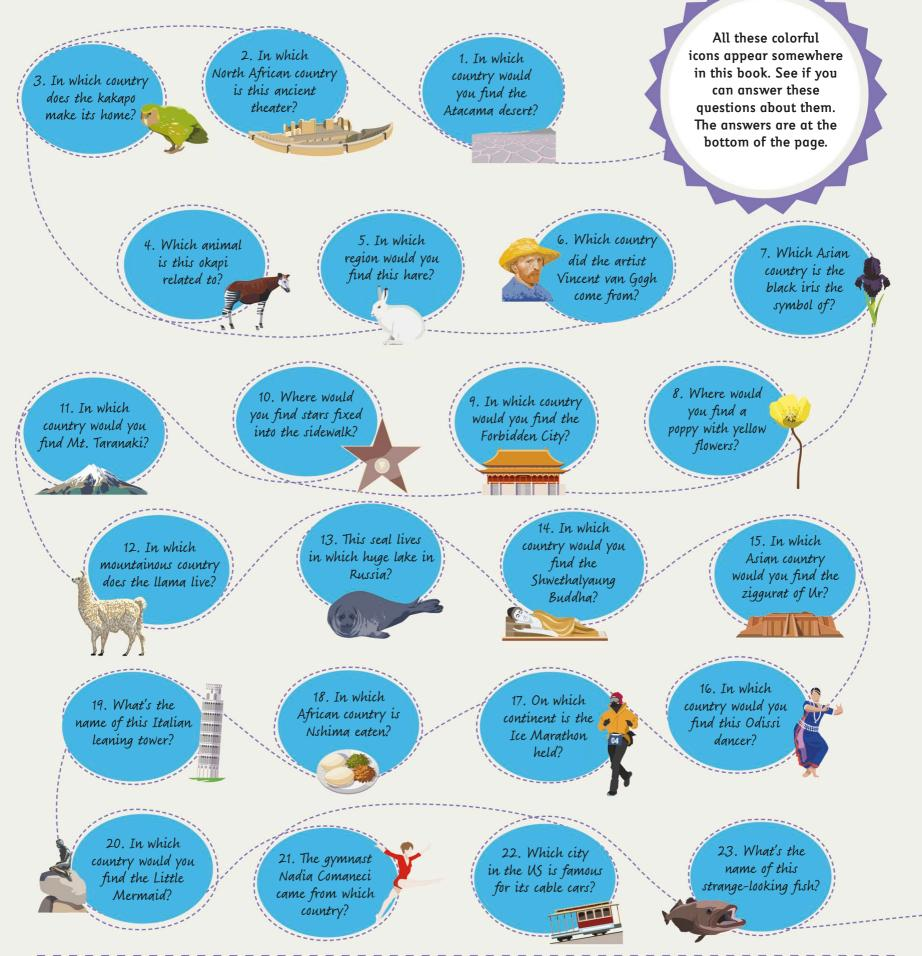




# ATLAS PICTURE CUIZ







# GLOSSARY







### aboriginals

Original or first-known inhabitants of a country. It is mainly used to refer to the native people of Australia

### artifact

Man-made object, generally of historic or cultural interest, such as a painting or a vase

### canyon

Deep, narrow valley with very steep, rocky sides. A stream or river usually flows through it

### capital

Country's most important city. It is where the government usually meets and passes laws

### climate

Normal weather pattern during the year in any part of the world

### continents

Seven large areas of land that the world is divided into: Africa, Antarctica, Asia, Australasia, Europe, North America, and South America

### coral reef

Rocklike structure formed by a group of corals (simple sea animals) in the warm waters along tropical coasts. Many fish and other sea creatures live around coral reefs

### country

Area of Earth that is governed by the same leaders and has the same flag. Most continents are made up of many different countries

### crops

Plants grown to feed people and animals. Crops need the right soil and climate to grow well

### culture

Way of life and beliefs of the people of a region or country

### delta

Flat land formed from material deposited by a river around the area where it enters the sea or flows into a lake. Soil in a delta area is usually very fertile

### desert

Dry region that gets 10 in (25 cm) or less of rainfall in a year. Deserts can be hot or cold. Only a few animals and plants are able to live in desert areas

### dunes

Small mounds or ridges of sand that are formed by the wind or flowing water pushing the sand together. They are usually found along beaches or in sandy deserts.

### earthquake

Movement of large blocks of rock beneath the Earth's surface. Cracks may open up in the ground, causing buildings to collapse

### endangered

Word used to describe a species of plant or animal with only a few living members left

### equator

Imaginary line around the Earth, which is exactly halfway between the North and South Poles.
Countries close to the equator are hotter than countries that are farther away from it

### ethnic group

Group of people who share the same racial, religious, or cultural background

### exports

Goods or services that are sold to another country

### extinct

Word used to describe a plant or animal species that has no living members. All dinosaurs, for example, are now extinct

### fertile land

Land where the soil is particularly good for growing crops on

### fiord

Long, narrow bay or inlet, with steep, high, rocky sides. The word is Norwegian and was first used to describe the many deep inlets along Norway's rocky coast

### fossil

Remains or shape of a prehistoric plant or animal that have been preserved in rock

### game reserve

Area where wild animals are protected from hunters, or where hunting is limited by law. Africa has many game reserves

### geyser

Fountain of hot water and steam that shoots up out of the ground. Geysers form when an underground stream flows over hot, volcanic rocks

### glacier

Huge, thick sheet of ice moving very slowly, either down the side of a mountain or over an area of land. Glaciers help to shape and form the landscape

### grasslands

Open land covered in grass and a few small bushes. Larger plants, such as trees, rarely grow on grasslands. Grasslands are called prairies in the United States

### gulf

Large area of sea that is almost enclosed by land, such as the Gulf of Mexico and Persian Gulf

### hot (thermal) spring

Place where hot water, heated by volcanic activity, flows out of cracks in the ground

### hurricane

Very violent storm with extremely strong winds that can cause a great deal of damage

### hydroelectric power

Electricity created by machinery driven by fast-flowing water. Water forced under high pressure through dams built across rivers is often used for this purpose

### iceberg

Massive piece of ice that has broken off from a glacier or ice sheet and floated out to sea

### imports

Goods or services bought from another country

### irrigation

Supplying water to dry areas of land, so that crops can grow there. The water is carried or pumped along pipes or ditches

### island

Piece of land that has water all around it. Islands occur in oceans, seas, lakes, and rivers

### lake

Large body of water surrounded by land

### migrate

Move from one country or region to go and live in another. People migrate for many reasons, such as to find work or escape war

### mine

Place where naturally occurring resources (such as coal, iron ore, copper, and gold) and gemstones (such as diamonds and rubies) are dug out of the ground











### mineral

Natural substance found in the Earth's rocks, such as metals and precious gemstones, which are removed by mining

### monsoon

Strong wind that blows across south and Southeast Asia. It changes direction as the seasons change, causing very heavy rain from May to September.

### mountain

Area of land that rises up much higher than the land around it to form a peak at the top. Some mountaintops are so high that they reach the icy cold air far above Earth, and so have snow on them even in summer.

### national park

Area of countryside that has been preserved in its natural state by the government of a country to protect the wildlife there and for people to enjoy.

### native

Person linked to a place by birth, or whose family are from the original inhabitants of an area.

### nomads

People who do not live in one fixed place. Instead they move around an area in search of food, water, and land to graze their animals on

### oasis

Area of fertile land in the desert. Plants can grow easily there, unlike in the rest of the desert, because water lies on or very close to the surface

### ocean

Very large sea. There are five oceans: Pacific Ocean, Atlantic Ocean, Indian Ocean, Arctic Ocean, and Southern Ocean

### pampas

Name given to the vast grasslands found in part of South America

### peninsula

Strip of land that is surrounded by water on three of its sides

### plain

Area of flat, open land with very few trees. Plains are often covered with grass

### plateau

Large area of high, flat land. Some mountains, such as Table Mountain in Cape Town, South Africa, have a plateau at the top

### polar region

Area near to the North or South Pole. Polar regions are covered in a thick layer of ice for most of the year and are extremely cold

### population

Total number of people living in a given area of land.

### port

Town or city on the coast with a harbor, where boats and ships can load or unload goods and let passengers board or get off

### province

Officially recognized area of a country or state. Provinces often have their own leaders, although they are still governed by the laws of the country they are part of

### rain forest

Dense forest with very high rainfall. Most are near the equator and are also very hot.

### rapids

Part of a river that is moving at great speed, because it is flowing over very steep ground.

### reservoir

Large natural or artificial lake, where water is collected and stored for people to use in homes, businesses, industry, and farming

### rive

Large stream of water that flows from a high place to a lower place. Rivers start as small streams high up in the mountains and flow down into the sea

### safari

Journey that involves looking at wild animals in their natural surroundings. It usually refers to trips taken in Africa

### savanna

Name given to open grasslands in tropical and subtropical countries

### sea

Large body of saltwater. Seas (including oceans) cover most of the Earth's surface

### sea level

Average level of the surface of the world's seas and oceans. The height of land is given as how far it is above sea level. The depth of a sea or ocean is given as how far it is below sea level

### shrubland

Area of land covered in lots of small trees and bushes, as well as different types of grass

### species

Distinct group of animals or plants that share similar features

### state

Nation or territory that is organized as a community under one government

### steppe

Name given to the vast, grassy plains that stretch from Eastern Europe right across central Asia

### terrain

Area of land, usually with a particular feature, such as mountains or grassy plains

### territory

Area of land that belongs to a particular country or state

### tornado

Spinning cloud of very strong wind. Tornadoes will destroy almost anything in their path

### tribe

Group of people who share the same culture and history. It usually refers to people who live together in traditional communites, far from cities and towns

### tropical

Conditions found in areas near the Equator. Tropical weather, for example, is very hot and wet

### valley

Low area of land between hills or mountains

### vegetation

Type of plants found in an area of land

### volcano

Mountain or hill that may erupt, pouring out hot lava (molten rock) from a crater in its top

### wetlands

Land with wet, spongy soil, such as a marsh or swamp. Many animals and plants specialize in living in wetlands

### wildlife

Wild animals that live in an area of land

# 















Afghanistan 92 Africa 7, 34-47 population 33 Al-Kufrah (Libya) 21 Alaska (USA) 12 Alexander the Great 92 Algeria 38, 39 The Alps 53, 61 Amazon, River 24, 78-9 Amazon rain forest 24, 28, 48 amphitheaters 39, 67, 70, 107 Amsterdam (Netherlands) 60 Amundsen, Roald 117 Andes Mountains 24, 27, 30 Angel Falls (Venezuela) 26, 49 animals, see wildlife Antarctic Desert 49 Antarctica 6, 20, 21, 109, 116-17 Arabian Desert 49 architecture Bauhaus 62 dachas 77 Greek 75 Le Corbusier 61 oldest buildings 106 skyscrapers 106 tallest buildings 106 see also historic sites; modem sites The Arctic 109, 118-19 Arctic Circle 13, 48, 118-19 Argentina 30-1 art, see culture and the arts Asia 7, 80-105 population 32-3 Astana (Kazakhstan) 84 Aswan (Egypt) 21 Atacama Desert (Chile) 21, 30 Athens (Greece) 75 Australasia 7, 108-15

### В

population 33

Azores (Portugal) 64

Austria 53, 61

Australia 109, 110, 111, 112-13

Bahamas 19 Baikal, Lake (Russia) 85 Band-e Amir lakes (Afghanistan) 92 Bangladesh 96 Barcelona (Spain) 65, 107 Beijing (China) 99, 107 Belgium 60 Belize 18 Bergen (Norway) 55 Berlin (Germany) 62 birds, see wildlife Black Sea 72 Blyde River Canyon (South Africa) 46 Bolivia 24 Bosphorus (Turkey) 86



Brazil 23, 24, 28-9, 32

Bang Na Expressway

Charles Bridge (Prague) 68

Danyang-Kunshan Grand Bridge China)

Golden Gate Bridge (San Francisco) 14,

Lake Pontchartain Causeway (USA)

Manchac Swamp Bridge (USA) 106

Tianjin Grand Bridge (China) 106

Browne Falls (New Zealand) 49

Calchaquí Valley (Argentina) 30

Cape Town (South Africa) 37, 46

Carpathian Mountains (Romania) 72, 73

Oresund Bridge (Denmark/Sweden)

(Thailand) 106

106

longest 106

British Isles 56-7

Buddhism 95, 98

Bulgaria 72-3

Cairo (Egypt) 33

Cambodia 104

capital cities 4

Caribbean 11, 19

Caspian Sea 79

deepest 49

caves

C

Budapest (Hungary) 70

Burma, see Myanmar

Canada 10-11, 12-13

Canary Islands (Spain) 64

Casablanca (Morocco) 38

castles, see historic sites

Cataratas Gocta (Peru) 49

cathedrals, see religious sites

Gouffre Mirolda (France) 49

Krubera-Voronja (Georgia) 49 Lamprechtsofen (Austria) 49

Vogelschacht (Austria) 49

Changbaishan Volcano (China) 79

Chichicastenango (Guatemala) 18

Central America 18

Central Europe 68-9

children, population 33

churches, see religious sites

most populated 33

Chile 24, 30-1

China 32, 98-9

capital 4

climates 20-1

Mammoth Cave (Kentucky, USA) 49

Réseau Jean Bemard (French Alps)

Illuzia-Snezhnaja-Mezhonnogo (Georgia)

Brunei 105





dothing embroidered hats,(Afghanistan) 92 Inuit coats 119

kilts and tartans (Scotland) 56

Sami 54, 119 Yoruba 42

Colombia 24, 26

Colosseum (Rome) 67, 107

Congo, Democratic Republic of (DCR) 44

Congo, River 44, 78

Corsica (France) 59

Copenhagen (Denmark) 55 coral reefs 111

Costa Rica 18

crafts

Bohemian glass 68 carpet weaving 88 cuckoo clocks 63

fire balloons 97

glassmaking 68 Haida figurines 12 Inuit carving 118

Isfahan tiles 90 Iznik tiles 86

Jamdani muslin (Bangladesh) 96 kite-making (Malaysia) 104

Māori dubs 115

Matryoshka dolls (Russia) 76 porcelain 99

Portuguese tiles 64 ritual masks (Nigeria) 42 Sami embroidery 119

Yoruba cloth and carved ivory 42

Croatia 70

Cropp River (New Zealand) 21

Cuba 19 culture and the arts

anime (Japan) 102 Auguste Rodin 58

bagpipes (Scotland) 56

ballet 19, 76

Bollywood (India) 95

The Bolshoi (Moscow) 76

comics and cartoons (Japan) 102

dol hareubang statues (Jeju, Korea)

101

Dracula (Romania) 72 film industry 95, 102

flamenco (Spain) 65

frescoes (Horezu Monastery, Romania)

Greek traditional dance 74 the haka (New Zealand) 114

Kathakali (India) 95

The Last Supper (Leonardo da Vinci)

LEGO (Denmark) 55

Māori dance (New Zealand) 114, 115 moai stone statues (Easter Island) 31 Moko Jumbies (Trinidad and Tobago)

pre-Columbian culture 26

rock paintings (Algeria) 39 shadow puppets (Java) 105 Spanish guitars 65 stained glass (Iran) 91 Sydney Opera House (Australia) 113 tango (Argentina) 30 Tintin (Belgium) 60 Turkish traditional dance 87 Water Lilies (Claude Monet) 58 William Shakespeare (Britain) 56 Cusco (Peru) 27 Czech Republic 68-9

dance, see culture and the arts Dead Sea (Israel/Jordan/West Bank) Denmark 55 deserts 5, 90 Antarctic Desert 49 Arabian Desert 49

Atacama Desert (Chile) 21, 30 dimate 20

Gobi Desert 49, 98 Kalahari Desert 49

largest 49

Sahara 36, 39, 49 dinosaurs 98

Dominican Republic 19

Dresden (Germany) 63

earthquakes 102 East Timor 105 Easter Island (Chile) 31 Egypt 37, 40 El Salvador 18 England 56-7 Equator 6 Ethiopia 41 Europe 7, 50-77 population 33 Everest, Mount (Nepal) 48, 78, 96 Eyjafjallajökull (Iceland) 54

Aomori Nebuta festival (Japan) 102 Children's Day (Ukraine) 71 Chinese New Year 98 Day of the Dead (Mexico) 17 Festival of Lights (Myanmar) 97 Festival of Poetry (Nicaragua) 18 Halloween (USA) 15 Havana Ballet Festival (Cuba) 19 Holi Festival (India) 94 Independence Day (USA) 15 Lantern Festival (Jinju) 101 Ramadan 93 tea ceremony (Japan) 102 Thanksgiving (USA) 15 voodoo festivals 43



















Finland 52, 54-5, 79 fish, see wildlife fiords 54 flags 4 food baking (Germany) 63 barbecues (Australia) 112 beef (Argentina) 31 bento (Japan) 102 bibimbap (Korea) 101 blinis (Russia) 77 bobotie (South Africa) 46 bunny chow (South Africa) 46 café culture (France) 59 Caribbean 19 cheese (France/Poland) 58 Chlebičky (Czech Republic) 69 chocolates (Belgium) 60 curries (India and Sri Lanka) 94 dim sum (China) 99 Dobos cake (Hungary) 70 enerja (Ethiopia) 41 fatayer (Lebanon) 88 fish and chips (Britain) 56 goulash (Hungary) 70 ice cream (Italy/Turkey) 66 87 jollof rice and suya (Nigeria) 42 kebabs (Greece/Turkey) 87 kimchee (Korea) 101 momos (Nepal) 96 musssels and fries (Belgium) 60 pasta (Italy) 67 pho (Vietnam) 104 pizza (Italy) 67 rollmops (Northern Europe) 54 Sachertorte (Austria) 61 sausages (Slovakian) 69 shan noodles (Myanmar) 97 shchi (Russia) 76 tabbouleh (Lebanon) 88 tacos (Mexico) 17 tagines (North Africa) 38 tapas (Spain) 65 tzatziki (Greece) 75 forests 5 Northern European 52 rain forest 24, 28, 44, 48 fossils 98 France 53, 58-9 French Polynesia 111 fruit, see produce Fuji, Mount (Japan) 103

### G

Ganges, River 78, 82 Germany 53, 62-3 Ghana 43 glaciers 115 global warming 20 glossary 122-3 Gobi Desert 49, 98

Grand Canyon (USA) 48 Great Barrier Reef (Australia) 48, 111, 113 Greece 74-5 Greenland 119

Guatemala 18 Н Ha Long Bay (Vietnam) 104 habitats 5 Haiti 19 Hamburg (Germany) 62 Hawaii (USA) 10, 14 High Tatra Mountains (Poland/Slovakia) Himalayan Mountains 78, 82, 94, 96 Hindu Kush Mountains 92 historic sites Ambohimanga (Madagascar) 47 Angkor Wat (Cambodia) 104, 107 Astronomical Clock (Prague) 68 Biq Ben (London) 57 Bran Castle (Romania) 72 Brandenburg Gate (Berlin) 62 Charles Bridge (Prague) 68 Château de Chenonceau (France) 58 Chichén Itzá (Mexico) 107 Citadel of Herat (Afghanistan) 92 Colosseum (Rome) 67, 107 Eiffel Tower (Paris) 52, 107 El Jem (Tunisia) 39 Forbidden City (Beijing) 107 Great Pyramid of Giza (Egypt) 40, 107 Great Wall of China 107 Houses of Parliament (London) 57 Machu Picchu (Peru) 27, 107 Market Square (Kraków) 69 Megalithic Temples (Malta) 106 Palenque (Mexico) 17 Parthenon (Athens) 75 Petra (Jordan) 89, 107 Pula Amphitheatre (Croatia) pyramids 40, 107 Rhine Valley castles (Germany) 63 San Agustín Park (Colombia) 26

Széchenyi Baths (Budapest) 70 Taj Mahal (India) 107 Tassili n'Ajjer (Algeria) 39 Topkapi Palace (Istanbul) 86 Triumphal Arch (Tyre) 88 Ur (Iraa) 90 Vasa Museum (Stockholm) 55

Holy Land 89

Honduras 18

Hungary 70

Hong Kong (China) 99

Iceland 54 Iquaçu Falls (Brazil/Argentina) 29

India 94-5 population 32, 33 Indonesia 32, 105 Indus, River 93 industry cobalt mining 44 fishing 75, 115 oil 12, 42 salmon farming 85 Inle Lake (Myanmar) 97 insects, see wildlife internet 100 Iran 90-1 Iraq 90 Ireland 56-7 Irrawaddy, River 97 Isfahan (Iran) 90 Islam 91, 93 Islamabad (Pakistan) 93 Israel 89 Istanbul (Turkey) 86, 107 Italy 53, 66-7 Ivory Coast 43

### J

Jamaica 19 Japan 102-3 Java 104, 105 Jeju Island (Korea) 101 Jerusalem (Israel) 89 Jinju (South Korea) 101 Jordan 89

### K

K2 (Pakistan) 78 Kalahari Desert 49 Kangchenjunga (India/Nepal) 78 Kazakhstan 84 Kebili (Tunisia) 21 Kenya 41 keys, map 5 Khyber Pass (Afghanistan/Pakistan) Kiev (Ukraine) 71 Kilauea (Hawaii) 10 Kim Il-sung 100 Kiribati 111 Klinck (Greenland) 21 Korea 100-1 Kraków (Poland) 69 Krka National Park (Croatia) 70

lakes Baikal (Russia) 85 Band-e Amir lakes (Afghanistan) 92 Caspian Sea 79 Finland 79 Inle Lake (Myanmar) 97 largest 79 Nasser (Egypt) 40

Superior (Canada/USA) 79 Titicaca (Bolivia/Peru) 24 Victoria (Africa) 79 language 4 Laos 104 Lapland (Norway/Sweden/Finland) 54 Larsen B Ice Shelf (Antarctica) 116 Lebanon 88 Leehow, River 99 Lhotse (Nepal) 78 Libya 38, 39 Liechtenstein 52, 53 Lisbon (Portugal) 64 Loire Valley (France) 58 London (England) 57 Los Angeles (USA) 14 Low Countries 60 Luxor (Egypt) 21 Lysefjord (Norway) 54

Madagascar 47 Madeira (Portugal) 64 Makalu (China/Nepal) 78 Malaysia 104 Malmö (Sweden) 55 Malta 106 maps, how to read 4-5markets Christmas market (Dresden, Germany) craft market (San Pedro, Peru) 27 Market Square (Kraków, Poland) 69 medina (Marrakesh, Morocco) 38 outdoor markets (France) 59 street market (Chichicastenango, Guatemala) 18 West Africa 36 Marrakesh (Morocco) 38 Marshall Islands 111 Matterhom (Italy/Switzerland) 61 Mauritania 36 Mawsynram (Meghalaya, India) 21 Mecca (Saudi Arabia) 91 Mediterranean climate 20 Mediterranean Sea 52 Megalithic Temples (Malta) 106 meteorites 117 Mexico 16-17 Mexico City 10, 16, 17, 33 Micronesia 110 Milford Sound (New Zealand) 111 Mississippi, River 78-9 modem sites Akorda Presidential Palace (Astana) Aswan Dam (Egypt) 40 Burj Khalifa (Dubai) 106 Carlton Centre (Johannesburg) 106 Christ the Redeemer (Rio de Janeiro)

29, 107















rice 83

roses 73



Eden Project (England) 57 Federation Towers (Moscow) 106 Gran Torre Santiago (Santiago, Chile) Halley VI Antarctic station 116 International Space Station 85 Kumsusan Palace of the Sun (Pyongyang) One World Trade Center (New York) Sydney Opera House (Australia) 113 see also bridges Mohenjo-daro (Pakistan) 21 Monaco 53, 59 Mongolia 32, 83, 98-9 monsoons 21 Mont Blanc (France/Italy) 53 Montréal 13 Monument Valley (USA) 10 Morocco 38 Moscow (Russia) 33, 53 mosques, see religious sites mountains 5, 78-9 The Alps 53, 61 Andes 24, 27, 30 Carpathian Mountains (Romania) 72, High Tatra (Poland/Slovakia) 69 Himalayan Mountains 78, 82, 94, Hindu Kush 92 K2 (Pakistan) 78 Kangchenjunga (India/Nepal) 78 Lhotse (Nepal) 78 Makalu (China/Nepal) 78 Mount Everest (Nepal) 48, 78, 96 Mount Fuji (Japan) 103 Mount Paektu (North Korea) 100 Pirin Mountains (Bulgaria) 73 Rocky Mountains 10 Sugar Loaf Mountain (Rio de Janeiro, Brazil) 29, 48 Table Mountain (South Africa) 37, 46 see also volcanoes Muhammad, the Prophet 91 Mumbai (India) 94, 95 mummies 40 music, see culture and the arts Myanmar 97

Nasser, Lake (Egypt) 40 natural wonders 48-9 Blyde River Canyon (South Africa) Cliffs of Moher (Ireland) 57 Copper Canyon (Mexico) 16 Cotton Palace (Turkey) 86 Death Valley (California, USA) 21 Franz Josef glacier (New Zealand) Grand Canyon (USA) 48

Ha Long Bay (Vietnam) 104 Milford Sound (New Zealand) 111 Monument Valley (USA) 10 Northern Lights (Aurora Borealis) 48, 119 Pohutu Geyser 114 Pulpit Rock (Norway) 54 Rio de Janeiro Harbour (Brazil) 48 Taroko Gorge (Taiwan) 99 Uluru (Australia) 107, 110 see also caves; lakes; mountains; rivers volcanoes; waterfalls Nepal 78, 96 Netherlands 60 New Seven Wonders of the World 107 New York (USA) 11, 15 New Zealand 109, 110, 111, 114-15 Niagara Falls (Canada/USA) 13 Nicaragua 18 Nigeria 42 nights, Arctic 119 Nile, River 37, 40

Great Barrier Reef (Australia) 48, 111,

### 0

orchids 47 Orinoco, River 78 Oymyakon (Russia) 21

North Africa 38-9

North Korea 100-1

Northern Ireland 56

Norway 52, 54-5

nuts, see produce

North Pole 118

North America 6, 8-19

Northern Europe 52, 54-5

Northern Lights (Aurora Borealis) 48,

Pacific Islands 109, 110, 111 paddy fields 83 Paektu, Mount (North Korea) 100 Pakistan 93 palaces, see historic sites; modem sites Palenque (Mexico) 17 Pampas 25, 31 Pamukkale (Turkey) 86 Panama 18 Papua New Guinea 105, 110 Parícutin Volcano (Mexico) 48 Paris (France) 52, 107 Patagonia 31 people Aboriginals 110, 113 American Indians 9, 14 Azters 16 Bedouin tribes 89 First people 12 gauchos 31 gladiators 67, 70

Haida 12 Inuits 118, 119 Maasai 41 Māoris 114, 115 Mayans 16, 17, 18, 107 Navajo tribe 14 Quechua 27 Romans 39, 67, 70, 86, 88 Safavid dynasty 90 Sami 54, 119 sapeurs 44 sherpas 96 Umayyad Caliphate 88 Vikings 55 Yanomami tribe 28 Yoruba tribe 42 Zulus 46 Perth (Australia) 110, 112 Peru 24, 27 Petra (Jordan) 89, 107 Philadelphia (USA) 15 Philippines 105 Pirin Mountains (Bulgaria) 73 Pohutu Geyser 114 Poland 68-9 polar regions 109, 116-19 dimate 20 Polynesia, French 111 population 32-3 Portugal 64 Prague (Czech Republic) 68 produce apricots 92 Asian pears 100 avocados 19

blackcurrants 69 canola oil 13 cassavas 45 caviar 90 Chinese cabbage 100 cocoa beans 43 coconuts 18 coffee 28, 41, 61, 67, 87, 89 cotton 40 dates 90 flax 13

gooseberries 69 grapes 30, 58 green-lipped mussels 115 honey 71 kiwi fruit 115 limes 19 maple syrup 13 okra 43 olive oil 65

oranges 28 peaches 30 pineapples 18 pistachios 92 plantains 43 pomegranates 92 potatoes 27 raspberries 69, 77

saffron 90 spices 94 sunflowers 58 sweet potatoes 45 tea 56, 89 vanilla 47 walnuts 71 wine 30, 58 Puerto Rico 19 Pula (Croatia) 70 Pyongyang (North Korea) 100

Q1 Tower (Gold Coast, Australia) 106 Qatar 82 quiz 120-1

### R

rainfall 21 rain forest Amazonian 24, 28, 48 Congo 44 Ramnefjellsfossen (Norway) 49 religious sites Cardboard Cathedral (Christchurch) Church of St George (Ethiopia) 41 Faisal Mosque (Islamabad) 93 Golden Temple of Dambulla (Sri Lanka) 95 Haghia Sophia (Istanbul) 107 Hassan II Mosque (Casablanca) 38 Hazrat Sultan Mosaue (Astana) 84 Horezu Monastery (Romania) 72 Jerusalem (Israel) 89 Metéora monasteries (Greece) 74 Nasir al-Mulk Mosque (Shiraz) 91 La Sagrada Familia (Barcelona) St Basil's Cathedral (Moscow) 53 St Peter's Basilica (Rome) 107

Sultan Ahmed (Blue) Mosque (Istanbul) 86 Trinity Church (Zhovka, Ukraine) 71 Rhine, River 62, 63

Rio de Janeiro (Brazil) 29, 48, 107 rivers 78-9 Amazon 24, 78–9

Congo 44, 78 Ganges 78, 82 Indus 93 Irrawaddy 97 Mississippi 78–9 Nile 37, 40, 78-9 Orinoco 78 Rhine 62, 63 Yangtze 78-9 Yenisei 78-9 Zambezi 45 Rocky Mountains 10













Romania 72-3 Rome (Italy) 67, 107 roses 73 Russia 52 Asian 84-5 European 76-7 Ryukyu Islands (Japan) 103

Sahara Desert 36, 39, 49 San Antonio de Ureca (Equatorial Guinea) San Francisco (USA) 14, 107 sand dunes 39 São Paulo (Brazil) 25, 33 Sardinia (Italy) 67 Saudi Arabia 90-1 saunas 55 scale, map 4 Scotland 56 Seoul (South Korea) 83

Seven Natural Wonders of the World Shiraz (Iran) 91 Sicily (Italy) 67

Silk Road 82, 92 sites, great 106-7 see also historic sites; modern sites; natural wonders; religious sites

skiing 61, 68 Skradinska Buk waterfalls (Croatia) 70

Slaibiya (Kuwait) 21 Slovakia 68-9 Slovenia 53 Snaq (Yukon, Canada) 21 Sofia (Bulgaria) 73 Solomon Islands 111

South Africa 46 South America 6, 22-31 population 33

South Korea 100-1 South Pole (Antarctica) 21, 117

Southeast Asia 104-5 space travel 85 Spain 64-5 sports

All Blacks rugby team 114

baseball 15 capoeira 29 chinlone (caneball) 97 cycling 13, 59, 60 hiking 61, 68, 73 hunting 84

ice hockey 12 kendo 102 lucha libre 17 martial arts 102

mountaineerina 96 Olympic Games 29

rugby 114 skiing 61, 68 soccer 29 surfing 112

tai chi 30 Tour de France 59 Tour de l'Île de Montréal 13 Sri Lanka 94, 95

steppe 98 Stockholm (Sweden) 55 subarctic regions 20 subtropical climate 20 Sudan 36

Sugar Loaf Mountain (Rio de Janeiro) 29,

Sultan Ahmed Mosque (Istanbul) 86 Sumatra 104 Superior, Lake (Canada/USA) 79 Sweden 52, 54-5 Switzerland 53, 61 Sydney (Australia) 33, 113

Syria 88

Table Mountain (South Africa) 37, 46 Taiwan 99 Tambora, Mount (Indonesia) 79 Tanzania 37 Taroko Gorge (Taiwan) 99 Tasmania (Australia) 110, 113 temperate climate 20 temperatures 21 temples, see religious sites Thailand 104 Thera, Mount (Santorini, Greece) 79 thermal springs 70, 85, 86, 114, 115 Tibet 98 Tirat Tsvi (Israel) 21 Titicaca, Lake (Bolivia/Peru) 24

Tokyo (Japan) 33, 102 Tonga 111 tourist attractions popular 107 see also historic sites; modern sites;

natural wonders; religious sites Trans-Alaska Pipeline 12

transport cable cars 69 canals 60, 62, 66 gondolas 66 high-speed trains 103 ieepneys 105

scooters 66 treasure Aztec omaments 16 Bactrian gold 92 gemstones 95, 97 jewellery 90 Syrian artefacts 88 Trinidad and Tobago 19 tropical climate 20 Tugela Falls (South Africa) 49 Tunisia 38, 39 Turkey 86-7 Tutendo (Colombia) 21 Tyre (Lebanon) 88

Ukraine 71 Uluru (Australia) 107, 110 United Kingdom 56-7 United States of America 10-11, 14-15 population 32, 33

Valley of the Roses (Bulgaria) 73 Vancouver (Canada) 12 Vanuatu 11 Vatican City 67, 107 vegetables, see produce Venezuela 26 Venice (Italy) 66 Victoria, Lake (Africa) 79 Victoria Falls (Zambia/Zimbabwe) 45, Vienna (Austria) 61 Vietnam 104 Virunga National Park (Congo) 44 volcanoes Changbaishan Volcano (China) 79

Etna (Italy) 67 Eyjafjallajökull (Iceland) 54 Kilauea (Hawaii) 10 Mauna Loa (Hawaii) 10 most powerful erruptions 79 Mount Fuji (Japan) 103 Mount Tambora (Indonesia) 79 Mount Thera (Santorini, Greece) 79 Parícutin (Mexico) 48 Vesuvius (Italy) 67 voodoo festivals 43 Vostok Station (Antarctica) 21

Waialaeale (Hawaii) 21 Wales 56, 57 Washington, D.C. (USA) 15 waterfalls Angel Falls (Venezuela) 26, 49 Browne Falls (New Zealand) 49 Cataratas Gocta (Peru) 49 highest 49 Iguaçu Falls (Brazil/Argentina) 29 Niagara Falls (Canada/USA) 13 Ramnefjellsfossen (Norway) 49 Skradinska Buk waterfalls (Croatia) 70 Tugela Falls (South Africa) 49 Victoria Falls (Zambia/Zimbabwe) 45, 48 wildlife alpacas 31

Alpine marmots 61 bees 71 brown bears 77 camels 36, 40 cattle 31 cobalt blue tarantulas 97 emperor penguins 116

emperor tamarins 27 game reserves 37 giant pandas 98 giraffes 41 golden eagles 84 green lizards 87 grizzly bears 12 horses 61, 83, 99 horseshoe bats 72 jaguars 29 kangaroos 112 kiwis 114 krill 116 lemurs 47 Lipizzaner horses 61 markhors 93 marsupials 112 monarch butterflies 17 morpho butterflies 28 mountain gorillas 44 mussels 60, 115 orangutans 105 peacocks 94 polar bears 118 pygmy hippopotamuses 43 resplendent quetzals 18 salmon 85 scarlet macaws 26 Siberian tigers 85 southern yellow-billed hombills Spanish Riding School (Vienna) 61 striped hyenas 38 swimming pigs 19

XYZ

Yaeyama Islands (Japan) 103 Yangtze, River 78-9 Yenisei, River 78-9 Zambezi, River 45 Zambia 45 Zimbabwe 45

Tasmanian devils 113

veiled chameleons 91

tomato frogs 47

wildebeest 37

The World 6–7

yellowfin tuna 41

# CREDITO









Dorling Kindersley would like to thank the following people for their assistance in the preparation of this book: Helen Garvey for design assistance; Emma Chafer, Jolyon Goddard, Katy Lennon, and Kathleen Teece for editorial assistance; Ann Kay for proofreading

### **Picture Credits:**

The publisher would also like to thank the following for their kind permission to reproduce their photographs:

(Key: a-above; b-below/bottom; c-centre; f-far; l-left; r-right; t-top)

10 Dorling Kindersley: Claire Cordier (br); Greg Ward / Rough Guides (cb). 11 Dorling Kindersley: lan Cummings / Rough Guides (cr); Rowan Greenwood (tc). 12 Corbis: PCN (tc). Dorling Kindersley: Tim Draper / Rough Guides (cb); The University of Aberdeen (bl, fbl); Paul Whitfield / Rough Guides (cra). 13 Dorling Kindersley: Tim Draper / Rough Guides (c). 14 Corbis: Louie Psihoyos (d). Dorling Kindersley: Martin Richardson / Rough Guides (tl). 16 Corbis: AS400 DB / Bettmann (clb); Mauricio Ramos / Aurora Photos (cla). 17 Corbis: Juan Medina / Reuters (fcr). Dorling Kindersley: Demetrio Carrasco / Rough Guides (c); Thomas Marent (tl). Dreamstime.com: Lunamarina (tc). 18 Dorling Kindersley: Greg and Yvonne Dean (tl); Tim Draper / Rough Guides (tc). 19 Alamy Images: BlueOrangeStudio (tc). Corbis: EPA / Alejandro Emesto (cra). 20 Dorling Kindersley: Rowan Greenwood (d). **24 Dorling Kindersley:** Tim Draper / Rough Guides (cb); Thomas Marent (bl). 25 Corbis: Hagenmuller / Jean-Francois / Hemis (b). 26 Alamy Images: Maxime Dube (bc). Corbis: Philip Lee Harvey (tr). 27 Alamy Images: Florian Kopp / imageBROKER (bl). Dorling Kindersley: Cotswold Wildlife Park & Gardens, Oxfordshire, UK (fcr); Tim Draper / Rough Guides (tl); Hoa Luc (cr). 28 Corbis: Corbis / David Selman (tl); Robin Hanbury-Tenison / robertharding (tc). Dorling Kindersley: Natural History Museum, London (bc). 29 Corbis: EPA / Marius Becker (bl); Tim Tadder (tc); Tim Kiusalaas / Masterfile (cr). Fotolia: Eric Isselee (tr). Getty Images: Grant Ordelheide / Aurora Open (bc). 30 Dorling Kindersley: Tim Draper / Rough Guides (bc). 31 Alamy Images: Image Gap (bl). Corbis: Christopher Pillitz / In Pictures (cr). **Dorling Kindersley:** Tim Draper / Rough Guides (br). 33 Dorling Kindersley: Tim Draper / Rough Guides (cr). 36 Dorling Kindersley: Suzanne Porter / Rough Guides (b). 37 Dorling Kindersley: Rowan Greenwood (tc); Alex Robinson / Rough Guides (cr). Dreamstime.com: Roman Murushkin Romanym (br). 38 Dorling Kindersley: Suzanne Porter / Rough Guides (c, fbl). 39 Alamy Images: blickwinkel / Irlmeier (bc). Corbis: Kazuyoshi Nomachi (bl). Dreamstime. com: Gelia (tc). 40 Dorling Kindersley: Bolton Metro Museum (tr); Eddie Gerald / Rough Guides (db). **41 Alamy Images:** Andrew McConnell / robertharding (tc). 42 Alamy Images: Images Of Africa / Gallo Images (br); Paula Smith (bc). Dorling Kindersley: Powell-Cotton Museum, Kent (cr); University of Pennsylvania Museum of Archaeology and Anthropology (tr). 43 Alamy Images: blickwinkel (bl). Dorling Kindersley: Barnabas Kindersley

(cra). 44 Corbis: Per-Anders Pettersson (cl); Dr. Richard Roscoe / Visuals Unlimited (tc); Olivier Polet (br). 45 Alamy Images: Liam West (tr). Corbis: Paul Souders (bc). 47 Alamy Images: Zute Lightfoot (cra). Corbis: Foodfolio / the food passionates (bl). 48 Alamy Images: Chad Ehlers (d); Emmanuel Lattes (crb); robertharding (bl). Dorling Kindersley: Greg Roden / Rough Guides (tr); Tim Draper / Rough Guides (clb). Dreamstime.com: Bin Zhou / Dropu (br). Fotolia: Galyna Andrushko (bc). PunchStock: Digital Vision (cb). 54 Corbis: Creativ Studio Heinemann / Westend61 (br); Dave G. Houser (tc). Dreamstime.com: Klikk (cl). 55 Dorling Kindersley: Roger Norum / Rough Guides (tc); Helena Smith / Rough Guides (cr). 56 Corbis: lain Masterton / incamerastock (d). 58 Dorling Kindersley: Angus Osbom / Rough Guides (da). Fotolia: Zee (db). 59 Dorling Kindersley: Paris Tourist Office (c). 60 Dorling Kindersley: Herge / Les Editions Casterman (clb); Greq Ward / Rough Guides (bc). 61 Alamy Images: Realimage (br). Corbis: Werner Dieterich / Westend61 (d). 62 Alamy Images: Amt Hauq / LOOK Die Bildagentur der Fotografen GmbH (bc); Hans P. Szyszka / Novarc Images (da). 63 Corbis: Jon Hicks (tl). 65 Corbis: Hugh Sitton (bc). Dreamstime.com: Netfalls (tr). 66 Corbis: Rolf Bruderer / Blend Images (br); The Gallery Collection (tl). Dorling Kindersley: James McConnachie / Rough Guides (tr); Scootopia (cl). 67 Alamy Images: amphotos (bc). Dorling Kindersley: Jon Cunningham / Rough Guides (c). 68 Dorling Kindersley: Jon Cunningham / Rough Guides (c); Helena Smith / Rough Guides (d). 69 Dorling Kindersley: Barnabas Kindersley (cra). 70 Dorling Kindersley: Tim Draper / Rough Guides (bl, bc); Eddie Gerald / Rough Guides (tr); Michelle Grant / Rough Guides (fcrb). 71 Alamy Images: Viktor Onyshchenko (bl). 72 Dorling Kindersley: Gregory Wrona / Rough Guides (tl, tr). 75 Dorling Kindersley: Chris Christoforou / Rough Guides (tl); Michelle Grant / Rough Guides (bc). 76 Alamy Images: Lisovskava Natalia / The Picture Pantry (tr). Corbis: Robbie Jack (bc). 77 Corbis: Wolfgang Kaehler (tl). Dorling Kindersley: Jonathan Smith / Rough Guides (c). 79 Dorling Kindersley: Roger Norum / Rough Guides (tr). **82 Corbis:** Earl & Nazima Kowall (d); George Steinmetz (tc); Jochen Schlenker / robertharding (bl). 83 Corbis: Tuul & Bruno Morandi (tr); Jose Fuste Raga (cr). Dorling Kindersley: Tim Draper / Rough Guides (br). 84 Alamy Images: Nurlan Kalchinov (d). Corbis: Gavin Hellier / JAI (br); Jose Fuste Raga (tr). 85 Alamy Images: NASA (t). Corbis: Robert Jean / Hemis (bl). Dorling Kindersley: Blackpool Zoo, Lancashire, UK (br). 86 Dorling Kindersley: Lydia Evans / Rough Guides (tr). 90 Dorling Kindersley: University of Pennsylvania Museum of Archaeology and Anthropology (cl, cb/bull, cb/necklace, bc). 91 Alamy Images: ArkReligion.com / Art Directors & TRIP (cr); Dario Bajurin (br). 92 Alamy Images: Danita Delimont (clb); George Rutter (tr); Farhad Hashimi (cla). 93 Alamy Images: Ali Mujtaba (d). Dreamstime.com: Dragoneye (tr). 94 Corbis: Philippe Lissac / Godong (d). Dorling Kindersley: Dave Abram / Rough Guides (ca). 95 Dorling Kindersley: Archives du 7e Art / Ashutosh

Gowariker Productions / Photos 12 (bl); Tim Draper /

Rough Guides (tl); Gavin Thomas / Rough Guides (ca); Natural History Museum, London (fcr/amethyst). 96 Alamy Images: Thornton Cohen (fcr). Dorling Kindersley: Tim Draper / Rough Guides (tc, fcl). 97 Dorling Kindersley: Liberty's Owl, Raptor and Reptile Centre, Hampshire, UK (br). 98 Dorling Kindersley: Karen Trist / Rough Guides (c). Fotolia: Eric Isselee (bl), Getty Images: Ltd. Imagemore Co. (bc). National Geographic Creative: O. Louis Mazzatenta (tr). 99 Corbis: Peter Langer / Design Pics (tl). Dorling Kindersley: Alan Hills / The Trustees of the British Museum (tr); Brice Minnigh / Rough Guides (fcrb). 100 Corbis: KCNA / epa (bc). 101 Dorling Kindersley: Tim Draper / Rough Guides (tc, br). 102 Alamy Images: Thomas Frey / imageBROKER (br); Horizon Images / Motion (d). Corbis: Adam / photocuisine (tl); Jeremy Woodhouse / Masterfile (tr). **Dorling Kindersley:** Durham University Oriental Museum (cb). 103 Corbis: Stefano Politi Markovina / JAl (bl). **Dreamstime.com:** Craig Hanson / Rssfhs (tc). 104 Dorling Kindersley: Tim Draper / Rough Guides (ftl, fda). 105 Dorling Kindersley: Simon Bracken / Rough Guides (tc); Museum of the Moving Image, London (br), 106 Dorling Kindersley: Sean Hunter Photography (d). 107 Dorling Kindersley: Simon Bracken / Rough Guides (crb); Sarah Cummins / Rough Guides (cl); Suzanne Porter / Rough Guides (db); Jean-Christophe Godet / Rough Guides (bc); Tim Draper / Rough Guides (br). 111 Corbis: Laurie Chamberlain (br); Frans Lanting (tc); Pete Oxford / Minden Pictures (tr). 113 Corbis: Claire Leimbach / robertharding (cra). Dorling Kindersley: Sydney Opera House Trust / Jamie Marshall (crb). Dreamstime.com: Callan Chesser / Ewanchesser (br); Bin Zhou / Dropu (tr). **114 Corbis:** Steve Christo / Steve Christo Photography (cla). Dorling Kindersley: Pitt Rivers Museum, University of Oxford (tr). 115 Alamy Images: travellinglight (tl). Dorling Kindersley: Paul Whitfield / Rough Guides (ca, bl). 116 Dreamstime.com: Staphy (db). Getty Images: Frank Krahmer / Photographer's Choice RF (fbl). Science Photo Library: British Antarctic Survey (fd). 117 Alamy **Images:** Classic Image (cr). **NASA:** U.S. Antarctic Search for Meteorites (ANSMET) (tr). 118 Dorling Kindersley: The University of Aberdeen (tl); Jerry Young (fcl). 119 Alamy: Chad Ehlers (tr). Dorling Kindersley: Roger Norum / Rough Guides (cr); Pitt Rivers Museum, University of Oxford (br).

All other images © Dorling Kindersley

For further information see: www.dkimages.com